Appendix F: Phase I Environmental Site Assessment



Arcadis U.S., Inc. 100 Smith Ranch Road

Suite 329 San Rafael California 94903 Tel 415.491.4530 Fax 415.491.4532 www.arcadis.com

Mr. Dan Pornel, P.E. Santa Clara Valley Transportation Authority 1436 California Circle Milpitas, CA 95035

> **ENVIRONMENT** Transmittal of Phase I Environmental Site Assessment, Blossom Hill

Subject: Parking Lot, Blossom Hill Road and State Route 85 in San Jose, Santa Clara County, California;

Project Number SJ010000.00011; Dated April 18, 2018

Dear Mr. Pornel: Date: April 19, 2018

At the request of the Santa Clara Valley Transportation Authority (VTA), Arcadis U.S., Inc. (Arcadis) is transmitting one bound hard copy and one compact disc containing the subject report. Thank you for the opportunity to assist you on this project.

Contact: Chuck Pardini, P.G.

If you have any questions or need anything else regarding this report, please call me at (510) 813-1053.

Phone:

510.813-1053

Sincerely,

Email:

Arcadis U.S., Inc.

Chuck.pardini @arcadis.com

Our ref:

SJ010000.0011

Charles Pardini, P.G.

Vice President, Principal Geologist (6444)

Attachments:


1 hard bound copy of the report

1 compact disc containing the report

Document Control

APR 2 4 2018

Received





PHASE I ENVIRONMENTAL SITE ASSESSMENT REPORT

VTA – Blossom Hill Parking Lot (Parcel 32) Blossom Hill Road and State Route 85 San Jose, California 95123

April 18, 2018



Ethan Hennessey
Project Environmental Scientist



Janet Holtz
Principal Environmental Scientist

PHASE I ENVIRONMENTAL SITE ASSESSMENT REPORT

VTA – Blossom Hill Parking Lot (Parcel 32) Blossom Hill Road and State Route 85 San Jose, California 95123

Prepared for:

Santa Clara Valley Transportation Authority 1436 California Circle Milpitas, CA 95035

Prepared by:

Arcadis U.S., Inc. 320 Commerce

Suite 200

Irvine

California 92602

Tel 714 730 9052

Fax 714 730 9345

Our Ref.:

SJ010000.00011

Date:

April 18, 2018

This document is intended only for the use of the individual or entity for which it was prepared and may contain information that is privileged, confidential and exempt from disclosure under applicable law. Any dissemination, distribution or copying of this document is strictly prohibited.

CONTENTS

Acı	onyn	ns and Abbreviations	. iv
Ex	ecutiv	ve SummaryES	3-1
1	Intro	oduction	1
	1.1	Purpose	1
	1.2	Detailed Scope of Services	1
	1.3	Significant Assumptions	2
	1.4	Limitations and Exceptions	2
	1.5	Special Terms and Conditions	3
	1.6	Reliance	3
	1.7	Deviations	3
	1.8	Additional Services	3
2	Site	Location / Land Use	4
	2.1	Site Location	4
	2.2	Site and Vicinity Characteristics	4
	2.3	Current Use of the Property	4
	2.4	Description of Structures, Roads, and Other Improvements on the Site	4
	2.5	Current Uses of the Adjoining Properties	4
3	Use	r-Provided Information	5
	3.1	Environmental Liens	5
	3.2	Activity and Use Limitations	5
	3.3	Specialized Knowledge	5
	3.4	Relationship of Purchase Price to Fair Market Value	5
	3.5	Commonly Known or Reasonably Ascertainable Information	5
	3.6	Obvious Contamination Presence or Likely Presence	5
	3.7	Owner, Property Manager, and Occupant Information	5
	3.8	Reason for Performing Phase I ESA	5
4	Site	History	6
	4.1	Previous Environmental Investigations	7
5	Rec	ords Review	8

PHASE I ENVIRONMENTAL SITE ASSESSMENT REPORT

	5.1 Re	egula	atory Database Research	8
	5.1	.1	Site	9
	5.1	.2	Off-Site Properties	9
	5.2 Aç	genc	y Research	10
6	Enviror	nmer	ntal Setting	12
	6.1 To	opog	raphy	12
	6.2 G	eolo	gy	12
	6.3 St	urfac	e Water	12
	6.4 H	ydro	geology	12
	6.5 FI	ood	Zones	12
7	Site Re	econi	naissance	13
	7.1 M	etho	dology and Limiting Conditions	13
	7.2 G	ener	al Site Conditions	13
	7.2	2.1	Site Observations	13
	7.2	2.2	Hazardous Substances and Petroleum Products in Connection with Identified Uses	13
	7.2	2.3	Storage Tanks	13
	7.2	2.4	Odors	13
	7.2	2.5	Pools of Liquid	13
	7.2	2.6	Drums	14
	7.2 Co		Hazardous Substances and Petroleum Product Containers (Not Necessarily in etion with Identified Uses)	14
	7.2	2.8	Unidentified Substance Containers	14
	7.2	2.9	PCBs	14
	7.2	2.10	Pits, Ponds, or Lagoons	14
	7.2	2.11	Stained Soil or Pavement	14
	7.2	2.12	Stressed Vegetation	14
	7.2	2.13	Solid Waste	14
	7.2	2.14	Wastewater	15
	7.2	2.15	Wells	15
	7.2	2.16	Septic Systems	15
	7.2	2.17	Heating / Cooling	15

PHASE I ENVIRONMENTAL SITE ASSESSMENT REPORT

		7.2.18	Stains or Corrosion	15
		7.2.19	Orains or Sumps	15
8	Inter	views		16
	8.1	Interviev	w with Site Contact	16
9	Find	ings and	l Conclusions	17
	9.1	Recogn	ized Environmental Conditions	17
	9.2	Controll	led Recognized Environmental Conditions	17
	9.3	Historic	al Recognized Environmental Conditions	17
	9.4	De Mini	mis Conditions	17
	9.5	Conclus	sions	17
10	Data	a Gaps		18
11	Envi	ronment	al Professionals Statement	19
12	Refe	erences		20
T/	ABI	LES (EMBEDDED IN TEXT)	
Tab	ole 1	Histo	orical Information Reviewed	6
Tab	ole 2	Regu	ulatory Agency Databases/Lists Reviewed	8

FIGURES

Figure 1 Site Location Map

Figure 2 Site Plan

APPENDICES

- A Site Photographs
- B User Questionnaire
- C Historical Research Documentation
- D EDR Radius Map ReportTM with GeoCheck®

arcadis.com iii

ACRONYMS AND ABBREVIATIONS

Arcadis U.S., Inc.

AST aboveground storage tank

ASTM ASTM International

bgs below ground surface

CFR Code of Federal Regulations

CREC controlled recognized environmental condition

EDR Environmental Data Resources, Inc.

ESA Environmental Site Assessment

HREC historical recognized environmental condition

LUST leaking underground storage tank

PCB polychlorinated biphenyl

REC recognized environmental condition

U.S. EPA United States Environmental Protection Agency

UST underground storage tank

VTA Santa Clara Valley Transportation Authority

arcadis.com iv

EXECUTIVE SUMMARY

Arcadis U.S., Inc. (Arcadis) was retained by Santa Clara Valley Transportation Authority (VTA) to conduct a Phase I Environmental Site Assessment (ESA) of a parking lot located west of the intersection of Blossom Hill Road and State Route 85 (SR-85) in San Jose, Santa Clara County, California (the Site). There is no street address associated with the Site.

As directed by VTA, the Phase I ESA was performed in accordance with the ASTM International (ASTM) Standard E1527-13, Standard Practice for Environmental Site Assessments: *Phase I Environmental Site Assessment Process*. The goal of the Phase I ESA was to identify recognized environmental conditions (RECs), controlled recognized environmental conditions (CRECs), and historical recognized environmental conditions (HRECs) associated with the property in conformance with ASTM E1527-13.

The Phase I ESA included a visual inspection of the Site completed on April 5, 2018; observation of adjacent properties; reviews of environmental regulatory agency records, historical documents, and facility records that were available on site; and interviews with personnel represented to be familiar with the Site as indicated elsewhere in the report.

The findings identified by Arcadis are summarized below and discussed in greater detail in the body of the report.

Historical Findings

Based on a review of historical sources, farmland, a residence, and associated outbuildings were present on the Site by 1939. The Site remained in agricultural use through the 1970s. The residences were demolished, and the present-day transit station and parking lot were constructed on the Site in the 1980s. The Site use has remained the same since that time.

The past agricultural use of the Site indicates the potential for residual pesticides to be present in site soil. However, Arcadis does not typically consider the use of pesticides, fertilizers or herbicides, when used in accordance with manufacturer specifications and for approved agricultural uses, by default to be defined as a REC under a commercial use scenario without facts showing that there was a release or potential release of a petroleum product or hazardous substance that would constitute a REC under the ASTM definition.

On-Site Findings

The irregularly-shaped, 7.425-acre site is developed with an asphalt-paved parking lot and transit center (bus stop and auto parking). Except for covered seating at the bus stops, no structures are present on the Site. The Site is partially enclosed with a chain-link fence. Approximately twelve storm water catch basins were observed in the parking areas. Two concrete storm water swales and two associated catch basins were observed near the northern property boundary. Trees and landscaped areas are located within parking islands and along the edges of the parking areas. A temporary Goodwill collection station was observed in the southwest corner of the Site.

arcadis.com ES-1

The Site is located in a mixed-use residential and commercial area adjacent to SR-85. Adjacent properties include residential properties and a 7-Eleven and other commercial properties to the west, SR-85 to the north, freeway on- and off-ramps to the east, and Samaritan Medical Care Center and residential properties to the south.

Regulatory Findings

An environmental database report prepared by Environmental Data Resources, Inc. (EDR) was reviewed for local, state, and federal listings for the Site and properties within the site vicinity. Regulatory database lists were reviewed for cases pertaining to leaking underground storage tanks (USTs) and aboveground storage tanks (ASTs), hazardous waste sites, and abandoned sites within the specified radii of standards established by ASTM guidelines. According to the EDR report, the Site location is listed in the Santa Clara Certified Unified Program Agency (CUPA) database as a Permit by Rule (PBR) Household Hazardous Waste (HHW) Temporary facility. The Site appears to have been operated as a temporary waste collection site in 2012 and 2013. This listing does not represent a REC for the Site as no records of violations or releases are associated with this use.

According to EDR's report, several properties were identified within the ASTM search radius. However, based on their listing for tracking purposes only, distance from the Site, hydraulic location with respect to groundwater flow, regulatory oversight, and/or case closure, these off-site properties are unlikely to represent a concern of environmental impairment or a vapor encroachment condition to the Site.

No local agency records other than the CUPA listing were identified for the location of the Site.

Conclusions

Arcadis has performed a Phase I ESA of the Site in conformance with the scope and limitations of ASTM Practice E1527-13 for Phase I ESAs. This assessment identified no RECs, CRECs, HRECs, or de minimis conditions in connection with the Site.

arcadis.com ES-2

1 INTRODUCTION

Arcadis U.S., Inc. (Arcadis) was retained by Santa Clara Valley Transportation Authority (VTA) to conduct a Phase I Environmental Site Assessment (ESA) of a parking lot located west of the intersection of Blossom Hill Road and State Route 85 (SR-85) in San Jose, Santa Clara County, California (the Site). There is no street address associated with the Site.

1.1 Purpose

Arcadis understands that the purpose for conducting this Phase I ESA is to assess and document the status of environmental conditions at the Site.

1.2 Detailed Scope of Services

As directed by VTA, the Phase I ESA was conducted in accordance with the ASTM International (ASTM) E1527-13 Standard Practice for Site Assessments: Phase I Environmental Site Assessment Process. The goal of the Phase I ESA was to identify recognized environmental conditions (RECs), controlled recognized environmental conditions (CRECs), and historical recognized environmental conditions (HRECs) associated with the property in conformance with ASTM E1527-13.

A REC is defined as the presence or likely presence of any hazardous substances or petroleum products in, on, or at a property: 1) due to release to the environment; 2) under conditions indicative of a release to the environment; or 3) under conditions that pose a material threat of a future release to the environment. *De minimis* conditions are not RECs.

A CREC is defined as a REC resulting from a past release of hazardous substances or petroleum products that has been addressed to the satisfaction of the applicable regulatory authority and that subjects the property to activity and/or use limitations.

A HREC is defined as a past release of any hazardous substances or petroleum products that has occurred in connection with the property and has been addressed in a manner accepted by the applicable regulatory authority (for example, as evidenced by the issuance of a no further action letter or equivalent), without subjecting the property to any activity and use limitations.

The ASTM practice requires environmental professionals to identify data gaps following reasonable inquiry of site and VTA personnel and Arcadis' search for "reasonably ascertainable" resources. ASTM E1527-13 defines a data gap as "a lack of or inability to obtain information required by this practice despite good faith efforts by the environmental professional to gather such information."

Arcadis' scope of work included:

- On-site inspection of the Site to identify environmental conditions issues as defined above;
- Review of available environmental documents for the Site, including previous site assessments and investigations;
- Interviews with persons represented to be familiar with the operation and history of the Site;

- Review of property history through interviews, aerial photographs, on-line planning portals, and historical mapping (as available);
- Observation of adjacent properties and the local area to evaluate the potential for adverse environmental impact to the Site; and
- Contracting of Environmental Data Resources, Inc. (EDR) to identify sites of concern as required in the regulatory records review section of the ASTM practice for a Phase I ESA.

The Phase I ESA did not include the collection or analysis of soil, air, water, groundwater, transformer/ electrical fluids, hazardous building materials, or other samples, nor did it include a title search or search for environmental liens. This ESA did not include an assessment of the environmental (or health and safety) compliance status of the site operations.

1.3 Significant Assumptions

Arcadis has assumed that the information sources used for this assessment provided accurate information. Evaluations presented in this report are based exclusively on information provided by VTA and site personnel and observations made during the site visit. No invasive field activities were conducted and no laboratory analyses were performed.

The boundaries of the Site were described in documents provided by VTA and by interviews with VTA personnel. Arcadis assumed this information was accurate.

1.4 Limitations and Exceptions

The services performed and any opinions expressed by Arcadis in this report are based upon the limits of the assessment described herein. Arcadis has relied upon the accuracy of documents, information, data, and other materials provided or made available by VTA and others. Arcadis has not independently verified such information and assumes no liability for the accuracy or completeness of such information. Arcadis makes no guarantee that site conditions do not exist, or will not exist in the future, that were undetected or that could lead to liability in connection with the Site. Similarly, past and present activities on the Site indicating the potential for the existence of environmental concerns may not have been discovered by Arcadis. Such activities may include those that would indicate the potential for regulated hazardous substances at the Site. Likewise, site conditions or site activities that were outside the scope of the services described above, or changes to site conditions or regulatory requirements may lead to liabilities in connection with the Site that are not identified in this report. Arcadis has reviewed the information obtained in connection with the performance of the services described above, in keeping with existing applicable environmental consulting standards and enforcement practices, but cannot predict what actions any given agency may take or what standards and practices may apply in the future.

Where access to portions of the Site or to structures on the Site was unavailable or limited, Arcadis renders no opinion and accepts no responsibility for assessment of the condition of these portions of the Site, including specifically, but not limited to, the presence of hazardous substances or petroleum products at these locations. In addition, Arcadis renders no opinion concerning the presence or absence of hazardous substances or petroleum products where direct observation of any part of the Site, or structure on the Site, is limited by physical obstructions.

PHASE I ENVIRONMENTAL SITE ASSESSMENT REPORT

The conclusions and observations are based upon limited data and professional opinions, and the assessment is performed on a particular date. Site conditions and activities may change after that date. Therefore, the risk of undiscovered environmental impairment of the Site cannot be ruled out. Arcadis does not make any representations or warranties regarding the condition or value of the Site, regardless of the results of the assessment presented in this report.

Arcadis makes no guarantees, certifications, warranties, or representations of any kind whatsoever, whether expressed or implied, regarding this Phase I ESA, the condition of the Site, or the liabilities associated with the Site.

1.5 Special Terms and Conditions

No special terms and conditions were imposed on this Phase I ESA.

1.6 Reliance

It is understood that this report will be prepared for the sole use of VTA, and the contents thereof may not be used or relied upon by any other person without the express written consent and authorization of Arcadis. Use of this report by any other party shall be at such party's sole risk and liability.

1.7 Deviations

No deviations from the referenced ASTM Standard occurred.

1.8 Additional Services

No additional services beyond those outlined in ASTM E1527-13 were conducted as part of the assessment.

2 SITE LOCATION / LAND USE

2.1 Site Location

The irregularly-shaped, 7.425-acre site is located west of the intersection of Blossom Hill Road and the 85 Freeway in San Jose, California. The Site is adjacent to the south and west of SR-85. A Site Location Map and Site Plan are presented as **Figures 1** and **2**.

2.2 Site and Vicinity Characteristics

The Site is developed with an asphalt-paved parking lot and transit center (bus stop and auto parking).

The Site is located in a mixed-use residential and commercial area adjacent to SR-85.

Photographs of the Site and surrounding areas were taken to document current conditions and are included in **Appendix A**.

2.3 Current Use of the Property

The Site is a parking lot for VTA Blossom Hill Light Rail Station and bus transit station.

2.4 Description of Structures, Roads, and Other Improvements on the Site

Except for covered seating at the bus stops, no structures are present on the Site. The Site is partially enclosed with a chain-link fence. Approximately 12 storm water catch basins were observed in the parking areas. Two concrete storm water swales and two associated catch basins were observed near the northern property boundary. Trees and landscaped areas are located within parking islands and along the edges of the parking areas. A temporary Goodwill collection station was observed in the southwest corner of the Site.

2.5 Current Uses of the Adjoining Properties

The adjoining properties and land uses include:

- North: SR-85 and the Blossom Hill Light Rail Station, followed by residential properties.
- East: Freeway off-ramp and on-ramp, followed by SR-85.
- South: Blossom Hill Road, followed by Samaritan Medical Care Center and residential properties.
- West: Canoas Creek, followed by residential properties, and Lucy's Mexican Grill, Metro PCS, and 7-Eleven.

Based on visual observations, current activities at the adjacent properties do not appear to be of environmental concern to the Site.

3 USER-PROVIDED INFORMATION

Ms. Josselyn Jacobson, Associate Real Estate Agent with VTA, completed the ASTM User Questionnaire. The contents of the questionnaire are provided below (see **Appendix B** for a copy of the questionnaire).

3.1 Environmental Liens

Ms. Jacobson is not aware of any environmental liens recorded for the Site.

3.2 Activity and Use Limitations

Ms. Jacobson is unaware of activity and use limitations, such as engineering controls, land use restrictions or institutional controls, that are in place at the Site and/or have been filed or recorded in a registry.

3.3 Specialized Knowledge

Ms. Jacobson stated that she does not have specialized knowledge that might indicate the past or present uses of hazardous substances or petroleum products on the property.

3.4 Relationship of Purchase Price to Fair Market Value

The Site is not being purchased or sold by the VTA.

3.5 Commonly Known or Reasonably Ascertainable Information

Ms. Jacobson is not aware of any Site conditions that would indicate a release or threatened release of hazardous materials at the Site.

3.6 Obvious Contamination Presence or Likely Presence

Ms. Jacobson is not aware of any contamination on the Site.

3.7 Owner, Property Manager, and Occupant Information

The Site is owned and managed by VTA. There are no permanent site occupants. The Site is identified as Santa Clara County Assessor's Parcel Number 464-22-032.

3.8 Reason for Performing Phase I ESA

The reason for performing the Phase I ESA was to evaluate current environmental conditions at the Site.

4 SITE HISTORY

Historical information obtained by Arcadis from EDR during this Phase I ESA is summarized in **Table 1**.

Table 1 Historical Information Reviewed

Date	Information Obtained
Not applicable (N/A)	Sanborn® Fire Insurance Maps are not available for the Site property. The Environmental Data Resources, Inc. (EDR) Certified Sanborn® Map Report documentation of no coverage is included in Appendix C .
1889, 1897, 1899, 1916, 1919, 1940, 1943, 1947, 1953, 1961, 1968, 1973, 1980, 2012	The Site is outside of the range of the provided maps for the years 1889, 1897, 1899, 1916, 1919, 1940, 1943, and 1947. The Site vicinity is depicted as generally rural and agricultural. Canoas Creek is depicted west of the Site and a dirt road in the alignment of Blossom Avenue is depicted east of the Site on the 1916 and 1919 maps. Blossom Avenue is depicted as paved on the 1940 map. The Site is depicted on the provided maps beginning in 1953. Several small structures consistent with a single-family residence and associated outbuildings are depicted on the eastern portion of the Site. Canoas Creek is depicted west of the Site. Downer Avenue is depicted south of the Site, in the current alignment of Blossom Hill Road. The Site vicinity is depicted as a mix of undeveloped land and orchards. The 1961 map does not indicate any significant changes from the 1953 map. A new larger structure, possibly a barn, is depicted on the 1968 map. New residential development is depicted south, west, and northeast of the Site. Additional residential development and a school are depicted in the Site vicinity in 1973. The road south of the Site is now labelled as Blossom Hill Road. Conditions on the Site are depicted as generally similar to those on the 1968 map. Additional residential and commercial development is depicted in the Site vicinity in 1980. Conditions on the Site are depicted as generally similar to those on the 1973 map. The 2012 map does not depict individual structures. Conditions on the Site and in the site vicinity are depicted as generally similar to those observed during the Site reconnaissance. No features were depicted on or off the Site on the maps reviewed that would indicate an environmental concern for the Site.
r (Not applicable N/A) 889, 1897, 1899, 1916, 1919, 1940, 1943, 1947, 1953, 1961, 1968, 1973,

Source	Date	Information Obtained
Aerial Photographs (copies provided in Appendix C)	1939, 1948, 1950, 1956, 1963, 1968, 1974, 1982, 1998, 2006, 2010, and 2014	The 1939, 1948, and 1950 photographs show the Site as farmland. Approximately four small structures are visible on the eastern portion of the Site. The Site vicinity consists of farmland and orchards. A road in the current alignment of Blossom Hill Road is visible south of the Site. A new barn is visible on the northern portion of the Site in 1956. The 1963 photograph shows no changes to the Site; however; new residential development is visible south of the Site.
		New residential development is visible northeast of the Site and new commercial development is visible southwest of the Site in the 1968 photograph.
		The 1974 and 1982 photographs show no changes to the Site. Additional residential development is visible in the Site vicinity.
		The 1998 photograph shows all the current features of the Site including the VTA parking lot. SR-85 is visible north and east of the Site. No additional significant changes were observed for the Site or adjacent properties in the 2006, 2010, and 2014 photographs.
		The past agricultural use of the Site indicates the potential for residual pesticides to be present in site soil. However, Arcadis does not typically consider the use of pesticides, fertilizers or herbicides, when used in accordance with manufacturer specifications and for approved agricultural uses, by default to be defined as a REC under a commercial use scenario without facts showing that there was a release or potential release of a petroleum product or hazardous substance that would constitute a REC under the ASTM definition.
City Directory Abstract (copy is provided in Appendix C	N/A	A City Directory was obtained and reviewed. However, no listings were available for the Site and no Blossom Avenue or Blossom Hill Road listings were close enough to the Site to be relevant.

4.1 Previous Environmental Investigations

Arcadis was not provided with previous environmental investigation reports associated with the Site.

5 RECORDS REVIEW

As part of this assessment, Arcadis reviewed regulatory databases and available agency files and records for the Site. Information from these sources is discussed in the following sections.

5.1 Regulatory Database Research

An environmental database report prepared by EDR was reviewed for local, state, and federal listings for properties within the site area (EDR Report). Included in EDR Report are regulatory databases reviewed by EDR for cases pertaining to leaking underground storage tanks (USTs) and aboveground storage tanks (ASTs), hazardous waste sites, and abandoned sites within the ASTM-specified radii (Table 2). EDR also reviewed selected databases generated by the United States Environmental Protection Agency (U.S. EPA). Explanations of the regulatory agency databases reviewed are presented in EDR's report, which is included as **Appendix D**.

It should be noted that the computerized geocoding technology used in the database search is based on available census data and is only accurate to approximately ±300 feet. Also, elevations were determined from the U.S. Geological Survey Digital Elevation Model and are relative (not absolute). Sites with an elevation equal to or higher than the target property have been differentiated with the EDR Report from sites with an elevation lower than the target property.

Table 2 Regulatory Agency Databases / Lists Reviewed

Search Radius	Agency	Database	Type of Records in Database
1 mile	U.S. EPA	NPL	Sites designated for Superfund cleanup by the U.S. EPA
	U.S. EPA	CORRACTS	RCRA facilities undergoing "corrective actions"
0.5 mile	DHS	BEP	Specific expenditure plan as the basis for an appropriation of Hazardous Substance Cleanup Bond Act funds
	DTSC	ENVIROSTOR	Sites that have known contamination or sites for which there may be a reason to investigate
	U.S. EPA	SEMS, formerly CERCLIS	Sites under review by the U.S. EPA
	U.S. EPA	TSD	Facilities that treat, store, and/or dispose of hazardous waste
	RWQCB	LUST	Sites with LUSTs
	IWMB	SWLF/SWAT	Sites permitted as solid waste landfills, incinerators or transfer stations

Search Radius	Agency	Database	Type of Records in Database
Site or	SWRCB	WMUDS/SWAT	Tracking and inventory of waste management units
Adjacent Properties Site or Adjacent	U.S. EPA	SEMS Archive, formerly CERCLIS- NFRAP	CERCLIS sites with no further remedial actions planned.
Properties	U.S. EPA	RCRA Generator	Sites that generate large or small quantities of hazardous waste

Notes:

BEP = Bond Expenditure Plan

 ${\sf CERCLIS} = {\sf Comprehensive Environmental Response}$

Compensation and Liability Information System

CORRACTS = Corrective Action Report

ERNS = Emergency Response Notification System

DHS = Department of Public Health

DTSC = Department of Toxic Substances Control

IWMB = Integrated Waste Management Board

LUST = Leaking Underground Storage Tank

NFRAP = No Further Remedial Action Planned

NPL=National Priorities List

OES = Office of Emergency Services

RWQCB = California Regional Water Quality Control Board

SWAT = Solid Waste Assessment Test

SWLF = Solid Waste Landfills

SWRCB = State Water Resources Control Board

TSD = Transformer Registration Database

WMUDS = Waste Management Unit Database

SEMS = Superfund Environmental Management System

5.1.1 Site

According to the EDR Report, the Site location is listed in the Santa Clara Certified Unified Program Agency (CUPA) database as a Permit by Rule (PBR) Household Hazardous Waste (HHW) Temporary facility. The Site appears to have been operated as a temporary waste collection site in 2012 and 2013. This listing does not represent a REC for the Site as no records of violations or releases are associated with this use.

5.1.2 Off-Site Properties

Sites identified within the study radii were evaluated to determine if they are likely to have adversely impacted the Site. The criteria used to evaluate the potential for adverse impact to the Site include:

- Distance from the Site;
- Expected depth and direction of groundwater and surface water flow;
- Expected storm water flow direction; and
- Presence/absence of documented contaminant releases at the identified sites not identified as remediated.

The direction of groundwater flow for the vicinity is presumed by Arcadis to likely range from the north to the north-northwest based on regional topography and information provided by EDR. The nearest listings are discussed below. These listings were reviewed for type of releases and impacts, case closures granted by the regulatory oversight agency or other case statuses, and other pertinent details. None of the off-site properties listed in the EDR database report were identified by Arcadis as a REC for the Site or a vapor encroachment condition to the Site.

Reviewed listings are summarized below:

- <u>CSJ Canoas Injection Station</u>, located at 616 Blossom Hill Road, is less than one-eighth-mile
 southwest and crossgradient of the Site. This facility is listed in the Santa Clara CUPA database
 as having a Hazardous Materials Business Plan (HMBP). The facility was also listed in the San
 Jose Hazmat database as "city facility." No release was indicated. This facility does not represent
 a REC related to the Site.
- Samaritan Medical Center, located at 554 Blossom Hill Road, is less than one-eighth-mile south-southeast and potentially upgradient of the Site. This facility is listed in the Santa Clara CUPA database as a generator of silver waste related to photo processing. Photo processing waste was generated at the property in 2006 (0.07 tons) and 2007 (0.28 tons). The facility address was also listed in the San Jose Hazmat database as "auto wrecking or miscellaneous simple facility." No release was indicated. This facility does not represent a REC related to the Site.
- Gas N' Go/Exxon Service Station No. 7-3188, located at 621 Blossom Hill Road, is less than one-eighth-mile west-southwest and crossgradient of the Site. This facility is listed in the Santa Clara CUPA database as having a HMBP. The facility was also listed in the RCRA-SQG, UST, LUST, HIST UST, HIST CORTESE, and San Jose HAZMAT databases. No violations were reported related to the RCRA-SQG listing. The facility has reportedly been a gas/service station since at least 1966. Four USTs were listed at the facility in 1966. The LUST listings are listed as "completed case closed" on August 17, 1998 and April 11, 2014. Based on the crossgradient location and current facility status, this facility does not represent a REC related to the Site.
- Blossom Hill Test Only, located at 621 Blossom Hill Road, is less than one-eighth-mile west-southwest and crossgradient of the Site. This facility is listed in the Santa Clara CUPA database as having a HMBP. This appears to be the Gas N' Go facility discussed above. No release was indicated. This facility does not represent a REC related to the Site.
- Save Money Auto, located at 621 Blossom Hill Road, is less than one-eighth-mile west-southwest
 and crossgradient of the Site. This facility is listed in the Santa Clara CUPA database as
 generating between 100 kilograms to less than 5 tons of waste per year. No other information
 was listed. This appears to be the Gas N' Go facility discussed above. No release was indicated.
 This facility does not represent a REC related to the Site.

Based on the distances from the Site, presumed groundwater gradient, and current facility statuses, the other facilities listed in the EDR Radius Map report do not represent RECs related to the Site. No facilities were identified in EDR's Orphan Summary section.

5.2 Agency Research

Files and records available at the agencies listed in **Table 3** were reviewed for information on the Site.

PHASE I ENVIRONMENTAL SITE ASSESSMENT REPORT

Table 3 Local Agency Files

Source	Date	Information Obtained
California Regional Water Quality Control Board (RWQCB)	April 2018	Available information maintained by the RWQCB at http://geotracker.waterboards.ca.gov was reviewed for records concerning hazardous spills, USTs, and LUSTs at the Site. There were no records for the location of the Site. Information related to neighboring facilities is incorporated in Section 5.1.2 of this report.
Department of Toxic Substances Control (DTSC)	April 2018	A review of the DTSC website (http://www.envirostor.dtsc.ca.gov/public/) did not identify any records for the location of the Site.
Santa Clara County Department of Environmental Health (DEH)	April 2018	The DEH is the oversight agency for Business Plans, hazardous waste, tiered permits, USTs and ASTs, and hazardous materials storage for the city of San Jose. However, the DEH requires a street address to search records. Additionally, the DEH no longer oversees release sites; since 2014 release sites are overseen by the RWQCB. A review of the RWQCB's Geotracker website did not identify the location of the Site as a known release site.
Santa Clara Valley Water District (SCVWD)	April 2018	The SCVWD is no longer a lead agency for environmental issues. All of their historical files are available electronically at the DEH, and more recent files are available on Geotracker. No records were identified for the Site location at either the DEH or the RWQCB.

6 ENVIRONMENTAL SETTING

6.1 Topography

According to information obtained from the U.S. Geological Survey 7.5-Minute Series Topographic Map of the San Jose East quadrangle, dated 2012, topography at the Site averages 159 feet above mean sea level. The Site is generally level sloping down slightly to the north. Except for the freeway grade to the north of the Site, the general topographic gradient of the Site vicinity is a very gentle slope to the north to north-northwest.

6.2 Geology

The general geology summary provided by EDR specifies that the sediments beneath the Site have been identified as part of the Quaternary Series of the Quaternary System of the Cenozoic Era. According to the United States Department of Agriculture Soil Conservation Service, the Site is underlain by the Botella soil component, which is characterized with a soil surface type of clay loam with moderate infiltration rates.

6.3 Surface Water

Arcadis did not observe surface water features on the Site other than storm drains within the parking lot. Canoas Creek is located west of and adjacent to the Site.

6.4 Hydrogeology

Information regarding groundwater in the site vicinity was obtained from the EDR Radius Report. Seven wells were identified within 1 mile of the site. The depth to groundwater in the wells was not reported. Based on the proximity of the Site to Canoas Creek, shallow groundwater is presumed be located less than 20 feet below ground surface in the immediate Site vicinity. Based on topography, groundwater is inferred to flow to the north to north-northwest; however, a hydrogeologic investigation would be required to make a more definitive determination of the localized groundwater flow direction at the Site.

6.5 Flood Zones

According to the EDR report, the Site is not located within a 100-year or 500-year flood zone.

7 SITE RECONNAISSANCE

On April 5, 2018, Mr. Ethan Hennessey, a representative of Arcadis, performed a reconnaissance of the Site to observe general conditions and indications of the possible releases of hazardous chemicals or petroleum products to the Site. A walk-over reconnaissance was conducted to identify visible evidence of RECs. Mr. Hennessey was unaccompanied during the Site reconnaissance. Photographs taken during the Site reconnaissance are included in **Appendix A**.

7.1 Methodology and Limiting Conditions

The methodology for the Site visit included walking and observing the entire Site. The weather was partly cloudy with a temperature of approximately 70 degrees. Arcadis' representative was granted full access to the Site.

7.2 General Site Conditions

7.2.1 Site Observations

The irregularly-shaped, 7.425-acre Site is developed with an asphalt-paved parking lot and transit center (bus stop and auto parking). Except for covered seating at the bus stops, no structures are present on the Site. The Site is partially enclosed with a chain-link fence. Approximately 12 storm water catch basins were observed in the parking areas. Two concrete storm water swales and two associated catch basins were observed near the northern property boundary. Trees and landscaped areas are located within parking islands and along the edges of the parking areas. A temporary Goodwill collection station was observed in the southwest corner of the Site.

7.2.2 Hazardous Substances and Petroleum Products in Connection with Identified Uses

No hazardous substances or petroleum products were observed at the Site.

7.2.3 Storage Tanks

No ASTs were observed at the Site. No evidence of USTs, such as dispensers, pipes, or vent lines, was observed at the Site.

7.2.4 Odors

No odors that would indicate an environmental concern were noted at the Site.

7.2.5 Pools of Liquid

No readily visible standing surface water, pools, or sumps containing liquids likely to be hazardous substances or petroleum products were identified during this assessment.

7.2.6 Drums

No drums were observed on the Site.

7.2.7 Hazardous Substances and Petroleum Product Containers (Not Necessarily in Connection with Identified Uses)

No hazardous substances or petroleum product containers were observed on the Site.

7.2.8 Unidentified Substance Containers

No opened or damaged containers with unidentified contents suspected of being hazardous substances or petroleum products were observed on the Site.

7.2.9 PCBs

No electrical or hydraulic equipment known to contain polychlorinated biphenyls (PCBs) or likely to contain PCBs was identified onsite during this assessment.

7.2.10 Pits, Ponds, or Lagoons

During the site visit, Arcadis' representative looked for pits, ponds, or lagoons on the Site. Arcadis' representative also looked for pits, ponds, and lagoons on adjoining properties to the extent that such features could be visually and/ or physically observed from the Site or identified in the interviews or records review. Canoas Creek is directly adjacent to the western Site boundary. No apparent sheen or other obvious indication of contamination was observed. No other such features were identified on or near the Site.

7.2.11 Stained Soil or Pavement

During the Site visit, Arcadis' representative did not observe areas of stained soil or pavement.

7.2.12 Stressed Vegetation

During the site visit, Arcadis' representative looked for areas of stressed vegetation (from other than insufficient water). No areas of stressed vegetation were observed during this assessment.

7.2.13 Solid Waste

During the Site visit, Arcadis looked for areas that were apparently filled or graded by non-natural causes (or filled with material of unknown origin) that suggest the presence of trash construction debris, demolition debris, or other solid waste disposal, or mounds or depressions suggesting trash or other solid waste disposal. No such areas were observed.

7.2.14 Wastewater

During the Site visit, Arcadis looked for wastewater or other liquids (including storm water) or discharges into a drain, ditch, underground injection system, or stream on or adjacent to the Site. There is no process wastewater discharged on site.

7.2.15 Wells

During the site visit, Arcadis looked for wells, including dry wells, irrigation wells, injection wells, monitoring wells, abandoned wells, oil wells, or other wells. No wells were identified onsite.

7.2.16 Septic Systems

During the site visit, no septic systems or cesspools were observed onsite.

7.2.17 Heating / Cooling

The Site is a parking lot. No heating and cooling systems were identified on the Site. Electricity is provided to the Site by PG&E.

7.2.18 Stains or Corrosion

Arcadis did not observe any areas of staining or corrosion during this Site assessment.

7.2.19 Drains or Sumps

Approximately 12 storm water catch basins were observed in the parking areas. Two concrete storm water swales and two associated catch basins were observed near the northern property boundary. No indications of spills or staining were observed in or near the catch basins.

8 INTERVIEWS

8.1 Interview with Site Contact

Arcadis interviewed Mr. Dan Pornel, Senior Environmental Engineer with VTA, on April 11, 2018, regarding the Site. Mr. Pornel has been familiar with the Site since its initial development in the 1980s. According to Mr. Pornel, he is not aware of any environmental concerns associated with the Site. He reported that the only dumping at the Site is refuse left behind by users of the transit station and passersby. He is not aware of any uncontrolled fill material on the Site; however, clean structural fill was imported to the adjacent property north of the Site during the construction of the adjacent freeway.

9 FINDINGS AND CONCLUSIONS

Arcadis has performed a Phase I ESA in accordance with the ASTM International E1527-13 Standard Practice for Site Assessments: Phase I Environmental Site Assessment Process. Limitations or deviations from this practice are described in Section 1.4 of this report. The findings identified by Arcadis are summarized below and discussed in greater detail in the body of the report.

9.1 Recognized Environmental Conditions

No RECs were identified in connection with the Site.

9.2 Controlled Recognized Environmental Conditions

No CRECs were identified in connection with the Site.

9.3 Historical Recognized Environmental Conditions

No HRECs were identified in connection with the Site.

9.4 De Minimis Conditions

No de minimis conditions were identified in connection with the Site.

9.5 Conclusions

Arcadis has performed a Phase I ESA of the Site in conformance with the scope and limitations of ASTM Practice E1527-13 for Phase I ESAs. This assessment has identified no evidence of RECs in connection with the Site.

PHASE I ENVIRONMENTAL SITE ASSESSMENT REPORT

10 DATA GAPS

No significant data gaps were identified during this assessment. Pertinent data, if any, obtained by VTA following the issuance of this report should be reviewed by an environmental professional and an addendum should be prepared to present an evaluation of the data and any changes to the conclusions of this report, as warranted by the data.

11 ENVIRONMENTAL PROFESSIONALS STATEMENT

The environmental assessment described herein was conducted by the undersigned employee of Arcadis. Arcadis' assessment consisted solely of the activities described in the Introduction of this Report, and in accordance with the ASTM E1527-13 guidelines for Phase I Environmental Site Assessments signed prior to initiation of the assessment, as applicable.

We declare that, to the best of our professional knowledge and belief, we meet the definition of environmental professional as defined in §312.10 of 40 Code of Federal Regulations (CFR) 312, and we have the specific qualifications based on education, training, and experience to assess a property of the nature, history, and setting of the Subject Property. We have developed and performed all appropriate inquiries in conformance with the standards and practices set forth in 40 CFR Part 312. *

Report Prepared By:

April 18, 2018

Date

Project Environmental Scientist

Report Reviewed By:

Ethan Hennessey

April 18, 2018

Janet Holtz Date

Principal Environmental Scientist

^{*}A professional engineer's, geologist's or environmental professional's certification of conditions comprises a declaration of his or her professional judgment. It does not constitute a warranty or guarantee, expressed or implied, nor does it relieve any other party of its responsibility to abide by contract documents, applicable codes, standards, regulations, and ordinances.

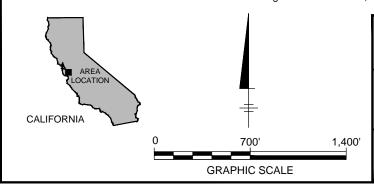
12 REFERENCES

- ASTM International. 2013. Standard Practice for Environmental Site Assessments: Phase I Environmental Site Assessment Process, Designation E1527-13.
- Environmental Data Resources, Inc. (EDR). EDR Radius Map Report[™] with GeoCheck®. Inquiry 5231530.2s. March 22, 2018.
- EDR. The EDR Aerial Photo Decade Package. Inquiry 5231530.10. March 22, 2018.
- EDR. The EDR-City Directory Abstract. Inquiry 5231530.6. March 22, 2018.
- EDR. EDR Historical Topo Map Report with QuadMatchTM. Inquiry 5231530. 4. March 22, 2108.
- EDR. Certified Sanborn® Map Report. Inquiry 5231530.3. March 22, 2018.
- Pornel, Dan. Telephone interview between Mr. Dan Pornel, VTA, and Ethan Hennessey, Arcadis. April 10, 2018.

FIGURES



MAP SOURCE: Google Earth Pro 2017, Lat 37.251387, Long -121.840843



DB: E. MURESAN PIC: 360 Docs\Santa Clara Val

CITY: IRVINE, CA

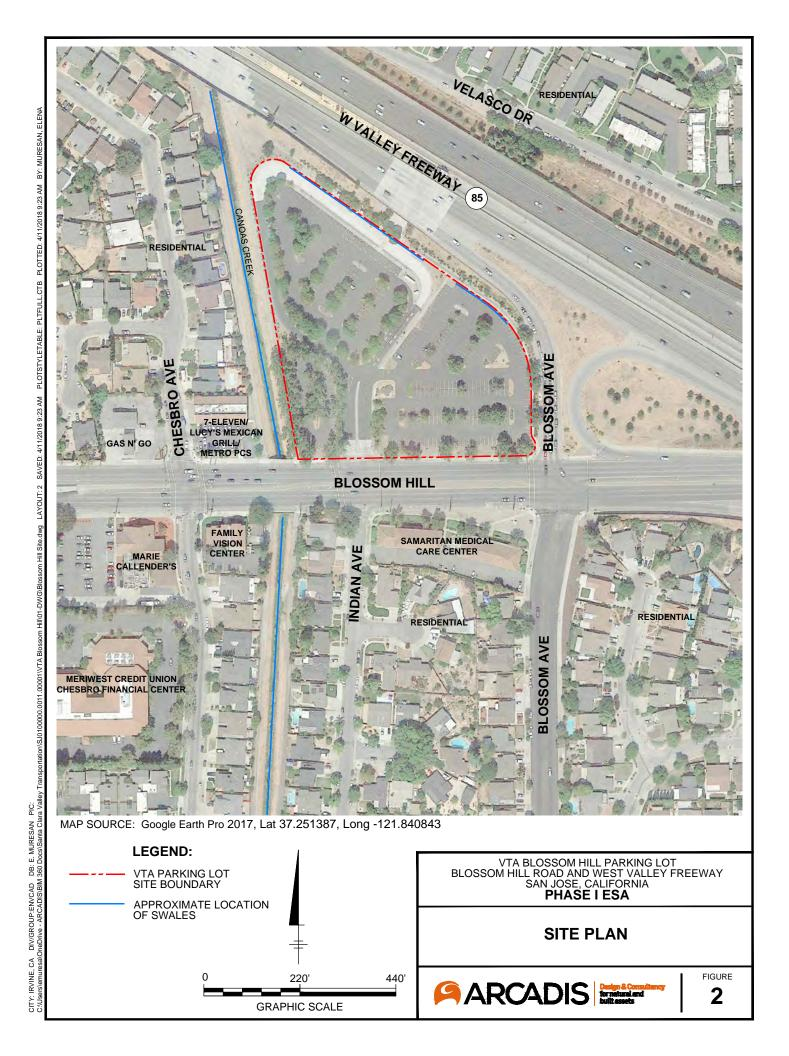
VTA BLOSSOM HILL PARKING LOT BLOSSOM HILL ROAD AND WEST VALLEY FREEWAY SAN JOSE, CALIFORNIA PHASE I ESA

SITE LOCATION MAP



FIGURE

1



APPENDIX A

Site Photographs

PHOTOGRAPH LOG

ARCADIS Design & Consultancy for natural and built assets

VTA – Blossom Hill Parking Lot San Jose, California



Photograph: 1

Description:

General view of the Site, facing west. Note catch basin.

Location:

Blossom Hill Road and West Valley Freeway San Jose, California

Photograph taken by:

Ethan Hennessey

Date: 4/5/2018



Photograph: 2

Description:

General view of the Site, facing east.

Location:

Blossom Hill Road and West Valley Freeway San Jose, California

Photograph taken by:

Ethan Hennessey

Date: 4/5/2018

ARCADIS Design & Consultancy for natural and built assets

VTA – Blossom Hill Parking Lot San Jose, California



Photograph: 3

Description:

Southwest corner of parking lot, facing south, including temporary Goodwill collection station.

Location:

Blossom Hill Road and West Valley Freeway San Jose, California

Photograph taken by:

Ethan Hennessey

Date: 4/5/2018



Photograph: 4

Description:

Concrete swale at north Site boundary.

Location:

Blossom Hill Road and West Valley Freeway San Jose, California

Photograph taken by:

Ethan Hennessey

Date: 4/5/2018

ARCADIS Design & Consultancy for natural and built assets

VTA – Blossom Hill Parking Lot San Jose, California



Photograph: 5

Description:

Catch basin associated with concrete swale.

Location:

Blossom Hill Road and West Valley Freeway San Jose, California

Photograph taken by:

Ethan Hennessey

Date: 4/5/2018



Photograph: 6

Description:

Entry to Blossom Hill Light Rail Station.

Location:

Blossom Hill Road and West Valley Freeway San Jose, California

Photograph taken by:

Ethan Hennessey

Date: 4/5/2018

ARCADIS Design & Consultancy for natural and built assets

VTA – Blossom Hill Parking Lot San Jose, California



Photograph: 7

Description:

Adjacent residential properties, facing west.

Location:

Blossom Hill Road and West Valley Freeway San Jose, California

Photograph taken by:

Ethan Hennessey

Date: 4/5/2018



Photograph: 8

Description:

Offsite Canoas Creek, facing north.

Location:

Blossom Hill Road and West Valley Freeway San Jose, California

Photograph taken by:

Ethan Hennessey

Date: 4/5/2018

ARCADIS Design & Consultancy for natural and built assets

VTA – Blossom Hill Parking Lot San Jose, California



Photograph: 9

Description:

West-adjacent commercial property, facing northwest.

Location:

Blossom Hill Road and West Valley Freeway San Jose, California

Photograph taken by:

Ethan Hennessey

Date: 4/5/2018



Photograph: 10

Description:

Adjacent commercial property, facing south.

Location:

Blossom Hill Road and West Valley Freeway San Jose, California

Photograph taken by:

Ethan Hennessey

Date: 4/5/2018

ARCADIS Design & Consultancy for natural and built assets

VTA – Blossom Hill Parking Lot San Jose, California



Photograph: 11

Description:

Adjacent property, facing east.

Location:

Blossom Hill Road and West Valley Freeway San Jose, California

Photograph taken by:

Ethan Hennessey

Date: 4/5/2018



Photograph: 12

Description:

North adjacent property, facing northwest.

Location:

Blossom Hill Road and West Valley Freeway San Jose, California

Photograph taken by:

Ethan Hennessey

Date: 4/5/2018

APPENDIX B

User Questionnaire

User Questionnaire Required by ASTM Standard E1527-13



Site Name and Address: Blossom Hill Park & Ride: Blossom Hill Road @ Canoas Creek, San Jose, CA; APN: 464-22-032 (1.) Environmental cleanup liens that are filed or recorded against the site (40 CFR 312.25). Did a review of land title records (or judicial records where appropriate) identify any environmental cleanup liens that are filed or recorded against the property under federal, tribal, state or local law? Yes (2.) Activity and land use limitations that are in place on the site or that have been filed or recorded in a registry (40 CFR 312.2(a)(1)(v) and (vi)). Did a review of land title records (or judicial records where appropriate) identify any AULs, such as engineering controls, land use restrictions or institutional controls that are in place at the property and/or have been filed or recorded in a registry under federal, tribal, state or local law? Yes No ✓ (3.) Specialized knowledge or experience of the person seeking to qualify for the LLP (40 CFR 312.28). Do you have any specialized knowledge or experience related to the property or nearby properties? For example, are you involved in the same line of business as the current or former occupants of the property or an adjoining property so that you would have specialized knowledge of the chemicals and processes used by this type of business? Yes No I ✓ (4.) Relationship of the purchase price to the fair market value of the property if it were not contaminated (40) CFR 312.29). Does the purchase price being paid for this reasonably reflect the fair market value of the property? If you conclude that there is a difference, have you considered whether the lower purchase price is because contamination is known or believed to be present at the *property*? Yes No (5.) Commonly known or reasonably ascertainable information about the property (40 CFR 312.30). Are you aware of commonly known or reasonably ascertainable information about the property that would help the environmental professional to identify conditions indicative of releases or threatened releases? For example, (a.) Do you know the past uses of the property? (b.) Do you know of specific chemicals that are present or once were present at the property? Yes (c.) Do you know of spills or other chemical releases that have taken place at the property? Yes No ✓ (d.) Do you know of any environmental cleanups that have taken place at the property? Yes (6.) The degree of obviousness of the presence of likely presence of contamination at the property, and the ability to detect the contamination by appropriate investigation (40 CFR 312.31). Based on your knowledge and experience related to the *property* are there any *obvious* indicators that point to the presence or likely presence of contamination at the property? Yes No ✓ Josselyn Jacobson Josselyn Jacobson 3/27/2018 Printed Name Signature Date

If you answered yes to any question above, please provide explanation on separate sheet.

APPENDIX C Historical Research Documentation

Blossom Hill Blossom Hill Road/85 Freeway San Jose, CA 95123

Inquiry Number: 5231530.3

March 22, 2018

Certified Sanborn® Map Report



6 Armstrong Road, 4th floor Shelton, CT 06484 Toll Free: 800.352.0050 www.edrnet.com

Certified Sanborn® Map Report

03/22/18

Site Name: Client Name:

Blossom Hill ARCADIS U.S., Inc.
Blossom Hill Road/85 Freeway 320 Commerce Suite 200
San Jose, CA 95123 Irvine, CA 92602-0000
EDR Inquiry # 5231530.3 Contact: Ethan Hennessey



The Sanborn Library has been searched by EDR and maps covering the target property location as provided by ARCADIS U.S., Inc. were identified for the years listed below. The Sanborn Library is the largest, most complete collection of fire insurance maps. The collection includes maps from Sanborn, Bromley, Perris & Browne, Hopkins, Barlow, and others. Only Environmental Data Resources Inc. (EDR) is authorized to grant rights for commercial reproduction of maps by the Sanborn Library LLC, the copyright holder for the collection. Results can be authenticated by visiting www.edrnet.com/sanborn.

The Sanborn Library is continually enhanced with newly identified map archives. This report accesses all maps in the collection as of the day this report was generated.

Certified Sanborn Results:

Certification # 9AE3-42EE-A357

PO# NA

Project SCVTA - Blossom

UNMAPPED PROPERTY

This report certifies that the complete holdings of the Sanborn Library, LLC collection have been searched based on client supplied target property information, and fire insurance maps covering the target property were not found.



Sanborn® Library search results

Certification #: 9AE3-42EE-A357

The Sanborn Library includes more than 1.2 million fire insurance maps from Sanborn, Bromley, Perris & Browne, Hopkins, Barlow and others which track historical property usage in approximately 12,000 American cities and towns. Collections searched:

✓ Library of Congress

University Publications of America

EDR Private Collection

The Sanborn Library LLC Since 1866™

Limited Permission To Make Copies

ARCADIS U.S., Inc. (the client) is permitted to make up to FIVE photocopies of this Sanborn Map transmittal and each fire insurance map accompanying this report solely for the limited use of its customer. No one other than the client is authorized to make copies. Upon request made directly to an EDR Account Executive, the client may be permitted to make a limited number of additional photocopies. This permission is conditioned upon compliance by the client, its customer and their agents with EDR's copyright policy; a copy of which is available upon request.

Disclaimer - Copyright and Trademark Notice

This Report contains certain information obtained from a variety of public and other sources reasonably available to Environmental Data Resources, Inc. It cannot be concluded from this Report that coverage information for the target and surrounding properties does not exist from other sources. NO WARRANTY EXPRESSED OR IMPLIED, IS MADE WHATSOEVER IN CONNECTION WITH THIS REPORT. ENVIRONMENTAL DATA RESOURCES, INC. SPECIFICALLY DISCLAIMS THE MAKING OF ANY SUCH WARRANTIES, INCLUDING WITHOUT LIMITATION, MERCHANTABILITY OR FITNESS FOR A PARTICULAR USE OR PURPOSE. ALL RISK IS ASSUMED BY THE USER. IN NO EVENT SHALL ENVIRONMENTAL DATA RESOURCES, INC. BE LIABLE TO ANYONE, WHETHER ARISING OUT OF ERRORS OR OMISSIONS, NEGLIGENCE, ACCIDENT OR ANY OTHER CAUSE, FOR ANY LOSS OF DAMAGE, INCLUDING, WITHOUT LIMITATION, SPECIAL, INCIDENTAL, CONSEQUENTIAL, OR EXEMPLARY DAMAGES. ANY LIABILITY ON THE PART OF ENVIRONMENTAL DATA RESOURCES, INC. IS STRICTLY LIMITED TO A REFUND OF THE AMOUNT PAID FOR THIS REPORT. Purchaser accepts this Report "AS IS". Any analyses, estimates, ratings, environmental risk levels or risk codes provided in this Report are provided for illustrative purposes only, and are not intended to provide, nor should they be interpreted as providing any facts regarding, or prediction or forecast of, any environmental risk for any property. Only a Phase I Environmental Site Assessment performed by an environmental professional can provide information regarding the environmental risk for any property. Additionally, the information provided in this Report is not to be construed as legal advice.

Copyright 2018 by Environmental Data Resources, Inc. All rights reserved. Reproduction in any media or format, in whole or in part, of any report or map of Environmental Data Resources, Inc., or its affiliates, is prohibited without prior written permission.

EDR and its logos (including Sanborn and Sanborn Map) are trademarks of Environmental Data Resources, Inc. or its affiliates. All other trademarks used herein are the property of their respective owners.

Blossom Hill Blossom Hill Road/85 Freeway San Jose, CA 95123

Inquiry Number: 5231530.4

March 22, 2018

EDR Historical Topo Map Report

with QuadMatch™



EDR Historical Topo Map Report

03/22/18

Site Name: Client Name:

Blossom Hill Blossom Hill Road/85 Freeway San Jose, CA 95123

EDR Inquiry # 5231530.4

1943

ARCADIS U.S., Inc. 320 Commerce Suite 200 Irvine, CA 92602-0000 Contact: Ethan Hennessey



EDR Topographic Map Library has been searched by EDR and maps covering the target property location as provided by ARCADIS U.S., Inc. were identified for the years listed below. EDR's Historical Topo Map Report is designed to assist professionals in evaluating potential liability on a target property resulting from past activities. EDRs Historical Topo Map Report includes a search of a collection of public and private color historical topographic maps, dating back to the late 1800s.

Search Results:		Coordinates:	Coordinates:		
P.O.#	NA	Latitude:	37.251695 37° 15' 6" North		
Project:	SCVTA - Blossom	Longitude:	-121.840992 -121° 50' 28" West		
•		UTM Zone:	Zone 10 North		
		UTM X Meters:	602784.96		
		UTM Y Meters:	4123423.64		
		Elevation:	159.00' above sea level		
Maps Provid	ded:				
2012	1940				
1980	1919				
1973	1916				
1968	1899				
1961	1897				
1953	1889				
1947					

Disclaimer - Copyright and Trademark Notice

This Report contains certain information obtained from a variety of public and other sources reasonably available to Environmental Data Resources, Inc. It cannot be concluded from this Report that coverage information for the target and surrounding properties does not exist from other sources. NO WARRANTY EXPRESSED OR IMPLIED, IS MADE WHATSOEVER IN CONNECTION WITH THIS REPORT. ENVIRONMENTAL DATA RESOURCES, INC. SPECIFICALLY DISCLAIMS THE MAKING OF ANY SUCH WARRANTIES, INCLUDING WITHOUT LIMITATION, MERCHANTABILITY OR FITNESS FOR A PARTICULAR USE OR PURPOSE. ALL RISK IS ASSUMED BY THE USER. IN NO EVENT SHALL ENVIRONMENTAL DATA RESOURCES, INC. BE LIABLE TO ANYONE, WHETHER ARISING OUT OF ERRORS OR OMISSIONS, NEGLIGENCE, ACCIDENT OR ANY OTHER CAUSE, FOR ANY LOSS OF DAMAGE, INCLUDING, WITHOUT LIMITATION, SPECIAL, INCIDENTAL, CONSEQUENTIAL, OR EXEMPLARY DAMAGES. ANY LIABILITY ON THE PART OF ENVIRONMENTAL DATA RESOURCES, INC. IS STRICTLY LIMITED TO A REFUND OF THE AMOUNT PAID FOR THIS REPORT. Purchaser accepts this Report "AS IS". Any analyses, estimates, ratings, environmental risk levels or risk codes provided in this Report are provided for illustrative purposes only, and are not intended to provide, nor should they be interpreted as providing any facts regarding, or prediction or forecast of, any environmental risk for any property. Only a Phase I Environmental Site Assessment performed by an environmental professional can provide information regarding the environmental risk for any property. Additionally, the information provided in this Report is not to be construed as legal advice.

Copyright 2018 by Environmental Data Resources, Inc. All rights reserved. Reproduction in any media or format, in whole or in part, of any report or map of Environmental Data Resources, Inc., or its affiliates, is prohibited without prior written permission.

EDR and its logos (including Sanborn and Sanborn Map) are trademarks of Environmental Data Resources, Inc. or its affiliates. All other trademarks used herein are the property of their respective owners.

This EDR Topo Map Report is based upon the following USGS topographic map sheets.

2012 Source Sheets



Santa Teresa Hills 2012 7.5-minute, 24000



San Jose East 2012 7.5-minute, 24000

1980 Source Sheets



Santa Teresa Hills 1980 7.5-minute, 24000 Aerial Photo Revised 1978



San Jose East 1980 7.5-minute, 24000 Aerial Photo Revised 1978

1973 Source Sheets



San Jose East 1973 7.5-minute, 24000 Aerial Photo Revised 1973



Santa Teresa Hills 1968 7.5-minute, 24000 Aerial Photo Revised 1968



San Jose East 1968 7.5-minute, 24000 Aerial Photo Revised 1968

This EDR Topo Map Report is based upon the following USGS topographic map sheets.

1961 Source Sheets



San Jose East 1961 7.5-minute, 24000 Aerial Photo Revised 1960

1953 Source Sheets



Santa Teresa Hills 1953 7.5-minute, 24000 Aerial Photo Revised 1948



San Jose East 1953 7.5-minute, 24000 Aerial Photo Revised 1948

1947 Source Sheets



LOS GATOS 1947 15-minute, 50000



Los Gatos 1943 15-minute, 62500 Aerial Photo Revised 1937

This EDR Topo Map Report is based upon the following USGS topographic map sheets.

1940 Source Sheets



Los Gatos 1940 15-minute, 62500 Aerial Photo Revised 1937

1919 Source Sheets



New Almaden 1919 15-minute, 62500



Los Gatos 1919 15-minute, 62500

1916 Source Sheets



New Almaden 1916 15-minute, 48000



San Jose 1899 15-minute, 62500

This EDR Topo Map Report is based upon the following USGS topographic map sheets.

1897 Source Sheets

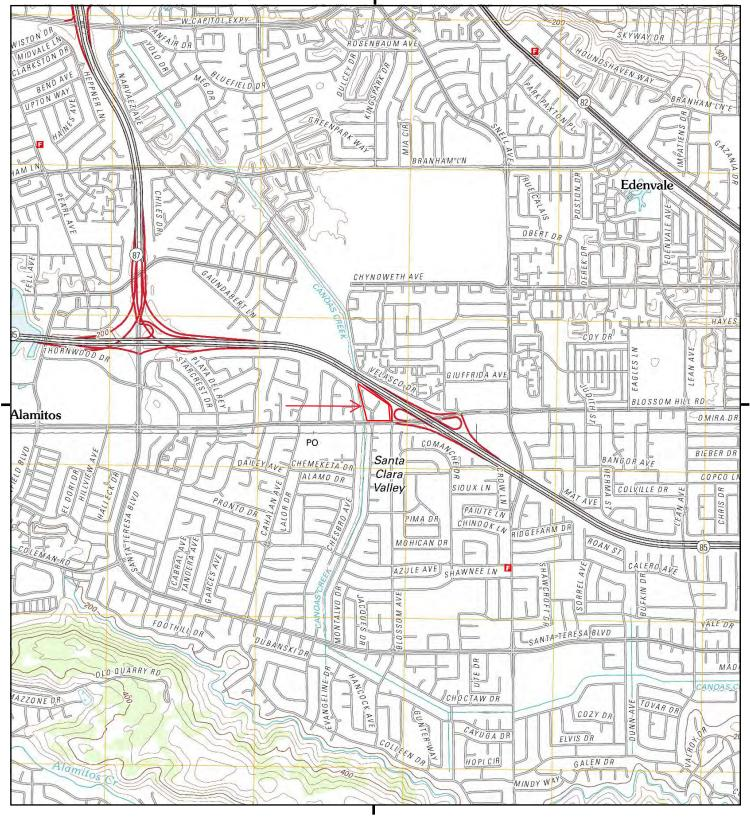


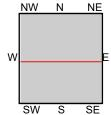
San Jose 1897 15-minute, 62500



San Jose 1889 15-minute, 62500







TP, San Jose East, 2012, 7.5-minute S, Santa Teresa Hills, 2012, 7.5-minute

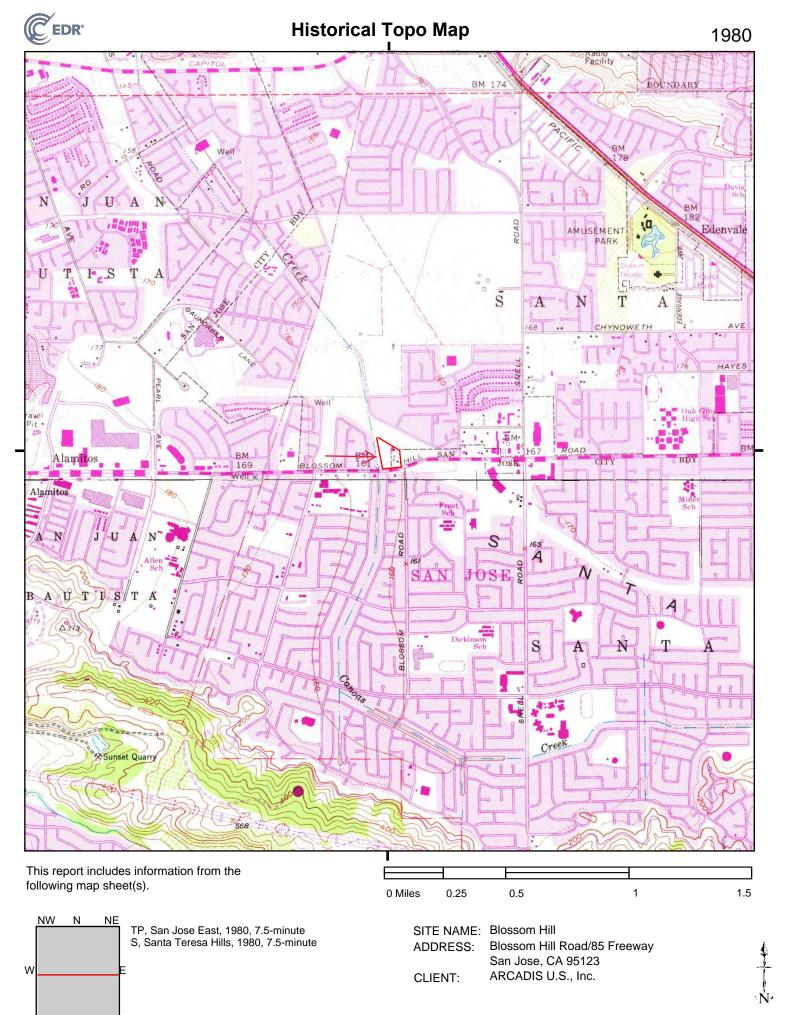
0 Miles 0.25 0.5 1 1.5

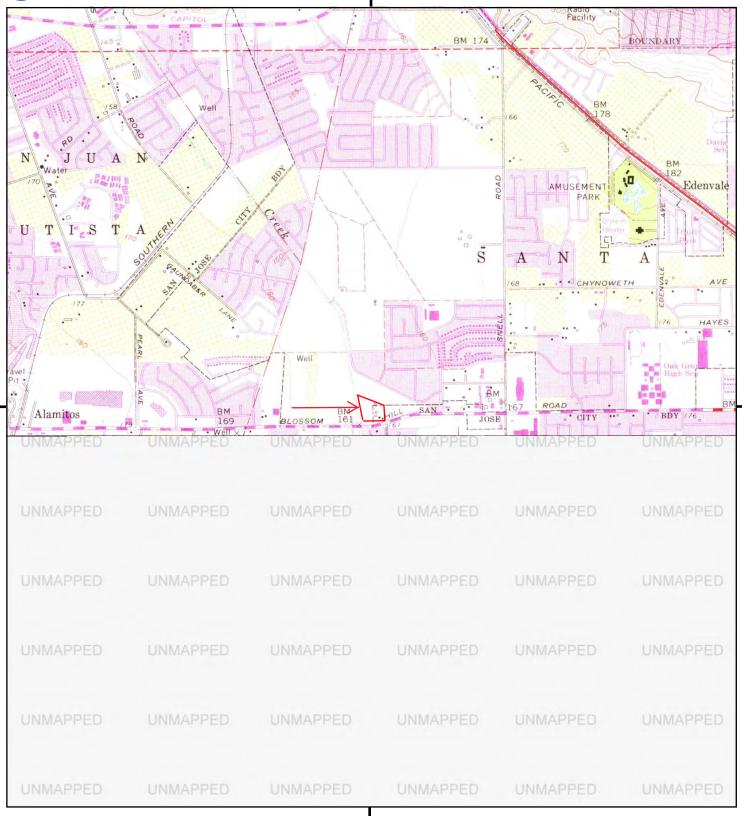
SITE NAME: Blossom Hill

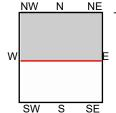
ADDRESS: Blossom Hill Road/85 Freeway

San Jose, CA 95123









TP, San Jose East, 1973, 7.5-minute



SITE NAME: Blossom Hill

ADDRESS: Blossom Hill Road/85 Freeway

San Jose, CA 95123



0 Miles

0.25

TP, San Jose East, 1968, 7.5-minute S, Santa Teresa Hills, 1968, 7.5-minute W

following map sheet(s).

0.5 SITE NAME: Blossom Hill

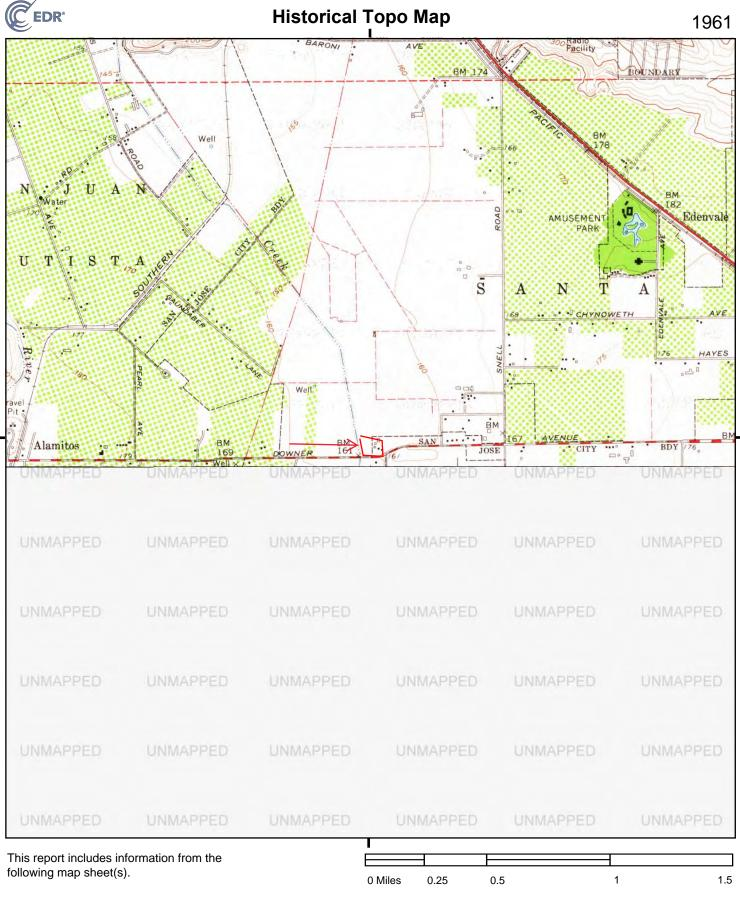
Blossom Hill Road/85 Freeway ADDRESS:

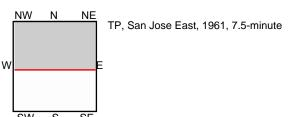
San Jose, CA 95123

ARCADIS U.S., Inc. CLIENT:

page 10

1.5

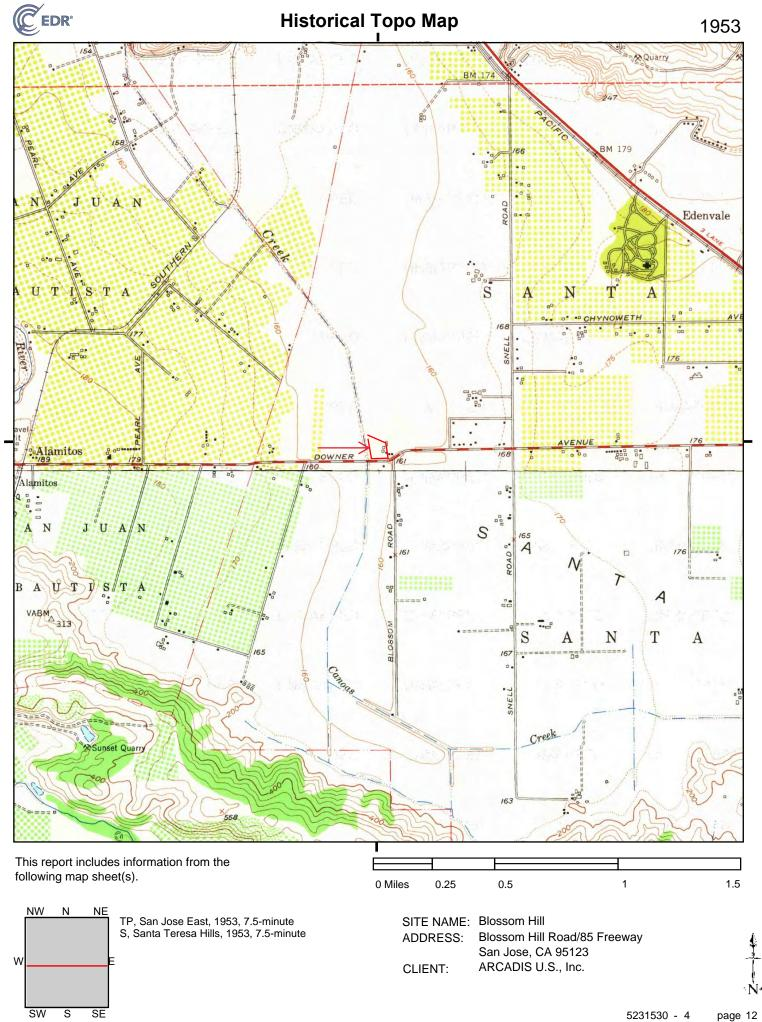




SITE NAME: Blossom Hill

ADDRESS: Blossom Hill Road/85 Freeway

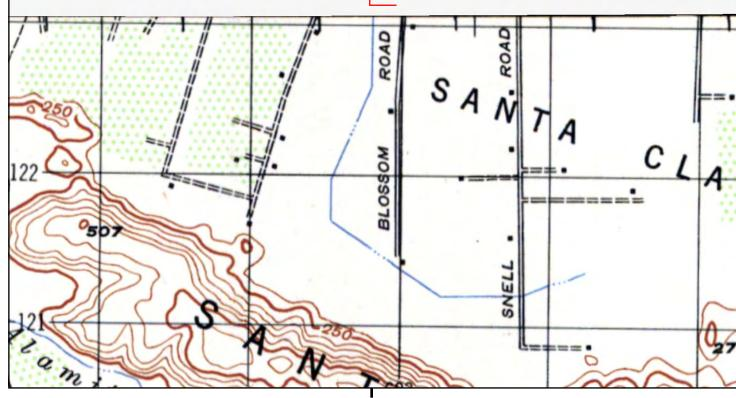
San Jose, CA 95123





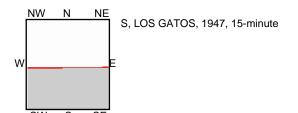
Historical Topo Map

UNMAPPED	UNMAPPED	UNMAPPED	UNMAPPED	UNMAPPED	UNMAPPED
UNMAPPED	UNMAPPED	UNMAPPED	UNMAPPED	UNMAPPED	UNMAPPED
UNMAPPED	UNMAPPED	UNMAPPED	UNMAPPED	UNMAPPED	UNMAPPED
UNMAPPED	UNMAPPED	UNMAPPED	UNMAPPED	UNMAPPED	UNMAPPED
UNMAPPED	UNMAPPED	UNMAPPED	UNMAPPED	UNMAPPED	UNMAPPED
UNMAPPED	UNMAPPED	UNMAPPED	UNMAPPED	UNMAPPED	UNMAPPED
			_]		



0 Miles

This report includes information from the following map sheet(s).



SITE NAME: Blossom Hill

0.25

ADDRESS: Blossom Hill Road/85 Freeway

San Jose, CA 95123

CLIENT: ARCADIS U.S., Inc.

0.5

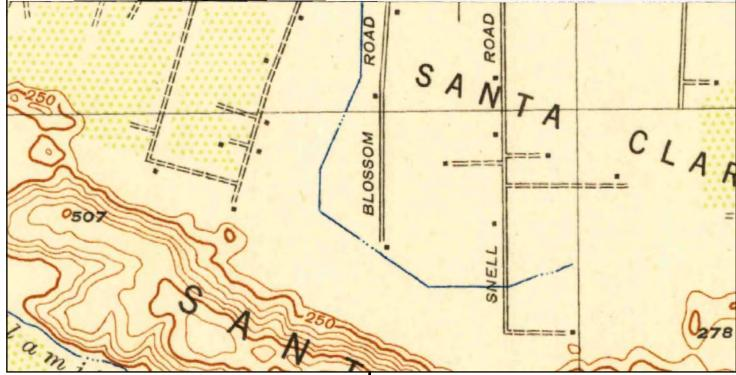


1.5



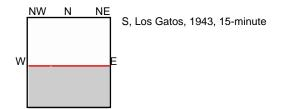
Historical Topo Map

		ı	•		1340
UNMAPPED	UNMAPPED	UNMAPPED	UNMAPPED	UNMAPPED	UNMAPPED
UNMAPPED	UNMAPPED	UNMAPPED	UNMAPPED	UNMAPPED	UNMAPPED
UNMAPPED	UNMAPPED	UNMAPPED	UNMAPPED	UNMAPPED	UNMAPPED
UNMAPPED	UNMAPPED	UNMAPPED	UNMAPPED	UNMAPPED	UNMAPPED
UNMAPPED	UNMAPPED	UNMAPPED	UNMAPPED	UNMAPPED	UNMAPPED
UNMAPPED	UNMAPPED	UNMAPPED	UNMAPPED	UNMAPPED	UNMAPPED
11	# #	//-			



0 Miles

This report includes information from the following map sheet(s).



SITE NAME: Blossom Hill

0.25

ADDRESS: Blossom Hill Road/85 Freeway

San Jose, CA 95123

CLIENT: ARCADIS U.S., Inc.

0.5



page 14

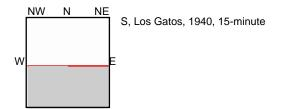
1.5



Historical Tono Man

(C EDR°		Historical T	оро Мар		1940
UNMAPPED	UNMAPPED	UNMAPPED	UNMAPPED	UNMAPPED	UNMAPPED
UNMAPPED	UNMAPPED	UNMAPPED	UNMAPPED	UNMAPPED	UNMAPPED
UNMAPPED	UNMAPPED	UNMAPPED	UNMAPPED	UNMAPPED	UNMAPPED
UNMAPPED	UNMAPPED	UNMAPPED	UNMAPPED	UNMAPPED	UNMAPPED
UNMAPPED	UNMAPPED	UNMAPPED	UNMAPPED	UNMAPPED	UNMAPPED
UNMAPPED	UNMAPPED	UNMAPPED	UNMAPPED	UNMAPPED	UNMAPPED
°507		BLOSSOM ROAD	SAN	TA	CLAR

This report includes information from the following map sheet(s).



0.5 1 1.5 0 Miles 0.25

SITE NAME: Blossom Hill

ADDRESS: Blossom Hill Road/85 Freeway

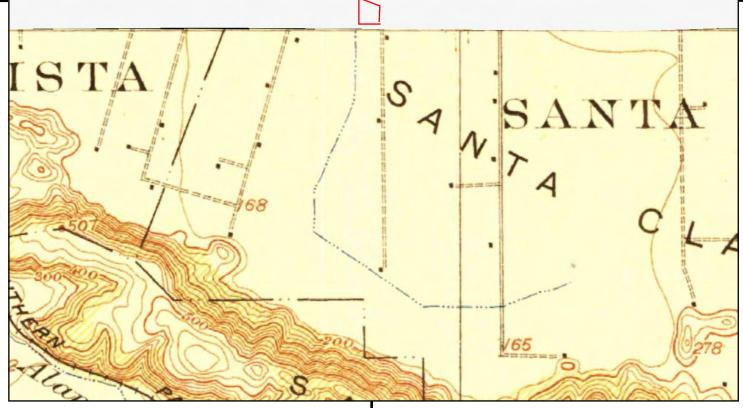
San Jose, CA 95123

ARCADIS U.S., Inc. CLIENT:



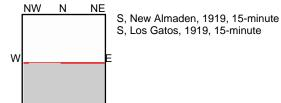


UNMAPPED	UNMAPPED	UNMAPPED	UNMAPPED	UNMAPPED	UNMAPPED
UNMAPPED	UNMAPPED	UNMAPPED	UNMAPPED	UNMAPPED	UNMAPPED
UNMAPPED	UNMAPPED	UNMAPPED	UNMAPPED	UNMAPPED	UNMAPPED
UNMAPPED	UNMAPPED	UNMAPPED	UNMAPPED	UNMAPPED	UNMAPPED
UNMAPPED	UNMAPPED	UNMAPPED	UNMAPPED	UNMAPPED	UNMAPPED
UNMAPPED	UNMAPPED	UNMAPPED	UNMAPPED	UNMAPPED	UNMAPPED



0 Miles

This report includes information from the following map sheet(s).



SITE NAME: Blossom Hill

0.25

ADDRESS: Blossom Hill Road/85 Freeway

San Jose, CA 95123

CLIENT: ARCADIS U.S., Inc.

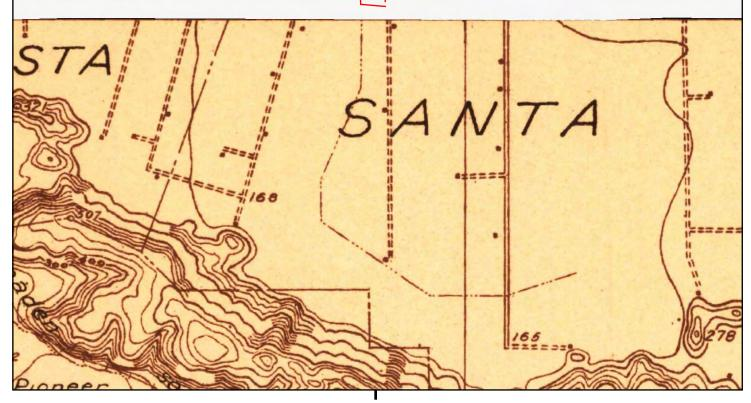
0.5



1.5

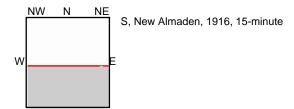


UNMAPPED	UNMAPPED	UNMAPPED	UNMAPPED	UNMAPPED	UNMAPPED
UNMAPPED	UNMAPPED	UNMAPPED	UNMAPPED	UNMAPPED	UNMAPPED
UNMAPPED	UNMAPPED	UNMAPPED	UNMAPPED	UNMAPPED	UNMAPPED
UNMAPPED	UNMAPPED	UNMAPPED	UNMAPPED	UNMAPPED	UNMAPPED
UNMAPPED	UNMAPPED	UNMAPPED	UNMAPPED	UNMAPPED	UNMAPPED
UNMAPPED	UNMAPPED	UNMAPPED	UNMAPPED	UNMAPPED	UNMAPPED



0 Miles

This report includes information from the following map sheet(s).



SITE NAME: Blossom Hill

0.25

ADDRESS: Blossom Hill Road/85 Freeway

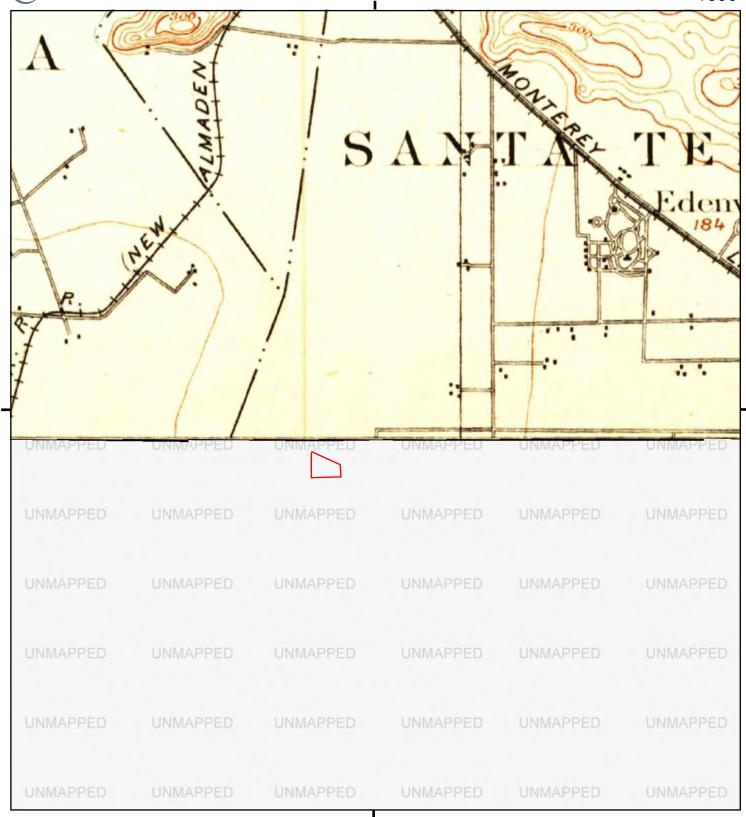
San Jose, CA 95123

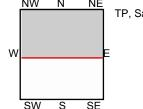
CLIENT: ARCADIS U.S., Inc.

0.5



1.5





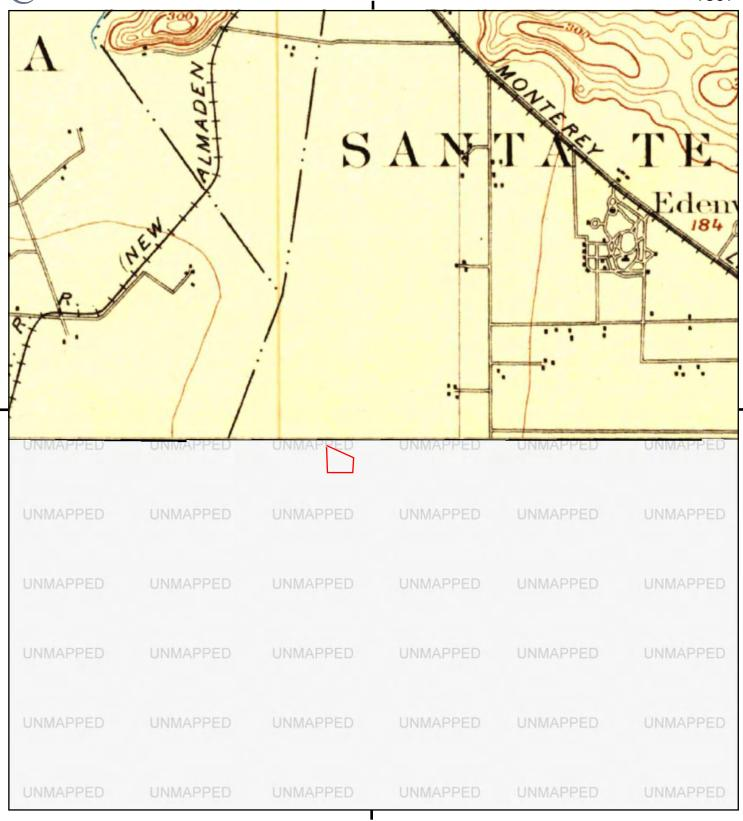
TP, San Jose, 1899, 15-minute

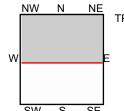
0 Miles 0.25 0.5 1 1.5

SITE NAME: Blossom Hill

ADDRESS: Blossom Hill Road/85 Freeway

San Jose, CA 95123





TP, San Jose, 1897, 15-minute



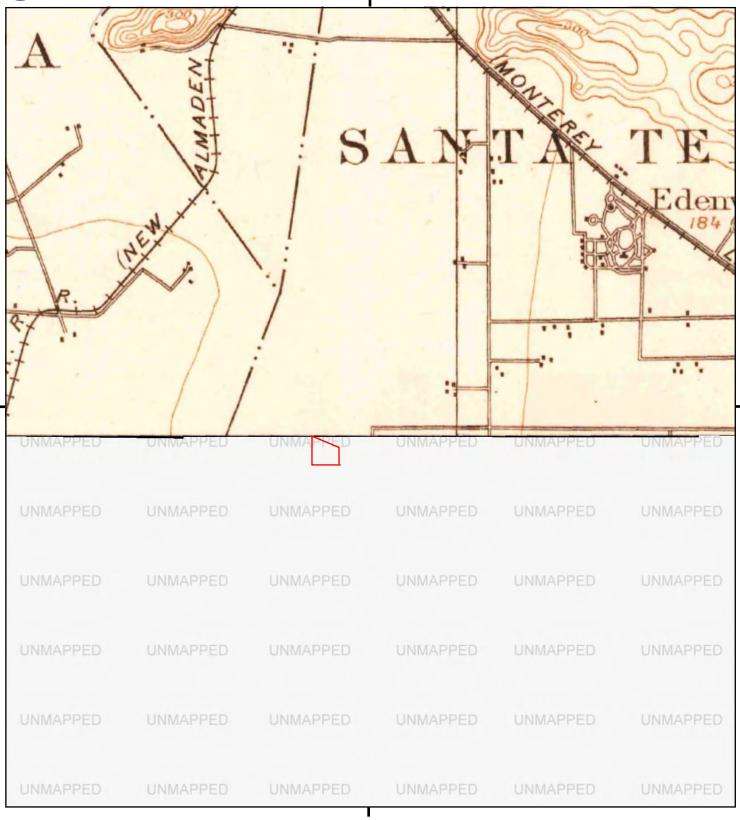
SITE NAME: Blossom Hill

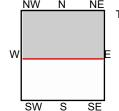
ADDRESS: Blossom Hill Road/85 Freeway

San Jose, CA 95123

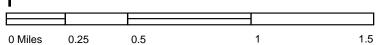








TP, San Jose, 1889, 15-minute



SITE NAME: Blossom Hill

ADDRESS: Blossom Hill Road/85 Freeway

San Jose, CA 95123



Blossom Hill

Blossom Hill Road/85 Freeway San Jose, CA 95123

Inquiry Number: 5231530.10

March 27, 2018

The EDR Aerial Photo Decade Package



EDR Aerial Photo Decade Package

03/27/18

Site Name: Client Name:

Blossom Hill Blossom Hill Road/85 Freeway San Jose, CA 95123 EDR Inquiry # 5231530.10 ARCADIS U.S., Inc. 320 Commerce Suite 200 Irvine, CA 92602-0000 Contact: Ethan Hennessey



Environmental Data Resources, Inc. (EDR) Aerial Photo Decade Package is a screening tool designed to assist environmental professionals in evaluating potential liability on a target property resulting from past activities. EDR's professional researchers provide digitally reproduced historical aerial photographs, and when available, provide one photo per decade.

Search Results:

<u>Year</u>	<u>Scale</u>	<u>Details</u>	Source
2014	1"=500'	Flight Year: 2014	USDA/NAIP
2010	1"=500'	Flight Year: 2010	USDA/NAIP
2006	1"=500'	Flight Year: 2006	USDA/NAIP
1998	1"=500'	Acquisition Date: August 27, 1998	USGS/DOQQ
1982	1"=500'	Flight Date: July 05, 1982	USDA
1974	1"=500'	Flight Date: January 01, 1974	USGS
1968	1"=500'	Flight Date: June 14, 1968	USGS
1963	1"=500'	Flight Date: August 18, 1963	USGS
1956	1"=500'	Flight Date: June 12, 1956	USDA
1950	1"=500'	Flight Date: April 01, 1950	USDA
1948	1"=500'	Flight Date: September 26, 1948	USDA
1939	1"=500'	Flight Date: July 31, 1939	USDA

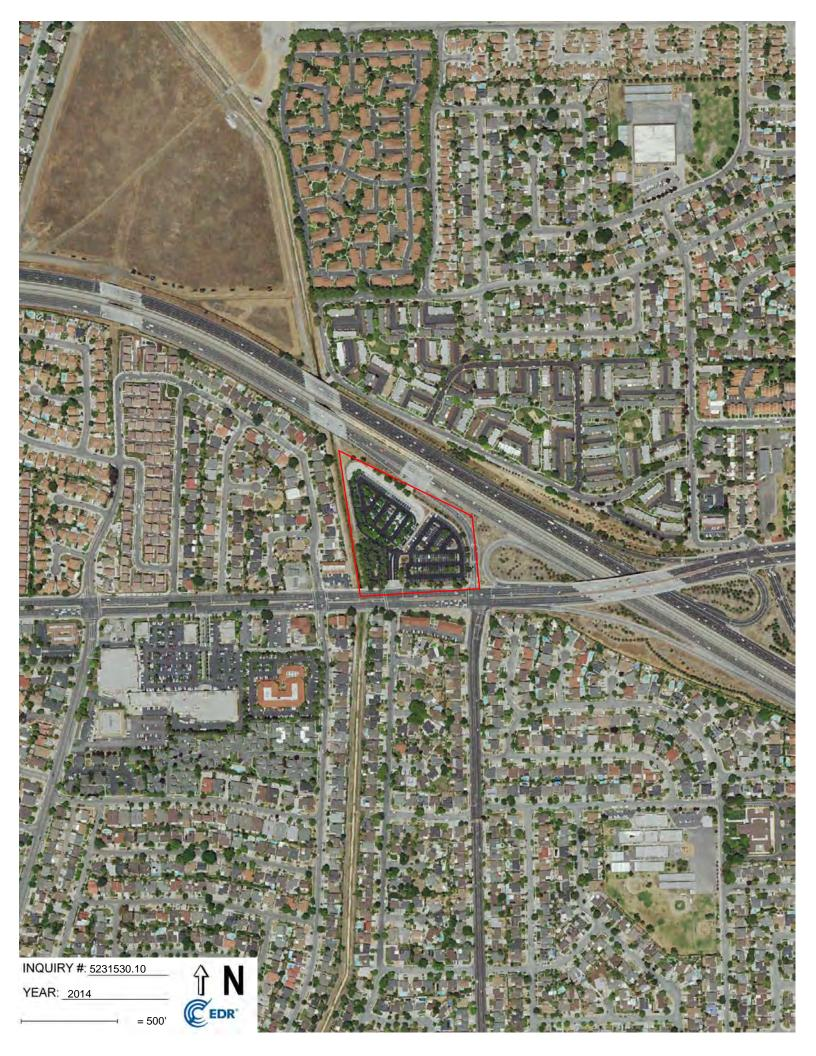
When delivered electronically by EDR, the aerial photo images included with this report are for ONE TIME USE ONLY. Further reproduction of these aerial photo images is prohibited without permission from EDR. For more information contact your EDR Account Executive.


Disclaimer - Copyright and Trademark Notice


This Report contains certain information obtained from a variety of public and other sources reasonably available to Environmental Data Resources, Inc. It cannot be concluded from this Report that coverage information for the target and surrounding properties does not exist from other sources. NO WARRANTY EXPRESSED OR IMPLIED, IS MADE WHATSOEVER IN CONNECTION WITH THIS REPORT. ENVIRONMENTAL DATA RESOURCES, INC. SPECIFICALLY DISCLAIMS THE MAKING OF ANY SUCH WARRANTIES, INCLUDING WITHOUT LIMITATION, MERCHANTABILITY OR FITNESS FOR A PARTICULAR USE OR PURPOSE. ALL RISK IS ASSUMED BY THE USER. IN NO EVENT SHALL ENVIRONMENTAL DATA RESOURCES, INC. BE LIABLE TO ANYONE, WHETHER ARISING OUT OF ERRORS OR OMISSIONS, NEGLIGENCE, ACCIDENT OR ANY OTHER CAUSE, FOR ANY LOSS OF DAMAGE, INCLUDING, WITHOUT LIMITATION, SPECIAL, INCIDENTAL, CONSEQUENTIAL, OR EXEMPLARY DAMAGES. ANY LIABILITY ON THE PART OF ENVIRONMENTAL DATA RESOURCES, INC. IS STRICTLY LIMITED TO A REFUND OF THE AMOUNT PAID FOR THIS REPORT. Purchaser accepts this Report "AS IS". Any analyses, estimates, ratings, environmental risk levels or risk codes provided in this Report are provided for illustrative purposes only, and are not intended to provide, nor should they be interpreted as providing any facts regarding, or prediction or forecast of, any environmental risk for any property. Only a Phase I Environmental Site Assessment performed by an environmental professional can provide information regarding the environmental risk for any property. Additionally, the information provided in this Report is not to be construed as legal advice.

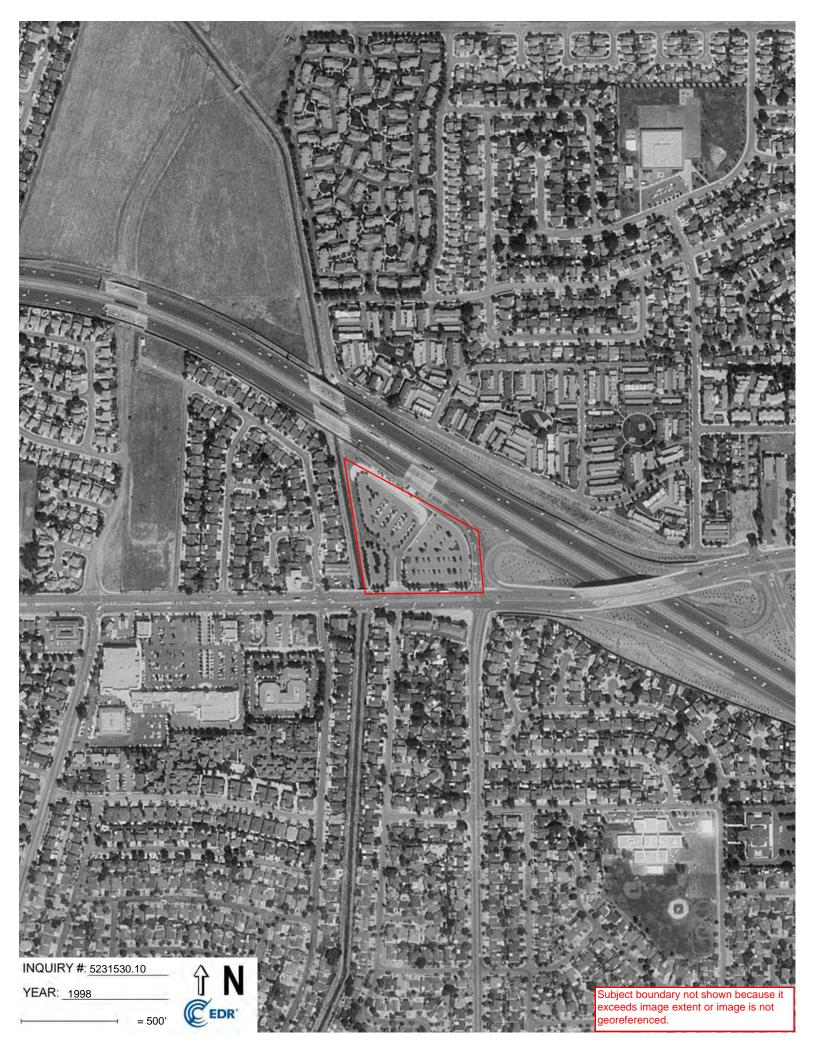
Copyright 2018 by Environmental Data Resources, Inc. All rights reserved. Reproduction in any media or format, in whole or in part, of any report or map of Environmental Data Resources, Inc., or its affiliates, is prohibited without prior written permission.

EDR and its logos (including Sanborn and Sanborn Map) are trademarks of Environmental Data Resources, Inc. or its affiliates. All other trademarks used herein are the property of their respective owners.


























Blossom Hill

Blossom Hill Road/85 Freeway San Jose, CA 95123

Inquiry Number: 5231530.6

March 22, 2018

The EDR-City Directory Abstract



TABLE OF CONTENTS

SECTION

Executive Summary

Findings

City Directory Images

Thank you for your business.Please contact EDR at 1-800-352-0050 with any questions or comments.

Disclaimer - Copyright and Trademark Notice

This Report contains certain information obtained from a variety of public and other sources reasonably available to Environmental Data Resources, Inc. It cannot be concluded from this Report that coverage information for the target and surrounding properties does not exist from other sources. NO WARRANTY EXPRESSED OR IMPLIED, IS MADE WHATSOEVER IN CONNECTION WITH THIS REPORT. ENVIRONMENTAL DATA RESOURCES, INC. SPECIFICALLY DISCLAIMS THE MAKING OF ANY SUCH WARRANTIES, INCLUDING WITHOUT LIMITATION, MERCHANTABILITY OR FITNESS FOR A PARTICULAR USE OR PURPOSE. ALL RISK IS ASSUMED BY THE USER. IN NO EVENT SHALL ENVIRONMENTAL DATA RESOURCES, INC. BE LIABLE TO ANYONE, WHETHER ARISING OUT OF ERRORS OR OMISSIONS, NEGLIGENCE, ACCIDENT OR ANY OTHER CAUSE, FOR ANY LOSS OR DAMAGE, INCLUDING. WITHOUT LIMITATION, SPECIAL, INCIDENTAL, CONSEQUENTIAL, OR EXEMPLARY DAMAGES. ANY LIABILITY ON THE PART OF ENVIRONMENTAL DATA RESOURCES, INC. IS STRICTLY LIMITED TO A REFUND OF THE AMOUNT PAID FOR THIS REPORT. Purchaser accepts this Report "AS IS". Any analyses, estimates, ratings, environmental risk levels or risk codes provided in this Report are provided for illustrative purposes only, and are not intended to provide, nor should they be interpreted as providing any facts regarding, or prediction orforecast of, any environmental risk for any property. Only a Phase I Environmental Site Assessment performed by an environmental professional can provide information regarding the environmental risk for any property. Additionally, the information provided in this Report is not to be construed as legal advice.

Copyright 2017 by Environmental Data Resources, Inc. All rights reserved. Reproduction in any media or format, in whole or in part, of any report or map of Environmental Data Resources, Inc. or its affiliates is prohibited without prior written permission.

EDR and its logos (including Sanborn and Sanborn Map) are trademarks of Environmental Data Resources, Inc. or its affiliates. All other trademarks used herein are the property of their respective owners.

EXECUTIVE SUMMARY

DESCRIPTION

Environmental Data Resources, Inc.'s (EDR) City Directory Abstract is a screening tool designed to assist environmental professionals in evaluating potential liability on a target property resulting from past activities. EDR's City Directory Abstract includes a search and abstract of available city directory data. For each address, the directory lists the name of the corresponding occupant at five year intervals.

Business directories including city, cross reference and telephone directories were reviewed, if available, at approximately five year intervals for the years spanning 1922 through 2014. This report compiles information gathered in this review by geocoding the latitude and longitude of properties identified and gathering information about properties within 660 feet of the target property.

A summary of the information obtained is provided in the text of this report.

RECORD SOURCES

EDR's Digital Archive combines historical directory listings from sources such as Cole Information and Dun & Bradstreet. These standard sources of property information complement and enhance each other to provide a more comprehensive report.

EDR is licensed to reproduce certain City Directory works by the copyright holders of those works. The purchaser of this EDR City Directory Report may include it in report(s) delivered to a customer. Reproduction of City Directories without permission of the publisher or licensed vendor may be a violation of copyright.



RESEARCH SUMMARY

The following research sources were consulted in the preparation of this report. An "X" indicates where information was identified in the source and provided in this report.

<u>Year</u>	<u>Source</u>	<u>TP</u>	<u>Adjoining</u>	Text Abstract	Source Image
2014	EDR Digital Archive	-	Χ	Х	-
2010	EDR Digital Archive	-	X	X	-
2006	Haines Company, Inc.	-	X	X	-
2001	Haines Company, Inc.	-	-	-	-
2000	Haines & Company	-	X	X	-
1996	Pacific Bell	-	X	X	-
1991	PACIFIC BELL WHITE PAGES	-	X	X	-
1986	Pacific Bell	-	X	X	-
1985	Pacific Bell	-	X	X	-
1982	Pacific Telephone	-	-	-	-
1980	Pacific Telephone	-	X	X	-
1978	R. L. Polk & Co.	-	-	-	-

EXECUTIVE SUMMARY

<u>Year</u>	Source	<u>TP</u>	<u>Adjoining</u>	Text Abstract	Source Image
1975	Pacific Telephone	-	X	X	-
1974	R. L. Polk Co.	-	-	-	-
1970	R. L. Polk & Co.	-	X	X	-
1968	R. L. Polk Co.	-	-	-	-
1966	R. L. Polk & Co.	-	X	X	-
1965	R. L. Polk Co.	-	-	-	-
1964	R. L. Polk & Co.	-	-	-	-
1963	Pacific Telephone	-	-	-	-
1962	R. L. Polk & Co.	-	-	-	-
1960	R. L. Polk Co.	-	-	-	-
1957	R. L. Polk Co.	-	-	-	-
1955	R. L. Polk Co.	-	-	-	-
1950	R. L. Polk Co.	-	-	-	-
1946	R. L. Polk Co.	-	-	-	-
1945	R. L. Polk & Co.	-	-	-	-
1942	R.L. Polk	-	-	-	-
1940	R. L. Polk Co.	-	-	-	-
1936	R. L. Polk Co.	-	-	-	-
1935	R. L. Polk Co.	-	-	-	-
1931	R. L. Polk Co.	-	-	-	-
1930	R. L. Polk Co.	-	-	-	-
1926	R. L. Polk Co.	-	-	-	-
1925	R. L. Polk Co. of California	-	-	-	-
1922	R. L. Polk Co.	-	-	-	-

TARGET PROPERTY INFORMATION

ADDRESS

Blossom Hill Road/85 Freeway San Jose, CA 95123

FINDINGS DETAIL

Target Property research detail.

ADJOINING PROPERTY DETAIL

The following Adjoining Property addresses were researched for this report. Detailed findings are provided for each address.

BLOSSOM AVE

5263 BLOSSOM AVE

<u>Year</u>	<u>Uses</u>	<u>Source</u>
1975	Graf Gustnve J	Pacific Telephone

5611 BLOSSOM AVE

<u>Year</u>	<u>Uses</u>	<u>Source</u>
2006	GUDBNOGudlerrme	Haines Company, Inc.
2000	WILLI AMS Samuel	Haines & Company
1975	Renteria Martin	Pacific Telephone
1970	Vacant	R. L. Polk & Co.
1966	KIESEWETTER JOSEPH A	R. L. Polk & Co.

5619 BLOSSOM AVE

<u>Year</u>	<u>Uses</u>	<u>Source</u>
2006	a TAMEugsenia	Haines Company, Inc.
2000	TAM Andrew	Haines & Company
1985	MERRILL LAURI & MONTY	Pacific Bell
1980	Hall Stephen T	Pacific Telephone
1975	Dunlop Charles A	Pacific Telephone
1970	Lowry Miriam P Mrs	R. L. Polk & Co.
1966	PIZL ALLEN	R. L. Polk & Co.

6838 BLOSSOM AVE

<u>Year</u>	<u>Uses</u>	<u>Source</u>
1975	Ingraham Edw C	Pacific Telephone

BLOSSOM HILL RD

527 BLOSSOM HILL RD

<u>Year</u>	<u>Uses</u>	<u>Source</u>
1980	Hi Ura Alan D Inc DDS	Pacific Telephone

530 BLOSSOM HILL RD

<u>Year</u>	<u>Uses</u>	<u>Source</u>
1985	R & M FLOWERS	Pacific Bell

<u>Year</u>	<u>Uses</u>	<u>Source</u>
1985	R & M FLOWERS	Pacific Bell
1980	R & M Flowers	Pacific Telephone
	R & M Flowers	Pacific Telephone

Blossom Hill Rd

554 Blossom Hill Rd

<u>Year</u>	<u>Uses</u>	<u>Source</u>
2014	MEDAMERICA INC	EDR Digital Archive
	SCVMC PHYSICAL THERAPY	EDR Digital Archive
2010	MEDAMERICA INC	EDR Digital Archive
	SCVMC PHYSICAL THERAPY	EDR Digital Archive

BLOSSOM HILL RD

554 BLOSSOM HILL RD

<u>Year</u>	<u>Uses</u>	<u>Source</u>
2006	CIPOLETTr SAMUEL	Haines Company, Inc.
	FINK DIANA MD	Haines Company, Inc.
	MARTIN MELANIE A	Haines Company, Inc.
	NOVACARE	Haines Company, Inc.
	OUTPATIENT	Haines Company, Inc.
	REHBLTN	Haines Company, Inc.
	REVCARE	Haines Company, Inc.
	SAMARITAN MDCL	Haines Company, Inc.
	SAMARITAN	Haines Company, Inc.
	PHYSICAL THERAPY	Haines Company, Inc.
	WILEY KEITH B MD	Haines Company, Inc.
2000	CIPOLETTI SAMUEL MD	Haines & Company
	FINK DIANA MD	Haines & Company
	NOVACARE OUTPATIENT REHA B	Haines & Company
	SAMARITAN MDCL CNTR	Haines & Company
	SUNSERI Philip	Haines & Company
	WILEY KEITH B MD	Haines & Company
1996	NOVACARE OUTPATIENT REHABILITATION	Pacific Bell
	SAMARITAN MEDICAL CARE CENTER	Pacific Bell
1991	ATHLE TIC RE HABILITATION & PHYS ICAL THE RAPY AS S OC IN C	PACIFIC BELL WHITE PAGES
	CLPOETT SAMUEL MD	PACIFIC BELL WHITE PAGES

<u>Year</u>	<u>Uses</u>	<u>Source</u>
1991	GOOD SAMARITAN HOSPITAL PHYSICAL THERAPY CLINIC	PACIFIC BELL WHITE PAGES
	S AMARITAN ME DICAL CARE CE N TE R	PACIFIC BELL WHITE PAGES
	ATHLETIC REHABILITATION & PHYSICAL THERAPY ASSOC INC	PACIFIC BELL WHITE PAGES
	Ciotta Russ	PACIFIC BELL WHITE PAGES
	Clpoett Samuel MD	PACIFIC BELL WHITE PAGES
	Good Samaritan Hospital Physical Therapy Clinic	PACIFIC BELL WHITE PAGES
	SAMARITAN MEDICAL CARE CENTER	PACIFIC BELL WHITE PAGES
1986	ATHLETIC REHABILITATION & PHYSICAL	Pacific Bell
	THERAPY ASSOC INC	Pacific Bell
	California Emergency Physicians Medical Group	Pacific Bell
	Convenience Medical Care Good Samaritan	Pacific Bell
	Good Samaritan Hospital Physical Therapy Clinic	Pacific Bell
	GOOD SAMARITAN URGENT CARE CENTER	Pacific Bell
	Walk In Medical Cars Good Samaritan	Pacific Bell
1985	ATHLETIC REHABILITATION & PHYSICAL THERAPY ASSOC INC	Pacific Bell
	CALIFORNIA EMERGENCY PHYSICIANS MEDICAL GROUP	Pacific Bell
	CONVENIENCE MEDICAL CARE-GOOD SAMARITAN	Pacific Bell
	GOOD SAMARITAN HOSPITAL PHYSICAL THERAPY CLINIC	Pacific Bell
	GOOD SAMARITAN URGENT CARE CENTER	Pacific Bell
	URGENT CARE-GOOD SAMARITAN	Pacific Bell
	WALK-IN MEDICAL CARE-GOOD SAMARITAN	Pacific Bell

570 BLOSSOM HILL RD

<u>Year</u>	<u>Uses</u>	<u>Source</u>
2000	NO CURRENT LISTING	Haines & Company
1986	Kageyama Colin J OD	Pacific Bell
	A BLOSSOM HILL OPTOMETRIC CENTER	Pacific Bell

Blossom Hill Rd

574 Blossom Hill Rd

<u>Year</u>	<u>Uses</u>	<u>Source</u>
2014	ALL SOLUTION AGENCY LLC	EDR Digital Archive
	LEBRON CARLOS AGENCY	EDR Digital Archive
2010	LEBRON CARLOS AGENCY	EDR Digital Archive
	ALL SOLUTION AGENCY LLC	EDR Digital Archive

BLOSSOM HILL RD

574 BLOSSOM HILL RD

<u>Year</u>	<u>Uses</u>	<u>Source</u>
2006	LEBRON CARLOS L	Haines Company, Inc.
	STATE FARM INS	Haines Company, Inc.
	COMPANIES	Haines Company, Inc.
2000	STATE FARM INS AGNT	Haines & Company
	LEBRON CARLOS L	Haines & Company
1996	LEBRON CARLOS L	Pacific Bell
1991	LEBRON CARLOS L INS	PACIFIC BELL WHITE PAGES
	STATE FARM INSURANCE COS (CONTD) AGENT OFFICES (CONTD)	PACIFIC BELL WHITE PAGES
	Lebron Carlos L ins	PACIFIC BELL WHITE PAGES
	State Farm Insurance Cos Contd Agent Offices Contd San Jose Contd	PACIFIC BELL WHITE PAGES
1986	Ford Kurt ins	Pacific Bell
	Lebron Carlos L ins	Pacific Bell
	State Farm Insurance Cos	Pacific Bell
	State Farm Insurance Cos	Pacific Bell

581 BLOSSOM HILL RD

<u>Year</u>	<u>Uses</u>	<u>Source</u>
1991	SUSSMAN S MARVIN DPM	PACIFIC BELL WHITE PAGES
	Sussman S Marvin DPM	PACIFIC BELL WHITE PAGES

582 BLOSSOM HILL RD

<u>Year</u>	<u>Uses</u>	<u>Source</u>
2000	NO CURRENT LISTING	Haines & Company
1975	KVENDOLD KAY	Pacific Telephone
	HARVEY RUSSELL	Pacific Telephone
	FRANTZ PHIL	Pacific Telephone

<u>Year</u>	<u>Uses</u>	<u>Source</u>
1975	HALL & ASSOCIATES INC	Pacific Telephone
1970	Edenvalc Presbyterian Church	R. L. Polk & Co.

584 BLOSSOM HILL RD

<u>Year</u>	<u>Uses</u>	<u>Source</u>
2000	NO CURRENT LISTING	Haines & Company
1991	Oldenbrook Leslie L DPM	PACIFIC BELL WHITE PAGES
	Foot Specialists The	PACIFIC BELL WHITE PAGES
	SAMARITAN FOOT SPECIALIST	PACIFIC BELL WHITE PAGES
	OLDENBROOK LESLIE L DPM	PACIFIC BELL WHITE PAGES
	FOOT SPECIALISTS THE	PACIFIC BELL WHITE PAGES
	Samaritan Foot Specialist	PACIFIC BELL WHITE PAGES

Blossom Hill Rd

586 Blossom Hill Rd

<u>Year</u>	<u>Uses</u>	<u>Source</u>
2014	TOPA ARCHITECTURE INC	EDR Digital Archive
2010	TOPA ARCHITECTURE INC	EDR Digital Archive

BLOSSOM HILL RD

586 BLOSSOM HILL RD

<u>Year</u>	<u>Uses</u>	<u>Source</u>
2006	GLOBAL MEDIA	Haines Company, Inc.
	SALES	Haines Company, Inc.

Blossom Hill Rd

588 Blossom Hill Rd

<u>Year</u>	<u>Uses</u>	<u>Source</u>
2014	AUBRIE MERZ	EDR Digital Archive
2010	ASPIRA WELLNESS & EDUCATION	EDR Digital Archive
	CEP MEDICAL GROUP	EDR Digital Archive

BLOSSOM HILL RD

588 BLOSSOM HILL RD

<u>Year</u>	<u>Uses</u>	<u>Source</u>
2000	MEDAMERICA OFFICE BILLING SRV	Haines & Company

<u>Year</u>	<u>Uses</u>	<u>Source</u>
1996	MEDAMERICA OFFICE BILLING SERVICES	Pacific Bell
1991	California Emergency Physicians Medical Group	PACIFIC BELL WHITE PAGES
	CALIFORNIA EMERGENCY PHYSICIANS MEDICAL GROUP	PACIFIC BELL WHITE PAGES

Blossom Hill Rd

590 Blossom Hill Rd

<u>Year</u>	<u>Uses</u>	<u>Source</u>
2014	HYATT WILLIAM	EDR Digital Archive
	COSTA JOSEPH OD INC	EDR Digital Archive
2010	COSTA JOSEPH OD INC	EDR Digital Archive
	HYATT WILLIAM	EDR Digital Archive

BLOSSOM HILL RD

590 BLOSSOM HILL RD

<u>Year</u>	<u>Uses</u>	<u>Source</u>
2006	CHEVRON	Haines Company, Inc.
	BLOSSM VALLEY	Haines Company, Inc.
	EYECARE	Haines Company, Inc.
	HYATT WILLIAM OD	Haines Company, Inc.
	BLOSSM VALLEY	Haines Company, Inc.
2000	KAGEYAMA COLIN J OD	Haines & Company
	SUNSERI Philip	Haines & Company
	COSTA JOSEPH OD	Haines & Company
1996	KAGEYAMA COLIN J OD	Pacific Bell
	COSTA JOSEPH OD	Pacific Bell
1991	KAGEYAMA.COLIN J 0	PACIFIC BELL WHITE PAGES
	KAGEYAMA.COLIN J 0	PACIFIC BELL WHITE PAGES
	A Blossom Hill Optometric Center	PACIFIC BELL WHITE PAGES
	KAGE YAMA.COLIN J 0	PACIFIC BELL WHITE PAGES
	A BLOSSOM HILL OPTOMETRIC CENTER	PACIFIC BELL WHITE PAGES
	KAGE YAMA.COLIN J 0	PACIFIC BELL WHITE PAGES
1975	Hall & Associates Realtors	Pacific Telephone
1970	Rapisarda M D	R. L. Polk & Co.

601 BLOSSOM HILL RD

<u>Year</u>	<u>Uses</u>	<u>Source</u>
2000	NO CURRENT LISTING	Haines & Company
1991	San Jose	PACIFIC BELL WHITE PAGES
	STORES	PACIFIC BELL WHITE PAGES
	Seven Eleven Food Stores	PACIFIC BELL WHITE PAGES
1986	Seven Eleven Food Stores	Pacific Bell
	Seven Baamboo	Pacific Bell

605 BLOSSOM HILL RD

<u>Year</u>	<u>Uses</u>	<u>Source</u>
2000	NO CURRENT LISTING	Haines & Company
1985	THUER JOS	Pacific Bell
1980	Thuer Jos	Pacific Telephone
1975	THUER JOS	Pacific Telephone
	Thuer Joseph	Pacific Telephone

606 BLOSSOM HILL RD

<u>Year</u>	<u>Uses</u>	<u>Source</u>
1970	Thuer Joeopli	R. L. Polk & Co.

608 BLOSSOM HILL RD

<u>Year</u>	<u>Uses</u>	<u>Source</u>
2000	NO CURRENT LISTING	Haines & Company

611 BLOSSOM HILL RD

<u>Year</u>	<u>Uses</u>	<u>Source</u>
2006	BUDGET FINANCE	Haines Company, Inc.
	CAUFORNIA	Haines Company, Inc.
2000	CACITTI Leo	Haines & Company
	CA BUDGET FINANCE	Haines & Company
1996	PERFECT CUT	Pacific Bell
1991	Perfect Cut The	PACIFIC BELL WHITE PAGES
	PERFECT CUT THE	PACIFIC BELL WHITE PAGES
1986	No Appointment Family Haircutters	Pacific Bell

Blossom Hill Rd

613 Blossom Hill Rd

<u>Year</u>	<u>Uses</u>	<u>Source</u>
2010	SAN JOSE WIRELESS LLC	EDR Digital Archive

BLOSSOM HILL RD

613 BLOSSOM HILL RD

<u>Year</u>	<u>Uses</u>	<u>Source</u>
2006	SANJSE WIRELESS	Haines Company, Inc.
2000	ANYTHING WIRELESS	Haines & Company
1996	ECONOPAGE	Pacific Bell
1991	YOGURT DELITE	PACIFIC BELL WHITE PAGES
	Yogurt Delite	PACIFIC BELL WHITE PAGES
1986	Coast Funding Corp	Pacific Bell

Blossom Hill Rd

615 Blossom Hill Rd

<u>Year</u>	<u>Uses</u>	<u>Source</u>
2014	TACOS DE VOLADA	EDR Digital Archive
2010	LAS MONARCAS RESTAURANT	EDR Digital Archive
	TACOS DE VOLADA	EDR Digital Archive
	CONDE MARISELA V	EDR Digital Archive

BLOSSOM HILL RD

615 BLOSSOM HILL RD

<u>Year</u>	<u>Uses</u>	<u>Source</u>
2006	EXPRess	Haines Company, Inc.
	SHANGKEENOODLE	Haines Company, Inc.
2000	FOOD TO GO	Haines & Company
	SECHUAN CHINESE	Haines & Company
1996	SECHUAN CHINESE FOOD TO GO	Pacific Bell
1991	Berman Bob & Aileene	PACIFIC BELL WHITE PAGES
	BERMAN BOB & AILEENE	PACIFIC BELL WHITE PAGES
1986	Delias Cleaners & Drapery Centers	Pacific Bell

Blossom Hill Rd

617 Blossom Hill Rd

<u>Year</u>	<u>Uses</u>	<u>Source</u>
2014	DUONG CINDY	EDR Digital Archive
2010	DUONG CINDY	EDR Digital Archive

BLOSSOM HILL RD

617 BLOSSOM HILL RD

<u>Year</u>	<u>Uses</u>	<u>Source</u>
2006	7 11 STORE	Haines Company, Inc.
2000	SEVEN 11 FOOD	Haines & Company
1996	7 11 FOOD STORES	Pacific Bell

Blossom Hill Rd

618 Blossom Hill Rd

<u>Year</u>	<u>Uses</u>	<u>Source</u>
2014	LAFAYTTE CRNERS TOWNHOMES ASSN	EDR Digital Archive
	YOUNG CYNTHIA BUSINESS SVCS	EDR Digital Archive
	CRUZ MANUEL	EDR Digital Archive
	HIGH ST SOLAR HOMEOWNERS ASSN	EDR Digital Archive
	MABURY SQUARE HOMEOWNERS ASSN	EDR Digital Archive
	DEMETRUS PAUL DC	EDR Digital Archive
	TURNING POINT WELLNESS INC	EDR Digital Archive
	FORD CURTIS	EDR Digital Archive
2010	GENERAL INSURANCE BROKERS SANT	EDR Digital Archive
	FORD CURTIS	EDR Digital Archive
	TRISTAR DELANO 1	EDR Digital Archive
	DEMETRUS PAUL DC	EDR Digital Archive
	HIGH ST SOLAR HOMEOWNERS ASSN	EDR Digital Archive
	MABURY SQUARE HOMEOWNERS ASSN	EDR Digital Archive
	YOUNG CYNTHIA BUSINESS SVCS	EDR Digital Archive
	CRUZ MANUEL	EDR Digital Archive
	LAFAYTTE CRNERS TOWNHOMES ASSN	EDR Digital Archive
	AFFORDABLE EXPRESS LEGAL D A	EDR Digital Archive

BLOSSOM HILL RD

618 BLOSSOM HILL RD

<u>Year</u>	<u>Uses</u>	<u>Source</u>
2006	BIAFINANCIAL	Haines Company, Inc.
	GROUP	Haines Company, Inc.

<u>Year</u>	<u>Uses</u>	<u>Source</u>
2006	BOOKIETHE	Haines Company, Inc.
	DEMETRUS PAUL	Haines Company, Inc.
	FORD CURTIS	Haines Company, Inc.
	HANSEN	Haines Company, Inc.
	INSURANCE	Haines Company, Inc.
	AGENCY	Haines Company, Inc.
	STATE FARM INS	Haines Company, Inc.
	COMPANIES	Haines Company, Inc.
	YOUNG CYNTHIA	Haines Company, Inc.
	Busi NESS&TAXSV	Haines Company, Inc.
2000	AFRICAN PASTORS TRAINING INST	Haines & Company
	AMERICAS MEDIA	Haines & Company
	DEMETRUS PAUL DC	Haines & Company
	FORD CURTIS	Haines & Company
	MIYAKUSU Harry	Haines & Company
	NATIONWDE CORP	Haines & Company
	STATE FARM INS AGNT	Haines & Company
	U N C COMMUNITY MANAGEMENT	Haines & Company
1996	UNC COMMUNITY MANAGEMENT	Pacific Bell
	FORD CURTIS	Pacific Bell
	3 DEMETRUS PAUL DC	Pacific Bell
	100 AFRICAN PASTORS TRAINING INSTITUTE	Pacific Bell
	200 NATIONWIDE CORP	Pacific Bell
1991	COLLECTION DATA SERVICES	PACIFIC BELL WHITE PAGES
	DE ME TRUS PAUL DC	PACIFIC BELL WHITE PAGES
	FORD CURTIS INS	PACIFIC BELL WHITE PAGES
	STATE FARM INSURANCE COS (CONTD) AGENT OFFICES (CONTD)	PACIFIC BELL WHITE PAGES
	Collection Data Services	PACIFIC BELL WHITE PAGES
	DEMETRUSPAUL DC	PACIFIC BELL WHITE PAGES
	Ford Curtis ins	PACIFIC BELL WHITE PAGES
	State Farm Insurance Cos Contd Agent Offices Contd San Jose Contd	PACIFIC BELL WHITE PAGES
1986	CLARK & ASSOCIATES	Pacific Bell
	Credit Bureau Data Services	Pacific Bell
	Demetrus Paul DC	Pacific Bell
	FARMERS INSURANCE	Pacific Bell
	FARMERS INSURANCE GROUP	Pacific Bell
	Blossom Valley	Pacific Bell

<u>Year</u>	<u>Uses</u>	<u>Source</u>
1986	FARMERS INSURANCE GROUP	Pacific Bell
	San Jose	Pacific Bell
	Petrich C Stan ins	Pacific Bell
	Ofc	Pacific Bell
	Scheming Haran Farmers Insurance Group	Pacific Bell
	Shamus Larry Residential Specialist	Pacific Bell
1985	CENTURY 21	Pacific Bell
	CENTURY 21	Pacific Bell
	CENTURY21TRI-STAR REALTORS	Pacific Bell
	COLLECTION DATA SERVICES	Pacific Bell
	CREDIT BUREAU DATA SERVICES	Pacific Bell
	DEMETRUS PAUL DC	Pacific Bell
	SHAMUS LARRY RESIDENTIAL SPECIALIST	Pacific Bell
1980	New Home Sales Marketing & Development	Pacific Telephone
	Century	Pacific Telephone
	Century	Pacific Telephone
	New Home Sales Marketing & Development	Pacific Telephone
	Golden Gate Mortgage Inc	Pacific Telephone
	ST PAUL TITLE CO	Pacific Telephone

620 BLOSSOM HILL RD

<u>Year</u>	<u>Uses</u>	<u>Source</u>
2006	RSTRNTS&BKRS	Haines Company, Inc.
	MARIE CLLNDRS	Haines Company, Inc.
2000	MARIE CALLENDR REST	Haines & Company
1996	MARIE CALLENDERS RESTAURANTS & BAKERIES	Pacific Bell
1991	MARIE CALLENDER PIE SHOP	PACIFIC BELL WHITE PAGES
	STEVENS PONTIAC GMC-HONDA INC	PACIFIC BELL WHITE PAGES
	Stevens Pontiac GMC Honda Inc	PACIFIC BELL WHITE PAGES
	Marie Callender Pie Shop	PACIFIC BELL WHITE PAGES
1986	STEVENS PONTIAC GMC HONDA INC	Pacific Bell
	MARIE CALLENDER PIE SHOP	Pacific Bell
1985	MARIE CALLENDER PIE SHOP	Pacific Bell
1980	MARIE CALLENDER PIE SHOP	Pacific Telephone
1975	Calenders Marie Pie Shop	Pacific Telephone

Blossom Hill Rd

621 Blossom Hill Rd

<u>Year</u>	<u>Uses</u>	<u>Source</u>
2014	JANIX INCORPORATED	EDR Digital Archive
	BLOSSOM HILL EXXON	EDR Digital Archive
	GAS N GO	EDR Digital Archive
2010	GAS N GO	EDR Digital Archive

BLOSSOM HILL RD

621 BLOSSOM HILL RD

<u>Year</u>	<u>Uses</u>	<u>Source</u>
2006	GASNGO	Haines Company, Inc.
	BLOSSMHILLTEST	Haines Company, Inc.
2000	ELLENIKIOTISA	Haines & Company
	BLOSSM HL ARCO	Haines & Company
1996	BLOSSOM HILL ARCO	Pacific Bell
1991	Blossom Hill Exxon	PACIFIC BELL WHITE PAGES
	BLOSSOM HILL EXXON	PACIFIC BELL WHITE PAGES
1986	Blossom Hill Exxon	Pacific Bell
1985	GILL S EXXON	Pacific Bell
1980	Blossom Valley Exxon	Pacific Telephone
1975	Martinez Enco	Pacific Telephone
	BLOSSOM VALLEY ENCO	Pacific Telephone
1970	Sar gents Enco	R. L. Polk & Co.

623 BLOSSOM HILL RD

<u>Year</u>	<u>Uses</u>	<u>Source</u>
2000	NO CURRENT LISTING	Haines & Company

625 BLOSSOM HILL RD

<u>Year</u>	<u>Uses</u>	<u>Source</u>
2000	NO CURRENT LISTING	Haines & Company

626 BLOSSOM HILL RD

<u>Y</u>	<u>'ear</u>	<u>Uses</u>	<u>Source</u>
1	991	COLONEL SANDERS KENTUCKY FRIED CHICKEN	PACIFIC BELL WHITE PAGES
		KE N TUCKY FRIE D CHICKE N	PACIFIC BELL WHITE PAGES

CHESBRO AVE

5530 CHESBRO AVE

<u>Year</u>	<u>Uses</u>	<u>Source</u>
2006	WILEYMalcolm	Haines Company, Inc.
2000	WILEY Malcolm	Haines & Company

5536 CHESBRO AVE

<u>Year</u>	<u>Uses</u>	<u>Source</u>
2000	DANKO Clinton	Haines & Company
1996	Danko Clinton	Pacific Bell
1980	Hogan Kenneth L	Pacific Telephone

5541 CHESBRO AVE

<u>Year</u>	<u>Uses</u>	<u>Source</u>
2006	a CHANG M	Haines Company, Inc.
2000	CHANG M	Haines & Company
1996	Chang M	Pacific Bell
1991	MANGER JOE & DEBBIE	PACIFIC BELL WHITE PAGES
	Manger Joe & Debbie	PACIFIC BELL WHITE PAGES
1986	Manger Joe & Debbie	Pacific Bell
1985	MANGER JOE & DEBBIE	Pacific Bell
1980	Ikegami Dennis	Pacific Telephone

5542 CHESBRO AVE

<u>Year</u>	<u>Uses</u>	<u>Source</u>
2006	a POKOJNY Joe	Haines Company, Inc.
2000	POKOJNY Joe	Haines & Company
1996	Pokojny Joe	Pacific Bell
1986	Pokjny Joe	Pacific Bell
1985	SPIV CY G	Pacific Bell

Chesbro Ave

5547 Chesbro Ave

<u>Year</u>	<u>Uses</u>	<u>Source</u>
2014	SHAMI	EDR Digital Archive
2010	RAMEIL EYVAZNEJAD	EDR Digital Archive
	AMERICAN FIRST FINANCIAL CORP	EDR Digital Archive
	SHAMI	EDR Digital Archive

CHESBRO AVE

5547 CHESBRO AVE

<u>Year</u> <u>Uses</u> <u>Source</u>

2006 EYVAZPOUR Haines Company, Inc.
Shardran Haines Company, Inc.

2000 EYVAZPOOR Sarkis Haines & Company

5548 CHESBRO AVE

<u>Year</u> <u>Uses</u> <u>Source</u>

2006 a CHAN Kdshna Haines Company, Inc.
2000 CHAN Edward Haines & Company

Chesbro Ave

5553 Chesbro Ave

<u>Year</u> <u>Uses</u> <u>Source</u>

2010 PILLAR OF FIRE CHURCH EDR Digital Archive

CHESBRO AVE

5553 CHESBRO AVE

<u>Year</u> <u>Uses</u> <u>Source</u>

2006 a BOHMONT Renee Haines Company, Inc.
2000 LOPEZ Luie Haines & Company

Chesbro Ave

5554 Chesbro Ave

<u>Year</u> <u>Uses</u> <u>Source</u>

2014 MONIQUE AVALOS EDR Digital Archive

CHESBRO AVE

5554 CHESBRO AVE

YearUsesSource2006e AVALOS JoseHaines G

2006 e AVALOS Jose Haines Company, Inc.
2000 AVALOS Jose Haines & Company

1991 ZUSSMAN JERRY A PACIFIC BELL WHITE PAGES
Zussman Jerry A PACIFIC BELL WHITE PAGES

1986 Zussman Jerry A Pacific Bell

YearUsesSource1985ZUSSMAN JERRY APacific Bell

Chesbro Ave

5559 Chesbro Ave

<u>Year</u> <u>Uses</u> <u>Source</u>

2010 COLEMAN LLOYD EDR Digital Archive

CHESBRO AVE

5559 CHESBRO AVE

<u>Year</u>	<u>Uses</u>	<u>Source</u>
2006	BLACKSTONE D	Haines Company, Inc
	a CANCAMILLA	Haines Company, Inc
	Tommaso	Haines Company, Inc
2000	CANCIAMILLA T	Haines & Company
	BLACKSTONE D	Haines & Company
1985	BARNES MICHAEL & CYNTHIA	Pacific Bell
1980	Wilson William R	Pacific Telephone

5560 CHESBRO AVE

<u>Year</u>	<u>Uses</u>	<u>Source</u>
2006	GANZh I	Haines Company, Inc.
	MIN Chibing	Haines Company, Inc.
2000	NORIEGA Rolando	Haines & Company

5566 CHESBRO AVE

<u>Year</u>	<u>Uses</u>	<u>Source</u>
2006	a ROSE Warrn	Haines Company, Inc.
2000	LLOYD Roberta	Haines & Company
1980	Mc Donald Kevin R	Pacific Telephone

5572 CHESBRO AVE

<u>Year</u>	<u>Uses</u>	<u>Source</u>
2006	a NGO Nhut	Haines Company, Inc.
2000	LO Jang	Haines & Company

5578 CHESBRO AVE

<u>Year</u>	<u>Uses</u>	<u>Source</u>
2006	a EMBAYE Michael	Haines Company, Inc.
2000	EMBAYE Michael	Haines & Company

<u>Year</u>	<u>Uses</u>	<u>Source</u>
1991	HALL JOHN W&DEBBIE	PACIFIC BELL WHITE PAGES
	Hall Joseph& Pam	PACIFIC BELL WHITE PAGES
1986	Hall Joseph & Pam	Pacific Bell
1985	HALL JOSEPH & PAM	Pacific Bell

5584 CHESBRO AVE

<u>Year</u>	<u>Uses</u>	<u>Source</u>
2006	a LAI Hung	Haines Company, Inc.
2000	EMBAYE Michael	Haines & Company
1991	La! Binh	PACIFIC BELL WHITE PAGES
	LA! BINH	PACIFIC BELL WHITE PAGES
1986	Lai Binh	Pacific Bell
1985	CLOUGH GORDON	Pacific Bell

5585 CHESBRO AVE

<u>Year</u>	<u>Uses</u>	<u>Source</u>
2006	a TRANS Anthony	Haines Company, Inc.
2000	TRANS Anthony	Haines & Company
1996	Saad Wahid &Nit	Pacific Bell
1986	Saad Wahid & Nito	Pacific Bell
1985	SAAD WAHID & NITO	Pacific Bell

5589 CHESBRO AVE

<u>Year</u>	<u>Uses</u>	<u>Source</u>
2006	3000	Haines Company, Inc.
2000	ELDEFONSO Edward	Haines & Company
1985	THOMPSON DAVID R	Pacific Bell

5590 CHESBRO AVE

<u>Year</u>	<u>Uses</u>	<u>Source</u>
2006	BRITO GIria	Haines Company, Inc.
	a HERNANDEZ Gilbert	Haines Company, Inc.
2000	HERNANDEZ Gilbert	Haines & Company

5615 CHESBRO AVE

<u>Year</u>	<u>Uses</u>	<u>Source</u>
2006	ALLERGY&ASTHMA	Haines Company, Inc.
	ASCOFSCLRVLY	Haines Company, Inc.
	LIBERTY BENEFITS	Haines Company, Inc.
	INSURANCE SRV	Haines Company, Inc.

<u>Year</u>	<u>Uses</u>	<u>Source</u>
2006	MERIWEST CR UN	Haines Company, Inc.
	MERIWEST MRTG	Haines Company, Inc.
	MERIWEST CREDIT	Haines Company, Inc.
	UNION	Haines Company, Inc.
	MERIWEST CREDIT	Haines Company, Inc.
	UNION	Haines Company, Inc.
	MERIWEST CREDIT	Haines Company, Inc.
	UNION	Haines Company, Inc.
	MERIWEST CREDIT	Haines Company, Inc.
	UNION	Haines Company, Inc.
	PACIBM	Haines Company, Inc.
	EMPLOYEES FDRL	Haines Company, Inc.
	CR UN	Haines Company, Inc.
2000	BUILDING	Haines & Company
	ADAMS DICK	Haines & Company
	AUTO ADVISORS PLUS	Haines & Company
	BANE DENNIS INS AG	Haines & Company
	C U REAL ESTATE SRV	Haines & Company
	LARKIN LAURELL INSURANCE	Haines & Company
	LIBERTY BENEFITS INSURANCE SRV	Haines & Company
	MARATHON FINANCIAL ADVISORS	Haines & Company
	PAC IBM EMPLOYEES FDRL CRDT UN	Haines & Company
	PAC IBM EMPLOYEES FDRL CRDT UN	Haines & Company
	VEST LILA R	Haines & Company
	ZACHER DAVID	Haines & Company
1996	ALLERGY & ASTHMA SSOCIATES OF f SANTA CLARA:	Pacific Bell
	ADAMS DICK	Pacific Bell
	LARKIN LAUIJELL	Pacific Bell
	INSURANCE AGENCY	Pacific Bell
	PACIFIC IBM EMPLOYEES FEb ERAL CREDIT	Pacific Bell
	120 MARATHON FINANCIAL ADVISORS	Pacific Bell
	160 CU REAL ESTATE SERVICE	Pacific Bell
	170 XACHER DAVID	Pacific Bell
	180 AUTO ADVISORS PLUS	Pacific Bell
	260 RYAN DAN SSOCIATES TRU ST & ESTATE PLANNING	Pacific Bell
	270 TALLEY INSURANCE AGENCY	Pacific Bell

<u>Uses</u>	<u>Source</u>
270 BANE DENNIS INSURANCE AGENCY	Pacific Bell
Blossom Hill Office	PACIFIC BELL WHITE PAGES
ALLERGY & ASTHMA ASSOCIATES OF SANTA CLARA VALLEY	PACIFIC BELL WHITE PAGES
Alliance Mortgage Associates Inc	PACIFIC BELL WHITE PAGES
Cuenca Ray Insurance Agency	PACIFIC BELL WHITE PAGES
Blossom Hill Office	PACIFIC BELL WHITE PAGES
JACOBS ALVIN H MD	PACIFIC BELL WHITE PAGES
Blossom Hill Olffice	PACIFIC BELL WHITE PAGES
Yamate Minoru MD	PACIFIC BELL WHITE PAGES
ALLERGY & ASTHMA ASSOCIATES OF SANTA CLARA VALLEY	PACIFIC BELL WHITE PAGES
ALLE RGY & AS THMA AS S OCIATE S OF S AN TA CLARA VALLE Y	PACIFIC BELL WHITE PAGES
ALLIANCE MORTGAGE ASSOCIATES INC	PACIFIC BELL WHITE PAGES
CUENCA RAY INSURANCE AGENCY	PACIFIC BELL WHITE PAGES
JACOBS ALVIN H MD	PACIFIC BELL WHITE PAGES
YAMATE MINORU MD	PACIFIC BELL WHITE PAGES
	270 BANE DENNIS INSURANCE AGENCY Blossom Hill Office ALLERGY & ASTHMA ASSOCIATES OF SANTA CLARA VALLEY Alliance Mortgage Associates Inc Cuenca Ray Insurance Agency Blossom Hill Office JACOBS ALVIN H MD Blossom Hill Olffice Yamate Minoru MD ALLERGY & ASTHMA ASSOCIATES OF SANTA CLARA VALLEY ALLE RGY & AS THMA AS S OCIATE S OF S AN TA CLARA VALLE Y ALLIANCE MORTGAGE ASSOCIATES INC CUENCA RAY INSURANCE AGENCY JACOBS ALVIN H MD

6786 CHESBRO AVE

YearUsesSource1970Gore James DR. L. Polk & Co.

6798 CHESBRO AVE

YearUsesSource1970Mathews John HR. L. Polk & Co.

6808 CHESBRO AVE

YearUsesSource1970Sweosen Boyd R HR. L. Polk & Co.

8536 CHESBRO AVE

YearUsesSource2006a DANKO ClintonHaines Company, Inc.

CHESBRO WAY

5530 CHESBRO WAY

YearUsesSource1980Devoll DenisePacific Telephone

5615 CHESBRO WAY

<u>Year</u>	<u>Uses</u>	<u>Source</u>
1991	GRE AT W E S TE RN BAN W CAPERTAN	PACIFIC BELL WHITE PAGES
	CHU THEODORE JMD	PACIFIC BELL WHITE PAGES
	Blossom Hit Office	PACIFIC BELL WHITE PAGES
	GREAT WESTERN BANW	PACIFIC BELL WHITE PAGES
	CHU THE ODORE JMD	PACIFIC BELL WHITE PAGES

DON ENRICO CT

5512 DON ENRICO CT

<u>Year</u>	<u>Uses</u>	<u>Source</u>
2000	DUARTE Joseph	Haines & Company
1986	Bargfrede Darrell T	Pacific Bell
1980	Cox PA	Pacific Telephone

5516 DON ENRICO CT

<u>Year</u>	<u>Uses</u>	<u>Source</u>
2006	ARROYOJuan	Haines Company, Inc.
2000	ARROYO Juan	Haines & Company
1986	Schmidt Donald W	Pacific Bell
1985	SCHMIDT DONALD W	Pacific Bell
1980	Herrera Everett & Michele	Pacific Telephone
1975	Vitale Mary Mrs	Pacific Telephone

Don Enrico Ct

5520 Don Enrico Ct

<u>Year</u>	<u>Uses</u>	<u>Source</u>
2014	EXPRESS ENGRAVING	EDR Digital Archive
2010	EXPRESS ENGRAVING	EDR Digital Archive

DON ENRICO CT

5520 DON ENRICO CT

<u>Y</u>	<u>ear</u>	<u>Uses</u>	<u>Source</u>
20	006	o BARTLETT Larry A	Haines Company, Inc.
20	000	BARTLETT Larry A	Haines & Company
19	975	Vacant	Pacific Telephone
		DILDAY PAUL E	Pacific Telephone

5524 DON ENRICO CT

<u>Year</u>	<u>Uses</u>	<u>Source</u>
2006	e GARCIALupe	Haines Company, Inc.
2000	GARCIA Lupe	Haines & Company
1980	Garcia Lupe J	Pacific Telephone
1975	De Carlo Salvadore Jr	Pacific Telephone
	DE CARLO S S JR	Pacific Telephone

Don Enrico Ct

5528 Don Enrico Ct

<u>Year</u>	<u>Uses</u>	<u>Source</u>
-------------	-------------	---------------

2014 TL WESTCOMP EDR Digital Archive

DON ENRICO CT

5528 DON ENRICO CT

<u>Year</u>	<u>Uses</u>	<u>Source</u>
2006	o LUONG Dong T	Haines Company, Inc.
2000	SHARMA Arun	Haines & Company
1986	Stangl Matthew	Pacific Bell
	Poon Andrew	Pacific Bell
1985	STANGL MATTHEW	Pacific Bell
	POON ANDREW	Pacific Bell
1975	Vacant	Pacific Telephone

5612 DON ENRICO CT

<u>Year</u>	<u>Uses</u>	<u>Source</u>
2006	GONZALEZ	Haines Company, Inc.
	Guadalupe	Haines Company, Inc.

DON JUAN CIR

5351 DON JUAN CIR

<u>Year</u>	<u>Uses</u>	<u>Source</u>
2006	e ANUKANTAnjesh	Haines Company, Inc.
2000	MCMILLIEN Donald	Haines & Company
1975	PANEK DENNIS R	Pacific Telephone

5355 DON JUAN CIR

<u>Year</u>	<u>Uses</u>	<u>Source</u>
2006	STEINWINDER a	Haines Company, Inc.
	Mardan	Haines Company, Inc.
2000	STEINWINDER Marian	Haines & Company
1975	Carr S	Pacific Telephone

5359 DON JUAN CIR

<u>Year</u>	<u>Uses</u>	<u>Source</u>
2006	LEANDRES Michele	Haines Company, Inc.
2000	SANTORO Donna	Haines & Company
1985	CRAIG J	Pacific Bell
1975	Leeper Alvin	Pacific Telephone

5363 DON JUAN CIR

<u>Year</u>	<u>Uses</u>	<u>Source</u>
2006	a MACUTAY Vicente	Haines Company, Inc.
2000	MACUTAY Vicente	Haines & Company
1986	Masching William O	Pacific Bell
1985	MASCHING WILLIAM O	Pacific Bell
1980	Ifiilmes N	Pacific Telephone
	Wilimes Lynn	Pacific Telephone
1975	HIBBARD DUANE G	Pacific Telephone
	Hibbard Duane G	Pacific Telephone

DON OCTAVIO CT

5517 DON OCTAVIO CT

<u>Year</u>	<u>Uses</u>	<u>Source</u>
2006	g BUICam	Haines Company, Inc.
2000	HOLLAND Rosetta	Haines & Company
1985	CLARKE P S	Pacific Bell
1975	Behm Leroy F	Pacific Telephone

5519 DON OCTAVIO CT

<u>Year</u>	<u>Uses</u>	<u>Source</u>
2006	OHOWARD Maia	Haines Company, Inc.
2000	TEMES Marie	Haines & Company
1980	Range H	Pacific Telephone
1975	Me Quay J A	Pacific Telephone
	MC QUAY J A	Pacific Telephone

5523 DON OCTAVIO CT

<u>Year</u>	<u>Uses</u>	<u>Source</u>
2006	Stephanie	Haines Company, Inc.
	KROUSHOUR	Haines Company, Inc.
2000	KROUSHOUR S	Haines & Company
1986	Dobos Wm	Pacific Bell

5525 DON OCTAVIO CT

<u>Year</u>	<u>Uses</u>	<u>Source</u>
2006	THOMAS Janet	Haines Company, Inc.
2000	THOMAS Timothy	Haines & Company
1975	Harrison C	Pacific Telephone

5529 DON OCTAVIO CT

<u>Year</u>	<u>Uses</u>	<u>Source</u>
2006	TRAN Hoe Kym	Haines Company, Inc.
	a LE Cindy	Haines Company, Inc.
2000	WILLAMS Tony	Haines & Company
1980	Niemann Paul M	Pacific Telephone
1975	Von Gise Leonard J	Pacific Telephone

5530 DON OCTAVIO CT

<u>Year</u>	<u>Uses</u>	<u>Source</u>
2006	a SAHBA Navid	Haines Company, Inc
2000	YOUNG Marjorie	Haines & Company
1975	Casaburi Babbette Mrs	Pacific Telephone
	CASABURI BABETTE	Pacific Telephone
	COSGROVE JOHN M	Pacific Telephone

5531 DON OCTAVIO CT

<u>Year</u>	<u>Uses</u>	<u>Source</u>
2006	a SCHMIDT Daniel	Haines Company, Inc.
2000	SCHMIDT Daniel	Haines & Company
1975	No Return	Pacific Telephone

5532 DON OCTAVIO CT

<u>Year</u>	<u>Uses</u>	<u>Source</u>
2006	MYRICK Stephen	Haines Company, Inc.
	a KRAMER Timothy	Haines Company, Inc.
2000	CISNEROS Rafael	Haines & Company
1991	REED JOHN	PACIFIC BELL WHITE PAGES

<u>Year</u>	<u>Uses</u>	<u>Source</u>
1991	Reed John	PACIFIC BELL WHITE PAGES
1975	SMITH DONALD G	Pacific Telephone
	Smith Donald G	Pacific Telephone

5534 DON OCTAVIO CT

<u>Year</u>	<u>Uses</u>	<u>Source</u>
2006	a DIGNINO Jesse	Haines Company, Inc.
2000	MCBEE Robert	Haines & Company
1991	BEASLEY SHAY	PACIFIC BELL WHITE PAGES
	Beasley Shay	PACIFIC BELL WHITE PAGES
1975	MARZANO GARY	Pacific Telephone
	Aurrecoechea Louis F	Pacific Telephone
	AURRECOECHEA LOUIS F	Pacific Telephone

5535 DON OCTAVIO CT

<u>Year</u>	<u>Uses</u>	<u>Source</u>
2006	NAGUIT Rocel	Haines Company, Inc.
2000	MATOLA Margit	Haines & Company
	MATOLA Erich	Haines & Company
1996	Matola Erich & Margit	Pacific Bell
1985	MACKEY RICK	Pacific Bell
1975	Graupner Allen	Pacific Telephone

5537 DON OCTAVIO CT

<u>Year</u>	<u>Uses</u>	<u>Source</u>
2006	CUETO Mada	Haines Company, Inc.
2000	CUETO Mana	Haines & Company
1985	SWIRYN SCOTT	Pacific Bell
1980	Howie Mike & Pat	Pacific Telephone
1975	CARROLL RICHARD C	Pacific Telephone
	Carroll Richd C	Pacific Telephone

5538 DON OCTAVIO CT

<u>Year</u>	<u>Uses</u>	<u>Source</u>
2000	HINOJOS Pedro	Haines & Company
	NEVAREZ Hinojos	Haines & Company
1996	Hinojos Pedro	Pacific Bell
1985	COOPER CHRIS	Pacific Bell
1975	VONASEK JASON L	Pacific Telephone
	Vonasek Jason L	Pacific Telephone

5539 DON OCTAVIO CT

<u>Year</u>	<u>Uses</u>	<u>Source</u>
2006	George	Haines Company, Inc.
	KARTAWIDJAJA	Haines Company, Inc.
2000	TRUONG Tri	Haines & Company
1996	Tran Kevin	Pacific Bell
1986	Hollerup Jas	Pacific Bell
1985	HOLLERUP JAS	Pacific Bell
1975	Cangianilla Monte	Pacific Telephone

INDIAN AVE

551 INDIAN AVE

<u>Year</u>	<u>Uses</u>	<u>Source</u>
2006	a NIETO Cntslda	Haines Company, Inc.

5563 INDIAN AVE

<u>Year</u>	<u>Uses</u>	<u>Source</u>
2000	NO CURRENT LISTING	Haines & Company

<u>Indian Ave</u>

5603 Indian Ave

<u>Year</u>	<u>Uses</u>	<u>Source</u>
2014	G T M PLUMBING	EDR Digital Archive
2010	G T M PLUMBING	EDR Digital Archive

INDIAN AVE

5603 INDIAN AVE

<u>Year</u>	<u>Uses</u>	<u>Source</u>
2006	a CORRES AJejandro	Haines Company, Inc.
	TRUEBA A	Haines Company, Inc.
2000	GORDON George	Haines & Company
1985	MEDEVAC	Pacific Bell
1975	Nordlund Janette	Pacific Telephone
1970	Vice Roger L	R. L. Polk & Co.

5609 INDIAN AVE

<u>Year</u>	<u>Uses</u>	<u>Source</u>
2006	SMALLWOOD	Haines Company, Inc.

<u>Year</u>	<u>Uses</u>	<u>Source</u>
2006	Maurice	Haines Company, Inc.
2000	SMALLWOOD Maurice	Haines & Company
1986	Mc Eachern Unda	Pacific Bell
1985	MC EACHERN LINDA S	Pacific Bell
1975	Greenhood Sydney B	Pacific Telephone
1970	Greenhood Sydney E	R. L. Polk & Co.

5615 INDIAN AVE

<u>Year</u>	<u>Uses</u>	<u>Source</u>
2006	a KEMP James	Haines Company, Inc.
2000	KEMP J M	Haines & Company
1996	Kemp JM	Pacific Bell
1986	Grimnmett Samuel D	Pacific Bell
	Grimmett Bobbie	Pacific Bell
1985	GRIMMETT SAMUEL D	Pacific Bell
	GRIMMETT BOBBIE	Pacific Bell
1980	Grrimmett Samuel D	Pacific Telephone
	Grimmmtt Bobble	Pacific Telephone
1975	Wyman William	Pacific Telephone
1970	OBrien Kenneth E	R. L. Polk & Co.

SHIRECREST CT

621 SHIRECREST CT

<u>Year</u>	<u>Uses</u>	<u>Source</u>
2006	LAM Kevin	Haines Company, Inc.
2000	LAM Oanh K	Haines & Company
1991	Chavez Toni	PACIFIC BELL WHITE PAGES
	CHAVEZ TONI	PACIFIC BELL WHITE PAGES
1986	Chavez Toni	Pacific Bell

Shirecrest Ct

627 Shirecrest Ct

<u>Year</u>	<u>Uses</u>	<u>Source</u>
2010	WESTWIND PRECISION MACHINE SP	EDR Digital Archive

SHIRECREST CT

627 SHIRECREST CT

<u>Year</u>	<u>Uses</u>	<u>Source</u>
2006	e HUBBARD Robert A	Haines Company, Inc.
2000	HUBBARD Robert A	Haines & Company
1996	Hubbard Christy	Pacific Bell
	Hubbard Robert A	Pacific Bell
1991	MESBAHI MOHARNMAD	PACIFIC BELL WHITE PAGES
	Mesbahi Moharnmad	PACIFIC BELL WHITE PAGES
1986	Mesbahi Mohammad	Pacific Bell
1985	MESBAHI MOHAMMAD	Pacific Bell

633 SHIRECREST CT

<u>Year</u>	<u>Uses</u>	<u>Source</u>
2006	FISKE Clayton	Haines Company, Inc.
2000	STUBBERT John	Haines & Company

638 SHIRECREST CT

<u>Year</u>	<u>Uses</u>	<u>Source</u>
2006	BOBADILLA Sergio	Haines Company, Inc.
2000	MALIK Saeed	Haines & Company
1985	MALIK SAEED A	Pacific Bell

639 SHIRECREST CT

<u>Year</u>	<u>Uses</u>	<u>Source</u>
2006	No Current Listing	Haines Company, Inc.
2000	FKIARAS Eva	Haines & Company
1985	ZAND ESMAT KARIM KHAN	Pacific Bell

Shirecrest Ct

645 Shirecrest Ct

<u>Year</u>	<u>Uses</u>	<u>Source</u>
2014	BUNDLES OF JOY DAY CARE	EDR Digital Archive

SHIRECREST CT

645 SHIRECREST CT

<u>Year</u>	<u>Uses</u>	<u>Source</u>
2006	AMBROSIOJuan	Haines Company, Inc.

<u>Year</u>	<u>Uses</u>	<u>Source</u>
2006	MALDONADO Serglo	Haines Company, Inc.
2000	FERREIRA Monica	Haines & Company

<u>VELASCO DR</u>

441 VELASCO DR

<u>Year</u>	<u>Uses</u>	<u>Source</u>
2006	ORDAZEmesto	Haines Company, Inc.
2000	PHAN Loan	Haines & Company
1986	Dodson Grant	Pacific Bell
1985	DODSON GRANT	Pacific Bell
1975	Vacant	Pacific Telephone

443 VELASCO DR

<u>Year</u>	<u>Uses</u>	<u>Source</u>
2006	TRINHVlet	Haines Company, Inc.
2000	TRINH Viet	Haines & Company
1980	Cooey Ronald & Virginia	Pacific Telephone
1975	Salaz Pat	Pacific Telephone

445 VELASCO DR

<u>Year</u>	<u>Uses</u>	<u>Source</u>
2006	a NWAEKE Nwangwa	Haines Company, Inc.
2000	KHOURY Nader	Haines & Company
1975	MOWREY ROGER J	Pacific Telephone
	Mowrey Roger J	Pacific Telephone

447 VELASCO DR

<u>Year</u>	<u>Uses</u>	<u>Source</u>
2006	a BURKE Michele	Haines Company, Inc.
2000	BURKE Donald	Haines & Company
1996	Mullen	Pacific Bell
1991	JENSEN TONY S & DEBORA	PACIFIC BELL WHITE PAGES
	Jensen Tony S & Debora	PACIFIC BELL WHITE PAGES
1986	Jensen Tony S & Debora	Pacific Bell
1985	PAREKH MANMOHAN	Pacific Bell
1975	Irwin John L	Pacific Telephone
	IRWIN JOHN	Pacific Telephone

449 VELASCO DR

<u>Year</u>	<u>Uses</u>	<u>Source</u>
2006	a CRUZ Jonathan	Haines Company, Inc.
2000	CHAN Thompson	Haines & Company
1986	Ramos R	Pacific Bell
1975	Vacant	Pacific Telephone

451 VELASCO DR

<u>Year</u>	<u>Uses</u>	<u>Source</u>
2006	a LAKE SINGH Migglon	Haines Company, Inc.
2000	SWETAVAGE Susan	Haines & Company
	SWETAVAGE Robt J Jr	Haines & Company
1996	Swetavage Robert J Jr & Susan	Pacific Bell
1986	Clemmons Lanita	Pacific Bell
1985	CLEMMONS LANITA	Pacific Bell
1975	Vacant	Pacific Telephone

453 VELASCO DR

<u>Year</u>	<u>Uses</u>	<u>Source</u>
1991	SWETAVAGE ROBERT J JR & SUSAN	PACIFIC BELL WHITE PAGES
	Swetavage Robert J Jr & Susan	PACIFIC BELL WHITE PAGES

461 VELASCO DR

<u>Year</u>	<u>Uses</u>	<u>Source</u>
2006	RAMIREZPedro	Haines Company, Inc.
2000	RAMIREZ Pedro	Haines & Company
1985	DUDLEY MELVIN	Pacific Bell
1980	Dudley Gary	Pacific Telephone
1975	Riggs Neva Mrs	Pacific Telephone

463 VELASCO DR

<u>Year</u>	<u>Uses</u>	<u>Source</u>
2006	SHAMSHAYOO Al Ien	Haines Company, Inc.
2000	RABBANIJamal	Haines & Company

465 VELASCO DR

<u>Year</u>	<u>Uses</u>	<u>Source</u>
2006	No Current Listing	Haines Company, Inc.
2000	GREEN Bidia	Haines & Company
1991	GREEN RONALD A	PACIFIC BELL WHITE PAGES
	Green Ronald A	PACIFIC BELL WHITE PAGES

<u>Year</u>	<u>Uses</u>	<u>Source</u>
1986	Hanna Enaam W	Pacific Bell
1985	HANNA SALAH K	Pacific Bell
1980	Grundke Ernst	Pacific Telephone
1975	POTEET MARQARET	Pacific Telephone
	Poteet Margt V Mrs	Pacific Telephone

467 VELASCO DR

<u>Year</u>	<u>Uses</u>	<u>Source</u>
2006	KHANGALDIAtodna	Haines Company, Inc.
2000	VELA Alberto	Haines & Company
1986	Smith L J	Pacific Bell
1985	SMITH LJ	Pacific Bell
1980	Smith LJ	Pacific Telephone

469 VELASCO DR

<u>Year</u>	<u>Uses</u>	<u>Source</u>
2006	a HOLGUIN Olivia	Haines Company, Inc.
2000	SERYANI Banibal	Haines & Company
1985	CRIPE DWAYNE	Pacific Bell
1980	Shah Vinay	Pacific Telephone
1975	Burngh Geo	Pacific Telephone
	BURN H GEO	Pacific Telephone

TARGET PROPERTY: ADDRESS NOT IDENTIFIED IN RESEARCH SOURCE

The following Target Property addresses were researched for this report, and the addresses were not identified in the research source.

Address Researched	Address Not Identified in Research Source
Blossom Hill Road/85 Freeway	2014, 2010, 2006, 2001, 2000, 1996, 1991, 1986, 1985, 1982, 1980, 1978, 1975,
	1974, 1970, 1968, 1966, 1965, 1964, 1963, 1962, 1960, 1957, 1955, 1950, 1946,
	1945 1942 1940 1936 1935 1931 1930 1926 1925 1922

ADJOINING PROPERTY: ADDRESSES NOT IDENTIFIED IN RESEARCH SOURCE

The following Adjoining Property addresses were researched for this report, and the addresses were not identified in research source.

Address Researched	Address Not Identified in Research Source
441 VELASCO DR	2014, 2010, 2001, 1996, 1991, 1982, 1980, 1978, 1974, 1970, 1968, 1966, 1965, 1964, 1963, 1962, 1960, 1957, 1955, 1950, 1946, 1945, 1942, 1940, 1936, 1935, 1931, 1930, 1926, 1925, 1922
443 VELASCO DR	2014, 2010, 2001, 1996, 1991, 1986, 1985, 1982, 1978, 1974, 1970, 1968, 1966, 1965, 1964, 1963, 1962, 1960, 1957, 1955, 1950, 1946, 1945, 1942, 1940, 1936, 1935, 1931, 1930, 1926, 1925, 1922
445 VELASCO DR	2014, 2010, 2001, 1996, 1991, 1986, 1985, 1982, 1980, 1978, 1974, 1970, 1968, 1966, 1965, 1964, 1963, 1962, 1960, 1957, 1955, 1950, 1946, 1945, 1942, 1940, 1936, 1935, 1931, 1930, 1926, 1925, 1922
447 VELASCO DR	2014, 2010, 2001, 1982, 1980, 1978, 1974, 1970, 1968, 1966, 1965, 1964, 1963, 1962, 1960, 1957, 1955, 1950, 1946, 1945, 1942, 1940, 1936, 1935, 1931, 1930, 1926, 1925, 1922
449 VELASCO DR	2014, 2010, 2001, 1996, 1991, 1985, 1982, 1980, 1978, 1974, 1970, 1968, 1966, 1965, 1964, 1963, 1962, 1960, 1957, 1955, 1950, 1946, 1945, 1942, 1940, 1936, 1935, 1931, 1930, 1926, 1925, 1922
451 VELASCO DR	2014, 2010, 2001, 1991, 1982, 1980, 1978, 1974, 1970, 1968, 1966, 1965, 1964, 1963, 1962, 1960, 1957, 1955, 1950, 1946, 1945, 1942, 1940, 1936, 1935, 1931, 1930, 1926, 1925, 1922
453 VELASCO DR	2014, 2010, 2006, 2001, 2000, 1996, 1986, 1985, 1982, 1980, 1978, 1975, 1974, 1970, 1968, 1966, 1965, 1964, 1963, 1962, 1960, 1957, 1955, 1950, 1946, 1945, 1942, 1940, 1936, 1935, 1931, 1930, 1926, 1925, 1922
461 VELASCO DR	2014, 2010, 2001, 1996, 1991, 1986, 1982, 1978, 1974, 1970, 1968, 1966, 1965, 1964, 1963, 1962, 1960, 1957, 1955, 1950, 1946, 1945, 1942, 1940, 1936, 1935, 1931, 1930, 1926, 1925, 1922
463 VELASCO DR	2014, 2010, 2001, 1996, 1991, 1986, 1985, 1982, 1980, 1978, 1975, 1974, 1970, 1968, 1966, 1965, 1964, 1963, 1962, 1960, 1957, 1955, 1950, 1946, 1945, 1942, 1940, 1936, 1935, 1931, 1930, 1926, 1925, 1922
465 VELASCO DR	2014, 2010, 2001, 1996, 1982, 1978, 1974, 1970, 1968, 1966, 1965, 1964, 1963, 1962, 1960, 1957, 1955, 1950, 1946, 1945, 1942, 1940, 1936, 1935, 1931, 1930, 1926, 1925, 1922
467 VELASCO DR	2014, 2010, 2001, 1996, 1991, 1982, 1978, 1975, 1974, 1970, 1968, 1966, 1965, 1964, 1963, 1962, 1960, 1957, 1955, 1950, 1946, 1945, 1942, 1940, 1936, 1935, 1931, 1930, 1926, 1925, 1922

Address Researched	Address Not Identified in Research Source
469 VELASCO DR	2014, 2010, 2001, 1996, 1991, 1986, 1982, 1978, 1974, 1970, 1968, 1966, 1965, 1964, 1963, 1962, 1960, 1957, 1955, 1950, 1946, 1945, 1942, 1940, 1936, 1935, 1931, 1930, 1926, 1925, 1922
5263 BLOSSOM AVE	2014, 2010, 2006, 2001, 2000, 1996, 1991, 1986, 1985, 1982, 1980, 1978, 1974, 1970, 1968, 1966, 1965, 1964, 1963, 1962, 1960, 1957, 1955, 1950, 1946, 1945, 1942, 1940, 1936, 1935, 1931, 1930, 1926, 1925, 1922
527 BLOSSOM HILL RD	2014, 2010, 2006, 2001, 2000, 1996, 1991, 1986, 1985, 1982, 1978, 1975, 1974, 1970, 1968, 1966, 1965, 1964, 1963, 1962, 1960, 1957, 1955, 1950, 1946, 1945, 1942, 1940, 1936, 1935, 1931, 1930, 1926, 1925, 1922
530 BLOSSOM HILL RD	2014, 2010, 2006, 2001, 2000, 1996, 1991, 1986, 1982, 1978, 1975, 1974, 1970, 1968, 1966, 1965, 1964, 1963, 1962, 1960, 1957, 1955, 1950, 1946, 1945, 1942, 1940, 1936, 1935, 1931, 1930, 1926, 1925, 1922
5351 DON JUAN CIR	2014, 2010, 2001, 1996, 1991, 1986, 1985, 1982, 1980, 1978, 1974, 1970, 1968, 1966, 1965, 1964, 1963, 1962, 1960, 1957, 1955, 1950, 1946, 1945, 1942, 1940, 1936, 1935, 1931, 1930, 1926, 1925, 1922
5355 DON JUAN CIR	2014, 2010, 2001, 1996, 1991, 1986, 1985, 1982, 1980, 1978, 1974, 1970, 1968, 1966, 1965, 1964, 1963, 1962, 1960, 1957, 1955, 1950, 1946, 1945, 1942, 1940, 1936, 1935, 1931, 1930, 1926, 1925, 1922
5359 DON JUAN CIR	2014, 2010, 2001, 1996, 1991, 1986, 1982, 1980, 1978, 1974, 1970, 1968, 1966, 1965, 1964, 1963, 1962, 1960, 1957, 1955, 1950, 1946, 1945, 1942, 1940, 1936, 1935, 1931, 1930, 1926, 1925, 1922
5363 DON JUAN CIR	2014, 2010, 2001, 1996, 1991, 1982, 1978, 1974, 1970, 1968, 1966, 1965, 1964, 1963, 1962, 1960, 1957, 1955, 1950, 1946, 1945, 1942, 1940, 1936, 1935, 1931, 1930, 1926, 1925, 1922
551 INDIAN AVE	2014, 2010, 2001, 2000, 1996, 1991, 1986, 1985, 1982, 1980, 1978, 1975, 1974, 1970, 1968, 1966, 1965, 1964, 1963, 1962, 1960, 1957, 1955, 1950, 1946, 1945, 1942, 1940, 1936, 1935, 1931, 1930, 1926, 1925, 1922
5512 DON ENRICO CT	2014, 2010, 2006, 2001, 1996, 1991, 1985, 1982, 1978, 1975, 1974, 1970, 1968, 1966, 1965, 1964, 1963, 1962, 1960, 1957, 1955, 1950, 1946, 1945, 1942, 1940, 1936, 1935, 1931, 1930, 1926, 1925, 1922
5516 DON ENRICO CT	2014, 2010, 2001, 1996, 1991, 1982, 1978, 1974, 1970, 1968, 1966, 1965, 1964, 1963, 1962, 1960, 1957, 1955, 1950, 1946, 1945, 1942, 1940, 1936, 1935, 1931, 1930, 1926, 1925, 1922
5517 DON OCTAVIO CT	2014, 2010, 2001, 1996, 1991, 1986, 1982, 1980, 1978, 1974, 1970, 1968, 1966, 1965, 1964, 1963, 1962, 1960, 1957, 1955, 1950, 1946, 1945, 1942, 1940, 1936, 1935, 1931, 1930, 1926, 1925, 1922
5519 DON OCTAVIO CT	2014, 2010, 2001, 1996, 1991, 1986, 1985, 1982, 1978, 1974, 1970, 1968, 1966, 1965, 1964, 1963, 1962, 1960, 1957, 1955, 1950, 1946, 1945, 1942, 1940, 1936, 1935, 1931, 1930, 1926, 1925, 1922
5520 DON ENRICO CT	2014, 2010, 2001, 1996, 1991, 1986, 1985, 1982, 1980, 1978, 1974, 1970, 1968, 1966, 1965, 1964, 1963, 1962, 1960, 1957, 1955, 1950, 1946, 1945, 1942, 1940, 1936, 1935, 1931, 1930, 1926, 1925, 1922
5520 Don Enrico Ct	2006, 2001, 2000, 1996, 1991, 1986, 1985, 1982, 1980, 1978, 1975, 1974, 1970, 1968, 1966, 1965, 1964, 1963, 1962, 1960, 1957, 1955, 1950, 1946, 1945, 1942, 1940, 1936, 1935, 1931, 1930, 1926, 1925, 1922
5523 DON OCTAVIO CT	2014, 2010, 2001, 1996, 1991, 1985, 1982, 1980, 1978, 1975, 1974, 1970, 1968, 1966, 1965, 1964, 1963, 1962, 1960, 1957, 1955, 1950, 1946, 1945, 1942, 1940, 1936, 1935, 1931, 1930, 1926, 1925, 1922
5524 DON ENRICO CT	2014, 2010, 2001, 1996, 1991, 1986, 1985, 1982, 1978, 1974, 1970, 1968, 1966, 1965, 1964, 1963, 1962, 1960, 1957, 1955, 1950, 1946, 1945, 1942, 1940, 1936, 1935, 1931, 1930, 1926, 1925, 1922

Address Researched	Address Not Identified in Research Source
5525 DON OCTAVIO CT	2014, 2010, 2001, 1996, 1991, 1986, 1985, 1982, 1980, 1978, 1974, 1970, 1968, 1966, 1965, 1964, 1963, 1962, 1960, 1957, 1955, 1950, 1946, 1945, 1942, 1940, 1936, 1935, 1931, 1930, 1926, 1925, 1922
5528 DON ENRICO CT	2014, 2010, 2001, 1996, 1991, 1982, 1980, 1978, 1974, 1970, 1968, 1966, 1965, 1964, 1963, 1962, 1960, 1957, 1955, 1950, 1946, 1945, 1942, 1940, 1936, 1935, 1931, 1930, 1926, 1925, 1922
5528 Don Enrico Ct	2010, 2006, 2001, 2000, 1996, 1991, 1986, 1985, 1982, 1980, 1978, 1975, 1974, 1970, 1968, 1966, 1965, 1964, 1963, 1962, 1960, 1957, 1955, 1950, 1946, 1945, 1942, 1940, 1936, 1935, 1931, 1930, 1926, 1925, 1922
5529 DON OCTAVIO CT	2014, 2010, 2001, 1996, 1991, 1986, 1985, 1982, 1978, 1974, 1970, 1968, 1966, 1965, 1964, 1963, 1962, 1960, 1957, 1955, 1950, 1946, 1945, 1942, 1940, 1936, 1935, 1931, 1930, 1926, 1925, 1922
5530 CHESBRO AVE	2014, 2010, 2001, 1996, 1991, 1986, 1985, 1982, 1980, 1978, 1975, 1974, 1970, 1968, 1966, 1965, 1964, 1963, 1962, 1960, 1957, 1955, 1950, 1946, 1945, 1942, 1940, 1936, 1935, 1931, 1930, 1926, 1925, 1922
5530 CHESBRO WAY	2014, 2010, 2006, 2001, 2000, 1996, 1991, 1986, 1985, 1982, 1978, 1975, 1974, 1970, 1968, 1966, 1965, 1964, 1963, 1962, 1960, 1957, 1955, 1950, 1946, 1945, 1942, 1940, 1936, 1935, 1931, 1930, 1926, 1925, 1922
5530 DON OCTAVIO CT	2014, 2010, 2001, 1996, 1991, 1986, 1985, 1982, 1980, 1978, 1974, 1970, 1968, 1966, 1965, 1964, 1963, 1962, 1960, 1957, 1955, 1950, 1946, 1945, 1942, 1940, 1936, 1935, 1931, 1930, 1926, 1925, 1922
5531 DON OCTAVIO CT	2014, 2010, 2001, 1996, 1991, 1986, 1985, 1982, 1980, 1978, 1974, 1970, 1968, 1966, 1965, 1964, 1963, 1962, 1960, 1957, 1955, 1950, 1946, 1945, 1942, 1940, 1936, 1935, 1931, 1930, 1926, 1925, 1922
5532 DON OCTAVIO CT	2014, 2010, 2001, 1996, 1986, 1985, 1982, 1980, 1978, 1974, 1970, 1968, 1966, 1965, 1964, 1963, 1962, 1960, 1957, 1955, 1950, 1946, 1945, 1942, 1940, 1936, 1935, 1931, 1930, 1926, 1925, 1922
5534 DON OCTAVIO CT	2014, 2010, 2001, 1996, 1986, 1985, 1982, 1980, 1978, 1974, 1970, 1968, 1966, 1965, 1964, 1963, 1962, 1960, 1957, 1955, 1950, 1946, 1945, 1942, 1940, 1936, 1935, 1931, 1930, 1926, 1925, 1922
5535 DON OCTAVIO CT	2014, 2010, 2001, 1991, 1986, 1982, 1980, 1978, 1974, 1970, 1968, 1966, 1965, 1964, 1963, 1962, 1960, 1957, 1955, 1950, 1946, 1945, 1942, 1940, 1936, 1935, 1931, 1930, 1926, 1925, 1922
5536 CHESBRO AVE	2014, 2010, 2006, 2001, 1991, 1986, 1985, 1982, 1978, 1975, 1974, 1970, 1968, 1966, 1965, 1964, 1963, 1962, 1960, 1957, 1955, 1950, 1946, 1945, 1942, 1940, 1936, 1935, 1931, 1930, 1926, 1925, 1922
5537 DON OCTAVIO CT	2014, 2010, 2001, 1996, 1991, 1986, 1982, 1978, 1974, 1970, 1968, 1966, 1965, 1964, 1963, 1962, 1960, 1957, 1955, 1950, 1946, 1945, 1942, 1940, 1936, 1935, 1931, 1930, 1926, 1925, 1922
5538 DON OCTAVIO CT	2014, 2010, 2006, 2001, 1991, 1986, 1982, 1980, 1978, 1974, 1970, 1968, 1966, 1965, 1964, 1963, 1962, 1960, 1957, 1955, 1950, 1946, 1945, 1942, 1940, 1936, 1935, 1931, 1930, 1926, 1925, 1922
5539 DON OCTAVIO CT	2014, 2010, 2001, 1991, 1982, 1980, 1978, 1974, 1970, 1968, 1966, 1965, 1964, 1963, 1962, 1960, 1957, 1955, 1950, 1946, 1945, 1942, 1940, 1936, 1935, 1931, 1930, 1926, 1925, 1922
554 BLOSSOM HILL RD	2014, 2010, 2001, 1982, 1980, 1978, 1975, 1974, 1970, 1968, 1966, 1965, 1964, 1963, 1962, 1960, 1957, 1955, 1950, 1946, 1945, 1942, 1940, 1936, 1935, 1931, 1930, 1926, 1925, 1922
554 Blossom Hill Rd	2006, 2001, 2000, 1996, 1991, 1986, 1985, 1982, 1980, 1978, 1975, 1974, 1970, 1968, 1966, 1965, 1964, 1963, 1962, 1960, 1957, 1955, 1950, 1946, 1945, 1942, 1940, 1936, 1935, 1931, 1930, 1926, 1922

Address Researched	Address Not Identified in Research Source
5541 CHESBRO AVE	2014, 2010, 2001, 1982, 1978, 1975, 1974, 1970, 1968, 1966, 1965, 1964, 1963, 1962, 1960, 1957, 1955, 1950, 1946, 1945, 1942, 1940, 1936, 1935, 1931, 1930, 1926, 1925, 1922
5542 CHESBRO AVE	2014, 2010, 2001, 1991, 1982, 1980, 1978, 1975, 1974, 1970, 1968, 1966, 1965, 1964, 1963, 1962, 1960, 1957, 1955, 1950, 1946, 1945, 1942, 1940, 1936, 1935, 1931, 1930, 1926, 1925, 1922
5547 CHESBRO AVE	2014, 2010, 2001, 1996, 1991, 1986, 1985, 1982, 1980, 1978, 1975, 1974, 1970, 1968, 1966, 1965, 1964, 1963, 1962, 1960, 1957, 1955, 1950, 1946, 1945, 1942, 1940, 1936, 1935, 1931, 1930, 1926, 1925, 1922
5547 Chesbro Ave	2006, 2001, 2000, 1996, 1991, 1986, 1985, 1982, 1980, 1978, 1975, 1974, 1970, 1968, 1966, 1965, 1964, 1963, 1962, 1960, 1957, 1955, 1950, 1946, 1945, 1942, 1940, 1936, 1935, 1931, 1930, 1926, 1925, 1922
5548 CHESBRO AVE	2014, 2010, 2001, 1996, 1991, 1986, 1985, 1982, 1980, 1978, 1975, 1974, 1970, 1968, 1966, 1965, 1964, 1963, 1962, 1960, 1957, 1955, 1950, 1946, 1945, 1942, 1940, 1936, 1935, 1931, 1930, 1926, 1925, 1922
5553 CHESBRO AVE	2014, 2010, 2001, 1996, 1991, 1986, 1985, 1982, 1980, 1978, 1975, 1974, 1970, 1968, 1966, 1965, 1964, 1963, 1962, 1960, 1957, 1955, 1950, 1946, 1945, 1942, 1940, 1936, 1935, 1931, 1930, 1926, 1925, 1922
5553 Chesbro Ave	2014, 2006, 2001, 2000, 1996, 1991, 1986, 1985, 1982, 1980, 1978, 1975, 1974, 1970, 1968, 1966, 1965, 1964, 1963, 1962, 1960, 1957, 1955, 1950, 1946, 1945, 1942, 1940, 1936, 1935, 1931, 1930, 1926, 1925, 1922
5554 Chesbro Ave	2010, 2006, 2001, 2000, 1996, 1991, 1986, 1985, 1982, 1980, 1978, 1975, 1974, 1970, 1968, 1966, 1965, 1964, 1963, 1962, 1960, 1957, 1955, 1950, 1946, 1945, 1942, 1940, 1936, 1935, 1931, 1930, 1926, 1925, 1922
5554 CHESBRO AVE	2014, 2010, 2001, 1996, 1982, 1980, 1978, 1975, 1974, 1970, 1968, 1966, 1965, 1964, 1963, 1962, 1960, 1957, 1955, 1950, 1946, 1945, 1942, 1940, 1936, 1935, 1931, 1930, 1926, 1925, 1922
5559 CHESBRO AVE	2014, 2010, 2001, 1996, 1991, 1986, 1982, 1978, 1975, 1974, 1970, 1968, 1966, 1965, 1964, 1963, 1962, 1960, 1957, 1955, 1950, 1946, 1945, 1942, 1940, 1936, 1935, 1931, 1930, 1926, 1925, 1922
5559 Chesbro Ave	2014, 2006, 2001, 2000, 1996, 1991, 1986, 1985, 1982, 1980, 1978, 1975, 1974, 1970, 1968, 1966, 1965, 1964, 1963, 1962, 1960, 1957, 1955, 1950, 1946, 1945, 1942, 1940, 1936, 1935, 1931, 1930, 1926, 1925, 1922
5560 CHESBRO AVE	2014, 2010, 2001, 1996, 1991, 1986, 1985, 1982, 1980, 1978, 1975, 1974, 1970, 1968, 1966, 1965, 1964, 1963, 1962, 1960, 1957, 1955, 1950, 1946, 1945, 1942, 1940, 1936, 1935, 1931, 1930, 1926, 1925, 1922
5563 INDIAN AVE	2014, 2010, 2006, 2001, 1996, 1991, 1986, 1985, 1982, 1980, 1978, 1975, 1974, 1970, 1968, 1966, 1965, 1964, 1963, 1962, 1960, 1957, 1955, 1950, 1946, 1945, 1942, 1940, 1936, 1935, 1931, 1930, 1926, 1925, 1922
5566 CHESBRO AVE	2014, 2010, 2001, 1996, 1991, 1986, 1985, 1982, 1978, 1975, 1974, 1970, 1968, 1966, 1965, 1964, 1963, 1962, 1960, 1957, 1955, 1950, 1946, 1945, 1942, 1940, 1936, 1935, 1931, 1930, 1926, 1925, 1922
5572 CHESBRO AVE	2014, 2010, 2001, 1996, 1991, 1986, 1985, 1982, 1980, 1978, 1975, 1974, 1970, 1968, 1966, 1965, 1964, 1963, 1962, 1960, 1957, 1955, 1950, 1946, 1945, 1942, 1940, 1936, 1935, 1931, 1930, 1926, 1925, 1922
5578 CHESBRO AVE	2014, 2010, 2001, 1996, 1982, 1980, 1978, 1975, 1974, 1970, 1968, 1966, 1965, 1964, 1963, 1962, 1960, 1957, 1955, 1950, 1946, 1945, 1942, 1940, 1936, 1935, 1931, 1930, 1926, 1925, 1922
5584 CHESBRO AVE	2014, 2010, 2001, 1996, 1982, 1980, 1978, 1975, 1974, 1970, 1968, 1966, 1965, 1964, 1963, 1962, 1960, 1957, 1955, 1950, 1946, 1945, 1942, 1940, 1936, 1935, 1931, 1930, 1926, 1925, 1922

Address Researched	Address Not Identified in Research Source
5585 CHESBRO AVE	2014, 2010, 2001, 1991, 1982, 1980, 1978, 1975, 1974, 1970, 1968, 1966, 1965, 1964, 1963, 1962, 1960, 1957, 1955, 1950, 1946, 1945, 1942, 1940, 1936, 1935, 1931, 1930, 1926, 1925, 1922
5589 CHESBRO AVE	2014, 2010, 2001, 1996, 1991, 1986, 1982, 1980, 1978, 1975, 1974, 1970, 1968, 1966, 1965, 1964, 1963, 1962, 1960, 1957, 1955, 1950, 1946, 1945, 1942, 1940, 1936, 1935, 1931, 1930, 1926, 1925, 1922
5590 CHESBRO AVE	2014, 2010, 2001, 1996, 1991, 1986, 1985, 1982, 1980, 1978, 1975, 1974, 1970, 1968, 1966, 1965, 1964, 1963, 1962, 1960, 1957, 1955, 1950, 1946, 1945, 1942, 1940, 1936, 1935, 1931, 1930, 1926, 1925, 1922
5603 INDIAN AVE	2014, 2010, 2001, 1996, 1991, 1986, 1982, 1980, 1978, 1974, 1968, 1966, 1965, 1964, 1963, 1962, 1960, 1957, 1955, 1950, 1946, 1945, 1942, 1940, 1936, 1935, 1931, 1930, 1926, 1925, 1922
5603 Indian Ave	2006, 2001, 2000, 1996, 1991, 1986, 1985, 1982, 1980, 1978, 1975, 1974, 1970, 1968, 1966, 1965, 1964, 1963, 1962, 1960, 1957, 1955, 1950, 1946, 1945, 1942, 1940, 1936, 1935, 1931, 1930, 1926, 1925, 1922
5609 INDIAN AVE	2014, 2010, 2001, 1996, 1991, 1982, 1980, 1978, 1974, 1968, 1966, 1965, 1964, 1963, 1962, 1960, 1957, 1955, 1950, 1946, 1945, 1942, 1940, 1936, 1935, 1931, 1930, 1926, 1925, 1922
5611 BLOSSOM AVE	2014, 2010, 2001, 1996, 1991, 1986, 1985, 1982, 1980, 1978, 1974, 1968, 1965, 1964, 1963, 1962, 1960, 1957, 1955, 1950, 1946, 1945, 1942, 1940, 1936, 1935, 1931, 1930, 1926, 1925, 1922
5612 DON ENRICO CT	2014, 2010, 2001, 2000, 1996, 1991, 1986, 1985, 1982, 1980, 1978, 1975, 1974, 1970, 1968, 1966, 1965, 1964, 1963, 1962, 1960, 1957, 1955, 1950, 1946, 1945, 1942, 1940, 1936, 1935, 1931, 1930, 1926, 1925, 1922
5615 CHESBRO AVE	2014, 2010, 2001, 1986, 1985, 1982, 1980, 1978, 1975, 1974, 1970, 1968, 1966, 1965, 1964, 1963, 1962, 1960, 1957, 1955, 1950, 1946, 1945, 1942, 1940, 1936, 1935, 1931, 1930, 1926, 1925, 1922
5615 CHESBRO WAY	2014, 2010, 2006, 2001, 2000, 1996, 1986, 1985, 1982, 1980, 1978, 1975, 1974, 1970, 1968, 1966, 1965, 1964, 1963, 1962, 1960, 1957, 1955, 1950, 1946, 1945, 1942, 1940, 1936, 1935, 1931, 1930, 1926, 1925, 1922
5615 INDIAN AVE	2014, 2010, 2001, 1991, 1982, 1978, 1974, 1968, 1966, 1965, 1964, 1963, 1962, 1960, 1957, 1955, 1950, 1946, 1945, 1942, 1940, 1936, 1935, 1931, 1930, 1926, 1925, 1922
5619 BLOSSOM AVE	2014, 2010, 2001, 1996, 1991, 1986, 1982, 1978, 1974, 1968, 1965, 1964, 1963, 1962, 1960, 1957, 1955, 1950, 1946, 1945, 1942, 1940, 1936, 1935, 1931, 1930, 1926, 1925, 1922
570 BLOSSOM HILL RD	2014, 2010, 2006, 2001, 1996, 1991, 1985, 1982, 1980, 1978, 1975, 1974, 1970, 1968, 1966, 1965, 1964, 1963, 1962, 1960, 1957, 1955, 1950, 1946, 1945, 1942, 1940, 1936, 1935, 1931, 1930, 1926, 1925, 1922
574 BLOSSOM HILL RD	2014, 2010, 2001, 1985, 1982, 1980, 1978, 1975, 1974, 1970, 1968, 1966, 1965, 1964, 1963, 1962, 1960, 1957, 1955, 1950, 1946, 1945, 1942, 1940, 1936, 1935, 1931, 1930, 1926, 1925, 1922
574 Blossom Hill Rd	2006, 2001, 2000, 1996, 1991, 1986, 1985, 1982, 1980, 1978, 1975, 1974, 1970, 1968, 1966, 1965, 1964, 1963, 1962, 1960, 1957, 1955, 1950, 1946, 1945, 1942, 1940, 1936, 1935, 1931, 1930, 1926, 1925, 1922
581 BLOSSOM HILL RD	2014, 2010, 2006, 2001, 2000, 1996, 1986, 1985, 1982, 1980, 1978, 1975, 1974, 1970, 1968, 1966, 1965, 1964, 1963, 1962, 1960, 1957, 1955, 1950, 1946, 1945, 1942, 1940, 1936, 1935, 1931, 1930, 1926, 1925, 1922
582 BLOSSOM HILL RD	2014, 2010, 2006, 2001, 1996, 1991, 1986, 1985, 1982, 1980, 1978, 1974, 1968, 1966, 1965, 1964, 1963, 1962, 1960, 1957, 1955, 1950, 1946, 1945, 1942, 1940, 1936, 1935, 1931, 1930, 1926, 1925, 1922

Address Researched	Address Not Identified in Research Source
584 BLOSSOM HILL RD	2014, 2010, 2006, 2001, 1996, 1986, 1985, 1982, 1980, 1978, 1975, 1974, 1970, 1968, 1966, 1965, 1964, 1963, 1962, 1960, 1957, 1955, 1950, 1946, 1945, 1942, 1940, 1936, 1935, 1931, 1930, 1926, 1925, 1922
586 BLOSSOM HILL RD	2014, 2010, 2001, 2000, 1996, 1991, 1986, 1985, 1982, 1980, 1978, 1975, 1974, 1970, 1968, 1966, 1965, 1964, 1963, 1962, 1960, 1957, 1955, 1950, 1946, 1945, 1942, 1940, 1936, 1935, 1931, 1930, 1926, 1925, 1922
586 Blossom Hill Rd	2006, 2001, 2000, 1996, 1991, 1986, 1985, 1982, 1980, 1978, 1975, 1974, 1970, 1968, 1966, 1965, 1964, 1963, 1962, 1960, 1957, 1955, 1950, 1946, 1945, 1942, 1940, 1936, 1935, 1931, 1930, 1926, 1925, 1922
588 Blossom Hill Rd	2006, 2001, 2000, 1996, 1991, 1986, 1985, 1982, 1980, 1978, 1975, 1974, 1970, 1968, 1966, 1965, 1964, 1963, 1962, 1960, 1957, 1955, 1950, 1946, 1945, 1942, 1940, 1936, 1935, 1931, 1930, 1926, 1925, 1922
588 BLOSSOM HILL RD	2014, 2010, 2006, 2001, 1986, 1985, 1982, 1980, 1978, 1975, 1974, 1970, 1968, 1966, 1965, 1964, 1963, 1962, 1960, 1957, 1955, 1950, 1946, 1945, 1942, 1940, 1936, 1935, 1931, 1930, 1926, 1925, 1922
590 BLOSSOM HILL RD	2014, 2010, 2001, 1986, 1985, 1982, 1980, 1978, 1974, 1968, 1966, 1965, 1964, 1963, 1962, 1960, 1957, 1955, 1950, 1946, 1945, 1942, 1940, 1936, 1935, 1931, 1930, 1926, 1925, 1922
590 Blossom Hill Rd	2006, 2001, 2000, 1996, 1991, 1986, 1985, 1982, 1980, 1978, 1975, 1974, 1970, 1968, 1966, 1965, 1964, 1963, 1962, 1960, 1957, 1955, 1950, 1946, 1945, 1942, 1940, 1936, 1935, 1931, 1930, 1926, 1925, 1922
601 BLOSSOM HILL RD	2014, 2010, 2006, 2001, 1996, 1985, 1982, 1980, 1978, 1975, 1974, 1970, 1968, 1966, 1965, 1964, 1963, 1962, 1960, 1957, 1955, 1950, 1946, 1945, 1942, 1940, 1936, 1935, 1931, 1930, 1926, 1925, 1922
605 BLOSSOM HILL RD	2014, 2010, 2006, 2001, 1996, 1991, 1986, 1982, 1978, 1974, 1970, 1968, 1966, 1965, 1964, 1963, 1962, 1960, 1957, 1955, 1950, 1946, 1945, 1942, 1940, 1936, 1935, 1931, 1930, 1926, 1925, 1922
606 BLOSSOM HILL RD	2014, 2010, 2006, 2001, 2000, 1996, 1991, 1986, 1985, 1982, 1980, 1978, 1975, 1974, 1968, 1966, 1965, 1964, 1963, 1962, 1960, 1957, 1955, 1950, 1946, 1945, 1942, 1940, 1936, 1935, 1931, 1930, 1926, 1925, 1922
608 BLOSSOM HILL RD	2014, 2010, 2006, 2001, 1996, 1991, 1986, 1985, 1982, 1980, 1978, 1975, 1974, 1970, 1968, 1966, 1965, 1964, 1963, 1962, 1960, 1957, 1955, 1950, 1946, 1945, 1942, 1940, 1936, 1935, 1931, 1930, 1926, 1925, 1922
611 BLOSSOM HILL RD	2014, 2010, 2001, 1985, 1982, 1980, 1978, 1975, 1974, 1970, 1968, 1966, 1965, 1964, 1963, 1962, 1960, 1957, 1955, 1950, 1946, 1945, 1942, 1940, 1936, 1935, 1931, 1930, 1926, 1925, 1922
613 BLOSSOM HILL RD	2014, 2010, 2001, 1985, 1982, 1980, 1978, 1975, 1974, 1970, 1968, 1966, 1965, 1964, 1963, 1962, 1960, 1957, 1955, 1950, 1946, 1945, 1942, 1940, 1936, 1935, 1931, 1930, 1926, 1925, 1922
613 Blossom Hill Rd	2014, 2006, 2001, 2000, 1996, 1991, 1986, 1985, 1982, 1980, 1978, 1975, 1974, 1970, 1968, 1966, 1965, 1964, 1963, 1962, 1960, 1957, 1955, 1950, 1946, 1945, 1942, 1940, 1936, 1935, 1931, 1930, 1926, 1925, 1922
615 Blossom Hill Rd	2006, 2001, 2000, 1996, 1991, 1986, 1985, 1982, 1980, 1978, 1975, 1974, 1970, 1968, 1966, 1965, 1964, 1963, 1962, 1960, 1957, 1955, 1950, 1946, 1945, 1942, 1940, 1936, 1935, 1931, 1930, 1926, 1925, 1922
615 BLOSSOM HILL RD	2014, 2010, 2001, 1985, 1982, 1980, 1978, 1975, 1974, 1970, 1968, 1966, 1965, 1964, 1963, 1962, 1960, 1957, 1955, 1950, 1946, 1945, 1942, 1940, 1936, 1935, 1931, 1930, 1926, 1925, 1922
617 BLOSSOM HILL RD	2014, 2010, 2001, 1991, 1986, 1985, 1982, 1980, 1978, 1975, 1974, 1970, 1968, 1966, 1965, 1964, 1963, 1962, 1960, 1957, 1955, 1950, 1946, 1945, 1942, 1940, 1936, 1935, 1931, 1930, 1926, 1925, 1922

Address Researched	Address Not Identified in Research Source
617 Blossom Hill Rd	2006, 2001, 2000, 1996, 1991, 1986, 1985, 1982, 1980, 1978, 1975, 1974, 1970, 1968, 1966, 1965, 1964, 1963, 1962, 1960, 1957, 1955, 1950, 1946, 1945, 1942, 1940, 1936, 1935, 1931, 1930, 1926, 1925, 1922
618 Blossom Hill Rd	2006, 2001, 2000, 1996, 1991, 1986, 1985, 1982, 1980, 1978, 1975, 1974, 1970, 1968, 1966, 1965, 1964, 1963, 1962, 1960, 1957, 1955, 1950, 1946, 1945, 1942, 1940, 1936, 1935, 1931, 1930, 1926, 1925, 1922
618 BLOSSOM HILL RD	2014, 2010, 2001, 1982, 1978, 1975, 1974, 1970, 1968, 1966, 1965, 1964, 1963, 1962, 1960, 1957, 1955, 1950, 1946, 1945, 1942, 1940, 1936, 1935, 1931, 1930, 1926, 1925, 1922
620 BLOSSOM HILL RD	2014, 2010, 2001, 1982, 1978, 1974, 1970, 1968, 1966, 1965, 1964, 1963, 1962, 1960, 1957, 1955, 1950, 1946, 1945, 1942, 1940, 1936, 1935, 1931, 1930, 1926, 1925, 1922
621 BLOSSOM HILL RD	2014, 2010, 2001, 1982, 1978, 1974, 1968, 1966, 1965, 1964, 1963, 1962, 1960, 1957, 1955, 1950, 1946, 1945, 1942, 1940, 1936, 1935, 1931, 1930, 1926, 1925, 1922
621 Blossom Hill Rd	2006, 2001, 2000, 1996, 1991, 1986, 1985, 1982, 1980, 1978, 1975, 1974, 1970, 1968, 1966, 1965, 1964, 1963, 1962, 1960, 1957, 1955, 1950, 1946, 1945, 1942, 1940, 1936, 1935, 1931, 1930, 1926, 1925, 1922
621 SHIRECREST CT	2014, 2010, 2001, 1996, 1985, 1982, 1980, 1978, 1975, 1974, 1970, 1968, 1966, 1965, 1964, 1963, 1962, 1960, 1957, 1955, 1950, 1946, 1945, 1942, 1940, 1936, 1935, 1931, 1930, 1926, 1925, 1922
623 BLOSSOM HILL RD	2014, 2010, 2006, 2001, 1996, 1991, 1986, 1985, 1982, 1980, 1978, 1975, 1974, 1970, 1968, 1966, 1965, 1964, 1963, 1962, 1960, 1957, 1955, 1950, 1946, 1945, 1942, 1940, 1936, 1935, 1931, 1930, 1926, 1925, 1922
625 BLOSSOM HILL RD	2014, 2010, 2006, 2001, 1996, 1991, 1986, 1985, 1982, 1980, 1978, 1975, 1974, 1970, 1968, 1966, 1965, 1964, 1963, 1962, 1960, 1957, 1955, 1950, 1946, 1945, 1942, 1940, 1936, 1935, 1931, 1930, 1926, 1925, 1922
626 BLOSSOM HILL RD	2014, 2010, 2006, 2001, 2000, 1996, 1986, 1985, 1982, 1980, 1978, 1975, 1974, 1970, 1968, 1966, 1965, 1964, 1963, 1962, 1960, 1957, 1955, 1950, 1946, 1945, 1942, 1940, 1936, 1935, 1931, 1930, 1926, 1925, 1922
627 SHIRECREST CT	2014, 2010, 2001, 1982, 1980, 1978, 1975, 1974, 1970, 1968, 1966, 1965, 1964, 1963, 1962, 1960, 1957, 1955, 1950, 1946, 1945, 1942, 1940, 1936, 1935, 1931, 1930, 1926, 1925, 1922
627 Shirecrest Ct	2014, 2006, 2001, 2000, 1996, 1991, 1986, 1985, 1982, 1980, 1978, 1975, 1974, 1970, 1968, 1966, 1965, 1964, 1963, 1962, 1960, 1957, 1955, 1950, 1946, 1945, 1942, 1940, 1936, 1935, 1931, 1930, 1926, 1925, 1922
633 SHIRECREST CT	2014, 2010, 2001, 1996, 1991, 1986, 1985, 1982, 1980, 1978, 1975, 1974, 1970, 1968, 1966, 1965, 1964, 1963, 1962, 1960, 1957, 1955, 1950, 1946, 1945, 1942, 1940, 1936, 1935, 1931, 1930, 1926, 1925, 1922
638 SHIRECREST CT	2014, 2010, 2001, 1996, 1991, 1986, 1982, 1980, 1978, 1975, 1974, 1970, 1968, 1966, 1965, 1964, 1963, 1962, 1960, 1957, 1955, 1950, 1946, 1945, 1942, 1940, 1936, 1935, 1931, 1930, 1926, 1925, 1922
639 SHIRECREST CT	2014, 2010, 2001, 1996, 1991, 1986, 1982, 1980, 1978, 1975, 1974, 1970, 1968, 1966, 1965, 1964, 1963, 1962, 1960, 1957, 1955, 1950, 1946, 1945, 1942, 1940, 1936, 1935, 1931, 1930, 1926, 1925, 1922
645 SHIRECREST CT	2014, 2010, 2001, 1996, 1991, 1986, 1985, 1982, 1980, 1978, 1975, 1974, 1970, 1968, 1966, 1965, 1964, 1963, 1962, 1960, 1957, 1955, 1950, 1946, 1945, 1942, 1940, 1936, 1935, 1931, 1930, 1926, 1925, 1922
645 Shirecrest Ct	2010, 2006, 2001, 2000, 1996, 1991, 1986, 1985, 1982, 1980, 1978, 1975, 1974, 1970, 1968, 1966, 1965, 1964, 1963, 1962, 1960, 1957, 1955, 1950, 1946, 1945, 1942, 1940, 1936, 1935, 1931, 1930, 1926, 1925, 1922

Address Researched	Address Not Identified in Research Source
6786 CHESBRO AVE	2014, 2010, 2006, 2001, 2000, 1996, 1991, 1986, 1985, 1982, 1980, 1978, 1975, 1974, 1968, 1966, 1965, 1964, 1963, 1962, 1960, 1957, 1955, 1950, 1946, 1945, 1942, 1940, 1936, 1935, 1931, 1930, 1926, 1925, 1922
6798 CHESBRO AVE	2014, 2010, 2006, 2001, 2000, 1996, 1991, 1986, 1985, 1982, 1980, 1978, 1975, 1974, 1968, 1966, 1965, 1964, 1963, 1962, 1960, 1957, 1955, 1950, 1946, 1945, 1942, 1940, 1936, 1935, 1931, 1930, 1926, 1925, 1922
6808 CHESBRO AVE	2014, 2010, 2006, 2001, 2000, 1996, 1991, 1986, 1985, 1982, 1980, 1978, 1975, 1974, 1968, 1966, 1965, 1964, 1963, 1962, 1960, 1957, 1955, 1950, 1946, 1945, 1942, 1940, 1936, 1935, 1931, 1930, 1926, 1925, 1922
6838 BLOSSOM AVE	2014, 2010, 2006, 2001, 2000, 1996, 1991, 1986, 1985, 1982, 1980, 1978, 1974, 1970, 1968, 1966, 1965, 1964, 1963, 1962, 1960, 1957, 1955, 1950, 1946, 1945, 1942, 1940, 1936, 1935, 1931, 1930, 1926, 1925, 1922
8536 CHESBRO AVE	2014, 2010, 2001, 2000, 1996, 1991, 1986, 1985, 1982, 1980, 1978, 1975, 1974, 1970, 1968, 1966, 1965, 1964, 1963, 1962, 1960, 1957, 1955, 1950, 1946, 1945, 1942, 1940, 1936, 1935, 1931, 1930, 1926, 1925, 1922

APPENDIX D EDR Radius Map™ Report with GeoCheck®

Blossom Hill

Blossom Hill Road/85 Freeway San Jose, CA 95123

Inquiry Number: 5231530.2s

March 22, 2018

The EDR Radius Map™ Report with GeoCheck®



6 Armstrong Road, 4th floor Shelton, CT 06484 Toll Free: 800.352.0050 www.edrnet.com

TABLE OF CONTENTS

SECTION	PAGE
Executive Summary.	ES1
Overview Map.	2
Detail Map.	
Map Findings Summary	4
Map Findings.	
Orphan Summary.	44
Government Records Searched/Data Currency Tracking	GR-1
GEOCHECK ADDENDUM	
Physical Setting Source Addendum	A-1
Physical Setting Source Summary	A-2
Physical Setting Source Map	A-7
Physical Setting Source Map Findings.	A-8
Physical Setting Source Records Searched	PSGR-1

Thank you for your business.Please contact EDR at 1-800-352-0050 with any questions or comments.

Disclaimer - Copyright and Trademark Notice

This Report contains certain information obtained from a variety of public and other sources reasonably available to Environmental Data Resources, Inc. It cannot be concluded from this Report that coverage information for the target and surrounding properties does not exist from other sources. NO WARRANTY EXPRESSED OR IMPLIED, IS MADE WHATSOEVER IN CONNECTION WITH THIS REPORT. ENVIRONMENTAL DATA RESOURCES, INC. SPECIFICALLY DISCLAIMS THE MAKING OF ANY SUCH WARRANTIES, INCLUDING WITHOUT LIMITATION, MERCHANTABILITY OR FITNESS FOR A PARTICULAR USE OR PURPOSE. ALL RISK IS ASSUMED BY THE USER. IN NO EVENT SHALL ENVIRONMENTAL DATA RESOURCES, INC. BE LIABLE TO ANYONE, WHETHER ARISING OUT OF ERRORS OR OMISSIONS, NEGLIGENCE, ACCIDENT OR ANY OTHER CAUSE, FOR ANY LOSS OF DAMAGE, INCLUDING, WITHOUT LIMITATION, SPECIAL, INCIDENTAL, CONSEQUENTIAL, OR EXEMPLARY DAMAGES. ANY LIABILITY ON THE PART OF ENVIRONMENTAL DATA RESOURCES, INC. IS STRICTLY LIMITED TO A REFUND OF THE AMOUNT PAID FOR THIS REPORT. Purchaser accepts this Report "AS IS". Any analyses, estimates, ratings, environmental risk levels or risk codes provided in this Report are provided for illustrative purposes only, and are not intended to provide, nor should they be interpreted as providing any facts regarding, or prediction or forecast of, any environmental risk for any property. Only a Phase I Environmental Site Assessment performed by an environmental professional can provide information regarding the environmental risk for any property. Additionally, the information provided in this Report is not to be construed as legal advice.

Copyright 2018 by Environmental Data Resources, Inc. All rights reserved. Reproduction in any media or format, in whole or in part, of any report or map of Environmental Data Resources, Inc., or its affiliates, is prohibited without prior written permission.

EDR and its logos (including Sanborn and Sanborn Map) are trademarks of Environmental Data Resources, Inc. or its affiliates. All other trademarks used herein are the property of their respective owners.

A search of available environmental records was conducted by Environmental Data Resources, Inc (EDR). The report was designed to assist parties seeking to meet the search requirements of EPA's Standards and Practices for All Appropriate Inquiries (40 CFR Part 312), the ASTM Standard Practice for Environmental Site Assessments (E 1527-13), the ASTM Standard Practice for Environmental Site Assessments for Forestland or Rural Property (E 2247-16), the ASTM Standard Practice for Limited Environmental Due Diligence: Transaction Screen Process (E 1528-14) or custom requirements developed for the evaluation of environmental risk associated with a parcel of real estate.

TARGET PROPERTY INFORMATION

ADDRESS

BLOSSOM HILL ROAD/85 FREEWAY SAN JOSE, CA 95123

COORDINATES

Latitude (North): 37.2516950 - 37° 15' 6.10" Longitude (West): 121.8409920 - 121° 50' 27.57"

Universal Tranverse Mercator: Zone 10 UTM X (Meters): 602787.5 UTM Y (Meters): 4123219.8

Elevation: 159 ft. above sea level

USGS TOPOGRAPHIC MAP ASSOCIATED WITH TARGET PROPERTY

Target Property Map: 5640414 SAN JOSE EAST, CA

Version Date: 2012

South Map: 5640420 SANTA TERESA HILLS, CA

Version Date: 2012

AERIAL PHOTOGRAPHY IN THIS REPORT

Portions of Photo from: 20140606 Source: USDA

MAPPED SITES SUMMARY

Target Property Address: BLOSSOM HILL ROAD/85 FREEWAY SAN JOSE, CA 95123

Click on Map ID to see full detail.

MAP ID	SITE NAME	ADDRESS	DATABASE ACRONYMS	RELATIVE ELEVATION	DIST (ft. & mi.) DIRECTION
1	SANTA CLARA COUNTY D	525 BLOSSOM HILL RD	CUPA Listings, HAZNET	Higher	483, 0.091, SE
A2	CSJ CANOAS INJECTION	616 BLOSSOM HILL RD	CUPA Listings, SAN JOSE HAZMAT	Lower	581, 0.110, SW
B3	SAMARITAN MEDICAL CA	554 BLOSSOM HILL RD	CUPA Listings, HAZNET	Higher	592, 0.112, SSE
B4	SAMARITAN MEDICAL CA	554 BLOSSOM HILL RD	SAN JOSE HAZMAT	Higher	592, 0.112, SSE
C5	EXXON SERVICE STATIO	621 BLOSSOM HILL RD.	RCRA-SQG, LUST, HIST LUST, HIST UST, CUPA	Higher	594, 0.112, WSW
C6	GAS N'GO	621 BLOSSOM HILL RD	LUST, HIST LUST	Higher	594, 0.112, WSW
C7	GAS N GO	621 BLOSSOM HILL RD	EDR Hist Auto	Higher	594, 0.112, WSW
C8	BLOSSOM HILL EXXON	621 BLOSSOM HILL RD	SWEEPS UST	Higher	594, 0.112, WSW
A9	PAUL J DEMETRUS DC	618 BLOSSOM HILL RD	CUPA Listings	Lower	608, 0.115, SW
C10	GAS N' GO	621 BLOSSOM HILL RD	CUPA Listings	Higher	655, 0.124, WSW
C11	GAS N' GO	621 BLOSSOM HILL RD	UST	Higher	655, 0.124, WSW
C12	BLOSSOM HILL TEST ON	621 BLOSSOM HILL RD	CUPA Listings	Higher	655, 0.124, WSW
C13	SAVE MONEY AUTO	621 BLOSSOM HILL RD	CUPA Listings	Higher	655, 0.124, WSW
14	KENTUCKY FRIED CHICK	626 BLOSSOM HILL RD	SAN JOSE HAZMAT	Higher	988, 0.187, SW
15	PARKER, REX A. & KAT	424 AVENIDA ARBOLES	HIST CORTESE	Higher	1168, 0.221, NNE
D16	SALLY BEAUTY SUPPLIE	644 BLOSSOM HILL RD	CUPA Listings, HAZNET	Higher	1255, 0.238, WSW
D17	REPLANET LLC	646 BLOSSOM HILL RD	SWRCY	Higher	1255, 0.238, WSW
18	IA 062613 SCVTA-LIGH	CHESBRO AV @ SOUTHCR	CUPA Listings	Higher	1313, 0.249, WNW
E19	SUNRISE 76	696 BLOSSOM HILL RD	LUST, SWEEPS UST, CUPA Listings, HAZNET, HIST	Higher	1630, 0.309, WSW
E20	UNOCAL #5444	696 BLOSSOM HILL RD	LUST, HIST LUST	Higher	1630, 0.309, WSW
E21	CONOCOPHILLIPS # 544	696 BLOSSOM HILL RD	LUST, HIST LUST	Higher	1630, 0.309, WSW
F22	KELLY MOORE PAINT CO	469 BLOSSOM HILL RD	SLIC	Higher	2386, 0.452, East
F23	KELLY MOORE PAINT CO	469 BLOSSOM HILL RD	SEMS-ARCHIVE, SLIC, SAN JOSE HAZMAT	Higher	2386, 0.452, East
24	SPRINGDALE GARDEN CE	461 BLOSSOM HILL RD	LUST, HIST LUST, CUPA Listings, HIST CORTESE	Higher	2621, 0.496, East

TARGET PROPERTY SEARCH RESULTS

The target property was not listed in any of the databases searched by EDR.

DATABASES WITH NO MAPPED SITES

No mapped sites were found in EDR's search of available ("reasonably ascertainable ") government records either on the target property or within the search radius around the target property for the following databases:

STANDARD ENVIRONMENTAL RECORDS

Federal NPL site list	
NPL	
Proposed NPL	Proposed National Priority List Sites
NPL LIENS	- Federal Superrund Liens
Federal Delisted NPL site lis	st
Delisted NPL	National Priority List Deletions
	•
Federal CERCLIS list	
	Federal Facility Site Information listing
SEMS	Superfund Enterprise Management System
5. / / DODA CODDACTO	6
Federal RCRA CORRACTS	
CORRACTS	Corrective Action Report
Federal RCRA non-CORRA	CTC TCD facilities list
RCRA-TSDF	RCRA - Treatment, Storage and Disposal
5- days DODA	
Federal RCRA generators li	
	RCRA - Large Quantity Generators
RCRA-CESQG	RCRA - Conditionally Exempt Small Quantity Generator
Federal institutional control	ls / engineering controls registries
	Land Use Control Information System
US FNG CONTROLS	Engineering Controls Sites List
	Sites with Institutional Controls

US INST CONTROL..... Sites with Institutional Controls

ERNS..... Emergency Response Notification System

Federal ERNS list

State- and tribal - equivalent NPL

RESPONSE...... State Response Sites

State- and tribal - equivalent CERCLIS

ENVIROSTOR EnviroStor Database

State and tribal landfill and/or solid waste disposal site lists

SWF/LF..... Solid Waste Information System

State and tribal leaking storage tank lists

INDIAN LUST..... Leaking Underground Storage Tanks on Indian Land

State and tribal registered storage tank lists

FEMA UST...... Underground Storage Tank Listing

AST..... Aboveground Petroleum Storage Tank Facilities INDIAN UST..... Underground Storage Tanks on Indian Land

State and tribal voluntary cleanup sites

INDIAN VCP..... Voluntary Cleanup Priority Listing VCP......Voluntary Cleanup Program Properties

State and tribal Brownfields sites

BROWNFIELDS..... Considered Brownfieds Sites Listing

ADDITIONAL ENVIRONMENTAL RECORDS

Local Brownfield lists

US BROWNFIELDS..... A Listing of Brownfields Sites

Local Lists of Landfill / Solid Waste Disposal Sites

WMUDS/SWAT..... Waste Management Unit Database HAULERS...... Registered Waste Tire Haulers Listing

INDIAN ODI...... Report on the Status of Open Dumps on Indian Lands

Local Lists of Hazardous waste / Contaminated Sites

US HIST CDL..... Delisted National Clandestine Laboratory Register

HIST Cal-Sites Database

SCH..... School Property Evaluation Program

CDL..... Clandestine Drug Labs Toxic Pits...... Toxic Pits Cleanup Act Sites

US CDL...... National Clandestine Laboratory Register

Local Lists of Registered Storage Tanks

CA FID UST..... Facility Inventory Database

Local Land Records

LIENS...... Environmental Liens Listing
LIENS 2...... CERCLA Lien Information
DEED....... Deed Restriction Listing

Records of Emergency Release Reports

HMIRS...... Hazardous Materials Information Reporting System CHMIRS..... California Hazardous Material Incident Report System

LDS....... Land Disposal Sites Listing
MCS...... Military Cleanup Sites Listing
SPILLS 90...... SPILLS 90 data from FirstSearch

Other Ascertainable Records

RCRA NonGen / NLR...... RCRA - Non Generators / No Longer Regulated

FUDS....... Formerly Used Defense Sites DOD...... Department of Defense Sites

SCRD DRYCLEANERS...... State Coalition for Remediation of Drycleaners Listing

US FIN ASSUR_____ Financial Assurance Information

EPA WATCH LIST..... EPA WATCH LIST

TSCA..... Toxic Substances Control Act

TRIS...... Toxic Chemical Release Inventory System

RAATS...... RCRA Administrative Action Tracking System

ICIS...... Integrated Compliance Information System

FTTS......FIFŘA/ TSCA Tracking System - FIFŘA (Federal Insecticide, Fungicide, & Rodenticide

Act)/TSCA (Toxic Substances Control Act)

COAL ASH EPA..... Coal Combustion Residues Surface Impoundments List

PCB TRANSFORMER...... PCB Transformer Registration Database

RADINFO...... Radiation Information Database

HIST FTTS..... FIFRA/TSCA Tracking System Administrative Case Listing

DOT OPS..... Incident and Accident Data

CONSENT...... Superfund (CERCLA) Consent Decrees

INDIAN RESERV.....Indian Reservations

FUSRAP..... Formerly Utilized Sites Remedial Action Program

UMTRA..... Uranium Mill Tailings Sites

LEAD SMELTERS..... Lead Smelter Sites

US AIRS..... Aerometric Information Retrieval System Facility Subsystem

US MINES Master Index File

ABANDONED MINES..... Abandoned Mines

FINDS..... Facility Index System/Facility Registry System

UXO...... Unexploded Ordnance Sites

DOCKET HWC..... Hazardous Waste Compliance Docket Listing ECHO..... Enforcement & Compliance History Information

FUELS PROGRAM...... EPA Fuels Program Registered Listing CA BOND EXP. PLAN...... Bond Expenditure Plan

Cortese "Cortese" Hazardous Waste & Substances Sites List DRYCLEANERS Cleaner Facilities

EMI..... Emissions Inventory Data ENF..... Enforcement Action Listing

Financial Assurance Information Listing

HAZNET Facility and Manifest Data

ICE.....ICE

HWP..... EnviroStor Permitted Facilities Listing

HWT...... Registered Hazardous Waste Transporter Database

MINES..... Mines Site Location Listing

MWMP..... Medical Waste Management Program Listing

NPDES Permits Listing

PEST LIC..... Pesticide Regulation Licenses Listing

PROC...... Certified Processors Database

Notify 65..... Proposition 65 Records

UIC Listing

WASTEWATER PITS..... Oil Wastewater Pits Listing WDS...... Waste Discharge System

WIP..... Well Investigation Program Case List

EDR HIGH RISK HISTORICAL RECORDS

EDR Exclusive Records

EDR MGP..... EDR Proprietary Manufactured Gas Plants

EDR Hist Cleaner EDR Exclusive Historical Cleaners

EDR RECOVERED GOVERNMENT ARCHIVES

Exclusive Recovered Govt. Archives

RGA LUST...... Recovered Government Archive Leaking Underground Storage Tank

SURROUNDING SITES: SEARCH RESULTS

Surrounding sites were identified in the following databases.

Elevations have been determined from the USGS Digital Elevation Model and should be evaluated on a relative (not an absolute) basis. Relative elevation information between sites of close proximity should be field verified. Sites with an elevation equal to or higher than the target property have been differentiated below from sites with an elevation lower than the target property.

Page numbers and map identification numbers refer to the EDR Radius Map report where detailed data on individual sites can be reviewed.

Sites listed in **bold italics** are in multiple databases.

Unmappable (orphan) sites are not considered in the foregoing analysis.

STANDARD ENVIRONMENTAL RECORDS

Federal CERCLIS NFRAP site list

SEMS-ARCHIVE: SEMS-ARCHIVE (Superfund Enterprise Management System Archive) tracks sites that have no further interest under the Federal Superfund Program based on available information. The list was formerly known as the CERCLIS-NFRAP, renamed to SEMS ARCHIVE by the EPA in 2015. EPA may perform a minimal level of assessment work at a site while it is archived if site conditions change and/or new information becomes available. Archived sites have been removed and archived from the inventory of SEMS sites. Archived status indicates that, to the best of EPA's knowledge, assessment at a site has been completed and that EPA has determined no further steps will be taken to list the site on the National Priorities List (NPL), unless information indicates this decision was not appropriate or other considerations require a recommendation for listing at a later time. The decision does not necessarily mean that there is no hazard associated with a given site; it only means that, based upon available information, the location is not judged to be potential NPL site.

A review of the SEMS-ARCHIVE list, as provided by EDR, and dated 12/11/2017 has revealed that there is 1 SEMS-ARCHIVE site within approximately 0.5 miles of the target property.

Equal/Higher Elevation	Address	Direction / Distance	Map ID	Page
KELLY MOORE PAINT CO	469 BLOSSOM HILL RD	E 1/4 - 1/2 (0.452 mi.)	F23	40

Federal RCRA generators list

RCRA-SQG: RCRAInfo is EPA's comprehensive information system, providing access to data supporting the Resource Conservation and Recovery Act (RCRA) of 1976 and the Hazardous and Solid Waste Amendments (HSWA) of 1984. The database includes selective information on sites which generate, transport, store, treat and/or dispose of hazardous waste as defined by the Resource Conservation and Recovery Act (RCRA). Small quantity generators (SQGs) generate between 100 kg and 1,000 kg of hazardous waste per month.

A review of the RCRA-SQG list, as provided by EDR, and dated 12/11/2017 has revealed that there is 1 RCRA-SQG site within approximately 0.25 miles of the target property.

Equal/Higher Elevation	Address	Direction / Distance	Map ID	Page
EXXON SERVICE STATIO	621 BLOSSOM HILL RD.	WSW 0 - 1/8 (0.112 mi.)	C5	12

State and tribal leaking storage tank lists

LUST: Leaking Underground Storage Tank (LUST) Sites included in GeoTracker. GeoTracker is the Water Boards data management system for sites that impact, or have the potential to impact, water quality in California, with emphasis on groundwater.

A review of the LUST list, as provided by EDR, has revealed that there are 6 LUST sites within approximately 0.5 miles of the target property.

Equal/Higher Elevation	Address	Direction / Distance	Map ID	Page
EXXON SERVICE STATIO	621 BLOSSOM HILL RD.	WSW 0 - 1/8 (0.112 mi.)	C5	12
Database: LUST Date of Government	Version: 03/12/2018			

Database: LUST SANTA CLARA, Date of Government Version: 03/03/2014 Database: LUST REG 2, Date of Government Version: 09/30/2004

Status: Completed - Case Closed Facility Status: Case Closed Date Closed: 07/17/1998 Global Id: T0608500584 Global Id: T0608581738 SCVWD ID: 08S1E10J02F SCVWD ID: 08S1E10J01F

date9: 7/17/1998

GAS N'GO 621 BLOSSOM HILL RD WSW 0 - 1/8 (0.112 mi.) C6 23

Detabase: LLIST REG 2 Data of Government Version: 00/20/2004

Database: LUST REG 2, Date of Government Version: 09/30/2004

Facility Status: Remedial action (cleanup) Underway

SUNRISE 76 696 BLOSSOM HILL RD WSW 1/4 - 1/2 (0.309 mi.) E19 30

Database: LUST, Date of Government Version: 03/12/2018

Database: LUST SANTA CLARA, Date of Government Version: 03/03/2014

Status: Completed - Case Closed

Date Closed: 01/11/2001
Date Closed: 02/24/2006
Date Closed: 08/27/1996
Global Id: T0608590626
Global Id: T0608502224
Global Id: T0608501535
SCVWD ID: 08S1E10K02F
SCVWD ID: 08S1E10K03F
SCVWD ID: 08S1E10K01F

UNOCAL #5444 696 BLOSSOM HILL RD WSW 1/4 - 1/2 (0.309 mi.) E20 38

Database: LUST REG 2, Date of Government Version: 09/30/2004

Facility Status: Case Closed

date9: 8/27/1996 date9: 1/11/2001

CONOCOPHILLIPS # 544 696 BLOSSOM HILL RD WSW 1/4 - 1/2 (0.309 mi.) E21 39

Database: LUST REG 2, Date of Government Version: 09/30/2004

Facility Status: Preliminary site assessment underway

SPRINGDALE GARDEN CE 461 BLOSSOM HILL RD E 1/4 - 1/2 (0.496 mi.) 24 41

Database: LUST, Date of Government Version: 03/12/2018

Database: LUST SANTA CLARA, Date of Government Version: 03/03/2014

Database: LUST REG 2, Date of Government Version: 09/30/2004

Status: Completed - Case Closed Facility Status: Case Closed Date Closed: 06/17/1996 Global Id: T0608501352 SCVWD ID: 08S1E11F02F

date9: 6/17/1996

SLIC: Cleanup Program Sites (CPS; also known as Site Cleanups [SC] and formerly known as Spills, Leaks, Investigations, and Cleanups [SLIC] sites) included in GeoTracker. GeoTracker is the Water Boards data management system for sites that impact, or have the potential to impact, water quality in California, with emphasis on groundwater.

A review of the SLIC list, as provided by EDR, has revealed that there are 2 SLIC sites within approximately 0.5 miles of the target property.

Equal/Higher Elevation	Address	Direction / Distance	Map ID	Page
KELLY MOORE PAINT CO	469 BLOSSOM HILL RD	E 1/4 - 1/2 (0.452 mi.)	F22	39
Database: SLIC REG 2, Date of Gover	nment Version: 09/30/2004			

Facility Id: 43S0194

KELLY MOORE PAINT CO 469 BLOSSOM HILL RD E 1/4 - 1/2 (0.452 mi.) F23 40

Database: SLIC REG 2, Date of Government Version: 09/30/2004

Facility Id: 43-1953

HIST LUST: A listing of open and closed leaking underground storage tanks. This listing is no longer updated by the county. Leaking underground storage tanks are now handled by the Department of Environmental Health.

A review of the HIST LUST list, as provided by EDR, and dated 03/29/2005 has revealed that there are 5 HIST LUST sites within approximately 0.5 miles of the target property.

Equal/Higher Elevation	Address	Direction / Distance	Map ID	Page
EXXON SERVICE STATIO SCVWD ID: 08S1E10J01	621 BLOSSOM HILL RD.	WSW 0 - 1/8 (0.112 mi.)	C5	12
GAS N'GO SCVWD ID: 08S1E10J02	621 BLOSSOM HILL RD	WSW 0 - 1/8 (0.112 mi.)	C6	23
UNOCAL #5444 SCVWD ID: 08S1E10K01 SCVWD ID: 08S1E10K02	696 BLOSSOM HILL RD	WSW 1/4 - 1/2 (0.309 mi.)	E20	38
CONOCOPHILLIPS # 544 SCVWD ID: 08S1E10K03	696 BLOSSOM HILL RD	WSW 1/4 - 1/2 (0.309 mi.)	E21	39
SPRINGDALE GARDEN CE SCVWD ID: 08S1E11F02	461 BLOSSOM HILL RD	E 1/4 - 1/2 (0.496 mi.)	24	41

State and tribal registered storage tank lists

UST: The Underground Storage Tank database contains registered USTs. USTs are regulated under Subtitle I of the Resource Conservation and Recovery Act (RCRA). The data come from the State Water Resources Control Board's Hazardous Substance Storage Container Database.

A review of the UST list, as provided by EDR, has revealed that there is 1 UST site within approximately 0.25 miles of the target property.

Equal/Higher Elevation	Address	Direction / Distance	Map ID	Page
GAS N' GO	621 BLOSSOM HILL RD	WSW 0 - 1/8 (0.124 mi.)	C11	26
Database: UST, Date of Governmen	t Version: 12/11/2017			

Facility Id: FA0271261

ADDITIONAL ENVIRONMENTAL RECORDS

Local Lists of Landfill / Solid Waste Disposal Sites

SWRCY: A listing of recycling facilities in California.

A review of the SWRCY list, as provided by EDR, and dated 12/11/2017 has revealed that there is 1

SWRCY site within approximately 0.5 miles of the target property.

Equal/Higher Elevation	Address	Direction / Distance	Map ID	Page
REPLANET LLC	646 BLOSSOM HILL RD	WSW 1/8 - 1/4 (0.238 mi.)	D17	29
Cert Id: RC155579.001				

Local Lists of Registered Storage Tanks

SWEEPS UST: Statewide Environmental Evaluation and Planning System. This underground storage tank listing was updated and maintained by a company contacted by the SWRCB in the early 1990's. The listing is no longer updated or maintained. The local agency is the contact for more information on a site on the SWEEPS list

A review of the SWEEPS UST list, as provided by EDR, and dated 06/01/1994 has revealed that there is 1 SWEEPS UST site within approximately 0.25 miles of the target property.

Equal/Higher Elevation	Address	Direction / Distance	Map ID	Page
BLOSSOM HILL EXXON	621 BLOSSOM HILL RD	WSW 0 - 1/8 (0.112 mi.)	C8	24
Comp Number: 402139				

HIST UST: Historical UST Registered Database.

A review of the HIST UST list, as provided by EDR, and dated 10/15/1990 has revealed that there is 1 HIST UST site within approximately 0.25 miles of the target property.

Equal/Higher Elevation	Address	Direction / Distance	Map ID	Page	
EXXON SERVICE STATIO Facility Id: 00000023968	621 BLOSSOM HILL RD.	WSW 0 - 1/8 (0.112 mi.)	C5	12	

Other Ascertainable Records

CUPA Listings: A listing of sites included in the county's Certified Unified Program Agency database. California's Secretary for Environmental Protection established the unified hazardous materials and hazardous waste regulatory program as required by chapter 6.11 of the California Health and Safety Code. The Unified Program consolidates the administration, permits, inspections, and enforcement activities.

A review of the CUPA Listings list, as provided by EDR, has revealed that there are 10 CUPA Listings sites within approximately 0.25 miles of the target property.

Equal/Higher Elevation	Address	Direction / Distance		Page
SANTA CLARA COUNTY D Database: CUPA SANTA CLARA, Da	525 BLOSSOM HILL RD te of Government Version: 02/20/2	SE 0 - 1/8 (0.091 mi.) 018	1	8
SAMARITAN MEDICAL CA Database: CUPA SANTA CLARA, Da	554 BLOSSOM HILL RD te of Government Version: 02/20/2	SSE 0 - 1/8 (0.112 mi.) 018	В3	10
EXXON SERVICE STATIO Database: CUPA SANTA CLARA, Da	621 BLOSSOM HILL RD. te of Government Version: 02/20/2	WSW 0 - 1/8 (0.112 mi.) 018	C5	12
GAS N' GO Database: CUPA SANTA CLARA Da	621 BLOSSOM HILL RD	WSW 0 - 1/8 (0.124 mi.)	C10	26

Equal/Higher Elevation	Address	Direction / Distance	Map ID	Page	
BLOSSOM HILL TEST ON Database: CUPA SANTA CLARA, Date of	621 BLOSSOM HILL RD Government Version: 02/20/201	WSW 0 - 1/8 (0.124 mi.) 8	C12	27	
SAVE MONEY AUTO Database: CUPA SANTA CLARA, Date of	C13	27			
SALLY BEAUTY SUPPLIE Database: CUPA SANTA CLARA, Date of	644 BLOSSOM HILL RD Government Version: 02/20/201	WSW 1/8 - 1/4 (0.238 mi.) 8	D16	28	
IA 062613 SCVTA-LIGH Database: CUPA SANTA CLARA, Date of	CHESBRO AV @ SOUTHCR Government Version: 02/20/201	WNW 1/8 - 1/4 (0.249 mi.) 8	18	30	

Lower Elevation	Address Direction / Distance		Map ID	Page
CSJ CANOAS INJECTION	616 BLOSSOM HILL RD	SW 0 - 1/8 (0.110 mi.)	A2	10
Database: CUPA SANTA CLARA, D	Pate of Government Version: 02/20/2	018		
PAUL J DEMETRUS DC	618 BLOSSOM HILL RD	SW 0 - 1/8 (0.115 mi.)	A9	26
Database: CUPA SANTA CLARA, D	Pate of Government Version: 02/20/2	018		

HIST CORTESE: The sites for the list are designated by the State Water Resource Control Board [LUST], the Integrated Waste Board [SWF/LS], and the Department of Toxic Substances Control [CALSITES]. This listing is no longer updated by the state agency.

A review of the HIST CORTESE list, as provided by EDR, and dated 04/01/2001 has revealed that there are 4 HIST CORTESE sites within approximately 0.5 miles of the target property.

Equal/Higher Elevation	Address	Direction / Distance	Map ID	Page	
EXXON SERVICE STATIO Reg ld: 43-0542	621 BLOSSOM HILL RD.	WSW 0 - 1/8 (0.112 mi.)	C5	12	
PARKER, REX A. & KAT Reg Id: 6A189103N01	424 AVENIDA ARBOLES	NNE 1/8 - 1/4 (0.221 mi.)	15	27	
SUNRISE 76 Reg ld: 43-1575	696 BLOSSOM HILL RD	WSW 1/4 - 1/2 (0.309 mi.)	E19	30	
SPRINGDALE GARDEN CE Reg ld: 43-1376	461 BLOSSOM HILL RD	E 1/4 - 1/2 (0.496 mi.)	24	41	

SAN JOSE HAZMAT: San Jose Hazmat Facilities.

A review of the SAN JOSE HAZMAT list, as provided by EDR, and dated 02/04/2018 has revealed that there are 4 SAN JOSE HAZMAT sites within approximately 0.25 miles of the target property.

Equal/Higher Elevation	Address	Direction / Distance	Map ID	Page
SAMARITAN MEDICAL CA File Num: 409496	554 BLOSSOM HILL RD	SSE 0 - 1/8 (0.112 mi.)	B4	12
EXXON SERVICE STATIO File Num: 402139	621 BLOSSOM HILL RD.	621 BLOSSOM HILL RD. WSW 0 - 1/8 (0.112 mi.)		
KENTUCKY FRIED CHICK File Num: 404491	626 BLOSSOM HILL RD	SW 1/8 - 1/4 (0.187 mi.)	14	27
Lower Elevation	Address	Direction / Distance	Map ID	Page
CSJ CANOAS INJECTION 616 BLOSSOM HIL		SW 0 - 1/8 (0.110 mi.)	A2	10

File Num: 406343

EDR HIGH RISK HISTORICAL RECORDS

EDR Exclusive Records

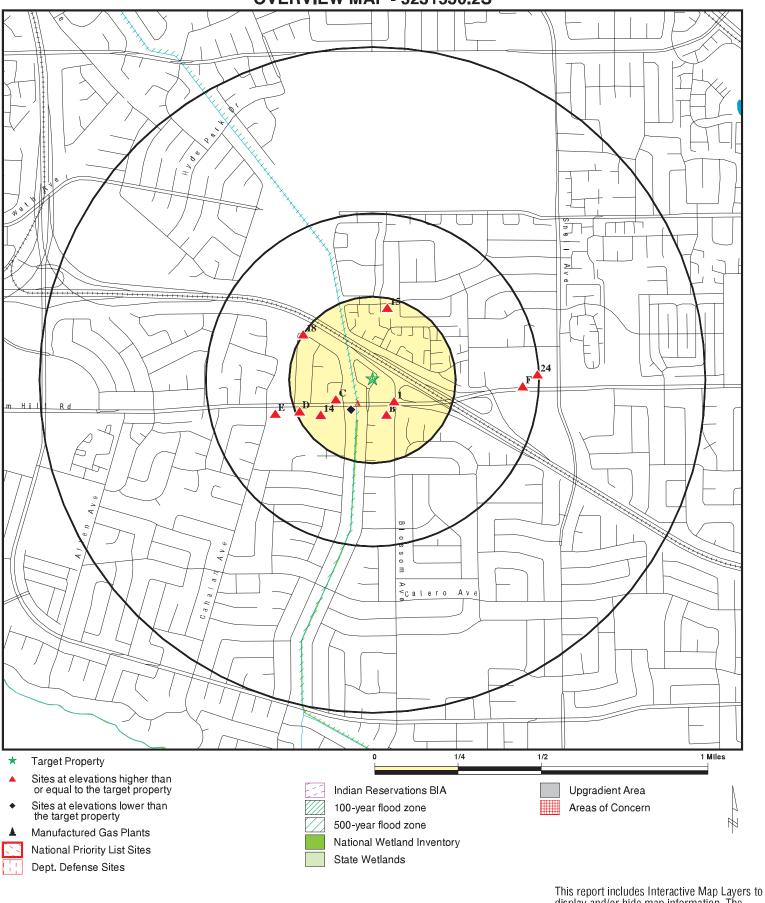
EDR Hist Auto: EDR has searched selected national collections of business directories and has collected listings of potential gas station/filling station/service station sites that were available to EDR researchers. EDR's review was limited to those categories of sources that might, in EDR's opinion, include gas station/filling station/service station establishments. The categories reviewed included, but were not limited to gas, gas station, gasoline station, filling station, auto, automobile repair, auto service station, service station, etc. This database falls within a category of information EDR classifies as "High Risk Historical Records", or HRHR. EDR's HRHR effort presents unique and sometimes proprietary data about past sites and operations that typically create environmental concerns, but may not show up in current government records searches.

A review of the EDR Hist Auto list, as provided by EDR, has revealed that there is 1 EDR Hist Auto site within approximately 0.125 miles of the target property.

Equal/Higher Elevation	Address	Direction / Distance	Map ID	Page
GAS N GO	621 BLOSSOM HILL RD	WSW 0 - 1/8 (0.112 mi.)	C7	24

There were no unmapped sites in this report.

OVERVIEW MAP - 5231530.2S



This report includes Interactive Map Layers to display and/or hide map information. The legend includes only those icons for the default map view.

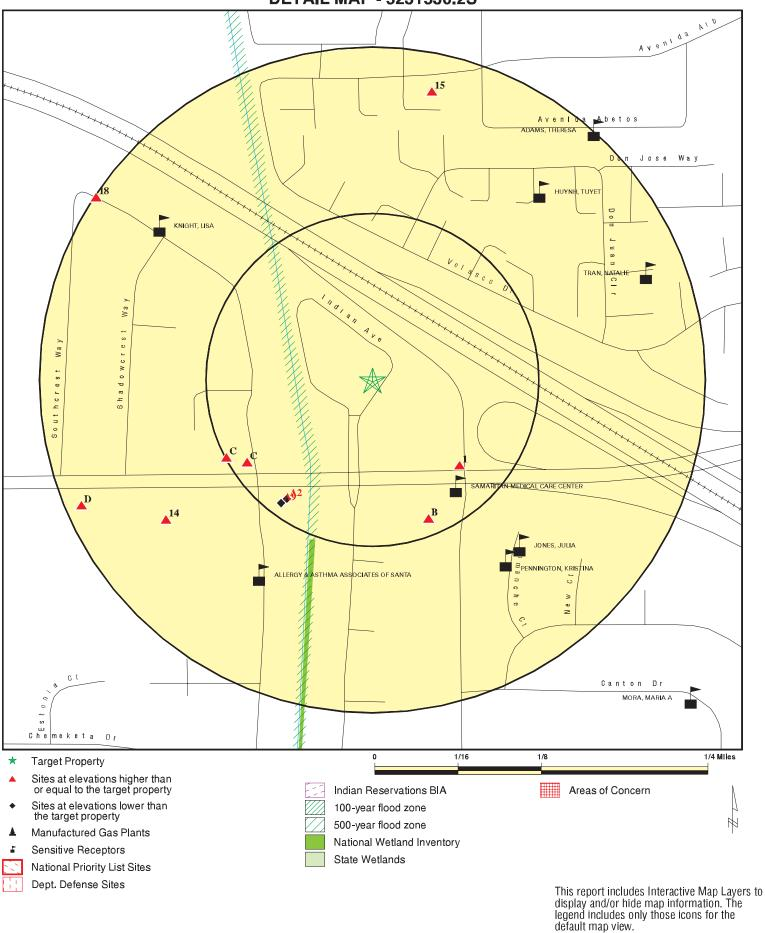
SITE NAME: Blossom Hill
ADDRESS: Blossom Hill Road/85 Freeway
San Jose CA 95123
LAT/LONG: 37.251695 / 121.840992

CLIENT: ARCADIS U.S., Inc.
CONTACT: Ethan Hennessey
INQUIRY #: 5231530.2s
DATE: March 22, 2018 3:1

March 22, 2018 3:17 pm

Copyright © 2018 EDR, Inc. © 2015 TomTom Rel. 2015.

DETAIL MAP - 5231530.2S



SITE NAME: Blossom Hill
ADDRESS: Blossom Hill Road/85 Freeway
San Jose CA 95123
LAT/LONG: 37.251695 / 121.840992

CLIENT: ARCADIS U.S., Inc.
CONTACT: Ethan Hennessey
INQUIRY #: 5231530.2s
DATE: March 22, 2018 3:21 pm

Database	Search Distance (Miles)	Target Property	< 1/8	1/8 - 1/4	1/4 - 1/2	1/2 - 1	> 1	Total Plotted
STANDARD ENVIRONMEN	TAL RECORDS							
Federal NPL site list								
NPL Proposed NPL NPL LIENS	1.000 1.000 TP		0 0 NR	0 0 NR	0 0 NR	0 0 NR	NR NR NR	0 0 0
Federal Delisted NPL sit	e list							
Delisted NPL	1.000		0	0	0	0	NR	0
Federal CERCLIS list								
FEDERAL FACILITY SEMS	0.500 0.500		0 0	0 0	0 0	NR NR	NR NR	0 0
Federal CERCLIS NFRA	P site list							
SEMS-ARCHIVE	0.500		0	0	1	NR	NR	1
Federal RCRA CORRAC	TS facilities li	st						
CORRACTS	1.000		0	0	0	0	NR	0
Federal RCRA non-COR	RACTS TSD f	acilities list						
RCRA-TSDF	0.500		0	0	0	NR	NR	0
Federal RCRA generator	rs list							
RCRA-LQG RCRA-SQG RCRA-CESQG	0.250 0.250 0.250		0 1 0	0 0 0	NR NR NR	NR NR NR	NR NR NR	0 1 0
Federal institutional con engineering controls reg								
LUCIS US ENG CONTROLS US INST CONTROL	0.500 0.500 0.500		0 0 0	0 0 0	0 0 0	NR NR NR	NR NR NR	0 0 0
Federal ERNS list								
ERNS	TP		NR	NR	NR	NR	NR	0
State- and tribal - equiva	alent NPL							
RESPONSE	1.000		0	0	0	0	NR	0
State- and tribal - equiva	alent CERCLIS	3						
ENVIROSTOR	1.000		0	0	0	0	NR	0
State and tribal landfill a solid waste disposal site								
SWF/LF	0.500		0	0	0	NR	NR	0
State and tribal leaking	storage tank l	ists						
LUST	0.500		2	0	4	NR	NR	6

Database	Search Distance (Miles)	Target Property	< 1/8	1/8 - 1/4	1/4 - 1/2	1/2 - 1	> 1	Total Plotted
	(**************************************							
INDIAN LUST	0.500		0	0	0	NR	NR	0
SLIC HIST LUST	0.500 0.500		0 2	0 0	2 3	NR NR	NR NR	2 5
State and tribal registere		nk lists	_	Ü	Ü	1414	1414	J
FEMA UST	0.250	ik iists	0	0	NR	NR	NR	0
UST	0.250		1	0	NR	NR	NR	1
AST	0.250		0	0	NR	NR	NR	0
INDIAN UST	0.250		0	0	NR	NR	NR	0
State and tribal voluntary	cleanup site	es						
INDIAN VCP	0.500		0	0	0	NR	NR	0
VCP	0.500		0	0	0	NR	NR	0
State and tribal Brownfie	lds sites							
BROWNFIELDS	0.500		0	0	0	NR	NR	0
ADDITIONAL ENVIRONMEN	TAL RECORDS	<u>3</u>						
Local Brownfield lists								
US BROWNFIELDS	0.500		0	0	0	NR	NR	0
Local Lists of Landfill / S Waste Disposal Sites	olid							
WMUDS/SWAT	0.500		0	0	0	NR	NR	0
SWRCY	0.500		0	1	0	NR	NR	1
HAULERS INDIAN ODI	TP 0.500		NR 0	NR 0	NR 0	NR NR	NR NR	0 0
ODI	0.500		0	0	0	NR	NR	0
DEBRIS REGION 9	0.500		0	Ō	0	NR	NR	0
IHS OPEN DUMPS	0.500		0	0	0	NR	NR	0
Local Lists of Hazardous Contaminated Sites	waste /							
US HIST CDL	TP		NR	NR	NR	NR	NR	0
HIST Cal-Sites SCH	1.000 0.250		0 0	0 0	0 NR	0 NR	NR NR	0 0
CDL	0.230 TP		NR	NR	NR	NR	NR	0
Toxic Pits	1.000		0	0	0	0	NR	0
US CDL	TP		NR	NR	NR	NR	NR	0
Local Lists of Registered	Storage Tan	ıks						
SWEEPS UST	0.250		1	0	NR	NR	NR	1
HIST UST CA FID UST	0.250 0.250		1 0	0 0	NR NR	NR NR	NR NR	1 0
Local Land Records	0.230		U	U	INIX	INIX	INIX	U
LIENS	TP		NR	NR	NR	NR	NR	0
LIENS 2	TP		NR	NR	NR	NR	NR	0
DEED	0.500		0	0	0	NR	NR	0

Database	Search Distance (Miles)	Target Property	< 1/8	1/8 - 1/4	1/4 - 1/2	1/2 - 1	> 1	Total Plotted
Records of Emergency I	Release Repo	rts						
HMIRS CHMIRS LDS MCS SPILLS 90	TP TP TP TP TP		NR NR NR NR NR	NR NR NR NR NR	NR NR NR NR NR	NR NR NR NR NR	NR NR NR NR NR	0 0 0 0
Other Ascertainable Rec	ords							
RCRA NonGen / NLR FUDS DOD SCRD DRYCLEANERS US FIN ASSUR EPA WATCH LIST 2020 COR ACTION TSCA TRIS SSTS ROD RMP RAATS PRP PADS ICIS FTTS MLTS COAL ASH DOE COAL ASH EPA PCB TRANSFORMER RADINFO HIST FTTS DOT OPS CONSENT INDIAN RESERV FUSRAP UMTRA LEAD SMELTERS US AIRS US MINES ABANDONED MINES FINDS UXO DOCKET HWC ECHO FUELS PROGRAM CA BOND EXP. PLAN Cortese	0.250 1.000 1.000 0.500 TP TP TP 0.250 TP TP TP 1.000 TP		0 0 0 0 RR 0 RR R 0 R RR RR RR RR RR NR NR NR NR NR NR NR N	0 0 0 0 0 R R 0 R R R 0 R R R R R R R R	NOOORRRRR OR NON NOON NOON NOON NOON NO	N O O R R R R R O O R R R R R R R R R R	NR \text{RR \te	
CUPA Listings DRYCLEANERS EMI	0.250 0.250 TP		8 0 NR	2 0 NR	NR NR NR	NR NR NR NR	NR NR NR NR	10 0 0

Database	Search Distance (Miles)	Target Property	< 1/8	1/8 - 1/4	1/4 - 1/2	1/2 - 1	> 1	Total Plotted
ENF	TP		NR	NR	NR	NR	NR	0
Financial Assurance	TP		NR	NR	NR	NR	NR	0
HAZNET	TP		NR	NR	NR	NR	NR	0
ICE	TP		NR	NR	NR	NR	NR	0
HIST CORTESE	0.500		1	1	2	NR	NR	4
HWP	1.000		0	0	0	0	NR	0
HWT	0.250		0	0	NR	NR	NR	0
MINES	0.250		0	0	NR	NR	NR	0
MWMP	0.250		0	0	NR	NR	NR	0
NPDES	TP		NR	NR	NR	NR	NR	0
PEST LIC	TP		NR	NR	NR	NR	NR	0
PROC	0.500		0	0	0	NR	NR	0
Notify 65	1.000		0	0 1	0	0 NR	NR	0
SAN JOSE HAZMAT UIC	0.250 TP		3 NR	NR	NR NR	NR NR	NR NR	4 0
WASTEWATER PITS	0.500		0	0	0	NR NR	NR NR	0
WDS	0.500 TP		NR	NR	NR	NR	NR	0
WIP	0.250		0	0	NR	NR	NR	0
VVII	0.230		U	O	IVIX	INIX	IVIX	O
EDR HIGH RISK HISTORICAL RECORDS								
EDR Exclusive Records								
EDR MGP	1.000		0	0	0	0	NR	0
EDR Hist Auto	0.125		1	NR	NR	NR	NR	1
EDR Hist Cleaner	0.125		0	NR	NR	NR	NR	0
EDR RECOVERED GOVERNMENT ARCHIVES								
Exclusive Recovered Govt. Archives								
RGA LF	TP		NR	NR	NR	NR	NR	0
RGA LUST	TP		NR	NR	NR	NR	NR	0
NON LOUI	11		INIX	INIX	INIX	INIX	IVIX	U
- Totals		0	21	5	12	0	0	38

NOTES:

TP = Target Property

NR = Not Requested at this Search Distance

Sites may be listed in more than one database

Direction Distance

Distance Elevation Site EDR ID Number

EDR ID Number

EPA ID Number

1 SANTA CLARA COUNTY DEPARTMENT OF ENVIRONMENTAL HEA CUPA Listings S113796083
SE 525 BLOSSOM HILL RD HAZNET N/A

< 1/8 SAN JOSE, CA 95123

0.091 mi. 483 ft.

Relative: CUPA SANTA CLARA:

Higher Region: SANTA CLARA

Actual: PE#: 2265

163 ft. Program Description: PBR HHW TEMPORARY FACILITY

 Latitude:
 37.250713

 Longitude:
 -121.840101

 Record ID:
 PR0401574

 Facility ID:
 FA0269819

HAZNET:

envid: \$113796083 Year: 2013

GEPAID: CAH111001365
Contact: ROBERT D'ARCY
Telephone: 4089181967
Mailing Name: Not reported

Mailing Address: 1555 BERGER DR STE 300 Mailing City,St,Zip: SAN JOSE, CA 95112

Gen County: Santa Clara TSD EPA ID: TXD074196338

TSD County: 99

Waste Category: Not reported

Disposal Method: Storage, Bulking, And/Or Transfer Off Site--No Treatment/Reovery

(H010-H129) Or (H131-H135)

Tons: 2.4

Cat Decode: Not reported Method Decode: Not reported Facility County: Not reported

envid: S113796083

Year: 2013

GEPAID: CAH111001365
Contact: ROBERT D'ARCY
Telephone: 4089181967
Mailing Name: Not reported

Mailing Address: 1555 BERGER DR STE 300
Mailing City, St, Zip: SAN JOSE, CA 95112

Gen County: Santa Clara
TSD EPA ID: CAD980887418
TSD County: Alameda
Waste Category: Not reported

Disposal Method: Other Recovery Of Reclamation For Reuse Including Acid Regeneration,

Organics Recovery Ect

Tons: 2.125
Cat Decode: Not reported
Method Decode: Not reported
Facility County: Not reported

envid: \$113796083 Year: 2013

GEPAID: CAH111001365 Contact: ROBERT D'ARCY Telephone: 4089181967

Direction Distance

EDR ID Number Elevation Site Database(s) **EPA ID Number**

SANTA CLARA COUNTY DEPARTMENT OF ENVIRONMENTAL HEALTH HHW (Continued)

S113796083

Mailing Name: Not reported

1555 BERGER DR STE 300 Mailing Address: Mailing City,St,Zip: SAN JOSE, CA 95112

Gen County: Santa Clara TSD EPA ID: CAD980887418 TSD County: Alameda Waste Category: Not reported

Disposal Method: Storage, Bulking, And/Or Transfer Off Site--No Treatment/Reovery

(H010-H129) Or (H131-H135)

Tons: 4.875 Cat Decode: Not reported Method Decode: Not reported Facility County: Not reported

envid: S113796083

Year: 2013 GEPAID:

CAH111001365 ROBERT D'ARCY Contact: Telephone: 4089181967 Mailing Name: Not reported

Mailing Address: 1555 BERGER DR STE 300 Mailing City, St, Zip: SAN JOSE, CA 95112

Gen County: Santa Clara TSD EPA ID: TXD046844700 TSD County: 99

Waste Category: Not reported

Disposal Method: Storage, Bulking, And/Or Transfer Off Site--No Treatment/Reovery

(H010-H129) Or (H131-H135)

Tons: 27.27 Cat Decode: Not reported Method Decode: Not reported Facility County: Not reported

envid: S113796083 Year: 2013

GEPAID: CAH111001365 ROBERT D'ARCY Contact: Telephone: 4089181967 Mailing Name: Not reported

1555 BERGER DR STE 300 Mailing Address: Mailing City, St, Zip: SAN JOSE, CA 95112

Gen County: Santa Clara TSD EPA ID: TXD046844700

TSD County: 99

Waste Category: Not reported

Disposal Method: Fuel Blending Prior To Energy Recovery At Another Site

Tons: 2.8

Cat Decode: Not reported Method Decode: Not reported Facility County: Not reported

> Click this hyperlink while viewing on your computer to access 7 additional CA_HAZNET: record(s) in the EDR Site Report.

Direction Distance

EDR ID Number Elevation Site Database(s) **EPA ID Number**

A2 CSJ CANOAS INJECTION STATION CUPA Listings S104857397 SW

616 BLOSSOM HILL RD **SAN JOSE HAZMAT** N/A

< 1/8 **SAN JOSE, CA 95123**

0.110 mi.

581 ft. Site 1 of 2 in cluster A Relative: CUPA SANTA CLARA:

Lower SANTA CLARA Region: PE#: Not reported Actual:

HMBP FACILITY, 1-3 CHEMICALS Program Description: 158 ft.

Latitude: 37.25042 Longitude: -121.842288 Record ID: PR0397408 Facility ID: FA0700358

SAN JOSE HAZMAT:

Region: SAN JOSE File Num: 406343 Class: City Facility

CUPA Listings

B3 SAMARITAN MEDICAL CARE CENTER 554 BLOSSOM HILL RD SSE

< 1/8 SAN JOSE, CA 95123

0.112 mi.

592 ft. Site 1 of 2 in cluster B Relative: CUPA SANTA CLARA:

Higher Region: SANTA CLARA

PE#: 2271 Actual:

Program Description: SILVER WASTE ONLY <100 KG/MO 162 ft.

Latitude: 37.250425 Longitude: -121.840515 Record ID: PR0315516 Facility ID: FA0210041

HAZNET:

envid: S113051409 Year: 2007

GEPAID: CAL000077479

YOLANDA FLORES-MANAGER Contact:

Telephone: 4082812772 Mailing Name: Not reported

Mailing Address: 554 BLOSSOM HILL RD Mailing City, St, Zip: SAN JOSE, CA 951230000

Gen County: Not reported TSD EPA ID: CAL000051065 TSD County: Not reported

Photochemicals/photoprocessing waste Waste Category:

Disposal Method: Not reported

Tons: 0.12

Cat Decode: Not reported Method Decode: Not reported Santa Clara Facility County:

S113051409 envid: Year: 2007

GEPAID: CAL000077479

YOLANDA FLORES-MANAGER Contact:

Telephone: 4082812772 S113051409

N/A

HAZNET

Direction Distance

Elevation Site Database(s) EPA ID Number

SAMARITAN MEDICAL CARE CENTER (Continued)

S113051409

EDR ID Number

Mailing Name: Not reported

Mailing Address: 554 BLOSSOM HILL RD
Mailing City,St,Zip: SAN JOSE, CA 951230000

Gen County: Not reported
TSD EPA ID: CAL000051065
TSD County: Not reported

Waste Category: Photochemicals/photoprocessing waste

Disposal Method: 01
Tons: 0.16
Cat Decode: Not re

Cat Decode: Not reported Method Decode: Not reported Facility County: Santa Clara

envid: \$113051409 Year: 2006

GEPAID: CAL000077479

Contact: YOLANDA FLORES-MANAGER

Telephone: 4082812772 Mailing Name: Not reported

Mailing Address: 554 BLOSSOM HILL RD
Mailing City,St,Zip: SAN JOSE, CA 951230000

Gen County: Not reported
TSD EPA ID: CAL000051065
TSD County: Not reported

Waste Category: Photochemicals/photoprocessing waste

Disposal Method: Not reported

Tons: 0.05

Cat Decode: Not reported Method Decode: Not reported Facility County: Santa Clara

envid: \$113051409 Year: 2006

GEPAID: CAL000077479

Contact: YOLANDA FLORES-MANAGER

Telephone: 4082812772 Mailing Name: Not reported

Mailing Address: 554 BLOSSOM HILL RD
Mailing City,St,Zip: SAN JOSE, CA 951230000

Gen County: Not reported
TSD EPA ID: CAL000051065
TSD County: Not reported

Waste Category: Photochemicals/photoprocessing waste

Disposal Method: 01
Tons: 0.02
Cat Decedo: Net re

Cat Decode: Not reported Method Decode: Not reported Facility County: Santa Clara

Direction Distance

EDR ID Number Elevation Site **EPA ID Number** Database(s)

B4 SAMARITAN MEDICAL CARE CE **SAN JOSE HAZMAT** S108754439

554 BLOSSOM HILL RD N/A

SSE **SAN JOSE, CA 95123** < 1/8

0.112 mi.

592 ft. Site 2 of 2 in cluster B Relative: SAN JOSE HAZMAT:

Higher SAN JOSE Region: File Num: 409496 Actual:

Class: Auto Wrecking/Misc Simple Facility 162 ft.

C5 **EXXON SERVICE STATION NO 7-3188** RCRA-SQG 1000337838 CAD981410806

wsw 621 BLOSSOM HILL RD. LUST < 1/8 SAN JOSE, CA 00000 **HIST LUST**

0.112 mi. **HIST UST**

594 ft. Site 1 of 8 in cluster C **CUPA Listings** HIST CORTESE Relative: **SAN JOSE HAZMAT**

Higher RCRA-SQG: Actual:

159 ft. Date form received by agency: 02/24/1992

EXXON SERVICE STATION NO 7-3188 Facility name:

Site name: EXXON CO USA #73188

Facility address: 621 BLOSSOM HILL RD. SAN JOSE, CA 00000-0000

CAD981410806

EPA ID: Mailing address: P.O. BOX 4415

HOUSTON, TX 77210-4415

ALDA S POOL Contact: Contact address: Not reported

Not reported

Contact country: US

Contact telephone: 713-656-7709 Contact email: Not reported

EPA Region: 09

Classification: Small Small Quantity Generator

Description: Handler: generates more than 100 and less than 1000 kg of hazardous

waste during any calendar month and accumulates less than 6000 kg of hazardous waste at any time; or generates 100 kg or less of hazardous waste during any calendar month, and accumulates more than 1000 kg of

hazardous waste at any time

Owner/Operator Summary:

Owner/operator name: **EXXON COMPANY USA**

Owner/operator address: **NOT REQUIRED** NOT REQUIRED, ME 99999

Owner/operator country: Not reported Owner/operator telephone: 415-555-1212 Owner/operator email: Not reported Owner/operator fax: Not reported

Owner/operator extension: Not reported Legal status: Private Owner/Operator Type: Owner Owner/Op start date: Not reported Owner/Op end date: Not reported

Owner/operator name: NOT REQUIRED Owner/operator address: NOT REQUIRED

NOT REQUIRED, ME 99999

Direction Distance

Elevation Site Database(s) EPA ID Number

EXXON SERVICE STATION NO 7-3188 (Continued)

1000337838

EDR ID Number

Owner/operator country: Not reported 415-555-1212 Owner/operator telephone: Owner/operator email: Not reported Owner/operator fax: Not reported Owner/operator extension: Not reported Legal status: Private Operator Owner/Operator Type: Owner/Op start date: Not reported Owner/Op end date: Not reported

Handler Activities Summary:

U.S. importer of hazardous waste: No Mixed waste (haz. and radioactive): No Recycler of hazardous waste: No Transporter of hazardous waste: No Treater, storer or disposer of HW: No Underground injection activity: No On-site burner exemption: No Furnace exemption: No Used oil fuel burner: No Used oil processor: Nο User oil refiner: No Used oil fuel marketer to burner: No Used oil Specification marketer: No Used oil transfer facility: No Used oil transporter: No

Historical Generators:

Date form received by agency: 05/13/1986

Site name: EXXON SERVICE STATION NO 7-3188

Classification: Small Quantity Generator

Violation Status: No violations found

LUST:

Lead Agency: SANTA CLARA COUNTY LOP

Case Type: LUST Cleanup Site

Geo Track: http://geotracker.waterboards.ca.gov/profile_report.asp?global_id=T0608500584

Global Id: T0608500584

Latitude: 37.2508273701081

Longitude: -121.842863559723

Status: Completed - Case Closed

Status Date: 07/17/1998
Case Worker: UST
RB Case Number: Not reported

Local Agency: SANTA CLARA COUNTY LOP

File Location: All Files are on GeoTracker or in the Local Agency Database

Local Case Number: Not reported

Potential Media Affect: Aquifer used for drinking water supply

Potential Contaminants of Concern: Gasoline Site History: Not reported

LUST:

Global Id: T0608500584

Contact Type: Regional Board Caseworker Contact Name: Regional Water Board

Organization Name: SAN FRANCISCO BAY RWQCB (REGION 2)

Direction Distance Elevation

levation Site Database(s) EPA ID Number

EXXON SERVICE STATION NO 7-3188 (Continued)

EDR ID Number

1000337838

Address: 1515 CLAY ST SUITE 1400

City: OAKLAND
Email: Not reported
Phone Number: Not reported

Global Id: T0608500584

Contact Type: Local Agency Caseworker
Contact Name: UST CASE WORKER
Organization Name: SANTA CLARA COUNTY LOP
Address: 1555 Berger Drive, Suite 300

City: SAN JOSE
Email: Not reported
Phone Number: 4089183400

LUST:

 Global Id:
 T0608500584

 Action Type:
 RESPONSE

 Date:
 03/31/1997

Action: Other Report / Document

 Global Id:
 T0608500584

 Action Type:
 ENFORCEMENT

 Date:
 07/17/1998

Action: Closure/No Further Action Letter

 Global Id:
 T0608500584

 Action Type:
 ENFORCEMENT

 Date:
 11/01/1991

Action: Notice of Responsibility - #39358

Global Id: T0608500584
Action Type: ENFORCEMENT
Date: 02/05/1997

Action: Staff Letter - #20535

 Global Id:
 T0608500584

 Action Type:
 REMEDIATION

 Date:
 04/21/1992

 Action:
 Excavation

 Global Id:
 T0608500584

 Action Type:
 Other

 Date:
 02/13/1991

 Action:
 Leak Reported

 Global Id:
 T0608500584

 Action Type:
 RESPONSE

 Date:
 07/17/1998

Action: Other Report / Document

LUST:

Global Id: T0608500584

Status: Open - Case Begin Date

Status Date: 02/13/1991

Global Id: T0608500584

Direction Distance

Elevation Site Database(s) EPA ID Number

EXXON SERVICE STATION NO 7-3188 (Continued)

1000337838

EDR ID Number

Status: Open - Site Assessment

Status Date: 04/09/1991

Global Id: T0608500584

Status: Open - Site Assessment

Status Date: 10/04/1991

Global Id: T0608500584

Status: Completed - Case Closed

Status Date: 07/17/1998

Lead Agency: SANTA CLARA COUNTY LOP

Case Type: LUST Cleanup Site

Geo Track: http://geotracker.waterboards.ca.gov/profile_report.asp?global_id=T0608581738

Global Id: T0608581738
Latitude: 37.250947
Longitude: -121.842987

Status: Completed - Case Closed

Status Date: 04/11/2014

Case Worker: AC

RB Case Number: Not reported

Local Agency: SANTA CLARA COUNTY LOP

File Location: All Files are on GeoTracker or in the Local Agency Database

Local Case Number: 08S1E10J02f

Potential Media Affect: Aquifer used for drinking water supply Potential Contaminants of Concern: MTBE / TBA / Other Fuel Oxygenates

Site History: On October 3, 2012, DEH conditionally approved a Site Assessment and

Risk Assessment work plan for the subject site. The assessment of vertical definition of dissolved MTBE and TBA in groundwater will be accomplished by the proposed scope of work. One direct-push CPT boring, and companion direct-push CPT borings for sample collection, will be advanced at a location approximately down-gradient of the source area and down-gradient of / in the vicinity of groundwater monitoring well MW-5. After all drilling and sampling field activities have been completed, all sample analytical results are available, and the risk assessment has been completed, a report of findings will be prepared. The report will include documentation of the field investigation, sampling and laboratory test results; a figure showing the sampling locations; the CPT logs; the certified laboratory sample results and chain of custody records; and the risk

assessment.

LUST:

Global Id: T0608581738

Contact Type: Local Agency Caseworker

Contact Name: AARON COSTA

Organization Name: SANTA CLARA COUNTY LOP Address: 1555 Berger Drive, Suite 300

City: SAN JOSE

Email: aaron.costa@cep.sccgov.org

Phone Number: 4089181954

Global Id: T0608581738

Contact Type: Regional Board Caseworker
Contact Name: Regional Water Board

Organization Name: SAN FRANCISCO BAY RWQCB (REGION 2)

Address: 1515 CLAY ST SUITE 1400

Direction Distance

Elevation Site Database(s) EPA ID Number

EXXON SERVICE STATION NO 7-3188 (Continued)

1000337838

EDR ID Number

City: OAKLAND
Email: Not reported
Phone Number: Not reported

LUST:

Global Id: T0608581738
Action Type: ENFORCEMENT
Date: 08/10/2012

Action: Notice of Responsibility

 Global Id:
 T0608581738

 Action Type:
 ENFORCEMENT

 Date:
 10/03/2012

 Action:
 Staff Letter

Global Id: T0608581738
Action Type: RESPONSE
Date: 04/30/2012

Action: Conceptual Site Model - Regulator Responded

 Global Id:
 T0608581738

 Action Type:
 RESPONSE

 Date:
 10/05/2012

Action: Soil and Water Investigation Workplan - Regulator Responded

Global Id: T0608581738
Action Type: RESPONSE
Date: 04/30/2010

Action: Monitoring Report - Semi-Annually

Global Id: T0608581738
Action Type: ENFORCEMENT
Date: 06/17/2003

Action: Email Correspondence

 Global Id:
 T0608581738

 Action Type:
 ENFORCEMENT

 Date:
 03/07/2003

Action: 13267 Requirement

 Global Id:
 T0608581738

 Action Type:
 ENFORCEMENT

 Date:
 03/04/2003

Action: Email Correspondence

 Global Id:
 T0608581738

 Action Type:
 ENFORCEMENT

 Date:
 12/26/2002

 Action:
 13267 Requirement

Global Id: T0608581738
Action Type: ENFORCEMENT
Date: 01/07/2013

Staff Letter

Global Id: T0608581738
Action Type: ENFORCEMENT

Action:

Direction Distance

Elevation Site Database(s) EPA ID Number

EXXON SERVICE STATION NO 7-3188 (Continued)

1000337838

EDR ID Number

Date: 01/27/2014 Action: Staff Letter

 Global Id:
 T0608581738

 Action Type:
 ENFORCEMENT

 Date:
 04/11/2014

Action: Closure/No Further Action Letter

 Global Id:
 T0608581738

 Action Type:
 ENFORCEMENT

 Date:
 06/02/2011

 Action:
 Staff Letter

Global Id: T0608581738
Action Type: RESPONSE
Date: 02/08/2013

Action: Site Assessment Report - Regulator Responded

 Global Id:
 T0608581738

 Action Type:
 RESPONSE

 Date:
 08/10/2012

Action: Other Report / Document

 Global Id:
 T0608581738

 Action Type:
 ENFORCEMENT

 Date:
 08/13/2012

 Action:
 Staff Letter

Global Id: T0608581738
Action Type: RESPONSE
Date: 10/31/2009

Action: Monitoring Report - Semi-Annually

Global Id: T0608581738
Action Type: RESPONSE
Date: 07/22/2011

Action: Soil and Water Investigation Workplan

Global Id: T0608581738
Action Type: RESPONSE
Date: 10/23/2010

Action: Monitoring Report - Quarterly

 Global Id:
 T0608581738

 Action Type:
 RESPONSE

 Date:
 03/26/2009

Action: Preliminary Site Assessment Report

 Global Id:
 T0608581738

 Action Type:
 RESPONSE

 Date:
 01/27/2014

 Action:
 Correspondence

 Global Id:
 T0608581738

 Action Type:
 RESPONSE

 Date:
 07/10/2003

Action: Verbal Communication

Direction Distance

Elevation Site Database(s) EPA ID Number

EXXON SERVICE STATION NO 7-3188 (Continued)

1000337838

EDR ID Number

Global Id: T0608581738
Action Type: ENFORCEMENT
Date: 06/10/2003

Action: Email Correspondence

 Global Id:
 T0608581738

 Action Type:
 ENFORCEMENT

 Date:
 04/27/2004

Action: Staff Letter - #407240

 Global Id:
 T0608581738

 Action Type:
 ENFORCEMENT

 Date:
 07/10/2003

Action: Closure/No Further Action Letter

 Global Id:
 T0608581738

 Action Type:
 Other

 Date:
 05/30/2003

 Action:
 Leak Reported

Global Id: T0608581738
Action Type: RESPONSE
Date: 04/18/2012

Action: Conceptual Site Model

 Global Id:
 T0608581738

 Action Type:
 RESPONSE

 Date:
 02/18/2003

 Action:
 Other Workplan

 Global Id:
 T0608581738

 Action Type:
 RESPONSE

 Date:
 03/11/2004

Action: Soil and Water Investigation Report

 Global Id:
 T0608581738

 Action Type:
 RESPONSE

 Date:
 04/25/2014

Action: Well Destruction Report

 Global Id:
 T0608581738

 Action Type:
 RESPONSE

 Date:
 02/25/2003

Action: Soil and Water Investigation Workplan

 Global Id:
 T0608581738

 Action Type:
 RESPONSE

 Date:
 03/26/2009

Action: Request for Closure

Global Id: T0608581738
Action Type: RESPONSE
Date: 11/03/2011

Action: Other Report / Document

Global Id: T0608581738
Action Type: RESPONSE

Direction Distance

EDR ID Number Elevation Site Database(s) **EPA ID Number**

EXXON SERVICE STATION NO 7-3188 (Continued)

1000337838

Date: 12/31/1996

Other Report / Document Action:

Global Id: T0608581738 Action Type: **RESPONSE** 03/26/2009 Date: Action: Request for Closure

Global Id: T0608581738 Action Type: **RESPONSE** Date: 05/30/2003

Unauthorized Release Form Action:

Global Id: T0608581738 Action Type: Other Date: 04/22/2003 Action: Leak Discovery

Global Id: T0608581738 **ENFORCEMENT** Action Type: Date: 08/05/2009 Action: Staff Letter

Global Id: T0608581738 Action Type: **RESPONSE** Date: 12/12/2012

Action: Other Report / Document

T0608581738 Global Id: Action Type: **RESPONSE** 03/26/2009 Date:

Action: Request for Closure

Global Id: T0608581738 **ENFORCEMENT** Action Type: 01/18/2012 Date: Action: Staff Letter

T0608581738 Global Id: **ENFORCEMENT** Action Type: Date: 01/11/2003

Action: Notice of Responsibility - #301110

Global Id: T0608581738 **RESPONSE** Action Type: Date: 06/02/2003

Action: Soil and Water Investigation Report

Global Id: T0608581738 Action Type: **ENFORCEMENT** Date: 11/14/2013

Action: Notification - Public Notice of Case Closure

Global Id: T0608581738 Action Type: RESPONSE Date: 10/31/2011

Action: Monitoring Report - Semi-Annually

Direction Distance

EDR ID Number Elevation Site Database(s) **EPA ID Number**

EXXON SERVICE STATION NO 7-3188 (Continued)

1000337838

Global Id: T0608581738 Action Type: Other Date: 11/18/1992 Action: Leak Stopped

Global Id: T0608581738 **RESPONSE** Action Type: Date: 07/27/2004

Action: Corrective Action Plan / Remedial Action Plan

Global Id: T0608581738 Action Type: **ENFORCEMENT** Date: 08/23/2013

Action: **Email Correspondence**

Global Id: T0608581738 **RESPONSE** Action Type: 10/31/2012 Date:

Action: Monitoring Report - Annually

LUST:

T0608581738 Global Id:

Status: Open - Case Begin Date

01/11/2003 Status Date:

Global Id: T0608581738

Open - Site Assessment Status:

Status Date: 03/06/2003

Global Id: T0608581738

Open - Site Assessment Status:

Status Date: 05/30/2003

Global Id: T0608581738

Open - Site Assessment Status:

05/30/2003 Status Date:

Global Id: T0608581738

Status: Open - Verification Monitoring

08/10/2003 Status Date:

Global Id: T0608581738

Status: Open - Eligible for Closure

Status Date: 05/17/2013

Global Id: T0608581738

Status: Open - Eligible for Closure

04/10/2014 Status Date:

T0608581738 Global Id: Status: Open - Reopen Case

04/10/2014 Status Date:

Global Id: T0608581738

Status: Completed - Case Closed

Status Date: 04/11/2014

Direction Distance

EDR ID Number Elevation Site Database(s) **EPA ID Number**

EXXON SERVICE STATION NO 7-3188 (Continued)

1000337838

Global Id: T0608581738

Completed - Case Closed Status:

Status Date: 04/11/2014

Global Id: T0608581738

Open - Eligible for Closure Status:

04/11/2014 Status Date:

LUST REG 2:

Region: 2

Facility Id: Not reported Facility Status: Case Closed 08S1E10J01f Case Number: How Discovered: Not reported Not reported Leak Cause: Leak Source: Not reported Date Leak Confirmed: Not reported Oversight Program: LUST

Prelim. Site Assesment Wokplan Submitted: Not reported Preliminary Site Assesment Began: 4/9/1991 Pollution Characterization Began: 10/4/1991 Pollution Remediation Plan Submitted: Not reported Date Remediation Action Underway: Not reported Date Post Remedial Action Monitoring Began: Not reported

LUST SANTA CLARA:

Region: SANTA CLARA SCVWD ID: 08S1E10J02F Date Closed: Not reported EDR Link ID: 08S1E10J02F

Region: SANTA CLARA 08S1E10J01F SCVWD ID: Date Closed: 07/17/1998 EDR Link ID: 08S1E10J01F

HIST LUST SANTA CLARA:

SANTA CLARA Region:

Region Code:

SCVWD ID: 08S1E10J01 Oversite Agency: SCVWD

1991-03-25 00:00:00 Date Listed: Closed Date: 1998-07-17 00:00:00

HIST UST:

File Number: Not reported URL: Not reported Region: STATE Facility ID: 00000023968 Facility Type: Gas Station Other Type: Not reported Contact Name: **DALJIT GILL** Telephone: 4082248520

Owner Name: EXXON COMPANY U.S.A.

Direction Distance

Elevation Site Database(s) EPA ID Number

EXXON SERVICE STATION NO 7-3188 (Continued)

1000337838

EDR ID Number

Owner Address: 16945 NORTHCHASE BLVD.
Owner City,St,Zip: HOUSTON, TX 77210

Total Tanks: 0004

Tank Num: 001
Container Num: 1
Year Installed: 1966
Tank Capacity: 00008000
Tank Used for: PRODUCT
Type of Fuel: PREMIUM
Container Construction Thickness: Not reported
Leak Detection: Stock Inventor

Tank Num: 002
Container Num: 2
Year Installed: 1966
Tank Capacity: 00008000
Tank Used for: PRODUCT
Type of Fuel: UNLEADED
Container Construction Thickness: Not reported
Leak Detection: Stock Inventor

Tank Num: 003 Container Num: 3 1966 Year Installed: Tank Capacity: 00080000 **PRODUCT** Tank Used for: Type of Fuel: **REGULAR** Container Construction Thickness: Not reported Leak Detection: Stock Inventor

Tank Num: 004 Container Num: 4

Year Installed:

Tank Capacity:

O0000000

Tank Used for:

Type of Fuel:

Container Construction Thickness:

Leak Detection:

Not reported

Not reported

Stock Inventor

CUPA SANTA CLARA:

Region: SANTA CLARA

PE#: 2399

Program Description: UNDERGROUND STORAGE TANK PROGRAM RECORD

 Latitude:
 37.250916

 Longitude:
 -121.842927

 Record ID:
 PR0397930

 Facility ID:
 FA0271261

Region: SANTA CLARA
PE#: Not reported

Program Description: HMBP FACILITY, 1-3 CHEMICALS

 Latitude:
 37.250916

 Longitude:
 -121.842927

 Record ID:
 PR0410277

 Facility ID:
 FA0271261

Direction Distance

Distance Elevation Site EDR ID Number

Database(s) EPA ID Number

EXXON SERVICE STATION NO 7-3188 (Continued)

1000337838

S105911320

N/A

HIST LUST

Region: SANTA CLARA

PE#: 2202

Program Description: GENERATES < 100 KG/YR

 Latitude:
 37.250916

 Longitude:
 -121.842927

 Record ID:
 PR0410279

 Facility ID:
 FA0271261

HIST CORTESE:

Region: CORTESE
Facility County Code: 43
Reg By: LTNKA
Reg Id: 43-0542

SAN JOSE HAZMAT:

Region: SAN JOSE File Num: 402139

Class: Gasoline Station

C6 GAS N'GO LUST

WSW 621 BLOSSOM HILL RD < 1/8 SAN JOSE, CA 95123

0.112 mi.

594 ft. Site 2 of 8 in cluster C

Relative: LUST REG 2: Higher Region:

Actual: Facility Id: Not reported

159 ft. Facility Status: Remedial action (cleanup) Underway

Case Number: 08S1E10J02f
How Discovered: Not reported
Leak Cause: Unknown
Leak Source: Unknown
Date Leak Confirmed: Not reported
Oversight Program: LUST

Prelim. Site Assesment Wokplan Submitted: Not reported Preliminary Site Assesment Began: 3/6/2003
Pollution Characterization Began: 5/30/2003
Pollution Remediation Plan Submitted: Not reported Date Remediation Action Underway: 3/11/2004
Date Post Remedial Action Monitoring Began: Not reported

HIST LUST SANTA CLARA:

Region: SANTA CLARA

Region Code:

SCVWD ID: 08S1E10J02 Oversite Agency: SCCDEH

Date Listed: 2003-06-10 00:00:00

Closed Date: Not reported

Direction Distance

EDR ID Number Elevation Site **EPA ID Number** Database(s)

C7 GAS N GO EDR Hist Auto 1009000687

WSW 621 BLOSSOM HILL RD N/A **SAN JOSE, CA 95123** < 1/8

0.112 mi.

594 ft. Site 3 of 8 in cluster C

Relative: Higher

EDR Hist Auto

Year: Name: Type: Actual:

1970 SARGENT S ENCO **GASOLINE STATIONS** 159 ft. MARTINEZ ENCO **GASOLINE STATIONS** 1975

1991 **BLOSSOM HILL EXXON** Gasoline Service Stations 1992 **BLOSSOM HILL EXXON Gasoline Service Stations** 2000 GAS N GO Gasoline Service Stations 2001 GAS N GO Gasoline Service Stations 2002 GAS N GO Gasoline Service Stations 2003 GAS N GO Gasoline Service Stations 2004 GAS N GO **Gasoline Service Stations** Gasoline Service Stations 2005 VALERO GAS N GO 2006 VALERO GAS N GO **Gasoline Service Stations** 2007 GAS N GO Gasoline Service Stations 2008 GAS N GO **Gasoline Service Stations** 2009 GAS N GO **Gasoline Service Stations** 2010 GAS N GO **Gasoline Service Stations** 2011 GAS N GO Gasoline Service Stations

2011 **BLOSSOM HILL EXXON** Gasoline Service Stations 2012 **BLOSSOM HILL EXXON** Gasoline Service Stations 2012 Gasoline Service Stations GAS N GO

2013 **BLOSSOM HILL EXXON** Gasoline Service Stations 2013 GAS N GO **Gasoline Service Stations** 2014 **BLOSSOM HILL EXXON Gasoline Service Stations**

2014 GAS N GO Gasoline Service Stations

C8 **BLOSSOM HILL EXXON** wsw 621 BLOSSOM HILL RD B < 1/8 SAN JOSE, CA 95123

0.112 mi.

594 ft. Site 4 of 8 in cluster C

SWEEPS UST: Relative: Higher

Not reported Status: 402139 Comp Number: Actual: Number: Not reported 159 ft. Board Of Equalization: Not reported

Referral Date: Not reported Action Date: Not reported Created Date: Not reported Owner Tank Id: Not reported

43-060-402139-000001 SWRCB Tank Id:

Tank Status: Not reported Capacity: 10000 Active Date: Not reported Tank Use: M.V. FUEL STG: **PRODUCT LEADED** Content: Number Of Tanks:

Status: Not reported 402139 Comp Number: Number: Not reported

SWEEPS UST

S106923421

N/A

Direction Distance Elevation

evation Site Database(s) EPA ID Number

BLOSSOM HILL EXXON (Continued)

S106923421

EDR ID Number

Board Of Equalization: Not reported Referral Date: Not reported Action Date: Not reported Created Date: Not reported Owner Tank Id: Not reported

SWRCB Tank ld: 43-060-402139-000002

Tank Status: Not reported
Capacity: 12000
Active Date: Not reported
Tank Use: M.V. FUEL
STG: PRODUCT
Content: REG UNLEADED
Number Of Tanks: Not reported

Status: Not reported Comp Number: 402139 Number: Not reported Board Of Equalization: Not reported Referral Date: Not reported Not reported Action Date: Created Date: Not reported Not reported Owner Tank Id:

SWRCB Tank ld: 43-060-402139-000003

Tank Status: Not reported
Capacity: 8000
Active Date: Not reported
Tank Use: M.V. FUEL
STG: PRODUCT
Content: REG UNLEADED
Number Of Tanks: Not reported

Status: Not reported Comp Number: 402139 Number: Not reported Not reported Board Of Equalization: Referral Date: Not reported Action Date: Not reported Created Date: Not reported Not reported Owner Tank Id:

SWRCB Tank ld: 43-060-402139-000004 Tank Status: Not reported

Capacity: 1000
Active Date: Not reported
Tank Use: OIL
STG: WASTE
Content: Not reported
Number Of Tanks: Not reported

Direction Distance

Distance EDR ID Number EDevation Site EDR ID Number Database(s) EPA ID Number

A9 PAUL J DEMETRUS DC CUPA Listings S100870252 SW 618 BLOSSOM HILL RD CUPA Listings N/A

SANTA CLARA

SW 618 BLOSSOM HILL RD < 1/8 SAN JOSE, CA 95123

0.115 mi.

608 ft. Site 2 of 2 in cluster A

Relative: CUPA SANTA CLARA: Lower Region:

Actual: PE#: 2271

158 ft. Program Description: SILVER WASTE ONLY <100 KG/MO

 Latitude:
 37.250454

 Longitude:
 -121.842403

 Record ID:
 PR0316961

 Facility ID:
 FA0210352

C10 GAS N' GO CUPA Listings S121474424

WSW 621 BLOSSOM HILL RD N/A < 1/8 SAN JOSE, CA 95123

< 1/8 S 0.124 mi.

655 ft. Site 5 of 8 in cluster C

Relative: CUPA SANTA CLARA:

HigherRegion:SANTA CLARAActual:PE#:Not reported

159 ft. Program Description: HMBP FACILITY, 1-3 CHEMICALS

Latitude: 37.2508476
Longitude: -121.8427899
Record ID: PR0395718
Facility ID: FA0268141

Region: SANTA CLARA

PE#: 2202

Program Description: GENERATES < 100 KG/YR

 Latitude:
 37.2508476

 Longitude:
 -121.8427899

 Record ID:
 PR0367291

 Facility ID:
 FA0268141

C11 GAS N' GO UST U004264631

WSW 621 BLOSSOM HILL RD N/A

< 1/8 SAN JOSE, CA 95123

0.124 mi.

655 ft. Site 6 of 8 in cluster C

Relative: UST:

Higher Facility ID: FA0271261

Actual: Permitting Agency: Santa Clara County Environmental Health

159 ft. Latitude: 37.25099 Longitude: -121.84299

Direction Distance

EDR ID Number Elevation Site Database(s) **EPA ID Number**

C12 **BLOSSOM HILL TEST ONLY CUPA Listings** S121474203 **WSW** N/A

621 BLOSSOM HILL RD SAN JOSE, CA 95123

< 1/8 0.124 mi.

655 ft. Site 7 of 8 in cluster C Relative: CUPA SANTA CLARA:

Higher Region: SANTA CLARA

PE#: 2501 Actual:

HAZARDOUS MATERIALS BUSINESS PLAN Program Description: 159 ft.

Latitude: 37.2508476 Longitude: -121.8427899 Record ID: PR0399065 Facility ID: FA0264258

SAVE MONEY AUTO C13 **CUPA Listings** S121473101 N/A

WSW 621 BLOSSOM HILL RD

< 1/8 **SAN JOSE, CA 95123**

0.124 mi.

655 ft. Site 8 of 8 in cluster C CUPA SANTA CLARA: Relative:

Higher Region: SANTA CLARA

PE#: Actual:

GENERATES 100 KG YR TO <5 TONS/YR 159 ft. Program Description:

> Latitude: 37.250742 Longitude: -121.842946 Record ID: PR0377006 Facility ID: FA0257687

14 KENTUCKY FRIED CHICKEN MERCARDO INC SAN JOSE HAZMAT S118648291

SW 626 BLOSSOM HILL RD 1/8-1/4 SAN JOSE, CA 95123

0.187 mi. 988 ft.

Relative: SAN JOSE HAZMAT:

Higher SAN JOSE Region: File Num: 404491 Actual: Class: Not reported 161 ft.

15 HIST CORTESE \$105026239 PARKER, REX A. & KATHERIN N/A

NNE **424 AVENIDA ARBOLES** 1/8-1/4 **SAN JOSE, CA 95123**

0.221 mi. 1168 ft.

HIST CORTESE: Relative:

Higher CORTESE Region: Facility County Code: 18 Actual: WBC&D 160 ft. Reg By:

6A189103N01 Reg Id:

N/A

Direction Distance

Relative:

Elevation Site Database(s) EPA ID Number

D16 SALLY BEAUTY SUPPLIES CUPA Listings S118585229
WSW 644 BLOSSOM HILL RD HAZNET N/A

WSW 644 BLOSSOM HILL RD 1/8-1/4 SAN JOSE, CA 95123 0.238 mi.

1255 ft. Site 1 of 2 in cluster D

Higher Region: SANTA CLARA

CUPA SANTA CLARA:

Actual: PE#: 2202

162 ft. Program Description: GENERATES < 100 KG/YR

Latitude: 37.2491973 Longitude: -121.8451156 Record ID: PR0423834 Facility ID: FA0282570

HAZNET:

envid: \$118585229 Year: 2016

GEPAID: CAL000411664
Contact: DAVID EPSTEIN
Telephone: 8566928100
Mailing Name: Not reported
Mailing Address: 17574 COLIMA RD

Mailing City, St, Zip: ROWLAND HEIGHTS, CA 91748

Gen County: Santa Clara
TSD EPA ID: MXC130619001
TSD County: Not reported

Waste Category: Detergent waste chemicals
Disposal Method: Settling Or Clarification

Tons: 0.0105

Cat Decode: Detergent waste chemicals
Method Decode: Settling Or Clarification

Facility County: Santa Clara

envid: \$118585229

Year: 2016

GEPAID: CAL000411664
Contact: DAVID EPSTEIN
Telephone: 8566928100
Mailing Name: Not reported
Mailing Address: 17574 COLIMA RD

Mailing City, St, Zip: ROWLAND HEIGHTS, CA 91748

Gen County: Santa Clara
TSD EPA ID: MXC130619001
TSD County: Not reported

Waste Category: Detergent waste chemicals

Disposal Method: Other Recovery Of Reclamation For Reuse Including Acid Regeneration,

Organics Recovery Ect

Tons: 0.013

Cat Decode: Detergent waste chemicals

Method Decode: Other Recovery Of Reclamation For Reuse Including Acid Regeneration,

Organics Recovery Ect

Facility County: Santa Clara

envid: \$118585229 Year: 2016

 GEPAID:
 CAL000411664

 Contact:
 DAVID EPSTEIN

 Telephone:
 8566928100

Direction Distance

EDR ID Number Elevation Site Database(s) **EPA ID Number**

SALLY BEAUTY SUPPLIES (Continued)

S118585229

Mailing Name: Not reported 17574 COLIMA RD Mailing Address:

Mailing City,St,Zip: **ROWLAND HEIGHTS, CA 91748**

Gen County: Santa Clara TSD EPA ID: MXC130619001 TSD County: Not reported

Waste Category: Off-specification, aged or surplus organics

Disposal Method: Solvents Recovery

Tons: 0.018

Cat Decode: Off-specification, aged or surplus organics

Method Decode: Solvents Recovery Facility County: Santa Clara

REPLANET LLC S106089688 D17 SWRCY N/A

WSW 646 BLOSSOM HILL RD **SAN JOSE, CA 95123** 1/8-1/4

0.238 mi.

1255 ft. Site 2 of 2 in cluster D

SWRCY: Relative: Higher Reg Id: 155579 Cert Id: RC155579.001 Actual:

Mailing Address: 800 N Haven Ave Suite 120 162 ft.

Mailing City: Ontario Mailing State: CA Mailing Zip Code: 91764

Website: http://www.replanet.com

Email: Not reported (408) 294-8399 Phone Number:

Grand Father: Ν Rural: Ν

04/27/2012 Operation Begin Date:

Aluminium: Glass: Υ Plastic: Υ Bimetal: Υ Agency: N/A

Monday Hours Of Operation: 10:00 am - 4:30 pm; Closed 1:00 pm - 1:30 pm Tuesday Hours Of Operation: 10:00 am - 4:30 pm; Closed 1:00 pm - 1:30 pm Wednesday Hours Of Operation: 10:00 am - 4:30 pm; Closed 1:00 pm - 1:30 pm Thursday Hours Of Operation: 10:00 am - 4:30 pm; Closed 1:00 pm - 1:30 pm Friday Hours Of Operation: 10:00 am - 4:30 pm; Closed 1:00 pm - 1:30 pm Saturday Hours Of Operation: 10:00 am - 4:30 pm; Closed 1:00 pm - 1:30 pm Sunday Hours Of Operation: 10:00 am - 4:30 pm; Closed 1:00 pm - 1:30 pm

Organization ID: 151891 Organization Name: rePlanet LLC

Direction Distance

EDR ID Number Elevation Site Database(s) **EPA ID Number**

18 IA 062613 SCVTA-LIGHT RAIL SUBSTATION 12 **CUPA Listings** S121473312 WNW N/A

CHESBRO AV @ SOUTHCREST

1/8-1/4 **SAN JOSE, CA 95123**

0.249 mi. 1313 ft.

Relative: CUPA SANTA CLARA:

Higher Region: SANTA CLARA

PE#: 2502 Actual:

HAZMAT STORAGE FACILITY-MINIMAL STORAGE SITE Program Description: 160 ft.

Latitude: 37.25376 -121.844979 Longitude: Record ID: PR0378471 Facility ID: FA0258476

S103989891 E19 **SUNRISE 76** LUST

WSW 696 BLOSSOM HILL RD **SWEEPS UST** N/A

1/4-1/2 **SAN JOSE, CA 95123 CUPA Listings**

0.309 mi. **HAZNET**

Site 1 of 3 in cluster E **HIST CORTESE** 1630 ft.

Relative: LUST:

Higher SANTA CLARA COUNTY LOP Lead Agency:

Case Type: LUST Cleanup Site Actual:

Geo Track: http://geotracker.waterboards.ca.gov/profile_report.asp?global_id=T0608590626 163 ft.

T0608590626 Global Id: Latitude: 37.250281 Longitude: -121.846578

Status: Completed - Case Closed

Status Date: 02/24/2006 Case Worker: Not reported RB Case Number: Not reported Local Agency: Not reported

All Files are on GeoTracker or in the Local Agency Database File Location:

Local Case Number: 08S1E10K03f

Potential Media Affect: Aquifer used for drinking water supply

Potential Contaminants of Concern: Gasoline Site History: Not reported

LUST:

T0608590626 Global Id:

Contact Type: Regional Board Caseworker Contact Name: Regional Water Board

SAN FRANCISCO BAY RWQCB (REGION 2) Organization Name:

Address: 1515 CLAY ST SUITE 1400

OAKLAND City: Email: Not reported Phone Number: Not reported

LUST:

Global Id: T0608590626 Action Type: **RESPONSE** Date: 02/24/2006

Other Report / Document Action:

Global Id: T0608590626 Action Type: **ENFORCEMENT** Date: 12/15/2008

Clean Up Fund - Letter to RP Action:

Distance

Elevation Site Database(s) EPA ID Number

SUNRISE 76 (Continued) S103989891

 Global Id:
 T0608590626

 Action Type:
 RESPONSE

 Date:
 06/01/2004

Action: Soil and Water Investigation Report

 Global Id:
 T0608590626

 Action Type:
 ENFORCEMENT

 Date:
 12/22/2003

 Action:
 Staff Letter - #42798

 Global Id:
 T0608590626

 Action Type:
 ENFORCEMENT

 Date:
 03/01/2004

 Action:
 Staff Letter - #43286

Global Id: T0608590626
Action Type: RESPONSE
Date: 08/27/2004

Action: Monitoring Report - Quarterly

 Global Id:
 T0608590626

 Action Type:
 Other

 Date:
 06/12/2003

 Action:
 Leak Reported

Global Id: T0608590626
Action Type: ENFORCEMENT
Date: 02/24/2006

Action: Closure/No Further Action Letter

Global Id: T0608590626
Action Type: RESPONSE
Date: 02/20/2004

Action: Soil and Water Investigation Workplan

 Global Id:
 T0608590626

 Action Type:
 ENFORCEMENT

 Date:
 05/13/2015

Action: Unauthorized Release Form

 Global Id:
 T0608590626

 Action Type:
 RESPONSE

 Date:
 11/27/2004

Action: Monitoring Report - Quarterly

Global Id: T0608590626
Action Type: RESPONSE
Date: 04/15/2005

Action: Monitoring Report - Quarterly

Global Id: T0608590626
Action Type: RESPONSE
Date: 02/22/2006

Action: Well Destruction Report

Global Id: T0608590626
Action Type: ENFORCEMENT

Direction Distance

Elevation Site Database(s) EPA ID Number

SUNRISE 76 (Continued) S103989891

Date: 08/11/2003

Action: Notice of Responsibility - #41932

 Global Id:
 T0608590626

 Action Type:
 ENFORCEMENT

 Date:
 06/07/2004

 Action:
 Staff Letter - #44072

 Global Id:
 T0608590626

 Action Type:
 ENFORCEMENT

 Date:
 08/17/2005

 Action:
 Staff Letter

LUST:

Global Id: T0608590626

Status: Open - Case Begin Date

Status Date: 02/25/2003

Global Id: T0608590626

Status: Open - Site Assessment

Status Date: 02/25/2003

Global Id: T0608590626

Status: Open - Verification Monitoring

Status Date: 09/28/2004

Global Id: T0608590626

Status: Completed - Case Closed

Status Date: 02/24/2006

Lead Agency: SANTA CLARA COUNTY LOP

Case Type: LUST Cleanup Site

Geo Track: http://geotracker.waterboards.ca.gov/profile_report.asp?global_id=T0608502224

Global Id: T0608502224
Latitude: 37.250256
Longitude: -121.846251

Status: Completed - Case Closed

Status Date: 08/27/1996
Case Worker: UST
RB Case Number: Not reported

Local Agency: SANTA CLARA COUNTY LOP

File Location: All Files are on GeoTracker or in the Local Agency Database

Local Case Number: Not reported
Potential Media Affect: Soil
Potential Contaminants of Concern: Gasoline
Site History: Not reported

LUST:

Global Id: T0608502224

Contact Type: Regional Board Caseworker
Contact Name: Regional Water Board

Organization Name: SAN FRANCISCO BAY RWQCB (REGION 2)

Address: 1515 CLAY ST SUITE 1400

City: OAKLAND
Email: Not reported
Phone Number: Not reported

Direction Distance

Elevation Site Database(s) EPA ID Number

SUNRISE 76 (Continued) S103989891

Global Id: T0608502224

Contact Type: Local Agency Caseworker
Contact Name: UST CASE WORKER
Organization Name: SANTA CLARA COUNTY LOP
Address: 1555 Berger Drive, Suite 300

City: SAN JOSE
Email: Not reported
Phone Number: 4089183400

LUST:

 Global Id:
 T0608502224

 Action Type:
 ENFORCEMENT

 Date:
 08/27/1996

Action: Closure/No Further Action Letter

Global Id: T0608502224
Action Type: RESPONSE
Date: 08/27/1996

Action: Other Report / Document

 Global Id:
 T0608502224

 Action Type:
 REMEDIATION

 Date:
 12/11/1985

 Action:
 Excavation

 Global Id:
 T0608502224

 Action Type:
 Other

 Date:
 02/25/1986

 Action:
 Leak Reported

 Global Id:
 T0608502224

 Action Type:
 ENFORCEMENT

 Date:
 02/20/1990

Action: Notice of Responsibility - #39359

LUST:

Global Id: T0608502224

Status: Open - Case Begin Date

Status Date: 02/25/1986

Global Id: T0608502224

Status: Open - Site Assessment

Status Date: 03/11/1988

Global Id: T0608502224

Status: Open - Verification Monitoring

Status Date: 07/10/1990

Global Id: T0608502224

Status: Completed - Case Closed

Status Date: 08/27/1996

Lead Agency: SANTA CLARA COUNTY LOP

Case Type: LUST Cleanup Site

Geo Track: http://geotracker.waterboards.ca.gov/profile_report.asp?global_id=T0608501535

Direction Distance

EDR ID Number Elevation Site Database(s) **EPA ID Number**

SUNRISE 76 (Continued) S103989891

Global Id: T0608501535 37.2505 Latitude: Longitude: -121.844399

Status: Completed - Case Closed

Status Date: 01/11/2001 Case Worker: UST RB Case Number: Not reported

SANTA CLARA COUNTY LOP Local Agency:

File Location: All Files are on GeoTracker or in the Local Agency Database

Local Case Number: Not reported

Potential Media Affect: Aquifer used for drinking water supply

Potential Contaminants of Concern: Gasoline Not reported Site History:

LUST:

Global Id: T0608501535

Contact Type: Regional Board Caseworker Contact Name: Regional Water Board

Organization Name: SAN FRANCISCO BAY RWQCB (REGION 2)

Address: 1515 CLAY ST SUITE 1400

OAKLAND City: Email: Not reported Phone Number: Not reported

Global Id: T0608501535

Local Agency Caseworker Contact Type: **UST CASE WORKER** Contact Name: SANTA CLARA COUNTY LOP Organization Name: Address: 1555 Berger Drive, Suite 300

City: SAN JOSE Not reported Email: Phone Number: 4089183400

LUST:

Global Id: T0608501535 Action Type: **ENFORCEMENT** Date: 03/03/2003

Action: **Email Correspondence**

Global Id: T0608501535 RESPONSE Action Type: Date: 04/30/2003

Action: **Email Correspondence**

Global Id: T0608501535 **ENFORCEMENT** Action Type: Date: 05/08/2003 Action: 13267 Requirement

Global Id: T0608501535 Action Type: Other Date: 03/10/1998 Action: Leak Reported

T0608501535 Global Id: Action Type: **RESPONSE** Date: 02/21/2003

Direction Distance

EDR ID Number Elevation Site Database(s) **EPA ID Number**

SUNRISE 76 (Continued) S103989891

Action: Other Workplan

T0608501535 Global Id: Action Type: **RESPONSE** Date: 01/11/2001 Action: Correspondence

Global Id: T0608501535 Action Type: **ENFORCEMENT** Date: 02/28/2003 Action: 13267 Requirement

T0608501535 Global Id: Action Type: **RESPONSE** Date: 03/30/1999

Action: Preliminary Site Assessment Report

T0608501535 Global Id: Action Type: **RESPONSE** 09/05/2000 Date:

Action: Tank Removal Report / UST Sampling Report

Global Id: T0608501535 Action Type: **RESPONSE** Date: 01/21/1999 Action: Correspondence

Global Id: T0608501535 Action Type: **RESPONSE** Date: 06/17/2003

Other Report / Document Action:

Global Id: T0608501535 Action Type: **ENFORCEMENT** Date: 01/11/2001

Closure/No Further Action Letter Action:

Global Id: T0608501535 **RESPONSE** Action Type: Date: 10/24/2000

Tank Removal Report / UST Sampling Report Action:

LUST:

Global Id: T0608501535

Open - Case Begin Date Status:

09/05/1997 Status Date:

Global Id: T0608501535

Open - Site Assessment Status:

09/05/1997 Status Date:

Global Id: T0608501535

Status: Completed - Case Closed

Status Date: 01/11/2001

Direction Distance

Elevation Site Database(s) **EPA ID Number**

SUNRISE 76 (Continued) S103989891

LUST SANTA CLARA:

Region: SANTA CLARA SCVWD ID: 08S1E10K02F Date Closed: 01/11/2001 EDR Link ID: 08S1E10K02F

SANTA CLARA Region: SCVWD ID: 08S1E10K03F Date Closed: 02/24/2006 EDR Link ID: 08S1E10K03F

SANTA CLARA Region: SCVWD ID: 08S1E10K01F Date Closed: 08/27/1996 EDR Link ID: 08S1E10K01F

SWEEPS UST:

Status: Active Comp Number: 400265 Number: 9

Board Of Equalization: Not reported Referral Date: 09-30-92 Action Date: 09-08-92 Created Date: 02-29-88 Owner Tank Id: Not reported

SWRCB Tank Id: 43-060-400265-000001

Tank Status: Α Capacity: 12000 Active Date: Not reported M.V. FUEL Tank Use:

STG:

Content: **REG UNLEADED**

Number Of Tanks:

Status: Active Comp Number: 400265 Number:

Board Of Equalization: Not reported 09-30-92 Referral Date: 09-08-92 Action Date: Created Date: 02-29-88 Owner Tank Id: Not reported

43-060-400265-000002 SWRCB Tank Id:

Tank Status: Α 12000 Capacity: Active Date: Not reported M.V. FUEL Tank Use: STG:

Content: **REG UNLEADED** Number Of Tanks: Not reported

Status: Active Comp Number: 400265 Number: 9

Board Of Equalization: Not reported Referral Date: 09-30-92

Direction Distance

Elevation Site Database(s) EPA ID Number

SUNRISE 76 (Continued) S103989891

Action Date: 09-08-92
Created Date: 02-29-88
Owner Tank Id: Not reported

SWRCB Tank ld: 43-060-400265-000003

Tank Status: A Capacity: 520

Active Date: Not reported

Tank Use: OIL STG: W

Content: Not reported Number Of Tanks: Not reported

CUPA SANTA CLARA:

Region: SANTA CLARA

PE#: 2202

Program Description: GENERATES < 100 KG/YR

 Latitude:
 37.250447

 Longitude:
 -121.846543

 Record ID:
 PR0312941

 Facility ID:
 FA0210632

HAZNET:

envid: \$103989891

Year: 2015

GEPAID: CAL000355740

Contact: VIKRAM SINGH/PRESIDENT

Telephone: 4082709181
Mailing Name: Not reported
Mailing Address: 3295 S WHITE RD

Mailing City,St,Zip: SAN JOSE, CA 951480000

Gen County: Santa Clara
TSD EPA ID: CAT080013352
TSD County: Los Angeles

Waste Category: Aqueous solution with total organic residues less than 10 percent
Disposal Method: Other Recovery Of Reclamation For Reuse Including Acid Regeneration,

Organics Recovery Ect

Tons: 2.52

Cat Decode: Not reported Method Decode: Not reported Facility County: Santa Clara

envid: \$103989891

Year: 2015

GEPAID: CAC002810645
Contact: COSBY, ASA
Telephone: 9513775997
Mailing Name: Not reported

Mailing Address: 696 BLOSSOM HILL RD Mailing City,St,Zip: SAN JOSE, CA 951233055

Gen County: Santa Clara
TSD EPA ID: CAD981382732
TSD County: Alameda

Waste Category: Asbestos containing waste

Disposal Method: Landfill Or Surface Impoundment That Will Be Closed As Landfill (To

Include On-Site Treatment And/Or Stabilization)

Tons: 0.23

Direction Distance

EDR ID Number Elevation Site Database(s) **EPA ID Number**

SUNRISE 76 (Continued) S103989891

Cat Decode: Not reported Not reported Method Decode: Santa Clara Facility County:

HIST CORTESE:

CORTESE Region: Facility County Code: 43 LTNKA Reg By: Reg Id: 43-1575

E20 **UNOCAL #5444** S103881335 LUST

wsw 696 BLOSSOM HILL RD 1/4-1/2 **SAN JOSE, CA 95123**

0.309 mi.

1630 ft. Site 2 of 3 in cluster E

Relative: LUST REG 2: Higher Region: 2

Facility Id: Not reported Actual: Case Closed Facility Status: 163 ft. Case Number: 08S1E10K01f How Discovered: Not reported Leak Cause: Not reported

Leak Source: Not reported Date Leak Confirmed: Not reported Oversight Program: LUST

Prelim. Site Assesment Wokplan Submitted: Not reported 3/11/1988 Preliminary Site Assesment Began: Pollution Characterization Began: 3/11/1988 Pollution Remediation Plan Submitted: Not reported Date Remediation Action Underway: Not reported Date Post Remedial Action Monitoring Began: 7/10/1990

Region:

Facility Id: Not reported Facility Status: Case Closed 08S1E10K02f Case Number: How Discovered: Not reported Leak Cause: Not reported Not reported Leak Source: Date Leak Confirmed: Not reported Oversight Program: LUST

Prelim. Site Assesment Wokplan Submitted: Not reported Preliminary Site Assesment Began: 9/5/1997 Pollution Characterization Began: Not reported Pollution Remediation Plan Submitted: Not reported Date Remediation Action Underway: Not reported Date Post Remedial Action Monitoring Began: Not reported

HIST LUST SANTA CLARA:

Region: SANTA CLARA

Region Code:

08S1E10K01 SCVWD ID: Oversite Agency: SCVWD

1987-01-01 00:00:00 Date Listed: 1996-08-27 00:00:00 Closed Date:

HIST LUST

N/A

Direction Distance

Elevation Site Database(s) **EPA ID Number**

UNOCAL #5444 (Continued) S103881335

Region: SANTA CLARA

Region Code: 2

SCVWD ID: 08S1E10K02 Oversite Agency: SCVWD

Date Listed: 1998-03-10 00:00:00 Closed Date: 2001-01-11 00:00:00

E21 **CONOCOPHILLIPS # 5444** LUST S106112780 wsw 696 BLOSSOM HILL RD **HIST LUST** N/A 1/4-1/2 SAN JOSE, CA 95123

0.309 mi.

1630 ft. Site 3 of 3 in cluster E

Relative: LUST REG 2:

Higher Region:

Facility Id: Not reported Actual:

Facility Status: Preliminary site assessment underway 163 ft.

Case Number: 08S1E10K03f How Discovered: Not reported Leak Cause: Unknown Leak Source: Not reported Date Leak Confirmed: Not reported Oversight Program: LUST

Prelim. Site Assesment Wokplan Submitted: Not reported Preliminary Site Assesment Began: 2/25/2003 Pollution Characterization Began: Not reported Pollution Remediation Plan Submitted: Not reported Date Remediation Action Underway: Not reported Date Post Remedial Action Monitoring Began: Not reported

HIST LUST SANTA CLARA:

Region: SANTA CLARA

Region Code:

SCVWD ID: 08S1E10K03 Oversite Agency: SCCDEH

Date Listed: 2003-08-04 00:00:00

Closed Date: Not reported

F22 **KELLY MOORE PAINT COMPANY INC** SLIC S102432153 469 BLOSSOM HILL RD N/A

East SAN JOSE, CA 95124 1/4-1/2

0.452 mi.

2386 ft. Site 1 of 2 in cluster F

SLIC REG 2: Relative: Higher Region:

Facility ID: 43S0194 Actual:

Facility Status: Leak being confirmed 167 ft.

Date Closed: Not reported Local Case #: Not reported How Discovered: Tank Closure UNK Leak Cause: Leak Source: UNK

Date Confirmed: 5/5/1986

Date Prelim Site Assmnt Workplan Submitted: Not reported Date Preliminary Site Assessment Began: Not reported

Direction Distance

EDR ID Number Elevation Site Database(s) **EPA ID Number**

KELLY MOORE PAINT COMPANY INC (Continued)

S102432153

Date Pollution Characterization Began: Not reported Date Remediation Plan Submitted: Not reported Date Remedial Action Underway: Not reported Date Post Remedial Action Monitoring Began: Not reported

SEMS-ARCHIVE 1003879010 **KELLY MOORE PAINT CO INC** F23 469 BLOSSOM HILL RD SLIC CAD981672009 East

1/4-1/2 SAN JOSE, CA 95123 SAN JOSE HAZMAT

0.452 mi.

2386 ft. Site 2 of 2 in cluster F

SEMS Archive: Relative: Higher

Site ID: 902493 EPA ID: CAD981672009 Actual:

Cong District: 167 ft. 13 FIPS Code: 6085 FF:

> NPL: Not on the NPL

NFRAP-Site does not qualify for the NPL based on existing information Non NPL Status:

SEMS Archive Detail:

Region: 902493 Site ID: EPA ID: CAD981672009

Site Name: KELLY MOORE PAINT CO INC

NPL: Ν FF: Ν OU: 0 Action Code: ٧S Action Name: **ARCH SITE**

SEQ:

Start Date: Not reported Finish Date: 1987-02-01 00:00:00 Not reported Qual: Current Action Lead: EPA Perf In-Hse

Region: 9 Site ID: 902493 EPA ID: CAD981672009

KELLY MOORE PAINT CO INC Site Name:

NPL: Ν FF: Ν OU: 0 Action Code: PΑ Action Name: PΑ SEQ:

Start Date: 1987-02-01 00:00:00 Finish Date: 1987-02-01 00:00:00

Qual:

Current Action Lead: **EPA Perf**

9 Region: Site ID: 902493 EPA ID: CAD981672009

Site Name: KELLY MOORE PAINT CO INC

NPL: Ν FF: Ν OU: 0

Direction Distance

EDR ID Number Elevation Site Database(s) **EPA ID Number**

KELLY MOORE PAINT CO INC (Continued)

1003879010

Action Code: DS DISCVRY Action Name:

SEQ:

Start Date: 1987-01-01 00:00:00 Finish Date: 1987-01-01 00:00:00 Qual: Not reported **Current Action Lead:** Other

SLIC REG 2:

Region: 2 Facility ID: 43-1953

Facility Status: Pollution Characterization

Date Closed: Not reported Local Case #: 43-1953 How Discovered: Tank Closure Leak Cause: Structure Failure

Leak Source: Tank Date Confirmed: Not reported

Date Prelim Site Assmnt Workplan Submitted: Not reported Date Preliminary Site Assessment Began: Not reported Date Pollution Characterization Began: 9/14/1990 Date Remediation Plan Submitted: Not reported Date Remedial Action Underway: Not reported Date Post Remedial Action Monitoring Began: Not reported

SAN JOSE HAZMAT:

Region: SAN JOSE File Num: 402807

Auto Wrecking/Misc Simple Facility Class:

24 **SPRINGDALE GARDEN CENTER** LUST S101309134 N/A

East 461 BLOSSOM HILL RD **HIST LUST** 1/4-1/2 **SAN JOSE, CA 95123 CUPA Listings** 0.496 mi. **HIST CORTESE**

2621 ft.

LUST: Relative:

Lead Agency: Higher SANTA CLARA COUNTY LOP

Case Type: **LUST Cleanup Site** Actual:

168 ft. Geo Track: http://geotracker.waterboards.ca.gov/profile_report.asp?global_id=T0608501352

T0608501352 Global Id: Latitude: 37.2515 -121.832536 Longitude:

Status: Completed - Case Closed

06/17/1996 Status Date: Case Worker: UST RB Case Number: Not reported

Local Agency: SANTA CLARA COUNTY LOP

File Location: All Files are on GeoTracker or in the Local Agency Database

Local Case Number: Not reported

Aquifer used for drinking water supply Potential Media Affect:

Potential Contaminants of Concern: Gasoline Site History: Not reported

LUST:

Global Id: T0608501352

Direction Distance

EDR ID Number Elevation Site Database(s) **EPA ID Number**

SPRINGDALE GARDEN CENTER (Continued)

S101309134

Contact Type: Regional Board Caseworker Regional Water Board Contact Name:

Organization Name: SAN FRANCISCO BAY RWQCB (REGION 2)

Address: 1515 CLAY ST SUITE 1400

City: **OAKLAND** Email: Not reported Phone Number: Not reported

Global Id: T0608501352

Contact Type: Local Agency Caseworker UST CASE WORKER Contact Name: SANTA CLARA COUNTY LOP Organization Name: Address: 1555 Berger Drive, Suite 300

City: SAN JOSE Email: Not reported Phone Number: 4089183400

LUST:

Global Id: T0608501352 **ENFORCEMENT** Action Type: 08/14/1991 Date:

Action: Notice of Responsibility - #39361

Global Id: T0608501352 Action Type: **ENFORCEMENT** Date: 06/13/1995 Action: Staff Letter - #20418

Global Id: T0608501352 **RESPONSE** Action Type: Date: 06/17/1996

Action: Other Report / Document

Global Id: T0608501352 **RESPONSE** Action Type: Date: 09/15/1995

Action: Other Report / Document

T0608501352 Global Id: Action Type: Other 12/31/1987 Date: Action: Leak Reported

T0608501352 Global Id: Action Type: **ENFORCEMENT** Date: 06/17/1996

Action: Closure/No Further Action Letter

LUST:

T0608501352 Global Id:

Status: Open - Case Begin Date

08/19/1987 Status Date:

T0608501352 Global Id:

Status: Open - Site Assessment

Status Date: 08/19/1987

Direction Distance

Elevation Site Database(s) EPA ID Number

SPRINGDALE GARDEN CENTER (Continued)

S101309134

EDR ID Number

Global Id: T0608501352

Status: Open - Site Assessment

Status Date: 10/07/1992

Global Id: T0608501352

Status: Completed - Case Closed

Status Date: 06/17/1996

LUST REG 2:

Region: 2

Facility Id: Not reported Facility Status: Case Closed 08S1E11F02f Case Number: How Discovered: Not reported Not reported Leak Cause: Leak Source: Not reported Date Leak Confirmed: Not reported Oversight Program: LUST

Prelim. Site Assesment Wokplan Submitted: Not reported Preliminary Site Assesment Began: 8/19/1987
Pollution Characterization Began: 10/7/1992
Pollution Remediation Plan Submitted: Not reported Date Remediation Action Underway: Not reported Date Post Remedial Action Monitoring Began: Not reported

LUST SANTA CLARA:

 Region:
 SANTA CLARA

 SCVWD ID:
 08S1E11F02F

 Date Closed:
 06/17/1996

 EDR Link ID:
 08S1E11F02F

HIST LUST SANTA CLARA:

Region: SANTA CLARA

Region Code:

SCVWD ID: 08S1E11F02 Oversite Agency: SCVWD

Date Listed: 1988-01-01 00:00:00 Closed Date: 1996-06-17 00:00:00

CUPA SANTA CLARA:

Region: SANTA CLARA

PE#: 2240

Program Description: GENERATES < 10 GAL/YR

 Latitude:
 37.2518977

 Longitude:
 -121.8320302

 Record ID:
 PR0428663

 Facility ID:
 FA0285863

HIST CORTESE:

Region: CORTESE Facility County Code: 43 Reg By: LTNKA Reg Id: 43-1376 Count: 0 records. ORPHAN SUMMARY

City EDR ID Site Name Site Address Zip Database(s)

NO SITES FOUND

To maintain currency of the following federal and state databases, EDR contacts the appropriate governmental agency on a monthly or quarterly basis, as required.

Number of Days to Update: Provides confirmation that EDR is reporting records that have been updated within 90 days from the date the government agency made the information available to the public.

STANDARD ENVIRONMENTAL RECORDS

Federal NPL site list

NPL: National Priority List

National Priorities List (Superfund). The NPL is a subset of CERCLIS and identifies over 1,200 sites for priority cleanup under the Superfund Program. NPL sites may encompass relatively large areas. As such, EDR provides polygon coverage for over 1,000 NPL site boundaries produced by EPA's Environmental Photographic Interpretation Center (EPIC) and regional EPA offices.

Date of Government Version: 12/11/2017 Source: EPA
Date Data Arrived at EDR: 12/22/2017 Telephone: N/A

Number of Days to Update: 14 Next Scheduled EDR Contact: 04/16/2018
Data Release Frequency: Quarterly

NPL Site Boundaries

Sources

EPA's Environmental Photographic Interpretation Center (EPIC)

Telephone: 202-564-7333

EPA Region 1 EPA Region 6

Telephone 617-918-1143 Telephone: 214-655-6659

EPA Region 3 EPA Region 7

Telephone 215-814-5418 Telephone: 913-551-7247

EPA Region 4 EPA Region 8

Telephone 404-562-8033 Telephone: 303-312-6774

EPA Region 5 EPA Region 9

Telephone 312-886-6686 Telephone: 415-947-4246

EPA Region 10

Telephone 206-553-8665

Proposed NPL: Proposed National Priority List Sites

A site that has been proposed for listing on the National Priorities List through the issuance of a proposed rule in the Federal Register. EPA then accepts public comments on the site, responds to the comments, and places on the NPL those sites that continue to meet the requirements for listing.

Date of Government Version: 12/11/2017 Source: EPA
Date Data Arrived at EDR: 12/22/2017 Telephone: N/A

Number of Days to Update: 14 Next Scheduled EDR Contact: 05/21/2018
Data Release Frequency: Quarterly

NPL LIENS: Federal Superfund Liens

Federal Superfund Liens. Under the authority granted the USEPA by CERCLA of 1980, the USEPA has the authority to file liens against real property in order to recover remedial action expenditures or when the property owner received notification of potential liability. USEPA compiles a listing of filed notices of Superfund Liens.

Source: EPA

Date of Government Version: 10/15/1991 Date Data Arrived at EDR: 02/02/1994 Date Made Active in Reports: 03/30/1994

Number of Days to Update: 56

Telephone: 202-564-4267 Last EDR Contact: 08/15/2011

Next Scheduled EDR Contact: 11/28/2011 Data Release Frequency: No Update Planned

Federal Delisted NPL site list

Delisted NPL: National Priority List Deletions

The National Oil and Hazardous Substances Pollution Contingency Plan (NCP) establishes the criteria that the EPA uses to delete sites from the NPL. In accordance with 40 CFR 300.425.(e), sites may be deleted from the NPL where no further response is appropriate.

Source: EPA

Date of Government Version: 12/11/2017 Date Data Arrived at EDR: 12/22/2017 Date Made Active in Reports: 01/05/2018

Number of Days to Update: 14

Telephone: N/A Last EDR Contact: 02/06/2018

Next Scheduled EDR Contact: 04/16/2018

Data Release Frequency: Quarterly

Federal CERCLIS list

FEDERAL FACILITY: Federal Facility Site Information listing

A listing of National Priority List (NPL) and Base Realignment and Closure (BRAC) sites found in the Comprehensive Environmental Response, Compensation and Liability Information System (CERCLIS) Database where EPA Federal Facilities Restoration and Reuse Office is involved in cleanup activities.

Date of Government Version: 11/07/2016 Date Data Arrived at EDR: 01/05/2017 Date Made Active in Reports: 04/07/2017

Number of Days to Update: 92

Source: Environmental Protection Agency

Telephone: 703-603-8704 Last EDR Contact: 01/05/2018

Next Scheduled EDR Contact: 04/16/2018 Data Release Frequency: Varies

SEMS: Superfund Enterprise Management System

SEMS (Superfund Enterprise Management System) tracks hazardous waste sites, potentially hazardous waste sites, and remedial activities performed in support of EPA's Superfund Program across the United States. The list was formerly know as CERCLIS, renamed to SEMS by the EPA in 2015. The list contains data on potentially hazardous waste sites that have been reported to the USEPA by states, municipalities, private companies and private persons, pursuant to Section 103 of the Comprehensive Environmental Response, Compensation, and Liability Act (CERCLA). This dataset also contains sites which are either proposed to or on the National Priorities List (NPL) and the sites which are in the screening and assessment phase for possible inclusion on the NPL.

Date of Government Version: 12/11/2017 Date Data Arrived at EDR: 12/22/2017 Date Made Active in Reports: 01/12/2018

Number of Days to Update: 21

Source: EPA
Telephone: 800-424-93

Telephone: 800-424-9346 Last EDR Contact: 02/06/2018

Next Scheduled EDR Contact: 04/30/2018 Data Release Frequency: Quarterly

Federal CERCLIS NFRAP site list

SEMS-ARCHIVE: Superfund Enterprise Management System Archive

SEMS-ARCHIVE (Superfund Enterprise Management System Archive) tracks sites that have no further interest under the Federal Superfund Program based on available information. The list was formerly known as the CERCLIS-NFRAP, renamed to SEMS ARCHIVE by the EPA in 2015. EPA may perform a minimal level of assessment work at a site while it is archived if site conditions change and/or new information becomes available. Archived sites have been removed and archived from the inventory of SEMS sites. Archived status indicates that, to the best of EPA's knowledge, assessment at a site has been completed and that EPA has determined no further steps will be taken to list the site on the National Priorities List (NPL), unless information indicates this decision was not appropriate or other considerations require a recommendation for listing at a later time. The decision does not necessarily mean that there is no hazard associated with a given site; it only means that based upon available information, the location is not judged to be potential NPL site.

Date of Government Version: 12/11/2017 Date Data Arrived at EDR: 12/22/2017 Date Made Active in Reports: 01/12/2018

Number of Days to Update: 21

Source: EPA

Telephone: 800-424-9346 Last EDR Contact: 02/06/2018

Next Scheduled EDR Contact: 04/30/2018 Data Release Frequency: Quarterly

Federal RCRA CORRACTS facilities list

CORRACTS: Corrective Action Report

CORRACTS identifies hazardous waste handlers with RCRA corrective action activity.

Date of Government Version: 12/11/2017 Date Data Arrived at EDR: 12/26/2017 Date Made Active in Reports: 02/09/2018

Number of Days to Update: 45

Source: EPA

Telephone: 800-424-9346 Last EDR Contact: 01/19/2018

Next Scheduled EDR Contact: 04/09/2018 Data Release Frequency: Quarterly

Federal RCRA non-CORRACTS TSD facilities list

RCRA-TSDF: RCRA - Treatment, Storage and Disposal

RCRAInfo is EPA's comprehensive information system, providing access to data supporting the Resource Conservation and Recovery Act (RCRA) of 1976 and the Hazardous and Solid Waste Amendments (HSWA) of 1984. The database includes selective information on sites which generate, transport, store, treat and/or dispose of hazardous waste as defined by the Resource Conservation and Recovery Act (RCRA). Transporters are individuals or entities that move hazardous waste from the generator offsite to a facility that can recycle, treat, store, or dispose of the waste. TSDFs treat, store, or dispose of the waste.

Date of Government Version: 12/11/2017 Date Data Arrived at EDR: 12/26/2017 Date Made Active in Reports: 02/09/2018

Number of Days to Update: 45

Source: Environmental Protection Agency

Telephone: (415) 495-8895 Last EDR Contact: 01/19/2018

Next Scheduled EDR Contact: 04/09/2018 Data Release Frequency: Quarterly

Federal RCRA generators list

RCRA-LQG: RCRA - Large Quantity Generators

RCRAInfo is EPA's comprehensive information system, providing access to data supporting the Resource Conservation and Recovery Act (RCRA) of 1976 and the Hazardous and Solid Waste Amendments (HSWA) of 1984. The database includes selective information on sites which generate, transport, store, treat and/or dispose of hazardous waste as defined by the Resource Conservation and Recovery Act (RCRA). Large quantity generators (LQGs) generate over 1,000 kilograms (kg) of hazardous waste, or over 1 kg of acutely hazardous waste per month.

Date of Government Version: 12/11/2017 Date Data Arrived at EDR: 12/26/2017 Date Made Active in Reports: 02/09/2018

Number of Days to Update: 45

Source: Environmental Protection Agency

Telephone: (415) 495-8895 Last EDR Contact: 01/19/2018

Next Scheduled EDR Contact: 04/09/2018 Data Release Frequency: Quarterly

RCRA-SQG: RCRA - Small Quantity Generators

RCRAInfo is EPA's comprehensive information system, providing access to data supporting the Resource Conservation and Recovery Act (RCRA) of 1976 and the Hazardous and Solid Waste Amendments (HSWA) of 1984. The database includes selective information on sites which generate, transport, store, treat and/or dispose of hazardous waste as defined by the Resource Conservation and Recovery Act (RCRA). Small quantity generators (SQGs) generate between 100 kg and 1,000 kg of hazardous waste per month.

Date of Government Version: 12/11/2017 Date Data Arrived at EDR: 12/26/2017 Date Made Active in Reports: 02/09/2018

Number of Days to Update: 45

Source: Environmental Protection Agency

Telephone: (415) 495-8895 Last EDR Contact: 01/19/2018

Next Scheduled EDR Contact: 04/09/2018
Data Release Frequency: Quarterly

RCRA-CESQG: RCRA - Conditionally Exempt Small Quantity Generators

RCRAInfo is EPA's comprehensive information system, providing access to data supporting the Resource Conservation and Recovery Act (RCRA) of 1976 and the Hazardous and Solid Waste Amendments (HSWA) of 1984. The database includes selective information on sites which generate, transport, store, treat and/or dispose of hazardous waste as defined by the Resource Conservation and Recovery Act (RCRA). Conditionally exempt small quantity generators (CESQGs) generate less than 100 kg of hazardous waste, or less than 1 kg of acutely hazardous waste per month.

Date of Government Version: 12/11/2017 Date Data Arrived at EDR: 12/26/2017 Date Made Active in Reports: 02/09/2018

Number of Days to Update: 45

Source: Environmental Protection Agency

Telephone: (415) 495-8895 Last EDR Contact: 01/19/2018

Next Scheduled EDR Contact: 04/09/2018 Data Release Frequency: Quarterly

Federal institutional controls / engineering controls registries

LUCIS: Land Use Control Information System

LUCIS contains records of land use control information pertaining to the former Navy Base Realignment and Closure properties.

Date of Government Version: 05/22/2017 Date Data Arrived at EDR: 06/13/2017 Date Made Active in Reports: 09/15/2017

Number of Days to Update: 94

Source: Department of the Navy Telephone: 843-820-7326 Last EDR Contact: 02/09/2018

Next Scheduled EDR Contact: 05/28/2018 Data Release Frequency: Varies

US ENG CONTROLS: Engineering Controls Sites List

A listing of sites with engineering controls in place. Engineering controls include various forms of caps, building foundations, liners, and treatment methods to create pathway elimination for regulated substances to enter environmental media or effect human health.

Date of Government Version: 11/13/2017 Date Data Arrived at EDR: 11/27/2017 Date Made Active in Reports: 02/09/2018

Number of Days to Update: 74

Source: Environmental Protection Agency

Telephone: 703-603-0695 Last EDR Contact: 02/27/2018

Next Scheduled EDR Contact: 06/11/2018 Data Release Frequency: Varies

US INST CONTROL: Sites with Institutional Controls

A listing of sites with institutional controls in place. Institutional controls include administrative measures, such as groundwater use restrictions, construction restrictions, property use restrictions, and post remediation care requirements intended to prevent exposure to contaminants remaining on site. Deed restrictions are generally required as part of the institutional controls.

Date of Government Version: 11/13/2017 Date Data Arrived at EDR: 11/27/2017 Date Made Active in Reports: 02/09/2018

Number of Days to Update: 74

Source: Environmental Protection Agency

Telephone: 703-603-0695 Last EDR Contact: 02/27/2018

Next Scheduled EDR Contact: 06/11/2018

Data Release Frequency: Varies

Federal ERNS list

ERNS: Emergency Response Notification System

Emergency Response Notification System. ERNS records and stores information on reported releases of oil and hazardous substances.

Date of Government Version: 09/18/2017 Date Data Arrived at EDR: 09/21/2017 Date Made Active in Reports: 10/13/2017

Number of Days to Update: 22

Source: National Response Center, United States Coast Guard

Telephone: 202-267-2180 Last EDR Contact: 01/19/2018

Next Scheduled EDR Contact: 04/09/2018 Data Release Frequency: Quarterly

State- and tribal - equivalent NPL

RESPONSE: State Response Sites

Identifies confirmed release sites where DTSC is involved in remediation, either in a lead or oversight capacity. These confirmed release sites are generally high-priority and high potential risk.

Date of Government Version: 01/30/2018 Date Data Arrived at EDR: 01/31/2018 Date Made Active in Reports: 03/19/2018

Number of Days to Update: 47

Source: Department of Toxic Substances Control

Telephone: 916-323-3400 Last EDR Contact: 01/31/2018

Next Scheduled EDR Contact: 05/14/2018
Data Release Frequency: Quarterly

State- and tribal - equivalent CERCLIS

ENVIROSTOR: EnviroStor Database

The Department of Toxic Substances Control's (DTSC's) Site Mitigation and Brownfields Reuse Program's (SMBRP's) EnviroStor database identifes sites that have known contamination or sites for which there may be reasons to investigate further. The database includes the following site types: Federal Superfund sites (National Priorities List (NPL)); State Response, including Military Facilities and State Superfund; Voluntary Cleanup; and School sites. EnviroStor provides similar information to the information that was available in CalSites, and provides additional site information, including, but not limited to, identification of formerly-contaminated properties that have been released for reuse, properties where environmental deed restrictions have been recorded to prevent inappropriate land uses, and risk characterization information that is used to assess potential impacts to public health and the environment at contaminated sites.

Date of Government Version: 01/30/2018 Date Data Arrived at EDR: 01/31/2018 Date Made Active in Reports: 03/19/2018

Number of Days to Update: 47

Source: Department of Toxic Substances Control

Telephone: 916-323-3400 Last EDR Contact: 01/31/2018

Next Scheduled EDR Contact: 05/14/2018 Data Release Frequency: Quarterly

State and tribal landfill and/or solid waste disposal site lists

SWF/LF (SWIS): Solid Waste Information System

Active, Closed and Inactive Landfills. SWF/LF records typically contain an inventory of solid waste disposal facilities or landfills. These may be active or inactive facilities or open dumps that failed to meet RCRA Section 4004 criteria for solid waste landfills or disposal sites.

Date of Government Version: 11/13/2017 Date Data Arrived at EDR: 11/14/2017 Date Made Active in Reports: 12/07/2017

Number of Days to Update: 23

Source: Department of Resources Recycling and Recovery

Telephone: 916-341-6320 Last EDR Contact: 02/14/2018

Next Scheduled EDR Contact: 05/28/2018 Data Release Frequency: Quarterly

State and tribal leaking storage tank lists

LUST REG 7: Leaking Underground Storage Tank Case Listing

Leaking Underground Storage Tank locations. Imperial, Riverside, San Diego, Santa Barbara counties.

Date of Government Version: 02/26/2004 Date Data Arrived at EDR: 02/26/2004 Date Made Active in Reports: 03/24/2004

Number of Days to Update: 27

Source: California Regional Water Quality Control Board Colorado River Basin Region (7)

Telephone: 760-776-8943 Last EDR Contact: 08/01/2011

Next Scheduled EDR Contact: 11/14/2011 Data Release Frequency: No Update Planned

LUST REG 6V: Leaking Underground Storage Tank Case Listing

Leaking Underground Storage Tank locations. Inyo, Kern, Los Angeles, Mono, San Bernardino counties.

Date of Government Version: 06/07/2005 Date Data Arrived at EDR: 06/07/2005 Date Made Active in Reports: 06/29/2005

Number of Days to Update: 22

Source: California Regional Water Quality Control Board Victorville Branch Office (6)

Telephone: 760-241-7365 Last EDR Contact: 09/12/2011

Next Scheduled EDR Contact: 12/26/2011 Data Release Frequency: No Update Planned

LUST REG 6L: Leaking Underground Storage Tank Case Listing

For more current information, please refer to the State Water Resources Control Board's LUST database.

Date of Government Version: 09/09/2003 Date Data Arrived at EDR: 09/10/2003 Date Made Active in Reports: 10/07/2003

Number of Days to Update: 27

Source: California Regional Water Quality Control Board Lahontan Region (6)

Telephone: 530-542-5572 Last EDR Contact: 09/12/2011

Next Scheduled EDR Contact: 12/26/2011 Data Release Frequency: No Update Planned

LUST REG 5: Leaking Underground Storage Tank Database

Leaking Underground Storage Tank locations. Alameda, Alpine, Amador, Butte, Colusa, Contra Costa, Calveras, El Dorado, Fresno, Glenn, Kern, Kings, Lake, Lassen, Madera, Mariposa, Merced, Modoc, Napa, Nevada, Placer, Plumas, Sacramento, San Joaquin, Shasta, Solano, Stanislaus, Sutter, Tehama, Tulare, Tuolumne, Yolo, Yuba counties.

Date of Government Version: 07/01/2008 Date Data Arrived at EDR: 07/22/2008 Date Made Active in Reports: 07/31/2008

Number of Days to Update: 9

Source: California Regional Water Quality Control Board Central Valley Region (5)

Telephone: 916-464-4834 Last EDR Contact: 07/01/2011

Next Scheduled EDR Contact: 10/17/2011 Data Release Frequency: No Update Planned

LUST REG 4: Underground Storage Tank Leak List

Los Angeles, Ventura counties. For more current information, please refer to the State Water Resources Control Board's LUST database.

Date of Government Version: 09/07/2004 Date Data Arrived at EDR: 09/07/2004 Date Made Active in Reports: 10/12/2004

Number of Days to Update: 35

Last EDR Contact: 09/06/2011

Next Scheduled EDR Contact: 12/19/2011
Data Release Frequency: No Update Planned

LUST REG 3: Leaking Underground Storage Tank Database

Leaking Underground Storage Tank locations. Monterey, San Benito, San Luis Obispo, Santa Barbara, Santa Cruz counties.

Telephone: 213-576-6710

Date of Government Version: 05/19/2003 Date Data Arrived at EDR: 05/19/2003 Date Made Active in Reports: 06/02/2003

Number of Days to Update: 14

Source: California Regional Water Quality Control Board Central Coast Region (3)

Source: California Regional Water Quality Control Board Los Angeles Region (4)

Telephone: 805-542-4786 Last EDR Contact: 07/18/2011

Next Scheduled EDR Contact: 10/31/2011 Data Release Frequency: No Update Planned

LUST REG 2: Fuel Leak List

Leaking Underground Storage Tank locations. Alameda, Contra Costa, Marin, Napa, San Francisco, San Mateo, Santa Clara, Solano, Sonoma counties.

Date of Government Version: 09/30/2004 Date Data Arrived at EDR: 10/20/2004 Date Made Active in Reports: 11/19/2004

Number of Days to Update: 30

Source: California Regional Water Quality Control Board San Francisco Bay Region (2)

Telephone: 510-622-2433 Last EDR Contact: 09/19/2011

Next Scheduled EDR Contact: 01/02/2012 Data Release Frequency: Quarterly

LUST REG 1: Active Toxic Site Investigation

Del Norte, Humboldt, Lake, Mendocino, Modoc, Siskiyou, Sonoma, Trinity counties. For more current information, please refer to the State Water Resources Control Board's LUST database.

Date of Government Version: 02/01/2001 Date Data Arrived at EDR: 02/28/2001 Date Made Active in Reports: 03/29/2001

Number of Days to Update: 29

Source: California Regional Water Quality Control Board North Coast (1)

Telephone: 707-570-3769 Last EDR Contact: 08/01/2011

Next Scheduled EDR Contact: 11/14/2011
Data Release Frequency: No Update Planned

LUST: Leaking Underground Fuel Tank Report (GEOTRACKER)

Leaking Underground Storage Tank (LUST) Sites included in GeoTracker. GeoTracker is the Water Boards data management system for sites that impact, or have the potential to impact, water quality in California, with emphasis on groundwater.

Date of Government Version: 03/12/2018 Date Data Arrived at EDR: 03/14/2018 Date Made Active in Reports: 03/21/2018

Number of Days to Update: 7

Source: State Water Resources Control Board

Telephone: see region list Last EDR Contact: 03/14/2018

Next Scheduled EDR Contact: 06/25/2018 Data Release Frequency: Quarterly

LUST REG 8: Leaking Underground Storage Tanks

California Regional Water Quality Control Board Santa Ana Region (8). For more current information, please refer to the State Water Resources Control Board's LUST database.

Date of Government Version: 02/14/2005 Date Data Arrived at EDR: 02/15/2005 Date Made Active in Reports: 03/28/2005

Number of Days to Update: 41

Source: California Regional Water Quality Control Board Santa Ana Region (8)

Telephone: 909-782-4496 Last EDR Contact: 08/15/2011

Next Scheduled EDR Contact: 11/28/2011 Data Release Frequency: Varies

LUST REG 9: Leaking Underground Storage Tank Report

Orange, Riverside, San Diego counties. For more current information, please refer to the State Water Resources Control Board's LUST database.

Date of Government Version: 03/01/2001 Date Data Arrived at EDR: 04/23/2001 Date Made Active in Reports: 05/21/2001

Number of Days to Update: 28

Source: California Regional Water Quality Control Board San Diego Region (9)

Telephone: 858-637-5595 Last EDR Contact: 09/26/2011

Next Scheduled EDR Contact: 01/09/2012 Data Release Frequency: No Update Planned

INDIAN LUST R5: Leaking Underground Storage Tanks on Indian Land

Leaking underground storage tanks located on Indian Land in Michigan, Minnesota and Wisconsin.

Date of Government Version: 04/26/2017 Date Data Arrived at EDR: 07/27/2017 Date Made Active in Reports: 10/13/2017

Number of Days to Update: 78

Source: EPA, Region 5 Telephone: 312-886-7439 Last EDR Contact: 01/23/2018

Next Scheduled EDR Contact: 05/07/2018 Data Release Frequency: Varies

INDIAN LUST R10: Leaking Underground Storage Tanks on Indian Land LUSTs on Indian land in Alaska, Idaho, Oregon and Washington.

Date of Government Version: 04/25/2017 Date Data Arrived at EDR: 11/07/2017 Date Made Active in Reports: 12/08/2017

Number of Days to Update: 31

Source: EPA Region 10 Telephone: 206-553-2857 Last EDR Contact: 01/23/2018

Next Scheduled EDR Contact: 05/07/2018 Data Release Frequency: Varies

INDIAN LUST R9: Leaking Underground Storage Tanks on Indian Land LUSTs on Indian land in Arizona, California, New Mexico and Nevada

Date of Government Version: 04/13/2017 Date Data Arrived at EDR: 07/27/2017 Date Made Active in Reports: 10/13/2017

Number of Days to Update: 78

Source: Environmental Protection Agency

Telephone: 415-972-3372 Last EDR Contact: 01/23/2018

Next Scheduled EDR Contact: 05/07/2018 Data Release Frequency: Varies

INDIAN LUST R8: Leaking Underground Storage Tanks on Indian Land

LUSTs on Indian land in Colorado, Montana, North Dakota, South Dakota, Utah and Wyoming.

Date of Government Version: 05/01/2017 Date Data Arrived at EDR: 07/27/2017 Date Made Active in Reports: 10/13/2017

Number of Days to Update: 78

Source: EPA Region 8 Telephone: 303-312-6271 Last EDR Contact: 01/23/2018

Next Scheduled EDR Contact: 05/07/2018 Data Release Frequency: Varies

INDIAN LUST R7: Leaking Underground Storage Tanks on Indian Land

LUSTs on Indian land in Iowa, Kansas, and Nebraska

Date of Government Version: 04/14/2017 Date Data Arrived at EDR: 07/27/2017 Date Made Active in Reports: 10/06/2017

Number of Days to Update: 71

Source: EPA Region 7 Telephone: 913-551-7003 Last EDR Contact: 01/23/2018

Next Scheduled EDR Contact: 05/07/2018 Data Release Frequency: Varies

INDIAN LUST R6: Leaking Underground Storage Tanks on Indian Land

LUSTs on Indian land in New Mexico and Oklahoma.

Date of Government Version: 04/24/2017 Date Data Arrived at EDR: 07/27/2017 Date Made Active in Reports: 10/06/2017

Number of Days to Update: 71

Source: EPA Region 6 Telephone: 214-665-6597 Last EDR Contact: 01/23/2018

Next Scheduled EDR Contact: 05/07/2018 Data Release Frequency: Varies

INDIAN LUST R4: Leaking Underground Storage Tanks on Indian Land LUSTs on Indian land in Florida, Mississippi and North Carolina.

Date of Government Version: 10/14/2016 Date Data Arrived at EDR: 01/27/2017 Date Made Active in Reports: 05/05/2017

Number of Days to Update: 98

Source: EPA Region 4 Telephone: 404-562-8677 Last EDR Contact: 01/19/2018

Next Scheduled EDR Contact: 05/07/2018 Data Release Frequency: Semi-Annually

INDIAN LUST R1: Leaking Underground Storage Tanks on Indian Land
A listing of leaking underground storage tank locations on Indian Land.

Date of Government Version: 04/14/2017 Date Data Arrived at EDR: 07/27/2017 Date Made Active in Reports: 10/06/2017

Number of Days to Update: 71

Source: EPA Region 1 Telephone: 617-918-1313 Last EDR Contact: 01/23/2018

Next Scheduled EDR Contact: 05/07/2018 Data Release Frequency: Varies

SLIC: Statewide SLIC Cases (GEOTRACKER)

Cleanup Program Sites (CPS; also known as Site Cleanups [SC] and formerly known as Spills, Leaks, Investigations, and Cleanups [SLIC] sites) included in GeoTracker. GeoTracker is the Water Boards data management system for sites that impact, or have the potential to impact, water quality in California, with emphasis on groundwater.

Date of Government Version: 03/12/2018 Date Data Arrived at EDR: 03/14/2018 Date Made Active in Reports: 03/21/2018

Number of Days to Update: 7

Source: State Water Resources Control Board Telephone: 866-480-1028

Last EDR Contact: 12/12/2018

Next Scheduled EDR Contact: 06/25/2018

Data Release Frequency: Varies

SLIC REG 1: Active Toxic Site Investigations

The SLIC (Spills, Leaks, Investigations and Cleanup) program is designed to protect and restore water quality

from spills, leaks, and similar discharges.

Date of Government Version: 04/03/2003 Date Data Arrived at EDR: 04/07/2003 Date Made Active in Reports: 04/25/2003

Number of Days to Update: 18

Source: California Regional Water Quality Control Board, North Coast Region (1)

Telephone: 707-576-2220 Last EDR Contact: 08/01/2011

Next Scheduled EDR Contact: 11/14/2011 Data Release Frequency: No Update Planned

SLIC REG 2: Spills, Leaks, Investigation & Cleanup Cost Recovery Listing

The SLIC (Spills, Leaks, Investigations and Cleanup) program is designed to protect and restore water quality

from spills, leaks, and similar discharges.

Date of Government Version: 09/30/2004 Date Data Arrived at EDR: 10/20/2004 Date Made Active in Reports: 11/19/2004

Number of Days to Update: 30

Source: Regional Water Quality Control Board San Francisco Bay Region (2)

Telephone: 510-286-0457 Last EDR Contact: 09/19/2011

Next Scheduled EDR Contact: 01/02/2012 Data Release Frequency: Quarterly

SLIC REG 3: Spills, Leaks, Investigation & Cleanup Cost Recovery Listing

The SLIC (Spills, Leaks, Investigations and Cleanup) program is designed to protect and restore water quality

from spills, leaks, and similar discharges.

Date of Government Version: 05/18/2006 Date Data Arrived at EDR: 05/18/2006 Date Made Active in Reports: 06/15/2006

Number of Days to Update: 28

Source: California Regional Water Quality Control Board Central Coast Region (3)

Telephone: 805-549-3147 Last EDR Contact: 07/18/2011

Next Scheduled EDR Contact: 10/31/2011 Data Release Frequency: Semi-Annually

SLIC REG 4: Spills, Leaks, Investigation & Cleanup Cost Recovery Listing

The SLIC (Spills, Leaks, Investigations and Cleanup) program is designed to protect and restore water quality

from spills, leaks, and similar discharges.

Date of Government Version: 11/17/2004 Date Data Arrived at EDR: 11/18/2004 Date Made Active in Reports: 01/04/2005

Number of Days to Update: 47

Source: Region Water Quality Control Board Los Angeles Region (4)

Telephone: 213-576-6600 Last EDR Contact: 07/01/2011

Next Scheduled EDR Contact: 10/17/2011

Data Release Frequency: Varies

SLIC REG 5: Spills, Leaks, Investigation & Cleanup Cost Recovery Listing

The SLIC (Spills, Leaks, Investigations and Cleanup) program is designed to protect and restore water quality

from spills, leaks, and similar discharges.

Date of Government Version: 04/01/2005 Date Data Arrived at EDR: 04/05/2005 Date Made Active in Reports: 04/21/2005

Number of Days to Update: 16

Source: Regional Water Quality Control Board Central Valley Region (5)

Telephone: 916-464-3291 Last EDR Contact: 09/12/2011

Next Scheduled EDR Contact: 12/26/2011 Data Release Frequency: Semi-Annually

SLIC REG 6V: Spills, Leaks, Investigation & Cleanup Cost Recovery Listing

The SLIC (Spills, Leaks, Investigations and Cleanup) program is designed to protect and restore water quality

from spills, leaks, and similar discharges.

Date of Government Version: 05/24/2005 Date Data Arrived at EDR: 05/25/2005 Date Made Active in Reports: 06/16/2005

Number of Days to Update: 22

Source: Regional Water Quality Control Board, Victorville Branch

Telephone: 619-241-6583 Last EDR Contact: 08/15/2011

Next Scheduled EDR Contact: 11/28/2011 Data Release Frequency: Semi-Annually

SLIC REG 6L: SLIC Sites

The SLIC (Spills, Leaks, Investigations and Cleanup) program is designed to protect and restore water quality

from spills, leaks, and similar discharges.

Date of Government Version: 09/07/2004 Date Data Arrived at EDR: 09/07/2004 Date Made Active in Reports: 10/12/2004

Number of Days to Update: 35

Source: California Regional Water Quality Control Board, Lahontan Region

Telephone: 530-542-5574 Last EDR Contact: 08/15/2011

Next Scheduled EDR Contact: 11/28/2011 Data Release Frequency: No Update Planned

SLIC REG 7: SLIC List

The SLIC (Spills, Leaks, Investigations and Cleanup) program is designed to protect and restore water quality

from spills, leaks, and similar discharges.

Date of Government Version: 11/24/2004 Date Data Arrived at EDR: 11/29/2004 Date Made Active in Reports: 01/04/2005

Number of Days to Update: 36

Source: California Regional Quality Control Board, Colorado River Basin Region

Telephone: 760-346-7491 Last EDR Contact: 08/01/2011

Next Scheduled EDR Contact: 11/14/2011 Data Release Frequency: No Update Planned

SLIC REG 8: Spills, Leaks, Investigation & Cleanup Cost Recovery Listing

The SLIC (Spills, Leaks, Investigations and Cleanup) program is designed to protect and restore water quality

from spills, leaks, and similar discharges.

Date of Government Version: 04/03/2008 Date Data Arrived at EDR: 04/03/2008 Date Made Active in Reports: 04/14/2008

Number of Days to Update: 11

Source: California Region Water Quality Control Board Santa Ana Region (8)

Telephone: 951-782-3298 Last EDR Contact: 09/12/2011

Next Scheduled EDR Contact: 12/26/2011 Data Release Frequency: Semi-Annually

SLIC REG 9: Spills, Leaks, Investigation & Cleanup Cost Recovery Listing

The SLIC (Spills, Leaks, Investigations and Cleanup) program is designed to protect and restore water quality

from spills, leaks, and similar discharges.

Date of Government Version: 09/10/2007 Date Data Arrived at EDR: 09/11/2007 Date Made Active in Reports: 09/28/2007

Number of Days to Update: 17

Source: California Regional Water Quality Control Board San Diego Region (9)

Telephone: 858-467-2980 Last EDR Contact: 08/08/2011

Next Scheduled EDR Contact: 11/21/2011 Data Release Frequency: Annually

State and tribal registered storage tank lists

FEMA UST: Underground Storage Tank Listing

A listing of all FEMA owned underground storage tanks.

Date of Government Version: 05/15/2017 Date Data Arrived at EDR: 05/30/2017 Date Made Active in Reports: 10/13/2017

Number of Days to Update: 136

Source: FEMA

Telephone: 202-646-5797 Last EDR Contact: 01/09/2018

Next Scheduled EDR Contact: 04/23/2018 Data Release Frequency: Varies

UST: Active UST Facilities

Active UST facilities gathered from the local regulatory agencies

Date of Government Version: 12/11/2017 Date Data Arrived at EDR: 12/12/2017 Date Made Active in Reports: 01/17/2018

Number of Days to Update: 36

Source: SWRCB Telephone: 916-341-5851 Last EDR Contact: 03/14/2018

Next Scheduled EDR Contact: 06/25/2018 Data Release Frequency: Semi-Annually

AST: Aboveground Petroleum Storage Tank Facilities

A listing of aboveground storage tank petroleum storage tank locations.

Date of Government Version: 07/06/2016 Date Data Arrived at EDR: 07/12/2016 Date Made Active in Reports: 09/19/2016

Number of Days to Update: 69

Source: California Environmental Protection Agency

Telephone: 916-327-5092 Last EDR Contact: 03/21/2018

Next Scheduled EDR Contact: 07/09/2018 Data Release Frequency: Quarterly

INDIAN UST R10: Underground Storage Tanks on Indian Land

The Indian Underground Storage Tank (UST) database provides information about underground storage tanks on Indian land in EPA Region 10 (Alaska, Idaho, Oregon, Washington, and Tribal Nations).

Date of Government Version: 04/25/2017 Date Data Arrived at EDR: 07/27/2017 Date Made Active in Reports: 10/13/2017

Number of Days to Update: 78

Source: EPA Region 10 Telephone: 206-553-2857 Last EDR Contact: 01/23/2018

Next Scheduled EDR Contact: 05/07/2018 Data Release Frequency: Varies

INDIAN UST R9: Underground Storage Tanks on Indian Land

The Indian Underground Storage Tank (UST) database provides information about underground storage tanks on Indian land in EPA Region 9 (Arizona, California, Hawaii, Nevada, the Pacific Islands, and Tribal Nations).

Date of Government Version: 04/13/2017 Date Data Arrived at EDR: 07/27/2017 Date Made Active in Reports: 10/13/2017

Number of Days to Update: 78

Source: EPA Region 9 Telephone: 415-972-3368 Last EDR Contact: 01/23/2018

Next Scheduled EDR Contact: 05/07/2018 Data Release Frequency: Varies

INDIAN UST R8: Underground Storage Tanks on Indian Land

The Indian Underground Storage Tank (UST) database provides information about underground storage tanks on Indian land in EPA Region 8 (Colorado, Montana, North Dakota, South Dakota, Utah, Wyoming and 27 Tribal Nations).

Date of Government Version: 05/01/2017 Date Data Arrived at EDR: 07/27/2017 Date Made Active in Reports: 10/13/2017

Number of Days to Update: 78

Source: EPA Region 8 Telephone: 303-312-6137 Last EDR Contact: 01/23/2018

Next Scheduled EDR Contact: 05/07/2018 Data Release Frequency: Varies

INDIAN UST R7: Underground Storage Tanks on Indian Land

The Indian Underground Storage Tank (UST) database provides information about underground storage tanks on Indian land in EPA Region 7 (Iowa, Kansas, Missouri, Nebraska, and 9 Tribal Nations).

Date of Government Version: 05/02/2017 Date Data Arrived at EDR: 07/27/2017 Date Made Active in Reports: 10/06/2017

Number of Days to Update: 71

Source: EPA Region 7 Telephone: 913-551-7003 Last EDR Contact: 01/23/2018

Next Scheduled EDR Contact: 05/07/2018 Data Release Frequency: Varies

INDIAN UST R6: Underground Storage Tanks on Indian Land

The Indian Underground Storage Tank (UST) database provides information about underground storage tanks on Indian land in EPA Region 6 (Louisiana, Arkansas, Oklahoma, New Mexico, Texas and 65 Tribes).

Date of Government Version: 04/24/2017 Date Data Arrived at EDR: 07/27/2017 Date Made Active in Reports: 12/08/2017

Number of Days to Update: 134

Source: EPA Region 6 Telephone: 214-665-7591 Last EDR Contact: 01/23/2018

Next Scheduled EDR Contact: 05/07/2018 Data Release Frequency: Varies

INDIAN UST R5: Underground Storage Tanks on Indian Land

The Indian Underground Storage Tank (UST) database provides information about underground storage tanks on Indian land in EPA Region 5 (Michigan, Minnesota and Wisconsin and Tribal Nations).

Date of Government Version: 04/26/2017 Date Data Arrived at EDR: 07/27/2017 Date Made Active in Reports: 10/06/2017

Number of Days to Update: 71

Source: EPA Region 5 Telephone: 312-886-6136 Last EDR Contact: 01/23/2018

Next Scheduled EDR Contact: 05/07/2018 Data Release Frequency: Varies

INDIAN UST R1: Underground Storage Tanks on Indian Land

The Indian Underground Storage Tank (UST) database provides information about underground storage tanks on Indian land in EPA Region 1 (Connecticut, Maine, Massachusetts, New Hampshire, Rhode Island, Vermont and ten Tribal Nations).

Date of Government Version: 04/14/2017 Date Data Arrived at EDR: 07/27/2017 Date Made Active in Reports: 10/06/2017

Number of Days to Update: 71

Source: EPA, Region 1 Telephone: 617-918-1313 Last EDR Contact: 01/23/2018

Next Scheduled EDR Contact: 05/07/2018 Data Release Frequency: Varies

INDIAN UST R4: Underground Storage Tanks on Indian Land

The Indian Underground Storage Tank (UST) database provides information about underground storage tanks on Indian land in EPA Region 4 (Alabama, Florida, Georgia, Kentucky, Mississippi, North Carolina, South Carolina, Tennessee and Tribal Nations)

Date of Government Version: 10/14/2016 Date Data Arrived at EDR: 01/27/2017 Date Made Active in Reports: 05/05/2017

Number of Days to Update: 98

Source: EPA Region 4 Telephone: 404-562-9424 Last EDR Contact: 01/19/2018

Next Scheduled EDR Contact: 05/07/2018 Data Release Frequency: Semi-Annually

State and tribal voluntary cleanup sites

INDIAN VCP R7: Voluntary Cleanup Priority Lisitng

A listing of voluntary cleanup priority sites located on Indian Land located in Region 7.

Date of Government Version: 03/20/2008 Date Data Arrived at EDR: 04/22/2008 Date Made Active in Reports: 05/19/2008

Number of Days to Update: 27

Source: EPA, Region 7 Telephone: 913-551-7365 Last EDR Contact: 04/20/2009

Next Scheduled EDR Contact: 07/20/2009 Data Release Frequency: Varies

INDIAN VCP R1: Voluntary Cleanup Priority Listing

A listing of voluntary cleanup priority sites located on Indian Land located in Region 1.

Date of Government Version: 07/27/2015 Date Data Arrived at EDR: 09/29/2015 Date Made Active in Reports: 02/18/2016

Number of Days to Update: 142

Source: EPA, Region 1 Telephone: 617-918-1102 Last EDR Contact: 03/21/2018

Next Scheduled EDR Contact: 07/09/2018 Data Release Frequency: Varies

VCP: Voluntary Cleanup Program Properties

Contains low threat level properties with either confirmed or unconfirmed releases and the project proponents have request that DTSC oversee investigation and/or cleanup activities and have agreed to provide coverage for DTSC's costs.

Date of Government Version: 01/30/2018 Date Data Arrived at EDR: 01/31/2018 Date Made Active in Reports: 03/19/2018

Number of Days to Update: 47

Source: Department of Toxic Substances Control

Telephone: 916-323-3400 Last EDR Contact: 01/31/2018

Next Scheduled EDR Contact: 05/14/2018 Data Release Frequency: Quarterly

State and tribal Brownfields sites

BROWNFIELDS: Considered Brownfieds Sites Listing

A listing of sites the SWRCB considers to be Brownfields since these are sites have come to them through the MOA

Date of Government Version: 12/22/2017 Date Data Arrived at EDR: 12/26/2017 Date Made Active in Reports: 01/31/2018

Number of Days to Update: 36

Source: State Water Resources Control Board

Telephone: 916-323-7905 Last EDR Contact: 12/26/2017

Next Scheduled EDR Contact: 04/09/2018 Data Release Frequency: Quarterly

ADDITIONAL ENVIRONMENTAL RECORDS

Local Brownfield lists

US BROWNFIELDS: A Listing of Brownfields Sites

Brownfields are real property, the expansion, redevelopment, or reuse of which may be complicated by the presence or potential presence of a hazardous substance, pollutant, or contaminant. Cleaning up and reinvesting in these properties takes development pressures off of undeveloped, open land, and both improves and protects the environment. Assessment, Cleanup and Redevelopment Exchange System (ACRES) stores information reported by EPA Brownfields grant recipients on brownfields properties assessed or cleaned up with grant funding as well as information on Targeted Brownfields Assessments performed by EPA Regions. A listing of ACRES Brownfield sites is obtained from Cleanups in My Community. Cleanups in My Community provides information on Brownfields properties for which information is reported back to EPA, as well as areas served by Brownfields grant programs.

Date of Government Version: 01/19/2018 Date Data Arrived at EDR: 01/19/2018 Date Made Active in Reports: 02/09/2018

Number of Days to Update: 21

Source: Environmental Protection Agency Telephone: 202-566-2777

Last EDR Contact: 03/21/2018

Next Scheduled EDR Contact: 07/02/2018 Data Release Frequency: Semi-Annually

Local Lists of Landfill / Solid Waste Disposal Sites

WMUDS/SWAT: Waste Management Unit Database

Waste Management Unit Database System. WMUDS is used by the State Water Resources Control Board staff and the Regional Water Quality Control Boards for program tracking and inventory of waste management units. WMUDS is composed of the following databases: Facility Information, Scheduled Inspections Information, Waste Management Unit Information, SWAT Program Information, SWAT Report Summary Information, SWAT Report Summary Data, Chapter 15 (formerly Subchapter 15) Information, Chapter 15 Monitoring Parameters, TPCA Program Information, RCRA Program Information, Closure Information, and Interested Parties Information.

Date of Government Version: 04/01/2000 Date Data Arrived at EDR: 04/10/2000 Date Made Active in Reports: 05/10/2000

Number of Days to Update: 30

Source: State Water Resources Control Board

Telephone: 916-227-4448 Last EDR Contact: 01/31/2018

Next Scheduled EDR Contact: 05/21/2018 Data Release Frequency: No Update Planned

SWRCY: Recycler Database

A listing of recycling facilities in California.

Date of Government Version: 12/11/2017 Date Data Arrived at EDR: 12/12/2017 Date Made Active in Reports: 01/17/2018

Number of Days to Update: 36

Source: Department of Conservation Telephone: 916-323-3836 Last EDR Contact: 03/14/2018

Next Scheduled EDR Contact: 06/25/2018 Data Release Frequency: Quarterly

HAULERS: Registered Waste Tire Haulers Listing A listing of registered waste tire haulers.

Date of Government Version: 02/08/2018 Date Data Arrived at EDR: 02/09/2018 Date Made Active in Reports: 03/20/2018

Number of Days to Update: 39

Source: Integrated Waste Management Board

Telephone: 916-341-6422 Last EDR Contact: 02/09/2018

Next Scheduled EDR Contact: 02/26/2018 Data Release Frequency: Varies

INDIAN ODI: Report on the Status of Open Dumps on Indian Lands

Location of open dumps on Indian land.

Date of Government Version: 12/31/1998 Date Data Arrived at EDR: 12/03/2007 Date Made Active in Reports: 01/24/2008

Number of Days to Update: 52

Source: Environmental Protection Agency

Telephone: 703-308-8245 Last EDR Contact: 01/30/2018

Next Scheduled EDR Contact: 05/14/2018 Data Release Frequency: Varies

DEBRIS REGION 9: Torres Martinez Reservation Illegal Dump Site Locations

A listing of illegal dump sites location on the Torres Martinez Indian Reservation located in eastern Riverside County and northern Imperial County, California.

Date of Government Version: 01/12/2009 Date Data Arrived at EDR: 05/07/2009 Date Made Active in Reports: 09/21/2009

Number of Days to Update: 137

Source: EPA, Region 9 Telephone: 415-947-4219 Last EDR Contact: 01/22/2018

Next Scheduled EDR Contact: 05/07/2018

Data Release Frequency: No Update Planned

ODI: Open Dump Inventory

An open dump is defined as a disposal facility that does not comply with one or more of the Part 257 or Part 258 Subtitle D Criteria.

Date of Government Version: 06/30/1985

Date Data Arrived at EDR: 08/09/2004
Date Made Active in Reports: 09/17/2004

Number of Days to Update: 39

Source: Environmental Protection Agency

Telephone: 800-424-9346 Last EDR Contact: 06/09/2004 Next Scheduled EDR Contact: N/A

Data Release Frequency: No Update Planned

IHS OPEN DUMPS: Open Dumps on Indian Land

A listing of all open dumps located on Indian Land in the United States.

Date of Government Version: 04/01/2014 Date Data Arrived at EDR: 08/06/2014 Date Made Active in Reports: 01/29/2015

Number of Days to Update: 176

Source: Department of Health & Human Serivces, Indian Health Service

Telephone: 301-443-1452 Last EDR Contact: 02/02/2018

Next Scheduled EDR Contact: 05/14/2018 Data Release Frequency: Varies

Local Lists of Hazardous waste / Contaminated Sites

US HIST CDL: National Clandestine Laboratory Register

A listing of clandestine drug lab locations that have been removed from the DEAs National Clandestine Laboratory Register.

Date of Government Version: 01/19/2018 Date Data Arrived at EDR: 01/24/2018 Date Made Active in Reports: 02/09/2018

Number of Days to Update: 16

Source: Drug Enforcement Administration

Telephone: 202-307-1000 Last EDR Contact: 02/27/2018

Next Scheduled EDR Contact: 06/11/2018
Data Release Frequency: No Update Planned

HIST CAL-SITES: Calsites Database

The Calsites database contains potential or confirmed hazardous substance release properties. In 1996, California EPA reevaluated and significantly reduced the number of sites in the Calsites database. No longer updated by the state agency. It has been replaced by ENVIROSTOR.

Date of Government Version: 08/08/2005 Date Data Arrived at EDR: 08/03/2006 Date Made Active in Reports: 08/24/2006

Number of Days to Update: 21

Source: Department of Toxic Substance Control

Telephone: 916-323-3400 Last EDR Contact: 02/23/2009

Next Scheduled EDR Contact: 05/25/2009 Data Release Frequency: No Update Planned

SCH: School Property Evaluation Program

This category contains proposed and existing school sites that are being evaluated by DTSC for possible hazardous materials contamination. In some cases, these properties may be listed in the CalSites category depending on the level of threat to public health and safety or the environment they pose.

Date of Government Version: 01/30/2018 Date Data Arrived at EDR: 01/31/2018 Date Made Active in Reports: 03/19/2018

Number of Days to Update: 47

Source: Department of Toxic Substances Control

Telephone: 916-323-3400 Last EDR Contact: 01/31/2018

Next Scheduled EDR Contact: 05/14/2018 Data Release Frequency: Quarterly

CDL: Clandestine Drug Labs

A listing of drug lab locations. Listing of a location in this database does not indicate that any illegal drug lab materials were or were not present there, and does not constitute a determination that the location either requires or does not require additional cleanup work.

Date of Government Version: 06/30/2017 Date Data Arrived at EDR: 08/18/2017 Date Made Active in Reports: 09/21/2017

Number of Days to Update: 34

Source: Department of Toxic Substances Control

Telephone: 916-255-6504 Last EDR Contact: 02/22/2018

Next Scheduled EDR Contact: 04/23/2018 Data Release Frequency: Varies

TOXIC PITS: Toxic Pits Cleanup Act Sites

Toxic PITS Cleanup Act Sites. TOXIC PITS identifies sites suspected of containing hazardous substances where cleanup has not yet been completed.

Date of Government Version: 07/01/1995 Date Data Arrived at EDR: 08/30/1995 Date Made Active in Reports: 09/26/1995

Number of Days to Update: 27

Source: State Water Resources Control Board

Telephone: 916-227-4364 Last EDR Contact: 01/26/2009

Next Scheduled EDR Contact: 04/27/2009 Data Release Frequency: No Update Planned

US CDL: Clandestine Drug Labs

A listing of clandestine drug lab locations. The U.S. Department of Justice ("the Department") provides this web site as a public service. It contains addresses of some locations where law enforcement agencies reported they found chemicals or other items that indicated the presence of either clandestine drug laboratories or dumpsites. In most cases, the source of the entries is not the Department, and the Department has not verified the entry and does not guarantee its accuracy. Members of the public must verify the accuracy of all entries by, for example, contacting local law enforcement and local health departments.

Date of Government Version: 01/09/2018 Date Data Arrived at EDR: 01/24/2018 Date Made Active in Reports: 02/09/2018

Number of Days to Update: 16

Source: Drug Enforcement Administration

Telephone: 202-307-1000 Last EDR Contact: 02/27/2018

Next Scheduled EDR Contact: 06/11/2018
Data Release Frequency: Quarterly

Local Lists of Registered Storage Tanks

SWEEPS UST: SWEEPS UST Listing

Statewide Environmental Evaluation and Planning System. This underground storage tank listing was updated and maintained by a company contacted by the SWRCB in the early 1990's. The listing is no longer updated or maintained. The local agency is the contact for more information on a site on the SWEEPS list.

Date of Government Version: 06/01/1994 Date Data Arrived at EDR: 07/07/2005 Date Made Active in Reports: 08/11/2005

Number of Days to Update: 35

Source: State Water Resources Control Board

Telephone: N/A

Last EDR Contact: 06/03/2005 Next Scheduled EDR Contact: N/A

Data Release Frequency: No Update Planned

UST MENDOCINO: Mendocino County UST Database

A listing of underground storage tank locations in Mendocino County.

Date of Government Version: 11/27/2017 Date Data Arrived at EDR: 11/29/2017 Date Made Active in Reports: 12/18/2017

Number of Days to Update: 19

Source: Department of Public Health

Telephone: 707-463-4466 Last EDR Contact: 02/22/2018

Next Scheduled EDR Contact: 06/11/2018 Data Release Frequency: Annually

HIST UST: Hazardous Substance Storage Container Database

The Hazardous Substance Storage Container Database is a historical listing of UST sites. Refer to local/county

source for current data.

Date of Government Version: 10/15/1990 Date Data Arrived at EDR: 01/25/1991 Date Made Active in Reports: 02/12/1991

Number of Days to Update: 18

Source: State Water Resources Control Board

Telephone: 916-341-5851 Last EDR Contact: 07/26/2001 Next Scheduled EDR Contact: N/A

Data Release Frequency: No Update Planned

CA FID UST: Facility Inventory Database

The Facility Inventory Database (FID) contains a historical listing of active and inactive underground storage tank locations from the State Water Resource Control Board. Refer to local/county source for current data.

Date of Government Version: 10/31/1994 Date Data Arrived at EDR: 09/05/1995 Date Made Active in Reports: 09/29/1995

Number of Days to Update: 24

Source: California Environmental Protection Agency

Telephone: 916-341-5851 Last EDR Contact: 12/28/1998 Next Scheduled EDR Contact: N/A

Data Release Frequency: No Update Planned

Local Land Records

LIENS: Environmental Liens Listing

A listing of property locations with environmental liens for California where DTSC is a lien holder.

Date of Government Version: 11/30/2017 Date Data Arrived at EDR: 12/01/2017 Date Made Active in Reports: 01/11/2018

Number of Days to Update: 41

Source: Department of Toxic Substances Control

Telephone: 916-323-3400 Last EDR Contact: 02/28/2018

Next Scheduled EDR Contact: 06/18/2018 Data Release Frequency: Varies

LIENS 2: CERCLA Lien Information

A Federal CERCLA ('Superfund') lien can exist by operation of law at any site or property at which EPA has spent Superfund monies. These monies are spent to investigate and address releases and threatened releases of contamination. CERCLIS provides information as to the identity of these sites and properties.

Date of Government Version: 12/11/2017 Date Data Arrived at EDR: 12/22/2017 Date Made Active in Reports: 01/12/2018

Number of Days to Update: 21

Source: Environmental Protection Agency

Telephone: 202-564-6023 Last EDR Contact: 02/06/2018

Next Scheduled EDR Contact: 05/21/2018 Data Release Frequency: Semi-Annually

DEED: Deed Restriction Listing

Site Mitigation and Brownfields Reuse Program Facility Sites with Deed Restrictions & Hazardous Waste Management Program Facility Sites with Deed / Land Use Restriction. The DTSC Site Mitigation and Brownfields Reuse Program (SMBRP) list includes sites cleaned up under the program's oversight and generally does not include current or former hazardous waste facilities that required a hazardous waste facility permit. The list represents deed restrictions that are active. Some sites have multiple deed restrictions. The DTSC Hazardous Waste Management Program (HWMP) has developed a list of current or former hazardous waste facilities that have a recorded land use restriction at the local county recorder's office. The land use restrictions on this list were required by the DTSC HWMP as a result of the presence of hazardous substances that remain on site after the facility (or part of the facility) has been closed or cleaned up. The types of land use restriction include deed notice, deed restriction, or a land use restriction that binds current and future owners.

Date of Government Version: 02/08/2018 Date Data Arrived at EDR: 02/08/2018 Date Made Active in Reports: 02/08/2018

Number of Days to Update: 0

Source: DTSC and SWRCB Telephone: 916-323-3400 Last EDR Contact: 03/06/2018

Next Scheduled EDR Contact: 06/18/2018 Data Release Frequency: Semi-Annually

Records of Emergency Release Reports

HMIRS: Hazardous Materials Information Reporting System

Hazardous Materials Incident Report System. HMIRS contains hazardous material spill incidents reported to DOT.

Date of Government Version: 09/21/2017 Date Data Arrived at EDR: 09/21/2017 Date Made Active in Reports: 10/13/2017

Number of Days to Update: 22

Source: U.S. Department of Transportation

Telephone: 202-366-4555 Last EDR Contact: 01/19/2018

Next Scheduled EDR Contact: 04/09/2018 Data Release Frequency: Quarterly

CHMIRS: California Hazardous Material Incident Report System

California Hazardous Material Incident Reporting System. CHMIRS contains information on reported hazardous material incidents (accidental releases or spills).

Date of Government Version: 05/09/2017 Date Data Arrived at EDR: 07/26/2017 Date Made Active in Reports: 09/21/2017

Number of Days to Update: 57

Source: Office of Emergency Services

Telephone: 916-845-8400 Last EDR Contact: 02/20/2018

Next Scheduled EDR Contact: 05/07/2018 Data Release Frequency: Varies

LDS: Land Disposal Sites Listing (GEOTRACKER)

Land Disposal sites (Landfills) included in GeoTracker. GeoTracker is the Water Boards data management system for sites that impact, or have the potential to impact, water quality in California, with emphasis on groundwater.

Date of Government Version: 03/12/2018 Date Data Arrived at EDR: 03/14/2018 Date Made Active in Reports: 03/21/2018

Number of Days to Update: 7

Source: State Water Qualilty Control Board

Telephone: 866-480-1028 Last EDR Contact: 12/12/2018

Next Scheduled EDR Contact: 06/25/2018 Data Release Frequency: Quarterly

MCS: Military Cleanup Sites Listing (GEOTRACKER)

Military sites (consisting of: Military UST sites; Military Privatized sites; and Military Cleanup sites [formerly known as DoD non UST]) included in GeoTracker. GeoTracker is the Water Boards data management system for sites that impact, or have the potential to impact, water quality in California, with emphasis on groundwater.

Date of Government Version: 03/12/2018 Date Data Arrived at EDR: 03/14/2018 Date Made Active in Reports: 03/21/2018

Number of Days to Update: 7

Source: State Water Resources Control Board

Telephone: 866-480-1028 Last EDR Contact: 12/12/2018

Next Scheduled EDR Contact: 06/25/2018 Data Release Frequency: Quarterly

SPILLS 90: SPILLS90 data from FirstSearch

Spills 90 includes those spill and release records available exclusively from FirstSearch databases. Typically, they may include chemical, oil and/or hazardous substance spills recorded after 1990. Duplicate records that are already included in EDR incident and release records are not included in Spills 90.

Date of Government Version: 06/06/2012 Date Data Arrived at EDR: 01/03/2013 Date Made Active in Reports: 02/22/2013

Number of Days to Update: 50

Source: FirstSearch Telephone: N/A

Last EDR Contact: 01/03/2013 Next Scheduled EDR Contact: N/A

Data Release Frequency: No Update Planned

Other Ascertainable Records

RCRA NonGen / NLR: RCRA - Non Generators / No Longer Regulated

RCRAInfo is EPA's comprehensive information system, providing access to data supporting the Resource Conservation and Recovery Act (RCRA) of 1976 and the Hazardous and Solid Waste Amendments (HSWA) of 1984. The database includes selective information on sites which generate, transport, store, treat and/or dispose of hazardous waste as defined by the Resource Conservation and Recovery Act (RCRA). Non-Generators do not presently generate hazardous waste.

Date of Government Version: 12/11/2017 Date Data Arrived at EDR: 12/26/2017 Date Made Active in Reports: 02/09/2018

Number of Days to Update: 45

Source: Environmental Protection Agency

Telephone: (415) 495-8895 Last EDR Contact: 01/19/2018

Next Scheduled EDR Contact: 04/09/2018 Data Release Frequency: Quarterly

FUDS: Formerly Used Defense Sites

The listing includes locations of Formerly Used Defense Sites properties where the US Army Corps of Engineers is actively working or will take necessary cleanup actions.

Date of Government Version: 01/31/2015 Date Data Arrived at EDR: 07/08/2015 Date Made Active in Reports: 10/13/2015

Number of Days to Update: 97

Source: U.S. Army Corps of Engineers

Telephone: 202-528-4285 Last EDR Contact: 02/21/2018

Next Scheduled EDR Contact: 06/04/2018
Data Release Frequency: Varies

DOD: Department of Defense Sites

This data set consists of federally owned or administered lands, administered by the Department of Defense, that have any area equal to or greater than 640 acres of the United States, Puerto Rico, and the U.S. Virgin Islands.

Date of Government Version: 12/31/2005 Date Data Arrived at EDR: 11/10/2006 Date Made Active in Reports: 01/11/2007

Number of Days to Update: 62

Source: USGS

Telephone: 888-275-8747 Last EDR Contact: 10/13/2017

Next Scheduled EDR Contact: 01/22/2018 Data Release Frequency: Semi-Annually

FEDLAND: Federal and Indian Lands

Federally and Indian administrated lands of the United States. Lands included are administrated by: Army Corps of Engineers, Bureau of Reclamation, National Wild and Scenic River, National Wildlife Refuge, Public Domain Land, Wilderness, Wilderness Study Area, Wildlife Management Area, Bureau of Indian Affairs, Bureau of Land Management, Department of Justice, Forest Service, Fish and Wildlife Service, National Park Service.

Date of Government Version: 12/31/2005 Date Data Arrived at EDR: 02/06/2006 Date Made Active in Reports: 01/11/2007

Number of Days to Update: 339

Source: U.S. Geological Survey Telephone: 888-275-8747 Last EDR Contact: 10/11/2017

Next Scheduled EDR Contact: 01/22/2018

Data Release Frequency: N/A

SCRD DRYCLEANERS: State Coalition for Remediation of Drycleaners Listing

The State Coalition for Remediation of Drycleaners was established in 1998, with support from the U.S. EPA Office of Superfund Remediation and Technology Innovation. It is comprised of representatives of states with established drycleaner remediation programs. Currently the member states are Alabama, Connecticut, Florida, Illinois, Kansas, Minnesota, Missouri, North Carolina, Oregon, South Carolina, Tennessee, Texas, and Wisconsin.

Date of Government Version: 01/01/2017 Date Data Arrived at EDR: 02/03/2017 Date Made Active in Reports: 04/07/2017

Number of Days to Update: 63

Source: Environmental Protection Agency

Telephone: 615-532-8599 Last EDR Contact: 02/16/2018

Next Scheduled EDR Contact: 05/28/2018 Data Release Frequency: Varies

US FIN ASSUR: Financial Assurance Information

All owners and operators of facilities that treat, store, or dispose of hazardous waste are required to provide proof that they will have sufficient funds to pay for the clean up, closure, and post-closure care of their facilities.

Date of Government Version: 01/11/2018 Date Data Arrived at EDR: 01/19/2018 Date Made Active in Reports: 03/02/2018

Number of Days to Update: 42

Source: Environmental Protection Agency

Telephone: 202-566-1917 Last EDR Contact: 01/19/2018

Next Scheduled EDR Contact: 04/09/2018 Data Release Frequency: Quarterly

EPA WATCH LIST: EPA WATCH LIST

EPA maintains a "Watch List" to facilitate dialogue between EPA, state and local environmental agencies on enforcement matters relating to facilities with alleged violations identified as either significant or high priority. Being on the Watch List does not mean that the facility has actually violated the law only that an investigation by EPA or a state or local environmental agency has led those organizations to allege that an unproven violation has in fact occurred. Being on the Watch List does not represent a higher level of concern regarding the alleged violations that were detected, but instead indicates cases requiring additional dialogue between EPA, state and local agencies - primarily because of the length of time the alleged violation has gone unaddressed or unresolved.

Date of Government Version: 08/30/2013
Date Data Arrived at EDR: 03/21/2014
Date Made Active in Reports: 06/17/2014

Number of Days to Update: 88

Source: Environmental Protection Agency

Telephone: 617-520-3000 Last EDR Contact: 01/31/2018

Next Scheduled EDR Contact: 05/21/2018 Data Release Frequency: Quarterly

2020 COR ACTION: 2020 Corrective Action Program List

The EPA has set ambitious goals for the RCRA Corrective Action program by creating the 2020 Corrective Action Universe. This RCRA cleanup baseline includes facilities expected to need corrective action. The 2020 universe contains a wide variety of sites. Some properties are heavily contaminated while others were contaminated but have since been cleaned up. Still others have not been fully investigated yet, and may require little or no remediation. Inclusion in the 2020 Universe does not necessarily imply failure on the part of a facility to meet its RCRA obligations.

Date of Government Version: 04/22/2013 Date Data Arrived at EDR: 03/03/2015 Date Made Active in Reports: 03/09/2015

Number of Days to Update: 6

Source: Environmental Protection Agency

Telephone: 703-308-4044 Last EDR Contact: 02/08/2018

Next Scheduled EDR Contact: 05/21/2018 Data Release Frequency: Varies

TSCA: Toxic Substances Control Act

Toxic Substances Control Act. TSCA identifies manufacturers and importers of chemical substances included on the TSCA Chemical Substance Inventory list. It includes data on the production volume of these substances by plant site.

Date of Government Version: 12/31/2016 Date Data Arrived at EDR: 06/21/2017 Date Made Active in Reports: 01/05/2018

Number of Days to Update: 198

Source: EPA

Telephone: 202-260-5521 Last EDR Contact: 12/22/2017

Next Scheduled EDR Contact: 04/02/2018 Data Release Frequency: Every 4 Years

TRIS: Toxic Chemical Release Inventory System

Toxic Release Inventory System. TRIS identifies facilities which release toxic chemicals to the air, water and land in reportable quantities under SARA Title III Section 313.

Date of Government Version: 12/31/2016 Date Data Arrived at EDR: 01/10/2018 Date Made Active in Reports: 01/12/2018

Number of Days to Update: 2

Source: EPA

Telephone: 202-566-0250 Last EDR Contact: 02/23/2018

Next Scheduled EDR Contact: 06/04/2018 Data Release Frequency: Annually

SSTS: Section 7 Tracking Systems

Section 7 of the Federal Insecticide, Fungicide and Rodenticide Act, as amended (92 Stat. 829) requires all registered pesticide-producing establishments to submit a report to the Environmental Protection Agency by March 1st each year. Each establishment must report the types and amounts of pesticides, active ingredients and devices being produced, and those having been produced and sold or distributed in the past year.

Date of Government Version: 12/31/2009 Date Data Arrived at EDR: 12/10/2010 Date Made Active in Reports: 02/25/2011

Number of Days to Update: 77

Source: EPA Telephone: 202-564-4203 Last EDR Contact: 01/25/2018

Next Scheduled EDR Contact: 05/07/2018 Data Release Frequency: Annually

ROD: Records Of Decision

Record of Decision. ROD documents mandate a permanent remedy at an NPL (Superfund) site containing technical and health information to aid in the cleanup.

Date of Government Version: 12/11/2017 Date Data Arrived at EDR: 12/22/2017 Date Made Active in Reports: 01/12/2018

Number of Days to Update: 21

Source: EPA

Telephone: 703-416-0223 Last EDR Contact: 03/09/2018

Next Scheduled EDR Contact: 06/18/2018 Data Release Frequency: Annually

RMP: Risk Management Plans

When Congress passed the Clean Air Act Amendments of 1990, it required EPA to publish regulations and guidance for chemical accident prevention at facilities using extremely hazardous substances. The Risk Management Program Rule (RMP Rule) was written to implement Section 112(r) of these amendments. The rule, which built upon existing industry codes and standards, requires companies of all sizes that use certain flammable and toxic substances to develop a Risk Management Program, which includes a(n): Hazard assessment that details the potential effects of an accidental release, an accident history of the last five years, and an evaluation of worst-case and alternative accidental releases; Prevention program that includes safety precautions and maintenance, monitoring, and employee training measures; and Emergency response program that spells out emergency health care, employee training measures and procedures for informing the public and response agencies (e.g the fire department) should an accident occur.

Date of Government Version: 11/02/2017 Date Data Arrived at EDR: 11/17/2017 Date Made Active in Reports: 12/08/2017

Number of Days to Update: 21

Source: Environmental Protection Agency

Telephone: 202-564-8600 Last EDR Contact: 01/19/2018

Next Scheduled EDR Contact: 05/07/2018
Data Release Frequency: Varies

RAATS: RCRA Administrative Action Tracking System

RCRA Administration Action Tracking System. RAATS contains records based on enforcement actions issued under RCRA pertaining to major violators and includes administrative and civil actions brought by the EPA. For administration actions after September 30, 1995, data entry in the RAATS database was discontinued. EPA will retain a copy of the database for historical records. It was necessary to terminate RAATS because a decrease in agency resources made it impossible to continue to update the information contained in the database.

Date of Government Version: 04/17/1995 Date Data Arrived at EDR: 07/03/1995 Date Made Active in Reports: 08/07/1995

Number of Days to Update: 35

Source: EPA

Telephone: 202-564-4104 Last EDR Contact: 06/02/2008

Next Scheduled EDR Contact: 09/01/2008 Data Release Frequency: No Update Planned

PRP: Potentially Responsible Parties

A listing of verified Potentially Responsible Parties

Date of Government Version: 10/25/2013 Date Data Arrived at EDR: 10/17/2014 Date Made Active in Reports: 10/20/2014

Number of Days to Update: 3

Source: EPA

Telephone: 202-564-6023 Last EDR Contact: 02/06/2018

Next Scheduled EDR Contact: 05/21/2018 Data Release Frequency: Quarterly

PADS: PCB Activity Database System

PCB Activity Database. PADS Identifies generators, transporters, commercial storers and/or brokers and disposers of PCB's who are required to notify the EPA of such activities.

Date of Government Version: 06/01/2017 Date Data Arrived at EDR: 06/09/2017 Date Made Active in Reports: 10/13/2017

Number of Days to Update: 126

Source: EPA

Telephone: 202-566-0500 Last EDR Contact: 01/12/2018

Next Scheduled EDR Contact: 04/23/2018 Data Release Frequency: Annually

ICIS: Integrated Compliance Information System

The Integrated Compliance Information System (ICIS) supports the information needs of the national enforcement and compliance program as well as the unique needs of the National Pollutant Discharge Elimination System (NPDES) program.

Date of Government Version: 11/18/2016 Date Data Arrived at EDR: 11/23/2016 Date Made Active in Reports: 02/10/2017

Number of Days to Update: 79

Source: Environmental Protection Agency

Telephone: 202-564-2501 Last EDR Contact: 01/09/2018

Next Scheduled EDR Contact: 04/23/2018 Data Release Frequency: Quarterly

FTTS: FIFRA/ TSCA Tracking System - FIFRA (Federal Insecticide, Fungicide, & Rodenticide Act)/TSCA (Toxic Substances Control Act)

FTTS tracks administrative cases and pesticide enforcement actions and compliance activities related to FIFRA, TSCA and EPCRA (Emergency Planning and Community Right-to-Know Act). To maintain currency, EDR contacts the Agency on a quarterly basis.

Date of Government Version: 04/09/2009 Date Data Arrived at EDR: 04/16/2009 Date Made Active in Reports: 05/11/2009

Number of Days to Update: 25

Source: EPA/Office of Prevention, Pesticides and Toxic Substances

Telephone: 202-566-1667 Last EDR Contact: 08/18/2017

Next Scheduled EDR Contact: 12/04/2017 Data Release Frequency: Quarterly

FTTS INSP: FIFRA/ TSCA Tracking System - FIFRA (Federal Insecticide, Fungicide, & Rodenticide Act)/TSCA (Toxic Substances Control Act) A listing of FIFRA/TSCA Tracking System (FTTS) inspections and enforcements.

Date of Government Version: 04/09/2009 Date Data Arrived at EDR: 04/16/2009 Date Made Active in Reports: 05/11/2009

Number of Days to Update: 25

Source: EPA

Telephone: 202-566-1667 Last EDR Contact: 08/18/2017

Next Scheduled EDR Contact: 12/04/2017 Data Release Frequency: Quarterly

MLTS: Material Licensing Tracking System

MLTS is maintained by the Nuclear Regulatory Commission and contains a list of approximately 8,100 sites which possess or use radioactive materials and which are subject to NRC licensing requirements. To maintain currency, EDR contacts the Agency on a quarterly basis.

Date of Government Version: 08/30/2016 Date Data Arrived at EDR: 09/08/2016 Date Made Active in Reports: 10/21/2016

Number of Days to Update: 43

Source: Nuclear Regulatory Commission Telephone: 301-415-7169 Last EDR Contact: 01/19/2018

Next Scheduled EDR Contact: 05/21/2018 Data Release Frequency: Quarterly

COAL ASH DOE: Steam-Electric Plant Operation Data
A listing of power plants that store ash in surface ponds.

Date of Government Version: 12/31/2005 Date Data Arrived at EDR: 08/07/2009 Date Made Active in Reports: 10/22/2009

Number of Days to Update: 76

Source: Department of Energy Telephone: 202-586-8719 Last EDR Contact: 03/09/2018

Next Scheduled EDR Contact: 06/18/2018 Data Release Frequency: Varies

COAL ASH EPA: Coal Combustion Residues Surface Impoundments List

A listing of coal combustion residues surface impoundments with high hazard potential ratings.

Date of Government Version: 07/01/2014 Date Data Arrived at EDR: 09/10/2014 Date Made Active in Reports: 10/20/2014

Number of Days to Update: 40

Name and Pour to Undeter 40

Last EDR Contact: 03/06/2018

Telephone: N/A

Next Scheduled EDR Contact: 06/18/2018

Source: Environmental Protection Agency

Data Release Frequency: Varies

PCB TRANSFORMER: PCB Transformer Registration Database

The database of PCB transformer registrations that includes all PCB registration submittals.

Date of Government Version: 05/24/2017 Date Data Arrived at EDR: 11/30/2017 Date Made Active in Reports: 12/15/2017

Number of Days to Update: 15

Source: Environmental Protection Agency

Telephone: 202-566-0517 Last EDR Contact: 01/26/2018

Next Scheduled EDR Contact: 05/07/2018 Data Release Frequency: Varies

RADINFO: Radiation Information Database

The Radiation Information Database (RADINFO) contains information about facilities that are regulated by U.S. Environmental Protection Agency (EPA) regulations for radiation and radioactivity.

Date of Government Version: 10/02/2017 Date Data Arrived at EDR: 10/05/2017 Date Made Active in Reports: 10/13/2017

Number of Days to Update: 8

Source: Environmental Protection Agency

Telephone: 202-343-9775 Last EDR Contact: 01/04/2018

Next Scheduled EDR Contact: 04/16/2018 Data Release Frequency: Quarterly

HIST FTTS: FIFRA/TSCA Tracking System Administrative Case Listing

A complete administrative case listing from the FIFRA/TSCA Tracking System (FTTS) for all ten EPA regions. The information was obtained from the National Compliance Database (NCDB). NCDB supports the implementation of FIFRA (Federal Insecticide, Fungicide, and Rodenticide Act) and TSCA (Toxic Substances Control Act). Some EPA regions are now closing out records. Because of that, and the fact that some EPA regions are not providing EPA Headquarters with updated records, it was decided to create a HIST FTTS database. It included records that may not be included in the newer FTTS database updates. This database is no longer updated.

Date of Government Version: 10/19/2006 Date Data Arrived at EDR: 03/01/2007 Date Made Active in Reports: 04/10/2007

Number of Days to Update: 40

Source: Environmental Protection Agency

Telephone: 202-564-2501 Last EDR Contact: 12/17/2007

Next Scheduled EDR Contact: 03/17/2008

Data Release Frequency: No Update Planned

HIST FTTS INSP: FIFRA/TSCA Tracking System Inspection & Enforcement Case Listing

A complete inspection and enforcement case listing from the FIFRA/TSCA Tracking System (FTTS) for all ten EPA regions. The information was obtained from the National Compliance Database (NCDB). NCDB supports the implementation of FIFRA (Federal Insecticide, Fungicide, and Rodenticide Act) and TSCA (Toxic Substances Control Act). Some EPA regions are now closing out records. Because of that, and the fact that some EPA regions are not providing EPA Headquarters with updated records, it was decided to create a HIST FTTS database. It included records that may not be included in the newer FTTS database updates. This database is no longer updated.

Date of Government Version: 10/19/2006 Date Data Arrived at EDR: 03/01/2007 Date Made Active in Reports: 04/10/2007

Number of Days to Update: 40

Source: Environmental Protection Agency

Telephone: 202-564-2501 Last EDR Contact: 12/17/2008

Next Scheduled EDR Contact: 03/17/2008 Data Release Frequency: No Update Planned

DOT OPS: Incident and Accident Data

Department of Transporation, Office of Pipeline Safety Incident and Accident data.

Date of Government Version: 07/31/2012 Date Data Arrived at EDR: 08/07/2012 Date Made Active in Reports: 09/18/2012

Number of Days to Update: 42

Source: Department of Transporation, Office of Pipeline Safety

Telephone: 202-366-4595 Last EDR Contact: 01/19/2018

Next Scheduled EDR Contact: 05/14/2018 Data Release Frequency: Varies

CONSENT: Superfund (CERCLA) Consent Decrees

Major legal settlements that establish responsibility and standards for cleanup at NPL (Superfund) sites. Released periodically by United States District Courts after settlement by parties to litigation matters.

Date of Government Version: 09/30/2017 Date Data Arrived at EDR: 11/10/2017 Date Made Active in Reports: 01/12/2018

Number of Days to Update: 63

Source: Department of Justice, Consent Decree Library

Telephone: Varies

Last EDR Contact: 03/19/2018

Next Scheduled EDR Contact: 07/02/2018

Data Release Frequency: Varies

BRS: Biennial Reporting System

The Biennial Reporting System is a national system administered by the EPA that collects data on the generation and management of hazardous waste. BRS captures detailed data from two groups: Large Quantity Generators (LQG) and Treatment, Storage, and Disposal Facilities.

Date of Government Version: 12/31/2015 Date Data Arrived at EDR: 02/22/2017 Date Made Active in Reports: 09/28/2017

Number of Days to Update: 218

Source: EPA/NTIS Telephone: 800-424-9346 Last EDR Contact: 02/23/2018

Next Scheduled EDR Contact: 06/04/2018 Data Release Frequency: Biennially

INDIAN RESERV: Indian Reservations

This map layer portrays Indian administered lands of the United States that have any area equal to or greater than 640 acres.

Date of Government Version: 12/31/2014 Date Data Arrived at EDR: 07/14/2015 Date Made Active in Reports: 01/10/2017

Number of Days to Update: 546

Source: USGS

Telephone: 202-208-3710 Last EDR Contact: 01/09/2018

Next Scheduled EDR Contact: 04/23/2018 Data Release Frequency: Semi-Annually

FUSRAP: Formerly Utilized Sites Remedial Action Program

DOE established the Formerly Utilized Sites Remedial Action Program (FUSRAP) in 1974 to remediate sites where radioactive contamination remained from Manhattan Project and early U.S. Atomic Energy Commission (AEC) operations.

Date of Government Version: 12/23/2016 Date Data Arrived at EDR: 12/27/2016 Date Made Active in Reports: 02/17/2017

Number of Days to Update: 52

Source: Department of Energy Telephone: 202-586-3559 Last EDR Contact: 01/19/2018

Next Scheduled EDR Contact: 05/21/2018 Data Release Frequency: Varies

UMTRA: Uranium Mill Tailings Sites

Uranium ore was mined by private companies for federal government use in national defense programs. When the mills shut down, large piles of the sand-like material (mill tailings) remain after uranium has been extracted from the ore. Levels of human exposure to radioactive materials from the piles are low; however, in some cases tailings were used as construction materials before the potential health hazards of the tailings were recognized.

Date of Government Version: 06/23/2017 Date Data Arrived at EDR: 10/11/2017 Date Made Active in Reports: 11/03/2017

Number of Days to Update: 23

Source: Department of Energy Telephone: 505-845-0011 Last EDR Contact: 02/23/2018

Next Scheduled EDR Contact: 06/04/2018 Data Release Frequency: Varies

LEAD SMELTER 1: Lead Smelter Sites

A listing of former lead smelter site locations.

Date of Government Version: 01/09/2018 Date Data Arrived at EDR: 02/06/2018 Date Made Active in Reports: 03/02/2018

Number of Days to Update: 24

Source: Environmental Protection Agency

Telephone: 703-603-8787 Last EDR Contact: 02/06/2018

Next Scheduled EDR Contact: 05/21/2018 Data Release Frequency: Varies

LEAD SMELTER 2: Lead Smelter Sites

A list of several hundred sites in the U.S. where secondary lead smelting was done from 1931and 1964. These sites may pose a threat to public health through ingestion or inhalation of contaminated soil or dust

Date of Government Version: 04/05/2001 Date Data Arrived at EDR: 10/27/2010 Date Made Active in Reports: 12/02/2010

Number of Days to Update: 36

Source: American Journal of Public Health Telephone: 703-305-6451

Last EDR Contact: 12/02/2009 Next Scheduled EDR Contact: N/A

Data Release Frequency: No Update Planned

US AIRS (AFS): Aerometric Information Retrieval System Facility Subsystem (AFS)

The database is a sub-system of Aerometric Information Retrieval System (AIRS). AFS contains compliance data on air pollution point sources regulated by the U.S. EPA and/or state and local air regulatory agencies. This information comes from source reports by various stationary sources of air pollution, such as electric power plants, steel mills, factories, and universities, and provides information about the air pollutants they produce. Action, air program, air program pollutant, and general level plant data. It is used to track emissions and compliance data from industrial plants.

Date of Government Version: 10/12/2016 Date Data Arrived at EDR: 10/26/2016 Date Made Active in Reports: 02/03/2017

Number of Days to Update: 100

Source: EPA

Telephone: 202-564-2496 Last EDR Contact: 09/26/2017

Next Scheduled EDR Contact: 01/08/2018 Data Release Frequency: Annually

US AIRS MINOR: Air Facility System Data A listing of minor source facilities.

> Date of Government Version: 10/12/2016 Date Data Arrived at EDR: 10/26/2016 Date Made Active in Reports: 02/03/2017

Number of Days to Update: 100

Source: EPA

Telephone: 202-564-2496 Last EDR Contact: 09/26/2017

Next Scheduled EDR Contact: 01/08/2018 Data Release Frequency: Annually

US MINES: Mines Master Index File

Contains all mine identification numbers issued for mines active or opened since 1971. The data also includes violation information.

Date of Government Version: 10/29/2017 Date Data Arrived at EDR: 11/28/2017 Date Made Active in Reports: 01/12/2018

Number of Days to Update: 45

Source: Department of Labor, Mine Safety and Health Administration

Telephone: 303-231-5959 Last EDR Contact: 02/28/2018

Next Scheduled EDR Contact: 06/11/2018 Data Release Frequency: Semi-Annually

US MINES 2: Ferrous and Nonferrous Metal Mines Database Listing

This map layer includes ferrous (ferrous metal mines are facilities that extract ferrous metals, such as iron ore or molybdenum) and nonferrous (Nonferrous metal mines are facilities that extract nonferrous metals, such as gold, silver, copper, zinc, and lead) metal mines in the United States.

Date of Government Version: 12/05/2005 Date Data Arrived at EDR: 02/29/2008 Date Made Active in Reports: 04/18/2008

Number of Days to Update: 49

Source: USGS

Telephone: 703-648-7709 Last EDR Contact: 03/02/2018

Next Scheduled EDR Contact: 06/11/2018 Data Release Frequency: Varies

US MINES 3: Active Mines & Mineral Plants Database Listing

Active Mines and Mineral Processing Plant operations for commodities monitored by the Minerals Information Team of the USGS.

Date of Government Version: 04/14/2011 Date Data Arrived at EDR: 06/08/2011 Date Made Active in Reports: 09/13/2011

Number of Days to Update: 97

Source: USGS

Telephone: 703-648-7709 Last EDR Contact: 03/02/2018

Next Scheduled EDR Contact: 06/11/2018 Data Release Frequency: Varies

ABANDONED MINES: Abandoned Mines

An inventory of land and water impacted by past mining (primarily coal mining) is maintained by OSMRE to provide information needed to implement the Surface Mining Control and Reclamation Act of 1977 (SMCRA). The inventory contains information on the location, type, and extent of AML impacts, as well as, information on the cost associated with the reclamation of those problems. The inventory is based upon field surveys by State, Tribal, and OSMRE program officials. It is dynamic to the extent that it is modified as new problems are identified and existing problems are reclaimed.

Date of Government Version: 09/25/2017 Date Data Arrived at EDR: 09/26/2017 Date Made Active in Reports: 10/20/2017

Number of Days to Update: 24

Source: Department of Interior Telephone: 202-208-2609 Last EDR Contact: 03/07/2018

Next Scheduled EDR Contact: 06/25/2018 Data Release Frequency: Quarterly

FINDS: Facility Index System/Facility Registry System

Facility Index System. FINDS contains both facility information and 'pointers' to other sources that contain more detail. EDR includes the following FINDS databases in this report: PCS (Permit Compliance System), AIRS (Aerometric Information Retrieval System), DOCKET (Enforcement Docket used to manage and track information on civil judicial enforcement cases for all environmental statutes), FURS (Federal Underground Injection Control), C-DOCKET (Criminal Docket System used to track criminal enforcement actions for all environmental statutes), FFIS (Federal Facilities Information System), STATE (State Environmental Laws and Statutes), and PADS (PCB Activity Data System).

Date of Government Version: 07/23/2017 Date Data Arrived at EDR: 09/06/2017 Date Made Active in Reports: 09/15/2017

Number of Days to Update: 9

Source: EPA

Telephone: (415) 947-8000 Last EDR Contact: 02/23/2018

Next Scheduled EDR Contact: 06/18/2018 Data Release Frequency: Quarterly

ECHO: Enforcement & Compliance History Information

ECHO provides integrated compliance and enforcement information for about 800,000 regulated facilities nationwide.

Date of Government Version: 01/13/2018 Date Data Arrived at EDR: 01/19/2018 Date Made Active in Reports: 03/02/2018

Number of Days to Update: 42

Source: Environmental Protection Agency

Telephone: 202-564-2280 Last EDR Contact: 03/07/2018

Next Scheduled EDR Contact: 06/18/2018 Data Release Frequency: Quarterly

UXO: Unexploded Ordnance Sites

A listing of unexploded ordnance site locations

Date of Government Version: 09/30/2016 Date Data Arrived at EDR: 10/31/2017 Date Made Active in Reports: 01/12/2018

Number of Days to Update: 73

Source: Department of Defense Telephone: 703-704-1564 Last EDR Contact: 01/02/2018

Next Scheduled EDR Contact: 04/30/2018 Data Release Frequency: Varies

DOCKET HWC: Hazardous Waste Compliance Docket Listing

A complete list of the Federal Agency Hazardous Waste Compliance Docket Facilities.

Date of Government Version: 06/27/2017 Date Data Arrived at EDR: 11/21/2017 Date Made Active in Reports: 01/12/2018

Number of Days to Update: 52

Source: Environmental Protection Agency

Telephone: 202-564-0527 Last EDR Contact: 03/02/2018

Next Scheduled EDR Contact: 06/11/2018 Data Release Frequency: Varies

FUELS PROGRAM: EPA Fuels Program Registered Listing

This listing includes facilities that are registered under the Part 80 (Code of Federal Regulations) EPA Fuels

Programs. All companies now are required to submit new and updated registrations.

Date of Government Version: 11/20/2017 Date Data Arrived at EDR: 11/20/2017 Date Made Active in Reports: 01/12/2018

Number of Days to Update: 53

Source: EPA

Telephone: 800-385-6164 Last EDR Contact: 02/21/2018

Next Scheduled EDR Contact: 06/04/2018 Data Release Frequency: Quarterly

CA BOND EXP. PLAN: Bond Expenditure Plan

Department of Health Services developed a site-specific expenditure plan as the basis for an appropriation of

Hazardous Substance Cleanup Bond Act funds. It is not updated.

Date of Government Version: 01/01/1989 Date Data Arrived at EDR: 07/27/1994 Date Made Active in Reports: 08/02/1994

Number of Days to Update: 6

Source: Department of Health Services

Telephone: 916-255-2118 Last EDR Contact: 05/31/1994 Next Scheduled EDR Contact: N/A

Data Release Frequency: No Update Planned

CORTESE: "Cortese" Hazardous Waste & Substances Sites List

The sites for the list are designated by the State Water Resource Control Board (LUST), the Integrated Waste

Board (SWF/LS), and the Department of Toxic Substances Control (Cal-Sites).

Date of Government Version: 02/08/2018 Date Data Arrived at EDR: 02/08/2018 Date Made Active in Reports: 02/08/2018

Number of Days to Update: 0

Source: CAL EPA/Office of Emergency Information

Telephone: 916-323-3400 Last EDR Contact: 02/08/2018

Next Scheduled EDR Contact: 04/09/2018 Data Release Frequency: Quarterly

DRYCLEANERS: Cleaner Facilities

A list of drycleaner related facilities that have EPA ID numbers. These are facilities with certain SIC codes: power laundries, family and commercial; garment pressing and cleaner's agents; linen supply; coin-operated laundries and cleaning; drycleaning plants, except rugs; carpet and upholster cleaning; industrial launderers; laundry and garment services.

Date of Government Version: 12/01/2017 Date Data Arrived at EDR: 02/02/2018 Date Made Active in Reports: 03/16/2018

Number of Days to Update: 42

Source: Department of Toxic Substance Control

Telephone: 916-327-4498 Last EDR Contact: 02/28/2018

Next Scheduled EDR Contact: 06/18/2018 Data Release Frequency: Annually

EMI: Emissions Inventory Data

Toxics and criteria pollutant emissions data collected by the ARB and local air pollution agencies.

Date of Government Version: 12/31/2015 Date Data Arrived at EDR: 03/21/2017 Date Made Active in Reports: 08/15/2017

Number of Days to Update: 147

Source: California Air Resources Board

Telephone: 916-322-2990 Last EDR Contact: 12/22/2017

Next Scheduled EDR Contact: 04/02/2018

Data Release Frequency: Varies

ENF: Enforcement Action Listing

A listing of Water Board Enforcement Actions. Formal is everything except Oral/Verbal Communication, Notice of Violation, Expedited Payment Letter, and Staff Enforcement Letter.

Date of Government Version: 01/22/2018 Date Data Arrived at EDR: 01/24/2018 Date Made Active in Reports: 03/19/2018

Number of Days to Update: 54

Source: State Water Resoruces Control Board

Telephone: 916-445-9379 Last EDR Contact: 01/22/2018

Next Scheduled EDR Contact: 05/07/2018
Data Release Frequency: Varies

Financial Assurance 1: Financial Assurance Information Listing

Financial Assurance information

Date of Government Version: 01/22/2018 Date Data Arrived at EDR: 01/24/2018 Date Made Active in Reports: 03/20/2018

Number of Days to Update: 55

Source: Department of Toxic Substances Control

Telephone: 916-255-3628 Last EDR Contact: 01/22/2018

Next Scheduled EDR Contact: 05/07/2018 Data Release Frequency: Varies

Financial Assurance 2: Financial Assurance Information Listing

A listing of financial assurance information for solid waste facilities. Financial assurance is intended to ensure that resources are available to pay for the cost of closure, post-closure care, and corrective measures if the owner or operator of a regulated facility is unable or unwilling to pay.

Date of Government Version: 11/14/2017 Date Data Arrived at EDR: 11/17/2017 Date Made Active in Reports: 12/18/2017

Number of Days to Update: 31

Source: California Integrated Waste Management Board

Telephone: 916-341-6066 Last EDR Contact: 02/08/2018

Next Scheduled EDR Contact: 05/28/2018 Data Release Frequency: Varies

HAZNET: Facility and Manifest Data

Facility and Manifest Data. The data is extracted from the copies of hazardous waste manifests received each year by the DTSC. The annual volume of manifests is typically 700,000 - 1,000,000 annually, representing approximately 350,000 - 500,000 shipments. Data are from the manifests submitted without correction, and therefore many contain some invalid values for data elements such as generator ID, TSD ID, waste category, and disposal method. This database begins with calendar year 1993.

Date of Government Version: 12/31/2016 Date Data Arrived at EDR: 07/12/2017 Date Made Active in Reports: 10/17/2017

Number of Days to Update: 97

Source: California Environmental Protection Agency

Telephone: 916-255-1136 Last EDR Contact: 01/08/2018

Next Scheduled EDR Contact: 04/23/2018 Data Release Frequency: Annually

ICE: ICE

Contains data pertaining to the Permitted Facilities with Inspections / Enforcements sites tracked in Envirostor.

Date of Government Version: 11/20/2017 Date Data Arrived at EDR: 11/20/2017 Date Made Active in Reports: 12/27/2017

Number of Days to Update: 37

Source: Department of Toxic Subsances Control

Telephone: 877-786-9427 Last EDR Contact: 02/21/2018

Next Scheduled EDR Contact: 06/04/2018
Data Release Frequency: Quarterly

HIST CORTESE: Hazardous Waste & Substance Site List

The sites for the list are designated by the State Water Resource Control Board [LUST], the Integrated Waste Board [SWF/LS], and the Department of Toxic Substances Control [CALSITES]. This listing is no longer updated by the state agency.

Date of Government Version: 04/01/2001 Date Data Arrived at EDR: 01/22/2009 Date Made Active in Reports: 04/08/2009

Number of Days to Update: 76

Source: Department of Toxic Substances Control

Telephone: 916-323-3400 Last EDR Contact: 01/22/2009 Next Scheduled EDR Contact: N/A

Data Release Frequency: No Update Planned

HWP: EnviroStor Permitted Facilities Listing

Detailed information on permitted hazardous waste facilities and corrective action ("cleanups") tracked in EnviroStor.

Date of Government Version: 11/20/2017 Date Data Arrived at EDR: 11/20/2017 Date Made Active in Reports: 12/27/2017

Number of Days to Update: 37

Source: Department of Toxic Substances Control

Telephone: 916-323-3400 Last EDR Contact: 02/21/2018

Next Scheduled EDR Contact: 06/04/2018 Data Release Frequency: Quarterly

HWT: Registered Hazardous Waste Transporter Database

A listing of hazardous waste transporters. In California, unless specifically exempted, it is unlawful for any person to transport hazardous wastes unless the person holds a valid registration issued by DTSC. A hazardous waste transporter registration is valid for one year and is assigned a unique registration number.

Date of Government Version: 01/08/2018 Date Data Arrived at EDR: 01/09/2018 Date Made Active in Reports: 02/06/2018

Number of Days to Update: 28

Source: Department of Toxic Substances Control

Telephone: 916-440-7145 Last EDR Contact: 01/09/2018

Next Scheduled EDR Contact: 04/23/2018 Data Release Frequency: Quarterly

MINES: Mines Site Location Listing

A listing of mine site locations from the Office of Mine Reclamation.

Date of Government Version: 12/11/2017 Date Data Arrived at EDR: 12/12/2017 Date Made Active in Reports: 01/12/2018

Number of Days to Update: 31

Source: Department of Conservation Telephone: 916-322-1080

Last EDR Contact: 03/14/2018

Next Scheduled EDR Contact: 06/25/2018 Data Release Frequency: Quarterly

MWMP: Medical Waste Management Program Listing

The Medical Waste Management Program (MWMP) ensures the proper handling and disposal of medical waste by permitting and inspecting medical waste Offsite Treatment Facilities (PDF) and Transfer Stations (PDF) throughout the state. MWMP also oversees all Medical Waste Transporters.

Date of Government Version: 11/29/2017 Date Data Arrived at EDR: 12/05/2017 Date Made Active in Reports: 01/16/2018

Number of Days to Update: 42

Source: Department of Public Health Telephone: 916-558-1784 Last EDR Contact: 03/06/2018

Next Scheduled EDR Contact: 06/18/2018 Data Release Frequency: Varies

NPDES: NPDES Permits Listing

A listing of NPDES permits, including stormwater.

Date of Government Version: 02/14/2018 Date Data Arrived at EDR: 02/14/2018 Date Made Active in Reports: 03/15/2018

Number of Days to Update: 29

Source: State Water Resources Control Board

Telephone: 916-445-9379 Last EDR Contact: 03/14/2018

Next Scheduled EDR Contact: 05/28/2018 Data Release Frequency: Quarterly

PEST LIC: Pesticide Regulation Licenses Listing

A listing of licenses and certificates issued by the Department of Pesticide Regulation. The DPR issues licenses and/or certificates to: Persons and businesses that apply or sell pesticides; Pest control dealers and brokers; Persons who advise on agricultural pesticide applications.

Date of Government Version: 12/04/2017 Date Data Arrived at EDR: 12/05/2017 Date Made Active in Reports: 01/16/2018

Number of Days to Update: 42

Source: Department of Pesticide Regulation

Telephone: 916-445-4038 Last EDR Contact: 03/05/2018

Next Scheduled EDR Contact: 06/18/2018 Data Release Frequency: Quarterly

PROC: Certified Processors Database A listing of certified processors.

Date of Government Version: 12/11/2017 Date Data Arrived at EDR: 12/12/2017 Date Made Active in Reports: 01/16/2018

Number of Days to Update: 35

Source: Department of Conservation

Telephone: 916-323-3836 Last EDR Contact: 03/14/2018

Next Scheduled EDR Contact: 06/25/2018 Data Release Frequency: Quarterly

NOTIFY 65: Proposition 65 Records

Listings of all Proposition 65 incidents reported to counties by the State Water Resources Control Board and the Regional Water Quality Control Board. This database is no longer updated by the reporting agency.

Date of Government Version: 12/14/2017 Date Data Arrived at EDR: 12/15/2017 Date Made Active in Reports: 01/16/2018

Number of Days to Update: 32

Source: State Water Resources Control Board

Telephone: 916-445-3846 Last EDR Contact: 03/14/2018

Next Scheduled EDR Contact: 07/02/2018

Data Release Frequency: No Update Planned

UIC: UIC Listing

A listing of wells identified as underground injection wells, in the California Oil and Gas Wells database.

Date of Government Version: 12/11/2017 Date Data Arrived at EDR: 12/12/2017 Date Made Active in Reports: 01/17/2018

Number of Days to Update: 36

Source: Deaprtment of Conservation Telephone: 916-445-2408 Last EDR Contact: 03/14/2018

Next Scheduled EDR Contact: 06/25/2018 Data Release Frequency: Varies

WASTEWATER PITS: Oil Wastewater Pits Listing

Water officials discovered that oil producers have been dumping chemical-laden wastewater into hundreds of unlined pits that are operating without proper permits. Inspections completed by the Central Valley Regional Water Quality Control Board revealed the existence of previously unidentified waste sites. The water board?s review found that more than one-third of the region?s active disposal pits are operating without permission.

Date of Government Version: 04/15/2015 Date Data Arrived at EDR: 04/17/2015 Date Made Active in Reports: 06/23/2015

Number of Days to Update: 67

Source: RWQCB, Central Valley Region

Telephone: 559-445-5577 Last EDR Contact: 01/12/2018

Next Scheduled EDR Contact: 04/23/2018 Data Release Frequency: Varies

WDS: Waste Discharge System

Sites which have been issued waste discharge requirements.

Date of Government Version: 06/19/2007 Date Data Arrived at EDR: 06/20/2007 Date Made Active in Reports: 06/29/2007

Number of Days to Update: 9

Source: State Water Resources Control Board

Telephone: 916-341-5227 Last EDR Contact: 02/15/2018

Next Scheduled EDR Contact: 06/04/2018 Data Release Frequency: Quarterly

WIP: Well Investigation Program Case List

Well Investigation Program case in the San Gabriel and San Fernando Valley area.

Date of Government Version: 07/03/2009 Date Data Arrived at EDR: 07/21/2009 Date Made Active in Reports: 08/03/2009

Number of Days to Update: 13

Source: Los Angeles Water Quality Control Board

Telephone: 213-576-6726 Last EDR Contact: 03/21/2018

Next Scheduled EDR Contact: 07/09/2018

Data Release Frequency: Varies

EDR HIGH RISK HISTORICAL RECORDS

EDR Exclusive Records

EDR MGP: EDR Proprietary Manufactured Gas Plants

The EDR Proprietary Manufactured Gas Plant Database includes records of coal gas plants (manufactured gas plants) compiled by EDR's researchers. Manufactured gas sites were used in the United States from the 1800's to 1950's to produce a gas that could be distributed and used as fuel. These plants used whale oil, rosin, coal, or a mixture of coal, oil, and water that also produced a significant amount of waste. Many of the byproducts of the gas production, such as coal tar (oily waste containing volatile and non-volatile chemicals), sludges, oils and other compounds are potentially hazardous to human health and the environment. The byproduct from this process was frequently disposed of directly at the plant site and can remain or spread slowly, serving as a continuous source of soil and groundwater contamination.

Date of Government Version: N/A Source: EDR, Inc.
Date Data Arrived at EDR: N/A Telephone: N/A
Date Made Active in Reports: N/A Last EDR Contact: N/A

Number of Days to Update: N/A Next Scheduled EDR Contact: N/A

Data Release Frequency: No Update Planned

EDR Hist Auto: EDR Exclusive Historical Auto Stations

EDR has searched selected national collections of business directories and has collected listings of potential gas station/filling station/service station sites that were available to EDR researchers. EDR's review was limited to those categories of sources that might, in EDR's opinion, include gas station/filling station/service station establishments. The categories reviewed included, but were not limited to gas, gas station, gasoline station, filling station, auto, automobile repair, auto service station, service station, etc. This database falls within a category of information EDR classifies as "High Risk Historical Records", or HRHR. EDR's HRHR effort presents unique and sometimes proprietary data about past sites and operations that typically create environmental concerns, but may not show up in current government records searches.

Date of Government Version: N/A Source: EDR, Inc.
Date Data Arrived at EDR: N/A Telephone: N/A
Date Made Active in Reports: N/A Last EDR Contact: N/A

Number of Days to Update: N/A

Next Scheduled EDR Contact: N/A

Data Release Frequency: Varies

EDR Hist Cleaner: EDR Exclusive Historical Cleaners

EDR has searched selected national collections of business directories and has collected listings of potential dry cleaner sites that were available to EDR researchers. EDR's review was limited to those categories of sources that might, in EDR's opinion, include dry cleaning establishments. The categories reviewed included, but were not limited to dry cleaners, cleaners, laundry, laundromat, cleaning/laundry, wash & dry etc. This database falls within a category of information EDR classifies as "High Risk Historical Records", or HRHR. EDR's HRHR effort presents unique and sometimes proprietary data about past sites and operations that typically create environmental concerns, but may not show up in current government records searches.

Date of Government Version: N/A Source: EDR, Inc.
Date Data Arrived at EDR: N/A Telephone: N/A
Date Made Active in Reports: N/A Last EDR Contact: N/A

Number of Days to Update: N/A Next Scheduled EDR Contact: N/A Data Release Frequency: Varies

EDR RECOVERED GOVERNMENT ARCHIVES

Exclusive Recovered Govt. Archives

RGA LF: Recovered Government Archive Solid Waste Facilities List

The EDR Recovered Government Archive Landfill database provides a list of landfills derived from historical databases and includes many records that no longer appear in current government lists. Compiled from Records formerly available from the Department of Resources Recycling and Recovery in California.

Date of Government Version: N/A
Date Data Arrived at EDR: 07/01/2013
Date Made Active in Reports: 01/13/2014
Number of Days to Update: 196

Telephone: N/A
Last EDR Contact: 06/01/2012
Next Scheduled EDR Contact: N/A
Data Palesca Fraguency: Vorigo

Source: Department of Resources Recycling and Recovery

Data Release Frequency: Varies

RGA LUST: Recovered Government Archive Leaking Underground Storage Tank

The EDR Recovered Government Archive Leaking Underground Storage Tank database provides a list of LUST incidents derived from historical databases and includes many records that no longer appear in current government lists. Compiled from Records formerly available from the State Water Resources Control Board in California.

Data Release Frequency: Varies

Date of Government Version: N/A
Date Data Arrived at EDR: 07/01/2013
Date Made Active in Reports: 12/30/2013
Number of Days to Update: 182

Source: State Water Resources Control Board Telephone: N/A Last EDR Contact: 06/01/2012 Next Scheduled EDR Contact: N/A

COUNTY RECORDS

ALAMEDA COUNTY:

Contaminated Sites

A listing of contaminated sites overseen by the Toxic Release Program (oil and groundwater contamination from chemical releases and spills) and the Leaking Underground Storage Tank Program (soil and ground water contamination from leaking petroleum USTs).

Date of Government Version: 01/09/2018 Date Data Arrived at EDR: 01/11/2018 Date Made Active in Reports: 02/22/2018

Number of Days to Update: 42

Source: Alameda County Environmental Health Services

Telephone: 510-567-6700 Last EDR Contact: 01/04/2018

Next Scheduled EDR Contact: 04/23/2018 Data Release Frequency: Semi-Annually

Underground Tanks

Underground storage tank sites located in Alameda county.

Date of Government Version: 10/11/2017 Date Data Arrived at EDR: 10/12/2017 Date Made Active in Reports: 11/08/2017

Number of Days to Update: 27

Source: Alameda County Environmental Health Services

Telephone: 510-567-6700 Last EDR Contact: 01/22/2018

Next Scheduled EDR Contact: 04/24/2047 Data Release Frequency: Semi-Annually

AMADOR COUNTY:

CUPA Facility List Cupa Facility List

> Date of Government Version: 03/01/2018 Date Data Arrived at EDR: 03/05/2018 Date Made Active in Reports: 03/15/2018

Number of Days to Update: 10

Source: Amador County Environmental Health

Telephone: 209-223-6439 Last EDR Contact: 02/28/2018

Next Scheduled EDR Contact: 06/18/2018

Data Release Frequency: Varies

BUTTE COUNTY:

CUPA Facility Listing
Cupa facility list.

Date of Government Version: 04/21/2017 Date Data Arrived at EDR: 04/25/2017 Date Made Active in Reports: 08/09/2017

Number of Days to Update: 106

Source: Public Health Department Telephone: 530-538-7149 Last EDR Contact: 01/04/2018

Next Scheduled EDR Contact: 04/23/2018
Data Release Frequency: No Update Planned

CALVERAS COUNTY:

CUPA Facility Listing
Cupa Facility Listing

Date of Government Version: 01/25/2018 Date Data Arrived at EDR: 01/26/2018 Date Made Active in Reports: 03/14/2018

Number of Days to Update: 47

Source: Calveras County Environmental Health

Telephone: 209-754-6399 Last EDR Contact: 12/20/2017

Next Scheduled EDR Contact: 10/09/2017 Data Release Frequency: Quarterly

COLUSA COUNTY:

CUPA Facility List

Cupa facility list.

Date of Government Version: 02/26/2018 Date Data Arrived at EDR: 03/01/2018 Date Made Active in Reports: 03/15/2018

Number of Days to Update: 14

Source: Health & Human Services Telephone: 530-458-0396 Last EDR Contact: 02/14/2018

Next Scheduled EDR Contact: 05/21/2018 Data Release Frequency: Semi-Annually

CONTRA COSTA COUNTY:

Site List

List includes sites from the underground tank, hazardous waste generator and business plan/2185 programs.

Date of Government Version: 11/20/2017 Date Data Arrived at EDR: 11/29/2017 Date Made Active in Reports: 01/19/2018

Number of Days to Update: 51

Source: Contra Costa Health Services Department

Telephone: 925-646-2286 Last EDR Contact: 01/29/2018

Next Scheduled EDR Contact: 05/14/2018 Data Release Frequency: Semi-Annually

DEL NORTE COUNTY:

CUPA Facility List Cupa Facility list

> Date of Government Version: 01/05/2018 Date Data Arrived at EDR: 02/02/2018 Date Made Active in Reports: 03/14/2018

Number of Days to Update: 40

Source: Del Norte County Environmental Health Division

Telephone: 707-465-0426 Last EDR Contact: 01/29/2018

Next Scheduled EDR Contact: 05/14/2018

Data Release Frequency: Varies

EL DORADO COUNTY:

CUPA Facility List CUPA facility list.

Date of Government Version: 12/04/2017 Date Data Arrived at EDR: 12/06/2017 Date Made Active in Reports: 12/27/2017

Number of Days to Update: 21

Source: El Dorado County Environmental Management Department

Telephone: 530-621-6623 Last EDR Contact: 01/29/2018

Next Scheduled EDR Contact: 05/14/2018 Data Release Frequency: Varies

FRESNO COUNTY:

CUPA Resources List

Certified Unified Program Agency. CUPA's are responsible for implementing a unified hazardous materials and hazardous waste management regulatory program. The agency provides oversight of businesses that deal with hazardous materials, operate underground storage tanks or aboveground storage tanks.

Date of Government Version: 03/01/2018 Date Data Arrived at EDR: 03/05/2018 Date Made Active in Reports: 03/14/2018

Number of Days to Update: 9

Source: Dept. of Community Health Telephone: 559-445-3271 Last EDR Contact: 02/22/2018

Next Scheduled EDR Contact: 04/16/2018 Data Release Frequency: Semi-Annually

GLENN COUNTY:

CUPA Facility List Cupa facility list

> Date of Government Version: 01/22/2018 Date Data Arrived at EDR: 01/24/2018 Date Made Active in Reports: 03/14/2018

Number of Days to Update: 49

Source: Glenn County Air Pollution Control District

Telephone: 830-934-6500 Last EDR Contact: 01/22/2018

Next Scheduled EDR Contact: 05/07/2018 Data Release Frequency: Varies

HUMBOLDT COUNTY:

CUPA Facility List CUPA facility list.

> Date of Government Version: 08/03/2017 Date Data Arrived at EDR: 08/08/2017 Date Made Active in Reports: 10/16/2017

Number of Days to Update: 69

Source: Humboldt County Environmental Health

Telephone: N/A

Last EDR Contact: 02/05/2018

Next Scheduled EDR Contact: 06/04/2018 Data Release Frequency: Semi-Annually

IMPERIAL COUNTY:

CUPA Facility List Cupa facility list.

> Date of Government Version: 01/22/2018 Date Data Arrived at EDR: 01/26/2018 Date Made Active in Reports: 03/14/2018

Number of Days to Update: 47

Source: San Diego Border Field Office Telephone: 760-339-2777 Last EDR Contact: 01/22/2018

Next Scheduled EDR Contact: 05/07/2018 Data Release Frequency: Varies

INYO COUNTY:

CUPA Facility List

Cupa facility list.

Date of Government Version: 06/08/2017 Date Data Arrived at EDR: 06/09/2017 Date Made Active in Reports: 08/04/2017

Number of Days to Update: 56

Source: Inyo County Environmental Health Services

Telephone: 760-878-0238 Last EDR Contact: 02/14/2018

Next Scheduled EDR Contact: 06/04/2018 Data Release Frequency: Varies

KERN COUNTY:

Underground Storage Tank Sites & Tank Listing Kern County Sites and Tanks Listing.

Date of Government Version: 11/02/2017 Date Data Arrived at EDR: 11/07/2017 Date Made Active in Reports: 12/20/2017

Number of Days to Update: 43

Source: Kern County Environment Health Services Department

Telephone: 661-862-8700 Last EDR Contact: 02/01/2018

Next Scheduled EDR Contact: 05/21/2018 Data Release Frequency: Quarterly

KINGS COUNTY:

CUPA Facility List

A listing of sites included in the county's Certified Unified Program Agency database. California's Secretary for Environmental Protection established the unified hazardous materials and hazardous waste regulatory program as required by chapter 6.11 of the California Health and Safety Code. The Unified Program consolidates the administration, permits, inspections, and enforcement activities.

Date of Government Version: 11/14/2017 Date Data Arrived at EDR: 11/17/2017 Date Made Active in Reports: 12/15/2017

Number of Days to Update: 28

Source: Kings County Department of Public Health

Telephone: 559-584-1411 Last EDR Contact: 03/14/2018

Next Scheduled EDR Contact: 06/04/2018
Data Release Frequency: Varies

LAKE COUNTY:

CUPA Facility List Cupa facility list

> Date of Government Version: 02/06/2018 Date Data Arrived at EDR: 02/09/2018 Date Made Active in Reports: 03/14/2018

Number of Days to Update: 33

Source: Lake County Environmental Health

Telephone: 707-263-1164 Last EDR Contact: 01/16/2018

Next Scheduled EDR Contact: 04/30/2018 Data Release Frequency: Varies

LASSEN COUNTY:

CUPA Facility List Cupa facility list

> Date of Government Version: 01/22/2018 Date Data Arrived at EDR: 01/24/2018 Date Made Active in Reports: 03/14/2018

Number of Days to Update: 49

Source: Lassen County Environmental Health

Telephone: 530-251-8528 Last EDR Contact: 01/22/2018

Next Scheduled EDR Contact: 05/07/2018

Data Release Frequency: Varies

LOS ANGELES COUNTY:

San Gabriel Valley Areas of Concern

San Gabriel Valley areas where VOC contamination is at or above the MCL as designated by region 9 EPA office.

Date of Government Version: 03/30/2009 Date Data Arrived at EDR: 03/31/2009 Date Made Active in Reports: 10/23/2009

Number of Days to Update: 206

Source: EPA Region 9 Telephone: 415-972-3178 Last EDR Contact: 03/14/2018

Next Scheduled EDR Contact: 07/02/2018
Data Release Frequency: No Update Planned

HMS: Street Number List

Industrial Waste and Underground Storage Tank Sites.

Date of Government Version: 01/16/2018 Date Data Arrived at EDR: 01/23/2018 Date Made Active in Reports: 03/20/2018

Number of Days to Update: 56

Source: Department of Public Works

Telephone: 626-458-3517 Last EDR Contact: 01/04/2018

Next Scheduled EDR Contact: 04/23/2018 Data Release Frequency: Semi-Annually

List of Solid Waste Facilities

Solid Waste Facilities in Los Angeles County.

Date of Government Version: 01/16/2018 Date Data Arrived at EDR: 01/16/2018 Date Made Active in Reports: 02/14/2018

Number of Days to Update: 29

Source: La County Department of Public Works

Telephone: 818-458-5185 Last EDR Contact: 01/16/2018

Next Scheduled EDR Contact: 04/30/2018 Data Release Frequency: Varies

City of Los Angeles Landfills

Landfills owned and maintained by the City of Los Angeles.

Date of Government Version: 01/01/2017 Date Data Arrived at EDR: 04/21/2017 Date Made Active in Reports: 10/09/2017

Number of Days to Update: 171

Source: Engineering & Construction Division

Telephone: 213-473-7869 Last EDR Contact: 01/10/2018

Next Scheduled EDR Contact: 04/30/2018 Data Release Frequency: Varies

Site Mitigation List

Industrial sites that have had some sort of spill or complaint.

Date of Government Version: 01/01/2018 Date Data Arrived at EDR: 01/17/2018 Date Made Active in Reports: 02/14/2018

Number of Days to Update: 28

Source: Community Health Services Telephone: 323-890-7806 Last EDR Contact: 01/17/2018

Next Scheduled EDR Contact: 04/30/2018 Data Release Frequency: Annually

City of El Segundo Underground Storage Tank

Underground storage tank sites located in El Segundo city.

Date of Government Version: 01/21/2017 Date Data Arrived at EDR: 04/19/2017 Date Made Active in Reports: 05/10/2017

Number of Days to Update: 21

Source: City of El Segundo Fire Department

Telephone: 310-524-2236 Last EDR Contact: 01/10/2018

Next Scheduled EDR Contact: 04/30/2018 Data Release Frequency: Semi-Annually

City of Long Beach Underground Storage Tank

Underground storage tank sites located in the city of Long Beach.

Date of Government Version: 03/09/2017 Date Data Arrived at EDR: 03/10/2017 Date Made Active in Reports: 05/03/2017

Number of Days to Update: 54

Source: City of Long Beach Fire Department

Telephone: 562-570-2563 Last EDR Contact: 01/22/2018

Next Scheduled EDR Contact: 05/07/2018 Data Release Frequency: Annually

City of Torrance Underground Storage Tank

Underground storage tank sites located in the city of Torrance.

Date of Government Version: 01/04/2018 Date Data Arrived at EDR: 01/05/2018 Date Made Active in Reports: 01/18/2018

Number of Days to Update: 13

Source: City of Torrance Fire Department

Telephone: 310-618-2973 Last EDR Contact: 01/04/2018

Next Scheduled EDR Contact: 04/23/2018 Data Release Frequency: Semi-Annually

MADERA COUNTY:

CUPA Facility List

A listing of sites included in the county's Certified Unified Program Agency database. California's Secretary for Environmental Protection established the unified hazardous materials and hazardous waste regulatory program as required by chapter 6.11 of the California Health and Safety Code. The Unified Program consolidates the administration, permits, inspections, and enforcement activities.

Date of Government Version: 10/26/2017 Date Data Arrived at EDR: 10/27/2017 Date Made Active in Reports: 11/06/2017

Number of Days to Update: 10

Source: Madera County Environmental Health

Telephone: 559-675-7823 Last EDR Contact: 02/14/2018

Next Scheduled EDR Contact: 06/04/2018 Data Release Frequency: Varies

MARIN COUNTY:

Underground Storage Tank Sites

Currently permitted USTs in Marin County.

Date of Government Version: 01/02/2018 Date Data Arrived at EDR: 01/05/2018 Date Made Active in Reports: 01/17/2018

Number of Days to Update: 12

Source: Public Works Department Waste Management

Telephone: 415-473-6647 Last EDR Contact: 01/02/2018

Next Scheduled EDR Contact: 04/16/2018 Data Release Frequency: Semi-Annually

MERCED COUNTY:

CUPA Facility List

CUPA facility list.

Date of Government Version: 01/11/2018 Date Data Arrived at EDR: 01/12/2018 Date Made Active in Reports: 02/08/2018

Number of Days to Update: 27

Source: Merced County Environmental Health

Telephone: 209-381-1094 Last EDR Contact: 02/14/2018

Next Scheduled EDR Contact: 06/04/2018 Data Release Frequency: Varies

MONO COUNTY:

CUPA Facility List CUPA Facility List

> Date of Government Version: 02/22/2018 Date Data Arrived at EDR: 02/27/2018 Date Made Active in Reports: 03/14/2018

Number of Days to Update: 15

Source: Mono County Health Department

Telephone: 760-932-5580 Last EDR Contact: 02/22/2018

Next Scheduled EDR Contact: 06/11/2018 Data Release Frequency: Varies

MONTEREY COUNTY:

CUPA Facility Listing

CUPA Program listing from the Environmental Health Division.

Date of Government Version: 01/09/2018 Date Data Arrived at EDR: 01/11/2018 Date Made Active in Reports: 01/31/2018

Number of Days to Update: 20

Source: Monterey County Health Department

Telephone: 831-796-1297 Last EDR Contact: 02/20/2018

Next Scheduled EDR Contact: 06/04/2018 Data Release Frequency: Varies

NAPA COUNTY:

Sites With Reported Contamination

A listing of leaking underground storage tank sites located in Napa county.

Date of Government Version: 01/09/2017 Date Data Arrived at EDR: 01/11/2017 Date Made Active in Reports: 03/02/2017

Number of Days to Update: 50

Source: Napa County Department of Environmental Management

Telephone: 707-253-4269 Last EDR Contact: 02/22/2018

Next Scheduled EDR Contact: 06/11/2018 Data Release Frequency: No Update Planned

Closed and Operating Underground Storage Tank Sites

Underground storage tank sites located in Napa county.

Date of Government Version: 11/22/2017 Date Data Arrived at EDR: 11/27/2017 Date Made Active in Reports: 12/19/2017

Number of Days to Update: 22

Source: Napa County Department of Environmental Management

Telephone: 707-253-4269 Last EDR Contact: 02/22/2018

Next Scheduled EDR Contact: 06/11/2018 Data Release Frequency: No Update Planned

NEVADA COUNTY:

CUPA Facility List

CUPA facility list.

Date of Government Version: 01/31/2018 Date Data Arrived at EDR: 02/01/2018 Date Made Active in Reports: 03/14/2018

Number of Days to Update: 41

Source: Community Development Agency

Telephone: 530-265-1467 Last EDR Contact: 01/29/2018

Next Scheduled EDR Contact: 05/14/2018 Data Release Frequency: Varies

ORANGE COUNTY:

List of Industrial Site Cleanups

Petroleum and non-petroleum spills.

Date of Government Version: 11/02/2017 Date Data Arrived at EDR: 11/09/2017 Date Made Active in Reports: 12/07/2017

Number of Days to Update: 28

Source: Health Care Agency Telephone: 714-834-3446 Last EDR Contact: 02/05/2018

Next Scheduled EDR Contact: 05/21/2018 Data Release Frequency: Annually

List of Underground Storage Tank Cleanups

Orange County Underground Storage Tank Cleanups (LUST).

Date of Government Version: 02/05/2018 Date Data Arrived at EDR: 02/13/2018 Date Made Active in Reports: 03/20/2018

Number of Days to Update: 35

Source: Health Care Agency Telephone: 714-834-3446 Last EDR Contact: 02/05/2018

Next Scheduled EDR Contact: 05/21/2018 Data Release Frequency: Quarterly

List of Underground Storage Tank Facilities

Orange County Underground Storage Tank Facilities (UST).

Date of Government Version: 11/02/2017 Date Data Arrived at EDR: 11/07/2017 Date Made Active in Reports: 12/19/2017

Number of Days to Update: 42

Source: Health Care Agency Telephone: 714-834-3446 Last EDR Contact: 02/07/2018

Next Scheduled EDR Contact: 05/21/2018 Data Release Frequency: Quarterly

PLACER COUNTY:

Master List of Facilities

List includes aboveground tanks, underground tanks and cleanup sites.

Date of Government Version: 12/08/2017 Date Data Arrived at EDR: 12/12/2017 Date Made Active in Reports: 01/31/2018

Number of Days to Update: 50

Source: Placer County Health and Human Services Telephone: 530-745-2363

Telephone: 530-745-2363 Last EDR Contact: 03/15/2018

Next Scheduled EDR Contact: 06/18/2018 Data Release Frequency: Semi-Annually

PLUMAS COUNTY:

CUPA Facility List

Plumas County CUPA Program facilities.

Date of Government Version: 01/22/2018 Date Data Arrived at EDR: 01/24/2018 Date Made Active in Reports: 03/15/2018

Number of Days to Update: 50

Source: Plumas County Environmental Health

Telephone: 530-283-6355 Last EDR Contact: 01/22/2018

Next Scheduled EDR Contact: 05/07/2018

Data Release Frequency: Varies

RIVERSIDE COUNTY:

Listing of Underground Tank Cleanup Sites

Riverside County Underground Storage Tank Cleanup Sites (LUST).

Date of Government Version: 01/18/2018 Date Data Arrived at EDR: 01/23/2018 Date Made Active in Reports: 03/20/2018

Number of Days to Update: 56

Source: Department of Environmental Health

Telephone: 951-358-5055 Last EDR Contact: 03/19/2018

Next Scheduled EDR Contact: 07/02/2018
Data Release Frequency: Quarterly

Underground Storage Tank Tank List

Underground storage tank sites located in Riverside county.

Date of Government Version: 10/12/2017 Date Data Arrived at EDR: 10/12/2017 Date Made Active in Reports: 11/08/2017

Number of Days to Update: 27

Source: Department of Environmental Health

Telephone: 951-358-5055 Last EDR Contact: 03/19/2018

Next Scheduled EDR Contact: 07/02/2018 Data Release Frequency: Quarterly

SACRAMENTO COUNTY:

Toxic Site Clean-Up List

List of sites where unauthorized releases of potentially hazardous materials have occurred.

Date of Government Version: 11/02/2017 Date Data Arrived at EDR: 01/03/2018 Date Made Active in Reports: 02/05/2018

Number of Days to Update: 33

Source: Sacramento County Environmental Management

Telephone: 916-875-8406 Last EDR Contact: 01/03/2018

Next Scheduled EDR Contact: 04/16/2018 Data Release Frequency: Quarterly

Master Hazardous Materials Facility List

Any business that has hazardous materials on site - hazardous material storage sites, underground storage tanks, waste generators.

Date of Government Version: 11/02/2017 Date Data Arrived at EDR: 01/03/2018 Date Made Active in Reports: 02/14/2018

Number of Days to Update: 42

Source: Sacramento County Environmental Management

Telephone: 916-875-8406 Last EDR Contact: 01/03/2018

Next Scheduled EDR Contact: 04/16/2018 Data Release Frequency: Quarterly

SAN BENITO COUNTY:

CUPA Facility List Cupa facility list

Date of Government Version: 11/01/2017

Date Data Arrived at EDR: 11/03/2017 Date Made Active in Reports: 11/17/2017

Number of Days to Update: 14

Source: San Benito County Environmental Health

Telephone: N/A

Last EDR Contact: 02/15/2018

Next Scheduled EDR Contact: 05/21/2018

Data Release Frequency: Varies

SAN BERNARDINO COUNTY:

Hazardous Material Permits

This listing includes underground storage tanks, medical waste handlers/generators, hazardous materials handlers, hazardous waste generators, and waste oil generators/handlers.

Date of Government Version: 11/30/2017 Date Data Arrived at EDR: 12/01/2017 Date Made Active in Reports: 01/16/2018

Number of Days to Update: 46

Source: San Bernardino County Fire Department Hazardous Materials Division

Telephone: 909-387-3041 Last EDR Contact: 02/05/2018

Next Scheduled EDR Contact: 05/21/2018 Data Release Frequency: Quarterly

SAN DIEGO COUNTY:

Hazardous Materials Management Division Database

The database includes: HE58 - This report contains the business name, site address, business phone number, establishment 'H' permit number, type of permit, and the business status. HE17 - In addition to providing the same information provided in the HE58 listing, HE17 provides inspection dates, violations received by the establishment, hazardous waste generated, the quantity, method of storage, treatment/disposal of waste and the hauler, and information on underground storage tanks. Unauthorized Release List - Includes a summary of environmental contamination cases in San Diego County (underground tank cases, non-tank cases, groundwater contamination, and soil contamination are included.)

Date of Government Version: 12/04/2017 Date Data Arrived at EDR: 12/05/2017 Date Made Active in Reports: 01/11/2018

Number of Days to Update: 37

Source: Hazardous Materials Management Division

Telephone: 619-338-2268 Last EDR Contact: 03/07/2018

Next Scheduled EDR Contact: 06/18/2018 Data Release Frequency: Quarterly

Solid Waste Facilities

San Diego County Solid Waste Facilities.

Date of Government Version: 10/31/2015 Date Data Arrived at EDR: 11/07/2015 Date Made Active in Reports: 01/04/2016

Number of Days to Update: 58

Source: Department of Health Services

Telephone: 619-338-2209 Last EDR Contact: 02/01/2018

Next Scheduled EDR Contact: 05/07/2018 Data Release Frequency: Varies

Environmental Case Listing

The listing contains all underground tank release cases and projects pertaining to properties contaminated with hazardous substances that are actively under review by the Site Assessment and Mitigation Program.

Date of Government Version: 03/23/2010 Date Data Arrived at EDR: 06/15/2010 Date Made Active in Reports: 07/09/2010

Number of Days to Update: 24

Source: San Diego County Department of Environmental Health

Telephone: 619-338-2371 Last EDR Contact: 02/28/2018

Next Scheduled EDR Contact: 06/18/2018

Data Release Frequency: No Update Planned

SAN FRANCISCO COUNTY:

Local Oversite Facilities

A listing of leaking underground storage tank sites located in San Francisco county.

Date of Government Version: 09/19/2008 Date Data Arrived at EDR: 09/19/2008 Date Made Active in Reports: 09/29/2008

Number of Days to Update: 10

Source: Department Of Public Health San Francisco County

Telephone: 415-252-3920 Last EDR Contact: 02/01/2018

Next Scheduled EDR Contact: 05/21/2018
Data Release Frequency: Quarterly

Underground Storage Tank Information

Underground storage tank sites located in San Francisco county.

Date of Government Version: 11/02/2017 Date Data Arrived at EDR: 11/07/2017 Date Made Active in Reports: 12/19/2017

Number of Days to Update: 42

Source: Department of Public Health Telephone: 415-252-3920

Last EDR Contact: 03/14/2018

Next Scheduled EDR Contact: 05/21/2018 Data Release Frequency: Quarterly

SAN JOAQUIN COUNTY:

San Joaquin Co. UST

A listing of underground storage tank locations in San Joaquin county.

Date of Government Version: 12/20/2017 Date Data Arrived at EDR: 12/21/2017 Date Made Active in Reports: 02/01/2018

Number of Days to Update: 42

Source: Environmental Health Department

Telephone: N/A

Last EDR Contact: 03/14/2018

Next Scheduled EDR Contact: 07/02/2018 Data Release Frequency: Semi-Annually

SAN LUIS OBISPO COUNTY:

CUPA Facility List

Cupa Facility List.

Date of Government Version: 11/16/2017 Date Data Arrived at EDR: 11/17/2017 Date Made Active in Reports: 12/18/2017

Number of Days to Update: 31

Source: San Luis Obispo County Public Health Department

Telephone: 805-781-5596 Last EDR Contact: 02/15/2018

Next Scheduled EDR Contact: 06/04/2018 Data Release Frequency: Varies

SAN MATEO COUNTY:

Business Inventory

List includes Hazardous Materials Business Plan, hazardous waste generators, and underground storage tanks.

Date of Government Version: 12/12/2017 Date Data Arrived at EDR: 12/14/2017 Date Made Active in Reports: 01/11/2018

Number of Days to Update: 28

Source: San Mateo County Environmental Health Services Division

Telephone: 650-363-1921 Last EDR Contact: 03/07/2018

Next Scheduled EDR Contact: 06/25/2018 Data Release Frequency: Annually

Fuel Leak List

A listing of leaking underground storage tank sites located in San Mateo county.

Date of Government Version: 12/12/2017 Date Data Arrived at EDR: 12/14/2017 Date Made Active in Reports: 01/12/2018

Number of Days to Update: 29

Source: San Mateo County Environmental Health Services Division

Telephone: 650-363-1921 Last EDR Contact: 03/07/2018

Next Scheduled EDR Contact: 06/25/2018 Data Release Frequency: Semi-Annually

SANTA BARBARA COUNTY:

CUPA Facility Listing

CUPA Program Listing from the Environmental Health Services division.

Date of Government Version: 09/08/2011 Date Data Arrived at EDR: 09/09/2011 Date Made Active in Reports: 10/07/2011

Number of Days to Update: 28

Source: Santa Barbara County Public Health Department

Telephone: 805-686-8167 Last EDR Contact: 02/15/2018

Next Scheduled EDR Contact: 06/04/2018 Data Release Frequency: Varies

SANTA CLARA COUNTY:

Cupa Facility List

Cupa facility list

Date of Government Version: 02/20/2018 Date Data Arrived at EDR: 02/20/2018 Date Made Active in Reports: 03/19/2018

Number of Days to Update: 27

Source: Department of Environmental Health

Telephone: 408-918-1973 Last EDR Contact: 02/15/2018

Next Scheduled EDR Contact: 06/04/2018 Data Release Frequency: Varies

HIST LUST - Fuel Leak Site Activity Report

A listing of open and closed leaking underground storage tanks. This listing is no longer updated by the county. Leaking underground storage tanks are now handled by the Department of Environmental Health.

Date of Government Version: 03/29/2005 Date Data Arrived at EDR: 03/30/2005 Date Made Active in Reports: 04/21/2005

Number of Days to Update: 22

Source: Santa Clara Valley Water District

Telephone: 408-265-2600 Last EDR Contact: 03/23/2009

Next Scheduled EDR Contact: 06/22/2009 Data Release Frequency: No Update Planned

LOP Listing

A listing of leaking underground storage tanks located in Santa Clara county.

Date of Government Version: 03/03/2014 Date Data Arrived at EDR: 03/05/2014 Date Made Active in Reports: 03/18/2014

Number of Days to Update: 13

Source: Department of Environmental Health

Telephone: 408-918-3417 Last EDR Contact: 02/22/2018

Next Scheduled EDR Contact: 06/11/2018 Data Release Frequency: Annually

Hazardous Material Facilities

Hazardous material facilities, including underground storage tank sites.

Date of Government Version: 02/04/2018 Date Data Arrived at EDR: 02/06/2018 Date Made Active in Reports: 03/20/2018

Number of Days to Update: 42

Source: City of San Jose Fire Department

Telephone: 408-535-7694 Last EDR Contact: 02/01/2018

Next Scheduled EDR Contact: 05/21/2018 Data Release Frequency: Annually

SANTA CRUZ COUNTY:

CUPA Facility List

CUPA facility listing.

Date of Government Version: 01/21/2017 Date Data Arrived at EDR: 02/22/2017 Date Made Active in Reports: 05/23/2017

Number of Days to Update: 90

Source: Santa Cruz County Environmental Health

Telephone: 831-464-2761 Last EDR Contact: 02/15/2018

Next Scheduled EDR Contact: 06/04/2018

Data Release Frequency: Varies

SHASTA COUNTY:

CUPA Facility List

Cupa Facility List.

Date of Government Version: 06/15/2017 Date Data Arrived at EDR: 06/19/2017 Date Made Active in Reports: 08/09/2017

Number of Days to Update: 51

Source: Shasta County Department of Resource Management

Telephone: 530-225-5789 Last EDR Contact: 02/15/2018

Next Scheduled EDR Contact: 06/04/2018

Data Release Frequency: Varies

SOLANO COUNTY:

Leaking Underground Storage Tanks

A listing of leaking underground storage tank sites located in Solano county.

Date of Government Version: 12/14/2017 Date Data Arrived at EDR: 12/15/2017 Date Made Active in Reports: 01/12/2018

Number of Days to Update: 28

Source: Solano County Department of Environmental Management

Telephone: 707-784-6770 Last EDR Contact: 02/28/2018

Next Scheduled EDR Contact: 06/18/2018 Data Release Frequency: Quarterly

Underground Storage Tanks

Underground storage tank sites located in Solano county.

Date of Government Version: 12/14/2017 Date Data Arrived at EDR: 12/15/2017 Date Made Active in Reports: 01/18/2018

Number of Days to Update: 34

Source: Solano County Department of Environmental Management

Telephone: 707-784-6770 Last EDR Contact: 02/28/2018

Next Scheduled EDR Contact: 06/18/2018 Data Release Frequency: Quarterly

SONOMA COUNTY:

Cupa Facility List Cupa Facility list

Date of Government Version: 12/20/2017 Date Data Arrived at EDR: 12/21/2017 Date Made Active in Reports: 01/31/2018

Number of Days to Update: 41

Source: County of Sonoma Fire & Emergency Services Department

Telephone: 707-565-1174 Last EDR Contact: 12/19/2017

Next Scheduled EDR Contact: 04/09/2018 Data Release Frequency: Varies

Leaking Underground Storage Tank Sites

A listing of leaking underground storage tank sites located in Sonoma county.

Date of Government Version: 01/04/2018 Date Data Arrived at EDR: 01/09/2018 Date Made Active in Reports: 02/06/2018

Number of Days to Update: 28

Source: Department of Health Services

Telephone: 707-565-6565 Last EDR Contact: 01/04/2018

Next Scheduled EDR Contact: 04/09/2018
Data Release Frequency: Quarterly

STANISLAUS COUNTY:

CUPA Facility List Cupa facility list

> Date of Government Version: 02/06/2018 Date Data Arrived at EDR: 02/07/2018 Date Made Active in Reports: 03/16/2018

Number of Days to Update: 37

Source: Stanislaus County Department of Ennvironmental Protection

Telephone: 209-525-6751 Last EDR Contact: 01/16/2018

Next Scheduled EDR Contact: 04/30/2018

Data Release Frequency: Varies

SUTTER COUNTY:

Underground Storage Tanks

Underground storage tank sites located in Sutter county.

Date of Government Version: 12/01/2017 Date Data Arrived at EDR: 12/04/2017 Date Made Active in Reports: 12/19/2017

Number of Days to Update: 15

Source: Sutter County Department of Agriculture

Telephone: 530-822-7500 Last EDR Contact: 02/28/2018

Next Scheduled EDR Contact: 06/18/2018 Data Release Frequency: Semi-Annually

TEHAMA COUNTY:

CUPA Facility List
Cupa facilities

Date of Government Version: 01/26/2018 Date Data Arrived at EDR: 02/02/2018 Date Made Active in Reports: 03/21/2018

Number of Days to Update: 47

Source: Tehama County Department of Environmental Health

Telephone: 530-527-8020 Last EDR Contact: 02/01/2018

Next Scheduled EDR Contact: 05/21/2018 Data Release Frequency: Varies

TRINITY COUNTY:

CUPA Facility List Cupa facility list

> Date of Government Version: 01/22/2018 Date Data Arrived at EDR: 01/25/2018 Date Made Active in Reports: 03/19/2018

Number of Days to Update: 53

Source: Department of Toxic Substances Control

Telephone: 760-352-0381 Last EDR Contact: 01/22/2018

Next Scheduled EDR Contact: 05/07/2018

Data Release Frequency: Varies

TULARE COUNTY:

CUPA Facility List

Cupa program facilities

Date of Government Version: 09/27/2017 Date Data Arrived at EDR: 09/28/2017 Date Made Active in Reports: 10/16/2017

Number of Days to Update: 18

Source: Tulare County Environmental Health Services Division

Telephone: 559-624-7400 Last EDR Contact: 03/06/2018

Next Scheduled EDR Contact: 05/21/2018

Data Release Frequency: Varies

TUOLUMNE COUNTY:

CUPA Facility List Cupa facility list

> Date of Government Version: 01/22/2018 Date Data Arrived at EDR: 01/25/2018 Date Made Active in Reports: 03/16/2018

Number of Days to Update: 50

Number of Days to Undete: 50

Source: Divison of Environmental Health

Telephone: 209-533-5633 Last EDR Contact: 01/22/2018

Next Scheduled EDR Contact: 05/07/2018 Data Release Frequency: Varies

VENTURA COUNTY:

Business Plan, Hazardous Waste Producers, and Operating Underground Tanks

The BWT list indicates by site address whether the Environmental Health Division has Business Plan (B), Waste Producer (W), and/or Underground Tank (T) information.

Date of Government Version: 12/26/2017 Date Data Arrived at EDR: 01/25/2018 Date Made Active in Reports: 03/14/2018

Number of Days to Update: 48

Source: Ventura County Environmental Health Division

Telephone: 805-654-2813 Last EDR Contact: 01/22/2018

Next Scheduled EDR Contact: 05/07/2018 Data Release Frequency: Quarterly

Inventory of Illegal Abandoned and Inactive Sites

Ventura County Inventory of Closed, Illegal Abandoned, and Inactive Sites.

Date of Government Version: 12/01/2011 Date Data Arrived at EDR: 12/01/2011 Date Made Active in Reports: 01/19/2012

Number of Days to Update: 49

Source: Environmental Health Division

Telephone: 805-654-2813 Last EDR Contact: 12/26/2017

Next Scheduled EDR Contact: 04/16/2018 Data Release Frequency: Annually

Listing of Underground Tank Cleanup Sites

Ventura County Underground Storage Tank Cleanup Sites (LUST).

Date of Government Version: 05/29/2008 Date Data Arrived at EDR: 06/24/2008 Date Made Active in Reports: 07/31/2008

Number of Days to Update: 37

Source: Environmental Health Division

Telephone: 805-654-2813 Last EDR Contact: 02/08/2018

Next Scheduled EDR Contact: 05/28/2018 Data Release Frequency: Quarterly

Medical Waste Program List

To protect public health and safety and the environment from potential exposure to disease causing agents, the Environmental Health Division Medical Waste Program regulates the generation, handling, storage, treatment and disposal of medical waste throughout the County.

Date of Government Version: 12/26/2017 Date Data Arrived at EDR: 01/25/2018 Date Made Active in Reports: 03/20/2018

Number of Days to Update: 54

Source: Ventura County Resource Management Agency

Telephone: 805-654-2813 Last EDR Contact: 01/22/2018

Next Scheduled EDR Contact: 05/07/2018 Data Release Frequency: Quarterly

Underground Tank Closed Sites List

Ventura County Operating Underground Storage Tank Sites (UST)/Underground Tank Closed Sites List.

Date of Government Version: 11/27/2017 Date Data Arrived at EDR: 12/13/2017 Date Made Active in Reports: 01/19/2018

Number of Days to Update: 37

Source: Environmental Health Division

Telephone: 805-654-2813 Last EDR Contact: 03/14/2018

Next Scheduled EDR Contact: 06/25/2018 Data Release Frequency: Quarterly

YOLO COUNTY:

Underground Storage Tank Comprehensive Facility Report Underground storage tank sites located in Yolo county.

Date of Government Version: 01/02/2018 Date Data Arrived at EDR: 01/09/2018 Date Made Active in Reports: 01/19/2018

Number of Days to Update: 10

Source: Yolo County Department of Health

Telephone: 530-666-8646 Last EDR Contact: 01/02/2018

Next Scheduled EDR Contact: 04/16/2018 Data Release Frequency: Annually

YUBA COUNTY:

CUPA Facility List

CUPA facility listing for Yuba County.

Date of Government Version: 02/01/2018 Date Data Arrived at EDR: 02/02/2018 Date Made Active in Reports: 03/21/2018

Number of Days to Update: 47

Source: Yuba County Environmental Health Department

Telephone: 530-749-7523 Last EDR Contact: 01/29/2018

Next Scheduled EDR Contact: 05/14/2018

Data Release Frequency: Varies

OTHER DATABASE(S)

Depending on the geographic area covered by this report, the data provided in these specialty databases may or may not be complete. For example, the existence of wetlands information data in a specific report does not mean that all wetlands in the area covered by the report are included. Moreover, the absence of any reported wetlands information does not necessarily mean that wetlands do not exist in the area covered by the report.

CT MANIFEST: Hazardous Waste Manifest Data

Facility and manifest data. Manifest is a document that lists and tracks hazardous waste from the generator through transporters to a tsd facility.

Date of Government Version: 11/11/2017 Date Data Arrived at EDR: 11/14/2017 Date Made Active in Reports: 12/18/2017

Number of Days to Update: 34

Source: Department of Energy & Environmental Protection

Telephone: 860-424-3375 Last EDR Contact: 02/14/2018

Next Scheduled EDR Contact: 05/28/2018
Data Release Frequency: No Update Planned

NJ MANIFEST: Manifest Information

Hazardous waste manifest information.

Date of Government Version: 12/31/2016 Date Data Arrived at EDR: 04/11/2017 Date Made Active in Reports: 07/27/2017

Number of Days to Update: 107

Source: Department of Environmental Protection

Telephone: N/A

Last EDR Contact: 01/05/2018

Next Scheduled EDR Contact: 04/23/2018 Data Release Frequency: Annually

NY MANIFEST: Facility and Manifest Data

Manifest is a document that lists and tracks hazardous waste from the generator through transporters to a TSD

acility.

Date of Government Version: 12/31/2017 Date Data Arrived at EDR: 01/31/2018 Date Made Active in Reports: 03/09/2018

Number of Days to Update: 37

Source: Department of Environmental Conservation

Telephone: 518-402-8651 Last EDR Contact: 01/31/2018

Next Scheduled EDR Contact: 05/14/2018 Data Release Frequency: Quarterly

PA MANIFEST: Manifest Information
Hazardous waste manifest information.

Date of Government Version: 12/31/2016 Date Data Arrived at EDR: 07/25/2017 Date Made Active in Reports: 09/25/2017

Number of Days to Update: 62

Source: Department of Environmental Protection

Telephone: 717-783-8990 Last EDR Contact: 01/16/2018

Next Scheduled EDR Contact: 04/30/2018 Data Release Frequency: Annually

RI MANIFEST: Manifest information Hazardous waste manifest information

> Date of Government Version: 12/31/2013 Date Data Arrived at EDR: 06/19/2015 Date Made Active in Reports: 07/15/2015

Number of Days to Update: 26

Source: Department of Environmental Management

Telephone: 401-222-2797 Last EDR Contact: 02/21/2018

Next Scheduled EDR Contact: 06/04/2018 Data Release Frequency: Annually

WI MANIFEST: Manifest Information
Hazardous waste manifest information.

Date of Government Version: 12/31/2016 Date Data Arrived at EDR: 04/13/2017 Date Made Active in Reports: 07/14/2017

Number of Days to Update: 92

Source: Department of Natural Resources

Telephone: N/A

Last EDR Contact: 03/08/2018

Next Scheduled EDR Contact: 06/25/2018 Data Release Frequency: Annually

Oil/Gas Pipelines

Source: PennWell Corporation

Petroleum Bundle (Crude Oil, Refined Products, Petrochemicals, Gas Liquids (LPG/NGL), and Specialty Gases (Miscellaneous)) N = Natural Gas Bundle (Natural Gas, Gas Liquids (LPG/NGL), and Specialty Gases (Miscellaneous)). This map includes information copyrighted by PennWell Corporation. This information is provided on a best effort basis and PennWell Corporation does not guarantee its accuracy nor warrant its fitness for any particular purpose. Such information has been reprinted with the permission of PennWell.

Electric Power Transmission Line Data

Source: PennWell Corporation

This map includes information copyrighted by PennWell Corporation. This information is provided on a best effort basis and PennWell Corporation does not guarantee its accuracy nor warrant its fitness for any particular purpose. Such information has been reprinted with the permission of PennWell.

Sensitive Receptors: There are individuals deemed sensitive receptors due to their fragile immune systems and special sensitivity to environmental discharges. These sensitive receptors typically include the elderly, the sick, and children. While the location of all sensitive receptors cannot be determined, EDR indicates those buildings and facilities - schools, daycares, hospitals, medical centers, and nursing homes - where individuals who are sensitive receptors are likely to be located.

AHA Hospitals:

Source: American Hospital Association, Inc.

Telephone: 312-280-5991

The database includes a listing of hospitals based on the American Hospital Association's annual survey of hospitals.

Medical Centers: Provider of Services Listing

Source: Centers for Medicare & Medicaid Services

Telephone: 410-786-3000

A listing of hospitals with Medicare provider number, produced by Centers of Medicare & Medicaid Services,

a federal agency within the U.S. Department of Health and Human Services.

Nursing Homes

Source: National Institutes of Health

Telephone: 301-594-6248

Information on Medicare and Medicaid certified nursing homes in the United States.

Public Schools

Source: National Center for Education Statistics

Telephone: 202-502-7300

The National Center for Education Statistics' primary database on elementary

and secondary public education in the United States. It is a comprehensive, annual, national statistical database of all public elementary and secondary schools and school districts, which contains data that are

comparable across all states.

Private Schools

Source: National Center for Education Statistics

Telephone: 202-502-7300

The National Center for Education Statistics' primary database on private school locations in the United States.

Daycare Centers: Licensed Facilities Source: Department of Social Services

Telephone: 916-657-4041

Flood Zone Data: This data was obtained from the Federal Emergency Management Agency (FEMA). It depicts 100-year and 500-year flood zones as defined by FEMA. It includes the National Flood Hazard Layer (NFHL) which incorporates Flood Insurance Rate Map (FIRM) data and Q3 data from FEMA in areas not covered by NFHL.

Source: FEMA

Telephone: 877-336-2627

Date of Government Version: 2003, 2015

NWI: National Wetlands Inventory. This data, available in select counties across the country, was obtained by EDR in 2002, 2005 and 2010 from the U.S. Fish and Wildlife Service.

State Wetlands Data: Wetland Inventory Source: Department of Fish & Game

Telephone: 916-445-0411

Current USGS 7.5 Minute Topographic Map Source: U.S. Geological Survey

STREET AND ADDRESS INFORMATION

© 2015 TomTom North America, Inc. All rights reserved. This material is proprietary and the subject of copyright protection and other intellectual property rights owned by or licensed to Tele Atlas North America, Inc. The use of this material is subject to the terms of a license agreement. You will be held liable for any unauthorized copying or disclosure of this material.

GEOCHECK®-PHYSICAL SETTING SOURCE ADDENDUM

TARGET PROPERTY ADDRESS

BLOSSOM HILL BLOSSOM HILL ROAD/85 FREEWAY SAN JOSE, CA 95123

TARGET PROPERTY COORDINATES

Latitude (North): 37.251695 - 37° 15' 6.10" Longitude (West): 121.840992 - 121° 50' 27.57"

Universal Tranverse Mercator: Zone 10 UTM X (Meters): 602787.5 UTM Y (Meters): 4123219.8

Elevation: 159 ft. above sea level

USGS TOPOGRAPHIC MAP

Target Property Map: 5640414 SAN JOSE EAST, CA

Version Date: 2012

South Map: 5640420 SANTA TERESA HILLS, CA

Version Date: 2012

EDR's GeoCheck Physical Setting Source Addendum is provided to assist the environmental professional in forming an opinion about the impact of potential contaminant migration.

Assessment of the impact of contaminant migration generally has two principal investigative components:

- 1. Groundwater flow direction, and
- 2. Groundwater flow velocity.

Groundwater flow direction may be impacted by surface topography, hydrology, hydrogeology, characteristics of the soil, and nearby wells. Groundwater flow velocity is generally impacted by the nature of the geologic strata.

GROUNDWATER FLOW DIRECTION INFORMATION

Groundwater flow direction for a particular site is best determined by a qualified environmental professional using site-specific well data. If such data is not reasonably ascertainable, it may be necessary to rely on other sources of information, such as surface topographic information, hydrologic information, hydrogeologic data collected on nearby properties, and regional groundwater flow information (from deep aquifers).

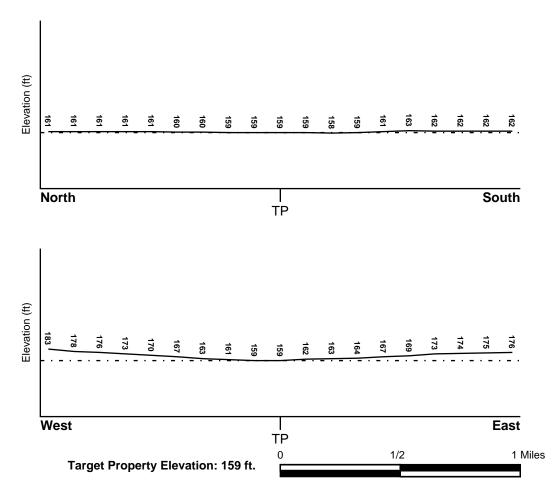
TOPOGRAPHIC INFORMATION

Surface topography may be indicative of the direction of surficial groundwater flow. This information can be used to assist the environmental professional in forming an opinion about the impact of nearby contaminated properties or, should contamination exist on the target property, what downgradient sites might be impacted.

TARGET PROPERTY TOPOGRAPHY

General Topographic Gradient: General SW

SURROUNDING TOPOGRAPHY: ELEVATION PROFILES



Source: Topography has been determined from the USGS 7.5' Digital Elevation Model and should be evaluated on a relative (not an absolute) basis. Relative elevation information between sites of close proximity should be field verified.

HYDROLOGIC INFORMATION

Surface water can act as a hydrologic barrier to groundwater flow. Such hydrologic information can be used to assist the environmental professional in forming an opinion about the impact of nearby contaminated properties or, should contamination exist on the target property, what downgradient sites might be impacted.

Refer to the Physical Setting Source Map following this summary for hydrologic information (major waterways and bodies of water).

FEMA FLOOD ZONE

Flood Plain Panel at Target Property FEMA Source Type

06085C0264H FEMA FIRM Flood data

Additional Panels in search area: FEMA Source Type

06085C0263HFEMA FIRM Flood data06085C0401HFEMA FIRM Flood data06085C0402HFEMA FIRM Flood data

NATIONAL WETLAND INVENTORY

NWI Electronic
NWI Quad at Target Property
Data Coverage

SAN JOSE EAST YES - refer to the Overview Map and Detail Map

HYDROGEOLOGIC INFORMATION

Hydrogeologic information obtained by installation of wells on a specific site can often be an indicator of groundwater flow direction in the immediate area. Such hydrogeologic information can be used to assist the environmental professional in forming an opinion about the impact of nearby contaminated properties or, should contamination exist on the target property, what downgradient sites might be impacted.

Site-Specific Hydrogeological Data*:

Search Radius: 1.25 miles Status: Not found

AQUIFLOW®

Search Radius: 1.000 Mile.

EDR has developed the AQUIFLOW Information System to provide data on the general direction of groundwater flow at specific points. EDR has reviewed reports submitted by environmental professionals to regulatory authorities at select sites and has extracted the date of the report, groundwater flow direction as determined hydrogeologically, and the depth to water table.

LOCATION GENERAL DIRECTION

MAP ID FROM TP GROUNDWATER FLOW

Not Reported

GROUNDWATER FLOW VELOCITY INFORMATION

Groundwater flow velocity information for a particular site is best determined by a qualified environmental professional using site specific geologic and soil strata data. If such data are not reasonably ascertainable, it may be necessary to rely on other sources of information, including geologic age identification, rock stratigraphic unit and soil characteristics data collected on nearby properties and regional soil information. In general, contaminant plumes move more quickly through sandy-gravelly types of soils than silty-clayey types of soils.

GEOLOGIC INFORMATION IN GENERAL AREA OF TARGET PROPERTY

Geologic information can be used by the environmental professional in forming an opinion about the relative speed at which contaminant migration may be occurring.

ROCK STRATIGRAPHIC UNIT

GEOLOGIC AGE IDENTIFICATION

Era: Cenozoic Category: Stratifed Sequence

System: Quaternary Series: Quaternary

Code: Q (decoded above as Era, System & Series)

Geologic Age and Rock Stratigraphic Unit Source: P.G. Schruben, R.E. Arndt and W.J. Bawiec, Geology of the Conterminous U.S. at 1:2,500,000 Scale - a digital representation of the 1974 P.B. King and H.M. Beikman Map, USGS Digital Data Series DDS - 11 (1994).

DOMINANT SOIL COMPOSITION IN GENERAL AREA OF TARGET PROPERTY

The U.S. Department of Agriculture's (USDA) Soil Conservation Service (SCS) leads the National Cooperative Soil Survey (NCSS) and is responsible for collecting, storing, maintaining and distributing soil survey information for privately owned lands in the United States. A soil map in a soil survey is a representation of soil patterns in a landscape. Soil maps for STATSGO are compiled by generalizing more detailed (SSURGO) soil survey maps. The following information is based on Soil Conservation Service STATSGO data.

Soil Component Name: BOTELLA
Soil Surface Texture: clay loam

Hydrologic Group: Class B - Moderate infiltration rates. Deep and moderately deep,

moderately well and well drained soils with moderately coarse

textures.

Soil Drainage Class: Not reported

Hydric Status: Soil does not meet the requirements for a hydric soil.

Corrosion Potential - Uncoated Steel: MODERATE

Depth to Bedrock Min: > 60 inches

Depth to Bedrock Max: > 60 inches

Soil Layer Information								
	Boundary			Classification				
Layer	Upper	Lower	Soil Texture Class	AASHTO Group	Unified Soil	Permeability Rate (in/hr)	Soil Reaction (pH)	
1	0 inches	9 inches	clay loam	Silt-Clay Materials (more than 35 pct. passing No. 200), Clayey Soils.	FINE-GRAINED SOILS, Silts and Clays (liquid limit less than 50%), Lean Clay	Max: 0.60 Min: 0.20	Max: 7.30 Min: 5.60	
2	9 inches	41 inches	silty clay loam	Silt-Clay Materials (more than 35 pct. passing No. 200), Clayey Soils.	FINE-GRAINED SOILS, Silts and Clays (liquid limit less than 50%), Lean Clay	Max: 0.60 Min: 0.20	Max: 7.80 Min: 5.60	
3	41 inches	76 inches	sandy clay loam	Silt-Clay Materials (more than 35 pct. passing No. 200), Clayey Soils.	COARSE-GRAINED SOILS, Sands, Sands with fines, Clayey sand.	Max: 0.60 Min: 0.20	Max: 7.80 Min: 5.60	

OTHER SOIL TYPES IN AREA

Based on Soil Conservation Service STATSGO data, the following additional subordinant soil types may appear within the general area of target property.

Soil Surface Textures: No Other Soil Types

Surficial Soil Types: No Other Soil Types

Shallow Soil Types: No Other Soil Types

Deeper Soil Types: No Other Soil Types

LOCAL / REGIONAL WATER AGENCY RECORDS

EDR Local/Regional Water Agency records provide water well information to assist the environmental professional in assessing sources that may impact ground water flow direction, and in forming an opinion about the impact of contaminant migration on nearby drinking water wells.

WELL SEARCH DISTANCE INFORMATION

DATABASE SEARCH DISTANCE (miles)

Federal USGS 1.000

Federal FRDS PWS Nearest PWS within 1 mile

State Database 1.000

FEDERAL USGS WELL INFORMATION

MAP ID WELL ID LOCATION FROM TP

No Wells Found

FEDERAL FRDS PUBLIC WATER SUPPLY SYSTEM INFORMATION

MAP ID WELL ID FROM TP

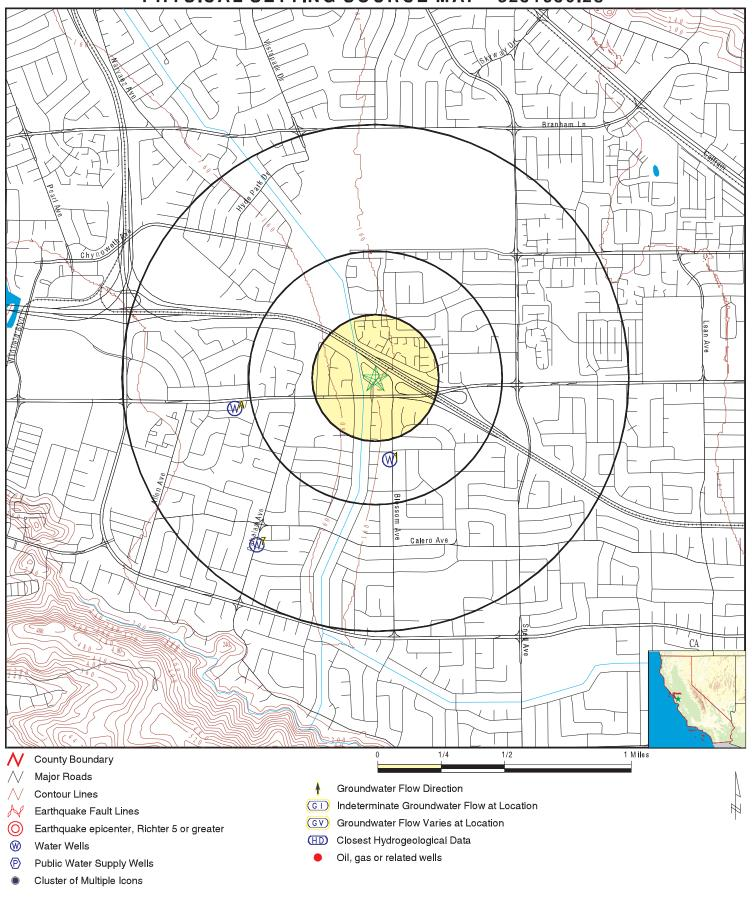
No PWS System Found

Note: PWS System location is not always the same as well location.

STATE DATABASE WELL INFORMATION

MAP ID	WELL ID	LOCATION FROM TP
1	CADW60000004111	1/4 - 1/2 Mile South
A2	8541	1/2 - 1 Mile WSW
A3	8542	1/2 - 1 Mile WSW
A4	8544	1/2 - 1 Mile WSW
A5	8540	1/2 - 1 Mile WSW
A6	8539	1/2 - 1 Mile WSW
7	CADW6000004112	1/2 - 1 Mile SW

PHYSICAL SETTING SOURCE MAP - 5231530.2s



SITE NAME: Blossom Hill ADDRESS: Blossom Hill Road/85 Freeway

San Jose CA 95123 LAT/LONG: 37.251695 / 121.840992 CLIENT: ARCADIS U.S., Inc. CONTACT: Ethan Hennessey INQUIRY #: 5231530.2s

DATE: March 22, 2018 3:21 pm

GEOCHECK®- PHYSICAL SETTING SOURCE MAP FINDINGS

Map ID Direction Distance

Elevation Database EDR ID Number

South 1/4 - 1/2 Mile CA WELLS CADW60000004111

1/4 - 1/2 Mile Higher

 Objectid:
 4111

 Latitude:
 37.24702

 Longitude:
 -121.83997

Site code: 372470N1218400W001
State well numbe: 08S01E11N001M
Local well name: '08S01E11N001'
Well use id: 1
Well use descrip: Observation

County id: 43
County name: Santa Clara
Basin code: '2-9.02'
Basin desc: Santa Clara

Basin desc: Santa Clara
Dwr region id: 80236

Dwr region: North Central Region Office
Site id: CADW60000004111

A2 WSW CA WELLS 8541 1/2 - 1 Mile

Higher

Water System Information:

Prime Station Code: 08S/01E-10G04 M User ID: HEN FRDS Number: 4310011009 County: Santa Clara

District Number: 05 Station Type: WELL/AMBNT/MUN/INTAKE/SUPPLY

Water Type: Well/Groundwater Well Status: Standby Untreated Source Lat/Long: 371500.0 1215100.0 Precision: Undefined

Source Name: BLOSSOM HILL WELL 05 - STANDBY

System Number: 4310011

System Name: San Jose Water Company

Organization That Operates System:

1221 S. Bascom Avenue San Jose, CA 95128

Pop Served: 944000 Connections: 206890

Area Served: SAN JOSE VICINITY

A3 WSW CA WELLS 8542

1/2 - 1 Mile Higher

Water System Information:

Prime Station Code: 08S/01E-10G05 M User ID: HEN FRDS Number: 4310011010 County: Santa Clara

District Number: 05 Station Type: WELL/AMBNT/MUN/INTAKE/SUPPLY

Water Type: Well/Groundwater Well Status: Standby Untreated

Source Lat/Long: 371500.0 1215100.0 Precision: Undefined

Source Name: BLOSSOM HILL WELL 06 - STANDBY

GEOCHECK®-PHYSICAL SETTING SOURCE MAP FINDINGS

System Number: 4310011

System Name: San Jose Water Company

Organization That Operates System:

1221 S. Bascom Avenue

San Jose, CA 95128

Pop Served: 944000 Connections: 206890

Area Served: SAN JOSE VICINITY

A4
WSW
CA WELLS 8544

1/2 - 1 Mile Higher

Water System Information:

Prime Station Code: 08S/01E-10K03 M User ID: HEN FRDS Number: 4310011006 County: Santa Clara

District Number: 05 Station Type: WELL/AMBNT/MUN/INTAKE/SUPPLY

Water Type: Well/Groundwater Well Status: Standby Untreated

Source Lat/Long: 371500.0 1215100.0 Precision: Undefined

Source Name: BLOSSOM HILL WELL 01 - STANDBY

System Number: 4310011

System Name: San Jose Water Company

Organization That Operates System:

1221 S. Bascom Avenue

San Jose, CA 95128

Pop Served: 944000 Connections: 206890

Area Served: SAN JOSE VICINITY

WSW CA WELLS 8540

1/2 - 1 Mile Higher

Water System Information:

Prime Station Code: 08S/01E-10G03 M User ID: HEN

FRDS Number: 4310011008 County: Santa Clara

District Number: 05 Station Type: WELL/AMBNT/MUN/INTAKE/SUPPLY

Water Type: Well/Groundwater Well Status: Standby Untreated

Source Lat/Long: 371500.0 1215100.0 Precision: Undefined

Source Name: BLOSSOM HILL WELL 04 - STANDBY

System Number: 4310011

System Name: San Jose Water Company

Organization That Operates System:

1221 S. Bascom Avenue

San Jose, CA 95128

Pop Served: 944000 Connections: 206890

Area Served: SAN JOSE VICINITY

A6 WSW CA WELLS 8539

WSW 1/2 - 1 Mile

Higher

Water System Information:

Prime Station Code: 08S/01E-10G02 M User ID: HEN FRDS Number: 4310011007 County: Santa Clara

District Number: 05 Station Type: WELL/AMBNT/MUN/INTAKE/SUPPLY

Water Type: Well/Groundwater Well Status: Standby Untreated

Source Lat/Long: 371500.0 1215100.0 Precision: Undefined

Source Name: BLOSSOM HILL WELL 03 - STANDBY

GEOCHECK®-PHYSICAL SETTING SOURCE MAP FINDINGS

System Number: 4310011

System Name: San Jose Water Company

Organization That Operates System:

1221 S. Bascom Avenue

San Jose, CA 95128

Pop Served: 944000 Connections: 206890

Area Served: SAN JOSE VICINITY

7 SW CA WELLS CADW60000004112 1/2 - 1 Mile

Higher

 Objectid:
 4112

 Latitude:
 37.24214

 Longitude:
 -121.84948

 Site code:
 372421N1218495W001

 State well numbe:
 08S01E15C007M

 Local well name:
 '08S01E15C007'

Well use id: 1

Well use descrip: Observation

County id: 43

County name: Santa Clara
Basin code: '2-9.02'
Basin desc: Santa Clara
Dwr region id: 80236

Dwr region: North Central Region Office Site id: CADW6000004112

GEOCHECK® - PHYSICAL SETTING SOURCE MAP FINDINGS RADON

AREA RADON INFORMATION

State Database: CA Radon

Radon Test Results

Zipcode	Num Tests	> 4 pCi/L
95123	35	0

Federal EPA Radon Zone for SANTA CLARA County: 2

Note: Zone 1 indoor average level > 4 pCi/L.

: Zone 2 indoor average level >= 2 pCi/L and <= 4 pCi/L.

: Zone 3 indoor average level < 2 pCi/L.

Federal Area Radon Information for Zip Code: 95123

Number of sites tested: 1

Area Average Activity % <4 pCi/L % 4-20 pCi/L % >20 pCi/L Living Area - 1st Floor 1.000 pCi/L 100% 0% 0% Living Area - 2nd Floor Not Reported Not Reported Not Reported Not Reported Not Reported Not Reported Basement Not Reported Not Reported

PHYSICAL SETTING SOURCE RECORDS SEARCHED

TOPOGRAPHIC INFORMATION

USGS 7.5' Digital Elevation Model (DEM)

Source: United States Geologic Survey

EDR acquired the USGS 7.5' Digital Elevation Model in 2002 and updated it in 2006. The 7.5 minute DEM corresponds to the USGS 1:24,000- and 1:25,000-scale topographic quadrangle maps. The DEM provides elevation data with consistent elevation units and projection.

Current USGS 7.5 Minute Topographic Map Source: U.S. Geological Survey

HYDROLOGIC INFORMATION

Flood Zone Data: This data was obtained from the Federal Emergency Management Agency (FEMA). It depicts 100-year and 500-year flood zones as defined by FEMA. It includes the National Flood Hazard Layer (NFHL) which incorporates Flood Insurance Rate Map (FIRM) data and Q3 data from FEMA in areas not covered by NFHL.

Source: FEMA

Telephone: 877-336-2627

Date of Government Version: 2003, 2015

NWI: National Wetlands Inventory. This data, available in select counties across the country, was obtained by EDR in 2002, 2005 and 2010 from the U.S. Fish and Wildlife Service.

State Wetlands Data: Wetland Inventory Source: Department of Fish & Game

Telephone: 916-445-0411

HYDROGEOLOGIC INFORMATION

AQUIFLOW^R Information System

Source: EDR proprietary database of groundwater flow information

EDR has developed the AQUIFLOW Information System (AIS) to provide data on the general direction of groundwater flow at specific points. EDR has reviewed reports submitted to regulatory authorities at select sites and has extracted the date of the report, hydrogeologically determined groundwater flow direction and depth to water table information.

GEOLOGIC INFORMATION

Geologic Age and Rock Stratigraphic Unit

Source: P.G. Schruben, R.E. Arndt and W.J. Bawiec, Geology of the Conterminous U.S. at 1:2,500,000 Scale - A digital representation of the 1974 P.B. King and H.M. Beikman Map, USGS Digital Data Series DDS - 11 (1994).

STATSGO: State Soil Geographic Database

Source: Department of Agriculture, Natural Resources Conservation Service (NRCS)

The U.S. Department of Agriculture's (USDA) Natural Resources Conservation Service (NRCS) leads the national Conservation Soil Survey (NCSS) and is responsible for collecting, storing, maintaining and distributing soil survey information for privately owned lands in the United States. A soil map in a soil survey is a representation of soil patterns in a landscape. Soil maps for STATSGO are compiled by generalizing more detailed (SSURGO) soil survey maps.

SSURGO: Soil Survey Geographic Database

Source: Department of Agriculture, Natural Resources Conservation Service (NRCS)

Telephone: 800-672-5559

SSURGO is the most detailed level of mapping done by the Natural Resources Conservation Service, mapping scales generally range from 1:12,000 to 1:63,360. Field mapping methods using national standards are used to construct the soil maps in the Soil Survey Geographic (SSURGO) database. SSURGO digitizing duplicates the original soil survey maps. This level of mapping is designed for use by landowners, townships and county natural resource planning and management.

PHYSICAL SETTING SOURCE RECORDS SEARCHED

LOCAL / REGIONAL WATER AGENCY RECORDS

FEDERAL WATER WELLS

PWS: Public Water Systems

Source: EPA/Office of Drinking Water

Telephone: 202-564-3750

Public Water System data from the Federal Reporting Data System. A PWS is any water system which provides water to at least 25 people for at least 60 days annually. PWSs provide water from wells, rivers and other sources.

PWS ENF: Public Water Systems Violation and Enforcement Data

Source: EPA/Office of Drinking Water

Telephone: 202-564-3750

Violation and Enforcement data for Public Water Systems from the Safe Drinking Water Information System (SDWIS) after August 1995. Prior to August 1995, the data came from the Federal Reporting Data System (FRDS).

USGS Water Wells: USGS National Water Inventory System (NWIS)

This database contains descriptive information on sites where the USGS collects or has collected data on surface water and/or groundwater. The groundwater data includes information on wells, springs, and other sources of groundwater.

STATE RECORDS

Water Well Database

Source: Department of Water Resources

Telephone: 916-651-9648

California Drinking Water Quality Database Source: Department of Public Health

Telephone: 916-324-2319

The database includes all drinking water compliance and special studies monitoring for the state of California since 1984. It consists of over 3,200,000 individual analyses along with well and water system information.

OTHER STATE DATABASE INFORMATION

California Oil and Gas Well Locations Source: Department of Conservation

Telephone: 916-323-1779

Oil and Gas well locations in the state.

RADON

State Database: CA Radon

Source: Department of Health Services

Telephone: 916-324-2208 Radon Database for California

Area Radon Information

Source: USGS

Telephone: 703-356-4020

The National Radon Database has been developed by the U.S. Environmental Protection Agency

(USEPA) and is a compilation of the EPA/State Residential Radon Survey and the National Residential Radon Survey. The study covers the years 1986 - 1992. Where necessary data has been supplemented by information collected at

private sources such as universities and research institutions.

EPA Radon Zones Source: EPA

Telephone: 703-356-4020

Sections 307 & 309 of IRAA directed EPA to list and identify areas of U.S. with the potential for elevated indoor

radon levels.

PHYSICAL SETTING SOURCE RECORDS SEARCHED

OTHER

Airport Landing Facilities: Private and public use landing facilities

Source: Federal Aviation Administration, 800-457-6656

Epicenters: World earthquake epicenters, Richter 5 or greater

Source: Department of Commerce, National Oceanic and Atmospheric Administration

California Earthquake Fault Lines: The fault lines displayed on EDR's Topographic map are digitized quaternary fault lines, prepared in 1975 by the United State Geological Survey. Additional information (also from 1975) regarding activity at specific fault lines comes from California's Preliminary Fault Activity Map prepared by the California Division of Mines and Geology.

STREET AND ADDRESS INFORMATION

© 2015 TomTom North America, Inc. All rights reserved. This material is proprietary and the subject of copyright protection and other intellectual property rights owned by or licensed to Tele Atlas North America, Inc. The use of this material is subject to the terms of a license agreement. You will be held liable for any unauthorized copying or disclosure of this material.



Arcadis U.S., Inc.

320 Commerce

Suite 200

Irvine, California 92602

Tel 714 730 9052

Fax 714 730 9345

www.arcadis.com