

# EYEWITNESS TRAVEL

# GREECE ATHENS & THE MAINLAND






# EYEWITNESS TRAVEL

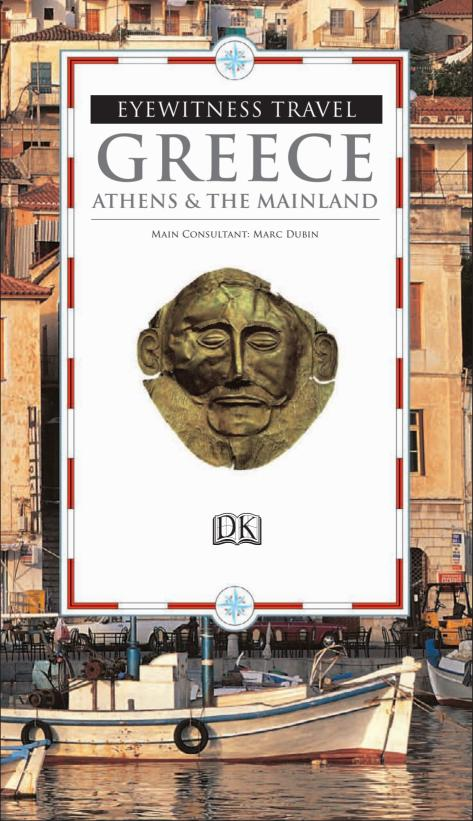
# GREECE

ATHENS & THE MAINLAND



\*







# LONDON, NEW YORK, MELBOURNE, MUNICH AND DELHI

www.dk.com

PROJECT EDITOR Jane Simmonds
ART EDITOR Stephen Bere
EDITORS Isabel Carlisle, Michael Ellis, Simon Farbrother,
Claire Folkard, Marianne Petrou, Andrew Szudek
US EDITORS Michael Wise, Mary Sutherland
DESIGNERS JO Doran, Paul Jackson, Elly King, Marisa Renzullo
MAP CO-ORDINATORS Emily Green, David Pugh
VISUALIZER JOY FIZSIMMONS
LANGIJAGE CONSULTANT Georgia Gotsi

CONTRIBUTORS AND CONSULTANTS

Rosemary Barron, Marc Dubin, Mike Gerrard, Andy Harris, Lynette Mitchell, Colin Nicholson, Robin Osborne, Barnaby Rogerson, Paul Sterry, Tanya Tsikas

#### MAPS

Gary Bowes, Fiona Casey, Christine Purcell (ERA-Maptec Ltd)

PHOTOGRAPHERS
Joe Cornish, John Heseltine, Rob Reichenfeld, Peter Wilson,
Francesca Yorke

ILLUSTRATORS

Stephen Conlin, Paul Guest, Steve Gyapay, Maltings Partnership, Chris Orr & Associates, Paul Weston, John Woodcock

Reproduced by Colourscan (Singapore)
Printed and bound by L. Rex Printing Company Limited, China
First American Edition. 1997

11 12 13 14 10 9 8 7 6 5 4 3 2 1

Published in the United States by DK Publishing, 375 Hudson Street, New York New York 10014

Reprinted with revisions 1998, 1999, 2000, 2001, 2002, 2003, 2004, 2006, 2007, 2009, 2011

Copyright © 1997, 2011 Dorling Kindersley Limited, London

ALL RIGHTS RESERVED. WITHOUT LIMITING THE RIGHTS UNDER COPYRIGHT RESERVED ABOVE, NO PART OF THIS PUBLICATION MAY BE REPRODUCED, STOKED IN OR INTRODUCED INTO A BETRIEVAL SYSTEM, OR TRANSMITTED, IN ANY FORM, OR BY ANY MEANS (ELECTRONIC, MECHANICAL, PHOTOCOPYING, RECORDING, OR OTHERWISE), WITHOUT THE PRIOR WRITTEN PERMISSION OF BOTH THE COPYRIGHT OWNER AND THE ABOVE PUBLISHER OF THIS BOOK.

PUBLISHED IN GREAT BRITAIN BY DORLING KINDERSLEY LIMITED.

A CATALOG RECORD FOR THIS BOOK IS AVAILABLE FROM THE LIBRARY OF CONGRESS

ISSN: 1542-1554 ISBN: 978-0-75667-017-7


THROUGHOUT THIS BOOK, FLOORS ARE REFERRED TO IN ACCORDANCE WITH EUROPEAN USAGE; IE THE "FIRST FLOOR" IS THE FLOOR ABOVE GROUND LEVEL.

Front cover main image: Parthenon, Acropolis, Athens



# The information in this DK Eyewitness Guide is checked regularly.

Every effort has been made to ensure that this book is as up-to-date as possible at the time of going to press. Some details, however, such as telephone numbers, opening hours, prices, gallery hanging arrangements and travel information are liable to change. The publishers cannot accept responsibility for any consequences arising from the use of this book, nor for any material on third party websites, and cannot guarantee that any website address in this book will be a suitable source of travel information. We value the views and suggestions of our readers very highly. Please write to: Publisher, DK Eyewitness Travel Guides, Dorling Kindersley, 80 Strand, London WC2R ORL, Great Britain or email: travelguides@dk.com.



# **CONTENTS**

HOW TO USE THIS GUIDE **6** 



Black-figure bowl depicting the god Dionysos

# INTRODUCING ATHENS AND MAINLAND GREECE

DISCOVERING MAINLAND GREECE **10** 

PUTTING GREECE ON THE MAP **12** 

A PORTRAIT OF MAINLAND GREECE **14** 

THE HISTORY OF GREECE 24

ATHENS AND MAINLAND GREECE THROUGH THE YEAR 44

### ANCIENT GREECE

GODS, GODDESSES AND HEROES **52** 



Tower houses at Vátheia, Inner

THE TROJAN WAR 54

GREEK WRITERS AND PHILOSOPHERS **56** 

TEMPLE ARCHITECTURE **58** 

VASES AND VASE PAINTING **60** 

# ATHENS AREA BY

ATHENS AT A GLANCE 64

CENTRAL ATHENS NORTH **66** 

CENTRAL ATHENS SOUTH 82

SHOPPING IN ATHENS **114** 

# ENTERTAINMENT IN ATHENS 118

ATHENS STREET FINDER 122



Greek salad

# MAINLAND GREECE AREA BY AREA

MAINLAND GREECE AT A GLANCE 138

AROUND ATHENS 140

THE PELOPONNESE 158

CENTRAL AND WESTERN GREECE **202** 

NORTHERN GREECE 232

# TRAVELLERS' NEEDS

WHERE TO STAY 260



Fresco at Varlaám monastery at Metéora, Central Greece

WHERE TO EAT 276

SHOPPING IN GREECE 296

SPECIALIST HOLIDAYS
AND OUTDOOR
ACTIVITIES 298

## SURVIVAL GUIDE

PRACTICAL INFORMATION **304** 


TRAVEL INFORMATION **314** 

GENERAL INDEX 328

PHRASE BOOK 348

ROAD MAP

Inside back cover



# HOW TO USE THIS GUIDE

most from your visit to Mainland Greece. It provides expert recommendations and practical information. Introducing Athens and Mainland Greece maps the country and sets it in its historical and cultural context. Ancient Greece gives a background to

his guide helps you to get the the many remains and artifacts to be seen. The four regional chapters, plus Athens, describe important sights, with mans and illustrations. Restaurant and hotel recommendations can be found in Travellers' Needs The Survival Guide has tips on everything from using a Greek telephone to transport.

#### **ATHENS**

Athens has been divided into two sightseeing areas. Each has its own chapter, opening with a list of the sights described. All sights are numbered on an area map, and are described in detail on the following pages.

#### Sights at a Glance gives a categorized list

of the chapter's sights: Museums and Galleries: Squares, Parks and Gardens: Churches and Historic Buildings.

Street-by-Street Map

This gives an overhead view of the key areas in central Athens. The numbering on the map ties in with the area map and the fuller descriptions that follow.

Story boxes highlight special aspects of a particular sight.

Stars indicate the sights that no visitor should miss.




All pages relating to Athens have red thumb tabs.

A locator map shows you where you are in relation to the rest of Athens

Area Map

The sights are numbered and located on a map. Sights in the city centre are also shown on the Athens Street Finder on pages 122-35.





A suggested route for a walk is shown in red.

# Detailed Information

**3** The sights within Athens are described individually. Addresses, telephone numbers, opening hours and information concerning admission charges and wheelchair access are given for each entry. Map references to the Athens Street Finder are also provided for orientation.



### MAINI AND GREECE AREA BY AREA

Mainland Greece has been divided into four regions. each of which has a separate chapter. A map of these areas can be found inside the front cover of the book

Each region can be identified by its colour coding, shown on the inside front cover.

A locator map shows you where you are in relation to the other regions in the book.

Regional Map

This shows the region covered in the chapter. The main sights are numbered on the map. The major roads are marked and there are useful tips about the best ways of getting around the area.







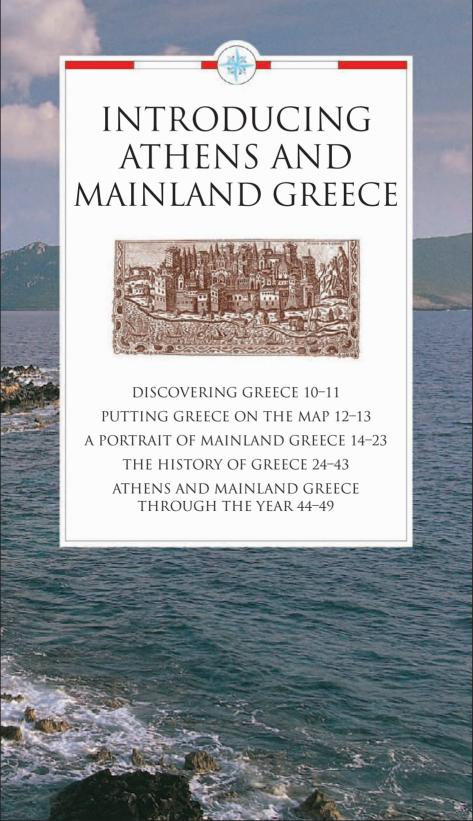
and areas to visit are described individually. They are listed in order, following the numbering on the Regional Map. Within each entry there is detailed information on all the major sights.

> A Visitors' Checklist provides the practical information you will need to plan your visit.

Greece's Top Sights 4 These are given one or more full pages. Historic buildings are dissected to reveal their interiors. Many of the ancient sites are reconstructed to supplement information about the site

as it is seen today.





# DISCOVERING MAINLAND GREECE

our thousand vears of civilization and waves of invaders have made Greece a patchwork of history and geography, from the northern snows of Epirus and Macedonia to the fertile plains of Thessaly and Attica and the sun-baked Ancient treasure slopes of the Peloponnese. More



live in the three largest cities. leaving much of the hinterland under-populated and untouched by 21st-century urbanization, with ruins of ancient temples and medieval castles still brooding over the deserted countryside. These pages offer an at-a-glance than half of the Greek population guide to the highlights of each region.

The ancient Parthenon on the Acropolis, Athens

## **ATHENS**

- The temples of the Acropolis
- Authentic café culture
- Treasures of the National Archaeological Museum

The urban sprawl of Greece's capital surrounds an inner historic core overlooked by the imposing temples of the Acropolis (see pp94-101) and the hills of Attica. Despite its size, Athens retains a village charm, with little squares shaded by palm trees, cafés and tavernas at every corner and pots of geraniums growing on apartment balconies.

Atop the Acropolis, the Parthenon is a majestic sight. Below it, surrounding the remarkable Tower of the Winds (see pp86-7) and Ancient Agora's toppled columns (see pp90-91) lie the bustling street markets of the vibrant Monastiráki district (see p117).

Dotted around the city are tiny churches dating back to its Byzantine heyday, like the delightful Panagía

Gorgoepíkoös (see p105) located in picturesque Pláka (see pp102-3), where tourists and Athenians alike flock to soak up the thriving outdoor café culture

The National Archaeological Museum (see pp68–71) with its impressive exhibits is unmissable, but the city also has many smaller museums. such as the Benáki Museum (see pp 78-9) and the Museum of Cycladic Art (see pp74–5) with its enigmatic relics of Europe's oldest civilization.

#### AROUND ATHENS

- Glorious Soúnio
- · Opulent beach resorts of the Attica Coast
- Traditional tavernas

The Athens suburbs have spread almost all the way across the upper Attica peninsula, but below the city is the appealing Attica Coast (see p149), where a string of luxury resorts stretch south towards Soúnio (see pp148-9) and the soaring columns of

the Temple of Poseidon. The hinterland is much less attractive and largely industrial, however Ancient Eleusis (see pp156-7) and the spectacular Monastery of Dafní (see pp152-3) both merit a visit

Sacred sites, including Ancient Brauron (see p146), Ancient Oropós (see b144). the ruined Temple of Nemesis at Ramnoús (see b144) and the evocative battlefield of Marathónas (see p145) are scattered across the peninsula, and on the east coast is Rafina (see p145), a lively harbour with some great fish tavernas.

#### THE PELOPONNESE

- Magnificent ancient sites at Olympia and Corinth
- · Byzantine architecture
- Empty beaches and wilderness landscapes

South of the Gulf of Corinth. the Peloponnese waits to be discovered. A region of



The beautiful Attica Coast at **Cape Sounion** 



Spectacular clifftop monasteries, Metéora, Central Greece

immense beauty, with a mountainous interior, lush valleys and fine beaches, it is also home to some of Greece's most important ancient cities and temples, including Ancient Corinth (see pp162–5), Spárti (see p189) and Ancient Messene (see p201).



Byzantine ruins at Mystrás, Peloponnese

Its greatest strength is its wealth of hidden histories. from the ruins of the last outpost of Byzantium at Mystrás (see pp192-3) to the spooky Venetian fortress at Monemvasía (see pp186-8). However, no visit would be complete without seeing the region's kev attractions - Ancient Corinth (see pp162-5), the remains of Agamemnon's capital at Mycenae (see pp178-9), the amphitheatre at **Epidaurus** (see p184) with its amazing acoustics, and Olympia (see pp170-72), birthplace of the Olympic Games.

The Peloponnese has more to offer than just ancient ruins. Walkers are drawn to the **Loúsios Gorge** (*see* pp174–5), a striking canyon where

monasteries nestle in wooded flanks and, dozing in the sun, elegant **Náfplio** (see pp182–3) and pretty **Gýtheio** (see p198) are simply delightful.

# CENTRAL AND WESTERN GREECE

- Ruins of Ancient Delphi
- Breathtaking Píndos
   Mountains
- Traditional Zagórian villages

This vast region spells remote mountain wildernesses and fertile plains. Ancient Delphi (see bb228-31) attracts droves of visitors but the coastal towns of Galaxídi (see p224) and Náfpaktos (see pp224-5) also demand to be visited. The Parnassus massif cuts the province off from the plains of Thessaly and merges with the Píndos Mountains (see p206), enclosing breathtaking scenery - much of it within nature reserves that provide refuge for bears and wolves, and a paradise for walkers.

In Metéora (see pp216–17), monasteries perch dramatically on clifftops and in Zagória (see p207), enchanting hamlets cling to the stark slopes of the Epirus range. Pílio (see pp218–20), on the Aegean coast, is a forested peninsula dotted with fishing villages and olive groves. To cap it all, the region has some fine beaches at Párga (see p212) and Agios loánnis (see p220).

#### NORTHERN GREECE

- · Thriving city nightlife
- Unspoilt Préspa Lakes
- Splendid monasteries of Mouth Athos

Macedonia and Thrace are Greece's least-explored regions, despite glorious beaches on the Chalkidikí peninsula and an array of rewarding archaeological sites. The old Macedonian capital at Ancient Pélla (see t)243) and the temple site of Dion, slumbering beneath Greece's tallest mountain, Mount Olympos (see b241), both warrant a visit. Thessaloníki (see pp244-5), Greece's second largest city has two world-class museums, the Thessaloníki Archaeological Museum (see pp246-7) and the Museum of Byzantine Culture (see to 244), and its lively nightlife. attracts a young crowd.

Inland, ruined Byzantine castles crown hilltops along the line of the Via Egnatia that once connected Rome with Constantinople. The Préspa **Lakes** (see pp236-7), a unique, multi-national nature reserve, has a dazzling array of flora and fauna and attracts an abundance of wildlife. The spectacular monasteries of Mount Athos (see bb252-4) are off-limits to female visitors but can be viewed by boat from the coast. The gorges of the Néstos Valley (see p255), where the river flows through the Rodopi mountains. make for some of the loveliest scenery in Greece.



The gorgeous turquoise sea on the Chalkidikí peninsula, Northern Greece







# A PORTRAIT OF MAINLAND GREECE

reece is one of the most visited European countries, yet one of the least known. The modern Greek state dates only from 1830 and bears little relation to the popular image of ancient Greece. At a geographical crossroads, Greece combines elements of the Balkans, Middle East and Mediterranean.

Fresco from Moni

Frankavílla Amaliáda

For a relatively small country. less than 132,000 sq km (51,000 sq miles) in area, Greece possesses marked regional differences in topography. Nearly threequarters of the land is mountainous uninhabited or uncultivated. Fertile agricultural land supports

tobacco farming in the northeast, with orchard fruits and vegetables grown further south. A third of the population lives in the capital, Athens, the cultural, financial and political centre, in which ancient and modern stand side by side.

Rural and urban life in contemporary Greece have been there are over half as many Greeks

occupation and conflict. including a bitter civil war (see p42) that would surely have finished off a less resilient people. The society that emerged was supported

with US aid, vet Greece remained relatively underdeveloped until the 1960s. Rural areas lacked paved

roads and even basic utilities. prompting extensive, unplanned urban growth and emigration. It has been said, with some justice, that there are no architects in Greece. only civil engineers.

For centuries a large number of Greeks have lived abroad: currently



Backgammon players at the flea market around Plateía Monastirakíou in Athens



The Píndos mountain range, from above the village of Vrysochóri

diaspora occurred in several stages, prompted by changes in the Ottoman Empire late in the 17th century. Most post war emigration was to Africa, the Americas and Australia.

# RELIGION, LANGUAGE AND CULTURE

During the centuries of domination by Venetians and Ottomans (see pp38–9) the Greek Orthodox Church preserved the Greek language, and with it Greek identity, through its liturgy and schools. Today, the Orthodox Church is still a powerful force despite the secularizing reforms of the PASOK government in the 1980s. The query Eísai Orthódoxos

(Are you Orthodox?) is virtually synonymous with *Éllinas eísai* 

(Are you Greek?). While no self-respecting couple would dispense with a church wedding and baptisms for their children, civil marriages are now equally valid in law as the traditional religious service. Sunday Mass is very popular with women, who often use the services as meeting places for socializing much in the same way as men do the *kafeneía* (cafés).



Votive offerings in the Pantánassas

Parish priests, often recognizable by


their tall stovepipe hats and long beards, are not expected to embody the divine, but to transmit it at liturgy. Many marry and have a second trade (a custom that helps keep up the numbers of entrants to the church). There has also been a renaissance in monastic life, perhaps in reaction to the growth of



Greek priests leading a religious procession in Athens

materialism since World War II.

The subtle and beautiful Greek language, another great hallmark of national identity, was for a long time a field of conflict between katharévousa, an artificial. Written



Today the supple and accessible dimotiki is the language of the nation. The art of storytelling is still as prized in Greece as in Homer's time, with conversation pursued for its own sake in kafeneia and at dinner parties. The bardic tradition has remained alive with the poetlyricists such as Mános Eleftheríou, Apóstolos Kaldarás and Níkos Gátsos. The continuous efforts



Selling fish at Vólos harbour, the Pílio



Tavernas in the town of Náfplio

made to produce popular and accessible art have played a key role in helping to keep dimotiki alive from the 19th century until the present day.

Both writers and singers, the natural advocates of

dimotikí, have historically been important to the Greek public. During recent periods of censorship under the dictatorship or in times of foreign occupation, they carried out an essential role as one of the chief sources of coded information and morale-boosting.

# DEVELOPMENT AND DIPLOMACY

Compared to most of its Balkan neighbours, Greece is a wealthy and stable country. However, by Western economic indicators Greece is poor and languished



An archaeologist helping to restore the Parthenon

at the bottom of the EU league table until the addition of ten new East European countries in 2004. The persistent negative trade deficit is aggravated by imports of luxury goods, an expression of *xenomanía* or belief in the inherent superiority of all things foreign. Cars are most conspicuous among these, since Greece is one of the very few European countries not to manufacture its own.

Greece still bears the hallmarks of a developing economy, with agriculture and the service sector accounting for two-thirds of the GNP. Blurred lines between work and living space are



Barrels in the Achaïa Klauss winery at Pátra

the norm, with professional brass plates alternating with personal bellbuzzer tags in any apartment block. There is a tenacious adherence. despite repeated campaigns against it, to the long afternoon siesta. As a result, some workers have to endure commuting twice a day.

With EU membership since 1981 and a nominally capitalist orientation. Greece has now overcome its resemblance to pre-1989 Eastern Europe. The state no longer invests heavily in antiquated industries nor is the civil service of today overstaffed as part of a full-employment policy. Instead, recent years have seen a number of improvements: lossmaking state enterprises have been Statue of Athena sold off, inflation has dipped to single figures for the first time since 1973 and interest rates have fallen. However, the drachma suffered on entry to the ERM and unemployment remains stubbornly high. Tourism

ranks as the largest hard-currency earner, offsetting the depression in world shipping and the fact that Mediterranean agricultural products duplicated within the EU. Greece's historically lenient entry requirements for refugees, and its pre-eminent status in the Balkans. have made it a magnet for Arabs Africans, Kurds, Poles and Albanians for a number of years. Now protectionist procedures, such as stringent frontier clamp-downs and the deportation of all undocumented individuals have been introduced

The fact that the Greek state is less than 200 years old and that it has had much political instability, means that there is little faith in government institutions Life operates on networks of personal friendships and official contacts. The classic designations of Right and Left have only acquired their conventional meanings since the 1930s.

standing beside the Athens Academy

The dominant political figure of the first half of the 20th century was Elefthérios Venizélos, an

anti-rovalist Liberal. The years following World War II have been largely shaped by the influence of



Rooftops of Náfplio and Boúrtzi islet from the Palamídi fortress

Man with a shepherd's

crook in the village of

Métsovo



House in the village of Psarádes, beside the Préspa lakes

three men: the late Andréas Papandréou, three times premier as head of the Panhellenic Socialist Movement (PASOK), the late conservative premier Konstantínos Karamanlís and the late premier Geórgios Papandréou (PASOK).

With the Cold War over, Greece looks likely to assert its underlying Balkan identity in many ways. Relations with Albania have improved since the collapse of the Communist regime in 1990. Greece is already the biggest invetor in

Bulgaria, and after a rapprochement with Skopje, it seems poised to be a regional power, with Thessaloníki's port (second largest in the Mediterranean) seen as the future gateway to the southern Balkans.

## **HOME LIFE**

The family is still the basic Greek social unit. Traditionally, one family could sow, plough and reap its own fields, without need of cooperative work parties. Today, family-run businesses are still the norm in urban settings. Family life and social life are usually one and the same, and tend to revolve around eating out, which is done more often than in most of Europe. Arranged marriages and granting of dowries,

though officially banned, persist; most single young people live with their parents or another relative until married, and outside the largest cities, few couples dare to cohabit. Despite the renowned Greek love of children, Greece has the lowest birth rate in Europe after Italy: less than half its pre-World War II levels. Owing in part to

reforms in family and inheritance law, urban Greek women have been raised in status. Better represented in

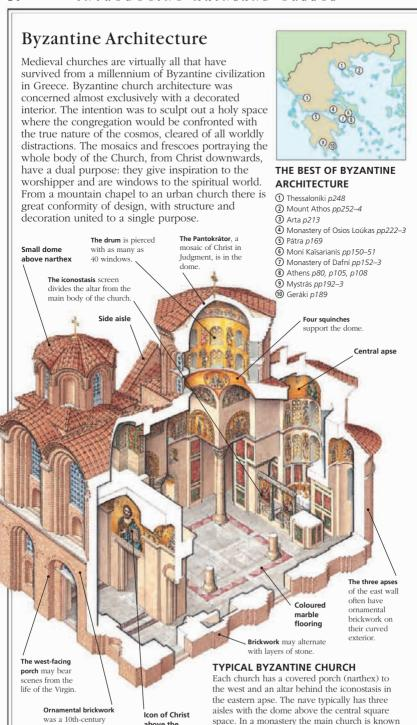
medicine and the law, many women run their own businesses. In the country, however, macho

attitudes persist and women often forgo the chance of a career for the sake of the house and children. New imported notions and attitudes have begun to creep in, especially in the larger cities, but generally tradition remains strong

and no amount of innovation or outside influence is likely to jeopardize the Greek way of life.



Wednesday market in Argos



above the

main door

as the katholikón.

Greek invention.

#### UNDERSTANDING FRESCOES IN A BYZANTINE CHURCH

The frescoes and mosaics in churches' interiors were organized according to a standard scheme. Symbolically, images descended from heaven (Christ Pantokrátor in the dome) to earth (the saints on the lowest level). The Virgin was shown in the semi-dome of the apse, with the fathers of the church below her



The apse is often bidden from public view by an elaborate iconostasis screen, through whose doors only the clergy are admitted. This apse is from Agios Stratigos in the Máni (see p199).

Upper register of saints

defined Orthodoxy in

the early centuries.



Sand-filled tray for votive candles



#### THE VIRGIN MARY

Icons of the Virgin Mary abound in every Orthodox church, where she is referred to as Panagía, the All Holy. Her exceptional status was confirmed in 431 when she was awarded the title Theotókos "Mother of God", in preference to just "Mother of Christ"



Eleoúsa, meaning "Our Lady of Tenderness", shows the Virgin Mary brushing cheeks with the Christ Child.



The Virgin seated on a throne, flanked by two archangels, is a depiction usually found in the eastern apse.



Odigitria, meaning the "Conductress", shows the Virgin indicating the Christ Child with her right arm.

# The Landscape of Mainland Greece

Greece is a land of rugged beauty. The narrow coastal belt is backed by cliffs in places while inland there are massive mountain ranges, gorges and cliffs, the haunt of eagles and vultures. The fantastic array of vegetation, including many species of spring wild flowers, is strongly influenced by the Mediterranean climate of long, hot and dry summers and mild, wet winters. Clearance of forests for agriculture and timber has

Common poppy

produced a mosaic of flower-rich fields and areas of shrubs. This shrubland habitat is of two kinds: the dense aromatic bushes of *maquis* and the sparser *phrygana* with lower and more compact plants. Although the country's millions of goats decrease the proportion with their

of goats destroy the vegetation with their constant grazing, one of the most romantic sights in Greece is that of flocks being herded through olive groves full of archaeological remains, as at Sparta in the




Hilly landscapes with stately cypress trees standing tall and dark against the steep slopes are closely associated with Greece's archaeological sites. These, including the Byzantine town of Mystrás above, are worth visiting for their wildlife alone and in particular the spring wild flowers that mix rare orchids with daisies, poppies and marigolds.

Olive trees harbour numerous birds and insects among their silvery-green foliage. **Spring flowers** such as poppies and irises have a brief but prolific season.



Abandoned areas of cultivation soon revert to the wild. Larks and pipits feed and nest here and, in spring, wild flowers and butterflies are abundant.

**Phrygana** often covers bare slopes and rocky outcrops




#### MAQUIS AND PHRYGANA

Maquis shrubland dominates the landscape in this view of Mycenae. It is a mixture of rockroses and aromatic herbs. The more barren phrygana, in the far distance, has clumps of spiny vetches.

Olive groves are found all over Greece at low altitudes; this one is at Argalasti in the Pilio. In spring, flowers grow in profusion in the shade of trees and attract a wealth of butterflies and beetles. Lizards bunt for insects in the twisted trunks that also provide nesting places for birds such as masked shrikes.

Wetland areas, such as the margins of Lake Stymfalía in the Peloponnese, are often used for farming. Usually fairly dry underfoot, they are rich in birds, amphibians and plants.



Areas of maquis provide ideal habitats for nesting birds such as warblers, serins and hoopoes.

Between the shrubs in open areas of maquis, orchids, tulips and other native flowers appear ir the spring.

## WILD FLOWERS OF GREECE

Greece is blessed with an extraordinary wealth of flowering plants. At least 6.000 species grow in the country. quite a few of them found nowhere else in the world. The floral richness is due in part to the country's diversity of habitats. ranging from wetlands. coastal plains and lowland maauis to snow-capped mountain tops. The growing period for many plants is winter, the dampest. coolest season, and the flowering periods run from March to early June, and again in September. Coastal areas of the Peloponnese are



The wild gladiolus has several varieties that are among the most showy spring flowere



perhaps the richest

in wild flowers

The tassel hyacinth is aptly named for its appearance. It grows on open ground and flowers in May.



Cytinus hypocistus is a parasite plant found growing close to the base of colourful cistus bushes (see below).



Sage-leaved cistus is widespread in maquis habitats. Its colourful flowers attract pollinating insects.

White asphodel is often seen growing on roadside verges in many parts of Greece. Tall spikes of white flowers appear from April to June.

#### **ORCHIDS**

One of the botanical highlights of a visit to Greece is the range of wild orchid species that can be found in bloom between late February and May. All have strangely shaped, and sometimes colourful, flowers whose purpose is to attract pollinating insects.



The four-spotted orchid has spots on the flower lip. A plant of open hillsides, it flowers in April.



The naked man orchid has a dense head of pale pinkish flowers and favours open woodland.



The Greek spider orchid looks more like a bumblebee than a spider. It is found in maquis in early spring.



# THE HISTORY OF GREECE

he history of Greece is that of a nation not of a land: the Greek idea of nationality is governed by language, religion. descent and customs not so much by location. Early Greek history is the story of internal struggles, from the Mycenaean and Minoan Alexander the Great, by cultures of the Bronze Age



the folk artist Theófilos

to the competing city-states that emerged in the 1st millennium BC.

After the defeat of the Greek army by Philip II of Macedon at Chaironeia in 338 BC. Greece soon became absorbed into Alexander the Great's new Asian empire. With the defeat of the Macedonians by the Romans in 168 BC, Greece became a province of Rome. As part of the Eastern Empire she was ruled from Constantinople and in the 11th century became a powerful element within the new. Orthodox Christian, Byzantine world.

After 1453, when Constantinople fell to the Ottomans, Greece disappeared altogether as a political entity. Eventually the realization that it was the

democracy of Classical Athens which had inspired so many revolutions abroad gave the Greeks themselves the courage to rebel and, in 1821, to fight the Greek War of Independence. In 1832 the Great Powers that dominated Europe established a protectorate over Greece which marked the end of

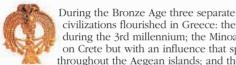
Ottoman rule Although Greece re-established itself as a sizeable state, the "Great Idea" - the ambition to re-create Byzantium - ended in a disastrous defeat by Turkey in 1922.

The instability of the ensuing years was followed by the dictatorship of Metaxás and then by the war years of 1940-48, during which half a million people were killed and one in ten was made homeless. The present boundaries of the Greek state have only existed since 1948, when Italy returned the Dodecanese. Now, as an established democracy and member of the European Union, Greece's fortunes seem to have come full circle after 2,000 years of foreign rule.



A map of Greece from the 1595 Atlas of Abraham Ortelius called Theatrum Orbis Terrarum

# Prehistoric Greece



civilizations flourished in Greece: the Cycladic. during the 3rd millennium: the Minoan, based on Crete but with an influence that spread throughout the Aegean islands: and the Mycenaean, which was based on the mainland Mycenaean gold brooch but spread to Crete in about 1450 BC when the Minoans went into decline. Both the Minoan

and Mycenaean cultures found their peak in the Palace periods of the 2nd millennium when they were dominated by a centralized religion and bureaucracy.



PREHISTORIC GREECE

Areas settled in the Bronze Age

Neolithic Head (3000 BC) This figure was found on Alónnisos in the Sporades. It probably represents a fertility goddess who was worshipped by farmers to ensure a good harvest. These figures indicate a certain stability in early communities.

The town is unwalled, showing that inhabitants did not fear attack.

# Cycladic Figurine

Marble statues such as this. produced in the Bronze Age from about 2800 to 2300 BC, bave been found in a number of tombs in the Cyclades.



Multistorey houses

# Minoan "Bathtub" Sarcophagus

This type of coffin, dating to 1400 BC, is found only in Minoan art. It was probably used for a high-status burial.

#### TIMELINE

7000 Neolithic farmers in northern Greece

3200 Beginnings of Bronze Age cultures in Cyclades and Crete 2000 Arrival of first Greek-speakers on mainland Greece

200,000 BC

5000 BC

4000 BC

3000 BC 2000 BC


200,000 Evidence of Palaeolithic civilization in northern Greece and Thessalv



"Frving Pan" vessel from Sýros (2500-2000 BC)

2800-2300 Kéros-Sýros culture flourishes in Cyclades

2000 Building of palaces begins in Crete, initiating First Palace period



Mycenaean Death Mask

# WHERE TO SEE PREHISTORIC GREECE

The Museum of Cycladic Art. in Athens (see pp 74-5) has Greece's leading collection of Cycladic figurines. The remains at Mycenae are extensive (bb178-80) and the museum at Náfolio (p182) displays finds from this and other Mycenaean sites, as does the National Archaeological Museum, Athens (pp68-71). Excavations at Nestor's Palace (p201) uncovered tablets written in Linear B script. These earliest examples of Greek language can be seen in the museum at nearby Chóra. together with frescoes and pottery from the palace.

# The inhabitants are on friendly terms with the visitors.

# Cyclopean Walls

Mycenaean citadels, such as this one at Tiryns, were encircled by walls of stone so large that later civilizations believed they had been built by giants. It is unclear whether the walls were used for defence or just to impress.



Oared sailing ships

## MINOAN SEA SCENE

The wall paintings on the island of Santoríni were preserved by the volcanic eruption at the end of the 16th century BC. This section shows ships departing from a coastal town. In contrast to the warlike Mycenaeans, Minoan art reflects a more stable community which dominated the Aegean through trade, not conquest.



century BC vase's decoration follows the shape of the pot. Restrained and symmetrical, it contrasts with relaxed Minoan prototypes.

#### 1750-1700

Start of Second Palace period and golden age of Minoan culture in Crete **1525** Volcanic eruption on Santoríni devastates the region

1600 BC

**1250–1200** Probable destruction of Troy, after abduction of Helen (see p54)

1450 Mycenaeans take over Knosós; use of Linear B script



## 1800 BC

1730 Destruction of Minoan palaces; end of First Palace period

**1600** Beginning of high period of Mycenaean prosperity and dominance

#### 1400 BC

Minoan figurine of a snake goddess, 1500 BC

#### 1200 BC

**1200** Collapse of Mycenaean culture

1370–50 Palace of Knosós on Crete destroyed for second time

# The Dark Ages and Archaic Period



Silver coin from Athens

After 1200 BC, Greece entered a period of darkness. There was widespread poverty, the population decreased and many skills were lost. A cultural revival in about 800 BC accompanied the emergence of the city-states across Greece and inspired new

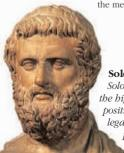
styles of warfare, art and politics. Greek colonies were established as far away as the Black Sea, present-day Syria, North Africa and the western Mediterranean. Greece was defined by where Greeks lived.



MEDITERRANEAN AREA, 479 BC

Areas of Greek influence


The double flute player kept the men marching in time.



Bronze greaves protected the legs.

**Solon** (640–558 BC) Solon was appointed to the highest magisterial position in Athens. His legal, economic and political reforms beralded democracy.





#### HOPLITE WARRIORS

The "Chigi" vase from Corinth, dating to about 750 BC, is one of the earliest clear depictions of the new style of warfare that evolved at that period. This required rigorously trained and heavily armed infantrymen called hoplites to fight in a massed formation or phalanx. The rise of the city-state may be linked to the spirit of equality felt by citizen hoplites fighting for their own community.

# TIMELINE





#### 900 Appearance of first

Geometric pottery


1100 BC

1000 BC

900 BC

1100 Migrations of different peoples throughout the Greek world

1000-850 Formation of the Homeric kingdoms



776 Traditional date for the first Olympic Games

675 Lykourgos initiates austere reforms in Sparta **600** First Doric columns built at Temple of Hera, Olympia



**490** Athenians defeat Persians at Marathon

800 BC

700 BC

**750–700** Homer records epic tales of the *Iliad* and *Odyssey* 

**770** Greeks start founding colonies in Italy, Egypt and elsewhere

Spartan votive figurine **546** Persians gain control over Ionian Greeks; Athens flourishes under the tyrant Peisistratos and his sons

**480** Athens destroyed by Persians who defeat Spartans at Thermopylae; Greek victory at Salamis

500 BC

630 Poetess Sappho writing in Lésvos **479** Persians annihilated at Plataiaí by Athenians, Spartans and allies

# Classical Greece

Trading

The Classical period has always been considered the high point of Greek civilization. Around 150 years of exceptional creativity in thinking, writing, theatre and the arts produced the great tragedians Aeschylus, Sophocles and Euripides as well as the great philosophical amphora thinkers Socrates. Plato and Aristotle. This was

also a time of warfare and bloodshed. however. The Peloponnesian War, which pitted the city-state of Athens and her allies against the citystate of Sparta and her allies, dominated the 5th century BC. In the 4th century Sparta, Athens and Thebes struggled for power, only to be ultimately defeated by Philip II of Macedon in 338 BC.



CLASSICAL GREECE, 440 BC

Athens and her allies

Sparta and her allies



Theatre used in **Pythian Games** 

Temple of Anollo

Siphnian Treasury



This detail is from a 4thcentury BC Greek painted vase from Cefalù in Sicily. Large parts of the island were inhabited by Greeks who were bound by a common culture. religion and language.



#### THE SANCTUARY OF DELPHI

The sanctuary (see pp228-9), shown in this 1894 reconstruction, reached the peak of its political influence in the 5th and 4th centuries BC. Of central importance was the Oracle of Apollo, whose utterances influenced the decisions of city-states such as Athens and Sparta. Rich gifts dedicated to the god were placed by the states in treasuries that lined the Sacred Way.

This great democratic leader built up the Greek navv and masterminded the extensive building programme in Athens between the 440s and 420s, including the Acropolis temples.

# TIMELINE

Detail of the Parthenon frieze

462 Ephialtes's reforms pave the way for radical democracy in Athens



450 BC

431-404 Peloponnesian War, ending with the fall of Athens and start of 33-year period of Spartan dominance c.424 Death of Herodotus. historian of the Persian Wars

475 BC


478 With the formation of the Delian League, Athens takes over leadership of Greek cities

451-429 Perikles rises to prominence in Athens and launches a lavish building programme

447 Construction of the Parthenon begins

Bust of Herodotus probably of Hellenistic origin





## Gold Oak Wreath from Vergina

By the mid-4th century BC, Philip II of Macedon dominated the Greek world through diplomacy and warfare. This wreath comes from his tomb.

# WHERE TO SEE CLASSICAL GREECE

Athens is dominated by the Acropolis and its religious buildings, including the Parthenon, erected as part of Perikles's mid 5th-century BC building programme (bb94-9). The Marmaria. just outside the sanctuary at Delphi, features the remains of the unique circular tholos (p230). In the Peloponnese, the town of Messene dates from 396 BC (p201): the best-preserved theatre is at Epidaurus (pp184-5). Philip II's tomb can be seen at Vergína in Macedonia (p242).



Stoa of the Athenians

Sacred Wav



Slave Boy (400 BC) Slaves were fundamental to the Greek economy and used for all types of work. Many slaves were foreign; this boot boy came from as far as Africa.



### Athena Lemnia

This Roman copy of a statue by Pheidias (c.490-c.430 BC), the sculptor-in-charge at the Acropolis, depicts the goddess protector of Athens in an ideal rather than realistic way, typical of the Classical style in art.



**387** Plato founds Academy in Athens



**337** Foundation of the League of Corinth legitimizes Philip II's control over the Greek city-states

**359** Philip II becomes King of Macedon

400 BC 375 BC 350 BC

**338** Greeks defeated by Philip II of Macedon at Battle of Chaironeia

**371** Sparta defeated by Thebes at Battle of Leuktra, heralding a decade of Theban dominance in the area

**336** Philip II is assassinated at Aigai and is succeeded by his son,
Alexander

399 Trial and execution of Socrates

# Hellenistic Greece

Alexander the Great of Macedon fulfilled his father Philip's plans for the conquest of the Persians. He went on to create a vast empire that extended to India in the east and Egypt in the south. The Hellenistic period

Alexander was extraordinary for the dispersal of the Great Greek language, religion and culture throughout the territories conquered

by Alexander. It lasted from after Alexander's death in 323 BC until the Romans began to dismantle his empire, early in the 2nd century BC. For Greece, Macedonian domination was replaced by that of Rome in AD 168.

> Pélla was the birthplace of Alexander and capital of Macedon.



Relief of Hero-Worship (c.200 BC) The worship of heroes after death was a feature of Greek religion. Alexander, however, was worshipped as a god in his lifetime.

Issus, in modern Turkey, was The Mausoleum of Halicarnassus was the site of Alexander's victory one of the Seven over the Persian army in 333 BC. Wonders of the BLACK SEA Ancient World

> Mausoleum of Halicarnassus

Alexander Defeats Darius III

This Pombeijan mosaic shows the Persian leader overwhelmed at Issus in 333 BC. Macedonian troops are shown carrying their highly effective long pikes.

## Terracotta Statue

This 2nd-century BC statue of two women gossiping is typical of a Hellenistic interest in private rather than public individuals



Ishtar Gate in Babylon

ASIA MINOR

Alexander died in Babylon in 323 BC.

ARABIA

Alexandria, founded by Alexander, replaced Athens as the centre of Greek culture.

# KFY

Alexander's route

Alexander's empire

Dependent regions

#### TIMELINE

333 Alexander the Great defeats the Persian king, Darius III, and declares himself king of Asia

> 323 Death of Alexander, and of Diogenes

301 Battle of Ipsus, between Alexander's rival successors, leads to the break-up of his empire into three kingdoms

268-261

Chremonidean War. ending with the capitulation of Athens to Macedon

300 BC

275 BC

250 BC

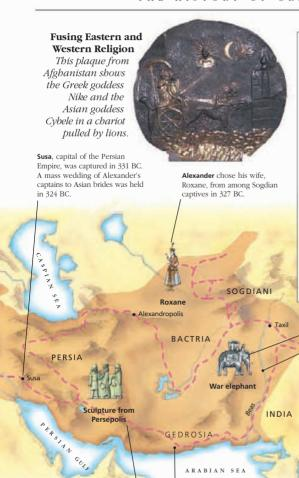
322 Death of Aristotle

331 Alexander founds Alexandria after conquering Egypt

325 BC

287–275 "Pyrrhic victory" of King Pyrros of Epirus who defeated the Romans in Italy but suffered heavy losses





# WHERE TO SEE HELLENISTIC GREECE

The royal palace at Pélla (b243), capital of Macedon and birthplace of Alexander, and the palace of Palatitsia (b242) are exceptional. Pélla has outstanding mosaics, one of which depicts Alexander. Goldwork and other finds are in the museum at Pélla and the Archaeological Museum at Thessaloníki (pp246–7). In Athens, the Stoa of Attalos (b90) in the Greek Agora was given by Attalos of Pergamon (ruled 159 to 138 BC). The Tower of the Winds (bb86-7) in the Roman Agora built by the Macedonian astronomer Andronikos Kyrrestes, incorporates a water clock.

Battle elephants were used against the Indian King Poros in 326 BC.

Alexander's army turned back at the River Beas.



### The Death of Archimedes

Archimedes was the leading Hellenistic scientist and mathematician. This mosaic from Renaissance Italy shows his murder in 212 BC by a Roman.

## **ALEXANDER THE GREAT'S EMPIRE**

In forming his empire Alexander covered huge distances. After defeating the Persians in Asia he moved to Egypt, then returned to Asia to pursue Darius, and then his murderers, into Bactria. In 326 BC his troops revolted in India and refused to go on. Alexander died in 323 BC in Babylon.

**227** Colossus of Rhodes destroyed by earthquake

The Persian religious centre of Persepolis, in modern Iran, fell to

Alexander in 330 BC.



**197** Romans defeat Philip V of Macedon and declare Greece liberated

Alexander's army suffered heavy

losses in the Gedrosia desert.

**146** Romans sack Corinth and Greece becomes a province of Rome

225 BC

200 BC

175 BC

150 BC

222 Macedon crushes Sparta 217 Peace of Náfpaktos: a call for the Greeks to settle their differences before "the cloud in the west" (Rome) settles over them



**168** Macedonians defeated by Romans at Pydna

Roman coin commemorating Roman victory over the Macedonians in 196 BC

# Roman Greece



Mark Antony

After the Romans gained final control of Greece, with the sack of Corinth in 146 BC. Greece became the cultural centre of the Roman Empire. The Roman nobility sent their sons to be educated in the schools of philosophy in Athens (see t) 57). The end of the Roman civil wars between leading Roman statesmen was played out on Greek soil, finishing in the Battle of

Actium in Thessalv in 31 BC. In AD 323 the Emperor Constantine founded the new eastern capital of Constantinople: the empire was later divided into the Greekspeaking East and the



ROMAN PROVINCES, AD 211

# Mithridates

Latin-speaking West.

In a bid to extend his territory, this ruler of Pontus on the Black Sea, led the resistance to Roman rule in 88 BC. He was forced to make peace three years later.



Rouleuterion



Notitia Dignitatum (AD 395) As part of the Roman Empire, Greece was split into several provinces. The proconsul of the province of Achaïa used this insignia.

Springs of Peirene, the source of water

## RECONSTRUCTION OF ROMAN CORINTH

Corinth (see pp162-6) was refounded and largely rebuilt by Julius Caesar in 46 BC, becoming the capital of the Roman province of Achaïa. The Romans built the forum, covered theatre and basilicas. St Paul visited the city in AD 50-51, working as a tent maker.

Baths of Eurycles

#### TIMELINE



49-31 BC Rome's civil wars end with the defeat of Mark Antony and Cleonatra at Actium in Greece

AD 49-54 St Paul preaches Christianity in Greece

AD 124-131 Emperor Hadrian oversees huge building programme in Athens

100 BC

AD

AD 100


86 BC Roman commander, Sulla captures Athens

46 BC Corinth refounded as Roman colony



AD 66-7 Emperor Nero tours Greece

preaching



**170** Pausanias completes guide to Greece for Roman travellers

**323** Constantine becomes sole emperor of Roman Empire and establishes his capital in Constantinople

**267** Goths pillage Athens

**395** Goths devastate Athens and Peloponnese

**390** Emperor Theodosius I makes Christianity state religion

AD 200

00 AD 300

Coin of the Roman Emperor Galerius



393 Olympic Games banned

**395** Death of Theodosius I; formal division of Roman Empire into Latin West and Byzantine East

# **Byzantine and Crusader Greece**



Byzantine court dress arm band

Under the Byzantine Empire, which at the end of the 4th century succeeded the old Eastern Roman Empire. Greece became Orthodox in religion and was split into administrative themes. When the capital. Constantinople, fell to the Crusaders in 1204 Greece was again divided, mostly between the Venetians and the Franks. Constantinople

and Mystrás were recovered by the Byzantine Greeks in 1261, but the Turks' capture of Constantinople

CONSTANTINOPLE

BYZANTINE GREECE IN THE 10TH CENTURY

in 1453 was a significant part of the demise of the Byzantine Empire. It left a legacy of hundreds of churches and a wealth of religious art.



Two-Headed Eagle The double-beaded eagle was an omnipresent symbol of the power of the Byzantine Empire in this era.

# GREAT LAVRA

Refectory

This monastery is the earliest (AD 963) and largest of the religious complexes on Mount Athos (see bb252-4). Many parts of it have been rebuilt, but its appearance remains essentially Byzantine. The monasteries became important centres of learning and religious art.



### Defence of Thessaloníki

The fall of Thessaloníki to the Saracens in AD 904 was a blow to the Byzantine Empire. Many towns in Greece were beavily fortified against attack from this time.

### TIMELINE

400

578-86 Avars and Slavs invade Greece



Gold solidus of the Byzantine Empress Irene, who ruled AD 797-802


800

529 Aristotle's and

Plato's schools of philosophy close as Christian culture supplants Classical thought 600

680 Bulgars cross Danube and establish empire in northern Greece 726 Iconoclasm introduced by Pope Leo III (abandoned in 843)

Parthenon becomes a cathedral





Frankish Chlemoútsi Castle 1081–1149

Normans invade Greek islands and mainland



1354 Ottoman Turks enter Europe via southern Italy and Greece

> **1390–1450** Turks gain power over much of mainland Greece

1000

Basil the Bulgar Slayer, Byzantine emperor (lived 956–1025)

1204 Crusaders sack Constantinople. Break-up of Byzantine Empire as result of occupation by Franks and Venetians 1210 Venetians win control over Crete

1200

**1261** Start of intellectual and artistic flowering of Mystrás; Constantinople re-occupied by Byzantines

1400

**1389** Venetians in control of much of Greece and the islands

### Venetian and Ottoman Greece



Venetian lion of St Mark

Following the Ottomans' momentous capture of Constantinople in 1453, and their conquest of almost all the remaining Greek territory by 1460, the Greek state effectively ceased to exist for the next 350. vears. Although the city became the capital of the vast Ottoman Empire, it

remained the principal centre of Greek population and the focus of Greek dreams of resurgence. The small Greek population of what today is modern Greece languished in an impoverished and underpopulated backwater, but even there rebellious bands of brigands and private militias were formed. The Ionian Islands. Crete and a few coastal enclaves were seized for long periods by the Venetians - an experience more

intrusive than the inefficient tolerance of the Ottomans, but one which left a rich cultural and



Cretan Painting

This 15th-century icon is typical of the style developed by Greek artists in the School of Crete, active until the Ottomans took Crete in 1669.



Battle of Lepanto (1571) The Christian fleet, under Don John of Austria, decisively defeated the Ottomans off Náfbaktos, halting their advance westwards (see p225).

### ARRIVAL OF TURKISH PRINCE CEM ON RHODES

Prince Cem, Ottoman rebel and son of Mehmet II. fled to Rhodes in 1481 and was welcomed by the Christian Knights of St John. In 1522, however, Rhodes fell to the Ottomans after a siege.



GREECE IN 1493

Areas occupied by Venetians

Areas occupied by Ottomans



### TIMELINE

1453 Mehmet II captures Constantinople which is renamed Istanbul and made capital of the Ottoman Empire

1503 Ottoman Turks win control of the Peloponnese apart from Monemvasía

1500

1550

1571 Venetian and Spanish fleet defeats Ottoman Turks at the Battle of Lepanto

**1460** Turks capture Mystrás

1456 Ottoman Turks occupy Athens

1522 The Knights of St John forced to cede Rhodes to the Ottomans

Cretan chain mail armour from the 16th century



### Shipping

Greek merchants traded throughout the Ottoman Empire. By 1800 there were merchant colonies in Constantinople and as far afield as London and Odessa. This 19th-century embroidery shows the Turkish influence on Greek decorative arts

### embroid Turkish Greek de The Knights of St John defied



The Knights supported Turkish rebel, Prince Cem

### WHERE TO SEE VENETIAN AND OTTOMAN ARCHITECTURE

Náfolio (bb182-3) contains many examples of the Venetian presence, especially the Naval Warehouse (now a museum) and the Palamídi fortress (p183). Following a pattern familiar throughout the Balkan states enormous efforts were made after Independence to remove or disquise all Ottoman buildings. However, in Athens there are small but well-preserved Ottoman quarters in the Pláka district, and the Tzistarákis Mosque (now the Ceramics Museum. the the transfer of the transf White Tower in Thessaloníki (b244) was built by the Turks in the 15th century. In Kavála (p255), there is an aqueduct built in the reign of Suleiman the Magnificent, and in Ioánnina (p210) the Aslan Pasha Mosque.



the Turks until 1522



### Dinner at a Greek House in 1801

Nearly four centuries of Ottoman rule profoundly affected Greek culture, ethnic composition and patterns of everyday life. Greek cuisine incorporates Turkish dishes still found thoughout the old Ottoman Empire.

1687 Parthenon seriously damaged during Venetian artillery attack on Turkish magazine

1715 Turks reconquer the Peloponnese



1814 Britain gains possession of Ionian Islands

1800

artillery attack on Turkish magazine

> 1684 Venetians reconquer the Peloponnese

Parthenon blown up 1750 1778 Ali Pasha becomes Vizier of Ioánnina and establishes powerful state

in Albania and northern Greece

1801 Frieze on Parthenon removed by Lord Elgin

**1814** Foundation of *Filikí Etaireía*, Greek liberation movement

# The Making of Modern Greece



Flag with the symbols of the Filikí Ftaireía

The Greek War of Independence marked the overthrow of the Ottomans and the start of the "Great Idea" an ambitious project to bring all Greek people under one flag (énosis). The plans for expansion were initially successful, and during the 19th century the Greeks succeeded in doubling their national territory and reasserting Greek

sovereignty over many of the islands. However, an attempt to take Asia Minor by force after World War I ended in disaster. In 1922 millions of Greeks were expelled from Smyrna in Turkish Anatolia, ending

thousands of vears of Greek presence in Asia Minor

### Massacre at Chios

This detail of Delacroix's shocking painting Scènes de Massacres de Scio shows the events of 1822, when Turks took savage revenge for an earlier killing of Muslims.



Weapons were family heirlooms or donated by philhellenes.



THE EMERGING GREEK STATE

Greece in 1832

Areas gained 1832-1923

Klephts (mountain brigands) were the basis of the Independence movement.





REBEXAR RIPLE REBERE

was the site of the Declaration of the Constitution in 1843. It was built as the Royal Palace for Greece's first monarch, King Otto, during the 1830s.

### TIMELINE

1824 The poet Lord Byron dies of a fever at Mesolóngi

1831 President Kapodístrias assassinated

1832 Great Powers establish protectorate over Greece and appoint Otto, Bavarian prince, as king

1834 Athens replaces Náfplio as capital 1840

German archaeologist Heinrich Schliemann

1860

1828 Ioánnis Kapodístrias **1827** Battle becomes first president of of Navarino Greece

1821 Greek flag of independence raised on 25 March; Greeks massacre Turks at Tripolitsá in Morea



1862 Revolution drives King Otto from Greece

1864 New constitution makes Greece a 'crowned democracy"; Greek Orthodoxy made the state religion 1874 Heinrich Schliemann begins excavation of Mycenae

1870




### Life in Athens

By 1836 urban Greeks still wore a mixture of Greek traditional and Western dress. The Ottoman legacy bad not totally disappeared and is visible in the fez worn by men.

### FLAG RAISING OF 1821 REVOLUTION

In 1821, the Greek secret society *Filikí Etaireía* was behind a revolt by Greek officers which led to anti-Turk uprisings throughout the Peloponnese. Tradition credits Archbishop Germanós of Pátra with raising the rebel flag near Kalávryta (see p168) on 25 March.



# WHERE TO SEE 19TH-

Independence was proclaimed at the Moní Agías Lávras, near Kalávryta (p168). Lord Byron died at Mesolóngi (p225). Ioánnis Kapodístrias was assassinated at the church of Agios Spyridon in Náfplio (p182). Pylos is the site of the battle of Navaríno (p200).



# Corinth Canal This spectacular link between the Aegean and Ionian seas opened in 1893 (see p167).



# Elefthérios Venizélos

This great Cretan politician and advocate of liberal democracy doubled Greek territory during the Balkan Wars (1912–13) and joined the Allies in World War I.

1893 Opening of Corinth Canal

1890

1896 First Olympics of modern era, held in Athens

1908 Crete united with Greece

1900

1917 King Constantine resigns; Greece joins World War I

1919 Greece launches offensive in Asia Minor

1922 Turkish burning of Smyrna signals end of the "Great Idea"

1920

Spyridon Loúis, marathon winner at the first modern Olympics

1880

1899 Arthur Evans begins excavations

at Knosós

1912–13 Greece extends its borders during the Balkan Wars 1920 Treaty of Sèvres gives Greece huge gains in territory

1923 Population exchange agreed between Greece and Turkey at Treaty of Lausanne. Greece loses previous gains


1910

# Twentieth-Century Greece

The years after the 1922 defeat by Turkey were terrible ones for Greek people. The influx of refugees contributed to the political instability of the interwar years. The dictatorship of Metaxás was followed by invasion in 1940, then Italian, German and Bulgarian occupation and, finally, Civil War between 1946 and 1949, with its legacy of division. After experiencing the Cyprus problem of the 1950s and the military dictatorship of 1967 to 1974, Greece is now an established democracy and a member of the European Economic and Monetary Union.



1947 Internationally acclaimed Greek artist, Giánnis Tsaroúchis, holds his first exhibition of set designs, in the Romvos Gallery, Athens



1933 Death of Greek poet Constantine (C P) Cavafy

Government institutes "White Terror" against

**1945** Níkos Kazantzákis publishes *Zorba the Greek*, later made into a film





1967 Right-wing colonels form Junta, forcing King Constantine into exile

1925

1935

**1939** Greece

1945

1955

1965

declares neutrality at start of World War II

**1932** Aristotle Onassis purchases six freight ships, the start of his shipping empire

1925 Mános Chatzidákis, who wrote music for the film Never on Sunday, is born




1940 Italy invades Greece Greek soldiers defend northern Greece. Greece enters World War II

1951 Greece enters NATO 1955 Greek Cypriots start campaign of violence in Cyprus against British rule

1948 Dodecanese becomes part of Greece le Geórgios
Papandréou's
centre-left
government
voted into
power

1963



**1946–9** Civil War between Greek government and the Communists who take to the mountains

**1944** Churchill visits Athens to show his support for Greek government against Communist Resistance 1960 Cyprus declared independent 1981 Melína Merkoúri appoint-ed Minister of Culture Start of campaign to restore Flgin Marbles to Greece





**1973** University students in Athens rebel against dictatorship and are crushed by military forces Start of decline in power of dictatorship

1974

Cyprus is

invasion

partitioned

after Turkish



visitors to Greece; tourism continues to expand

1994 Because of the

choking smog (néfos) traffic restrictions

> 1998 Karamanlís leaves office and Stefanopoulos succeeds him

The Greek Parliament ratifies the EU constitution

1975 1985 1995 1995 2005 2005 2015 2015

1975 1975 Death of Aristotle Onassis

1990 New Democracy voted into power; Konstantínos Karamanlís becomes

1985

1974 Fall of Junta; Konstantinos Karamanlís elected Prime Minister

President 1981 Andréas

Papandréou's left-wing PASOK party forms first Greek Socialist government



1994 European leaders meet in Corfu under Greek presidency of the EU

2002

Euro becomes sole legal currency

> 2003 Greek presidency of FU (Jan-Jun)

1997 Athens is awarded the 2004 Olympics 2009

Left-wing PASOK party voted into Power; George Papandréou becomes Prime Minister

2007

Wildfires in Peloponnese cause the death of more than 70 people

2004

Athens hosts the Olympic Games



**1973** Greek bishops give their blessing to the short-lived presidency of Colonel Papadópoulos



# ATHENS AND MAINLAND GREECE THROUGH THE YEAR

redominantly rural, Greece is deeply attached to its locally produced food and wine, and chapels dotting the countryside serve as the focus for culinary, as well as religious, celebrations. Festivals of the Orthodox Church are deeply identified with Greekness, no more so than on 25 March, a date which



May Day wild

commemorates both the Feast of the Annunciation and the start of the Independence uprising in 1821. Summer festivals are celebrated widely in rural villages, and expatriate Greeks return from across the globe. Organized arts events

are a more recent phenomenon, paralleling the rise of tourism.

### SPRING

Spring is a glorious time in Greece. The lowland landscape, parched for much of the year, luxuriates in a carpet of green, and wild flowers abound. But the

nowers abound. But the

25 March, Independence Day

weather does not stabilize until late spring, with rainy or blustery days common in March and April. Artichokes ripen in March, and May sees the first strawberries. The fishing season lasts to the end of May, overlapping with the start of the tourist season. Spring festivities focus on Easter.

### MARCH

Apókries, Carnival Sunday (first Sun before Lent). Carnivals take place for three weeks leading up to this climax of pre-Lenten festivities. There are parades and costume balls in many large cities, and the port of Pátra (see p169) hosts one of the most exuberant celebrations. **Katharí Deftéra**, Clean Monday (immediately after "Cheese Sunday" – seven Sundays before Easter). Kites are flown in the countryside.

Independence Day and Evangelismós (25 Mar). A national holiday, with parades and dances nationwide celebrating the 1821 revolt against the Ottoman Empire. The religious festival, one of the most important for the Orthodox Church, marks the Angel Gabriel's announcement to the Virgin Mary that she was to become the Holy Mother.

### CELEBRATING FASTER IN GREECE

Greek Orthodox Easter can fall up to three weeks either side of Western Easter. It is the most important religious festival in Greece and Holy Week is a time for Greek families to reunite. It is also a good time to visit Greece, to see the processions and church services and to sample the Easter food. The ceremony

and symbolism is a direct link with Greece's Byzantine past, as well as with earlier and more primitive beliefs. The festivities reach a climax at midnight on Easter Saturday. As priests intone "Christ is risen", fireworks are lit, the explosions ushering in a Sunday devoted to feasting, music and dance. Smaller, more isolated towns, such as Andrítsaina and Koróni in the Peloponnese, and Polýgyros (the capital of Chalkidikí), are particularly

worth visiting during Holy

Week for the Friday and

Saturday night services.



Christ's bier, decorated with flowers and containing His effigy, is carried in solemn procession through the streets at dusk on Good Friday.



Candle lighting takes place at the end of the Easter Saturday mass. In pitch darkness, a single flame is used to light the candles beld by worshippers.





Banners raised during a workers' May Day rally in Athens

### ΔPRII

Megáli Evdomáda, Holy Week (Apr or May), including Kyriakí ton Vaíon (Palm Sunday), Megáli Pémpti (Maundy Thursday), Megáli Paraskeví (Good Friday), Megálo Sávvato (Easter Saturday), and the most important date in the Orthodox calendar, Páscha (Easter Sunday).

Agios Geórgios, St George's Day (23 Apr). One of the most important feast days in the Orthodox calendar, commemorating the patron saint of shepherds, and traditionally marking the start of the grazing season. Celebrations are nationwide, and are particularly festive at Aráchova, near Delphi (see p.221).

### MAY

Protomagiá, May Day, (1 May). Also known as Labour Day, this is given over to a national holiday. Traditionally, families go to the countryside and pick wild flowers, which are made.



Firewalkers in a Macedonian village, 21 May

into wreaths with garlic. These are then hung on doors, balconies, fishing boats and even car bonnets to ward off evil. In major towns and cities across the country, there are also parades and workers' rallies to mark Labour Day, usually led by the Communist Party.

Agios Konstantínos kai Agía Eléni (21 May). A celebration throughout Greece for Constantine and his mother, Helen, the first Orthodox Byzantine rulers (see p37). Firewalking ceremonies may be seen in some Macedonian villages. Análiosi. Ascension

(40 days after Easter; usually late May). This is another important religious feast day.



The procession of candles in the very early bours of Easter Day, here at Lykavittós Hill in Athens, celebrates Christ's resurrection.







Lamb roasting is traditionally done in the open air on giant spits over charcoal, for lunch on Easter Sunday. The first retsina wine from the previous year's barvest is opened. After lunch young and old join bands to dance, Greek-style.

#### SUMMER

Warm days in early June signal the first sea-baths for Greeks (traditionally after Análipsi, Ascension Day). The peak tourist season begins, and continues until late August: after mid-July it can be difficult to find hotel vacancies in the more popular resorts. June sees the arrival of cherries, plums and apricots, and honey can start to be collected from hives. The last green leaf vegetables are soon totally replaced by tomatoes, melons and cucumbers. By July much of the Aegean is buffeted by the notorious meltémi, a highpressure northerly wind. which - though more severe on the islands - can be felt along the mainland coast

Various cultural festivals programmed with an eye on the tourist audience, but no less impressive for that – are hosted in major cities and resorts. Outdoor cinemas are also well attended (see p119). Urban Greeks retreat to mountain villages, often the venues for musical and religious fairs.



**Pentikostí**, Pentecost or Whit Sunday (seven weeks after Orthodox Easter). This impor-



Beehives for summer honey production, near Mount Parnassus

tant Orthodox feast day is celebrated throughout Greece. **Agiou Pnéwmatos**, Feast of the Holy Spirit or Whit Monday (*the following day*). A national holiday.

Athens Festival (mid-Jun to mid-Sep). A cultural festival encompassing a mix of modern and ancient theatre, ballet, opera, classical music and jazz. It takes place at various venues, including

the Herodes Atticus
Theatre (see p119)
and the Lykavittós
Theatre (see p72).
The Herodes
Atticus Theatre, on
the slopes of the
Acropolis, hosts
Consecrated
performances of

ancient tragedies, con-

certs by international

orchestras and ballet.
The Lykavittós Theatre,
spectacularly situated on
Lykavittós Hill, with extensive views across Athens,
hosts performances of modern
music – jazz and folk – as

well as drama and dance Epidaurus Festival (Jun-Aug). Affiliated to the Athens Festival, though sited 150 km (90 miles) from the capital at the Epidaurus Theatre (see p184) in the Peloponnese, this festival includes open-air performances of Classical drama Agios Ioánnis. St Iohn's Day (24 Jun). A day celebrated throughout Greece commemorating the birth of St John the Baptist. However, it is on the evening of the 23rd that bonfires are lit in most areas, and May wreaths consigned to the flames. Older children jump over the fires. This is an equivalent celebration to midsummer's eve Agioi Apóstoloi Pétros kai Pávlos. Saints Peter and

Paul (29 Jun). A widely celebrated name day for

Pétros and Pávlos.

#### JULY

Agía Marína (17 Jul). This day is widely celebrated in rural areas, with feasts to honour the saint, an important protector of crops. Ioánnina's Cultural Summer (through Jul and Aug). A wide range of music, arts and cultural events. Profítis Ilías, the Prophet Elijah (18-20 Iul). Widely celebrated at hill-top shrines, the best known being Mount Taÿgetos, near the town of Spárti. Name day for Ilías. Agía Paraskeví (26 Jul). There are many big village festivals on this day, but it is particularly celebrated in the Epirus region.



bread, baked

for festivals

Herodes Atticus Theatre

Agios Panteleímon (27 Iul). As a doctor-saint, he is celebrated as the patron of many hospitals, and as a popular rural saint he is celebrated in the countryside. Name day for Pantelis and Panteleimon

### AUGUST

### Metamórfosi.

Transfiguration of Christ (6 Aug). For the Orthodox church this is an important feast day. Name day for Sotíris and Sotiría. Koímisis tis Theotókou



Strings of tomatoes hanging out to dry in the autumn sunshine

Assumption of the Virgin Mary (15 Aug). A national holiday, and an important and widely celebrated feast day. This is traditionally a day when Greeks return to celebrate in their home villages. It is also a name day for Mary, María,

Pános and Panagiótis. Pátra Summer Festival (Aug-Sep). This festival offers events such as Classical drama and art exhibitions as well as music concerts in the Roman theatre

Vlachopanagía (19 Aug). This is a day of celebration in many Vlach villages located in the mountainous Epirus region. Girl in national dress

Apotomí Kefalís Inánnou Prodrómou beheading of John

the Baptist (29 Aug). The occasion for festivals at the many country chapels that bear his name

### AUTUMN

for 15 August

festivities

By september most village festivals have finished. The sea is at its warmest for swimming and, though the crowds have gone, most facilities are still available There is a second, minor blooming of wild flowers, and the fine, still days of October are known as the "little summer of St Dimítrios", randomly punctuated by stormy weather. Grapes, and the fat peaches germádes, are virtually the only fruit to ripen since the figs of August, and strings of onions, garlic and tomatoes are hung up to dry for the winter. The hills echo with the sound of the September quail shoot and dragnet fishing resumes.

### SEPTEMBER

Génnisis tis Theotókou, birth of the Virgin Mary (8 Sep). An important religious feast day in the calendar of the Orthodox church

Ynsosis tou Timíou Stavroú Exaltation of the True Cross (14 Seb). This is an important Orthodox feast day, and, although it is almost autumn. it is regarded as the last of Greece's major outdoor summer festivals.

#### OCTOBER

Agios Dimítrios (26 Oct) This marks the end of the grazing season, when sheep are brought down from the hills Celebrations for Dimítrios are particularly lively in Thessaloníki, where he is the patron saint. Name day for Dimítris and Dímitra.

Ochi Day (28 Oct). A national holiday, with patriotic parades in cities and plenty

of dancing. It commemorates the Greek reply to the 1940 ultimatum from Mussolini calling for Greek surrender: an emphatic no (óchi).



### NOVEMBER

Ton Taxiarchón Archangélou Michaïl kai Gavriíl (8 Nov). Ceremonies at the many

rural monasteries and churches named after Archangels Gabriel and Michael. It is also name day for Michális and Gavriíl. Eisódia tis Theotókou.

Presentation of the Virgin in the Temple (21 Nov). An important feast day in the Orthodox calendar, celebrated throughout Greece.

Agios Andréas, St Andrew's Day (30 Nov), Pátra. A long liturgy is recited for Pátra's patron saint in the opulent cathedral named after him



Celebrating the Assumption of the Virgin Mary, 15 August



View over a snow-covered Herodes Atticus Theatre, Athens

### WINTER

Many mountain villages assume a ghostly aspect in winter, with their seasonal inhabitants returned to the cities. Deep snow accumulates at higher altitudes and skiing can begin: elsewhere, rain falls several days of the week. Fishing is in full swing, and at the markets kiwi fruits and exotic greens abound. Cheese shops display a full range of goat and sheep products, and olives are pressed for oil. The major festivals cluster to either side of the solstice. New Year and Epiphany are the most fervently celebrated festivals during winter.

### **DECEMBER**

**Agios Nikólaos**, St Nicholas's Day *(6 Dec)*. The patron saint of seafarers, travellers, children and orphans is



Women playing cards on Gynaikokratía day, Thrace

celebrated at seaside churches. Name day for

Nikólaos and Nikolétta.

Christoúgenna, Christmas (25 Dec). A national holiday and, though less significant than Easter, it still constitutes an important religious feast day.

Sýnaxis tis Theotókou, meeting of the Virgin's entourage (26 Dec). A

Branch of religious celebration

and national holiday.

### JANUARY

Agios Vasíleios, also known as *Protochroniá*, or New Year (1 Jan). A national holiday. Gifts are exchanged on this day and the traditional new year greeting is *Kali Chroniá*. Theofánia, or Epiphany (6 Jan). A national holiday and an important feast day. Blessing of the waters ceremonies take place by rivers and coastal locations throughout Greece. Youths dive to recover a cross that is thrown into the water by a priest.

### PUBLIC HOLIDAYS

Agios Vasíleios (1 Ian)

Independence Day (25 Mar)

Protomagiá (1 May)

Megáli Paraskeví (Good Friday)

Páscha (Easter Sunday)

**Deftéra tou Páscha** (Easter Monday)


Christoúgenna (25 Dec) Sýnaxis tis Theotókou

(26 Dec)

**Gynaikokratía** (8 Jan), Thrace. Matriarchy is celebrated by women and men swapping roles for the day in some villages of Thrace.

### **FEBRUARY**

**Ypapantí**, Candlemas (*2 Feb*). An Orthodox feast day all over Greece, at a quiet time, prior to pre-Lenten carnivals.



Diving for a cross at a blessing of the waters ceremony, 6 January

#### NAME DAYS

Most Greeks do not celebrate birthdays past the age of about 12. Instead they celebrate their name day, or *giorti*, the day of the saint after whom they were named when baptized. Children are usually named after their grandparents, though in recent years it has become fashionable to give children names deriving from Greece's history and mythology. When someone celebrates their name day you may be told, *Giortázo simera* (I'm celebrating today), to which the traditional reply is *Chrónia pollá* (many years). Friends tend to drop in, bearing small gifts, and are given cakes and sweet liqueurs in return.

### The Climate of Mainland Greece



Summer visitors

The mainland climate varies most between the coastal lowlands and the mountainous inland regions. The mountains of western Greece and the Peloponnese get heavy snow in winter, rain during autumn and spring, and hot days in summer. The Ionian coast has


milder temperatures, but is the wettest part of Greece. In Macedonia and Thrace rainfall is spread more evenly across the year, with the North Aegean exerting a moderating influence on coastal temperatures. Around Athens, temperatures are hot in summer and rarely drop below freezing in winter, when rainfall is at its greatest.

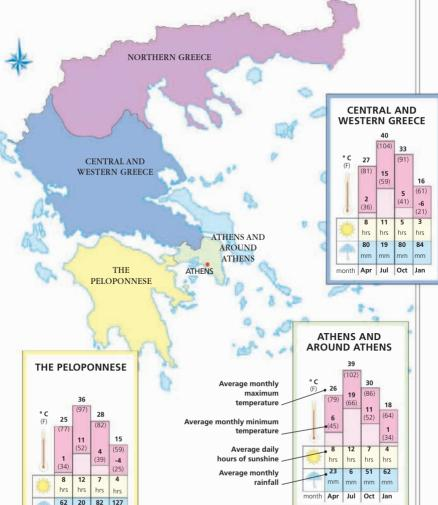
mm mm

Jan

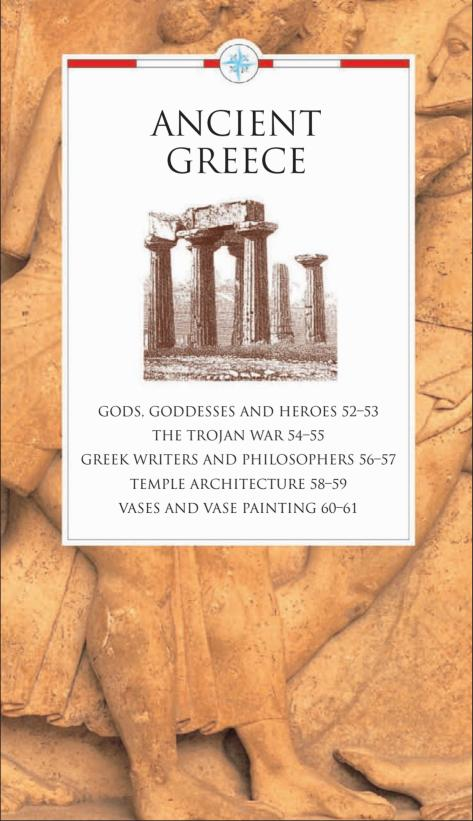
Apr Jul Oct

month









# Gods, Goddesses and Heroes

The Greek myths that tell the stories of the gods. goddesses and heroes date back to the Bronze Age when they were told aloud by poets. They were first written down in the early 6th century BC and have lived on in Western literature. Myths were closely bound up with Greek religion and gave meaning to the unpredictable workings of the natural world. They tell the story of the creation and the "golden age" of gods and mortals, as well as the age of semi-mythical heroes, such as Theseus and Herakles, whose exploits were an inspiration to ordinary men. The gods and goddesses were affected by human desires and failings and were part of a divine family presided over by Zeus. He had many offspring, both legitimate and illegitimate, each with a mythical role.



Hades and Persephone were king and queen of the Underworld (land of the dead). Persephone was abducted from her mother Demeter, goddess of the harvest, by Hades. She was then only permitted to return to her mother for three months each year.



Poseidon, one of Zeus's brothers, was given control of the seas. The trident is his symbol of power, and he married the sea-goddess Amphitrite, to whom he was not entirely faithful. This statue is from the National Archaeological Museum in Athens (see pp68–71).



Eris was the goddess

of strife

Clymene, a nymph and daughter of Helios, was mother of Prometheus, creator of mankind.

Hera, sister and wife of Zeus, was famous for her jealousy.

Athena was born from Zeus's head in full armour

Paris was asked to award the golden apple to the most beautiful goddess.


Paris's dog helped him herd cattle on Mount Ida where the prince grew up.

Dionysos, god of revelry and wine, was born from Zeus's thigh. In this 6th-century BC cup painted by Exekias be reclines in a ship whose mast has become a vine



### A DIVINE DISPUTE

This vase painting shows the gods on Mount Ida, near Troy. Hera, Athena and Aphrodite, quarrelling over who was the most beautiful, were brought by Hermes to hear the judgment of a young herdsman, the Trojan prince, Paris. In choosing Aphrodite, he was rewarded with the love of Helen, the most beautiful woman in the world. Paris abducted her from her husband Menelaos, King of Sparta, and thus the Trojan War began (see ph54–5).



Apollo, son of Zeus and brother of Artemis, was god of bealing, plague and also music. Here be is depicted bolding a lyre. He was also famous for bis dazzling beauty.

### THE LABOURS OF HERAKLES

Herakles (Hercules to the Romans) was the greatest of the Greek heroes, and the son of Zeus and Alkmene, a mortal woman. With superhuman strength he achieved success, and immortality, against seemingly impossible odds in the "Twelve Labours" set by Eurystheus, King of Mycenae. For his first task he killed the Nemean lion and wore its hide ever after



Killing the Lernaean hydra was the second labour of Herakles. The many beads of this venomous monster, raised by Hera, grew back as soon as they were chopped off. As in all his tasks, Herakles was helped by Albena.

The huge boar that ravaged Mount Erymanthus was captured next. Herakles brought it back alive to King Eurystheus who was so terrified that he bid in a storage jar.



Destroying the Stymfalian birds was the sixth labour. Herakles rid Lake Stymfalia of these man-eating birds, which had brass beaks, by stoning them with a sling, having first frightened them off with a pair of bronze castanets.

# The Trojan War



Aiax carrying the body of the dead Achilles

The story of the Trojan War, first narrated in the *Iliad*. Homer's 8thcentury BC epic poem, tells how the Greeks sought to avenge the capture of Helen wife of Menelaos, King of Sparta, by the Trojan prince, Paris, The Roman writer Virgil takes up the story in the Aeneid, where he tells of the sack of

Troy and the founding of Rome. Archaeological evidence of the remains of a city identified with ancient Troy in modern Turkey suggests that the myth may have a basis in fact. Many of the ancient sites in the Peloponnese, such as Mycenae and Pylos, are thought to be the cities of some of the heroes of the Trojan War.

# GATHERING OF THE HEROES

When Paris (see p52) carries Helen back to Troy her husband King Menelaos summons an army of Greek kings and heroes to avenge this crime. His brother, King Agamemnon of Mycenae, leads the force: its ranks include young Achilles. destined to die at Troy.

At Aulis their departure is delayed by a contrary wind. Only the sacrifice to Artemis of Iphigéneia, the voungest of Agamemnon's daughters. allows the fleet to depart.

### FIGHTING AT TROY

The Iliad opens with the Greek army outside Troy, maintaining a siege that has already been in progress for nine years. Tired of fighthoping for a decisive victory. the Greek camp is torn apart by the fury of Achilles over Agamemnon's removal of his slave girl Briseis. The hero takes to his tent and refuses adamantly to fight

Deprived of their greatest warrior, the Greeks are driven back by the Trojans. In desperation, Patroklos persuades his friend Achilles to let

him borrow his armour Achilles agrees and Patroklos leads the Myrmidons. Achilles's troops. into battle. The tide is turned. but Patroklos is killed in the fighting by Hector, son of King Priam of

Troy, who mistakes him for Achilles, Filled with remorse at the news of his friend's death. Achilles returns to battle, finds Hector, and kills



King Priam begging Achilles for the body of his son

Achilles binding up the battle wounds of his friend Patroklos

### PATROKLOS AVENGED


Refusing Hector's dying wish to allow his body to be ransomed. Achilles instead hitches it up to his chariot by the ankles and drags it round the walls of Troy, then takes it back to the Greek camp. In contrast Patroklos is given the most elaborate funeral possible with a huge pyre, sacrifices of animals and Trojan prisoners and funeral games. Still unsatisfied, for 12 days Achilles

> drags the cornse of Hector around Patroklos's funeral mound until the gods are forced to intervene over his callous behaviour

### PRIAM VISITS ACHILLES

On the instructions of Zeus, Priam sets off for the Greek camp holding a ransom for the body of his dead son. With the help of the god Hermes he reaches Achilles's tent undetected. Entering, he pleads with Achilles to think of his own father and to show mercy. Achilles relents and allows Hector to be taken back to Troy for a funeral and burial.

Although the Greek heroes were greater than mortals, they were portrayed as fallible beings with human emotions who had to face universal moral dilemmas



Greeks and Trojans, in bronze armour, locked in combat

# ACHILLES KILLS THE AMAZON QUEEN

Penthesileia was the Queen of the Amazons, a tribe of warlike women reputed to cut off their right breasts to make it easier to wield their weapons. They come to the support of the Trojans. In the battle. Achilles finds himself face to face with Penthesileia and deals her a fatal blow One version of the story has it that as their eves meet at the moment of her death. they fall in love. The Greek idea of love and death would be explored 2,000 vears later by the psychologists Jung and Freud.



Achilles killing the Amazon
Oueen Penthesileia in battle

# THE WOODEN HORSE OF TROY

As was foretold, Achilles is killed at Troy by an arrow in his heel from Paris's bow. With this weakening of their military strength, the Greeks resort to guile.

Before sailing away, they build a great wooden horse, in which they conceal some of their best fighters. The rumour is put out that this is a gift to the goddess Athena and that if the horse enters Troy, the city can never be taken. After some doubts, but swayed by supernatural omens, the Trojans drag the horse inside the walls. That night, the Greeks sail back, the soldiers creep out of the horse and Troy is put to the torch. Priam, with many others, is murdered. Among



An early image of the Horse of Troy, from a 7th-century BC clay vase

the Trojan survivors is Aeneas who escapes to Italy and founds the race of Romans: a second Troy. The next part of the story (the *Odyssey*) tells of the heroes' adventures on their way home to Greece.

### **DEATH OF AGAMEMNON**

Klytemnestra, the wife of Agamemnon, had ruled Mycenae in the ten years that he had been away fighting in Troy. She was accompanied by Aigisthos, her lover. Intent on vengeance for the death of her daughter Iphigéneia. Klytemnestra receives her husband with a triumphal welcome and then brutally murders him, with the help of Aigisthos, Agamemnon's fate was a result of a curse laid on his father Atreus which was finally expiated by the murder of both Klytemnestra and Aigisthos by her son Orestes and daughter Elektra. In these myths, the will of the gods shapes and overrides that of heroes and mortals.

# GREEK MYTHS IN WESTERN ART

From the Renaissance onwards, the Greek myths have been a powerful inspiration for artists and sculptors. Kings and queens have had themselves portrayed as gods and goddesses with their symbolic attributes of love or war. Myths have also been an inspiration for artists to paint the nude or Classically draped figure. This was true of the 19th-century artist Lord Leighton, whose depiction of the human body reflects the Classical ideals of beauty. His tragic figure of Elektra is shown here.

Elektra mourning the death of her father Agamemnon at his tomb



# Greek Writers and Philosophers



Playwrights Aristophanes and Sophocles

The literature of Greece began with long epic poems, accounts of war and adventure, which established the relationship of the ancient Greeks to their gods. The tragedy and comedy, history and philosophical dialogues of the 5th and 4th centuries BC became the basis of Western literary culture. Much of our knowledge of the Greek world is

derived from Greek literature. Pausanias's *Guide to Greece*, written in the Roman period and used by Roman tourists, is a key to the physical remains.



Hesiod with the nine Muses who inspired his poetry

### **EPIC POETRY**

the same poet,

nothing reliable

Homer, of

whose life

As far back as the 2nd millennium BC, before even the building of the Mycenaean palaces, poets were reciting the stories of the Greek heroes and gods. Passed on from generation to generation, these poems, called rhapsodes, were never written down but were changed and embellished by successive poets. The oral tradition culminated in the Iliad and Odyssey (see pp54-5), composed around 700 BC. Both works are traditionally ascribed to

is known. Hesiod, whose most famous poems include the *Theogony*, a history of the gods, and the *Works and Days*, on how to live an honest life, also lived around 700 BC. Unlike Homer, Hesiod is thought to have written down his poems, although there is no firm evidence available to support this theory.

### PASSIONATE POETRY

For private occasions, and particularly to entertain guests at the cultivated drinking parties known as symbosia, shorter poetic forms were developed. These poems were often full of passion, whether love or hatred, and could be personal or, often, highly political. Much of this poetry, by writers such as Archilochus. Alcaeus, Alcman, Hipponax and Sappho, survives only in quotations by later writers or on scraps of papyrus that have been preserved by chance from private libraries in Hellenistic and Roman Egypt. Through these fragments we can gain glimpses

of the life of a very competitive elite. Since symbosia were an almost exclusively male domain, there is a strong element of misogyny in much of this poetry. In contrast, the fragments of poems discovered by the authoress Sappho, who lived on the island of Lésvos, are exceptional for showing a woman competing in a literary area in the male-dominated society of ancient Greece, and for describing with great intensity her passions for other women.

### HISTORY

Until the 5th century BC little Greek literature was composed in prose - even early philosophy was in verse. In the latter part of the 5th century, a new tradition of lengthy prose histories. looking at recent or current events, was established with Herodotus's account of the great war between Greece and Persia (490–479 BC) Herodotus put the clash between Greeks and Persians into a context, and included an ethnographic

> account of the vast Persian Empire. He attempted to record objectively what people said about the past.

Thucydides took a narrower view in his account of the long years of the Peloponnesian War

Herodotus, the historian of the long years of the Peloponnesian War that by (431–404 BC). He concenbraries trated on the political history,


and his aim was to work out

the "truth" that lay behind

the events of the war. The

methods of Thucydides
were adopted by
later writers of
Greek history, though
few could
match his
acute insight into

human nature.





The orator Demosthenes in a Staffordshire figurine of 1790

### ORATORY

Public argument was basic to Greek political life even in the Archaic period. In the later part of the 5th century BC, the techniques of persuasive speech began to be studied in their own right. From that time on some orators began to publish their speeches. In particular,

this included those wishing to advertise their skills in composing speeches for the law courts, such as Lysias and Demosthenes. The texts that survive give insights into both Athenian politics and the seamier side of Athenian private life. The verbal attacks on Philip of Macedon by Demosthenes, the 4thcentury BC Athenian politician, became models for Roman politicians seeking to defeat their opponents. With the 18th-century European revival of interest in Classical times. Demosthenes again became a political role model.

### DRAMA

Almost all the surviving tragedies come from the hands of the three great 5th-century BC Athenians: Aeschylus, Sophocles and Euripides. The latter two

playwrights developed an interest in individual psychology (as in Euripides's *Medea*). While 5th-century comedy is full of direct references to contemporary life and dirty jokes, the "new" comedy developed in the 4th century BC is essentially situation comedy employing character types.



Vase painting of two costumed actors from around 370 BC

Aristotle, author of the Ethics. had

### **GREEK PHILOSOPHERS**

The Athenian Socrates was recognized in the late 5th century BC as a moral arbiter. He wrote nothing himself but we know of his views through the "Socratic dialogues", written by his pupil, Plato, examining the concepts of justice, virtue and courage. Plato set up his academy in

His pupil, Aristotle, founded the Lyceum, to teach subjects from biology to ethics, and helped to turn Athens into one of the first university cities. In 1508–11 Raphael painted this vision of Athens in the Vatican.



# Temple Architecture

Temples were the most important public buildings in ancient Greece, largely because religion was a central part of everyday life. Often placed in prominent positions, temples were also statements about political and divine power. The earliest temples, in the 8th century BC, were built of wood and sun-dried bricks. Many of their features were copied in marble buildings from the 6th century BC onwards.



Pheidias, sculptor of the Parthenon, at work

The cult statue was of the god or

goddess to whom the temple

was dedicated



This drawing is of an idealized Doric temple, showing how it was built and used. The cella, or inner sanctum, housed the cult statue.

The pediment, triangular in shape, often held sculpture.

Fluting on the columns was carved in situ, guided by that on the

top and bottom drums.

The column drums were initially carved with bosses for lifting them into place.

### TIMELINE OF TEMPLE CONSTRUCTION

A ramp led up

to the temple

The stepped platform was

built on a stone foundation.

**700** First temple of Poseidon, Ancient Isthmia (Archaic; *see p167*) and first Temple of Apollo, Corinth (Archaic; *see p162*)

**550** Second temple of Apollo, Corinth (Doric; see p162)

**520** Temple of Olympian Zeus, Athens, begun (Doric; completed Corinthian 2nd century AD; *see p111*) Detail of the Parthenon pediment

6th century Temple of Artemis, Ancient Brauron (Doric; see pp146-7)



700 BC

600 BC

500 BC

400 BC

300 BC

**7th century** Temple of Hera, Olympia (Doric; *see p170)* 

**460** Temple of Zeus, Olympia (Doric; *see p171*)

**447–405** Temples of the Acropolis, Athens: Athena Nike (Ionic), Parthenon (Doric), Erechtheion (Ionic) (see pp94–9)

445-425 Temple of Apollo, Bassae (Doric with Ionic; see p177)

**440–430** Temple of Poseidon, Soúnio (Doric; *see pp148–9)* 

**4th century** Temple of Apollo, Delphi (Doric; see *p229*); Temple of Athena Aléa, Tegéa (Doric and 1st Corinthian capital; *see p177*)

#### The gable ends of the

roof were surmounted by statues, known as akroteria in this case of a Nike or "Winged Victory". Almost no upper portions of Greek temples survive.

> The roof was supported on wooden beams and covered in rows of terracotta tiles, each ending in an upright akroterion

Stone blocks were smoothly fitted together and held by metal clamps and dowels: no mortar was used in the temple's construction.

The ground plan was derived from the megaron of the Mycenaean house: a rectangular hall with a front porch supported by columns.

Caryatids, or figures of women, were used instead of columns in the Erechtheion at Athens' Acropolis. In Athens' Agora (see pp90-91). tritons (halffish, halfhuman creatures) were used.

### THE DEVELOPMENT OF TEMPLE ARCHITECTURE

Greek temple architecture is divided into three styles, which evolved chronologically, and are most easily distinguished by the column capitals.

Doric temples were surrounded by sturdy columns with plain capitals and no bases. As the earliest style of stone buildings, they recall wooden prototypes.



roof beams

Trialvphs resembled the ends of cross beams.

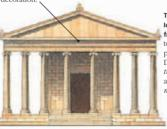
Metones could contain sculpture.



Ionic temples differed from Doric in their tendency to have more columns, of a different form. The capital has a pair of volutes, like rams' horns, front and back.

The frieze was a continuous band of decoration

The lonic architrave was subdivided into projecting bands.



Akroteria, at the roof corners, could look Persian in style.


The Ionic frieze took the place of Dorio triglyphs and metopes

Corinthian temples in Greece were built under the Romans and only in Athens. They feature columns with slender shafts and elaborate capitals decorated with acanthus leaves.

Akroterion in the shape of a griffin The entablature The cella entrance was at was everything the east end above the capitals



capital



# Vases and Vase Painting



cun

The history of Greek vase painting continued without a break from 1000 BC to Hellenistic times. The main centre of production was Athens, which was so successful that by the early 6th century BC it was sending its high-quality black- and red-figure wares to every part of the Greek world. The Athenian potters' quarter of Kerameikós can still be visited

today (see pp88-9). Beautiful works of art in their own right, the painted vases are the closest we can get to the vanished paintings with which ancient Greeks

decorated the walls of their houses Although vases could break during everyday use (for which they were intended) a huge number still survive intact or in reassembled pieces.



This 6th-century BC blackfigure vase shows bots being used in an everyday situation. The vases depicted are hydriai. It was the women's task to fill them with water from springs or public fountains.



### The white-ground lekythos was

developed in the 5th century BC as an oil flask for grave offerings. They were usually decorated with funeral scenes, and this one, by the Achilles Painter, shows a woman placing flowers at a grave.

### THE SYMPOSION

These episodes of mostly male feasting and drinking were also occasions for playing the game of kottabos. On the exterior of this 5th-century BC kylix are depictions of men holding cups, ready to flick out the dregs at a target.




### THE DEVELOPMENT OF PAINTING STYLES

Vase painting reached its peak in 6th- and 5th-century BC Athens. In the potter's workshop, a fired vase would be passed to a painter to be decorated. Archaeologists have been able to identify the varying styles of many individual painters of both black-figure and red-figure ware.

Geometric style characterizes the earliest Greek vases, from around 1000 to 700 BC, in which the decoration is in bands of figures and geometric patterns. This 8th-century BC vase, placed on a grave as a marker, is over 1 m (3 ft) high and depicts the bier and funeral rites of a dead man.





Black-figure style was first used in Athens around 630 BC. The figures were painted in black liquid clay on to the iron-rich clay of the vase which turned orange when fired. This vase is signed by the potter and painter Exekias.

Red-figure style was introduced in c.530 BC. The figures were left in the colour of the clay, silbouetted against a black glaze. Here a woman pours from an oinochoe (wine jug).

### VASE SHAPES

Almost all Greek vases were made to be used: their shapes are closely related to their intended uses Athenian potters had about 20 different forms to choose from Below are some of the most commonly made shapes and their uses.



The amphora was a twohandled vessel used to store wine, olive oil and foods preserved in liquid such as olives. It also held dried foods.

This krater with curled handles or "volutes" is a wide-mouthed vase in which the Grooks mixed water with their wine before drinking it.



The hydria was used to carry water from the fountain. Of the three handles. one was vertical for holding and pouring, two borizontal for lifting.

The lekythos could vary in height from 3 cm (1 in) to nearly 1 m (3 ft). It was used to hold oil both in the home and as a funerary gift to the dead.




#### The oinochoe



the standard wine iug, had a round or trefoil mouth for pouring, and just one handle.

The kylix, a two-bandled drinking cup, was one shape that could take interior decoration






# ATHENS Area by Area



ATHENS AT A GLANCE 64-65
CENTRAL ATHENS NORTH 66-81
CENTRAL ATHENS SOUTH 82-113
SHOPPING IN ATHENS 114-117
ENTERTAINMENT IN ATHENS 118-121
ATHENS STREET FINDER 122-135



### Athens at a Glance

Athens has been a city for 3,500 years but its greatest glory was during the Classical period of ancient Greece from which so many buildings and artifacts still survive. The 5th century BC in particular was a golden age, when Perikles oversaw the building of the Acropolis. Within the Byzantine Empire and under Ottoman rule. Athens played only a minor role. It returned to prominence in 1834, when it became the capital of Greece. Today it is a busy and modern metropolitan centre.



The Kerameikós quarter (see pp88–9) was once the potters' district of ancient Athens and site of the principal cemetery, whose grave monuments can still be seen.

Tranquil and secluded, it lies off the main tourist track.

### SEE ALSO

- Where to Stay pp264-7
- Where to Eat pp284-8
- Getting Around Athens pp324-7



### The Agora (see

pp90-91), or market blace, was the ancient centre of commercial life. The Stoa of Attalos was reconstructed in 1953–6 on its original. 2nd-century BC foundations. It now houses the Agora Museum.

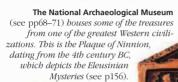






The Acropolis (see pp94–101) has dominated Athens for over 2,000 years. From the scale of the Parthenon to the delicacy of the Erechtheion, it is an extraordinary achievement.

0 metres	500
0 yards	500











CENTRAL ATHENS SOUTH
(see pp82-113)



The Benáki Museum (see pp78–9), formed from a private collection, is a treasure bouse of antiquities, jewellery, Greek art, icons, folk costumes and Byzantine relics, such as this goldplated incense bolder.

Panagía Gorgoepíkoös (see p105), or Little Cathedral, is one of the best-preserved Byzantine buildings in Athens. You can spot ancient carved reliefs reused in the walls of this tiny church.



# CENTRAL ATHENS NORTH

Icon of the

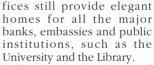
Archangel Michael,

nhabited for 7,000 years, Athens was the birthplace of European

civilization. It flourished in the 5th century BC when the Athenians controlled much of the eastern Mediterranean. The buildings from this era, including those in the ancient Agora and on the Acropolis, lie largely in the southern part of the city. The northern half has grown since the early 1800s when

King Otto made Athens the new capital of Greece. When the king's architects planned the new, European-style city, they included wide, tree-lined avenues, such as Panepistimíou and Akadimías, that were soon home to many grand

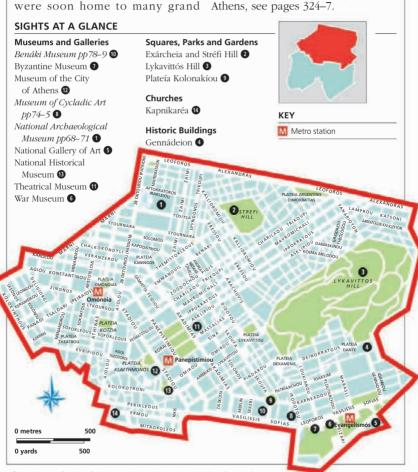
Neo-Classical public buildings and mansion houses. Today, these edi-



The chic residential area of Kolonáki is located in the north of the city centre, as is the cosmopolitan area around Patriárchou Ioakeím and Irodótou. These streets have

from the Byzantine
Museum

Patriárchou Ioakeím and
Irodótou. These streets have
new excellent shopping and entertainment venues. Most of Athens' best
new, museums, including the National
luded Archaeological Museum, are also
ch as found in this area of the city. For
st that information on getting around



# National Archaeological Museum •

Εθνικό Αρχαιολογικό Μουσείο



Hellenistic bronze head from Delos

Opened in 1891, this superb museum, often known simply as the National Museum, brought together a collection that had previously been stored all over the city. Additional wings were added in 1939. The priceless collection was then dispersed and buried underground during World War II to protect it from possible damage. The museum reopened in 1946, but it

took a further 50 years of renovation and reorganization finally to do justice to its formidable collection. With the combination of such unique exhibits as the Mycenaean gold, along with the unrivalled amount of sculpture, pottery and jewellery on display, this is without doubt one of the world's finest museums.



Neo-Classical entrance to the National Archaeological Museum on Patissíon

### **GALLERY GUIDE**

Bronze collection 1,

On the ground floor, Mycenaean,
Neolithic and Cycladic finds are followed
by Geometric, Archaic, Classical, Roman
and Hellenistic sculpture. Smaller
collections of bronzes, Egyptian
artifacts, the Eléni Stathátou
jewellery collection and the
Karapános collection are
also on the ground floor.
The first floor houses a
collection of pottery.



Dipýlon Amphora

This huge Geometric vase was used to mark an 8th-century BC woman's burial and shows the dead body surrounded

by mourning women.
It is named after
the location of its
discovery near
the Dipylon Gate
in Athens'
Kerameikós
(see pp88–9).

Main entrance hall

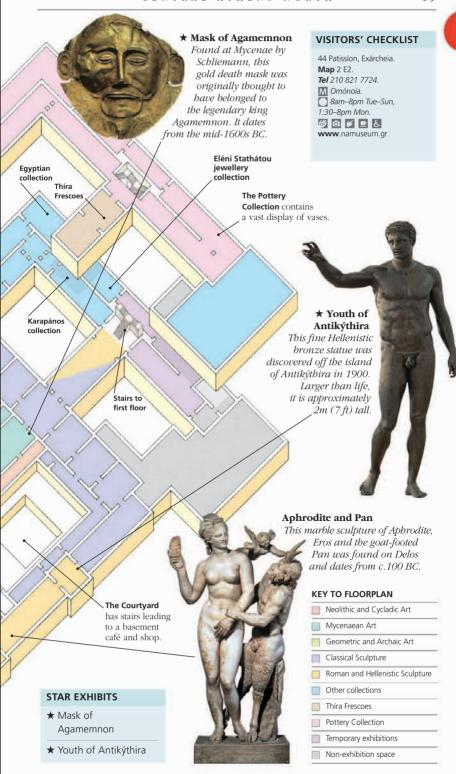


# Harp Player

The minimalist Cycladic style of sculpture flourished in the 3rd millennium BC and originated in the Cyclades. The simple lines and bold forms of the marble figurines influenced many early 20th-century artists, including the British sculptor Henry Moore.

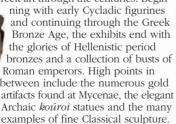


Ground floor



# Exploring the National Archaeological Museum's Collection

Displaying its treasures in chronological order, the museum presents an impressive and thorough overview of Greek art through the centuries. Begin-





Mycenaean head of a

# NEOLITHIC AND CYCLADIC ART

The dawning of Greek civilization (3500–2900 BC) saw primitive decorative vases and figures. This collection also contains terracotta figurines, iewellery and a

selection of weapons.

Neolithic clay vases with simple painted decoration

the kourotróphos (nursing mother) with child, are particularly well preserved. Of exceptional importance are the largest known Cycladic marble figurine, from Amorgós, and the earliest known figures of musicians – the Flute Player and Harp Player, both from Kéros. Later finds from Mílos, such as the

The vibrant fertility gods

and goddesses, such as

with fishermen, reveal the changes in pot shapes and colour that took place in the late Cycladic Bronze Age.

nainted vase

### MYCENAEAN ART

It is not difficult to understand the allure of the

museum's most popular attraction, the Hall of Mycenaean Antiquities, with its dazzling array of 16th-century BC gold treasures. Other exhibits in the collection include frescoes, ivory sculptures and seal rings made out of precious stones.

From the famous shaft graves (see p180) came a procession of daggers, cups, seals and rings as well as a number of regal death masks, including the justly famous Mask of Agamemnon. Two superb rhytons, or wine jugs, are also on display: one in the shape of a bull's head, made

Mycenaean bronze dagger, inlaid with gold

in silver with gold horns, and one in gold shaped like a lion's head. Equally

rich finds from sites other than Mycenae have since been made. These include two gold bull cups found at Vafeió, in Crete, a gold phial entwined with dolphins and octopuses (excavated from a royal tomb at Déntra), clay tablets with the early Linear B script from the Palace of Nestor (see p201) and a magnificent sword from the Tomb of Stáfylos on the island of Skópelos.

### THE DEVELOPMENT OF GREEK SCULPTURE

Sculpture was one of the most sophisticated forms of Greek art. We are able to trace its development from the early *koûroi* to the great works of named sculptors such as Pheidias and Praxiteles in Classical

times. Portraiture only began in the 5th century BC; even then most Greek sculptures were of gods and goddesses, heroes and athletes and idealized men and women. These have had an enormous influence on Western art down the centuries.

The Volomándra Koúros was discovered in Attica and dates from the mid-6ib century BC. The bigbly stylized koúroi (statues of naked youths) first appear in the mid-7th century BC. Derived from Egyptian art, these figures share a common pose and proportions. Clothed kórai are the female counterpart.

The Marathon Boy (340 BC), like many other Greek bronzes, was found on the sea floor. The dreamy expression and easy pose of the figure are characteristic of the works of Praxiteles, the leading late Classical sculptor. An example of the "beroic nude", it shows a great naturalism and perfect balance.

#### GEOMETRIC AND ARCHAIC ART

Famed for its monumentalburial vases, such as the Ditvílon Amphora, the Geometric period developed a more ornate style in the 7th century BC with the introduction of

mythological and plant and animal motifs. By the 6th century BC the full artistry of the blackfigure vases had developed. Two rare examples from this period are a lekvthos depicting Peleus, Achilles and the centaur Cheiron and the sculptured heads known as arvballoi.

Warrior from Bojotia early 7th century BC

### CLASSICAL SCHIEPTLIRE

The collection of Classical sculpture contains both fine statues and a selection of grave monuments, mostly from the Kerameikós. These include the beautiful stele (c.410 BC) of Hegeso (see p88). Classical votive sculpture on display includes parts of a statue of the goddess



This "valedictory stele" (mid-4th century BC) shows a seated woman bidding farewell to ber family. The figures express a dignified suffering found in many Greek funerary reliefs.

Hellenistic bronze known as the Horse with the Little lockey

Hera, from the Argive Heraion in the Peloponnese. and many statues of the goddess Athena, including the Varvakeion Athena, a reduced copy of the original ivory and gold statue from the Parthenon (see p99).

### ROMAN AND HELLENISTIC SCULPTURE

Although a large number of Greek bronzes were lost in antiquity, as metal was melted down in times of emergency for making weapons. the museum has some excellent pieces on display. These include the famous bronzes Poseidon and the Horse with the Little lockey, both found at Cape Artemision on Evvoia, and the Youth of Antikýthira, found in the sea off that island. Another of the best-known sculptures is the Marathon Bov.

### OTHER COLLECTIONS

The museum also houses several smaller collections. many donated by private individuals. Among these is the glittering Eléni Stathátou iewellery collection, which covers the Bronze Age through to the Byzantine period. The Karapános collection, which is composed mainly from discoveries made at the site at Dodóni (see p211). contains many fine bronzes, including Zeus Hurling a Thunderbolt. Also on display are small decorative and votive pieces, and strips of lead inscribed with Gold Hellenistic ring questions for the

oracle at Dodóni.

from the Eléni

Stathátou collection

Other collections include the Egyptian collection and the Bronze collection which comprises many small pieces of statuary and decorative items discovered on the Acropolis.

### THIRA FRESCOES

Two of the famous frescoes discovered at Akrotíri on the island of Thíra (Santoríni) in 1967, and originally thought to be from the mythical city of Atlantis, are displayed in the museum. The rest are on Santoríni. Dating from 1500 BC, they confirm the sophistication of late Minoan civilization The colourful restored images depict boxer boys. and animals and flowers symbolizing spring time.

### POTTERY COLLECTION

The strength of this vast collection lies not only in its size, but in the quality of specific works, representing the flowering of Greek ceramic art. The real gems belong

to the 5th century BC when red-figure vases and white-ground lekvthoi became the established style (see p60) and were produced in vast numbers. Expressive painting styles and new designs characterize this period. The most poignant pieces are by the "Bosanquet Painter" and the "Achilles Painter" who portrayed young men by their graves.



View northeast to Lykavittós Hill from the Acropolis

# Exárcheia and Stréfi Hill 2

Εξάρχεια Λόφος Στρέφη

Map 2 F2 & 3 A2. M Omónoia.

Until recently, the area around Plateia Exarcheion was renowned as a hothed of anarchist activity. Prior to the invasion of students Exárcheia was a very attractive area and the 19th-century Neo-Classical buildings still stand as testament to this. Today, the area is picking up again and although parts of it are still rather run-down, an influx of gentrification has brought many fashionable cafés, bars and ouzerí to the area. Themistokléous, which leads off the square down to Omónoia, is pleasant to wander along; the local food stores and small boutiques make a refreshing change from the noisy bars. Plateía Exarcheíon is especially lively at night when the outdoor cafés and the open-air cinema, the Riviera, in the streets that climb towards Stréfi, attract many visitors.

Every year a demonstration takes place on 17 November, marking the date in 1973 when many students were killed by the Junta (see p43) during a sit-in.

The nearby park of Stréfi Hill, with its intriguing maze of paths, is quiet and peaceful

by day but comes to life at night when its cafés are full. Stréfi Hill is one of the many green areas in Athens that provide welcome relief from the noise and grime of the city, particularly in the oppressive heat of summer.



The restaurant on Lykavittós Hill, overlooking Athens

### Lykavittós Hill 3 Λόφος Λυκαβηττού

Map 3 C3. Funicular: from Ploutárchou, 8:45am–12:45pm Mon–Wed & Fri–Sun, 10:30am–12:45pm Thu.

The peak of Lykavittós (also known as Lycabettus) reaches 277 m (910 ft) above the city, and is its highest hill. It can be climbed on foot by various paths or by the easier, albeit vertiginous, ride in the funicular from the corner of Ploutárchou. On foot, it should

take about 45 minutes. The hill may derive its name from a combination of the words *lýki* and *vaino*, meaning "path of light". The ancient belief was that this was the rock once destined to be the Acropolis citadel, accidentally dropped by the city's patron goddess, Athena. Although it is without doubt the most prominent hill in Athens, surprisingly little mention is made of Lykavittós in Classical literature: the exceptions are passing references in Aristophanes's Frogs and Plato's Kritias. This landmark is a favourite haunt for many Athenians, who come for the panoramic views of the city from the observation decks that rim the summit.

The small whitewashed chapel of **Agios Geórgios** crowns the top of the hill. It was built in the 19th century on the site of an older Byzantine church, dedicated to Profitis Ilías (the Prophet Elijah). Both saints are celebrated on their name days (Profitis Ilías on 20 July and Agios Geórgios on 23 April). On the eve of Easter Sunday, a spectacular candlelit procession winds down the peak's wooded slopes (see p45).

Lykavittós Hill is also home to a summit restaurant and café and the open-air Lykavittós Theatre, where contemporary jazz, pop and dance performances are held annually during the Athens Festival (see p46).

### Gennádeion 4

Γεννάδειον


American School of Classical Studies, Souidias 54, Kolonáki. Map 3 C4. Tel 210 723 6313. M Evangelismós. 

■ 3, 7, 8, 13. M Evangelismós. Aug., amain public hols.

The Greek diplomat and bibliophile Ioannis Gennádios (1844–1932) spent a lifetime accumulating rare first editions and illuminated manuscripts. In 1923 he donated his collection to the American School of Classical Studies. The Gennádeion building, named after him, was designed and built between 1923 and 1925 by the New York firm Van Pelt and Thompson to house the collection. Above its facade of Ionic columns is an inscription which translates as "They are called Greeks who share in our culture" - from Gennádios's dedication speech at the opening in 1926.

Researchers need special permission to gain access to over 70,000 rare books and manuscripts and no items are allowed to be removed from the library. Casual visitors may look at selected exhibits that are on show, and books, posters and postcards are for sale at the souvenir stall.

Exhibits in the main reading room include 192 Edward Lear sketches purchased in 1929. There is also an eclectic mix of Byron memorabilia, including the last known portrait of the poet made before his death in Greece in 1824 (see p149).



The imposing Neo-Classical façade of the Gennádeion

# National Gallery of Art 6

Εθνική Πινακοθήκη

Vasiléos Konstantínou 50, Ilísia.

Map 7 C1. Tel 210 723 5937.

M Evangelismós. ₹ 3, 13.

Pam-3pm & 6-9pm Mon & Wed,

9am-3pm Thu-Sat, 10am-2pm Sun.

m main public hols. ₩ €

Opened in 1976, the National Gallery of Art is housed in a modern low-rise building which contains a permanent collection of European and Greek art. The ground floor stages travelling exhibitions and opens out on to a sculpture garden. The first floor. with the exception of five impressive works by El Greco (1541-1614), is devoted to a minor collection of non-Greek. European art. Alongside works of the Dutch, Italian and Flemish schools, there are studies, engravings and paintings by Rembrandt. Dürer, Brueghel, Van Dyck, Watteau, Utrillo, Cézanne and Braque, among others. These

include Caravaggio's *Singer* (1620), Eugène Delacroix's *Greek Warrior* (1856) and Picaso's Cubist-period *Woman in a White Dress* (1939)

A changing display of Greek modern art from the 18th to the 20th century is featured on the second floor. The 19th century is represented mainly by numerous depictions of the War of Independence and seascapes, enlivened by portraits such as Nikólaos Gýzis's The Loser of the Bet (1878). Waiting (1900) by Nikifóros Lýtras and *The Straw Hat* (1925) by Nikólaos Lýtras. There are many fine works by major Greek artists including Chatzimichaïl, Chatzikvriákos-Gkíkas, Móralis and Tsaroúchis

# War Museum 6 Πολεμικό Μουσείο

Corner of Vasilíssis Sofias & Rizári, Ilísia. Map 7 C 1. Tel 210 725 2975.

M Evangelismós. 3, 7, 8, 13.

9am-2pm Tue-Sat, 9:30am-2pm
Sun. main public hols.

The War Museum was opened in 1975 after the fall of the military dictatorship (see p43). The first nine galleries are chronologically ordered, and contain battle scenes, armour and plans from as far back as ancient



Mycenaean times through to the more recent German occupation of 1941. Other galleries contain a miscellany of items including a selection of different uniforms and Turkish weapons.

There is a fine display of paintings and prints of leaders from the Greek War of Independence (see pp40–41), such as General Theódoros Kolokotrónis (1770–1843). His death mask can also be seen in the museum. A sizeable collection of fine oils and sketches by the artists Floras-Karavías and Argyrós vividly captures the hardships of the two world wars.



Modern sculpture outside the National Gallery of Art

## Museum of Cycladic Art 6

Μουσείο Κυκλαδικής Τέγνης

Opened in 1986, this modern museum offers the world's finest collection of Cycladic art. It was initially assembled by Nikólas and Dolly Goulandrí and has expanded with donations from other Greek collectors. The museum now has an excellent selection of ancient Greek and Cypriot art, the earliest from about 5,000 years ago. The Cycladic figurines, dating from the 3rd Cycladic millennium BC, have never enjoyed quite the marble same level of popularity as Classical sculpture. head

However, the haunting simplicity of these marble

statues has inspired many 20th-century artists and sculptors, including Picasso, Modigliani and Henry Moore.



LOCATOR MAP

Third floor

Second floor

### **Bronze Askos** This elegant Hellenistic bronze wine jar dates from the 2nd century BC. The jar is so named because of its resemblance to the shape of a goat skin, or askos. Ground floor Main entrance

**Violin-Shaped Figurine** This 13-cm (5-in) high, Cycladic, white marble statuette is thought to be a stylized human figure. Most figurines of this shape come from Páros and Antiparos.

### **GALLERY GUIDE**

In the main building, the Cycladic collection is on the first floor. Ancient Greek art is on the second, and the third shows Ancient Cypriot art. The fourth floor houses the Charles Polítis collection. The Greek art collection of the Athens Academy is in the Stathatos Mansion.

#### Walkway leading to Stathátos Mansion

### STAR EXHIBITS

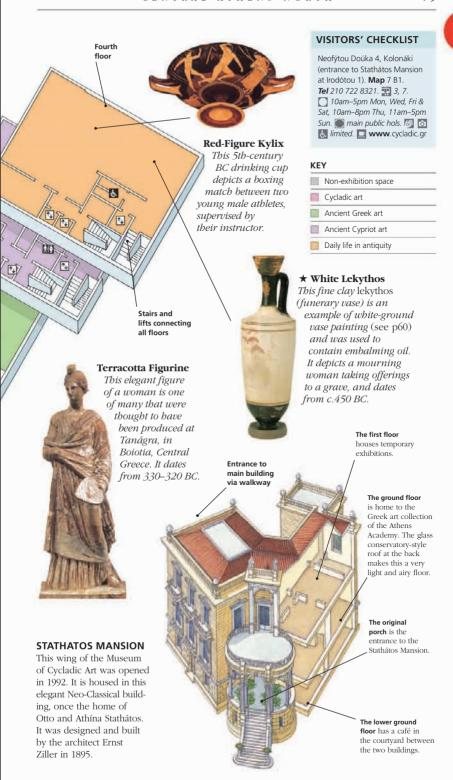
Stairs to

toilets

- ★ Cycladic Figurine
- ★ White Lekythos

**★** Cycladic **Figurine** This "Folded Arm" type statue of a woman is 39 cm (15 in) tall. It has only

four toes on each foot and a swollen abdomen, indicating pregnancy.





A 14th-century icon of St Michael in the Byzantine Museum

### Byzantine Museum **7**

Βυζαντινό Μουσείο

Vasilissis Sofias 22, Plateía Rigílis, Kolonáki. **Map** 7 B1. **Tel** 210 729 4926. **M** Evangelismós. **3** 3, 8, 7, 13. **2** 8:30am−3pm Tue−Sun. **3** main public hols. **5** ground floor only. **3** www.byzantinemuseum.gr

Originally called the Villa Ilissia, this elegant Florentine-style mansion was built between 1840 and 1848 by Stamátis Kleánthis for the Duchesse de Plaisance (1785–1854). This eccentric woman, wife of one of Napoleon's generals, was a key figure in Athens society during the mid-19th century and a dedicated philhellene.

Collector Geórgios Sotiríou converted the house into a museum in the 1930s with the help of architect Aristotélis Záchos. They transformed the entrance into a monastic court, incorporating a copy of a fountain from a 4th-century mosaic in Dafní (see pb152–3).

Following extensive

renovations the museum reopened with a modern open-plan, split-level exhibition space built underground. below the courtyard. The museum's collection is now divided into two sections and laid out in chronological order: section one. From the Ancient World to Byzantine traces the rise of Christianity. while section two. The Byzantine Funerary stele World, runs from showing Ornheus

fall of Constantinople in 1453. Section one is dominated by fragments of ornamental stone carvings and mosaics taken from basilicas, sarcophagi, and early

the 6th century

AD up until the

religious sculpture such as the Shebberd Carrying a Lamb and Orpheus Playing a Lyre, both of which illustrate the way in which the Christian church absorbed and adapted pagan symbols. Section two presents an array of icons. frescoes and precious ecclesiastical artifacts. Fine pieces to watch out for include the Treasury of Mytilene (a horde of 7th century gold and silver iewellery coins and goblets. discovered in a sunken

ship), the Double-sided

Icon of St George and

the Mosaic Icon of the Virgin (both dating from the 13th century). There are also some magnificent frescoes that were rescued from the Church of the Episkopi and are cleverly displayed in

the positions they would have been in in the church, which was based on a cross in square plan with a

dome and narthex.

In summer, there are often concerts in the courtyard. Year-round, there are frequent guided tours free of charge. Call to find out what's on.



The Episkepsis, from the Byzantine Museum, depicting the Virgin and Child

### ICONS IN THE ORTHODOX CHURCH

with his lyre

The word icon simply means "image" and has come to signify a holy image through association with its religious use. Subjects range from popular saints such as St Andrew and St Nicholas to lesser-known martyrs, prophets and archangels. The image of the Virgin and Child is easily the most popular and exalted. Icons are a prominent feature in the Greek Orthodox religion and appear in many areas of Greek life. You will see them in taxis and buses, on boats and in restaurants, as well as in homes and churches. An icon can be in fresco, a mosaic, or made from bone or metal. The most common form is a portable painting, in wax-based paints applied to wooden boards treated with gesso. The figures are arranged so that the eyes are clearly depicted and appear to be looking directly at the viewer of the icon. These works, often of great artistic skill, are unsigned, undated and share a rigid conformity, right down to details of colour, dress, gesture and expression (see pp20-21). The icon painter is careful to catch every detail of a tradition that stretches back hundreds of years.



Puppet Theatre from the Theatrical Museum

# Museum of Cycladic Art 3

See pp74-5.

### Plateía Kolonakíou **o**

Πλατεία Κολωνακίου

Kolonáki. Map 3 B5. 🏢 3, 7, 8,13.

Kolonáki Square and its neighbouring side streets are the most chic and sophisticated part of Athens. The area is often missed by those who restrict themselves to the ancient sites and the popular flea markets of Monastiráki. Also known as Plateía Filikís Etaireías, the square is named after a small ancient column (kolonáki) found in the area. Celebrated for its designer boutiques and fashionable bars and cafés, smart antique shops and art galleries, sumptuous zacharoplasteia (pastry shops) and ouzerí, it revels in its status as the city's most fashionable quarter (see p116). The lively pavement cafés around the square each attract a particular devoted clientele. At one there may be rich kids drinking *frappé* (iced coffee) perched on their Harley Davidson motorbikes. Another, such as the Lykóvrissi, will be full of an older crowd of intellectuals sipping coffee and discussing the everpopular subject of politics.

### Benáki Museum 🛛

# Theatrical Museum **6**

Μουσείο και Κέντρο Μελέτης του Ελληνικού Θεάτρου

Akadimias 50, Athens. Map 2 F4.

Tel 210 362 9430. M Panepistimio.

3, 8, 13. 10am-3pm Mon-Fri,
10am-1pm Sun. Aug, 17 Nov,
main public hols. Ill limited. ✓

Housed in the basement of a fine Neo-Classical building this small museum traces Greek theatrical history from Classical times to present day. There are displays of original posters, programmes, costumes and designs from productions by influential directors such as Károlos Koun. There is also a colourful Perikles from puppet theatre. The the Theatrical Museum dressing rooms of famous Greek actresses such as Eléni Papadáki and Elli Lampéti have been recreated to give an insight into their lives.

# Museum of the City of Athens @

Μουσείο της Πόλεως των Αθηνων

Paparrigopoúlou 7, Plateía Klafthmónos, Sýntagma. **Map** 2 E5. **Tel** 210 323 1397. M Panepistímio. ∰ 1, 2, 4, 5, 9, 11, 12, 15, 18. Q 9am-4pm Mon & Wed-Fri, 10am-3pm 5at-Sun. M main public hols. M

King Otto and Queen Amalía (see p40) lived here from 1831 until their new palace, today's Voulí parliament building (see p112), was completed in 1838. It was joined to the neighbouring house to create what was known as the Old Palace.

The palace was restored in 1980 as a museum devoted to royal memorabilia, furniture and family portraits, maps and prints. It offers a delightful look at life during the early years of King Otto's reign.

Exhibits include the manuscript of the 1843 Constitution, coats of arms from

the Frankish (1205-1311) and Catalan (1311-88) rulers of Athens, and a scale model of the city as it was in 1842, made by architect Giánnis Travlós (1908-1985). The museum also has a fine art collection. including Nikólaos Gýzis's The Carnival in Athens (1892) and a selection of watercolours by the English artists Edward Dodwell

(1767–1832), Edward Lear (1812–88) and Thomas Hartley Cromek (1809–73).



Upstairs sitting room recreated in the Museum of the City of Athens

# Benáki Museum o Μουσείο Μπενάκη

This outstanding museum was founded in 1931 by Antónis Benákis (1873–1954), the son of Emmanouïl, a wealthy Greek who made his fortune in Egypt. Housed in an elegant Neo-Classical mansion, which was once the home of the Benákis family, the collection contains a diverse array of Greek arts and crafts, paintings and jewellery, local costumes and political memorabilia that spans over 5,000 years, from the Neolithic era to the 20th century.



### Flag of Hydra

The imagery symbolizes the island of Hydra's supremacy in sea warfare as it was Greece's most powerful naval community.



### Bridal Cushion

This ornate embroidered cushion comes from Epirus and dates from the 18th century. It depicts a bridal procession, with ornamental flowers in the background.



#### **★** Detail of Wood Decoration

This intricately painted and carved piece of wooden panelling comes from a mansion in Kozáni, in western Macedonia. It dates from the 18th century.

Second floor

Roof garden /

### Silver Ciborium

Used to contain consecrated bread, this elegant piece of ecclesiastical silverware is dated 1667 and comes from Edirne, in Turkey.

#### KEY TO FLOORPLAN

Ground floor
First floor

Second floor

Third floor

Non-exhibition space



Entrance /



### VISITORS' CHECKLIST

Corner of Koumpári & Vasilísis Sofías, Sýntagma,

Man 7 A1

Tel 210 367 1000.

M Sýntagma. 3, 7, 8, 13.

9am-5pm Mon. Wed. Fri & Sat. 9am-midnight Thu.

9am–3pm Sun. 1 Jan. 25 Mar. Good Fri am.

Easter Sun, 1 May, 25, 26 Dec.

www.benaki.gr

(free Thu). (ff ₺ 11 □



#### **GALLERY GUIDE**

The ground floor collection is arranged into different periods and ranges from Neolithic to late-Byzantine art and Cretan icon painting. The first floor exhibits are organized geographically and are from Asia Minor, mainland Greece and the Greek islands. There is also a collection of ecclesiastical silverware and jewellery. The second floor displays items relating to Greek spiritual, economic and social life, and the third floor concentrates on the Greek War of Independence (see pp40-41) and modern political and cultural life.





## ★ Icon of St Anne

The icon of St Anne was painted in the 15th century. She is carrying the Virgin Mary as a child, who is holding a white lily. symbol of purity.



**Bowl from Paphos** Dating from the 13th century AD, this colourful bowl originates from Cyprus. The

dancing figure is holding rattles.

### ★ El Faiyûm **Portrait**

This Hellenistic portrait of a man, painted on linen, dates from the 3rd century AD.

### STAR EXHIBITS

- ★ El Faiyûm Portrait
- ★ Icon of St Anne
- ★ Detail of Wood Decoration



Neo-Classical façade of the National Historical Museum

### National Historical Museum **©**

Εθνικό Ιστορικό Μουσείο

Designed by French archi-

tect François Boulanger (1807-75), this museum was originally built as the first home of the Greek parliament. Queen Amalía laid the foundation stone in 1858, but it was 13 years later that it became the first permanent site of the Greek parliament. The country's most famous prime ministers have sat in the imposing chamber of the Old Parliament of the Hellenes, including Chárilaos Trikoúpis and Theódoros

Deligiánnis, who was assassinated on the steps at the front of the building in 1905. The parliament moved to its present-day site in the Voulí building on Plateía Syntágmatos (see p112) after the Voulí was renovated in 1935.

In 1961, the building was opened as the National Historical Museum, owned by the Historical and Ethnological Society of Greece. Founded in 1882, the purpose of the society is to collect objects that illuminate the history of modern Greece. The museum

covers all the major events of Greek history from the Byzantine period to the 20th century in a chronological display. Venetian armour, traditional regional costumes and jewellery and figureheads from the warships used during the Revolution in 1821 are just some examples of the many exhibits on show.

The collection also focuses on major parliamentary figures, philhellenes and leaders in the War of Independence, displaying such items as Byron's sword, the weapons

of Theódoros Kolokotrónis (1770–1843), King Otto's throne and the pen that was used by Elefthérios

Venizélos to sign the Treaty of Sèvres in 1920. The revolutionary memoirs of General Makrigiánnis (1797–1864) can also be seen.

Manong the numerous paintings on

view is a fine rare woodcut of the *Battle of Lepanto* (1571), the work of Bonastro.

Outside the building is a copy of Lázaros Sóchos's statue of Kolokotrónis on horseback, made in 1900, the original of which is in Náfplio (see pp182–3), the former capital of Greece. There is a dedication on the statue in Greek, which reads "Theódoros Kolokotrónis 1821. Ride on, noble commander, through the centuries, showing the nations how slaves may become free men."

### Kapnikaréa @

Καπνικαρέα

Corner of Ermoú & Kalamiótou, Monastiráki. Map 6 D1. Tel 210 322 4462. M Monastiráki. M 8am-2pm Mon, Wed; 8am-12:30pm & 5–7pm Tue, Thu, Fri, 8–11:30am Sun.

This charming 11th-century Byzantine church was rescued from demolition in 1834, thanks to the timely intervention of King Ludwig of Bavaria. Stranded in the middle of a square between Ermoú and Kapnikaréa streets, it is surrounded by the modern office blocks and shops of Athens' busy garment district.

Traditionally called the Church of the Princess, its foundation is attributed to Empress Irene, who ruled the Byzantine Empire from AD 797 to 802. She is revered as a saint in the Greek church for her efforts in restoring icons to the Empire's churches.

The true origins of the name "Kapnikaréa" are unknown, although according to some sources, the church was named after its founder, a "hearth-tax gatherer" (kapnikaréas). Hearth tax was imposed on buildings by the Byzantines.

Restored in the 1950s, the dome of the church is supported by four Roman columns. Frescoes by Fótis Kóntoglou (1895–1965) were painted during the restoration, including one of the Virgin and Child. Much of Kóntoglou's work is also on display in the National Gallery of Art (see p.73).



The dome and main entrance of the Byzantine Kapnikaréa

Statue of General Theódoros Kolokotrónis

### Athenian Neo-Classical Architecture

Neo-Classicism flourished in the 19th century, when the architects who were commissioned by King Otto to build the capital in the 1830s turned to this popular European style. Among those commissioned were the Hansen brothers, Christian and Theophil, and also Ernst Ziller. As a result of their planning, within 50 years a modern city had emerged, with elegant administrative



National Bank, built in the 1890s

buildings, squares and treelined avenues. In its early days Neo-Classicism had imitated the grace of the buildings of ancient Greece, using marble columns, sculptures and decorative detailing. In later years, it evolved into an original Greek style. Grand Neo-Classicism is seen at its best in the public buildings along Panepistimíou; its domestic adaptation can be seen in the houses of Pláka



Schliemann's House (also known as Ilíou Mélatbron, the Palace of Ilium, or Troy) was built in 1878 by Ziller. The interior is decorated with frescoes and mosaics of mythological subjects. It is now home to the Numismatic Museum (Map 2 F5).



The National Library was designed by Danish architect Theophil Hansen in 1887 in the form of a Doric temple with two side wings. Built of Pentelic marble, it houses over half a million books, including many illuminated manuscripts and rare first editions (Map 2 F4).




The National Theatre
was built between 1882 and
1890. Ernst Ziller used a
Renaissance-style exterior
with arches and Doric
columns for George I's Royal
Theatre. Inspired by the Public
Theatre of Vienna, its interior
was very modern for its
time (Map 2 D3).



Athens Academy was designed by Theophil Hansen and built between 1859 and 1887. Statues of Apollo and Athena, and seated figures of Socrates and Plato, convey a Classical style, as do the Ionic capitals and

is do the fonic capitals and columns. Inside the building, the Academy hall has beautiful frescoes that depict scenes from the myth of Prometheus (Map 2 F4).

The University of Athens was designed by Christian Hansen. This fine building, completed in 1864, has an Ionic colonnade and a portico frieze depicting the resurgence of arts and sciences under the reign of King Otto. A symbol of wisdom, the Sphinx is connected with Athens through the Oedipus legend (see p221). Oedipus, who solved the riddle of the Sphinx, later found sanctuary in enlightened Athens, Other statues on the facade include Patriarch Gregory V, a martyr of the War of Independence (Map 2 F4).



### CENTRAL ATHENS SOUTH

outhern Athens is dominated by and open-air tavernas. In the busy the Acropolis and is home to the

of ancient Athens Pláka and Monastiráki still revel in their historical roots as the oldest inhabited areas of the city, and are full of Byzantine churches and museums. Nestling among the restored Neo-Classical houses are grocery stores, icon painters



Relief from Panagía Gorgoepíkoös

streets of Monastiráki's flea market. buildings that were at the heart food vendors, gypsies and street

> musicians provide the atmosphere of a Middle Eastern bazaar, Southeast of Plateía Syntágmatos are the National Gardens the city centre's tree-filled park. For information on getting around Athens. see pages 324-7.

### SIGHTS AT A GLANCE

#### Museums and Galleries

Greek Folk Art Museum 17 Ilías Lalaoúnis Iewellery

Museum 8

Iewish Museum of Greece 18

Kanellópoulos Museum 9 Kyriazópoulos Folk Ceramic

Museum 1

Municipal Art Gallery 4 Museum of Greek Popular

Musical Instruments 10 University of Athens

#### Ancient Sites

Acropolis pp94-101 Ancient Agora pp90–91 6

Kerameikós pp88–9 🚯

Temple of Olympian Zeus 19 Tower of the Winds pp86-7 2

#### Churchas

Agios Nikólaos Ragavás 🚯

Mitrópoli 🚯 Panagía Gorgoepíkoös p105 📵 Russian Church of

### Squares and Gardens

National Gardens 22

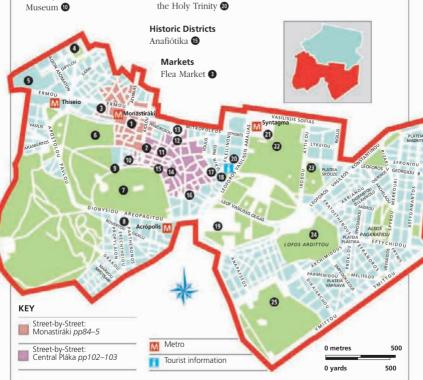
Plateía Lysikrátous 16 Plateía Syntágmatos 2


#### Historic Buildings and Monuments

Kallimármaro Stadium 20 Presidential Palace 23

#### Cemeteries

First Cemetery of Athens 23





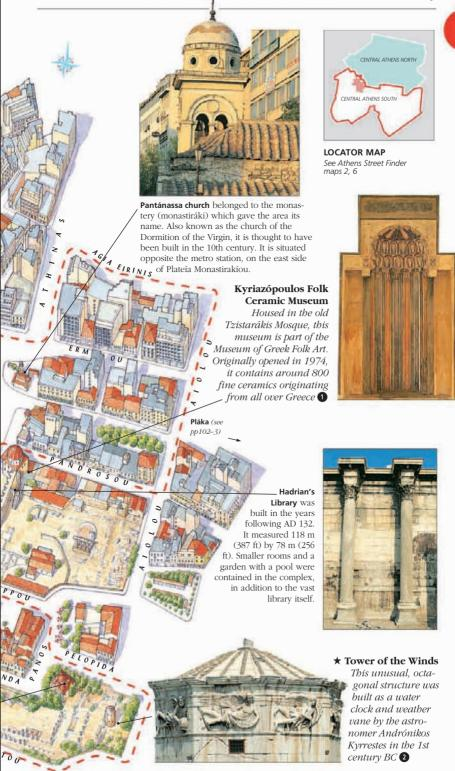
The Fethiye
Mosque is situated in the
corner of the
Roman Agora. It
was built by the
Turks in the late
15th century to
mark Mehmet
the Conqueror's
visit to Athens.



Ancient Agora (see pp90-91)

OIKILIS

For hotels and restaurants in this region see pp264-7 and pp284-8



### Kyriazópoulos Folk Ceramic Museum 1

Μουσείο Ελληνικής Λαϊκής Τέγνης. Συλλογή Κεραμικών Β. Κυριαζοπούλου

Tzistarákis Mosque Areos 1 Monastiráki. Map 6 D1 Tel 210 324 2066. M Monastiráki. 9am-2:30pm Mon & Wed-Sun. main public hols.

This colourful collection of ceramics was donated to the Greek Folk Art Museum in 1974 by Professor Vasíleios Kyriazópoulos. Now an annexe of the Folk Art Museum, the Kyriazópoulos Folk Ceramic Museum is housed in the imposing Tzistarákis Mosque (or the Mosque of the Lower

Fountain). Of the hundreds of pieces on display, many are of the type still used today in a traditional Greek kitchen, such as terracotta water jugs from Aígina earthenware oven dishes from Sífnos and storage jars from Thessalv and Chios. There are also some ceramic figures and plates. based on mythological and folk stories, crafted by Minás Avramídis and Dimítrios Mygdalinós who came from Asia Minor in the 1920s Coramic of a

young girl from The mosque itself is Asia Minor of as much interest as its contents. It was built in 1759 by the newly appointed Turkish voivode Tzistarákis. The voivode was the civil

governor who possessed complete powers over the

law courts and the police. He collected taxes for his own account, but also had to pay for the sultan's harem and the treasury. His workmen dynamited the 17th column of the Temple of Olympian Zeus (see p111) in order to make lime to be used for the stucco work on the mosque Destruction of ancient monuments was

> forbidden by Turkish law and this act of vandalism was the downfall of Tzistarákis.

He was exiled the same year. The mosque has now been well restored after earthquake damage in 1981.

### Tower of the Winds 2

Αέρηδες

Within Roman Agora ruins, Pláka, Map 6 D1. Tel 210 324 5220. Monastiráki. Apr-Oct: 8am-7pm daily; Nov–Mar: 8:30am–3pm daily. main public hols. W

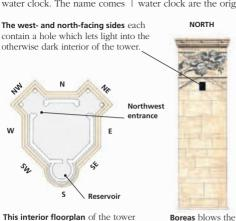
The remarkable Tower of the Winds is set within the ruins of the Roman Agora. Constructed from marble in the 2nd century BC by the Svrian astronomer Andrónikos Kyrrestes, it was built as a combined weather vane and water clock. The name comes from the external friezes personifying the eight winds Sundials are etched into the walls beneath each relief.

The tower is well preserved, standing today at over 12 m (40 ft) high with a diameter of 8 m (26 ft). Still simply called Aérides ("the winds") by Greeks today, in the Middle Ages it was thought to be either the school or prison of Socrates, or even the tomb of Philip II of Macedon (see to 242). It was at last correctly identified as the Horologion (water clock) of Andrónikos in the 17th century. All that remains today of its elaborate water clock are the origins of

a complex system of water pipes and a circular channel cut into the floor which can be seen inside the tower.



The west and southwest faces of the Tower of the Winds



shows the compass direction of the building's eight sides. External friezes personify each of the eight winds.



cold north wind through a large conch shell.



NORTHWEST

Skiron scatters glowing ashes from a bronze



Zephyros is a semi-naked youth scattering flowers

### Flea Market 3

Παζάοι

From Plateía Monastirakíou to Plateía Avyssinías, Monastiráki. **Map** 5 C1. **M** *Thisei*o. 8am–2pm Sun.

A banner welcomes visitors to Athens' famous flea market, past the ubiquitous tourist trinket shops of Adrianoú and Pandrósou streets. For the locals, the true heart of the market lies just west of Plateía Monastirakíou, in Plateía Avyssinías and its warren of surrounding streets.

On Sunday mornings when the shops are closed, the market itself bursts into action. Traders set out their bric-a-brac on stalls and the payement and many bargains



Shoppers browsing in Athens' lively flea market

can be found, especially the colourful handwoven woollen cloths and the many bangles and beads sold by hippies. More expensive items are also on sale, including brassware, leatherware and silverware.

During the week the shops in the surrounding area are

open and filled with much the same as the Sunday stalls. Individual shops each have their own specialities, so hunt around before making a purchase. You can buy almost anything, from antiques and old books to taverna chairs and army surplus gear.



The southwest wind, Lips, heralds a swift voyage. The reliefs show that each wind was given a personality according to its characteristics, and each promises different conditions. Gentle Zephyros and chilly Boreas, mentioned in Western literature and represented in art and sculpture, are the best known of these.

### Whirling dervishes used the tower as a monastery in the

mid-18th century.
The dervishes were a
Muslim order of
ascetics. The tower's
occupants became a
popular attraction for
Grand Tour visitors
who came to witness
the weekly ritual of
a frenzied dance,
which is known
as the sema.



#### SOUTHWEST



Lips holds the aphlaston (or stern ornament) of a ship as he steers.

SOUTH



**Notos** is the bearer of rain, emptying a pitcher of water.

SOUTHEAST

Relief carving of mythological



**Euros** is a bearded old man, warmly wrapped in a cloak.

Metal rod casting shadow



**Apeliotes** is a young man bringing fruits and corn.

Lines of sundial carved into wall of tower





**Kaïkias** empties a shield full of icy hailstones on those below.



Miss T K. by Giánnis Mitarákis. in the Municipal Art Gallery

### Municipal Art Gallery 4

Πινακοθήκη του Δήμου Αθηναίων

Peiraios 51, Plateía Koumoundoúrou, Omónoia, Map 1 C4, Tel 210 324 3022. M Omónoia. 9am-1pm & 5–9pm Mon–Fri, 9am–1pm Sun. 3 Oct. main public hols. 1

This little-visited museum has one of the finest archive collections of modern Greek art. Designed by architect Panagiótis Kálkos in 1872, the home of the museum is the old Neo-Classical Foundling Hospital. It was built to cope with the city's population explosion towards the end of the 19th century: unwanted babies were left outside the main entrance to be cared for by hospital staff.

The Municipality of Athens has been amassing the collection since 1923. It now offers a fine introduction to the diverse styles of modern Greek artists.


Many paintings are passionate reflections on the Greek landscape, such as Dímos Mpraésas's (1878-1967) landscapes of the Cyclades, or Konstantínos Parthénis's (1882-1964) paintings of olive and cypress frees.

There are also portraits by Giánnis Mitarákis and still lifes by Theófrastos Triantafyllídis. Paintings such as Nikólaos Kartsonákis's Street Market (1939) also reveal the folk roots that are at the heart of much modern Greek art.

### Kerameikós a

Κεραμεικός

This ancient cemetery has been a burial ground since the 12th century BC. The Sacred Way led from Eleusis (see pp156-7) to Kerameikós and the Panathenaic Way set out from the Dipylon Gate here to the Acropolis (see bb94-7). Most of the graves remaining today are along the Street of the Tombs. The sculptures excavated in the early 1900s are in the National Archaeological Museum (see bb68–71) and the Oberlander Museum: however. plaster copies of the originals can be seen in situ.



## of Kollytos

This fine tomb belongs to a rich treasurer. A bull often represents the god Dionysos.

#### STAR MONUMENTS

- ★ Tomb of Dionysios of Kollytos
- ★ Stele of Demetria and **Pamphile**

### STREET OF THE TOMBS

Most of the monuments in the Street of the Tombs date from the 4th century BC. The different styles, from the lavish stelae (relief sculptures) to the simple kioniskoi (small columns), all reveal the dignity that is typical of Greek funerary art.



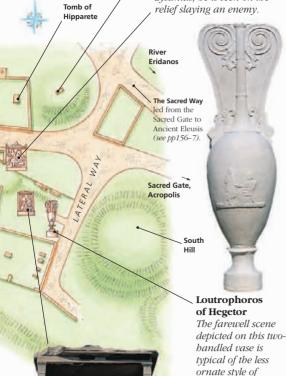
#### LOCATOR MAP

This tumulus was the burial place of an old Attic family dating from the 6th century BC.



#### Stele of Dexileos

Dexileos was a voung man killed in 394 BC during the Corinthian War. The son of Lysanias, he is seen on the relief slaving an enemy.



### **★** Stele of Demetria and Pamphile

This moving sculpture shows the seated Pamphile with her sister Demetria behind her. This was one of the last ornate stelae to be made in the late 4th century BC.

commemorative funerary art.

#### VISITORS' CHECKLIST

Ermori 148 Thisein

Map 1 B5. Tel 210 346 3552. M Thiseio. 8:30am-3pm Tue-Sun 11am-3nm Mon

出点す

### (a) Oberlander Museum

This museum is named after Gustav Oberlander (1867– 1936), a German-American industrialist whose donations helped fund its construction in the 1930s. In Gallery 1.

some large fragments from grave stelae found incorporated into the Dípylon and Sacred Gates are exhibited These include a marble sphinx (c 550) BC) that once crowned a



Winged sphinx from grave stele

grave stele. Galleries 2 and 3 offer an array of huge Protogeometric and Geometric amphorae and black-figure lekythoi (funerary vases). The most moving exhibits come from children's graves and include pottery toy horses and terracotta dolls. There are also examples of some of the 7,000 *ostraka* (voting tablets) (see pp90-91) found in the bed of the river Eridanos. Among the superb painted pottery, there is a red-figure hydria (water vase) of Helen of Troy and a lekythos of Dionysos with satyrs.



Geometric funerary amphora from the Oberlander Museum

# Ancient Agora 6

Αρχαία Αγορά



Voting lot

The Agora, or market—place, formed the political heart of ancient Athens from 600 BC. Democracy was practised in the *Bouleuterion* (Council) and the law courts, and in

open meetings. Socrates was indicted and executed in the state prison here in 399 BC. The theatres, schools and stoas filled with shops also made this the centre of social and commercial life. Even the city mint that produced Athens' silver coins was here. The American School of Classical Studies began excavations of the Ancient Agora in the 1930s, and since then the vast remains of a complex array of public buildings have



View across the Agora from the south showing the reconstructed Stoa of Attalos on the right

The Panathenaic Way was named after the Great Panathenaia festival which took place every four years.



been revealed.

Odeion of Agrippa

This statue of a triton (half-god, half-fish) once adorned the façade of the Odeion of Agrippa. It dates from AD 150 and is now in the Agora museum.

## RECONSTRUCTION OF THE ANCIENT AGORA

This shows the Agora as it was in c.AD 200, viewed from the northwest. The main entrance to the Agora at this time was via the Panathenaic Way, which ran across the site from the Acropolis in the southeast to the Kerameikós in the northwest.

Stoa of Zeus

Hellenistic temple

Temple of Apollo Patroös

0 metres 0 yards

50

Triton >

Temple of Ares

Altar of the twelve gods




#### Stoa of Attalos

This colonnaded building was reconstructed in the mid-20th century as a museum to bouse finds from the Ancient Agora site.

#### VISITORS' CHECKLIST

Main entrance at Adrianoú, Monastiráki. Map 5 C1. Tel 210 321 0185. M Thiseio, Monastiráki. Museum & site ☐ 8am–8pm Mor–Sun (to 5:45pm Nov–Mar). ☐ 1 Jan, 25 Mar, Easter Sun, 1 May, 25, 26 Dec. [82] ☐ M Imited.



Ostrakon condemning a man named Hippokrates to exile

### (a) Stoa of Attalos

This fine building was rebuilt between 1953 and 1956, helped by a huge donation from John D Rockefeller, Jr. An impressive two-storey stoa, or roofed arcade, founded by King Attalos of Pergamon (ruled 159–138 BC), it dominated the eastern quarter of the Agora until it was burnt down by the Heruli tribe in AD 267. Reconstructed using

the original foundations and ancient materials, it now contains a museum whose exhibits

reveal the great diversity and sophistication of ancient life. Artifacts include rules from the 2nd-century AD Library of Pantainos, the text of a law against tyranny from 337 BC, bronze and stone lots used for voting and a klepsýdra (water clock) used for timing speeches. Ostraka (voting tablets on which names were inscribed) bear such famous names

as Themistokles and Aristeides the Just, the latter banished, or "ostracized", in 482 BC.
More everyday items, such as terracotta toys and portable ovens, and hobnails and sandals found in a shoemaker's shop, are equally fascinating. Also on display are some beautiful black-figure vases and an unusual oil flask moulded into the shape of a kneeling boy.

## **Hephaisteion** *This temple, also*

Arsenal

Metroön

known as the Theseion, is the best-preserved building on the site. It was built c.449–440 BC.



headquarters.

Monument of the

Oil flask in

the Archaic

Bouleuterion or

Council chamber

**Eponymous** 

Heroes





### Acropolis o Ακρόπολη

In the mid-5th century BC, Perikles persuaded the Athenians to begin a grand programme of new building work in Athens that has come to represent the political and cultural achievements of Greece. The work transformed the Acropolis with three contrasting temples and a monumental gateway. The Theatre of Dionysos on the south slope was developed further in the 4th century BC, and the Theatre of Herodes Atticus was added in the 2nd century AD.






### \* Porch of the\_ Carvatids

These statues of women were used in place of columns on the south borch of the Erechtheion. The originals, four of which can be seen in the Acropolis Museum (see p100), have been replaced by casts.

The Propylaia was built in 437-432 BC to form a new entrance to the Acropolis (see p96).



### **★** Temple of Athena Nike

This temple to Athena of Victory is on the west side of the Propylaia. It was built in 426-421 BC (see p96).

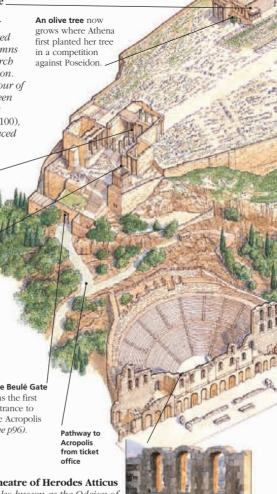
### STAR SIGHTS

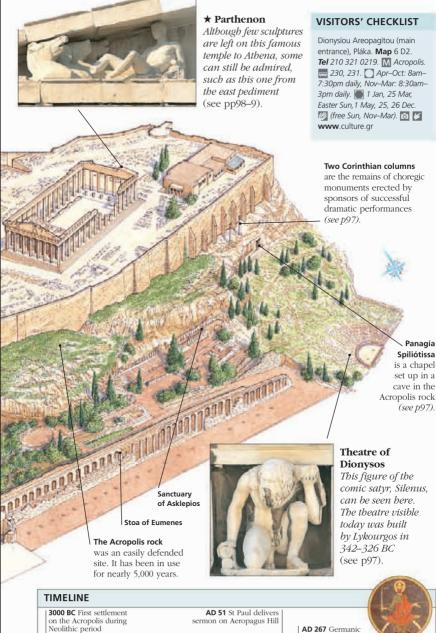
- ★ Parthenon
- ★ Porch of the Caryatids
- ★ Temple of Athena Nike



### Theatre of Herodes Atticus

Also known as the Odeion of Herodes Atticus, this superb theatre was originally built in AD 161. It was restored in 1955 and is used today for outdoor concerts (see p97).





480 BC All buildings of Archaic period destroyed by the Persians Heruli tribe destroy Acropolis



3000 BC 2000 BC

1000 BC

1200 BC Cyclopean wall built to replace original ramparts

**510 BC** Delphic Oracle declares Acropolis a holy place of the gods, banning habitation by mortals

AD 1 447-432 BC

Construction of the Parthenon under Perikles

> Peribles (495-429 BC)



AD 1987 Restoration of the Erechtheion completed

### Exploring the Acropolis



Relief of Mourning Athena

Once through the first entrance, the Beulé Gate, straight ahead is the Propylaia, the grand entrance to the temple complex. Before going through here, it is worth exploring the Temple of Athena Nike, on the right. Beyond the Propylaia are the Erechtheion and the Parthenon (see pp.98–9) which dominate the top of the rock. There are also stunning views of Athens itself from the Acropolis. Access to all the temple precincts is banned to prevent damage. On

the south slope of the Acropolis are the two theatres. once used for drama festivals in honour of the god Dionysos. The striking Acropolis Museum and the hills immediately to the west are covered on pages 100-101



View of the Acropolis from the southwest

#### Beulé Gate

The gate is named after the French archaeologist Ernest Beulé who discovered it in 1852. It was built in AD 267 after the raid of the Heruli, a Germanic people, as part of the Roman Acropolis fortifications. It incorporates stones from the choregic monument (see p109) of Nikias that was situated near the Stoa of Eumenes, Parts of the original monument's dedication are still visible over the architrave. There is also an inscription identifying a Roman, Flavius Septimius Marcellinus, as donor of the gateway. In 1686, when the Turks destroyed the Temple of Athena Nike, they used the marble to build a bastion for artillery over the gate.

#### ♠ Temple of Athena Nike

This small temple was built in 426-421 BC to commemorate the Athenians' victories over the Persians. The temple frieze has representative scenes from the Battle of Plataéa (479 BC). Designed by Kallikrates, the temple stands on a 9.5-m (31-ft) bastion. It has been used as both observation post and an ancient shrine to the goddess of Victory, Athena Nike, of whom there is a remarkable sculpture situated on the balustrade. Legend records the temple site as the place where King Aegeus stood waiting for his son Theseus to return from his mission to Crete to slay the Minotaur. Theseus had promised to

swap his ships black sails for white on his return but in the melee of the victorious battle had forgotten his promise. When King Aegeus saw the black sails he presumed his son to be dead and threw himself into the sea.

Built of Pentelic marble. the temple has four Ionic columns 4 m (13 ft) high at each portico end. It was reconstructed in 1834-8 after being destroyed in 1686 by the Turks. On the point of collapse in 1935, it was again dismantled and reconstructed according to information resulting from more recent research

### n Propvlaia

Work began on this enormous entrance to the Acropolis in 437 BC. Although the outbreak of the Peloponnesian War in 432 BC curtailed its completion, its architect Mnesikles created a building admired throughout the ancient world. The Propylaia comprises a rectangular central building divided by a wall into two porticoes. These were punctuated by five entrance doors, rows of Ionic and Doric columns and a vestibule with a bluecoffered ceiling decorated with gold stars. Two wings flank the main building. The north wing was home to the pinakothíki, an art gallery.

During its chequered history - later as archbishop's residence. Frankish palace. and Turkish fortress and armoury - parts of the building have been accidentally destroyed: it even suffered the misfortune of being struck by lightning in 1645, and later the explosion of the Turkish gunpowder store (see p98).

#### Erechtheion

Built between 421 and 406 BC. the Erechtheion is situated on the most sacred site of the Acropolis. It is said to be



The eastern end of the Erechtheion



The remains of the Theatre of Dionysos

where Poseidon left his trident marks in a rock, and Athena's olive tree sprouted, in their battle for possession of the city. Named after Erechtheus, one of the mythical kings of Athens, the temple was a sanctuary to both Athena Polias, and Erechtheus-Poseidon.

Famed for its elegant and extremely ornate Ionic architecture and carvatid columns in the shape of women, this extraordinary monument is built on different levels. The large rectangular cella was divided into three rooms. One contained the holv olive wood statue of Athena Polias. The cella was bounded by north, east and south porticoes. The south is the Porch of the Carvatids, the maiden statues which are now in the Acropolis Museum.

The Erechtheion complex has been used for a range of purposes, including a harem for the wives of the Turkish disdar (commander) in 1463. It was almost completely destroyed by a Turkish shell in 1827 during the War of Independence (see pp40-41). Restoration work here has caused heated disputes: holes have been filled with new marble, and copies have been made to replace original features that have been removed to the safety of the museum.

## ↑ Theatre of Herodes Atticus

This small Roman theatre seats 5,000 spectators and is still in use today (see p119). Built by the Roman consul Herodes Atticus between AD 161 and 174, in memory of his wife, the shape was hollowed

out of the rocks on the southern slope of the Acropolis. The semicircular orchestra in front of the stage was repayed with alternating blue and white marble slabs in the 1950s. Behind the stage, its distinctive colonnade once contained statues of the nine Muses. The whole theatre was originally enclosed by a cedarwood roof that gave better acoustics and allowed for allweather performances.

## Theatre of Dionysos D. Areopagitou, Makrygiánni.

Tel 210 322 4625.

Apr-Oct: 8am-7pm daily:
Nov-Mar: 8:30am-2:30pm daily.
Cut into the southern cliff face
of the Acropolis, the Theatre
of Dionysos is the birthplace
of Greek tragedy, and was the
first theatre built of stone.
Aeschylus, Sophocles, Euripides and Aristophanes all had
their plays performed here,

during the dramatic contests of the annual City Dionysia festival when it was little more than a humble woodand-earth affair. The theatre was rebuilt in stone by the Athenian statesman Lykourgos between 342-326 BC, but the ruins that can be seen today are in part those of a much bigger structure built by the Romans, which could seat 17.000. They used it as a gladiatorial arena and added a marble balustrade with metal. railings to protect spectators. In the 1st century AD, during Emperor Nero's reign, the orchestra was given its marble flooring, and in the 2nd century AD the front of the stage was decorated with reliefs showing Dionysos's life. Above the theatre there is a cave sacred to the goddess

Artemis. This was converted into a chapel in the Byzantine era, dedicated to **Panagía i Spiliótissa** (Our Lady of the Cave), and was the place where mothers brought their sick children. Two large Corinthian columns nearby are the remains of choregic monuments erected to celebrate the

benefactor's team winning a drama festival. The Sanctuary of Asklepios to the west, founded in 420 BC, was dedicated to the god of healing. Worshippers seeking a cure had to take part in purification rites before they could enter the temple precincts.




Throne from the Theatre of Dionysos



wife, the shape was hollowed | Interior of the Panagía i Spiliótissa chapel, above the Theatre of Dionysos

# The Parthenon

One of the world's most famous buildings, this temple was begun in 447 BC. It was designed by the architects Kallikrates and Iktinos. primarily to house the 12 m (40 ft) high statue of Athena Parthenos (Maiden), sculpted by Pheidias. Taking nine years to complete, the temple was dedicated to the goddess in 438 BC. Over the centuries, it has been used as a church, a mosque and an arsenal, and has suffered severe damage. Built as an expression of the glory of ancient Athens, it remains the city's emblem to this day.



### **Parthenon Frieze**

The frieze, designed by Pheidias, ran around the inner wall of the Parthenon. The metopes (sections of the frieze) depicted the Great Panathenaia festival, honouring Athena.

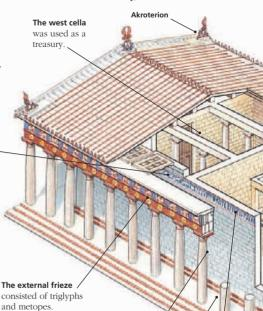


This reconstruction, from the southeast, shows the Parthenon as it was in the 5th century BC. It was 70 m (230 ft) long and 30 m (100 ft) wide. The entablature of this peripteral temple (with a single row of columns around the edge) was painted in blue, red and gold.





View of the Parthenon today, from the west



Marble walls / concealed the cellas, or inner rooms.

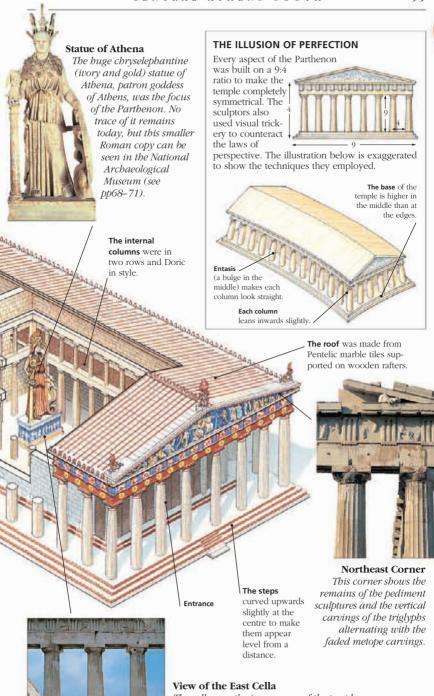
Each column / was constructed from fluted drums of marble. The fluting was added once the columns were in place.

The Elgin | Marbles (see p100) were taken largely from the internal frieze.

### Explosion of 1687

During the Venetian siege of the Acropolis, General Francesco Morosini bombarded the Parthenon with cannon-fire. The Turks were using the temple as an arsenal at the time and the ensuing explosion demolished much of it, including the roof, the inner structure and 14 of the outer columns.

For hotels and restaurants in this region see pp264-7 and pp284-8



The cella was the inner room of the temple. In the case of the Parthenon, there were two – east and west. The east cella contained the enormous cult statue of Athena and the offerings bestowed upon it. The west cella was the back room, reserved for the priestess.

### Around the Acropolis



The Moschophoros (Calf-Bearer)

The area around the Acropolis was the centre of public life in Athens. In addition to the Agora in the north (see pp90–91), political life was largely centred on the Pnyx and the Areopagos, the hills lying to the west of the Acropolis: the Assembly met on the former and murder trials were heard by a council of ex-magistrates on the latter. Other ancient remains and the glittering Acropolis Museum, located at the foot of the Acropolis provide

a fascinating insight into what daily life was like in ancient Athens.



Excavation site at the Acropolis Museum

### Acropolis Museum

too small and dilapidated to really do justice to the sculptures and architectural pieces found on the Acropolis hill. Today, the £130-million, multi-storey, all-glass showpiece designed by Bernad Tschumi, is undoubtedly a more fitting home for the hill's stunning treasures.

Tschumi had the added challenge of constructing the building over excavations of an early Christian settlement. Concrete pillars and a glass walkway allow the building to hover over the ruins, which are on view in the lobby near the entrance.

The rest of the collection is installed in chronological order and begins with finds from the slopes of the Acropolis. These include statues and reliefs from the Sanctuary of Asklepios.

The Archaic Collection is set out in a magnificent double-height gallery. Fragments of painted pedimental statues include mythological scenes of Herakles grappling with various monsters and the more peaceful votive statue of the *Moschophoros*, or Calf-Bearer, portraying a young man carrying a calf on his shoulders (c.570 BC).

The sky-lit Parthenon Gallery on the top floor is the highlight, Here, arranged around an indoor court and looking out on to the Parthenon, the remaining parts of the Parthenon frieze are displayed in the order in which they would have graced the Parthenon (there are significant blank spaces left for those held in London). The sculptures depict the Panathenaic procession, including the chariot and apobates (slaves riding chariot horses) and a sacrificial cow being led by youths.

On the level below, the post-Parthenon Collection comprises sculptures from the Temple of Athena Nike, and architectural features from the Propylaia and the Erechtheion, including the original four caryatids from the south porch.

#### THE ELGIN MARBLES

These famous sculptures, also called the Parthenon Marbles, are held in the British Museum in London. They were acquired by Lord Elgin in 1801–3 from the occupying Turkish authorities. He sold them to the British nation for £35,000 in 1816. There is great controversy surrounding the Marbles. While some argue that they are more carefully preserved in the British Museum, the Greek government does not accept the legality of the sale and many believe they belong in Athens. A famous supporter of this cause was the Greek actress and politician, Melína Merkoúri, who died in 1994.



The newly arrived Elgin Marbles at the British Museum, in a painting by A Archer

#### Areopagus Hill

There is little left to see on this low hill today, apart from the rough-hewn, slippery steps and what are thought to be seats on its summit. The Areopagus was used by the Persians and Turks during their attacks on the Acropolis citadel, and played an important role as the home of the Supreme Judicial Court in the Classical period. It takes its name, meaning the "Hill of Ares" from a mythological trial that took place here when the god Ares was acquitted of murdering the son of Poseidon The nearby Cave of the Furies inspired the playwright Aeschylus (see p57) to set Orestes's trial here in his play Fumenides (The Furies) The hill also achieved renown in AD 51, when St Paul delivered his sermon "On an unknown God" and gained his first convert.

Dionysios the Areopagite.

who subsequently became

the patron saint of Athens.

### ♠ Pnvx Hill

If Athens is the cradle of democracy. Pnyx Hill is its exact birthplace. During the 4th and 5th century BC the Ekklesia (citizens' assembly) met here to discuss and vote upon all but the most important matters of state. until it lost its powers during Roman rule. In its heyday, 6,000 Athenians gathered 40 times a year to listen to speeches and take vital political decisions. Themistokles Perikles and Demosthenes all spoke from the bema (speaker's platform) that is still visible today. Carved out of the rock face. it formed the top step of a platform that doubled as a primitive altar to the god Zeus. There are also the remains of the huge retaining wall which was built

to support the semicircular terraces that placed citizens on a level with the speakers. It completely surrounded the auditorium which was 110 m (358 ft) high

### Agios Dimítrios

Dionysiou Areopagitou, south slope of Acropolis. \( \square \) daily. \( \begin{aligned} \text{supple except Sun.} \end{aligned} \) This Byzantine church is often called Agios Dimítrios Loumpardiáris, after an incident in 1656 The Turkish *disdar* 

> (commander) at the time. Yusuf Aga, laid plans to fire a huge cannon called Loumpárda.

situated by the Propylaia (see p96), at worshippers in the church as they celebrated the feast day of Agios Dimítrios. However, the night before the feast, lightning struck the Propylaia Cross from Agios miraculously killing Dimítrios church the commander and



The highest summit in the south of Athens, at 147 m. (482 ft), offers spectacular views of the Acropolis. It has always played a decisive defensive role in Athens' history - the general Demetrios Poliorketes built an important fort here overlooking the strategic Piraeus road in 294 BC, and Francesco Morosini bombarded the Acropolis from here in 1687. Popularly called Filopáppos



The Monument of Philopappus, AD 114-116



The Asteroskopeion on the Hill of the Nymphs

Hill after a monument still on its summit it was also known to the ancient Greeks as the Hill of Muses or the Mouseion, because the tomb of Musaeus, a disciple of Orpheus, was traditionally held to be located here


Built between AD 114-16 the Monument of Philopappus was raised by the Athenians in honour of Caius Iulius Antiochus Philopappus, a Roman consul and philhellene. Its unusual concave marble facade, 12 m (40 ft) high. contains niches with statues of Philopappus and his grandfather, Antiochus IV, A frieze around the monument depicts the arrival of Philopappus by chariot for his inauguration as Roman consul in AD 100.

### ¥ Hill of the Nymphs

This 103-m (340-ft) high treeclad hill takes its name from dedications found carved on

> rocks in today's Observatory Garden. The Asteroskopeíon (Observatory), built in 1842 by the Danish architect Theophil Hansen, with funds from philanthropist Baron Sína, occupies the site of a sanctuary to nymphs associated with childbirth. The modern church of Agía Marína nearby has similar associations of childbirth; pregnant women used to slide effortlessly down a smooth rock near the church, in the hope of an equally easy labour.


## Street-by-Street: Central Pláka



For hotels and restaurants in this region see pp264-7 and pp284-8

these old medical artifacts 10

(see pp90-91)



### Ilías Lalaoúnis Jewellery Museum

Μουσείο Κοσμήματος Ηλία Λαλαούνη

Situated just below the Theatre of Dionysos, this small museum is a delight for anyone interested in decorative arts. The permanent collection comprises over 4,000 pieces spanning 60 years of jewellery making by designer Ilías Lalaoúnis, who is credited with the revival of Greek jewellery making in the 1950s.

### Kanellópoulos Museum

Μουσείο Κανελλοπούλου

Corner of Theorías & Pános 12, Pláka. Map 6 D2. Tel 210 321 2313. M Monastiráki. ☐ 8:30am-3pm Tue-Sun, noon-3pm Good Fri. ☐ 1 Jan, 25 Mar, Easter Sun, 25, 26 Dec. ☑ ☑

In an immaculately restored Neo-Classical town house, this museum contains a varied collection of artifacts from all over the Hellenistic world. On display are 6th-century BC helmets, 5th-century BC gold Persian jewellery and Attic vases. Also on view are Cycladic figurines, some unusual terracotta figures of actors in their theatrical masks and a fine 2nd-century AD El Faiyûm portrait of a woman.

A huge block of stone that fell from the walls of the Acropolis can still be seen as an exhibit on the



Sculpture of a triton from the Kanellópoulos Museum



Rempétika musicians, Museum of Greek Popular Musical Instruments

# University of Athens Museum **©**

Μουσείο Ιστορίας του Πανεπιστημίου Αθηνών

Thólou 5, Pláka. **Map** 6 E2. **Tel** 210 368 9502. M Monastiráki. 
☐ Apr-Oct: 5-9pm Mon & Wed, 9:30am-2:30pm Tue, Thu & Fri; Nov-Mar: 9:30am-2:30pm Mon-Fri. 
■ main public hols.

This three-storey house was the first home of the University of Athens. It opened on 3 May 1837 with 52 students and 33 professors in its first year. In November 1841 the University moved to its new quarters and from 1922 the building was home to many immigrant families. While they were there, a taverna known as the "Old University" was opened on the ground floor.

In 1963 the building was declared a National Monument. Later reacquired by the university, the old building was opened as a museum in

1974. Today, the "Old University", as it is still known, has an eclectic collection of memorabilia such as corporeal body maps,

anatomical models, scientific instruments and medicine jars.

### Museum of Greek Popular Musical Instruments **6**

Μουσείο Ελληνικών Λαϊκών Μουσικών Οργάνων

Diogénous 1–3, Pláka.

Map 6 D1. Tel 210 325 0198.

Monastiráki. 10am–2pm
Tue–Sun, noon-6pm Wed. 17
Nov, main public hols.

Cretan musicologist Phoebus Anogianákis donated over 1,200 musical instruments to the Greek State in 1978. In 1991 this study centre and museum was opened, devoted to the history of popular Greek music, including Anogianákis's collection. The museum traces the development of different styles of island music and the arrival of rempétika (Greek "blues") from Smyrna in 1922.

Instruments from all over Greece are displayed, with recordings and headphones. The basement contains church and livestock bells, as well as water whistles, wooden clappers and flutes. Elsewhere there are wind instruments including *tsampoūna* (bagpipes made from goatskin) and string instruments such as the Cretan *lýra*.

VISITORS' CHECKLIST

Plateía Mitropóleos, Pláka.

Map 6 E1. M Monastiráki.

7am-7pm daily.

## Panagía Gorgoepíkoos o

Παναγία η Γοργοεπήκοος

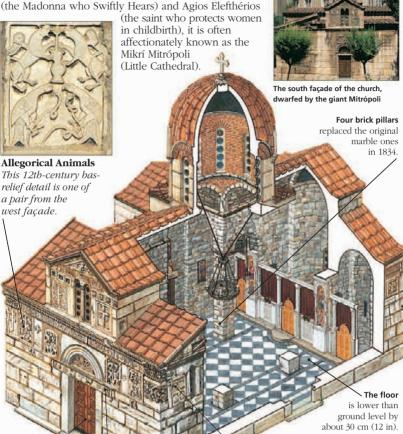


Bas-relief from south façade

Main /

This domed cruciform church is built entirely from Pentelic marble, now weathered to a rich corn-coloured hue. Dating from the 12th century, it measures only 7.5 m (25 ft) long by 12 m (40 ft) wide. The size of the church is in scale with Athens when it was just a village in the 12th century. Adorned with friezes and bas-reliefs taken from earlier build-

ings, the exterior mixes the Classical and Byzantine styles. Although dedicated to Panagía Gorgoepíkoos (the Madonna who Swiftly Hears) and Agios Elefthério





# of a Classical frieze. Lintel Frieze

This relief depicting the months of the year dates from the 4th century BC. The central cross was added in the 12th century.

**Fragments** of Classical buildings made from Pentelic marble were combined

with Byzantine sections in the style







Modern mosaics above the main entrance to Athens' cathedral, Mitrópoli

# Mitrópoli Μητρόπολη

Plateía Mitropóleos, Pláka. **Map** 6 E1. **Tel** 210 322 1308. M Monastiráki.

Work began in 1840 on this huge cathedral, using marble from 72 demolished churches for its walls. The cornerstone was laid in a ceremony by King Otto and Oueen Amalía on Christmas Day 1842. It took another 20 vears to finish the building. using three different architects (François Boulanger, Theophil Hansen and Dimítrios Zézos) which may account for its slightly ungainly appearance. On 21 May 1862, it was formally dedicated to Evangelismós Theotókou (the

Annunciation of the Virgin) by the king and queen. At 40 m (130 ft) long, 20 m (65 ft) wide and 24 m (80 ft) high, it is the largest church in Athens.

The cathedral is the official seat of the Bishop of Athens, and remains a popular city landmark that has been used for ceremonial events from the coronations of kings to the weddings and funerals of the rich and famous.

Inside, there are the tombs

of two saints murdered by the Ottoman Turks: Agía Filothéi and Gregory V. The bones of Agía Filothéi, who died in 1589, are still visible in a silver reliquary. Her charitable works included the ransoming of Greek women enslaved in Turkish harems. Gregory V, Patriarch of Constantinople,

was hanged and thrown into the Bosphorus in 1821. His body was rescued by Greek sailors and taken to Odessa. It was eventually returned to Athens by Black Sea (Pontic) Greeks 50 years later.

### Agios Nikólaos Ragavás **0**

`Αγιος Νικόλαος ο Ραγκαβάς

This typical 11th-century Byzantine church, rebuilt in the 18th century and restored to some of its former glory in the late 1970s, incorporates marble columns and other remains of ancient buildings in its external walls. It is one of the favourite parish churches of Pláka. frequently used for colourful Greek weddings which spill out on to the street at weekends. It was the first church in Athens to have a bell after the War of Independence (1821), and the first to ring out after the city's liberation from the Germans on 12 October 1944

Looking down on Agios Nikólaos Ragavás church from Anafiótika

### Anafiótika 🛭

Αναφιώτικα

Map 6 D2. M Monastiráki.

Nestling beneath the northern slopes of the Acropolis, this area is one of the oldest settlements in Athens. Today, its white-washed houses, cramped streets, lazy cats and pots of basil on windowsills still give it the atmosphere of a typical Cycladic village. Its first residents were refugees from the Peloponnesian War (see p30). By 1841, it had been colonized by workmen from Anáfi, in the Cyclades. who eventually gave the area its name. Part of the influx of island craftsmen, who helped to construct the new city following Independence, ignored an 1834 decree declaring the area an archaeological zone and completed their houses overnight. installing their families by morning. By Ottoman law. this meant the authorities were powerless to knock the new houses down.

The area is bounded by two 17th-century churches: Agios Geórgios tou Vráchou to the east, which has a tiny court-yard filled with flowers, and Agios Symeón to the west, which contains a copy of a miraculous icon, originally brought from Anáfi.



Akrokérama, or terracotta sphinxes, on a roof in Anafiótika

### Plateía Lysikrátous <sup>6</sup> Πλατεία Αυσικράτους

Timateta Mootkpatoos

Lysikrátous, Sélley & Epimenídou, Pláka. **Map** 6 E2. **1**, 5, 9, 18.

Situated in the east of the Pláka district, this square is named after the monument of Lysikrates that dominates it. Despite Lord Elgin's attempts to remove it to England, the elegant structure is the city's only intact choregic monument. These monuments were built to commemorate the victors at the annual choral and dramatic festival at the Theatre of Dionysos (see p100). They take their name from the rich sponsor (choregos) who produced the winning team. Built in 334 BC, this is the earliest known example where Corinthian

capitals are used externally. Six columns rise in a circle to a marble dome decorated with an elegant finial of acanthus leaves which supported the winner's bronze trophy. It bears the inscription "Lysikrates of Kikynna, son of Lysitheides was choregos, the tribe of Akamantis won the victory with a chorus of boys: Theon played the flute; Lysiades, an Athenian, trained the chorus: Evainetos was archon". The Athenians elected nine magistrates known as archons each year and referred to the year by the name of one of

them, the "eponymous archon." A frieze above this inscription, probably the theme of the winners' performance, depicts a battle between Dionysos, the god of theatre, and Tyrrhenian pirates. Surrounded by satyrs, the god transforms them into dolphins and their ship's mast into a sea serpent.

Capuchin friars converted the monument into a library. Grand tour travellers, such as Chateaubriand (1768–1848) and Byron (see p149), stayed at their convent, which was founded on the site in 1669.



The monument of Lysikrates, named after the choregos of the winning team of actors

Byron was inspired while staying there and wrote some of his poem, *Childe Harold*, sitting in the monument during his final visit to Athens in 1810.

Not far from the monument is the beautifully restored 11th-century Byzantine church of Agía Aikateríni (St Catherine). In 1767 it was given to the monastery of St Catherine of Mount Sinai. It was renovated, but in 1882 the monastery was forced to exchange it for land elsewhere and it became a local parish church.

### ICON PAINTERS IN PLAKA

Pláka is littered with small artists' studios where icons are still painted using traditional methods. The best are situated just south of Plateía Mitropóleos, among the ecclesiastical shops selling vestments and liturgical objects, on Agías



Filothéis and Apóllonos streets. In some workshops, painters still use the Byzantine method of painting in eggbased tempera on specially treated wood. Customers of all religions can order the saint of their choice in a variety of different sizes. A medium-sized icon depicting a single saint, 25 cm by 15 cm (10 in by 6 in) and copied from a photograph, takes about one day to complete.



Ornate embroidery from Joánnina, Epirus, on display in the Greek Folk Art Museum

### Greek Folk Art Museum @

Μουσείο Ελληνικής Λαϊκής Τέχνης

Kydathinaíon 17. Pláka. Map 6 F2. Tel 210 321 3018, Eq. 2, 4, 9, 10. 11, 12, 15. 📆 1, 5. 🧻 9am-2pm Tue-Sun. main public hols. L limited. www.melt.ar

Greek folk art, including some unrivalled regional embroidery and costumes from the mainland and Aegean islands, fills five floors in this fascinating museum. The collection also covers the renaissance of decorative crafts in the 18th and 19th centuries, to reveal a rich heritage of traditional techniques in skills such as weaving, woodcarving and metalwork.

The ground floor has an extensive collection of fine embroidery work, showing a wide range of techniques.

Displays on the mezzanine floor include ceramics, metalwork and woodcarving. The ceramics range from architectural works, such as chimneys, to decorative or practical pieces such as household pots. Made from terracotta

Decorative plate from Rhodes

and faïence, they include both glazed and unglazed pieces. The metalwork on view includes examples made from copper, bronze, iron, steel and pewter. Many are covered with intricate decoration. The woodcarving products are equally impressive in their decoration. often being inlaid with motherof-pearl, ivory or silver. The wood used varies widely from walnut to fragrant cedar and wild olive Also on the mezza-

nine are disquise costumes. Their origin is thought to be in the ancient Greek drama festivals in honour of Dionysos which made use of overtly expressive masks. The puppets from the Karagkiózis theatre (see til 51) amused the audience by satirizing topical political and social life

The first floor houses popular paintings, including works by Theófilos Chatzimichaïl (see p218).

There is an excellent collection of silverware on the second floor of the museum, with displays of various ecclesiastical items such as chalices and crosses, as well as secular pieces, such as ornate

Reconstruction of the

ark from Pátra

weaponry and delicate jewellery. Examples of traditional weaving and stone-carving can be found on the third floor. The range of materials used for weaving includes lamb's wool, goat's hair, silk and plant

fibres. Traditional costumes are also on show on this floor. The decorations and design, which are frequently elaborate, vary according to the geographical region. Costumes from many different areas are on display.

### **Iewish Museum of** Greece @

Εβραϊκό Μουσείο της Ελλάδας

Níkis 39. Sýntagma. Map 6 F2. Tel 210 322 5582. M Sýntagma. **1** 1, 2, 4, 5, 9, 10, 11, 12, 15, 18, 9am-2:30pm Mon-Fri, 10am-2pm Sun. Main public hols & Jewish festivals, & 6

This small museum traces the history of Greece's

Jewish communities which date back to the 3rd century BC. The exhibits present a revealing portrait of the Sephardic Iews. who fled Spain and Portugal in the 15th century, to settle throughout Greece in the religiously

> tolerant years of the Ottoman Empire.

Among the examples of traditional costumes and religious ceremonial

instruments, one item of particular interest is the reconstruction of the ebal. This is the ark containing the Torah from the Pátra synagogue, which dates from the 1920s. It was rescued by Nikólaos Stavroulákis. founder of the museum, who has also written several books about the Greek Jews, on sale in the museum bookshop.

Moving displays of documentation record the German occupation of Greece during World War II when 87 per cent of the Jewish population here was wiped out. Over 45,000 Greeks from Thessaloníki alone were sent to Auschwitz and other concentration camps during a period of five months in 1943.



Hadrian's Arch, next to the Temple of Olympian Zeus

### Temple of Olympian Zeus @ Ναός του Ολυμπίου Διός

Corner of Amalías & Vasilíssis Olgas. Pláka **Man** 6 F3 *Tel* 210 922 6330 1 2, 4, 11. Apr-Oct: 8:30am-7pm dailv: Nov–Mar: 8:30am–3pm daily. main public hols. (free Sun, Nov-Mar.) o & limited.

The temple of Olympian Zeus is the largest in Greece.

in size. Work began on this vast edifice in the 6th century BC, in the reign of the tyrant Peisistratos, who allegedly initiated the building work to gain public favour. Although there were several attempts over many years to finish the temple, it was not completed until 650 years later.

The Roman Emperor Hadrian dedicated the temple to Zeus Olympios during the Panhellenic festival of AD 132 on his second visit to Athens. He also set up a gold and ivory inlaid statue of the god inside the temple, a copy of the original by Pheidias at Olympia (see pp170-72). Next to it he placed a huge statue of himself. Both these statues have since been lost

Only 15 of the original 104 Corinthian columns remain. each 17 m (56 ft) high = but enough to give a sense of the enormous size of this temple. which would have been approximately 96 m (315 ft) long and 40 m (130 ft)

Corinthian capitals were added to the simple Doric columns by a Roman architect in 174 BC.

The temple is situated next to Hadrian's Arch, built in AD 131. It was positioned deliberately to mark the boundary between the ancient city and the new Athens of Hadrian



The Russian Church of the Holy Trinity

### Russian Church of the Holy Trinity @

Ρωσική εκκλησία Αγίας Τρίαδας


Filellínon 21. Pláka. Map 6 F2. Tel 210 323 1090. 1, 2, 4, 5, 9, 10, 11, 12, 15, 18. 7:30–10am Mon-Fri. 7-11am Sat & Sun. main public hols. 🔣 limited.

Still in use by the Russian community, this was once the largest church in the city. Built in 1031 by the Lykodímou family (also called Nikodímou), it was ruined by an earthquake in 1701. In 1780 the Turkish voivode (governor), Hadji Ali Haseki, partly demolished the church to use its materials for the defensive wall that he built around the city. During the siege of the city in 1827, it received more damage from Greek shells fired from the Acropolis.

The church remained derelict until the Russian government restored it 20 vears later. It was then reconsecrated as the Church of the Holy Trinity.

A large cruciform building, its most unusual feature is a wide dome, 10 m (33 ft) in diameter. Its interior was decorated by the Bavarian painter Ludwig Thiersch.

> The separate belltower also dates from the 19th century, its bell a gift from Tsar Alexander II.



The remaining Corinthian columns of the Temple of Olympian Zeus



The Tomb of the Unknown Soldier in Plateía Syntágmatos

# Plateía Syntágmatos Πλατεία Συντάγματος

Sýntagma. **Map** 6 F1. **1**, 5, 9, 10, 12, 15, 18. **M** Sýntagma.

This square (also known as Sýntagma Square) is home to the Greek parliament, in the Voulí building, and the Tomb of the Unknown Soldier, decorated with an evocative relief depicting a dving Greek hoplite warrior. Unveiled on 25 March 1932 (National Independence Day), the tomb is flanked by texts from Perikles's famous funeral oration. The other walls that enclose the square are covered in bronze shields celebrating military victories since 1821.

The National Guard (évzones) are on continuous patrol in front of the tomb, dressed in their famous uniform of kilt and pom-pom clogs. They are best seen at the changing of the guard,

# National Gardens **②** Εθνικός Κήπος

Borders Vasilíssis Sofías, Iródou Attikoú, Vasilíssis Olgas & Vasilíssis Amalías, Sýntagma. Map 7 A1. M Sýntagma. 1, 3, 5, 7, 8, 10, 13, 18. dawn-dusk. Botanical Museum, zoo, cafés 7:30am-3pm daily.

Behind the Voulí parliament building this 16-ha (40-acre) park, cherished by all Athenians and formerly known as the "Royal Gardens", was renamed the National Gardens by decree in 1923. Oueen Amalía ordered the creation of the park in the 1840s; she even used the fledgling Greek navy to bring 15,000 seedlings from around the world. The gardens were landscaped by the Prussian horticulturalist Friedrich Schmidt, who travelled the world in search of rare plants

Although the gardens have lost much of their original grandeur, they remain one of the most peaceful spots in the city. Shady paths meander past small squares, park benches and ponds filled with goldfish. A huge feral cat population is also resident in the park. Remains of Roman mosaics excavated in the park and an old aqueduct add atmosphere. Modern sculptures of writers, such as Dionýsios Solomós, Aristotélis Valaorítis and Jean Moreas, can be found throughout the park. There is also a small Botanical Museum to visit. a ramshackle zoo, and cafés. South of the park lies

exhibition hall, an impressive building in use today as a conference centre. It was donated by Evángelos and Konstantínos Záppas, cousins who made their fortunes in Romania. Built by Theophil Hansen, architect of the Athens Academy (see p81), between 1874 and 1888, it also has its own gardens. The elegant café next door to the Záppeion is a pleasant place to relax and refresh after a walk around these charming, peaceful gardens.




The tranquil National Gardens

### Presidential Palace **3**

Προεδρικό Μέναρο

This former royal palace was designed and built by Ernst Ziller (see p81) in c.1878. It was occupied by the Greek Royal Family from 1890 until the hasty departure of King Constantine in 1967. It is still guarded by the evenes whose

barracks are at the top of the street. After the abolition of the monarchy, it became the official residence of the President of Greece and he still uses it today when hosting dignitaries. Its well-maintained gardens can just be seen through the iron railings.



Voulí parliament building in Plateía Syntágmatos, guarded by évzones

### Kallimármaro Stadium @

Καλλιμάρμαρο Στάδιο

Archimídous 16, Pagkráti. **Map** 7 B3. **Tel** 210 752 6386. **3** 3, 4, 11.

This huge marble structure set in a small valley by Ardittós Hill occupies the exact site of the original Panathenaic Stadium built by Lykourgos in 330-329 BC. It was first reconstructed for gladiatorial contests during Hadrian's reign (AD 117–138). then rebuilt in white marble by the wealthy Roman benefactor Herodes Atticus for the Panathenaic Games in AD 144 Neglected for many years, its marble was gradually quarried for use in new buildings or burnt down to make lime

In 1895 Geórgios Avérof gave four million drachmas in gold for the restoration of the stadium in time for the start of the first modern Olympic Games on 5 April 1896. Designed by Anastásios Metaxás, the present structure is a faithful replica of Herodes Atticus's



Some of the ornate tombs in the First Cemetery of Athens

stadium, as described in the Guide to Greece by Pausanias (see p56). Built in white Pentelic marble, it is 204 m (669 ft) long and 83 m (272 ft) wide and seats up to 60,000. Between 1869 and 1879 architect Ernst Ziller excavated the site. His finds included a doubleheaded statue of Apollo and Dionysos, one of many used to divide the stadium's running track down its length. The statue is on show in the National Archaeological Museum (see pp68-71). During the 2004 Ólympics, Kallimármaro hosted the marathon finish

# First Cemetery of Athens **3**

Πρώτο Νεκροταφείο Αθηνών

Entrance in Anapáfseos, Méts.


Map 7 A4. Tel 210 923 6118. 2,
4. 7am–sunset daily. 8 limited.

Athens' municipal cemetery, which is not to be confused with the Kerameikós, the ancient cemetery (see p88–9), is a peaceful place, filled with pine and olive trees and the scent of incense burning at the well-kept tombs.

Fine examples of 19th-century funerary art range from the flamboyance of some of the marble mausoleums to the simplicity of the Belle Epoque Kimoméni or Sleeping Girl (see p42). Created by Giannoúlis Chalepás, this beautiful tomb is found to the right of the main cemetery avenue where many of Greece's foremost families are buried.

Among the notable 19thand 20th-century figures with tombs here are Theódoros Kolokotrónis (*see p80*), British philhellene historian George Finlay (1799–1875), German archaeologist Heinrich Schliemann (*see p180*), the Nobel Prize-winning poet Giórgos Seféris (1900–71) and the actress and politician Melína Merkoúri (1922–94).

In addition to the large number of tombs for famous people that are buried here, the cemetery contains a moving, single memorial to the 40,000 Athenians who perished through starvation during World War II.



A lone athlete exercising in the vast Kallimármaro Stadium

### SHOPPING IN ATHENS

hopping in Athens offers many delights. There are street markets, quiet arcades, traditional arts and crafts shops, and designer fashion boutiques to rival Paris and New York, Most Athenians go to the triangle which is formed by Omónoja, Sýntagma and Monastiráki squares to buy everyday household items clothes and shoes. For leather goods, bargain hunters should head for Mitropóleos. Ermoú, Aiólou and nearby streets. Along the smarter Stadiou and Panepistimíou, there are worldclass iewellers and large clothing

stores. The maze of arcades in the

centre also houses smart leather-goods shops, booksellers, cafés and *ouzerís*.

The most stylish shopping is to be found in Kolonáki where some of the city's most expensive art galleries and antique shops are clustered among the foreign and Greek designer outlets selling the latest fashions. Around Athinás, Monastiráki and Pláka there is an eclectic mix of aromatic herb and spice stores, religious retailers selling icons and church candlesticks, second-hand bookshops with rare posters and prints, and catering stores packed with house-

hold goods such as pots and pans.

Colourful shadow puppet

### OPENING HOURS

Shops generally open from 8am–2pm or 9am–3pm, Monday to Saturday. On Tuesdays, Thursdays and Fridays there is late shopping from 5:30–9pm. The exceptions are department stores, tourist shops, supermarkets, florists and zacharoplasteia (cake shops) which often open for longer. Many shops close every year throughout August, the time when many Greeks take their holidays.

### DEPARTMENT STORES AND SUPERMARKETS

The main stores are **Attica** and **Notos Galleries**. They stock a wide range of beauty



Shoppers in Adrianoú at the centre of Monastiráki Flea Market



Notos Galleries, one of the largest department stores in Athens

products, clothes, gifts, and household goods. Attica is not as big as Notos Galleries but it is more exclusive.

Carrefour is a supermarket chain as is AB Vassilópoulos, which is located in the city centre. Situated close to the Olympic Station, The Mall Athens and Golden Hall are two of the city's largest covered shopping complexes, filled with outlets and restaurants. The Mall Athens also has several cinemas.

### **MARKETS**

Athens is famous for its flea markets. Monastiráki market starts early in the morning every Sunday, when dealers set out their wears along Adrianoú and neighbouring streets. Hawkers of salépi (a drink made from sesame seeds) and gypsy clarinet

players weave through the crowds

The commercial tourist and antique shops of Pandrósou and Ifaístou, which collectively refer to themselves as "Monastiráki Flea Market", are open every day. Friday, Saturday and Sunday mornings are the best times

to visit Plateía Avissynías. For food, the **Central Market** is excellent, as are the popular *laikés agorés* (street markets) selling fruit and vegetables, which occur daily in different areas. Centrally located *laikés agorés* include one on **Xeno-krátous** in Kolonáki which takes place each Friday.

Greeks buy in bulk and stallholders will find it strange if you try to buy very small quantities of things. It is not really acceptable to buy less than half a kilo (1lb) of a fruit or vegetable. In most cases, you will be given a bag to serve yourself – do not be afraid to touch, smell and even taste.

### **ART AND ANTIQUES**

As authentic Greek antiques become increasingly hard to find, many shops are forced to import furniture, glassware and porcelain from around the globe. Fortunately. however there are still reasonable buys in old Greek jewellery, brass and copperware, carpets and embroidery, engravings and prints. Some can be found at **Antiqua**, just off Plateía Svntágmatos. Kolonáki is a prime area for small, exclusive stores around Sólonos, Skoufá and their side streets. Try the Athens Design Centre for bowls, platters and vases painted in bright colours, and Serafetinídis for excellent antique kilims and carpets. Kolonáki is also the art centre with well-established galleries selling paintings and prints. The Zoumpouláki Galleries specialize in art and antiques

Monastiráki also has many antique shops. Look out for Skoutis = a store selling 19th-century iewellery and costumes. Try Martinos for beautiful, ornate icons and silverware and the Athens Gallery, which specializes in fine art and sculpture.



Antique jewellery and ornaments for sale in Monastiráki

### TRADITIONAL FOLK ART AND CRAFTS

Affordable popular folk art, crafts and souvenirs are plentiful in Monastiráki and Pláka. There are innumerable stores filled with ecclesiastical ephemera and cramped icon painters' studios. Many shops stock elegant wood carvings, rustic painted wooden trays and richly coloured flokáti rugs (see p209). Amorgós is packed with fine wood



The famous shoemaker and poet Stávros Melissinós

carvings and puppets, as seen in the Karagkiózis theatre in Maroúsi (see p151). Among the more unusual shops offering unique services is Stávros Melissinós in Psvrrí. This self-styled poet sandalmaker makes a wide variety of sturdy sandals and leather goods and is famous for handing out translations of his work as a parting gift.

The Folk Art - I.S.P.S. offers an excellent selection of different goods including tapestries, rugs and needlepoint cushions. Beautiful carved shepherds' crooks from Enirus as well as a large variety of finely crafted ceramics can be found at the fascinating Centre of Hellenic Tradition

### **JEWELLERY**

Athens is justly famed for its jewellery stores. There is no shortage in Monastiráki and Pláka, which are full

of small shops selling gold and silver. Máris. in Pláka, has a large selection of good-value classic and contemporary jewellery. Exclusive jewellers, such as Anagnostópoulos, can be found in Voukourestíou. Window displays also dazzle at the designer of worldclass fame Zolótas, whose own pieces copy museum treasures. Another famous name is that of the designer Ilías Lalaoúnis, whose collections, inspired

archaeological

sources, such as the gold of Mycenae. are eagerly sought by the rich and famous. At the llías Lalaoúnis Jewellerv Museum over 3 000 of his designs are exhibited, and there is also a workshop where you can watch the craftsmen demonstrate the skills of the goldsmith and buy some of the jewellery


#### MUSEUM COPIES

Museum shops provide some of the better buys in the city. Well-crafted, mostly tasteful copies draw on the wide range of ancient and Byzantine Greek art. They come in all shapes and sizes. from a life-size Classical statue to a simple Cycladic marble bowl Many fine reproductions of the exhibits in the **Benáki Museum** (see bb78-9) can be bought from a collection of silverware. ceramics, embroidery and iewellery in the museum shop.

The Museum of Cycladic Art (see bb74-5) has some fine Tanagran and Cycladic figurines, bowls and vases for sale. There is a large selection of reproduction statues and pottery at the National Archaeological Museum (see bb68-71) souvenir shop. Apart from the museums, the Pláka shop **Orpheus** offers good quality marble and pottery copies of Classical Greek works as well as glittering Byzantine icons.



by Classical and other Display of reproduction red- and black-figure vases for sale



Periptero in Kolonáki selling English and Greek newspapers

### BOOKS, NEWSPAPERS

All the periptera (kiosks) in the city centre sell foreign newspapers and magazines. English publications include the weekly Athens News and the monthly magazine Odyssey. Athens' wealth of bookshops includes many selling foreign language publications. Raymóndos, situated on Voukourestion offers the widest selection of foreign magazines, but for foreign books, go to the huge branch of Fleftheroudákis on Panepistimíou, with seven floors of English and Greek books, and a café, Try Politeia for books on history. archaeology and classics, and Ekdotikí Athinón for history and guide books.



One of the many designer stores to be found in Kolonáki

### **CLOTHES & ACCESSORIES**

Although there are some famous Greek designers, such as **Aslánis** who produces colourful party dresses, and **Parthénis** whose hallmark is black and white minimalism, most fashion stores concentrate on imported clothes. However, there are plenty

of high-quality clothes: every designer label can be found in the city's main fashion centre, Kolonáki. There are branches of such famous names as Gucci, Ralph Lauren and Max Mara. Such upmarket stores as Sótris, Bettina and Mohnblumchen typify the area's urban chic. For good-quality high-street fashion there is the Spanish chain Zara.

#### **KITCHENWARE**

Cavernous catering stores in the side streets around the Central Market specialize in classic Greek kitchen- and tableware. There are tiny white cups and copper saucepans used to make Greek coffee, long rolling pins for making filo pastry, and metal olive oil pourers. **Kotsóvolos** in Athínas has a huge range of cheap and cheerful equip-

ment, including traditional kantária (winemeasuring jugs), used to serve retsina in restaurants, round tatsiá (metal roasting dishes), and saganákia (two-handled pans) used for frying cheese. **Notos Home** in Omónoia stocks a good selection of kitchenware as well as furniture and other lifestyle products.

#### FOOD AND DRINK

There are myriad gourmet treats in Athens, including unusual *avgotáracho* (smoked cod roe preserved in beeswax), herbs and spices, cheeses and wines. The bakeries and zacharoplasteía (patisseries) are irresistible, brimming with delicious breads and biscuits home-made ice cream and voghurt. **Aristokratikón**, off Plateía Syntágmatos, sells luxurious chocolates and marzinan. One of Athens' best patisseries. Afoi Asimakópouloi. is full of decadent mpaklavás and crystallized fruits. Loumidis, near Omónoia, is the best place to buy freshly ground coffee.

The Central Market on Athinás is one of the most enticing places for food shopping. It is surrounded by stores packed with cheeses, olives, pistachio nuts, dried fruits and pulses such as fáva (vellow split peas) and gigantes (butter beans). You will find a range of herbs and spices at Bahar, in particular dried savory and sage, lemon verbena and saffron. Green Farm is one of a new generation of organic supermarkets.

Two enterprising cáves (wine merchants), Oino-Pnévmata in Irakleítou and Cellier in Kriezótou, offer a broad range of wines and spirits from various small Greek wineries. Vrettós in Pláka has an attractive and varied display of own-label spirits and liqueurs.



A crammed Athenian kitchenware store

### **DIRECTORY**

### DEPARTMENT STORES AND SUPERMARKETS

### AB Vassilópoulos

Stadíou 19, Sýntagma. **Map** 2 F5.

Tel 210 322 2405. One of several branches.

### Attica

Panepistimíou 9, Sýntagma. **Map** 2 F5. **Tel** 211 180 2600.

### Carrefour

Agiou Dimitríou 1, Alimos.

### Golden Hall

Kifisías 37a, Maroúsi. **Tel** 210 680 3450.

### **Notos Galleries**

Aiólou 99 and Lykoúrgou 26, Omónoia. **Map** 2 E4. *Tel* 210 324 5811.

### The Mall Athens

Andrea Papandreou 35, Maroúsi.

Tel 210 630 0000.

### **MARKETS**

### **Central Market**

Athinás, Omónoia.

Map 2 D4.

### Monastiráki

Adrianoú & Pandrósou, Pláka. **Map** 6 E1.

#### Xenokrátous

Xenokrátous, Kolonáki. **Map** 3 C5.

### **ART AND ANTIQUES**

### Anita Patrikiadou

Pandrósou 58, Monastiráki. **Map** 6 D1. **Tel** 210 325 0539.

### **Antiqua**

Amaliás 2, Sýntagma. **Map** 4 F2. **Tel** 210 323 2220.

### Athens Design

Valaritou 4, Kolonáki. **Map** 2 F5. **Tel** 210 361 0194.

### Athens Gallery

Pandrósou 14, Pláka. **Map** 6 D1. **Tel** 210 324 6942.

### Katerina Avdelopoulou-Vonta

Lykavittoú 8, Kolonáki. Map 3 A5. Tel 210 361 6386.

### Martínos

Pandrósou 50, Pláka. **Map** 6 D1.

### Serafetinídis

Pat. loakim 21, Kolonáki. **Map** 3 B5. **Tel** 210 721 4186.

### **Skoutis**

Dimokritou 10, Kolonáki. **Map** 3 A5. **Tel** 210 361 3557.

### Zoumpouláki Galleries

Kriezótou 7, Kolonáki. **Map** 2 F5. **Tel** 210 362 9980. One of three branches.

## TRADITIONAL FOLK ART AND CRAFTS

### Amorgós

Kódrou 3, Pláka. **Map** 6 E1. **Tel** 210 324 3836.

### Centre of Hellenic

**Tradition**Mitropóleos 59 (Arcade) –

Pandrósou 36, Monastiráki. **Map** 6 D1. **Tel** 210 321 3023.

### Folk Art - I.S.P.S.

Filellinon 14, Sýntagma. **Map** 6 F1.

**Tel** 210 325 0240.

### Stávros Melissinós

Ag. Theklas 2, Psyrrí. **Map** 2 D5. **Tel** 210 321 9247.

### JEWELLERY Tsa

### Anagnostópoulos

Voukourestíou 8, Kolonáki. Map 2 F5. Tel 210 360 4426.

### Ilías Lalaoúnis Jewellery Museum

Karyatidon & P. Kallisperi 12, Akropoli. **Map** 6 D3. **Tel** 210 922 1044.

#### Máris

Ifaistou 5, Pláka.

Map 6 D1.

Tel 210 321 9082

#### Zolótas

Stadiou 9 & Kolokotroni, Kolonáki. **Map** 2 F5. **Tel** 210 322 1222

#### MUSEUM COPIES

### Orpheus

Pandrósou 28B, Pláka. **Map** 6 D1. **Tel** 210 324 5034.

### BOOKS, NEWSPAPERS AND MAGAZINES

### Ekdotikí Athinón Akadímias 34. Kolonáki.

**Map** 2 F5. **Tel** 210 360 8911.

### Eleftheroudákis Panepistimíou 17.

Kolonáki. **Map** 2 F5. **Tel** 210 325 8440.

### Politeia

Asklipiou 1–3 & Akadímias, Pefkakia. **Map** 2 F4. **Tel** 210 360 0235.

### Raÿmóndos

Voukourestíou 18, Kolonáki. **Map** 2 F5. **Tel** 210 364 8189.

## CLOTHES & ACCESSORIES

### Aslánis

Iraklitou 6, Kolonáki. **Map** 3 A4. **Tel** 210 360 0049.

#### Bettina

Pindarou 40, Kolonáki. **Map** 3 A5. **Tel** 210 339 2094.

#### Gucci

Tsakálof 27, Kolonáki. **Map** 3 A5. **Tel** 210 360 2519.

#### Max Mara

Akadímias 14, Kolonáki. **Map** 3 A5. **Tel** 210 360 2142.

### Mohnblumchen

Plateía Dexamenís 7, Dexaméni. **Map** 3 B5. **Tel** 210 723 6960.

#### Parthénis

Dimokrítou 20, Kolonáki. **Map** 3 A5. **Tel** 210 363 3158.

### Ralph Lauren

Voukourestíou 11, Kolonáki. **Map** 3 A5. **Tel** 210 361 7122.

### Sótris

Anagnostopoúlou 30, Kolonáki. **Map** 3 A4. **Tel** 210 363 9281. One of two branches.

#### Zara

Skoufa 22, Kolonáki. **Map** 3 A5. **Tel** 210 363 6340. One of several branches.

## KITCHENWARE

### Kotsóvolos

Athínas 52, Omónoia. **Map** 2 D4. **Tel** 210 289 9600.

### Notos Home

Plateía Kotzia, Omónoia. **Map** 2 D4. **Tel** 210 374 3239.

### FOOD & DRINK

### Afoi Asimakópouloi Chariláou Trikoúpi 82.

Exárcheia.

Map 3 A3.

Tel 210 361 0092.

#### Aristokratikón

Karagiórgi Servías 9, Sýntagma. **Map** 2 E5. **Tel** 210 322 0546.

#### Bahar

Evripídou 31, Omónoia. **Map** 2 D4. **Tel** 210 321 7225.

#### Cellier

Kriezótou 1, Kolonáki. **Map** 3 A5. **Tel** 210 361 0040.

### **Green Farm**

Dimokrítou 13, Kolonáki. **Map** 3 A5. **Tel** 210 361 4001.

#### Loumidis

Aiolou 106, Omónoia. **Map** 2 E4. **Tel** 210 321 1461.

#### Oino-Pnévmata

Irakleítou 9A, Kolonáki. **Map** 3 A5. **Tel** 210 360 2932.

### Vrettós

Kydathinaíon 41, Pláka. **Map** 6 E2. **Tel** 210 323 2110.

### ENTERTAINMENT IN ATHENS

thens excels in the sheer variety however, entertainment means lateof its open-air summer enter

tainment Visitors can go to outdoor showings of the latest film releases, spend lazy evenings in garden bars with the heady aroma of jasmine, or attend a concert in the atmospheric setting of the Herodes Atticus Theatre, which sits beneath the Acropolis.

The Mousikís Mégaron Concert Hall has given the city a firstclass classical concert venue and draws some of the best names in the



Athone listings magazine

night dining in tavernas, followed by

bar- and club-hopping until the early hours. There is also an enormous number of large discotheques music halls and intimate rempétika clubs. playing traditional Greek music, throughout Athens. Whatever your musical taste. there is something for everyone in this lively city. Sports and outdoor facilities are also

widely available, in particular watersports, which are within easy reach of music world. For most Athenians. Athens along the Attic coast.

### LISTINGS MAGAZINES

The most comprehensive Greek weekly listings magazine is Athinorama which is published on Thursdays. It lists events and concerts, and the latest bars and clubs. The English language publications such as the weekly Athens News and the bimonthly Odyssey also have listings sections. All publications are generally available at kiosks.

### BOOKING TICKETS

Although it is necessary to book tickets in advance for the summer Athens Festival (see p46) and for concerts at the Mégaron Concert Hall, most theatres and music clubs sell tickets at the door on the day of the performance. However, there is also a central ticket office.

open daily from 10am to 4pm, located near Plateía Syntágmatos, where tickets can be purchased for concerts at both the Mégaron Concert Hall and for the various events of the summer Athens Festival (see p46).

### THEATRE AND DANCE

There are many fine theatres scattered around the city centre often hidden in converted Neo-Classical mansion houses or arcades. Numerous popular revues that combine an entertaining mixture of contemporary political satire and comedy are regularly performed in theatres such as the Lampéti.

Some excellent productions of 19th-century Greek and European plays are staged at the National Theatre. Playhouses such as the



Ibsen at the Evros Theatre, Psyrrí

Evros. Athinón. Alfa and Vrettánia also mount Greeklanguage productions of works by well-known 19thand 20th-century playwrights such as Ibsen

The major classical venues, including the National Theatre. put on contemporary dance and ballet as well as plays and operas. The Dóra Strátou Dance Theatre on Filopáppos Hill performs traditional regional Greek dancing nightly between May and September.



The Dóra Strátou Dance Theatre performing traditional Greek dancing outdoors



The doorway to the outdoor Refresh Dexamení cinema

#### CINEMA

Athenians love going to the cinema, especially from late May to September when the warm weather means that local open-air cinemas are open. All foreign-language films are subtitled, with the exception of children's films which are usually dubbed. The last showing is always at 11pm, which makes it possible to dine before seeing a movie.

The city centre has several excellent, large-screen cinemas showing the latest international releases. Ideál, Elly and Astor Nescafé are large, comfortable, indoor cinemas equipped with Dolby Stereo sound systems. The Alphaville-Bar-Cinema and Aavóra tend to show a comprehensive range of art-house and cult movies.

Athenians like to hang out at the bars and tavernas next to open-air cinemas, such as

Refresh Dexamení in Kolonáki or the Riviéra in Exarcheía. before catching the last performance. The acoustics are not always perfect but the relaxed atmosphere, in the evening warmth, with street noises. typically cats and cars, permeating the soundtrack. is an unforgettable experience. These cinemas seem more like clubs. with tables beside the seats for drinks and snacks. The outdoor

**Thiseíon** cinema comes with the added attraction of a stunning view of the Acropolis.

### CLASSICAL MUSIC

The annual Athens Festival held throughout the summer. attracts the major international ballet and opera companies. orchestras and theatrical troupes to the open-air Herodes Atticus Theatre. which seats 5,000 people, and to other venues around the city. This has always been the premier event of the classical music calendar In 1991, the Mousikís Mégaron Concert Hall was inaugurated, providing Accordionist a vear-round venue for in Plateía Kolonakiou opera, ballet and classical music performances. This majestic marble building

This majestic marble building contains two recital halls with superlative acoustics, an exhibition space, a shop and a restaurant. The Olympia Theatre is home to the **Lyrikí Skiní** (National Opera), and stages excellent ballet productions as well as opera

Details of concerts held at cultural centres such as the **French Institute** can be found in listings magazines and newspapers.

### TRADITIONAL GREEK MUSIC

The lively Greek music scene thrives in a variety of venues throughout central Athens. The large music halls of Syngróu advertise on omnipresent billboards around the city. Posidonio, Athinón Arena and Stavros tou Notou attract the top stars and their loyal fans. The more old-fashioned venues in Pláka, such as Zoom and Mnisikléous, offer more intimate surroundings for the haunting sounds of rembétika music, which

draws its inspiration and defiant stance from the lives of the urban poor.

Rempétiki Istoría and Taksími are two of the places at which you can hear genuine bouzouki (Greek mandolin) music. Both bars have well-known bouzouki players, and reasonable prices.

Mpoémissa attracts a much younger crowd, more concerned with dancing the night away than with the authenticity of the music.



A classical concert at the Herodes Atticus Theatre

## ROCK AND

International acts usually perform at large stadiums or the open-air Lykavittós Theatre as part of the annual Athens Festival. The Gagarin 205 Live Music Space, a successfully converted cinema, also attracts the very cream of foreign and Greek rock bands. Greek bands can be enjoyed at the An Club, which offers patrons the intriguing prospect of Greek rock-and-roll dinner dancing.

The city's premier jazz venue is the Half Note Jazz Club. The club is housed in a former stonemason's workshop and is located opposite the First Cemetery. The Half Note is a cosy and popular venue, presenting the best of foreign contemporary jazz.

Alternatively, to hear Afro-Latin music, head for **Cubanita Havana Club** which features Cuban bands whose performances are often as lively as their music.



Live music in one of the city's popular rock clubs

### **NIGHTCLUBS**

Athens is a hive of bars and nightclubs that come and go at an alarming rate. The up-and-coming areas of town are Gazi and Psyrfi, where a number of trend-setting barrestaurants have opened: the best, such as Gazarte and Hoxton, also have dance floors. Large clubs such as Balux and Privilege offer special DJ nights and are based in Athens in the winter and move to surprise locations on the Attica coast in summer.



Marathon runner in Athens retracing the path of his ancestors

#### **SPORT**

Most taxi drivers will reel off their favourite football team to passengers before they have had a chance to mention their destination. Such is the Athenian passion for football that the two main rival teams. Panathenaïkós and Olympiakós are always the subject of fervent debate. Each team is backed by a consortium of private companies, each of which also owns a basketball team of the same name. Football matches are played every Wednesday and Sunday during the September to May season. The basketball teams play weekly, in what is the latest popular national sport.

Lack of adequate parkland within the city means that joggers are a rare sight, despite the annual **Athens Open Marathon** every October. The athletes run from Marathon

to the Kallimármaro Stadium in the centre of Athens (see p113). The Olympiakó Stadium in Maroúsi seats 80,000 and was built in 1982. Its glass roof was designed by Spanish architect Santiago Calatrava for the 2004 Olympic Games, The Panathenaïkós football team are based here. It has excellent facilities for all sports and includes an indoor sports hall, swimming pools and tennis courts in its 100 ha (250 acres) of grounds. The Karaïskáki Stadium in Néo Fáliro is the home of the Olympiakós football team. There are also facilities there for many other sports including

volleyball and basketball. Another famous event is the **Acropolis Rally**, a celebration of vintage cars, held around the Acropolis every spring. It attracts some 50 to 100 cars.

Outside the city centre, there are more facilities on offer, including bowling at the Bowling Centre of Piraeus and golf at the fine 18-hole Glyfáda Golf Course, which is located close to the airport. Tennis courts are available for hire at various places, including the Pefki Tennis Club.

Proximity to the Attic coast means that a large variety of watersports is on offer. Windsurfing and water-skiing are widely available on most beaches. Contact the Hellenic Water-Ski Federation for details of water-skiing schools offering tuition. There are several scuba-diving clubs, such as the Aegean Dive Centre, offering lessons for all levels.



Basketball, an increasingly popular national sport among the Greeks

### DIRECTORY

### THEATRE AND DANCE

#### Δlfa

Patision 37 & Stournári. Exárcheia. Map 2 F2. Tel 210 523 8742.

### **Athinón** Voukourestiou 10

Kolonáki. Map 2 E5. Tel 210 331 2343

### Dóra Strátou Dance Theatre

Filonánnou Hill Filopáppou. Map 5 B4.

Tel 210 921 4650.

### Lampéti

Leof Alexándras 106. Exárcheia. Map 4 D2. Tel 210 646 3685

### **National Theatre**

Agíou Konstantínou 22. Omónoia.

Map 1 D3 Tel 210 522 3242.

### Vrettánia

Panepistimíou 7. Sýntagma. Map 2 E4. Tel 210 322 1579.

### CINEMA

### Aavóra

Ippokrátous 180. Exárcheia. Map 2 E4. Tel 210 646 2253.

### Alphaville-Bar-Cinema

Mavromicháli 168, Neápolis.

Map 2 F4. Tel 210 646 0521.

### Astor Nescafé

Stadiou 28. Kolonáki. Map 2 E5. Tel 210 323 1297.

### **Attikon Cinemax** Class

Stadiou 19, Kolonáki. Map 2 E5. Tel 210 322 8821.

Akadimias 64. Omónoia. Map 2 E3. Tel 210 363 2789.

Panepistimíou 46, Omónoia. Map 2 E4. Tel 210 382 6720.

### Refresh Devamení

Plateia Devamenis Dexamení, Map 3 B5.

Tel 210 362 3942

#### Riviéra

Valtetsioú 46. Exárcheia, Map 2 F3. Tel 210 384 4827

#### Thiseion

Apostólou Pávlou 7. Thiseio. Map 5 B2. Tel 210 347 0980

### Village Cinemas

Tel 801 100 9191. www.villagecinemas.gr

### CLASSICAL MUSIC

### French Institute

Sína 31 Kolonáki Map 3 A4.

## Tel 210 339 8600

### Herodes Atticus Theatre

Dionysíou Areopagítou, Acropolis, Map 6 C2. Tel 210 323 9132.

### Lvrikí Skiní. Olympia Theatre

Akadimías 59. Omónoia. Map 2 F4. Tel 210 361 2461.

### Mousikís Mégaron Concert Hall

V Sofías & Kókkali. Stégi Patrídos, Map 4 F4. Tel 210 728 2333.

### TRADITIONAL GREEK MUSIC

#### Athinón Arena

Peiraios 166, Gazi. Map 1 A5. Tel 210 347 1111.

### Mnisikléous

Mnisikléous 22. Pláka. Map 6 D1.

### Tel 210 322 5558.

### Mpoémissa

Solomoú 13-15, Exárcheia. Map 2 D2. Tel 210 383 8803

#### Posidonio

Poseidónos 18 Ellinikó Tel 210 894 1033

### Rempétiki Istoría

Ippokrátous 181. Neánoli Map 3 C2 Tel 210 642 4937

#### Stavros tou Notou

Frantzi & Thiránou 37 Néos Kásmas Tel 210 922 6975

#### Taksími

C. Trikoúpi & Isávron 29. Neápoli. Man 3 A2

Tel 210 363 9919.

#### 700m

Kvdathinaíon 39. Pláka. Map 6 F2. Tel 210 322 5920

### ROCK, JA77 AND ETHNIC MUSIC

### An Club

Solomoú 13-15. Exárcheia. Map 2 F2 Tel 210 330 5056.

### Cubanita Havana Club

Karaiskáki 28. Psvrrí. Map 1 C5. Tel 210 331 4605.

### Gagarin 205 Live Music Space

Liosíon 205. Attiki.

Map 1 C1. Tel 210 854 7600.

### Half Note Jazz Club

Trivonianoú 17. Mets.

Map 6 F4. Tel 210 921 3310.

### Lykavittós Theatre Lykavittós Hill.

Map 3 B4. Tel 210 722 7209.

### NIGHTCLUBS

### Akrotiri

Vas. Georgiou 11, Agios Kosmas

Tel 210 985 9147.

#### Raluv

Vas Konstantinou 58h Glyfáda

Tel 210 894 1620

#### Gazarto

Voutadon 32-34, Gazi. Map 1 A5.

Tel 210 346 0347

Hoyton

Voutádon 42. Gazi. Map 1 A5. Tel 210 341 3395.

#### Icland

Limanakia Vouliagmenis, Athens-Sounio Rd.

Tel 210 965 3563

### Privilege

Deligianni 50 & Georganta, Kifisiá, Tel 210 801 8340.

### SPORT

### Aegean Dive Centre

Zamanou 53 & Pandhoras. Glvfáda. Tel 210 894 5409.

www.adc.gr

### **Bowling Centre** of Piraeus

Profítis Ilías. Kastélla Tel 210 412 7077.

### Glvfáda Golf Course

Panopis 15 & Kypros, Glvfáda.

### Tel 210 894 6459.

### Hellenic Water-Ski Federation

Leof Possidónos. 16777 Athens. Tel 210 994 4334.

### Karaïskáki Stadium

Néo Fáliro Tel 210 481 2736.

### Olympiakó Stadium

Leof Kifisías 37. Maroúsi. Tel 210 683 4060

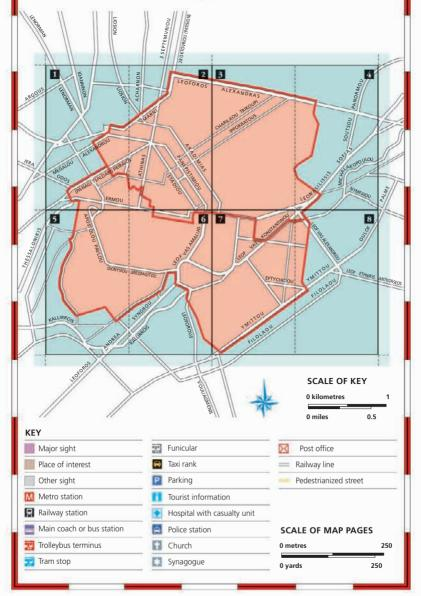
### Pefki Tennis Club

Peloponnissou 1-3. Ano Pefki. Tel 210 806 6162.

### ATHENS STREET FINDER

ap references given for sights in Athens refer to the maps on the following pages. References are also given for Athens hotels (see pp264–7), Athens restaurants (see pp284–8) and for useful addresses in the Survival Guide section (see pp302–27). The first figure in the

reference tells you which Street Finder map to turn to, and the letter and number refer to the grid reference. The map below shows the area of Athens covered by the eight Street Finder maps (the map numbers are shown in black). The symbols used for sights and features are listed in the key below.



## Street Finder Index

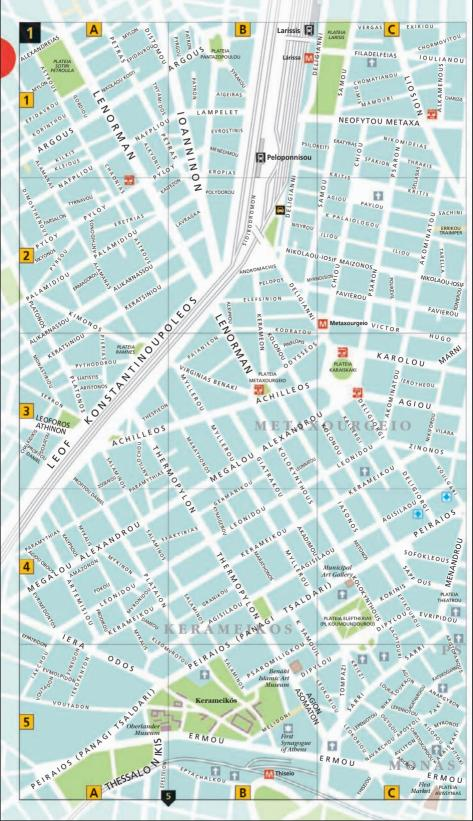
oticet i	iiiac	I IIIGCA					
		Aiginitou	4 E5	Andrea Metaxa	2 F3	Artemonos	6 F5
ABBREVIATION	NS .	Aigyptou	2 E1	Andrea Syngrou,		Artis	7 C5
	os, Agía	Aigyptou	8 D2	Leoforos	5 C5	Artotinis	8 E4
(sai		Aineiou	8 D4	Andromachis	1 B2	Arvali	5 C4
	fóros	Ainianos	2 E1	Andromedas	8 E5	Aryvvou	8 D5
(ave	enue)	Aioleon	5 A3	Androutsou, G	5 B5	Asimaki Fotila	2 F1
PI Plat		Aiolou	6 D1	Anexartisias	3 A2	Asklipiou	2 F4
(sqi	uare)	Aischylou	2 D5	Anexartisias,		Asopiou	3 B1
	,	Aischynou	6 E2	Plateia	2 D2	Aspasias	7 C3
Note: Squares an		Aisopou	1 C5	Angelikara	5 C3	Asteroskopeion	5 B2
avenues are index their name followe		Aitherias	5 A3	Angelikis		Astrous	1 A1
Plateía or Leofóros		Aixoneon	5 A1	Chatzimichali	6 E1	Astydamantos	8 D3
Triatera or Ecororos		Akadimias	2 E3	Antaiou	5 A3	Athanasias	7 C3
		Akadimou	1 B4	Anthidonos	1 A2	Athanasiou	
		Akakion	2 D1	Anthippou	7 B4	Diakou	6 E3
Α		Akamantos	5 B1 7 B4	Antifilou Antifontos	4 E5	Athens Academy	2 F4
Achaiou	3 B5	Akarnanos	1 C3	Antilochou	7 B3 1 A3	Athens Megaron	
Acharnon	2 D2	Akominatou		Antimachidou	6 D4	Concert Hall	4 E4
Achilleos	1 A3	Akronos Aktaiou	8 D3 5 B1	Antinoros	7 C1	Athinaidos	2 D5
Achilleo	1 73	Alamanas	1 A1	Antiopis	8 E5	Athinaion	
Paraschou	3 B1	Alastoros	4 E1	Antisthenous	6 D5	Efivon	4 D4
Acropolis	6 D2	Alchimou	6 D4	Antonio Fratti	5 C3	Athinas	2 D5
Acropolis Museum	6 D2	Aldou	0 04	Apokafkon	3 B3	Athinogenous	8 D2
Adanon	8 F2	Manoutiou	4 E2	Apollodorou	6 E4	Athinon,	4.42
Adrianou	5 C1	Alektoros	7 C4	Apolloniou	5 A3	Leoforos	1 A3
Adrianoupoleos	5 A1	Alexandrou Soutsou	3 A5	Apolloniou,		Avanton	5 A1
Aetionos	6 F5	Alexandras	4 E4	Plateia	5 A3	Averof Avgerinou	2 D2 4 E1
Afaias, Plateia	5 A1	Alexandras,		Apollonos	6 E1	Avissynias,	4 6 1
Afroditis	6 E2	Leoforos	2 E1	Apostoli	1 C5	Plateia	1 C5
Aftokratoron		Alexandreias	1 A1	Apostolou		Avlichou	7 A5
Angelon	3 A1	Alexandrou Palli	4 D1	Pavlou	5 B1	Avliton	1 C5
Aftokratoros		Alexandrou-		Appianou	8 D3	Avrammiotou	2 D5
Irakleiou	2 E1	poleos	4 F4	Arachosias	4 F5	Axariou	8 F5
Aftomedontos	7 B2	Alfeiou	4 E1	Arachovis	2 F3	7 0.01100	0.5
Agaristis	7 A5	Alikarnassou	1 A3	Arakynthou	5 A4	В	
Agatharchou	1 C5	Alitsis	2 D1	Aratou	7 B3	_	
Agathiou	3 B2	Alkaiou	4 F5	Archelaou	7 C2	Benaki Museum	7 A1
Agathokleous	7 A5	Alkamenous	1 C1	Archilochou	6 D5	British Archaeolo-	
Agathonos	2 D5	Alketou	7 C4	Archimidous	7 A4	gical School	3 C5
Agelaou	7 B5 7 B5	Alkidamantos	5 A2	Archyta	7 B3	Byzantine	7.04
Ag Artemiou	7 C5	Alkimachou	8 D1	Ardittou	6 F3	Museum	7 B1
Ag Paraskevis Agias Eirinis	2 D5	Alkippou Alkiviadou	1 B2 2 D2	Areos Aretaielon	6 D1 4 E5	C	
Agias Eleousis	2 D5	Alkmaionidon	8 D2	Aretaiou	4 E3	•	
Agias Filotheis	6 E1	Alkmanos	4 E5	Argenti	6 D5	Central Market	2 D4
Agias Theklas	2 D5	Alkyonis	1 A1	Argentinis	0 03	Chairefontos	6 E2
Agias Varvaras	8 D5	Almeida	5 B4	Dimokratias, Pl	3 B1	Chalkidikis	1 A3
Aginoros	5 A1	Almopias	4 F4	Argolidos	4 F1	Chalkidonos	8 E2
Agioi Theodoroi	2 D5	Alopekis	3 B5	Argous	1 A1	Chalkokondyli	2 D2
Agion		Alsos	4 E5	Argyriou	5 C4	Chaonias	1 A1
Anargyron	1 C5	Alsos		Argyroupoleos	4 D2	Charalampl	3 B2
Agion Asomaton	1 B5	Eleftherias	4 D4	Arianitou	3 B2	Charidimou	7 C5
Agion Panton	4 E2	Alsos		Arionos	1 C5	Charilaou	2 E4
Agios Dionysios	2 F5	Pagkratiou	7 C3	Aristaiou	6 E5	Charilaou	
Agios Nikolaos		Alsos Syngrou	8 E1	Aristarchou	8 D3	Trikoupi	5 B5
Ragavas	6 E2	Alyos	4 E5	Aristeidou	2 E5	Charissis	1 C1
Agios Savvas	4 E2	Amaliados	4 F2	Aristippou	3 B4	Charitos	3 B5 6 D3
Agiou Dimitriou	2 D5	Amazonon	1 A4	Aristodimou	3 C4	Chatzichristou Chatzigianni	
Agiou Dimitriou	4 F1	Amerikis	2 F5	Aristofanous	1 C4	Chatzigianni Chatzikosta	4 D5 4 F3
Agiou Fanouriou	8 D3	Amfiktyonos	5 B1	Aristogeitonos	2 D4		6 D5
Agiou Isidorou	8 F3	Ampati	5 C4	Aristogeitonos	5 A5	Chatzimichali Chatzipetrou	6 E5
Agiou Isidorou	3 A3	Ampelakion	4 E2	Aristokleous	8 E4	Chavriou	2 E4
Agiou Konstantinou	1 C3	Amvrosiou Frantzi	6 D5	Aristonikou Aristonos	7 A4 1 C3	Cheironos	7 C2
Agiou Markou	2 D5		5 B4	Aristoteli Kouzi	4 E2	Chersonos	3 A4
Agiou Nikolaou	5 B4	Amynandrou Amynta	7 B2	Aristotelous	2 D3	Chionidou	7 B5
Agiou Nikolaou,	3 54	Anacharsidos	7 B4	Aristotelous	5 A5	Chiou	1 C2
Plateia	8 E3	Anagnosto-	, 54	Aristoxenou	7 C3	Chloridos	5 A1
Agiou Orous	1 A4	poulou	3 A4	Aritis	8 E4	Choida	3 C4
Agiou Pavlou	1 C2	Anakreontos	8 E5	Arkadon	5 A4	Chomatianou	1 C1
Agiou		Analipseos	8 E5	Arkados	3 B2	Chormovitou	1 C1
Spyridonos	7 B2	Anapiron		Arkesilaou	6 E5	Chremonidou	8 D4
Agisilaou	1 B4	Polemou	4 D4	Arktinou	7 B2	Christianou-	
Agkylis	6 E5	Anastasiou		Armatolon Kai		poleos	6 D5
Aglaonikis	6 E4	Gennadiou	3 C1	Klefton	4 D2	Christokopidou	1 C5
Aglavrou	5 C5	Anastasiou		Armeni-vraila		Christou	
Agnanton	5 A4	Tsocha	4 E2	Petrou	3 A1	Lada	8 F3
Agrafon	5 A4	Anaxagora	2 D4	Armodiou	2 D4	Christou	
Agras	7 B3	Anaxagora	8 F3	Arnis	4 E5	Vournasou	4 E3
Aidesiou	7 B4	Anaximandrou	8 D4	Arrianou	7 B2	Chrysafi	7 B4
Aidonon	4 D1	Ancient Agora	5 C1	Arsaki	2 E4	Chrysanthou	
Aigeiras	1 B1	Andrea Dimitriou	8 E2	Arsinois	8 E3	Serron	3 B3

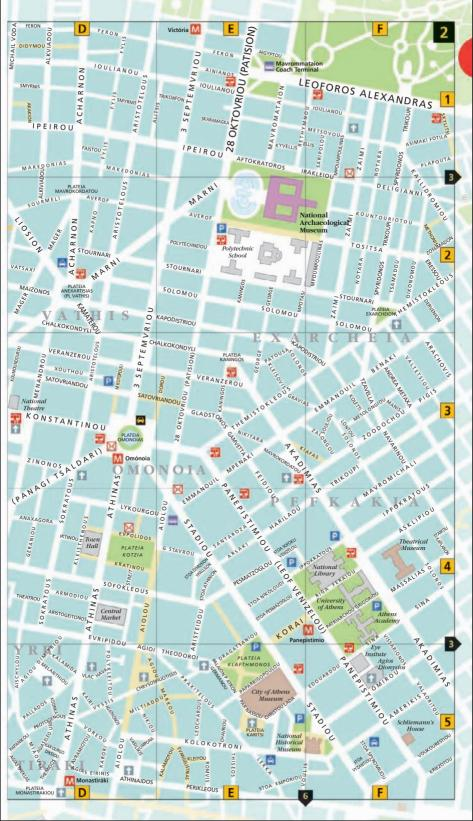
Chryso	lora 3 A	A2	E		F		Glykonos	3 B5
Chryso			_		-		Gordiou	1 A1
tissis			Edouardou	2 F5	Faidonos	8 D3	Gorgiou	6 F3
			Efatosthenous	7 B3	Faidras	5 B1	Granikou	1 B4
	stomou		Efesteion	1 A5	Faidrou	7 C2	Gravias	2 E3
	rnis, Leof 8 [	05	Efforionos	7 B3	Fainaretis	5 C3	Greek Folk Art	2 23
			Efmolpou	6 F2	Faistou	2 D1	Museum	6 F2
	stomou		Efpatorias	4 F2	Falirou	5 C5		8 D2
Smy		E3	Efpatridon	1 A4	Fanarioton	3 C2	Grigoriou	
			Efroniou	7 C2	Farmaki	6 E2	Grigoriou Labraki	5 A5
	Athens		Efthimou	7 B5	Farsalon	1 A2	Grigoriou	2.62
Mus	eum 2 I		Eftychidou	7 C3	Favierou	1 C2	Theologou	3 C3
				3 A2	Feidiou	2 E3	Grivogiorgou	4 D5
D			Eirinis Athinaias				11	
Dafnor	mili 3 A		Ekalis	7 B4	Ferekydou	7 B4	Н	
Daidal		E2	Ekataiou	6 E5	Feron	2 D1	Hadrian's	
Damag		A E	Ekfantidou	8 D4	Figaleias	5 B2	Arch	6 E2
		DE	Ekklision	8 E5	Filadelfeias	1 C1	Harilaou	
Damar			Elas Artemisiou	1 A4	Filasion	5 A2	Trikoupi	2 F3
Damas			Elefsinion	1 B2	Filellinon	6 F2	Hephaísteion	5 C1
Damas			Eleftheriou		Filetairou	7 B5	Hill of the	3 (1
Damed			Venizelou	4 E3	Filikis Etairias,			E 42
Dania	5 1		Eleftheriou		Plateia	3 B5	Nymphs	5 A2
Dapon	te <b>3 I</b>	B2	Venizelou	7 A1	Filimonos	4 E3	1	
Daskal	ogianni 4 [	D2	Eleftheriou		Filoktitou	7 C5	1	
Defner	6	F4	Venizelou, Pl	8 E5	Filolaou	7 B5	lakchou	1 A5
Deinar	chou 5 (	C4	Ellanikou	7 B2	Filopappos Hill	5 B3	lasiou	4 D5
	tharous 5 A		Ellinos	7 B4		5 B4	lasonos	1 B3
Deinok		DE.			Filopappou		latridou	4 D4
Deinos		ee l	Ellis	2 E1	Filota	5 A3	Iera Odos	1 A4
Dekele		E2	Emmanouil		First Cemetery of		lerofanton	1 A5
			Benaki	2 E3	Athens	7 A4	leronos	8 D3
Delfon			Empedokleous	7 B4	Flessa	6 E1	lerotheou	1 C3
Deligia		B2	Epidavrou	1 A1	Foinikos	7 C5		
Deligia		F2	Epifanou	5 C3	Foivou	6 F2	Ifaistou	5 C1
Deligio	rgi 1 (		Epikourou	1 C4	Fokaias	8 E2	Ifikratous	8 D3
Derver	ion 2		Epiktitou	7 C3	Fokaias	8 F5	Igiou	5 A1
Dexiled	6		Epimenidou	6 E2	Fokianou	7 B2	Igisandrou	7 B4
Dexipp				7 B4	Fokionos	6 E1	Ignatiou	7 C5
Diagor			Epimitheos	1 B5	Fokou	1 A4	Iktinou	2 D4
Didoto			Eptachalkou				Iliados	7 B5
			Eratosthenous	7 B2	Fokylidou	3 A4	Iliodorou	7 B3
Didym	ou <b>2 [</b>		Eratyras	1 C1	Formionos	8 D2	Iliou	1 C2
Digeni			Erechtheion	6 D2	Fotakou	5 C4	Ilioupoleos	6 F5
Akri			Erechtheiou	6 D3	Fotiadou	7 A3	Ilision	4 F5
Dikaiar			Erechtheos	6 D2	Fotomara	6 D5		
Dikaio	J 5 (		Eressou	2 F2	Frantzi		Inglesi	6 E4
Dilou	8		Eretrias	1 A2	Kavasila	3 B2	loanni	
Dimis	10		Ergotimou	8 D2	Frouda	4 D1	Athanasiadi	4 F2
Dimitre			Erifylis	8 D2	Frynichou	6 E2	Ioanni Grypari	5 A5
Dimits					Frynis	7 C3	Ioanni Iakovo	
Dimocl			Ermagorou	1 A2	Frynonos	7 B5	Mager	2 D2
			Ermionis	7 C2			Ioanninon	1 B1
Dimofo			Ermou	1 B5	Fthiotidos	4 F1	loannou	
Dimok			Errikou		Fylis	2 D1	Gennadiou	3 D5
Leof		E3	Traimper	1 C2	Fyllidos	5 A1	lofontos	8 D2
Dimok			Erysichthonos	5 A1			Iolis	6 F4
Dimost	thenous 1 A	A2	Erythraias	8 E5	G		Ionias, N	7 C5
Dimou	litsa		Erythraias	8 F4	Galateias	5 A1	lonon	5 A3
Parg	as <b>4</b> l		Eslin	4 F2	Galinou	5 B4		3 A3
Diocha			Ethnarchou		Gamvetta	2 E3	lonos	7.04
Diofan			Makariou	8 F3		2 23	Dragoumi	7 D1
Dioger			Evangelismos	3 C5	Gargarettas, Plateia	6 D4	losif	
Diome			Evangelismos	7 C1			Momferratou	3 B1
					Garibaldi	5 C3	losif Ton Rogon	6 E3
Dionys			Evangelistrias	2 E4	Garnofsky	5 C3	loulianou	1 C1
		DZ	Evangellou		Gazias	8 F1	loustinianou	2 F1
Dionys			Martaki, Pl	8 D4	Gedrosias	4 F5	Ipeirou	2 D1
			Evdoxou	6 E5	Gelonos	4 E3	lpitou	6 E1
Dionys			Evelpidos		Gennadeion	3 C4	Ipparchou	6 E5
Efes		D1	Rogkakou	3 A4	Gennaiou		Ippodamou	7 B3
Dionys			Evgeniou		Kolokotroni	5 A4	Ippokrateio	4 F3
Ther	ianou 3 A	A1	Voulgareos	7 A4	George	2 E3	Ippokratous	2 E4
Diosko		B3	Evmenous	7 B4	Georgiou B,		Ippomedontos	7 C2
Diosko			Evmenous	7 C5	Leoforos V	7 B1	Ipponikou	6 D5
Dipylo			Evmolpidon	1 A5	Geraniou	2 D4	Irakleidon	5 A1
Distor			Evneidon	1 A5	Germanikou	1 B4	Irakleitou	3 A5
Dodek			Evpolidos	2 D4	Gerodimou	4 D2		
Dodek	ui ii 30 u 0 i		Evrimedontos				Irakleous	6 D4
	rio 3 I			1 A4	Geronta	6 E2	Iras	6 E4
D'ist			Evripidou	1 C4	Gerostathi	4 D3	Iridanou	4 E5
Dorylai			Evropis	5 B5	Giannetaki	5 C5	Iridos	7 B4
Dorou			Evrostinis	1 B1	Gianni Statha	3 A4	Irodotou	3 B5
Dourid			Evrou	4 F4	Giatrakou	1 B3	Irodou Attikou	7 A2
Doxapa			Evrydikis	8 D2	Gkika	5 A3	Irofilou	3 C4
Doxato	ou <b>1</b> A		Evrynomis	5 A3	Gkioni	6D4	Ironda	7 B2
Dragat			Evzonon	4 D5	Gkoufie	5 C4	Ironos	7 B3
Drago			Exarcheion,		Gkoura	6 E2	Iroon,	
Drakor			Plateia	2 F2	Gkyzi	3 C2	Plateia	2 D5
Drakoi			Exikiou	1 C1	Gladstonos	2 E3	Iroon	205
Dyovoi			Eye Institute	2 F5	Glafkou	6 F4	Skopeftiriou	8 E3
Dyovoi	JI 1100 5 1	U4	Lyc monate	213	GidIkUu	0 74	Skoperanou	0 E3

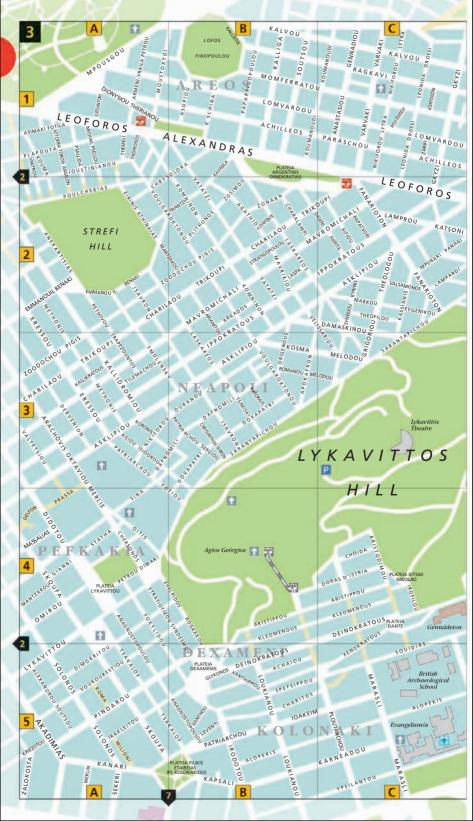
Iros Konstanto-		Kirras	4 F1	Kyniskas	7 A4	Manis	2 F3
poulou	8 F4	Kisamou	8 E5	Kyprou,		Manoliasis	8 E2
Isaiou	7 C4	Kitsiki Nikolaou,		Leof	8 D5	Manou	8 D3
Isavron	3 A2	Plateia	3 C4	Kyriazopoulos		Mantineias	8 F5
Isiodou	7 B2	Klada	6 D5	Folk Ceramic		Mantzakou	3 A2
lvykou	7 B2	Kladou	6 D1	Museum	6 D1	Mantzarou	3 A4
ivykou	, 52	Klafthmonos,	0.2.	Kyrillou	02.	Marasli	3 C5
J		Plateia	2 E4	Loukareos	4 D2	Marathonos	1 B3
-		Kleanthi	7 B2	Kyrinis	3 C2	Marikas Iliadi	4 E3
Jewish Museum	6 F2	Kleious	1 A1	Kyvellis	2 E1	Marinou	4 63
17				Kyveilis	2 5 1		6 F4
K		Kleisouras	8 E1	1		Charvouri	
Kairi	2 D5	Kleisovis	2 E3	L		Markidi	4 F2
Kaisareias	4 F3	Kleisthenous	2 D4	Lachitos	4 E4	Markou	2.00
Kaisareias	8 E5	Kleitomachou	7 A3	Laertou	8 E4	Evgenikou	3 C2
Kakourgo	0 23	Kleitou	2 E4	Lakedaimonos	4 F1	Markou	
Dikeiou	2 D5	Kleomenous	3 B4	Lamachou	6 F2	Mousourou	7 A3
Kalaischrou	6 E3	Kleomvrotou	1 A4	Lamias	4 F2	Markou	
Kalamida	2 D5	Klepsydras	6 D2	Lampardi	3 C2	Mpotsari	5 C4
	2 E5	Kodratou	1 B2	Lampelet	1 B1	Marni	1 C3
Kalamiotou		Kodrika	2 D5	Lamprou Katsoni	3 C2	Massalias	2 F4
Kalchantos	8 F4	Kodrou	6 E1	Lampsakou	4 E4	Matrozou	5 B5
Kalkon	6 D5	Koimiseos		Laodikeias	4 F5	Mavili, Plateia	4 E3
Kallergi	1 C3	Theotokou	8 F3	Larissa	1 B1	Mavrikiou	3 B2
Kallidromiou	2 F1	Kokkali	4 E4			Mavrokordatou	2 E3
Kalliga	3 B1	Kokkini	6 E4	Larissis	1 B1	Mavrokordatou,	
Kallikratous	3 A3	Kolchidos	4 F1	Larisis, Plateia	1 C1	Plateia	2 D2
Kallimachou	7 C2	Koletti	2 F3	Laskareos	3 B2	Mavromataion	2 E1
Kallimarmaro		Kolofontos	8 D2	Laspa	3 B2	Mavromichali	2 F3
Stadium	7 B3	Kolokotroni	2 E5	Lassani	6 D5	Megalou	213
Kallirois	5 A4		1 B3	Lavragka	1 B2	Alexandrou	1 A4
Kallisperi	6 D3	Kolokynthous	3 B5	Lazaion	5 C4	Megalou Spilaiou	4 E2
Kallisthenous	5 A3	Kolonakiou, Pl		Lefkippou	8 D4		
Kalogrioni	6 D1	Kolonou	1 B3	Lefkotheas	8 D4	Meintani	5 C5
Kaltezon	1 A2	Komninon	3 B2	Lekka	2 E5	Melanthiou	2 D5
Kalvou	3 B1	Koniari	4 D3	Lempesi	6 E3	Meleagrou	7 B2
	1 A4	Kononos	8 D2	Lenorman	1 A1	Melidoni	1 B5
Kalypsous		Konstantinou		Leocharous	2 E5	Melissou	7 C4
Kamaterou	2 D2	Lourou	4 E4	Leokoriou	1 C5	Menaichmou	6 E4
Kanari	3 A5	Konstantinou-		Leonida Drossi	3 C1	Menandrou	1 C4
Kanari	8 D5	poleos, Leof	1 A3	Leonidou	1 A4	Menedimou	1 B1
Kanellopoulos		Kontogoni	3 C1			Menekratous	6 F5
Museum	6 D2	Kontoliou	8 D5	Leonnatou	1 B3	Menonos	6 F5
Kaningos	2 E3	Korai	2 E4	Lepeniotou	1 C5	Merlie Oktaviou	3 A3
Kaningos,		Korai	7 C5	Leventi	3 B5	Merlin	3 A5
Plateia	2 E3	Kordeliou	8 E5	Levidou	8 E2	Mesogeion	8 D3
Kapetan		Korinis	1 C4	Limpona	2 D5	Mesolongiou	2 F3
Petroutsou	4 F2	Korinthou	1 A1	Liosion	1 C1	Mesolongiou	8 E5
Kaplanon	2 F4	Kornarou	6 E1	Litous	8 F5		0 13
Kapnikarea	6 E1		5 C5	Livini	4 D2	Mesolongiou,	8 D3
Kapnikareas	6 D1	Koromila Koronaiou	4 F5	Livyis	4 F5	Plateia	
Kapno	2 D2			Lofos Ardittou	7 A3	Messapiou	5 A4
Kapodistriou	2 E2	Koroneias	4 E2	Lofos		Metagenous	6 E5
Kapsali	3 B5	Koronis	3 A3	Finopoulou	3 B1	Metaxourgeiou,	4.00
Karachristos	4 D4	Korytsas	8 F5	Lomvardou	3 B1	Plateia	1 B3
Karaiskaki	1 C5	Koryzi	6 E4	Longinou	6 F4	Meteoron	7 A5
	1 C5	Kosma Aitolou	4 D2	Lontou	2 F3	Methonis	2 F2
Karaiskaki,	4.60	Kosma Melodou	3 B3	Louizis Riankour	4 F2	Metonos	1 C4
Plateia	1 C3	Kotopouli, M	2 D3	Louka	1 C5	Metsovou	2 F1
Karatza	5 C4	Kotyaiou	4 E3	Loukianou	3 B5	Mexi Ventiri	4 D5
Karea	6 F4	Kotzia,				Miaouli	2 D5
Karer	6 E4	Plateia	2 D4	Lydias	8 F3	Michail Karaoli	8 F2
Karitsi, Plateia	2 E5	Koukakiou,		Lykavittos Hill	3 B3	Michail Mela	4 D3
Karneadou	3 C5	Plateia	5 C4	Lykavittou	3 A5	Michail Psellou	3 A1
Karodistriou	5 A5	Kouma	3 A1	Lykavittou,	2	Michail Voda	2 D1
Karolou	1 C3	Koumanoudi	3 B1	Plateia	3 A4	Michalakopoulou	4 E5
Karori	2 D5	Koumoundourou	2 D3	Lykeiou	7 B1	Mikras Asias	4 F4
Kartali	4 F4	Koumpari	7 A1	Lykofronos	7 B5	Mileon	4 F2
Karyatidon	6 D3	Kountourioti,		Lykomidon	5 B1	Milioni	3 A5
Karydi	5 A1	Plateia	5 B5	Lykourgou	2 D4	Miltiadou	2 D5
Kassianis	3 C2	Kountouriotou	2 F2	Lysikratous	6 E2	Mimnermou	7 B2
Katsantoni	3 A1		4 E1	Lysikratous, Pl	6 E2		7 A3
Katsikogianni	1 C5	Kraterou		Lysimachias	6 D5	Miniati Mirtsiefsky	
Kavalotti	6 D3	Kraterou	4 F5	Lysimachou	7 C5		5 A4
		Kraterou	8 F1	Lysippou	7 B3	Misaraliotou	6 D3
Kedrinou	4 E1	Kratinou	2 D4	,		Misountos	8 E3
Kekropos	6 E2	Kriezi	1 C5	M		Misthou	8 D2
Kelsou	6 F5	Kriezotou	2 F5		7.54	Mitromara	6 D3
Kennenty	8 E3	Krinis	8 F5	Madritis, Plateia	7 D1	Mitroou	6 D1
Kerameikos	1 B5	Krisila	7 B4	Maiandrou	4 E5	Mitropoleos	6 D1
Kerameikou	1 A4	Kritis	1 C1	Maiandroupoleos	4 F1	Mitropoleos,	
Kerameon	1 B2	Kritonos	8 D1	Mainemenis	4 F1	Plateia	6 E1
Kerasountos	4 F4	Kropias	1 B1	Makedonias	2 D1	Mitropoli	6 E1
Keratsiniou	1 A3	Krousovou	8 E1	Makedonon	4 E3	Mitsaion	6 D3
Kerkinis	4 E2	Ktisiou	7 C2	Makri	6 E3	Mnisikleous	6 D1
Kiafas	2 E3	Ktisiviou	7 B3	Makris	8 E5	Momferratou	3 B1
Kilkis	1 A1	Kydantidon	5 A3	Makrygianni	6 E3	Monastiraki	2 D5
Kimonos	1 A2	Kydathinaion	6 E2	Makrynitsas	4 F1	Monastirakiou,	
Kiou Petzoglou	8 E2	Kymaion	5 A1	Malamou	6 F4	Plateia	2 D5
Kioutacheias	8 E4	Kynaigeirou	1 B2	Mamouri	1 C1	Monastiriou	1 A3
		J . J					

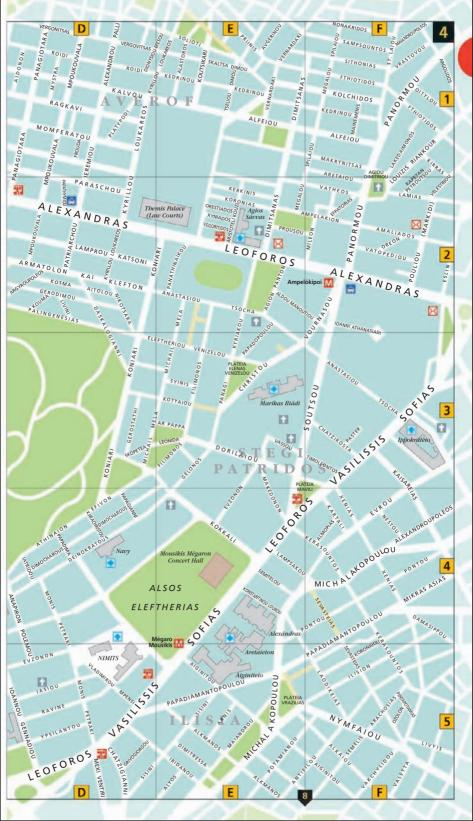
١								
ı	Monemvasias	5 B5	Nika Louka	1 C5	Panioniou	8 F3	Polyzoidou	3 C1
	Monis Asteriou	6 E2	Nikandrou	7 B2	Panormou	4 F2	Polyzoidou	8 F5
	Monis Petraki	4 D4	Nikiforidi Nik	8 E4	Papadiamanto-		Pontou	4 E4
	Monis Sekou	8 D2	Nikiforou	1 C3	poulou	4 E5	Portas	8 E1
	Monument of		Nikiforou		Pantazopoulou,		Potamianou	4 E5
	Lysikrates	6 E2	Lytra	3 C1	Plateia	1 B1	Poukevil	1 C2
	Monument of		Nikiforou		Panos	6 D1	Poulcherias	3 A2
	Philopappus	5 C3	Ouranou	3 A3	Papadima	4 D4	Pouliou	4 F2
	Moraiti, A	3 B3	Nikiou	2 D5	Papadopoulou	4 E3	Poulopoulou	5 B1
	Moreas, Z	5 C4	Nikis	6 F1	Papagianni	4 D4 2 D5	Pramanton	5 A4
	Morgkentaou	8 D5	Nikitara	2 E3	Papanikoli	2 E5	Prassa	3 A4
	Moschonision Mourouzi	8 F3 7 B1	Nikolaou Dimi- trakopoulou	5 B5	Paparrigopoulou Paparrigopoulou	3 B1	Pratinou Praxitelous	7 C3 2 E5
	Mousaiou	6 D1	Nikolaou-losif	3 63	Papathymiou	4 D2	Premetis	8 E1
	Mousikis Megaro	4 E4	Maizonos	1 B2	Papatsori	3 C2	Presidential	0 51
	Mouson	5 C4	Nikolaou Kosti	1 A1	Pappa, A	4 E3	Palace	7 B2
	Moustoxydi	3 A1	Nikomideias	1 C1	Paradesiou	8 E5	Priinis	4 E1
	Mpalanou	7 A3	Nikosthenous	7 C3	Paramythias	1 A4	Priinis	8 E2
	Mpeles	5 B4	Nikotsara	4 D2	Paraskevopoulou	6 E4	Proairesiou	7 B4
	Mpenaki Panagi	3 C2	Nileos	5 A1	Parmenidou	7 B4	Prodikou	1 A4
	Mperantzofsky	5 A4	Nimits	4 D5	Parnassou	2 E4	Profiti Ilia,	
	Mpiglistas	8 E2	Niriidon	8 D1	Parthenon	6 D2	Plateia	7 C4
	Mpotasi	2 E2	Nisyrou	1 B2	Parthenonos	6 D3	Profitou	
	Mpoukouvala	4 D2	Nonakridos	4 F1	Pasitelous	7 C3	Daniel	1 A3
	Mpoumpoulinas	2 F2	Notara	2 F2	Paster	4 F3	Proklou	7 B4
	Mpousgou	3 A1	Noti Mpotsari	5 C4	Patousa	2 E3	Promachou	6 D3
	Municipal Art		Nymfaiou	4 F5	patision	2 E3	Propylaia	5 C2
	Gallery	1 C4	Nymfaiou	8 E5	Patriarchou Fotiou	3 A3	Propylaion	5 C3 7 B3
	Museum of	7.04	0		Patriarchou	3 A3	Protagora	7 B3 8 E4
	Cycladic Art	7 B1			Grigoriou	2 F4	Protesilaou Protogenous	2 D5
	Museum of Greek		Oberlander	485	Patriarchou	2.14	Prousou	4 E2
	Popular Musical	6 D1	Museum	1B5	leremiou	4 D2	Prytaneiou	6 D2
	Instruments Mykalis	1 A4	Odemisiou	8 E4	Patriarchou		Psallida	3 A1
	Mykinon	1 A4	Odysseos	1 B3	loakeim	3 B5	Psamathis	5 A3
	Mykonos	1 C5	Odysseos	5 C5	Patriarchou		Psaromiligkou	1 B5
	Myllerou	1 B3	Androutsou Ogygou	1 C5	Sergiou	3 B3	Psaron	1 C2
	Mylon	1 A1	Oikonomou	2 F2	Patron	1 B1	Psiloreiti	1 B1
	Myrinousion	1 B2	Oitis	3 A4	Patroou	6 E1	Psylla	6 F2
	Myrmidonon	5 A1	Oitylou	4 F1	Pazikotsika	6 F4	Ptolemaion	7 C2
	Myronidou	1 A4	28 Oktovriou	2 E3	Peiraios	1 A5	Ptoou	5 A4
	Mysonos	6 E5	Olympiados	8 D5	Peloponnisou	1 B1	Pylarou	7 B3
	Mystra	4 D1	Olympiou	5 C5	Pelopos	1 B2	Pyloy	1 A2
	N.I.		Omirou	2 F5	Pentapotamias Pentelis	4 F5	Pyrgotelous	7 C3
	N		Omonoia	2 D3	Perikleous	6 E1 2 E5	Pyrgou	1 B1
	Nafpaktias	8 F4	Omonoias,		Perraivou	6 E4	Pyrronos	7 B4
	Nafpliou	1 A2	Plateia	2 D3	Pesmatzoglou	2 E4	Pyrrou	7 C3
	Naiadon	7 C1	Oreon	4 F2	Peta	6 F2	Pyrsou	1 A2 6 E4
	Nakou	6 E4	Orestiados	4 E2	Petmeza	6 D4	Pytheou Pythodorou	1 A3
	National		Origenous	3 B3	Petraki	6 E1	rythodorod	I AS
	Archaeological		Orkart	5 A4	Petras	1 A1	R	
	Museum	2 E2	Orlof	5 C4 8 E1	Petrou Dimaki	3 A4		6 52
	National Bank	6 F1	Orminiou Othonos	6 F1	Petsovou	3 A2	Ragkava Ragkavi	6 E2 3 C1
	National Gallery	0.04	Otryneon	5 B1	Pierias	1 A3	Ramnes, Plateia	1 A3
	of Art National Gardens	8 D1 6 F2	Oulof Palme	8 F2	Piga, M	7 A3	Ratzieri	5 C3
	National Historical	0 FZ	Oumplianis	8 E1	Pindarou	3 A5	Ravine	4 D5
	Museum	2 E5	Outsika	8 E1	Pindou	8 F5	Renti	6 D4
	National Library	2 F4	Ozolon	4 F5	Pinelopis	1 B3	Rethymnou	2 E1
	National Research				Pinotsi Pissa Efstratiou	5 B4 5 C5	Riga Feraiou	2 F4
	Centre	7 C1	Р		Pittaki	1 C5	Rigillis	7 B1
	National		Padova	5 A1	Pittakou	6 E2	Rizari	7 C1
	Theatre	2 D3	Pafsaniou	7 B2	Plaka Square	6 E2	Roidi	4 D1
	Navarchou		Pagkratiou,		Plapouta	2 F1	Roikou	6 E5
	Apostoli	1 C5	Plateia	7 C3	Plastira,		Roma	3 A5
	Navarchou		Paianieon	1 B3	Plateia	7 B3	Romanou	3 B3
	Nikodimou	6 E1	Palaiologou, K	1 C2	Plataion	1 A4	Melodou Romvis	2 E5
	Navarchou	F 42	Palaion Patron	2-4	Platonos	1 A2		5 A4
	Voulgari	5 A2 2 F3	Germanou	2 E4 1 A2	Platypodi	4 D1	Roumelis Roumelis	8 F1
	Navarinou Navar Hospital	4 D4	Palamidiou		Plionis	4 F1	Rovertou Gkalli	5 C3
	Navy Hospital Nazianzou	7 C5	Palingenesias Pallados	4 D2 2 D5	Plithonos	3 B2	Russian Church of	
	Nazliou	8 D5	Pallinaion	5 A2	Plotinou Ploutarchou	7 B4 3 C5	St Nicodemus	6 F2
	Nearchou	7 C5	Pamfilis	5 A3	Pnykos	5 B2		
	Neas Efesou	8 F3	Panagi Kyriakou	4 E3	Pnyx	5 B2	S	
	Neofronos	8 E1	Panagi Tsaldari	1 A5	Poikilis	6 D1	Sachini	1 C2
	Neofytou		Panagi Tsaldari	5 A5	Polemokratous	7 C2	Sachtouri	1 C4
	Douka	7 B1	Panagi Tsaldari	8 D5	Polemonos	7 C2	Salaminos	1 A3
	Neofytou		Panagia		Polydamantos	7 B3	Samou	1 C2
	Metaxa	1 C1	Gorgoepikoos	6 E1	Polydorou	1 B2	Samouil, K	1 B4
	Neofytou		Panagiotara	4 D1	Polykleitou	2 D5	Sampsountos	4 F1
	Vamva	7 B1	Panaitoliou	5 B4	Polykleous	6 F5	Santaroza	2 E4
	Neoptolemou	7 C4	Panathinaikou	4 E2	Polytechneiou	2 E2	Sapfous	1 C4
	Nestou	4 F4	Pandrosou	6 D1	Polytechnic	2.52	Sarantapichou	3 B3
	Nezer	6 E4	Panepistimiou	2 E3	School	2 E2	Sarantaporou	5 A5

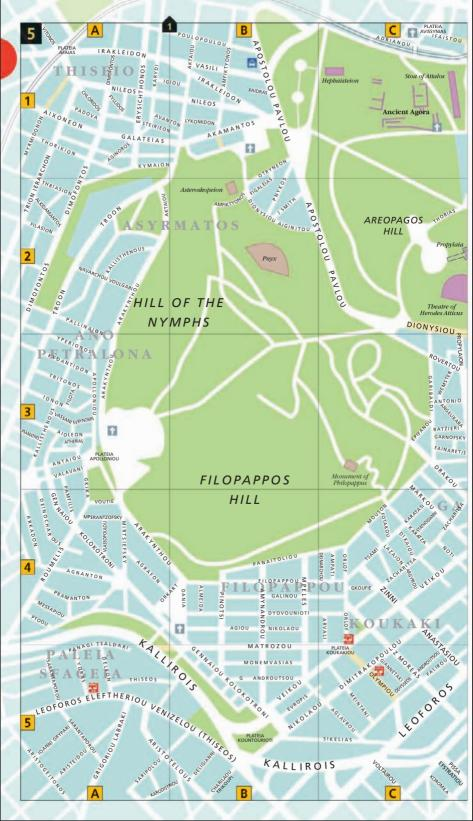
Saripolou	2 F1	Stisichorou	7 B1	Trion lerarchon	5 A2	Vladimirou	
Saripolou	5 A5	Stisikleous	5 A2	Tripodon	6 E2	Mpensi	4 D5
Sarri Satomis	1 C5 8 F1	Stoa Athinon Stoa Dimosion	2 E4	Tritonos Trivonianou	5 A3 6 F4	Vlassopoulou	5 A4
Satovriandou	2 D3	Ypallilon	2 E4	Troados	4 F1	Vogli Voltairou	6 E2 5 C5
Schina, K	3 B1	Stoa Emporiou	2 E4	Troon	5 A2	Vonasera	6 E4
Schliemann's		Stoa Nikoloudi	2 E4	Trouman, Plateia	7 B2	Voreou	2 D5
House	2 F5	Stoa Of Attalos	5 C1	Tsakalof	3 A5	Voreiou Ipeirou	8 D5
Scholis, Ev	8 E5	Stoa		Tsamadou	2 F2	Voukourestiou	2 F5
Sechou, A	6 E4	Pesmazoglou	2 E4	Tsami Karatasi	5 C4	Voulgari	1 C3
Sechou Despos Seirinon	6 D4 8 E5	Stoa Sofokli	2.54	Tsangari	6 E2 8 E5	Voulgaroktonou	3 A2
Seizani	8 E4	Venizelou Stoa	2 E4	Tsavella Tseliou Dimou	8 E5 4 E1	Vouli	7 A1
Sekeri	7 A1	Spyromiliou	2 F5	Tsiklitira	7 B3	Vouliagmenis,	
Sellasias	1 C2	Stoa	2.5	Tsimiski	3 B3	Leof	6 F4
Semelis	4 F5	Vyzantiou	2 F5	Tsokri, Plateia	6 E3	Voulis Vourvachi	6 E1 6 E4
Semitelou	4 E4	Stournari	2 D2	Tydeos	7 C4	Voutadon	1 A5
3 Septemvriou	2 D3	Strataion	6 D3	Tymfristou	6 E4	Voutie	5 A4
Serron Sevasteias	1 A3 4 F4	Stratigopoulou	3 B2	Tyrnavou	1 A2	Vrasida	8 D1
Sfakion	1 C1	Stratigou	7.44	Tyrtaiou Tzavella	6 F4 2 F3	Vrastovou	4 F1
Sfaktirias	1 A4	Dompoli Stratigou	7 A4	Tziraion	6 E3	Vrazilias, Plateia	4 E5
Siatistis	1 A3	loannou	7 A4	TZIIdiOII	0 LJ	Vryaxidos	7 C4
Sidirodromon	1 B2	Stratigou	, ,,,,	U		Vrygou	6 D5
Sikelias	5 C5	Kontouli	6 D4	University of		Vryoulon	7 C5
Sikyonos	1 A2	Stratiotikou		Athens	2 F4	Vryoulon	8 F3
Sina	2 F5	Syndesmou	3 A4	University of		Vyronos	6 E2
Sisini Sismani	4 D5 6 E4	Stratonos	6 E2	Athens Museum	6 D1	Vyssis	2 D5 6 D4
Sithonias	4 F1	Stravonos	8 D3	\ /		Vyzantiou Vyzantiou	8 E3
Sivrisariou	8 D5	Strefi Hill Streit	3 A2 2 D4	V		vyzantiou	0 13
Skaltsa Dimou	4 E1	Syinis	4 E3	V Sofias	7 A1	W	
Skaramagka	2 E1	Synesiou	3 C2	Vaindiriou	8 D5	War Museum	7 C1
Skopetea		Syngrou	8 D1	Vakchou	6 E2 4 F5	Wemster	5 C3
Leonida	4 D3	Syntagma	6 F1	Vakchylidou Valaoritou	2 F5	VVCIIISCO	5 45
Skoppa Skoufa	6 E1	Syntágmatos,		Valavani	5 A3	X	
Skoufou	3 A4 6 E1	Plateia	6 F1	Valetta	4 F5	Xanthippou	3 B5
Skoura	6 E2	Syrakou	1 B1	Valsamonos	3 C2	Xanthis	8 E5
Skouze,		Т		Valtetsiou	2 F3	Xanthou	3 B5
Plateia	7 B2	•		Varnava, Plateia	7 B4	Xenias	4 F4
Skylitsi	2 F1	Temple of Olympian	6 F3	Varoutidi,		Xenofanous	7 A4
Smith, J	5 B2	Zeus Theatrou, Plateia	1 C4	Plateia Varvaki	8 E5 3 C1	Xenofontos	6 F1
Smolensky	3 A3	Theokritou	6 D4	Vasileiou Laskou	8 E4	Xenokleous	7 C3
Smyrnis	2 D1	Theonos	6 E5	Vasileos Alexandrou,	0 14	Xenokratous	3 C5
Smyrnis Smyrnis,	8 F3	Theopompou	7 B2	Leof	7 D1	Xifiou	3 C2
Plateia	8 D5	Theorias	5 C2	Vasileos		Xouthou Xydia	2 D3 6 E5
Sofokleous	1 C4	Theotoki	7 A3	Georgiou	6 F1	Xyniados	4 E2
Sokratous	2 D4	Thermopylon	1 A3	Vasileos Konstantinou,		Xypetis	8 F4
Solioti	4 E1	Thespidos	6 E2 1 A3	Leof	7 B2		٠
Solomonidou	8 F3	Thespieon Thesproteos	3 A1	Vasilikis Vasiliki	2 D5 5 B1	Υ	
Solomou	2 E2 2 E3	Thesprotias	1 B1	Vasilissis Amalias,	3 61	Ydras	5 A5
Solonos Sonierou	1 C2	Thessalonikis	1 A5	Leof	6 F2	Ymittou	7 B5
Sorvolou	6 F3	Thetidos	7 D1	Vasilissis Olgas,		Ypatias	6 E1
Sosou	7 B5	Thironos	8 D2	Leof	6 F2	Ypatrou	3 A1
Sostratou	6 E5	Thiseio	1 B5	Vasilissis Sofias,		Yperionos	5 A3
Sotiri Petroula,		Thiseiou	1 C5	Leof	3 D5	Ypsilantou	3 C5
Plateia	1 A1	Thiseos Thiseos	2 E5 5 A5	Vassani	5 A3	Yvriou	6 F5
Sotiros	6 E2	Tholou	6 E2	Vassou Timoleontos	4 E3	Z	
Souidias Souliou	3 C5 2 F3	Thorikion	5 A1	Vatatzi	3 B2	_	F.C4
Souliou, Plateia	8 E4	Thoukldidou	6 E1	Vatheos	4 F2	Zacharitsa Zaimi	5 C4 2 F3
Sourl, G	6 F1	Thrakis	1 C1	Vatopediou	4 F2	Zalokosta	3 A5
Sourmeli	2 D2	Thrasyllou	6 E2	Vatsaxi	2 D2	Zalongou	2 F3
Soutsou	3 B1	Thrasyvoulou	6 D1	Vegoritidos	4 E2	Zappeion	6 F2
Spefsippou	3 B5	Thriasion	5 A2	Veikou	5 B5	Zarifi	3 C1
Spyridonos	2 52	Thyamidos Tilemachou	1 A1 3 A3	Veikou, Plateia	6 D4	Zefxidos	6 E4
Trikoupi Spyrou	2 F2 7 B4	Timanthous	6 E5	Velestinou	4 F2	Zinni	
Spyrou Donta	6 E4	Timoleontos	6 F4	Velissariou	3 B2	Anastasiou	5 C4
Spyrou		Timotheou	7 C1	Veranzerou	2 D3	Zinodotou	8 D3
Merkouri	7 C3	Timotheou	8 E4	Vergas	1 C1	Zinonos Zitrou	1 C3 6 D3
St Laiou	4 F1	Timoxenou	6 F5	Vergovitsas	4 D1	Zografou	1 A3
Stadiou	2 E4	Tomb of the	6 54	Vernardaki	4 E1	Zonara	3 B2
Stadiou,	7 42	Unknown Soldier Tompazi	6 F1 1 C5	Versi Victor Hugo	7 B3 1 C2	Zoodochou	J D2
Plateia Staikou	7 A3 2 F4	Tositsa	2 F2	Viktoria	2 E1	Pigis	2 F3
Stasinou	7 B2	Tower of the		Vilara	1 C3	Zosimou	3 B2
Stathogianni	5 C4	Winds	6 D1	Vinkelman	7 A5	Zossimadon	2 F2
Stavrou, G	2 E4	Town Hall	2 D4	Virginias			
Steirieon	5 A1	Tralleon	8 F3	Benaki	1 B3		
Stenon	8 E1	Trapezountos	3 A3	Vissarionos	2 F4		
Stentoros Stilponos	8 E4 7 B4	Trapezountos Trikorfon	8 F5 2 E1	Vitonos Vlachava	5 A1 2 D5		
Jaiponos	7 D4	KOHOH		· · · · · · · · · · · · · · · · · · ·	200		

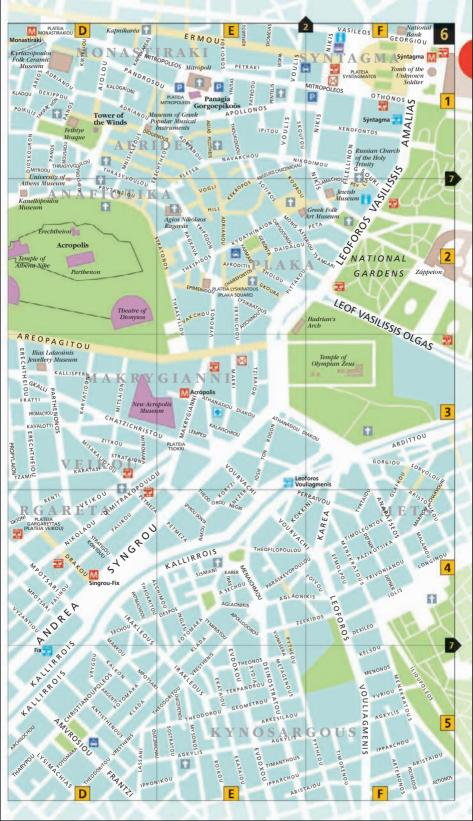


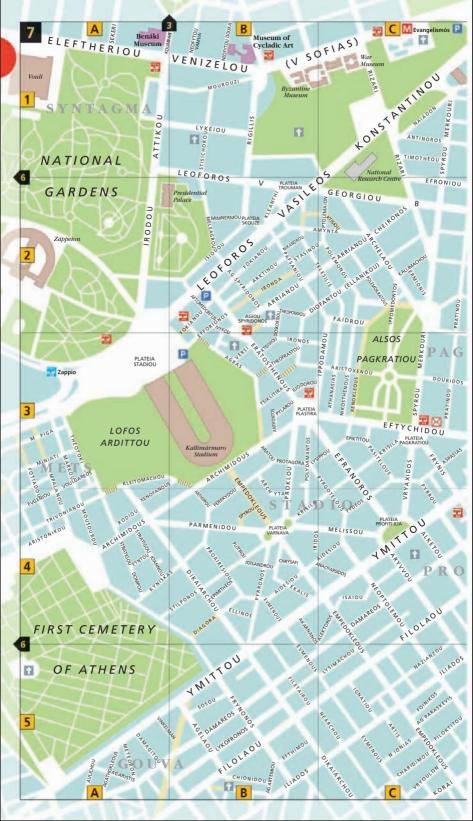


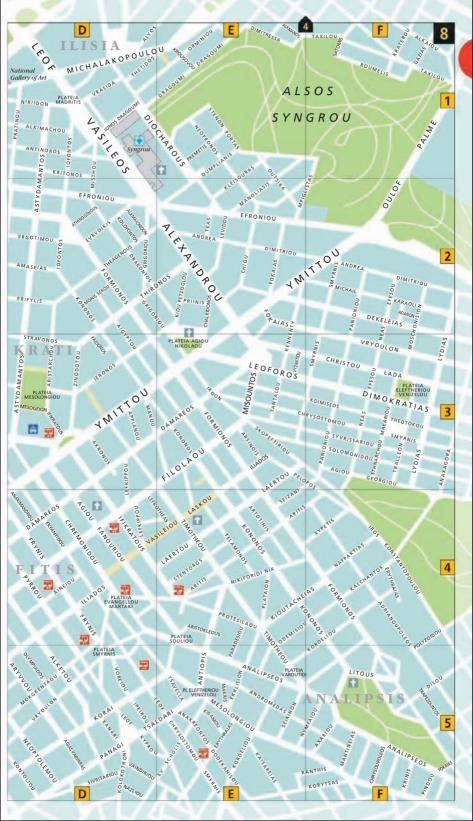




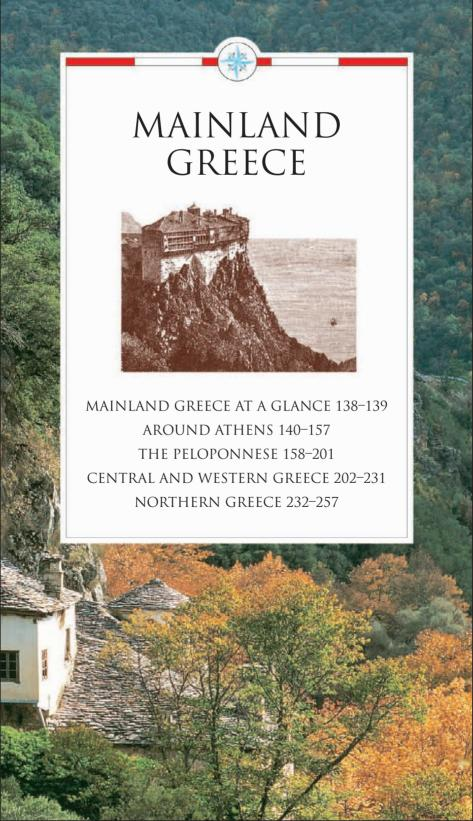













### Mainland Greece at a Glance

The unique attraction of the mainland lies in the wealth of ancient remains, set in landscapes of great natural beauty. Classical sites are most notable in the south, around Athens, and the coasts of Attica and the Peloponnese while Macedonian remains can be seen in the temperate northeast. Byzantine



monasteries and churches are found all over the country, particularly on the holy peninsula of Mount Athos which is governed by its 20 monasteries.

### The Metéora area

(see pp216-17) combines extraordinary sandstone pinnacles with some of the first medieval monasteries in Greece, perched on the rocky peaks. \_



NORTHERN GREECE (see bb232-57)





CENTRAL AND WESTERN GREECE (see pp202-31)



Ancient Olympia (see pp170-73) was, from the 8th century BC to the 4th century AD, the site of the Panhellenic Games, forerunner of today's Olympics. One of the best-preserved buildings is the Temple of Hera (left), dating from around the 6th century BC. -



THE PELOPONNESE (see pp158-201)

Mystrás (see pp192-3) is one of the best-preserved Byzantine complexes in Greece, exemplified by this church of Agía Sofía. It is a medieval city, and held out against the Ottomans until 1460.

0 kilometres 0 miles





(see pp194-9) is dotted with tower houses.

Thessaloniki's Archaeological Museum (see pp246–7) has spectacular gold finds from the tombs of the Macedonian kings, and this bronze head from around AD 235 of Alexander Severus.





Osios Loúkas
monastery (see
pp222-3) is
beautifully set in a
flowering orchard.
The octagonal design
of the 11th-century
dome was widely
copied. Its plain exterior
conceals the gold-ground



Mount Athos has, since 1060, been entirely occupied by monks (see pp.252–4).



Ancient Corinth (see pp162–6), capital of the Roman province of Achaia, was renowned for its luxury and elegance, exemplified by this ornate capital.





AROUND ATHENS (see pp140–57)




Mycenae (see pp178–80), one of Greece's oldest sites, dates back to 1550 BC; the Lion Gate was the entrance to the citadel. Mycenae was possibly ruled by Agamemnon.









## AROUND ATHENS

### ATTICA

he area around Athens, known as Attica, is the spiritual heartland of ancient and modern Greece. Its archaeological sites have attracted generations of scholars and plunderers alike, and its mountains and coastline have provided important refuge in times of strife. Today the golden beaches along the eastern coast attract those simply wishing to escape the bustle of modern Athens.

The land of Attica was the basis of Athenian wealth. The fine marble from the quarries on Mount Ymittós and Mount Pentéli was used for the temples and sculptures of ancient Athens. The silver from Lávrio financed their construction, and the produce from the local

agricultural areas fed the population. Attica has witnessed many significant historical events. The plain of Marathon was the site of one of the greatest battles in Greek history. Piraeus, now Greece's largest and busiest port, was also the port of ancient Athens. The Classical temples at less-known archaeological sites around the countryside, such as Eleusis, Ramnoús and Brauron, offer a rural retreat from the overcrowding




Waiting for a ferry in Piraeus

and pollution of the city. At Soúnio, the majestic, wellpreserved Temple of Poseidon on the cape has been a beacon for mariners for centuries.

The Byzantine era also left a great legacy of fine architecture to the region. Two of the best examples of this are

the imposing monasteries of Dafní and Kaisarianí, with their ornate mosaics and elegant stonework.

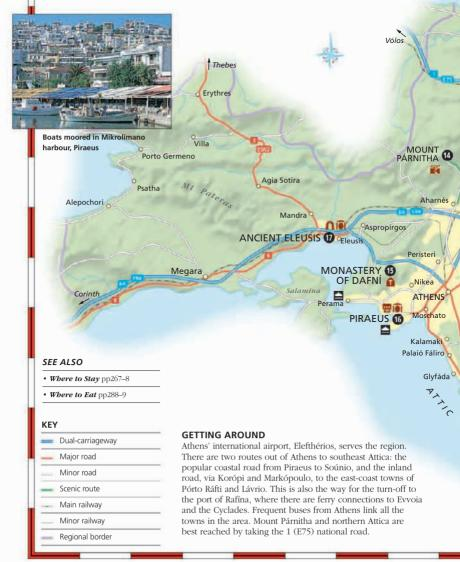
South of Athens, the summer heat of the Attic plain is ideal for growing crops. Grapes are a speciality in the Mesógeia (Midland) region, which produces some of the finest retsina in the country. North of Athens, the pineforested Mount Párnitha provides interesting walks and offers superb views over the city from the summit.




The peaceful ruins of the Parthenon of the Bear Maidens at Ancient Brauron

### Around Athens

Beyond the endless urban sprawl of Athens, the region around the city, known as Attica, offers the diversity of wild mountains, Byzantine monasteries and churches, evocative archaeological sites and sandy beaches. Not surprisingly, such easy accessibility to the coast and countryside has led to overcrowding in Athens' suburbs, and pollution around Piraeus and Ancient Eleusis. The hills of Mount Párnitha and Ymittós are rich in wildlife, with deserted trails, caves and icy spring water. In the summer months, Athenians move out to the Attic Coast, where the well-kept beaches have every kind of watersport facility, and there are bars and clubs. Towards the cape at Soúnio there are countless fish tavernas by the sea and quiet rocky coves ideal for snorkelling.





MARATHÓNAS

Schinias

SOÚNIO



#### LOCATOR MAP

#### SIGHTS AT A GLANCE

Ancient Brauron pp146-7 **5** Ancient Eleusis pp156-7**1** Ancient Oropós 1 ATHENS pp66-135 Attic Coast 9 Attica Zoological Park 10 Kifisiá 🚯 Lávrio 🕡 Marathónas 3 Monastery of Dafní pp152-3 13 Moní Kaïsarianís (1) Mount Párnitha 4 Paianía 🛈 Piraeus pp154-5 16 Pórto Ráfti 6 Rafína 4 Ramnoús 2 Soúnio 🚯 0 kilometres



Kapandriti

Marathónas



The katholikón of Moní Kaïsarianís

0 miles



View of the Enkoimitírion at Oropós

# Ancient Oropós **1** Ωρωπός

Kálamos, Attica. **Road map** D4. **Tel** 22960 22426. Kálamos. daily. main public hols.

The peaceful sanctuary of Oropós nestles on the left bank of the Cheimarros, a small river surrounded by nine trees and wild thyme bushes. It is dedicated to Amphiáraos, a hero credited with healing powers whom. according to mythology. Zeus rescued when he was wounded in battle. It is said that the earth swallowed up Amphiáraos while he was riding his chariot, and that he then miraculously reappeared through the sacred spring at this site. In ancient times visitors would throw coins into the spring in the hope of being granted good health.

The Amphiaraion sanctuary came to prominence as a healing centre in the 4th century BC. when its Doric temple and sacrificial altar were built attracting the sick from all over Greece Houses erected during the Roman period. when the area became a popular spa centre, are still visible on the right bank of the river The Enkoimitirion was the site's most interesting building.

It was a long stoa, the remains of which are still visible today, where the patients underwent treatment by enkoimisis. This gruesome ritual entailed the sacrifice of a goat in whose bloody hide the patient would then spend the night. The next morning, priests would prescribe Marble throne from the theatre at Oropós medicines based on their interpretations

Above the Enkoimitírion are the remains of an impressive theatre, which has a well-preserved *proskenion* (stage) and five sculpted marble thrones, once reserved for the use of priests and guests of honour. On the right bank of the valley, opposite the altar, is a water clock dating from the 4th century BC.

of the dreams of the patient.

# Ramnoús 2

Ραμνού*ς* 

Ramnoús is a remote but beautiful site, overlooking the gulf of Evvoia. It is home to the only Greek sanctuary dedicated to the goddess of vengeance, Nemesis. The sanctuary was demolished when the Byzantine Emperor Arcadius decreed in AD 399 that all temples left standing should be destroyed. Thus only the remains of this sanctuary can be seen today.

Within its compound, two temples are preserved side by side. The smaller and older Temple of Themis dates from the 6th

century BC. Used as a treasury and storehouse in ancient times, its impressive polygonal walls are all that now survive.

that now survive. Within the cella, some important statues of the

goddess and her priestess, Aristonoë, were uncovered. They can now be seen in the National Archaeological Museum (see pp68–71).

The larger Temple of Nemesis dates from the mid-5th century BC. It is very similar in design to the Hephaisteion in Athens' Agora (see pp90–91) and the Temple of Poseidon at Soúnio (see p148). Built in the Doric



The remains of the Temple of Nemesis at Ramnoús

style, the temple contained a statue of Nemesis by Agorakritos, a disciple of Pheidias (see p98). The statue has been partially reconstructed from fragments, and the head is now in the British Museum

# Marathónas 3

Μαραθώνας

Attica. Road map D4. *Tel* 22940 55155. Site & Museum

Tue-Sun. main public hols.

The Marathon Plain is the site of the great Battle of Marathon, where the Athenians defeated the Persians. The burial mound of the Athenians lies 4 km (2 miles) from the modern town of Marathónas. This tumulus is 180 m (590 ft) in

circumference and 10 m (32 ft) high. It contains the ashes of the 192 Athenian warriors who died in the battle. The spot was marked by a simple *stele* of a fallen warrior, Aristion, by the sculptor Aristones.

The original is now in the National Archaeological Museum (see pp68–71) in Athens. There is a copy at the site, inscribed with an epigram by the ancient poet Simonides: "The Athenians fought at the front of the Greeks at Marathon, defeating the gold-bearing Persians and stealing

their power.' In 1970 the burial mound of the Plataians and royal Mycenaean tombs were found nearby in the village of Vraná. The Plataians were the only other Greeks who sent warriors in time to assist the Athenians already at the battle. The Marathon Museum displays archaeological finds from these local sites. There are also

some beautiful



The quayside at the port of Rafina

Egyptian-style statues from the 2nd century AD, found on the estate of Herodes Atticus, on the Marathon Plain. This wealthy benefactor was born and bred in this area. He is known for erecting many public buildings in Athens, including the famous theatre located on the southern slope of the Acropolis (see p100) that was named in his honour.

#### **Environs**

Plate discovered in

Just 8 km (5 miles) west

Lake Marathónas, which is crossed by a narrow causeway. This vast expanse of water is manmade. The impressive dam, made from white Pentelic marble, was built in 1926. It created an artificial lake that was

Athens' sole source of water until 1956. The lake is fed by the continuous streams of the Charádras and Varnávas which flow down from Mount Párnitha (*see p151*) and makes a good setting for a picnic.

### Rafína Φ Ραφήνα

Attica. **Road map** D4. 🔼 8,600. 📥 🚃

The charm of Rafína is its lively fishing port, packed with caïques and ferries. After Piraeus it is the main port in Attica. Frequent buses from Athens bring passengers for the regular hydrofoil and ferry connections to the Cyclades and other Aegean islands.

One of the administrative demes (regions) of ancient Athens, Rafína is a long-established settlement. Although there is little of historical or archaeological interest, the town offers a selection of excellent fish restaurants and tavernas. Choose one by the waterside to sit and watch the hustle and bustle of this busy port.

#### **Environs**

North of Rafína, a winding road leads to the more picturesque resort of **Máti**. Once a quiet hamlet, it is packed today with trendy cafés and bars, apartment blocks and summer houses owned by Athenians.

#### THE BATTLE OF MARATHON

When Darius of Persia arrived at the Bay of Marathon with his warships in 490 BC, it seemed impossible that the Greeks could defeat him. Heavily outnumbered, the 10,000 Greek hoplites had to engage 25,000 Persian warriors. Victory was due to the tactics of the commander Miltiades, who altered the usual battle phalanx by strengthening the wings with more men. The Persians were enclosed on all sides and driven back to the sea. Around 6,000 Persians died and only 192 Athenians. The origins of the marathon run also date from this battle. News of the victory was relayed by a runner who covered the 41 km (26 miles) back to Athens in full armour before dying of exhaustion.



Vase showing Greek hoplites fighting a Persian on horseback

# Ancient Brauron 6

#### Βραυρώνα

Situated near modern Vravrona, Brauron is one of the most evocative sites near Athens. Although little remains of its former architectural glory, finds in the museum reveal its importance as the centre of worship of Artemis, goddess of childbirth and protectress of animals (see p53). Legend relates that it was founded by Orestes and Iphigéneia, the children of Agamemnon, who introduced the cult of Artemis into Greece. Evidence of Neolithic and Mycenaean remains have been found on the hill above the site, but the tyrant Peisistratos brought Brauron its fame in the 6th century BC when he made the worship of Artemis Athens' official state religion.



The Parthenon of the Bear Maidens at Brauron

#### **Exploring Ancient Brauron**

The centre of this compact site lies just north of the prehistoric acropolis. The 5th-century BC Doric Temple of Artemis, of which only the foundations remain, formed the focal point of the sanctuary to the goddess. Beside the temple stands a late Byzantine chapel, dedicated to Agios Geórgios.

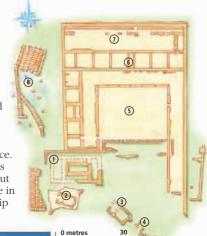
From here a path leads southeast to the oldest cult site in the sanctuary. This is said to be the **Tomb of Iphigéneia**,



The small Byzantine chapel of Agios Geórgios

the high priestess of Artemis. Next to it are the foundations of the **Sacred House**, which was used as a home by the cult's priestesses. The most extensive remains at the site are to the northeast, at the

Parthenon of the Bear Maidens. This courtyard may have been the place where young girls performed the



metres

0 vards 3

# KEY TO THE SANCTUARY OF ARTEMIS

- 1 Temple of Artemis
- ② Chapel of Agios Geórgios
- ③ Sacred House
- Tomb of Iphigéneia
- Parthenon of the Bear Maidens
- Dormitories
- 7) Stoa
- 8 Stone Bridge

bear dance. Surrounded by a late 5th-century BC stoa, the courtyard had rooms behind that were used as dining areas and dormitories. Only the foundations remain, but the stone sleeping couches and bases of statues can still be seen. There is also a 5th-century BC stone bridge to the west.

#### **BRAURONIA CEREMONY**

Held every four years in the spring, the Brauronia festival was celebrated in atonement for the killing of one of Artemis's sacred pet bears. Although little is known about the mysterious rites today, Aristophanes mentions the

"bear dance" that initiates had to perform in his play *Lysistrata*. Disguised as bears and adorned with saffron-coloured robes, young girls, aged between 5 and 10, performed a dance honouring this sacred animal.



Relief showing pilgrims approaching the altar of Artemis at the Brauronia ceremony

#### VISITORS' CHECKLIST



Mycenaean vase from the Brauron Museum, 1200–1100 BC

iai Brauron Museum

This fascinating museum has a wealth of finds from the site. In Room 1, there are cases filled with assorted votive offerings such as miniature vases and iewellery In Room 2 are the serene statues of árktoi ("bear maidens"). Room 3 has a fine votive relief of the gods Zeus, Leto, Apollo and Artemis, and Statue of a bear maiden the remains of an

altar. Rooms 4 and 5 offer a variety of prehistoric and Mycenaean finds, including some ornate

#### RETSINA

Although many Greeks prefer drinking whisky to wine these days, retsina is still favoured by millions of tourists. Around 16 million bottles were drunk in 1994, and 50 per cent of

them were exported around the world. The unique, distinctive flavour comes from the Aleppo pine resin which is added in small quantities to the grape juice during fermentation. This method has been used since antiquity to preserve and flavour wine in Greece. Since entry into the EEC (now called the EU) in 1981, traditional production areas have had their own appellations. Aficionados agree that some of the best retsina comes from the Mesógeia appellation in Attica, where the Savatiano grape is cultivated. Kourtákis, the largest producers of retsina, have their vinevards in Markópoulo and Koropí.



Collection of pine resin

# Pórto Ráfti 6

Πόρτο Ράφτη

Attica. Road map D4. 🔼 3,300. 🚃


Pórto Ráfti takes its name from Ráfti island which is visible just off the headland. On the island is a colossal marble statue of a seated female, made in the Roman period, known as "the tailor" (ráftis). It was most likely built to be used as a beacon for shipping and would have lit up the harbour. Pórto Ráfti has one of the best natural harbours in Greece, although the town itself has never developed into an important seafaring port. In April 1941, during World War II. 6.000 New Zealand troops were successfully evacuated from the beach. Today it is primarily a pleasant holiday resort, with tavernas and bars. The area is rich in archaeological history.

Many Mycenaean tombs have been found south of the bay of Pórto Ráfti, at Peratí, a port that flourished in the 7th and 6th centuries BC.

#### Environs

The remains of a fortress that was built during the Chremonidean War (268–261 BC) between Egypt and Macedon can be seen on the southern Koróni headland. The northern coastline of Peratí is pockmarked with unexplored caves, and attracts many people who come to swim in the clear water and fish off the craggy rocks.

Markópoulo, a thriving market town and viticultural centre 8 km (5 miles) inland, is famous for its tavernas. Spicy sausages are for sale in the butchers' shops and the bakeries are fragrant with the smell of fresh bread.



Pórto Ráfti harbour with Ráfti island in the background



One of the many 19th-century Neo-Classical buildings in Lávrio

#### Lávrio 2 Λαύοιο

Attica, Road map D4, 👪 8,800. 🚃 🚖 🖴 Thu.

Lávrio was famous for its silver mines in ancient times They were used as a source of revenue for the Athenian state and financed Perikles's programme of grand public buildings in Athens in the 5th century BC (see p30). They also enabled the general Themistokles to construct a fleet capable of beating the Persians at the Battle of Salamis in 480 BC. It was this excellent naval fleet which established Athens as a naval power. Before their final closure in the 20th century, the mines were also exploited by French and Greek companies for other minerals such as manganese and cadmium.

Originally worked by slaves, over 2,000 mine shafts have been discovered in the

surrounding hills, and some are now open to visitors as the Mineralogical Museum. It is the only such museum in

Greece Traces of ore and minerals in the rock face can be seen on tours of the old mines Since their closure the area has suffered high unemployment. The old Neo-Classical houses and empty harbourfront warehouses indicate the former prosperity of the town, Makrónisos, the narrow island

opposite the port, was used as a prison for political detainees during the Civil War (see p42).

#### i Mineralogical Museum eof Andréa Kordelá. Tel 22920 26270. 10am-noon Wed, Sat & Sun. 🐇 👃

#### Sojinio 6 Σούνιο

9 km (5 5 miles) from Lávrio. Attica

Road map D4. Tel 22920 39363. to Lávrio. 9am-sunset dailv. 🚳 🗖

The Temple of Poseidon, built on a site set back from sheer cliffs tumbling into the Aegean Sea at Soúnio (Cape Sounion), was ideally located for worship of the powerful god of the sea. Its brilliant white marble columns have been a landmark for ancient and modern mariners alike.

The present temple, built in 444 BC, stands on the site of older ruins. An Ionic frieze. made from 13 slabs of Parian marble, is located on the east

side of the temple's main approach path It is verv eroded but is known to have depicted scenes from the mythological battle of the Lapiths and centaurs and also the adventures of the hero Theseus, who was thought



Temple of Poseidon

to be the son of Poseidon. according to some legends.

Local marble, taken from quarries at nearby Agriléza, was used for the temple's 34 slender Doric columns, of which 15 survive today. The temple also possesses a



The ruins of the Temple of Poseidon on Soúnio

unique design feature which helps combat the effects of sea-spray erosion: the columns were cut with only 16 flutings instead of the usual 20 thus reducing the surface area exposed to the elements.

When Byron carved his name on one of the columns in 1810. he set a dangerous precedent for vandalism at the temple, which is now covered with scrawled signatures.



A waterside restaurant at Várkiza. along the Attic coast

#### Παραλία Αττικύς

Attica. Road map D4.



The coastal strip from Piraeus to Soúnio is often called the "Apollo Coast" after a small Temple of Apollo discovered at Vouliagméni. It is covered with beaches and resort towns that are always very busy at weekends, and particularly so in the summer holiday season.

One of the first places along the coast from Piraeus is the tiny seaside resort of Palaió Fáliro which is home to the Phaleron War Cemetery. In this quiet spot is the Athens Memorial, erected in May 1961 to 2.800 British soldiers who died in World War II.

Noisy suburbs near Athens airport, like Glyfáda and Álimos (famous as the birthplace of the ancient historian Thucydides), are very commercialized with a large number of marinas, hotels and shopping malls

At chic Vouliagméni, with its large yacht marina, luxury

#### BYRON IN GREECE

The British Romantic poet Lord Byron (1788–1824) first arrived in Greece in 1809 at the age of 21, and travelled around Epirus and Attica with his friend John Cam Hobbouse. In Athens he wrote The Maid of Athens. inspired by his love for his landlady's daughter, and parts of *Childe Harold*. These publications made him an over-

night sensation and, when back in London in 1812, he proclaimed: "If I am a poet it is the air of Greece which has made me one "He was received as a hero on his return to Greece in 1823, because of his desire to help fight the Turks in the War of Independence (see pp40-41). However, on Easter Sunday 1824 in Mesolóngi, he died of a fever without seeing Greece liberated. Proving in his case that the pen is mightier than the sword Byron is still venerated in Greece, where streets and babies are named after him



Lord Byron, in traditional Greek costume. by T Phillips (1813)

hotels line the promontory. A short walk northwards away from the coast, beside the main road, is the enchanting Vouliagméni Lake, This unusual freshwater lake lies beneath low limestone cliffs The stunning stretch of warm sulphurous water has been used for years to bring relief to sufferers of rheumatism There are changing rooms and a café close by

At **Várkiza**, the wide bay is filled with windsurfers. By the main road there is a luxury club-restaurant, Island. Open throughout the summer season, it serves cocktails and Mediterranean cuisine and attracts a glamorous crowd. From Várkiza, a road snakes inland to Vári, renowned for

its restaurants serving meat dishes. The Vári cave is located about 2 km (1 mile) north of the village. Inside is a freshwater spring and some fine stalactites have developed. Some minor Classical ruins remain in the caves although many have been removed There is unrestricted access and no admission charge.

From Várkiza to Soúnio, the coastal road is lined with quiet bathing coves, fish tavernas and luxury villas. Anávysos is a thriving market town surrounded by vineyards and fields. In its harbour, caïques sell locally caught fish every day, and there is a small street market every Saturday. with stalls piled high with seasonal fruit and vegetables.



Colourful stall of local produce in Anávysos



Sculpture in the gardens of the Vorrés Museum

# Paianía ®

Attica. **Road map** D4. 🤼 9,700. 🚃

Just east of Athens, Paianía is a town of sleepy streets and cafés. In the main square, the church of Zoödóchou Piaís has some fine modern frescoes by the 20th-century artist Fótis Kóntoglou. The birthplace of the orator Demosthenes (384-322 BC). Pajanja is more famous today for the Vorrés Museum. Set in beautiful gardens, this features private collector Ion Vorrés's eclectic array of ancient and modern art. The museum is divided into two sections. encompassing 3,000 years of Greek history and heritage. The first is housed in what

was the collector's private home: two traditional village houses filled with ancient sculptures folk artifacts, ceramics. Byzantine icons, seascapes and furniture. The second section housed in a specially built modern building. offers a unique overview of contemporary Greek art since the 1940s, with many excellent works by more than 300 different painters and sculptors. encompassing

every major art movement from Photo-Realism to Pop Art.

#### (a) Vorrés Museum

Diadóchou Konstantínou 1. **Tel** 210 664 4771. 10am-2pm Sat & Sun. Aug & main public hols.

#### **Environs**

Above Paianía, the **Koutoúki Cave** is hidden in the foothills of Mount Ymittós. It was found in 1926 by a shepherd looking for a goat which had fallen into the 12,200 sq m (130,000 sq ft) cave. There are tours every half hour, with son et lumière effects lighting up the stalagmites and stalactites. The temperature inside is 17°C (62°F).

#### Koutoúki Cave

4 km (2.5 miles) W of Paianía. **Tel** 210 664 2108. 9am–3pm Mon–Fri, 9:30am–2:30pm Sat–Sun.

# Attica Zoological

Αττικό Ζωολογικό Πάρκο

Yalou, Spata. Road map D4.

Tel 210 663 7424. 
319.

9am-sunset daily.

Attica Zoological Park is an increasingly popular attraction just a short drive east of Athens. The zoo has over 300 species of animal, from white lions and tigers to yellow anacondas and pygmy hippos. It also has one of the largest bird collections in the world. In Cheetah Land, visitors can walk through a special tunnel within the cheetah enclosure.

# Moní Kaïsarianís **Φ**Movή Καισαριανής

5 km (3 miles) E of Athens, Attica. Road map D4. *Tel* 210 723 6619. to Kaïsarianis. 8:30am-3pm Tue-Sun. main public hols.

Moní Kaïsarianís was founded in the 11th century. In 1458, when Sultan Mehmet II conquered Athens, the monastery was exempted from taxes in recognition of the abbot's gift to the sultan of the keys of the city. This led to great prosperity until 1792, when it lost these privileges and went into decline. The complex was used briefly as a convent after the War of Independence, until 1855. Its buildings were eventually restored in 1956.

The small *katholikón* is dedicated to the Presentation of the Virgin. All the frescoes



Moní Kaïsarianís, hidden in the hills around Mount Ymittós

date from the 16th and 17th centuries

Just above the monastery, the source of the River Ilissós has been visited since antiquity, its water is reputed to cure sterility. Before the Marathon dam was built (see p145), the spring was Athens' main source of water.

# Kifisiá ®

12 km (7.5 miles) NE of Athens, Attica. **Road map** D4. 40,000.

Kifisiá has been a favourite summer retreat for many Athenians since Roman times. Once the exclusive domain of rich Greeks it is congested today with apartment blocks and shopping malls. Traces of its former tranquillity can still be seen by taking a ride in a horse-drawn carriage. These wait by the metro station offering drives down shady streets lined with mansions and villas. built in a bizarre variety of hybrid styles such as Alpine chalet and Gothic Neo-Classicism

The Goulandrís Natural History Museum, which opened in 1974, is housed in one of these villas. Its large collection covers all aspects of Greece's varied wildlife and minerals. There are 200,000 varieties of plants in the herbarium, and over 1,300 examples of taxidermy; the stuffed creatures are carefully displayed in their natural habitats.



Clam shell outside the Goulandrís Natural History Museum, Kifisiá



The tiny chapel of Agía Triáda on the hillside of Mount Párnitha

# Goulandrís Natural History Museum

Levidou 13. **Tel** 210 801 5870.

9am-2:30pm Mon-Sat, 10am-2:30pm Sun. main public hols.

#### Environs

In Maroúsi a suburb of Kifisiá is the small Spathári Museum of Shadow Theatre. which is devoted to the fascinating history of the Karagkiózis puppet theatre. Shadow theatre came to Greece from the Far Fast, via players who used to travel throughout the Ottoman Empire performing for the aristocracy in the 18th century. It was soon transformed into a popular folk art by entertainers who would travel around Greece with their Puppet from makeshift theatres. The the Museum of name Karagkiózis refers Shadow Theatre

impoverished Greek character who is tormented by the other standard theatrical characters such as the rich Pasha and tough guy Stávrakas. The museum displays the history of two generations of the Spathári family, who were the leading exponents of this dying art, along with their home-made sets and puppets.

#### Spathári Museum of Shadow Theatre Vas Sofias & D. Ralli, Maroúsi.

Vas Solias & D. Ralli, Marousi. **Tel** 210 612 7245. 9am–2pm

Mon–Fri & 6–8pm Wed, 10am–1pm

Sun. main public hols.

#### Mount Párnitha **Φ** Ορος Πάρνηθα

Attica. Road map D4. at to Aharnés, Thrakomakedónes & Agía Triáda.

In ancient times, Mount Párnitha sheltered wild animals. Today, this rugged range, which extends nearly 25 km (16 miles) from east to west, is rich in less dangerous fauna. Tortoises can be seen

in the undergrowth and birds of prev circle the summit of Karampóla at 1 413 m (4 635 ft) Wild flowers are abundant, particularly in autumn and spring when cyclamen and crocus carpet the mountain. There are spectacular views of alpine scenery. all within an hour's drive of the city. At the small town of Acharnés, a cable car ascends to a casino perched at over 900 m (3.000 ft).

Still little used by hikers, the mountain has plenty of demanding trails. The most popular walk leads from Thrakomakedónes in the foothills of the mountain. to the Báfi refuge. This uphill march takes about two hours. and offers superb views of the surrounding mountain scenery. Starting with thorny scrub typical of the Mediterranean maquis, it follows well-trodden paths to end among alpine firs and clear mountain air. Once at the Báfi refuge, it is worth walking on to the Flampoúri refuge which has some dramatic views.

# Monastery of Dafní 6

Μονή Δαφνίου



Fresco detail

The monastery of Dafní was founded in the 5th century AD. Named after the laurels (dáfnes) that used to grow here, it was built with the remains of an ancient sanctuary of Apollo, which had occupied this site until it was destroyed in AD 395. In the early 13th century, Otto de la Roche,


the first Frankish Duke of Athens, bequeathed Aerial view of the monastery complex it to Cistercian monks in Burgundy, Greek Orthodox monks took the site in the 16th century, erecting the elegant cloisters just south of the church. Following earthquake damage in 2000, the beautiful gold-leaf Byzantine mosaics in the katholikón (main



The Gothic exonarthex was built almost 30 years

after the main

church.



design makes Dafní one of the most attractive examples of Byzantine architecture in Attica.

The symmetry of the

### KEY TO MOSAICS IN THE KATHOLIKON

#### WALLS

- 1 Resurrection
- 2 Adoration of the Magi
- 4 Archangel Gabriel
- 5 Archangel Michael
- 6 Nativity of the Virgin 8 St John the Baptist
- 9 Entry into Jerusalem
- 12 Dormition of the Virgin
- 13 Last Supper 14 Washing of the Feet
- 15 Betrayal by Judas
- 16 Prayer of Sts Anne and
- Joachim 17 Blessing of the Priests
- 18 Presentation of the Virgin 20 St Thomas



#### CEILING AND DOME

- 3 Nativity
- 7 Annunciation
- 10 Christ Pantokrátor
- 11 Transfiguration
- 19 Baptism Entrance For hotels and restaurants in this region see pp267-8 and pp288-9



#### ★ Christ Pantokrátor

The Pantokrátor ("Almighty") gazes sternly down from the dome of the katholikón. Around the central figure are images of the 16 brobbets.

#### VISITORS' CHECKLIST

10 km (6 miles) NW of Athens, Attica. **Road map** D4. **Tel** 210 581 1558.

The dome is 8 m (26 ft) in diameter and 16 m (52 ft) high at the centre.

#### The Transfiguration

This is in the northwest corner under the dome. Elijah and Moses are on either side of Christ and the apostles Peter, James and John are below.

The Windows
Elaborate
three-tiered
brickwork
surrounds
each of the
windows.



Ticket office and museum

#### STAR MOSAICS

- ★ Christ Pantokrátor
- ★ Esonarthex Mosaics

#### **★** Esonarthex Mosaics

These mosaics include depictions of the Last Supper and the Washing of the Feet. The finest is the Betrayal by Judas. Christ stands unmoved as Judas kisses Him.

### Piraeus 6 Πειραιάς

One of the biggest Mediterranean ports. Piraeus is also one of the largest cities in Greece. It has been the port of Athens since ancient times. The Long Walls between Piraeus and Athens were started in 480 BC by Themistokles, However, Sulla des-

Waiting for a ferry

troved the walls in 86 BC and by the Middle Ages Piraeus was little more than a fishing village. When Athens became the Greek capital in 1834, Piraeus was once again revitalized, with Neo-Classical buildings and factories. In 1923, 100,000 refugees came here from Asia Minor, bringing their culture and contributing to the cosmopolitan feel of this port city.



View across Kentrikó Limáni with ferries in the foreground

#### **Exploring Piraeus**

After the Junta (see p43) razed many irreplaceable public buildings in the town centre in the early 1970s, civic pride re-emerged with a vengeance. Beside the Municipal Theatre, there are elegant open-air restaurants and fountains in the shade of Neo-Classical facades. On the streets behind the main banks and ticket offices that rim the Kentrikó Limáni (the main ferry port), there are smart restaurants and shops, as well as some fine examples of Neo-Classical architecture, such as the Town Hall. For information on ferry departures from Kentrikó Limáni, see page 323.

South of the railway station around Navarínou lies the lively market area, including fishmongers', fruit and vegetable stalls, ships' chandlers and hardware stores. On Sunday mornings there is also a bustling flea market, which

is centred on the antique shops around Plateía Ippodameías, and also on Alipédou and Skylítsi streets.

There are two harbours in Piraeus, situated east of Kentrikó Limáni. Pasalimáni (Pasha's Port, also known as Limáni Zéas) was once used to harbour the Ottoman fleet. Today it is filled with luxurious

yachts. Once known simply as Zéa, Pasalimáni used to be one of Themistokles's major naval ports, with dry docks for 196 triremes. Marína Zéas, the mouth of Pasalimáni, is a jetty used as a dock for hydrofoils to the Argo-Saronic islands. The second harbour,



Small hoats moored in neaceful Mikrolímano harbour

Harbour) houses many colourful fishing caïques. It is popular for its waterside fish restaurants and has a more relaxing ambience than the larger harbour.

On the coastal road between Pasalimáni and Mikrolímano, smart bars and clubs occupy the renovated Neo-Classical mansions in the gentrified Kastélla neighbourhood. Even traditionally working-class areas, such as Drapetsóna (the most important manufacturing centre in the country). are now popular for their late-night restaurants.

#### Municipal Theatre

Agíou Konstantínou 2. **Tel** 210 412 0333. Tue-Sun.

The Neo-Classical facade of this imposing building is one of the delights of Piraeus. Designed by Ioánnis Lazarímos (1849-1913), who based his plans on the Opéra Comique in Paris, it has seating for 800, making it one of the largest modern theatres in Greece. It took nearly ten years to complete and was finally



Mikrolímano (Little Façade of the Municipal Theatre

inaugurated on 9 April 1895. Today, it is the home of both the Municipal Art Gallery and also the Pános **Aravantinoú** Museum of Stage Decor The Museum of Stage Decor has displays of set designs by the stage designer Pános Aravantinoú (who worked with the Berlin opera in the 1920s) as well as general ephemera from the Greek opera.

# Archaeological

Chariláou Trikoúpi 31. Tel 210
452 1598. 3:30am-3pm Tue5un. main public hols. 5 
This museum is home to
some stunning bronzes.
Found by workmen in 1959,
large statues of Artemis with
her quiver, Athena with her
helmet decorated with owls,
and Apollo reveal the great
expressiveness of Greek
sculpture. The Piraeus koúros
of Apollo, dating from 520 BC,
is the earliest full-size bronze

to be discovered. There is also a seated cult statue of the earth goddess Cybele and a fine collection of Greek and Roman statues and grave stelae. Near the museum are the remains of the 2nd-century BC Theatre of Zéa; the remains include a well-preserved orchestra.

Museum

Statue of Athena in the Archaeological Museum Akti Themistokléous, Freatýda. *Tel* 210 451 6264.

☐ 9am—2pm Tue—5at (from 9:30am Sun).
☐ main public hols, Aug. [6]

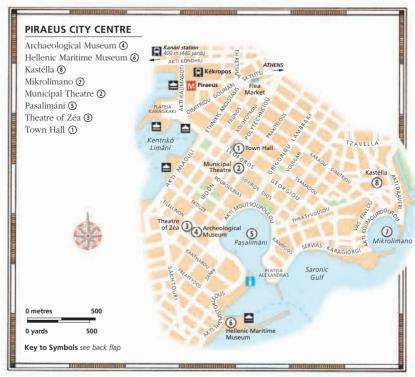
On the quayside of

Marína Zéas, an old submarine marks the entrance to this fascinating museum. Its first room is built around an original section of Themistokles's Long Walls. More than 2,000 exhibits, such as models of triremes, ephemera from naval battleships and paintings of Greek trechantíri (fishing caïques), explore the world of Greek seafaring. From early

#### VISITORS' CHECKLIST

10 km (6 miles) SW of Athens,
Attica. Road map D4. 
200,000. 
Kentrikó Limáni. 
Rékropos (for Peloponnese), Kanári for Northern Greece). 
Plateia Koraï (for Athens),
Plateia Karaiskáki (other destinations). 
COT Athens (210 331 0392). 
Sun (flea market). 
€ theatre & music festival: May-Jul.

voyages around the Black Sea by trireme to 20th-century emigration to the New World by transatlantic liner, the museum unravels the complexities of Greek maritime history. Exhibits include models of ships, maps, flags, uniforms and pictures. The War of Independence is well documented with information and memorabilia about the generals who served in it. The old naval ship *Averof*, which was the flagship of the Greek fleet until 1951, has been fully restored and is berthed nearby. As part of the museum, the ship is also open to visitors.



# Ancient Eleusis a

Αργαία Ελευσίνα

Eleusis was an ancient centre of religious devotion that culminated in the annual Eleusinian Mysteries. These attracted thousands of people from around the Greek-speaking world, for whom the only initial requirement. for becoming a mystes (or initiate) was to be neither a murderer nor a barbarian. Both men and women were freely admitted. Existing from Mycenaean times, the sanctuary was closed by the Roman Emperor Theodosius in AD 392, and was finally abandoned when Alaric, king of the Goths, invaded Greece in AD 396, bringing Christianity in his wake.



This small rectangular stone edifice had a single entrance. It was considered the holiest part of the site. Meaning "balace". it existed long before the Telesterion, which was built around it



#### Telesterion

Designed by Iktinos, this temple was built in the 5th century BC. It was constructed to hold several thousand beoble at a time.

4th-century BC shops and bouleuterion (council chamber)

#### THE ELEUSINIAN MYSTERIES

Perhaps established by 1500 BC and continuing for almost 2,000 years, these rites centred on the myth of the grieving goddess Demeter, who lost her daughter Persephone (or Kore) to Hades, god of the Underworld, for nine months each year (see p52). Participants were sworn to secrecy, but some evidence of the details of the ceremony does exist. Sacrifices were made before the procession from the Kerameikós (see pp88-9) to Eleusis. Here the priestesses would reveal the vision of the holy night, thought to have been a fire symbolizing life after A priestess with a kiste death for the initiates. mvstika (basket)

#### **ANCIENT ELEUSIS**

Roman houses

Temple of

Kore hewn

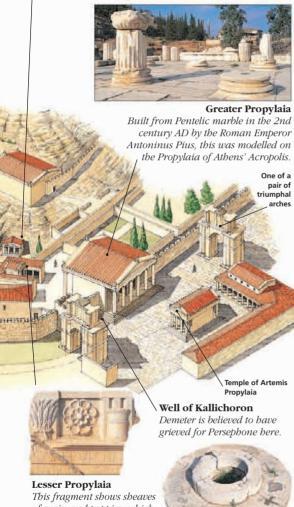
out of rock

This reconstruction is of Eleusis as it was in Roman times (c AD 150) when the Mysteries were still flourishing. The view is from the east. Although there is little left today, it is still possible to sense the awe and mystery that the rites of Eleusis inspired.



#### Ploutonion

This cave is said to be where Persephone was returned to earth. It was a sanctuary to Hades, god of the Underworld and the abductor of Persephone.



#### VISITORS' CHECKLIST

Gioka 2 Fleusis 22 km (14 miles) NW of Athens Attica Road man D2 Site & Museum Tel 210 554 6019 📟

8:30am=3pm Tue=Sun. main public holidavs.

**炒** i □



now in the museum

#### 👔 Eleusis Museum

This small museum, south of the Telesterion, has five rooms. The entrance hall contains a copy of the famous relief from the Telesterion showing Triptólemos receiving grain from Demeter, Also in this room are a large 7thcentury BC amphora and a copy of the Ninnion votive painting, one of the few remaining representations of the Eleusinian Mysteries. The other rooms are arranged

on the left of the hall. In the first of these there is an elegant 6th-century

BC kouros and a 2nd-century BC Roman statue of Dionysos. In the second room there are two models of the site. The third room has a Classical period terracotta sarcophagus and a large caryatid from the Lesser Propylaia carrying a kiste mystika basket on her head. The last room has a variety of pottery fragments, including examples of unusual terracotta containers that were used to carry

foodstuffs in the annual

kernoforía procession.



maiden

of grain and poppies, which were used to make kykeon, the drink of the initiates.



# THE PELOPONNESE

#### PELOPONNESE

ne of the primary strongholds and battlefields of the 1821–31 Revolution, the Peloponnese is the kernel from which the modern Greek state grew. This enormous peninsula, which falls short of being an island by the mere 6-km (4-mile) width of the Corinth isthmus, also has some of the most spectacularly varied scenery and monuments on the mainland.

The name "Peloponnese" means "island of Pelops", who in legend was fed to the gods by Tantalos, his father. Resurrected, he went on to sire the Atreid line of kings, whose semi-mythical misadventures and brooding citadels were given substance by the discovery of remains at Mycenae. Today the ancient and medieval sites of the Argolid region, to the south of Corinth, contrast with the elegantly Neo-Classical town of Náfplio.

In the west lies Ancient Olympia, the athletic and religious nexus of the ancient world and inspiration for the games' revival in modern times. The lush coastal plain of Ileía, heart of an early medieval Crusader principality, spawned Frankish-Byzantine architecture, most famously at Chlemoútsi.

More purely Byzantine art adorns the churches of Mystrás, Geráki and the remote Máni region, whose warlike medieval inhabitants claimed to be descended from the warriors of ancient Sparta. Imposing Venetian fortifications at the beach-fringed capes of Methóni, Koróni and Monemyasía allowed the

Venetians to play a role here after most of their other Aegean possessions were lost to the Ottomans.


In Arcadia, at the centre of the Peloponnese, lushly cultivated valleys rise to conifer-draped mountains and deep gorges such as the Loúsios; cliff-side monasteries and sombre hilltowns, like Stemnítsa, are a world apart from the popular Mediterranean image of Greece.



Restaurant terrace overlooking the sea, Monemvasía

## **Exploring the Peloponnese**

Ancient and medieval ruins are abundant on the Peloponnese, and provide the main focus of sightseeing. Though there are few highly developed resorts away from the Argolid and Ileía, such areas as the Loúsios Gorge and Kalógria attract thousands of trekkers and naturalists. A rural economy is still paramount inland, with Pátra being the only large city. The landscape is dominated by forested mountains and the west coast between Pátra and Methóni, boasts some of the finest beaches



in the Mediterranean.

Karýtaina village, Loúsios Gorge

#### GETTING AROUND

Major roads link Athens and Pátra via Corinth, and also connect Corinth to Trípoli. Secondary roads are more interesting, if dangerously narrow. There is a bus service between major towns, and a rather creaky rail system. One line runs slowly around the north and west coasts, and the other cuts diagonally through the middle via Trípoli, both lines converging at Kalamáta, where there is an airport. The Rio-Antirio bridge crosses the Gulf of Corinth in the north to link the Peloponnese with mainland Greece. Ferries and hydrofoils (see p323) serve various points on the east coast, such as Monemvasía and Neápoli.

Pýlos 28

Spárti 22



Gýtheio harbour,

Inner Máni



# Ancient Corinth Αργαία Λόρινθος

Ancient Corinth derived its prosperity from its position on a narrow isthmus between the Saronic and Corinthian gulfs. Transporting goods across this isthmus, even before the canal (see p167) was built, provided the shortest route from the eastern Mediterranean to the Adriatic and Italy. Founded in Neolithic times, the town was razed in 146 BC by the Romans, who rebuilt it a century later. Attaining a population of 750,000 under the patronage of the emperors, the town gained a reputation for licentious living which St Paul attacked when he came here in AD 52. Excavations have revealed the vast extent of the city, destroyed by earthquakes in Byzantine times. The ruins constitute



#### LOCATOR MAP

Rouleuterion

The bema (platform) was where St Paul was accused of sacrilege by the Jews of Corinth.



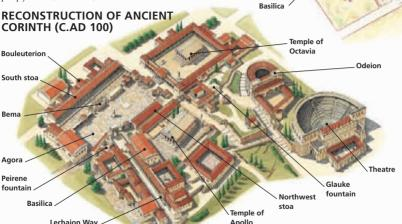
the largest Roman township in Greece.

#### **★** Lechaion Way

This marble-paved road linked the port of Lechaion with the city, ending at a still-surviving stairway and an imposing propylaion (entrance).



The agora was the hub of Roman civic life



For hotels and restaurants in this region see pp268-70 and pp289-91



#### Temple of Octavia

These three ornate Corinthian columns, topped by a restored architrave, are all that remain of a temple, standing on a platform, dedicated to the sister of the Emperor Augustus.

#### VISITORS' CHECKLIST

7 km (4 miles) SW of modern Corinth, Peloponnese. Road map C4. Tel 27410 31207. ■
Site & Museum Apr–Oct:
8:30am–3pm daily. 1 Jan,
25 Mar, Good Fri am, Easter Sun,
1 May, 25, 26 Dec. Imited. Acrocorinth: 4 km
(2.5 miles) S of Ancient Corinth.
Tel 27410 31266. 8am–8pm
daily (to 3pm Nov–Mar). 
daily (to 3pm Nov–Mar). 
daily (to 3pm Nov–Mar). 
Tel 27410 31740. 
Tel 27410



The museum contains artifacts from the site (see p166).



#### Odeion

This was one of several buildings endowed by Herodes Atticus, the wealthy Athenian and good friend of the Emperor Hadrian.

The Glauke fountain's four cisterns were hewn from a cubic monolith and filled by an aque-

duct from the hills.

The theatre was modified in the 3rd century AD so water could be piped in and mock sea battles staged.



The northwest stoa had two series of columns, the outer being Doric and the inner Ionic.


#### STAR SIGHTS

- ★ Temple of Apollo
- ★ Lechaion Way


The most striking structure of the lower city, this temple was one of the few buildings preserved by the Romans when they rebuilt the site in 46 BC. At the southeast corner an ingenious stepped ramp leads to

the temple terrace.

**★** Temple of Apollo







### Exploring Acrocorinth and the Museum

Excavations of recent years have yielded numerous artifacts now on view in the museum, and have revealed the vast extent of the ancient city which included the summit of Acrocorinth. Altogether, the ruins constitute the largest Roman township in Greece, since few earlier structures were restored after the Romans destroyed the town in 146 BC. Acrocorinth became one of medieval Greece's most important fortresses and can now be reached by a road which climbs the western face of the hill from the lower town

#### Acrocorinth

Acrocorinth, 4 km (2 miles) above the main city, has been held and refortified by every occupying power in Greece since Roman times. Entry is on the west, where the peak's natural defences are weakest. through three successive gateways from different eras. The lowest is mostly Turkish: the middle. Frankish: and the third and highest. Byzantine, though it and two adjacent towers incorporate abundant ancient masonry. Beyond sprawls a 24-ha (60-acre) terraced wilderness of minaret stumps, Muslim tombs, and lonely mosques or chapels - all that remains of the town abandoned almost two hundred years ago, when its last defenders. the Turks, were defeated.

The lower elevation at the southwest corner of the 5-km (3-mile) circuit of walls sports a Venetian tower, while the true, northeast summit bears the scant foundations of an Aphrodite temple, attended in antiquity by 1,000 sacred



Mosaic of Bacchus (Dionysos), 2nd century AD, in the museum

prostitutes. It was against such practices that St Paul wrote his two "letters to the Corinthians". Today its attraction is one of the most sweeping views in the whole of Greece, up to 60 km (37 miles) in all directions from the Geráneia range in the northeast to the peaks of Zíria in the southwest. Towards Zíria, a prominent nearby hill, Penteskoúfi, was fortified by the Franks during the 13th century.



The entrance to Acrocorinth, with its three gateways

Acrocorinth could withstand lengthy sieges owing to the presence of the upper Peirene spring, on the southeast side of the ramparts. A stairway descends to a vaulted, subterranean chamber pool; in dry seasons the water recedes to expose a column supporting an ornate Hellenistic pediment.

#### 📦 Museum

The site museum, just south of the odeion, ranks among Greece's best provincial collections. All periods of the ancient town's history are represented, though the

Roman gallery in the west wing is particularly rich. Here pride of place goes to 2nd-century AD mosaics lifted from the floors of nearby villas: a head of Bacchus (Dionysos) set in a circular geometric pattern, a nude shepherd playing his flute to three cows, and a goat napping under a tree. The north door-

way is flanked by two columns in the shape of Phrygian prisoners, shown with their arms crossed, their tunics and long hair seeming to prefigure medieval art. Also housed in the west wing are some of the 274 objects stolen from the museum in 1990 and recovered nine years later in Miami. The east gallery features older artifacts. Attic ware from the 5th century BC (see pp60-61), including the famous "Owl" vase, is rarer than the 7th- and 6th-century BC pottery, some painted with fantastic beasts. for which Corinth was noted.

At the shrine of Asklepios, just within the northern boundary of the ancient city walls, votive offerings in the shape of afflicted body parts were found and are on display in a back room, the precursors of the *tâmmata* or metal *ex votos* left in modern Orthodox churches. Other oddities include a 6th-century marble sphinx and Hellenistic pediments with lion-head spouts.

Stone reliefs in the central courtyard include depictions of the Labours of Herakles (see p53), one of which was performed nearby at the sanctuary of Neméa.



Ships passing through the Corinth Canal with the road bridge overhead

# Corinth Canal 2

Peloponnese. **Road map** C4.

Stormy cape Matapan, or Taínaro (see p199), the southernmost point of the Peloponnese, was one of the dreaded capes of antiquity; rather than risk sailing around it, boats would be unloaded on one shore of this isthmus, dragged the 6 km (4 miles) across on the díolkos (paved slipway), and then refloated.

The traffic enriched Corinth and inspired plans for a canal. Emperor Nero began construction, but the project was only completed between 1882 and 1893. The 23-m (75-ft) wide canal is obsolete in an age of giant container ships which easily weather the cape, but small freighters squeezing through are regularly seen from the road bridge above.

#### Environs

Near the southern end of the canal is the site of **Ancient Isthmia**, once the major local religious centre (devoted to Poseidon) and location of the



View of the Sanctuary of Hera at Perachóra, Cape Melangávi

biennial Isthmian Games. Today only foundations of Poseidon's temple (7th century BC) and the remains of a starting gate for track events in the adjacent, vanished stadium are traceable.

The site museum stresses finds from Kechriés, Corinth's eastern port; unique exhibits include panels of painted glass or stone embedded in a resin matrix. They were intended to decorate an Isis temple but were never used owing to an earthquake in AD 375.

### ♠ Ancient Isthmia

Southern end of Corinth Canal.

Site & Museum Tel 27410 37244.

8:30am-3pm Tue-Sun.

main public hols.

# Heraion of Perachóra 3

Ηραίον της Περαχωρας

13 km (8 miles) W of Loutráki, Peloponnese. **Road map** C4.

Probably founded during the 8th century BC, the Heraion of Perachóra (a nearby village) was primarily a religious centre. Only foundations and column stumps remain of the Archaic temple of Hera Limeneia, plus an altar and a Classical stoa, but the site has an incomparable setting, above a tiny cove on the south shore of Cape Melangávi, close to a 19th-century lighthouse.

Scenic Vouliagméni Lake, 3 km (2 miles) east, is fringed by Aleppo pines, with the best swimming and a selection of tavernas at its west end.

### Ancient Neméa 4

Αρχαία Νεμέα

5 km (3 miles) NE of Neméa,
Peloponnese. Road map C4.
Tel 27460 22739. 
Site 8:30am-3pm daily.
Museum 8:30am-3pm Tue-Sun.
main public hols. 69

Evocatively occupying an isolated rural valley, the site of Ancient Neméa is a local landmark, with the Doric columns of its 4th-century Zeus temple plainly visible from afar. Below them lie the broken remains of column drums toppled by vandals between the 4th and 13th centuries AD. At the west end of the temple's complete floor, the deep adyton (underground crypt) has been exposed.

A short walk to the southwest, under a giant modern shelter, is a Hellenistic bathhouse, which is now open to the public after extensive excavations. The digs revealed the plunge-pool and feed system and also uncovered the Byzantine village, which took root here in the 4th century, including graves, kilns and a basilica built above the ancient pilorims' inn

The **museum** has interesting reconstructions and old engravings. The Hellenistic stadium, 400 m (1,300 ft) to the southeast, has the earliest known vaulted entrance tunnel.



Three Doric columns of the Temple of Zeus, Ancient Neméa



The peaks of Mount Chelmós, seen from the southeast at dawn

#### Mount Chelmós 6 Ορος Χελμός

Peloponnese. Road map C4. to Kalávryta.

Rising to 2.355 m (7.729 ft). Mount Chelmós is the third highest point of the Peloponnese, its foothills cloaked in extensive forests and divided by deep gorges. The most famous of these is Mavronéri, where the waterfall cascading from the remote north face of the summit is claimed to be the source of the mythical river Styx.

Overlooking the wooded Feneoú valley, on the southeastern slopes, stands the remote monastery of Agíou Georgíou Feneoú, originally founded in 1693, though mostly dating to the mid-18th century. The katholikón, with its high dome and transept, offers unusual frescoes. A stairway leads to a "secret" school. which functioned during the Ottoman years.

Moní Agías Lávras, 6 km (4 miles) from Kalávrvta. played a pivotal role in the Greek Revolution. The Archbishop of Pátra raised the standard of revolt here on 25 March 1821, the banner now being the centrepiece of a nationalist shrine in the

Founded in 961. Agías Lávras has been rebuilt after its destruction by the Germans in 1943. On the day before their arrival, the Germans had set fire to the town of Kalávrvta. where they perpetrated one of their worst occupation atrocities, massacring 1,436 men and boys in reprisal for local resistance. The cathedral clock is permanently stopped at the time the killing began.

The Cave of the Lakes. near Kastriá, was known in ancient times but was lost until its rediscovery in 1964. It is arranged on three levels, and groups can visit the first 350 m (1,150 ft) of the cave, down to the second of 15 lakes. The massive stalactitehung caverns were formed by an underground river, which still flows during the winter.

#### Cave of the Lakes 16 km (10 miles) S of Kalávryta. Tel

26920 31633. 9am-4pm daily. 🕼



upstairs treasury (see pp40-41). Old steam locomotive at Diakoftó

### Kalávryta-Diakoftó Railway 6

Οδοντωτός Σιδηρόδρομος Καλαβρύτων-Διακοφτού

Peloponnese. Road map C4. Tel 26920 22245. 🖪 several daily Kalávryta-Diakoftó-Kalávryta.

The most enjoyable narrowgauge railway in Greece was engineered between 1889 and 1896 by an Italian company to bring ore down from the Kalávrvta area. Over 22 km (14 miles) of track were laid. over 6 km (4 miles) of which relies on a third rail (a "rack and pinion" system), engaged where grades are up to one in seven. Two of the original steam locomotives, replaced in 1959, are displayed at Diakoftó. For a good view of the mechanism, travel by the driver.

En route there are 14 tunnels and many bridges over the Vouraïkós Gorge. The single

station of Méga Spílaio, with two modest hotels, is roughly halfway. The station is the start of a 45-minute trail up to Moní Méga Spílaio. Though its age is

uncertain, this is believed to be the oldest monastery in Greece.

# Pátra 🖸

Peloponnese. **Road map** C4. All 231,000. Elements Filodimenos 26 (2610 620353). 8am—3pm daily.

Greece's third largest city and second port is no beauty. Tower blocks dominate the few elegantly arcaded streets of this planned Neo-Classical town. Where Pátra excels is in its celebration of carnival – the best in Greece – for which the city's large gay community and student body both turn out in force

On the ancient acropolis the originally Byzantine kástro bears marks of every subsequent era. The vast bailey, filled with gardens and orchards, often hosts public events, as does the nearby brick Roman odeion.

At the southwest edge of town, the mock-Byzantine basilica of **Agios Andréas** stands where St Andrew was supposedly martyred, and houses his skull and a fragment of his cross.

#### Environs

Founded in 1861, the Achaïa Klauss Winery was Greece's first commercial winery and is now one of the largest vintners in Greece. It produces 30 million litres (7 million gallons) a year, with grapes gathered from across the country. Tours include a visit to the Imperial Cellar, where Mavrodaphne, a fortified dessert wine, can be tasted.

# Kalógria **3** Καλόγρια

Peloponnese. Road map B4. to Lápas. Lápas town hall (26930 31234).

The entire lagoon-speckled coast, from the Araxos river mouth to the Kotýchi lagoon, ranks as one of the largest wetlands in Europe. Incorporating the Strofiliá marsh and a 2,000-ha (5,000-acre) umbrella pine



Sandy beaches of Kalógria

dune-forest, the area enjoys limited protection as a reserve. Development is confined to a zone between the Prokópos lagoon and the excellent, 7-km (4-mile) beach of Kalogriá. The dunes also support Aleppo pines and valonea oaks, while bass, eels and water snakes swim in the marsh channels

Migratory populations of ducks, including pintails and coots, live at Kotýchi, while marsh harriers, owls, kestrels and falcons can be seen all year round. A Visitor Centre at Lápas runs nature trails through the dunes nearby.

#### **♀** Visitor Centre

Kotýchion Strofiliás. **Tel** 26930 31651. 8:30am–2:30pm Mon– Fri. main public hols.


# Chlemoútsi Castle 9

Χλεμούτσι

Kástro, Peloponnese. **Road map** B4. daily.

The most famous Frankish castle in Greece known also as "Castel Tornesi" after the gold tournois coin minted here in medieval times was erected between 1219 and 1223 to defend thriving Glaréntza port (Kyllíni) and the principality capital of Andreville (Andravída). To bolster the weak natural defences, exceptionally thick walls and a massive gate were built: much of the rampart catwalk can still be followed. The magnificent hexagonal keep has echoing, vaulted halls; a plaque by the entry commemorates the 1428-32 residence of Konstantinos Palaiológos, the last Byzantine emperor, while he was governor of Ileía.

Steps lead to a roof for views over the Ionian islands and the coastal plain. Chlemoútsi is now being reconstructed, with the enormous fan-shaped courtyard already used for summer concepts



ha (5,000-acre) umbrella pine | The modern Byzantine-style basilica of Agios Andréas, Pátra

### Ancient Olympia o Ολυμπία

At the confluence of the rivers Alfeiós and Kládeos, the Sanctuary of Olympia enjoyed over 1,000 years of esteem as a religious and athletics centre. Though the sanctuary flourished in Mycenaean times (see pp26-7), its historic importance dates to the coming of the Dorians and their worship of Zeus. after whose abode on Mount Olympos the site was named. More elaborate temples and secular buildings were erected as the sanctuary acquired a more Hellenic character, a process completed by 300 BC. By the end of the reign

of Roman Emperor Hadrian (AD 117-38), the sanctuary had begun to have less religious and political significance.

> Olympia Museum (see p172)



Aerial view south over the Olympia site today

The Temple of Hera, begun

in the 7th century BC, is one

of the oldest temples in Greece

The Philippeion, commissioned by Philip II, honours the dynasty of Macedonian kings

Main entrance

#### Decorative window

This window is part of Pheidias's workshop where a buge statue of Zeus (see p241) was made.

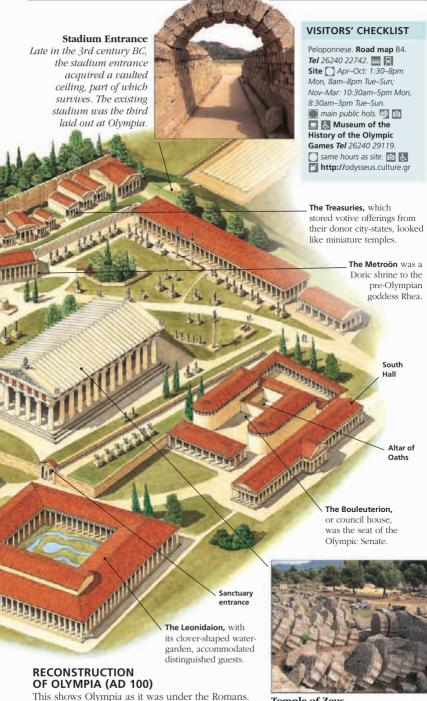
### The Heroön

housed an altar dedicated to an unknown hero.

0 metres	50
0 yards	50

#### Palaestra

This was a training centre for wrestlers, boxers and longjumpers. Much of the colonnade which surrounded the central court has been reconstructed.



At that time the worship of Zeus predominated; the

games were dedicated to him, and his temple

(containing a huge statue of the god) was at

the heart of the Olympian enclosure.

#### Temple of Zeus

Though only column bases and tumbled sections remain, they clearly indicate the grandeur of this 5th-century BC Doric temple.

### Exploring the Olympia Archaeological Museum



Archaic clay head of Hera

The Olympia Archaeological Museum, built opposite the excavation site to display its many treasures, officially opened in 1982 and is one of the richest museums in Greece. Except for the central hall, devoted solely to the pediment and metope sculptures from the Zeus temple, and the corner room dedicated to the games, the exhibits are arranged chronologically over 12 rooms,

proceeding clockwise from the entrance hall from prehistory, through the Classical period, to the Romans.

#### Prehistoric, Geometric and Archaic Galleries

To the left of the entrance hall room 1 contains finds from the Prehistoric period including pottery and 7th-century BC bronze reliefs. There is also a model of the early Helladic Pelopian Tumulus Exhibits in room 2 include a bronze tripod cauldron, elongated male figures upholding cauldron handles and griffin-headed cauldron ornaments, popular in the 7th century BC. There are also bronze votive animals from the Geometric period, found in the area surrounding the altar of Zeus. Room 3 has lavishly painted terracotta architectural members from various buildings in the sanctuary.

#### Classical Galleries

Weapons and helmets made by pilgrims and athletes at Olympia were favourite offerings to Zeus. Two famous helmets used in the Persian Wars (see b29) are shown in room 4: an Assyrian helmet, and that of Miltiades, victor at the Battle of Marathon (see p145). This room also contains a 5th-century BC Corinthian terracotta of Zeus and Ganymede. the most humanized of the portravals of Zeus.

The central hall houses surviving relief statuary from the Temple of Zeus, Unusually, both pediments survive, their compositions carefully balanced though not precisely symmetrical.

The more static east pediment tells of the chariot race between local king Oinomaos and

> Pelops, suitor for the hand of the king's daughter Hippodameia. Zeus stands between the two contestants: a soothsayer on his left foresees Oinomaos's defeat. The two local rivers are personified in the corners. The western pediment, a metaphor for the tension between barbarism and civilization, portrays the mythological Battle of the Lapiths and the Centaurs.

The centaurs, invited to the wedding of Lapith king Peirithous, attempt, while

Zeus and Ganvmede.

drunk, to abduct the Lapith women. Apollo, god of reason, is central laving a reassuring hand on Peirithous's shoulder as the latter rescues his bride from the clutches of the centaur chief. Theseus is seen to the left of Apollo preparing to dispatch another centaur. while the Lapith women watch from the safety of the corners. The interior metopes, far less intact, depict the Twelve Labours of Herakles, a hero mythically associated with the sanctuary.

In its own niche, the fragmentary 5th-century BC Nike (room 6), by the sculptor Paionios, was a thanksoffering from Messene and Náfpaktos, following their victory over Sparta during the Peloponnesian War (see p30).

> allows visualization of the winged goddess on the back of an eagle as she descends from heaven to

A plaster reconstruction

proclaim victory.

The more complete Hermes by Praxiteles also has a room to itself (room 8), and shows the nude god carrying the infant Dionysos to safety, away from iealous Hera. The arm holding the newborn deity rests on a tree-trunk

hung with Hermes' cape; Dionysos reaches for a bunch of grapes in the elder god's now-vanished right hand. Room 7 is devoted to Pheidias's workshop and the tools and materials used to create his gold and ivory statue of Zeus.

#### Hellenistic and Roman Galleries

Statue of Hermes

by Praxiteles

Room 9 contains late-Classical and Hellenistic finds including the terracotta sima of the Leonidaion, Rooms 10 and 11 are devoted to a series of statues of Roman emperors and generals and a marble bull dedicated by Regilla, wife of Herodes Atticus. Displays in room 12 include glass from the late-Roman cemetery at Frangonisi, Miraka, in which athletes and sanctuary officials were buried.

# The Origins of the Olympic Games

The establishment of the Olympic Games in 776 BC is traditionally treated as the first certain event in Greek history. Originally, men's sprinting was the only event and competitors were local: the first recorded victor was Koroivos, a cook from nearby Elis. During the 8th Title page of 1896 and 7th centuries BC, wrestling, boxing, equestrian events and boys'



Games brochure


many cities came to compete and provided victory trophies, although, until the Romans took charge in 146 BC, entry was restricted to Greeks. Local cities disputed control of the games. but a sacred truce guaranteed safe conduct to spectators and competitors. Part of a pagan festival, the Christians did not

approve of the games and they were competitions were added. The elite of banned by Theodosius I in AD 393.




The ancient pentathlon consisted of sprinting, wrestling, javelin- and discus-throwing and the long jump (assisted by swinging weights). From 720 BC, athletes competed naked and women were excluded from spectating.





Wrestling and boxing are detricted on this 6th-century BC ambhora. The boxers are shown wearing himantes, an early type of boxing glove made of leather straps wrapped around the hands and wrists

The Olympic revival came in 1896. when the first modern games were held in Athens (see p113). They were organized by the Frenchman Baron Pierre de Coubertin.



Dimitsána

ZATUNA

Palaiochóri

place to join the path.

### Loúsios Gorge Φ Φαράγγι του Λούσιου



Walkers in the gorge

Although merely a tributary of the Alfeiós River, the Loúsios stream in its upper reaches boasts one of the most impressive canyons in Greece. Scarcely 5 km (3 miles) long, the Loúsios Gorge is nearly 300 m (985 ft) deep at the narrowest, most spectacular portion. Because of its remote mountain setting near the very centre of the Peloponnese, the Loúsios region was one of the strongholds of the revolutionaries

during the Greek War of Independence (see pp40–41). Medieval monasteries and churches cling to the steep cliffs of the gorge, and hiking trails have been marked, connecting some of the area's highlights. The picturesque villages (see p176) of the canyon's east bank make suitable touring bases.

#### Néa Moní Filosófou

Situated on the west bank amid the narrows, this 17th-century monastery was renovated and restaffed by a caretaker monk. Frescoes in the church date from 1693 and illustrate many seldomdepicted biblical episodes, such as the Gadarene Swine.



### **★** Ancient Gortys

The Asklepieion, or therapeutic centre, of Ancient Gortys occupies a sunken excavation on the west bank. It includes the foundations of a 4th-century BC temple to Asklepios, the god of bealing.







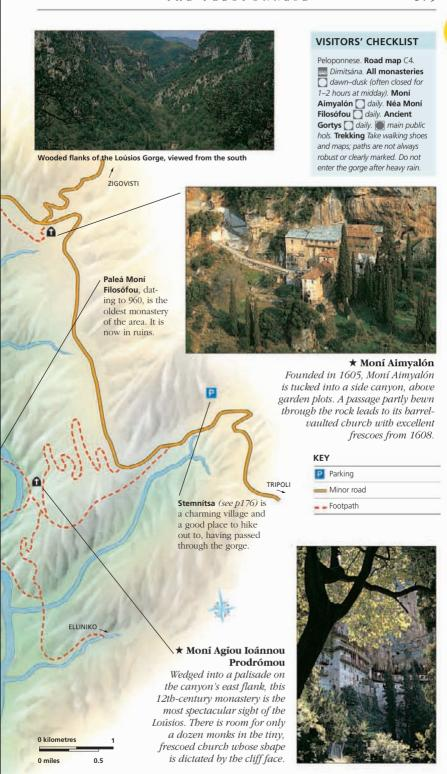
medieval bridge
once carried the
age-old road
linking the regions
of Arcadia and
Ileía. Anglers fish
for trout bere in the
icy river water.



#### STAR SIGHTS

- ★ Moní Aimyalón
- ★ Ancient Gortys
- ★ Moní Agíou Ioánnou Prodrómou

For hotels and restaurants in this region see pp268-70 and pp289-91



### Exploring Around the Loúsios Gorge

Overlooking the gorge are some of the most beautiful hill-towns in the Arcadia region, making good bases for exploring the area. The best-marked trail is between Néa Moní Filosófou and Moní Prodrómou (take water and food). Dimitsána has two bus services daily to Trípoli, one via Stemnítsa, while two weekday buses between Andrítsaina and Trípoli can be picked up below Karýtaina. Getting around by car is best, though taxis are available. Winters can be chilly and wet, with snow chains required.



The narrow streets of Dimitsána

#### Dimitsána

Spread along an airy ridge with the River Loúsios on three sides and glorious views down the valley, Dimitsána stands on the Classical site of Ancient Teuthis. The town boasts four belfries; that of **Agía Kyriakí** is illuminated at night, while the three-level **Pyrsogiannítiko** bell tower was erected by skilled Epirot masons in 1888.

Two clerics involved in the 1821 revolution against Turkish rule (see pp40–41) were born here. The birthplace of Archbishop Germanós of Pátra, who helped instigate the revolution, is marked by a plaque near the summit of westerly Kástro hill. A plaque dedicated to Patriarch Gregory V stands in the market; he was hanged in Istanbul when news of the revolt reached the sultan.

Dimitsána's mansions date from its heyday as a trade centre in the 18th century. There were 14 powder factories here during the War of Independence – the town's **Water Mill Museum** has exhibits on powdermaking.

i Water Mill Museum
Dimitsána. Tel 27950 31630.

Wed-Mon. main public hols.

#### Stemnítsa

Situated in a large hollow, the village of Stemnítsa forms a naturally hidden fortress. In medieval times, Stemnítsa was one of Greece's main metalworking centres. Today, the village boasts a well-respected school for gold- and silversmiths. A Folk Museum recreates workshops of indigenous craftsmen and local house interiors, and hosts a top-floor gallery of weaponry, textiles and ceramics belonging to the Savvopoúlou family.

Among a number of magnificent medieval churches, those of Treis lerárches, near the Folk Museum, and 10th-century Profitis Ilías, up on Kástro hill, have frescoes in excellent condition. Also at Kástro, the 12th-century Panagía Mpaféro has an unusual portico, while the Moní Zoödóchou Pigís, on the northerly hillside, was where the revolutionary



Bridge over the Alfeiós River, below Karýtaina, complete with chapel

chieftains held their first convention during the War of Independence; it is for this reason that Stemnítsa was called the first capital of Greece.

#### Folk Museum

Stemnítsa. **Tel** 27950 81252. daily (Oct–Jun: closed Wed).

main public hols.

#### Karýtaina

In a strategic position on a bend of the Alfeiós, Karýtaina is now a virtual ghost town of less than 200 inhabitants. It has a 13th-century **Kástro**, dating to the time when the town was the seat of a Frankish barony. The castle was the hideout of Theódoros Kolokotrónis, who survived a long Turkish siege here in 1826. Nearby, the **Panagía tou Kástrou** boasts restored 11th-century column capitals with intricate reliefs.

#### **Environs**

East of Karýtaina, a bridge over the Alfeiós dates to 1439; four of six original arches survive, with a tiny chapel built into one pier.



The town of Dimitsána, seen from the east

### Andritsaina @

Ανδοίτσαινα

Peloponnese. Road map C4. £ 900 . ■

Despite its current role as the gateway to the Temple of Bassae, the sleepy town of Andritsaina is hardly touched by tourism. Tavernas and shops around its central square, home to a lively morning produce market make few concessions to modernity in either their cuisine or their vivid displays. These are echoes of the 18th century, when this was a major market centre. Downhill from the 18th-century fountain of Traní a Folk Museum features local rag-rugs, traditional dress and metalware

iai Folk Museum Andrítsaina. daily. main public hols

#### Environs

The 5th-century BC Temple of Bassae graces a commanding knoll, occupying the most remote site of any major ancient sanctuary. Today it hides under an enormous tent until 50 million euros (£33 million) can be raised to reinstall the architraves. Without them, winter frost damages the temple's colonnades, now reinforced by scaffolding.

Below Bassae lies the modern village of Figaleía. named after the ancient town to the west. The citizens of Ancient Figaleía built the temple in thanks to Apollo Epikourios for stopping a plague. A path descends to the gorge of the Nédas

#### ↑ Temple of Bassae

14 km (9 miles) S of Andrítsaina. *Tel* 26260 22275. Apr-Oct: 8:30am-8pm daily (to 3pm Nov-Mar). 🚜 👃

# Ancient Tegéa **®**

Τεγέα

Peloponnese. Road map C4. Tel 27150 56540. Es Site daily. Museum 8:30am-3pm Tue-Sun. main public hols.

South of modern Trípoli, the remains of the ancient city of Tegéa lie near the village of Aléa. The most impressive



Typical street-café scene at the traditional town of Andritsaina

ruin is the 4th-century BC Doric temple of Athena Aléa. with its massive column drums. the second largest temple in the Peloponnese after Olympia's Temple of Zeus (see til 71) The site museum has sculpture from the city including a number of fragments of the temple pediment.

# Argos @

Αργος

Peloponnese. Road map C4. A 20,000.

One of the oldest settlements in Greece, modern Argos is a busy, rather shabby market town, with its open-air fairground next to a restored Neo-Classical marketplace. To the east of the central square, the Archaeological Museum exhibits local finds from all eras. Highlights include a bronze helmet and breastplate, and an Archaic pottery fragment showing Odysseus blinding Polyphimos, as well as a krater (bowl) from the 7th century BC.

The most visible traces of Ancient Argos lie on the way to Trípoli, where Roman baths and an amphitheatre are dwarfed by the size of one of the largest and most steeply raked theatres in the Greek world. From here a path climbs Lárisa hill, one of Argos's two ancient acropoleis.

Archaeological Museum of Plateía Agíou Pétrou. Tel 27510 68819. 8:30am-3pm Tue-Sun. main public hols. 🚜 👢

#### Environc

Heading south of Ancient Argos, past the theatre, a minor road leads to the village of **Fllinikó** on the outskirts of which stands an intact pyramidal building. Dating from the 4th century BC, the structure is thought to have been a fort guarding the road to Arcadia.

Lérna, further south, is a 2200-BC palace dubbed the "House of the Tiles" for its original terracotta roofing. It now shelters under a modern protective canopy. Adjacent Neolithic house foundations and two Mycenaean graves. inside the palace foundations. suggest two millennia of habitation. Settlers were attracted by springs which powered watermills and still feed a deep seaside pond. This was the home of the legendary nine-headed serpent Hydra, which Herakles killed as one of his Labours (see p53).



Seating in the ancient theatre of Argos, seen from the stage

# Mycenae 6 Μυκήναι


The fortified palace complex of Mycenae, uncovered by the archaeologist Heinrich Schliemann (see p180) in 1874, is one of the earliest examples of sophisticated citadel architecture. The term "Mycenaean", more properly late Bronze Age, applies to an entire culture spanning the years 1700–1100 BC. Only the

ruling class inhabited this hilltop palace, with artisans and merchants living just outside the city walls. It was abandoned in 1100 BC after a period of great disruption in the region.



Secret Stairway
A flight of 99 steps
drops to a cistern
deep beneath the
citadel. Connected
by pipes to a
spring outside, the
cistern was added
to protect the
water supply in
times of siege.





#### **Lion Gate**

The Lion Gate was erected in the 13th century BC, when the walls were realigned to enclose Grave Circle A. It takes its name from the lions carved above the lintel.

Artisans' / workshops

#### The megaron

was the social heart of the palace.

#### **MYCENAE TODAY**




# RECONSTRUCTION OF MYCENAE

This illustration shows Mycenae as it was in the time of the House of Atreus and the 1250 BC Trojan War (see pp54–5). Most tombs lie outside the walls (see p180).



## **Royal Palace**

Situated at the acropolis summit, only the floors remain of this central structure. Burn-marks dating to its destruction in 1200 BC are still visible on the stone



**Grave Circle A** 

This contained six

royal family shaft

graves containing

gold funerary goods

are on display in Athens (see p70).

19 bodies. The

14 kg (31 lb) of

## VISITORS' CHECKLIST



Klytemnestra, after murdering her husband, Agamemnon

# THE CURSE OF THE HOUSE OF ATREUS

King Atreus slaughtered his brother Thyestes's children and fed them to him; for this outrage the gods laid a curse on Atreus and his descendants (see p180). Thyestes's surviving daughter, Pelopia, bore her own father a son, Aigisthos, who murdered Atreus and restored Thyestes to the throne of Mycenae. But Atreus also had an heir, the energetic Agamemnon, who seized power.

Agamemnon raised a fleet to punish the Trojan Paris, who had stolen his brother's wife, Helen. He sacrificed his daughter to obtain a favourable wind. When he returned he was murdered by his wife, Klytemnestra, and her lover – none other than Aigisthos. The murderous pair were in turn disposed of by Agamemnon's children. Orestes and Elektra.

## Exploring the Tombs of Mycenae

Mycenae's nobles were entombed in shaft graves, such as Grave Circle A (see p179) or, later, in tholos ("beehive") tombs. The tholos tombs, found outside the palace walls, were built using successive circles of masonry, each level nudged steadily inward to narrow the diameter until the top could be closed with a single stone. The entire structure was then buried, save for an entrance approached by a dromos or open-air corridor.



The entrance to the Treasury of Atreus, with a gap over its lintel

#### Treasury of Atreus


The Treasury of Atreus (see p179) is the most outstanding of the tholos tombs. Situated at the southern end of the site, the tomb dates from the 14th century BC and is one of only two double-chambered tombs in Greece. It has a 36-m (120-ft) dromos flanked by dressed stone and a small ossuary (the second chamber) which held the bones from previous

burials. A 9-m (30-ft) long lintel stone stands over the entrance; weighing almost 120 tonnes (264,550 lb), it is still not known how it was hoisted into place, and is a tribute to Mycenaean building skills.

The treasury is also known as the Tomb of Agamemnon. However, the legendary king and commander of the Trojan expedition (see pp54–5) could not have been buried here, as the construction of the tomb predates the estimated period of the Trojan War by more than 100 years.

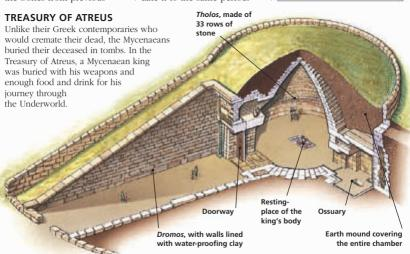
### Tomb of Klytemnestra

Of the other tholos tombs only the so-called Tomb of Klytemnestra, which is situated just west of the Lion Gate, is as well preserved as that of Atreus. It is a small, single-chambered sepulchre with narrower and more steeply inclined walls, but the finely masoned dromos and similar triangular air hole over the entrance (which also relieved pressure on the lintel) date it to the same period.



## HEINRICH SCHLIEMANN

Born in Mecklenburg. Germany, Heinrich Schliemann (1822-90) was self-educated and by the age of 47 had become a millionaire, expressly to fund his archaeological digs. Having discovered Troy and demonstrated the factual basis of Homer's epics, he came to Mycenae. in 1874 and commenced digging in Grave Circle A. On discovering a gold death mask which had preserved the skin of a royal skull, he proclaimed: "I have gazed upon the face of Agamemnon!" Although archaeologists have since dated the mask to 300 years earlier than any historical Trojan warrior, the discovery corroborated Homer's description of "well-built Mycenae, rich in gold".



# Ancient Tiryns **6**Τίουνθα

4 km (2 miles) NW of Náfplio, Peloponnese. **Road map** C4. *Tel* 27520 22657. [ Apr-Oct: 8am-8pm dailv: Nov-Mar: 8:30am-3pm dailv. [3]

The 13th-century BC citadel of Tiryns confirms Homer's epithet "mighty-walled". A 700-m (2,300-ft) circuit of Cyclopean walls (named after the giants who could be imagined manoeuvering the huge blocks into place) attains a thickness of 8 m (26 ft). The fortifications, over double their present height, were necessarily stronger than those of Mycenae since Tiryns was not on a naturally strong site.



Excavated ruins of the Cyclopean walls, Tiryns

The bluff on which it stood was only 18 m (59 ft) higher than the surrounding plain which, in ancient times, was a salt marsh.

An inclined ramp to the east, designed with sharp turns to expose attackers' unshielded sides, leads to the massive middle gate, the lintel of which has long been missing. At the southern end of the complex, beyond and beneath the vanished inner gate, a gallery with a pointed corbel ceiling has had its walls polished by the fleeces of sheep which have sheltered here for centuries. On the west side, a stone stairway between inner and outer walls, leading to a postern gate, has been completely preserved. The lower, northern acropolis was the last to be enclosed and was used to protect commoners, animals and (as at Mycenae) a water supply.

#### Environs

The early 13th-century Byzantine church of the Panagías rears un startlingly in the cemetery at Agía Triáda, a village which is 5 km (3 miles) north of Tirvns. The walls are constructed of ancient masonry to shoulder height: above that at the southeast corner of the building the builders have inserted an entire Classical grave stele.

Further north, the Argive Heraion was the Archaic and Classical religious centre of the Argolid. The most impressive remains are those of a late 5th-century BC temple. Home to the priestesses of Hera, and a huge ivory-and-gold cult statue of the goddess, the temple was flanked by stoas, identifiable by remaining column stumps. Above the temple is the ledge where the Achaian leaders swore lovalty to Agamemnon before sailing for Troy. To the west, complete with draingutter, stands the "Peristyle Building" where symposia were hosted.



10 km (6 miles) N of Tiryns.

8:30am–3pm daily.

## Náfplio 0

See pp182-3.

## Epidaurus ®

See pp184-5.



Tower of Theseus, Ancient Troezen

# Ancient Troezen Τροιζήνα

60 km (37 miles) E of Náfplio, Peloponnese. **Road map** D4. unrestricted access.

Near the modern village of Troizina are the sparse ruins of ancient Troezen, the legendary birthplace of the hero Theseus and the setting for Euripides' incestuous tragedy *Hippolytus*. Remains from many eras are scattered over a wide area; most conspicuous are three Byzantine chapels known as *Episkopi*, from the time when this was the seat of the Bishops of Damála.

The town was built on a high bluff isolated by two ravines; the westerly Damála Gorge is sheer, and half an hour's walk up it a natural rock arch called the "Devil's Bridge" spans the canyon. Near the lower end of the gorge stands the "Tower of Theseus", Hellenistic at its base, medieval higher up.



Foundations of the Argive Heraion, seen at dawn

# Náfplio **Φ**

With its marble pavements, looming castles and remarkably homogenous architecture, Náfplio is the most elegant town in mainland Greece. It emerged from obscurity in the 13th century and endured many sieges during the struggles between Venice and Turkey for the ports of the Peloponnese. The medieval quarter, to the west, is mostly a product of the second Venetian occupation (1686–1715). From 1829 until 1834, the town was the first capital of liberated Greece.



View over Náfplio from the stairway to the Palamídi fortress

### **Exploring Náfplio**

Defended to the south by the Akronafplía and Palamídi fortresses and to the north by Boúrtzi castle, Náfplio occupies the northern side of a peninsula at the head of the Argolic Gulf. Since the Venetian period, **Plateia Syntágmatos** 

has been the hub of public life, and still looks much as it did three centuries ago when a couple

> of mosques were erected by the victorious Ottomans. One stands at the east end of the square and now houses a cinema:



Vouleftikó Mosque, to the south, was where the Greek parliament (voult) first met. West of the bus station, **Agios Geórgios** cathedral was built as a mosque during the first Ottoman occupation (1540–1686). Also converted is the **Catholic church**, another early mosque near the top of

monument honouring fallen philhellenes, including George Washington's nephew. Four Turkish fountains survive from the second Turkish occupation (1715-1822). The most famous are the scroll-arched one behind the "Cinema" Mosque and another opposite Agios Spyrídon on Kapodistríou; this is near where President Kapodístrias was assassinated on 9 October 1831. There are less elaborate Ottoman fountains up the steps at number 9 Tertsétou, and at the corner of Potamiánou and Kapodistríou.

## (a) Archaeological Museum

Plateía Syntágmatos. **Tel** 27520 27502. Apr-Oct: 8am-8pm Tue-Sun, 1:30-8pm Mon: Nov-Mar: 8:30am=3nm Tue=Sun Exhibits here largely centre on Mycenaean artifacts from various local sites, including Tirvns (see p181). Noteworthy are a Neolithic thylastro (babvbottle), a late Helladic octopus vase, a full set of bronze Mycenaean armour and a complete Mycenaean boar's tusk helmet. There is also a large selection of Prehistoric. Archaic and Classical pottery.

## Folk Art Museum

Vas. Alexandrou 1. **Tel** 27520 28379. 9am-2:30pm Wed-Mon (also 6–9pm Thu & Sat). 🚳 This award-winning museum. established in a former mansion by the Peloponnesian Folklore Foundation, focuses on textiles Regional costumes are exhibited across two floors with Oueen Olga's stunning blue and white wedding gown taking pride of place on the first floor. Also on the first floor are paintings by major Greek artists Giánnis Tsaroúchis and Theófilos Chatzimichaïl (see the partial transfer of the present floor than the partial transfer of the par are guns and an impressive grandfather clock decorated with revolutionary scenes.

### ♣ Boúrtzi

NW of harbour. This island fortress acquired its appearance during the second Venetian occupation, and until 1930 had the dubious distinction of being the local executioner's residence. It defended the only navigable passage in the



Potamiánou, which contains a | The fortified isle of Boúrtzi, north of Náfplio harbour

bay; the channel could be closed off by a chain extending from the fortress to the town

### ★ Akronafplía


W of Palamídi.

unrestricted access.
Akronafplía, also known as Its Kale ("Inner Castle" in Turkish), was the site of the Byzantine and early medieval town, and contains four Venetian castles built in sequence

from west to east. The most interesting relic is the Venetian Lion of St Mark relief over the 15th-century gate just above the Catholic church. The westernmost "Castle of the Greeks" was Náfplio's ancient acropolis, now home to the clocktower, a major landmark.

### ♣ Palamídi

Polyzoïdou. Tel 27520 28036. Apr-Oct: 8am-7:30pm; Nov-Mar: 8:30am-2:30pm daily. main public hols. Palamídi, named after the Homeric hero Palamedes, the son of Náfplios and Kliméni, is a huge Venetian citadel built between 1711 and 1714. It was designed to withstand



Palamídi fortress seen from the isle of Boúrtzi

all contemporary artillery, though it fell to the Ottomans in 1715 after a mere one-week siege, and to the Greek rebels led by Stäïkos

Staïkópoulos on 30 November 1822, after an 18-month campaign.

The largest such complex in Greece, Palamídi consists of a single curtain wall enclosing seven selfsufficient forts, now named after Greek

heroes; the gun slits are aimed at each other as well as outward, in case an enemy managed to penetrate the

### VISITORS' CHECKLIST

Peloponnese. Road map C4. 12,000. 2 corner of Polyzoïdou. 5 corner of Polyzoïdou. 6 corner of Polyzoïdou. 7 corner of Polyzoïd

defences. Fort Andréas was the Venetian headquarters, with a Lion of St Mark in relief over its entrance. The Piazza d'Armi, from where Náfplio assumes toy-town dimensions below you, offers arguably the best views in the country. At the summit, an eighth fort, built by the Ottomans, looks south towards Karathóna beach.

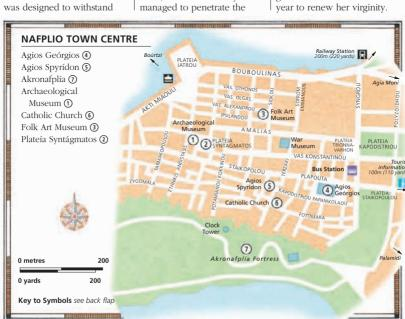
Environs The 12th-century

Moní nestles 4 km (2 miles) outside Náfplio; the octagonal dome-drum rests on four columns with Corinthian capitals. Just outside the walls, in an orchard, the Kánathos fountain still springs from a niche decorated

with animal reliefs; this was ancient Amymone, where the goddess Hera bathed each year to renew her virginity.

Detail above

fountain, Agía Moní



# Epidaurus ® Επίδαυρος


Though most renowned for its magnificent theatre, the Sanctuary of Epidaurus was an extensive therapeutic and religious centre, dedicated to the healing god Asklepios. A mortal physician deified by Zeus after his death for retrieving a patient from the underworld, Asklepios was depicted in his temple here clutching a staff and flanked by a dog and a serpent – common symbols of natural wisdom. This sanctuary was active from the 6th century BC until at least the 2nd century AD, when the traveller-historian Pausanias recorded a visit.

## The Theatre

Designed by Polykleitos the Younger late in the 4th century BC, the theatre is well known for its near-perfect acoustics which are endlessly demonstrated by tour group leaders. Owing to the sanctuary's relative remoteness, its masonry was never pilfered, and it remained undiscovered until the 1970s. It has the only circular orchestra (stage) to have survived from antiquity. though the altar that once stood in the centre has now gone. Two side corridors, or baradoi, gave the actors access to the stage; each had a monumental gateway

now been re-erected. Behind the *orchestra* and facing the auditorium stand the remains of the *skene*, the main reception



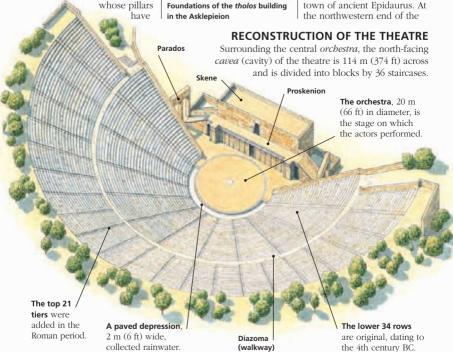


Dusk over Epidaurus during a modern production at the theatre

hall, and the *proskenion* which was used by performers as an extension of the stage. Today, the theatre is still the venue for a popular summer festival of ancient drama.

## The Asklepieion

Most of the Asklepieion, or Sanctuary of Asklepies, is being re-excavated and many of its monuments are off-limits. One of the accessible sites is the *propylaia*, or monumental gateway, at the north edge of the sanctuary, its original entrance. Also preserved are a ramp and some buckled pavement from the Sacred Way which led north from the gateway to the coastal town of ancient Epidaurus. At the northwestern end of the





Overview of today's site showing the stadium at the bottom (west)

sanctuary stand the remains of the *tholos* (a circular building of uncertain function, also designed by Polykleitos) whose concentric passages are thought to have been used either as a pit for sacred serpents, or possibly as the locale for rites by the cult's priests. Patients slept in the *enkoimitirion* – a hall north of the *tholos* where they would await a diagnostic dream or a visit from the

harmless serpents. Therapeutic mineral springs, which are still on tap beside the museum, also played a part in the curing of patients who were brought here. Only the foundations of Asklepios's temple have survived, lying to the east of the *tholos*.

Another undisturbed point is the late Classical stadium south of the *tholos*. With intact rows of stone benches and a

### VISITORS' CHECKLIST

30 km (19 miles) E of Náfplio, Peloponnese. Road map C4.
Tel 27530 22009. Site & Museum May-Oct: 8am-7:30pm; Nov-Apr: 8am-3pm (museum opens noon Mon). 1 Jan, 25 Mar, Good Fri am, Easter Sun, 1 May, 25, 26 Dec. 50 May limited. 11 May 25, 26 Dec. 12 May limited. 12 May 12 May

starting line still visible, this was used during the quadrennial festival in honour of Asklepios. The Romans built an odeion inside the Hellenistic gymnasium, to host the festival's musical contests.

## Environs

The adjacent village of Lygourió reflects the importance of the region during Byzantine times. There are three Byzantine churches, the most distinguished being the 14th-century **Koímisis tis Theotókou**, which has superbearly medieval frescoes.

### THE ORIGINS OF GREEK DRAMA

Greek drama developed from ritual role-play at festivals of Dionysos (see p52). First came group dancing – 6th-century BC Athenian vases show groups elaborately costumed, often as animals. In the late 6th century BC, the first Greek theatres appeared: rectangular (later round) spaces with seats on three sides. Singing and dancing choruses were joined by individual actors, whose masks made visible at a distance the various character roles, all played by just three male actors. The depiction of animal choruses on vases suggests humorous presentation, but the earliest plays in Athens were tragedies, staged in sets of three by a single writer (see p57), in which episodes from epic poems and mythology were acted out. Historical events were rarely dramatized as they



Masks were worn by actors to express the personality of the characters they played.

were politically sensitive. Comedy became part of the dramatic festival at Athens only in the 480s BC.

Theatre was mass entertainment and had to cater for large numbers – during the Roman period, the theatre at Epidaurus could hold 13,000 people – but it is uncertain whether women were permitted to attend the performances.

Souvenir statuettes, such as this terracotta figurine of a sinister character from one of the later comedies, could be bought as mementos after performances.



The chorus, though chiefly an impersonal commentator; often spoke directly to the characters, questioning them on the wisdom of their actions.


# Monemvasía Mονεμβασία

A f

Mural above the main entrance to Agía Sofía

A fortified town built on two levels on a rock rearing 350 m (1,150 ft) above the sea, Monemvasía well deserves its nickname, "the Gibraltar of Greece". A town of 50,000 in its 15th-century prime, Monemvasía enjoyed centuries of existence as a semi-autonomous city-state. living

off the commercial acumen (and occasional piracy) of its fleets and its strategic position astride the sea lanes from Italy to the Black Sea. Exceptionally well defended, it was never taken by force but fell only through protracted siege (see p188). Though the upper town is in ruins, most of the lower town is restored.




Pathway to Upper Town A paved stair-street zigzags up the cliff face from the lower town to the tower gate of the upper town (see p188).

## ★ Agía Sofía

Standing at the summit of Monemvasía, this beautiful 13th-century church is the only intact remnant of the upper town (see p188).



## Giánnis Rítsos's House Immediately next to the gate, the birthplace of prominent poet and communist Giánnis Rítsos (1909–90) is marked by a plaque and a bust at the front.



## Western gate

The mosque has been refurbished as a museum to display local finds, including some fine marble works.

## Panagía Myrtidiótissa

The façade of this 18thcentury church sports a Byzantine inscription and a double-beaded eagle from an earlier Byzantine church.

## STAR SIGHTS

- ★ Agía Sofía
- **★** Walls



## "The Gibraltar of Greece"

Monemvasía was severed from the mainland by an earthquake in AD 375, remaining an island until the causeway was built in the 6th century.

**Agios Nikólaos**, begun in 1703, resembles Myrtidiótissa in its masonry, cruciform plan and cement-covered dome.

★ Walls
The 16th-century walls are
900 m (2,953 ft) long and up
to 30 m (98 ft) high. Much of
the parapet can be walked.

### VISITORS' CHECKLIST

Peloponnese. Road map C5. \*\*
800. \*\*\* Main square. \*\*\* Géfira.

1 27320 61210 (number for the tourist police, available during summer). Mosque Museum:
7el 27320 61403.

8:30am–3pm Tue–Sun.
Mon & main public hols.



The east gate opens on to a former burial ground known as Lípsoma.


Panagía Chrysafítissa has its bell hanging from a cypress tree.

The sea gate gave access to the sea when the main port was threatened.

### Christós Elkómenos

Restored in 1697, this 13thcentury cathedral with its Venetian belfry is stark inside; the only decoration is the plaque of two peacocks above the door.





The cliff-top church of Agía Sofía, at dawn, Monemvasía upper town

#### Exploring the Upper Town

First fortified in the 6th century as a refuge from raiding Avars, the upper town is the oldest part of Monemvasía. Largely in ruins, the area is now under the protection of the Greek archaeological service. Though in medieval times it was the most densely populated part of the peninsula,



Ruins of Monemvasía's 13thcentury fortress

the upper town is deserted today, the last resident having departed in 1911.

A path climbs the cliff face above the town's northwestern corner, leading to an entrance gate which still has its iron slats. Directly ahead a track leads to the summit's best-preserved building. the church of Agía Sofía. It was founded by Emperor Andronikos II (1282-1328) in emulation of Dafní monastery (see pp152-3) near Athens. With its 16-sided dome, the church perches on the brink of the northerly cliff and is visible from a considerable distance inland. The west portico is Venetian, while the niche on the south wall dates from its use as a mosque. A few frescoes surviving from the early 14th century are badly faded, but the Ancient of Days can be discerned in the sanctuary's vault, as can the Birth of John the Baptist in the north vault. Carved ornamentation has fared better, such as the

## THE SIEGE OF

The siege of Monemyasía by the Greeks early in the War of Independence (see bb40-41), began on 28 March 1821 Due to a Greek ruse, the town's Turkish garrison was badly supplied with food, and reinforcements failed to arrive By late June both Christians and Muslims were forced to eat weeds. cats and mice, some even resorting to cannibalism. Turkish civilians in the lower town urged surrender, but the garrison of the upper town refused. The besiegers also seemed set to give up, but one night, the Greek commander inside the town convinced three messengers to swim from the Portello Gate to the revolutionary forces on the mainland, giving them word to persevere. They did, and on 1 August the Turks surrendered. handing over the keys of the city to the Greek Prince Kantakouzinós



The taking of Monemvasía by Prince Kantakouzinós

marble capitals flanking the south windows, depicting mythical monsters and a richly dressed woman.

To the west are the remains of a 13th-century **fortress**, amid the debris of former barracks, guardrooms and a gunpowder magazine from the Venetian period. A vast **cistern** recalls the times of siege when great quantities of water had to be stored. Food supplies, entirely imported, were more of a problem, as was demonstrated by the siege of 1821.



Agía Paraskeví, viewed from Byzantine Geráki

## Geráki @

Γεράκι

Peloponnese. **Road map** C5.

Occupying a spur of Mount Párnonas, Geráki is like a miniature Mystrás with its kástro overlooking the frescoed Byzantine churches on the slopes below. The polygonal kástro was built in 1254–5 by the Frank, Jean de Nivelet, though it was ceded in 1262 to the Byzantines, together with Monemvasía and Mystrás. Inside, 13th-century Agios Geórgios is a hybrid Franko-Byzantine church, the third

aisle and narthex added after 1262; a carved marble screen and varied frescoes decorate its interior

Below the west gate, 13th-century Zoödóchou Pigís sports a complete Gothic door and south window, while inside later frescoes include Christ on the Road to Calvary.

At the base of the hill, the domeless, 14th-century church of **Agía Paraskeví** has a fine *Nativity* in its cross vault, plus a painting of the

donor family on the west wall.

### Environs

Four more churches stand a short drive to the west in Geráki village. Both 12thcentury Agios Athanásios and 13th-century Agios Sózon share a cross-in-square plan, with a high dome on four piers. Market edicts of the Roman Emperor Diocletian, inscribed on stone, flank the doorway of barrel-vaulted, 14th-century Agios Ioánnis Chrysóstomos. covered inside with scenes from the life of Christ and the Virgin. Tiny Evangelístria has a Pantokrátor fresco in its dome



7th-century BC clay head of a woman, from Spárti acropolis

# Spárti @

Peloponnese. Road map C5.

20,000. I Town Hall,
Plateia Kentriki (27310 26771).

8am–3pm Mon–Fri.

Though one of the most powerful of the Greek citystates, ancient Sparta was unfortified and has few ruins dating to its heyday. The acropolis lies 700 m (2.300 ft) northwest of the modern town centre. On the western side of the acropolis is the cavity of the Roman theatre, its masonry largely pilfered to build Mystrás, while directly east stands the long, arcaded stoa which once held shops. Of the Artemis Orthia sanctuary just east of town, where Spartan youths were flogged to prove their manhood, only some Roman seating remains. The most interesting finds are on display in the museum.

The highlight of the rich Archaeological Museum is the fine collection of Roman mosaics, including two lions rampant over a vase, Arion riding his dolphin, Achilles disguised as a woman on Skýros, and a portrait of Alkibiades. A Classical marble head of a warrior, possibly Leonidas I (see p224), was found on the acropolis, while bas-reliefs of Underworld serpent-deities hail from a sanctuary of Apollo at Amyklés, 8 km (5 miles) south of Spárti. Bizarre ceramic masks are smaller replicas of those used in dances at the Artemis Orthia sanctuary.

Agíou Níkonos 71. Tel 27310 28575.

8:30am—3pm Tue—Sun. main public hols.

### LIFE IN ANCIENT SPARTA

Rising to prominence around 700 BC, Sparta became one of the most powerful city-states of ancient Greece. Its power was based on rigid social and military discipline, as well as hatred of foreigners, which eventually led to its downfall as it had no allies. The "city" was made up of five villages, where the male citizens lived communally in constant readiness for war. Warriors were selected at the age of seven and subjected to rigorous training - whipping contests, with young boys as the victims, were held in the sanctuary of Artemis Orthia. Sparta was able to support its citizens as professional soldiers because it had conquered neighbouring Messenia, and the enslaved population provided all the food required. Sparta led the Greek forces

against the Persians, but ceased to be a major power after defeat by Thebes in 371 BC.

5th-century BC bronze figurine of a Spartan warrior





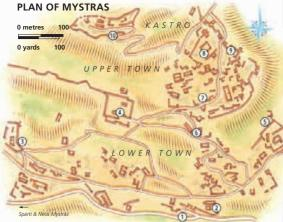
# Mystrás Μυστράς



Double-eagle marble plaque, Mitrópoli

Majestic Mystrás occupies a panoramic site on a spur of the severe Taÿgetos range. Founded by the Franks in 1249 to replace medieval Spárti, it soon passed to the Byzantines, under whom it became a town of 20,000 and, after 1348, the seat of the Despots of Morea. The despotate acted semi-independently and had become the last major Byzantine cultural centre by

the 15th century, attracting scholars and artists from Italy and Serbia as well as Constantinople. One result was the uniquely cosmopolitan decoration of the Mystrás churches – their pastel-coloured frescoes, crowded with detail, reflect Italian Renaissance influence.



#### KEY TO PLAN

- 1 Lower town entrance
- ② Mitrópoli
- 3 Moní Perivléptou
- (4) Moní Pantánassas
- S Vrontóchion
- 6 Monemvasía Gate
- ① Despots' Palace
- 8 Agía Sofía
- ① Upper town entrance
- (10) Kástro

#### **Exploring Mystrás**

Now in ruins, Mystrás consists of a lower and upper town, linked by the Monemvasía Gate. The site can be entered from the castle at the top of the upper town or from the base of the lower town. Allow half a day for exploring the monasteries, churches, palaces and houses which line the narrow, winding streets. An unusual northwest-to-southeast alignment of the churches is dictated by the site's steep topography.

## Mitrópoli

The Mitrópoli, situated by the lower town entrance, is the oldest church in Mystrás. It is approached through a double



ment of the churches is dictated by the site's steep topography.

The 14th-century fresco of the Nativity in the south vault of Moní Perivléptou

### VISITORS' CHECKLIST

5 km (3 miles) W of Spárti, Peloponnese. **Road map** C5. **Tel** 27310 83377. **t** to Néos Mystrás. May-Sep: 8am-8pm daily; Oct-Apr: 8:30am-3pm daily. **1** Jan, 25 Mar, Good Fri, Easter Sun, 1 May, 25, 26 Dec.

courtyard. Like many Balkan cathedrals, it began life in 1291 as a barrel-vaulted nave flanked by two aisles. The domes were added early in the 1400s in a clumsy attempt to equal the architecture of the Pantánassas and Afentikó churches. Frescoes, mostly early 14th century, show the martyrdom of the church's

patron (Agios Dimítrios) in the northeast vaulting, while Christ's miracles begin next to these with the *Healing of the Lepers* and continue on the southwest aisle in such scenes as the *Wedding at Cana*. In the narthex is the *Preparation of the Throne of Judgment*, flanked by angels, a theme repeated

in the southwest diaconicon (sacristy). The last Byzantine emperor, Konstantínos Palaiológos, was crowned here in 1449; a double-eagle plaque marks the spot.

### ♠ Moní Perivléptou

Squeezed against the rock face, the 14th-century monastery of Perivléptou has a compact, three-aisled church. Its small

dome retains a fresco of the Pantokrátor. flanked by the Virgin and prophets, arranged in diminishing order of importance. The 14th-century frescoes, the most refined in Mystrás, focus on the 12 major church feasts. They include a vivid Nativity and Baptism in the south vault, the Transfiguration and Entry into Jerusalem, complete with playing children, in the west aisle, and Doubting Thomas and the Pentecost in the north vault, decorating the wall over the entrance.



The hillside with remains of Byzantine Mystrás, seen from the south

### ♠ Moní Pantánassas

Dating to 1428. Pantánassas was the last church built at Mystrás. With its decorated apses and the brickwork of its arcaded belfry it imitates Afentikó in the Vrontóchion as an eclectic architectural experiment. The highest frescoes, from 1430, are of most merit, particularly a vivid Raising of Lazarus in the northeast vault Both the Nativity and the Annunciation in the southwest vault feature animals The southeast aisle displays the Descent into Hell in which Christ raises Adam and Eve from their coffins, opposite a lively Entry into Ierusalem.

### ♠ Vrontóchion

A 13th-century monastic complex built by Abbot Pachómios, the Vrontóchion was the cultural centre of medieval Mystrás – in the 15th century, the Neo-Platonist philosopher Geórgios Gemistós, or Plethon, (1355–1452) taught here. It has

two churches: the earliest. Agioi Theódoroi, dates from 1295 and has the largest dome at Mystrás, supported on eight arches. Few frescoes survive. The early 14th-century Afentikó (or Panagía Odigítria) is richly frescoed with six domes. The galleries and two north-side chapels are shut, but in the west gallery dome a Virgin Orans (praying) and Prophets are visible: in the south vault. a crowded Baptism includes water monsters. Above the altar apostles gesticulate towards the aura of the rising Christ in the Ascension. The best-preserved frescoes can be found in the north bay of the narthex.

### TO Despots' Palace

The Despots' Palace consists of two wings which are currently being reconstructed. The northeast wing was begun by the Franks; the northwest hall, erected after 1348 and a rare example of Byzantine civic

architecture, has the throne room of the rulers of the Cantacuzene and Palaiológos dynasties. The square was a venue for public events under the despots and a marketplace under the Ottomans.



The ruins of the Despots' Palace,

## ★ Kástro

Flanked by sheer ravines to the south and west, and crowning the summit of the upper town, the kástro is reached by a path leading from the upper entrance which stands above the church of Agía Sofía. Built by Guillaume de Villehardouin in 1249, the kástro retains its original Frankish design, though it was greatly altered by the Byzantines and Turks. A double circuit of curtain walls encloses two baileys and a walkway can be taken around most of the structure, affording panoramic views over the lower town.

It was here that the German writer Goethe, in Part Two of *Faust*, set the meeting of Faust and Helen of Troy, revived after 3,000 years.



Afentikó church, part of the Vrontóchion complex

## Outer Máni @

Έξω Μάνη

A harsh, remote region, bounded by mountains to the north, the rocky Máni was the last part of Greece to embrace Christianity, doing so in the 9th century with an enthusiasm borne out by dozens of surviving Byzantine chapels. Though well defended against invaders, the area has a history of internal feuding which led to the building of its many tower houses. A ravine at Oítylo divides Inner Máni, to the south (see pp198–9), from the more fertile Outer, or Messenian, Máni which boasts some of the finest country in the Mediterranean.



## Oítylo

Though administratively within the region of Lakonía, by tradition the village of Oítvlo (pronounced "Itilo") belongs to the Outer Máni. It affords superb panoramic views over Limeníou Bay and across a flanking ravine, traditionally the border betwen the Inner and Outer Máni, to Kelefá Castle (see p198). Its relatively good water supply fosters a lush setting around and below the village, with cypresses and a variety of orchard trees. Unlike most Mániot villages. Oítylo is not in economic decline. Its many fine houses include graceful 19th-century



Oítylo viewed from the northwest, looking towards Kelefá Castle

mansions. The village was capital of the Máni between the 16th and 18th centuries, and was the area's most infamous slavetrading centre; both Venetians and Turks were sold to each other here. A plague in

the square, written in French and Greek, commemorates the flight, in 1675, of 730 Oítylots to Corsica – 430 of whom were from the Stefanópoulos clan. Seeking refuge

### VISITORS' CHECKLIST

Peloponnese. **Road map** C5. Raismáta.

from the Turks, the Oítylots were granted passage by the Genoese and, once in Corsica, founded the villages of Paomia and Cargèse. These towns account for the stories of Napoleon's part-Mániot origins.

#### Environs

From the southwestern corner of Oítylo, a broad path descends west to **Moní Dekoúlou**, nestled in its own little oasis. The 18th-century church features an ornate *témblon* (wooden altar screen) and vivid original frescoes; though they have been preserved by the darkness, a torch is required to see them now. The monastery is only open in the evenings or by prior arrangement with the resident caretakers.

The village of **Néo Oítylo** stands 4 km (2 miles) south of the monastery. Quietly secluded, the village has a pebble beach with fine views.

## THE MANIOT FEUDS

By the 15th century, a number of refugee Byzantine families had settled in the Máni, the most powerful forming a local aristocracy known as the Nyklians. Feuding between clans over the inadequate land was rife, though only Nyklians had the right to construct stone towers, which attained four or five storeys and came to dominate nearly every Mániot village.

Once commenced, blood feuds could last months, even



Pétros Mavromichális

years, with periodic truces to tend to the crops. Clansmen fired at each other from facing towers, raising them in order to be able to catapult rocks on to opponents' roofs. The hostilities ended only with the total destruction or submission of the losing clan. Historically, the most important clans were those of Mavromichális at Areópoli, Grigorákis at Gýtheio and Troupákis at Kardamýli, whose members boasted of never having been completely subjugated by any foreign power. The Ottomans wisely refrained from ruling the Máni directly, but instead quietly encouraged the clans to feud in order to weaken potential rebellions, and appointed a Nyklian chieftain as bey (regional lord) to represent the sultan locally. Under the final bey, Pétros Mavromichális, the clans finally united, instigating the Greek Independence uprising on 17 March 1821 (see pp40–41).



Agios Spyrídon south window, framed with marble reliefs

### Kardamýli

Kardamýli was the lair of the Troupákis family, important rivals of the Mavromichális clan. Nicknamed Moúrtzinos or "Bulldogs" for their tenacity in battle, they claimed to be descended from the Byzantine dynasty of Palaiológi. Olive oil (see p283) used to be the chief source of income for Kardamýli, but this has now been superseded by tourism.

Inland rises the ancient and medieval acropolis, heralded by twin Mycenaean chamber tombs. In Old Kardamyli (sign posted) are Troupákis-built towers which stand alongside the 18th-century church of **Agios Spyrídon**. This building is made of Hellenistic masonry

and graced by a pointed, four-storey belfry; the south window and doorway are framed by intricate marble reliefs

#### **Environs**

Two paths lead from Kardamýli, one upstream along the Vyrós Gorge where two monasteries shelter beneath the cliffs: the other to the villages of Gourniés and Exochóri. A short drive to the south. Stoupa is popular for its two sandy bavs: novelist Níkos Kazantzákis (1883-1957) lived here briefly and partly based his Zorba the Greek character on a foreman who worked nearby. The village of Agios Nikólaos, a short walk to the south curls around Outer Máni's most photogenic harbour. It has four tavernas and the closest beach is at Agios Dimítrios, 3 km (2 miles) further south.

## Mount Taygetos

The distinctive pyramidal summit and knife-edged ridge of Mount Taÿgetos, standing at 2,404 m (7,885 ft), divides the regions of Messinía and Lakonía. Formed of limestone and densely clad in black pine and fir, the range is the




Taÿgetos, seen through the Vyrós Gorge


watershed of the region and offers several days of wilderness trekking to experienced, well-equipped mountaineers.

Anavrytí and Palaiopanagiá, on the east, and Pigádia and Kardamýli, on the west, are the usual trailhead villages. Various traverses can be made by using the Vyrós and Ríntomo gorges which drain west from the main ridge; an unstaffed alpine refuge at Varvára-Deréki, above Palaiopanagiá, is the best starting point for those wanting to head straight for the summit.



The ridge of Mount Taygetos with an olive grove in the foreground





## Inner Máni 🛭

## Μέσα Μάνη

Inner, or Lakonian, Máni is divided into two regions – the "Shadowed", western flank and the "Sunward", eastern shore. The former is famous for its numerous caves and churches, the latter for its villages which perch dramatically on crags overlooking the sea. With its era of martial glory over (see p194), Inner Máni is severely depopulated, its only future being as a holiday venue. Retired Athenians of Mániot descent have restored the famous towers as hunting lodges for the brief autumn shoot of quail and turtle dove.



#### Gýtheio

The lively town of Gýtheio is the gateway to the Máni peninsula and one of the most attractive coastal towns in the southern Peloponnese. It was once the naval base of ancient Sparta (see p189), though the main ancient relic is a Roman theatre to the north. The town was wealthy in Roman times when it exported the purple molluscs used for colouring

imperial togas. Until World War II, Gýtheio exported acorns used in leather-tanning, gathered by women and children from nearby valleys.

The town's heart is Plateia Mavromicháli, with the quay extending to either side lined by tiled, 19th-century houses. The east-facing town enjoys sunrises over Cape Maléas and the Lakonian Gulf while snowy Mount Taÿgetos looms beyond a low ridge to the north.

In the bay, and linked to the waterfront by a causeway, lies the islet of Marathonisi. thought to be Homer's Kranaï islet. It was here that Paris of Troy and Helen spent their first night together (see p52). It is dominated by the Tzanetakis tower, a crenellated 18thcentury fortress which now houses the Museum of the Máni. The subject of the exploration of the Máni in medieval times is covered on the ground floor, while the exhibits of the upper storey place the tower houses in their social context.

### VISITORS' CHECKLIST

Peloponnese. Road map C5. Gytheio. Areópoli. Vasiléos Georgiou 20, Gytheio (27330 24484). Museum of the Máni Marathonisi Islet. Tel 27330 22676. 9am–3pm daily. Yrgos Diroú Caves 12 km (7 miles) S of Areópoli. Tel 27330 52223. Cot-May: 8am–3pm; Jun–Seo: 8:30am–5:30om daily.

#### Environs

Standing 12 km (7 miles) to the southwest, the Castle of Passavá was built in 1254 by the Frankish de Neuilly clan to guard a defile between Kelefá and Oítvlo. Its name stems from passe avant, the clan's motto, though the present building is an 18th-century Turkish construction. The Turks left the castle in 1780 after Tzanetbev Grigorákis avenged the murder of his uncle by massacring 1.000 Muslim villagers inside. Todav's overgrown ruins are best approached from the southwest.

### Areópoli

The Mavromichális (see p194) stronghold of Tsímova was renamed Areópoli, "the city of Ares" (god of war), for its role in the War of Independence (see p40); it was here that the Mániot uprising against the Turks was proclaimed by Pétros Mavromichális. Now the main town of the Máni, its central old quarter features two 18th-century churches: Taxiarchón boasts the highest belltower

in the Máni, as well as zodiacal apse reliefs, while **Agios loánnis**, adorned with naive frescoes, was the chapel of the Mavromichális.

### Environs

Ottoman **Kelefá Castle**, standing
10 km (6 miles)
north of Areópoli,
is the second castle
guarding the Máni. It
was built in 1670 to
command the bays
of Oítylo and Liméni
and counter the
impending Venetian
invasion (see p38).



19th-century houses lining the harbour of Gýtheio

The bastions of the pentagonal curtain walls are preserved. The castle can be reached from the Areópoli–Gýtheio road (sign posted) and from a footpath from Oítvlo.


### Pýrgos Diroú Caves

This cave system is one of the largest and most colourful in Greece. During summer. crowds take a 30-minute punt ride along the underground stream which passes through Glyfáda cavern reflecting the overhanging stalactites. A 15-minute walk then leads to the exit. A nearby chamber. called Alepótrypa cave, is drier and just as spectacular with waterfalls and a lake. Until an earthquake closed the entrance, the cave was home to Neolithic people, and a separate museum chronicles their life and death

## The Shadowed Coast

Between Pýrgos Diroú and Geroliménas lies the 17-km (11-mile) shore of the Shadowed Coast. Once one of the most densely populated regions of the Máni, it is famous for its numerous Byzantine churches built between the 10th and 14th centuries. The ruins of many Mániot tower houses can also be found.

Among the finest churches is 11th-century **Taxiarchón**, at Charoúda, with its interior covered by vivid 18th-century frescoes. Heading south, the road continues to **Agios Theódoros**, at Vámvaka, where the dome is



Corner turret of Ottoman Kelefá Castle, near Areópoli

carved beams; birds bearing grapes adorn its marble lintel. Káto Gardenítsa boasts the

Kåto Gardenitsa boasts the 12th-century **Agía Soteíra**, with its frescoed iconostasis and domed narthex, while 12th-century **Episkopí**, near Stavrí, has a complete cycle of 18th-century frescoes.

Near Ano Mpoulárioi village, doorless **Agios Panteleímon** offers 10th-century frescoes (the earliest and the most primitive in the Máni), while in the village, the 11th-century **Agios Stratigós** bears a set of 12th- and 13th-century frescoes – the *Acts of Christ* is the most distinguished.

**Vátheia**, 10 km (6 miles) east of Geroliménas, is one of the most dramatically located of the villages; overlooking the sea and Cape Taínaro, its bristling tower houses constitute a showpiece of local architectural history.



Tower houses of Vátheia village, viewed from the southeast

## Koróni @

Λορώνη

Peloponnese, Road map C5.

ß 1.400. ₩

One of the "eves of Venice" (along with Methóni), Koróni surveys the shipping lanes between the Adriatic and Crete. It stands at the foot of a Venetian castle, begun in 1206. whose walls now shelter the huge Timíou Prodrómou convent. A Byzantine chapel and foundations of an Artemis temple stand by the gate of the convent whose cells and chapels command fine views.

The town, lying beneath the castle and divided by stepped streets, dates to 1830. Little has changed here and many houses retain elaborate wrought-iron balconies. horizontal-slat shutters and tile "beaks" on the undulating roofs. A lively seafront is the sole concession to tourism.

## Methóni @

Νεθώνη

Peloponnese. Road map B5.

ß 1,300. ₩

Methóni, a kev Venetian port, controlled the lucrative pilgrim trade to Palestine after 1209. With the sea on three sides, its rambling castle is defended on its landward side. by a Venetian moat, bridged by the French in 1828. The structure combines Venetian. Ottoman and even French military architecture. The remains within the walls include two ruined hammams

### **BATTI F OF NAVARINO**

An unexpected naval engagement which decided the War of Independence (see pp40-41), the Battle of Navaríno took place on 20 October 1827. Victory here by the French. Russian and English allies over the Ottoman fleet broke the Greek-Ottoman deadlock and resolved the problem of the sultan's refusal of an armistice. The allied fleet of 27 ships, commanded by admirals Codrington, de Rigny and Heyden, entered Navarino Bay where Ibrahim Pasha's armada of 89 lay anchored. The outnumbered allies merely intended to intimidate Ibrahim into leaving the bay, but were fired upon, and a full-scale battle ensued. By nightfall three-quarters of the Ottoman fleet was sunk, with negligible allied casualties: Greek independence was now inevitable. The admirals are honoured by an obelisk in their namesake square in Pýlos.



Scene from the dramatic Battle of Navarino, painted by Louis Ambroise Garneray (1783-1857)

(baths), a Venetian church, minaret bases and the main street. Boúrtzi, an islet fortified by the Turks, stands beyond the Venetian sea-gate.

**♣ Castle**○ 9am–7pm daily (9am–3pm winter).

Pýlos @ Πύλος

Peloponnese. Road map C5.

2,500.


The town of Pýlos, originally known as Avaríno (later Navaríno) after the Avar tribes which invaded the area in the

6th century, is French in design, like Methóni. Life is confined to Plateía Trión Navárchon and the seafront on either side

To the west, the castle of Niókastro Ottoman and Venetian in origin, was extensively repaired by the French after 1828: their barracks are now a gallery of antiquarian engravings by the artist René Puaux (1878-1938). An institute of underwater archaeology is situated in the former dungeons of the hexagonal keep. The roof gives views over the outer bailey, immense Navaríno Bay and Sfaktiría island, site of a memorable Athenian victory over the Spartans.



The fortified islet of Boúrtzi, off the coast at Methóni, with its 16th-century octagonal tower



The arcaded former mosque, now Sotiras church, Pýlos

The perimeter walls are dilapidated, but it is possible to walk along the parapet, starting from the imposing west bastion overlooking the mouth of the bay, and finishing above the east gate. The domed and arcaded church of **Sotiras**, once a mosque, is the only medieval survival in the outer bailey.

## ♣ Niókastro

Town centre. **Tel** 27230 22010.

8:30am–3pm Tue–Sun. main public hols.

#### **Environs**

Boat tours visit a number of memorials on and around **Sfaktiría**, which commemo-

rate those sailors lost in the Battle of Navaríno, foreign philhellenes and revolutionary heroes.

The north end of Navaríno Bay, 11 km (7 miles)

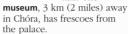
north of Pýlos, has excellent beaches, especially Voïdokoiliá lagoon, where Telemachos. Odvsseus's son, disembarked to seek news of his father from King Nestor. You can walk up the dunes to Spiliá tou Néstora, an impressively large cave. which may have been the inspiration for Homer's cave in which Nestor and Neleus kept their cows. A more strenuous path continues to Palaiókastro, the ancient acropolis and Franco Venetian castle, built on Mycenaean foundations.

## Nestor's Palace @

Ανάκτορο του Νέστορα

Discovered in 1939, the 13th-century BC palace of Mycenaean King Nestor was excavated by Carl Blegen from 1952. Hundreds of tablets in the ancient Linear B script were found, as well as a bathtub and olive oil jugs (the contents of which fuelled the devastating fire of 1200 BC).

Today, only waist-high walls and column bases suggest the typical Mycenaean plan of a two-storey complex around a central hall. The





13th-century BC bathtub excavated from Nestor's Palace

# Ancient Messene Αρχαία Νεσσήνη

34 km (21 miles) NW of Kalamáta, Peloponnese. **Road map** C5. *Tel* 27240 51201. **Site** 8:30am sunset daily. **Museum** 8am—2:30pm Tue–Sun. main public hols.


Ancient Messene is now confusingly known as Ithómi – named after the mountain that

sits overhead. It is an underrated, intriguing site, still undergoing excavation. The city walls are 9 km (6 miles) long and date from the 4th century BC. They enclose a vast area that incorporates the foundations of a Zeus temple, and the acropolis on Mount Ithómi to the northeast. The massive, double Arcadia Gate situated on the north side is flanked by square towers.

The archaeological zone includes the picturesque village of Mavrommáti, whose water is still supplied by the ancient Klepsýdra fountain at the heart of the site. Below the village you will find an odeion (amphitheatre), a bouleuterion (council hall), stoas and a monumental stairway, all of which surround the foundations of an Asklepios temple. Just a little way further down the hill from here lies a well-preserved stadium.



Remains of the Arcadia Gate, with its fallen lintel. Ancient Messene



## CENTRAL AND WESTERN GREECE

## EPIRUS · THESSALY · STEREA ELLADA

entral and Western Greece encompasses many of the lesserknown regions of mainland Greece and is, therefore, little touched by tourism. Though Epirus has produced a distinctive and largely autonomous culture, Stereá Elláda has always been of strategic importance, with the bass at Thermopylae and the Vale of Tempe providing invasion routes into the very heart of Greece.

Woman from

This region of Greece is dominated by the central plain of Thessalv (the former bed of an inland sea) and the sights of interest lie largely on the periphery. Isolated by the Píndos mountains, the Epirus region, to the west, has the strongest of Métsovo, northern regional identities, having

played a minor role in ancient Greece and maintained a large degree of autonomy under the Turks. The regional capital, Ioánnina, is thus a fascinating mixture of Turkish architecture and the local traditions of silversmithing and wood carving.

To the east, the grand Katára Pass, guarded in Ottoman times by the town of Métsovo, cuts through the mountains, providing access to the Byzantine

Metéora monasteries which soar on the summits of the area's steeply eroded peaks.

In Stereá Elláda, one of the country's most important ancient sights, the ruins of the Delphic Oracle, stands only a short drive away from the Monastery of Osios Loúkas.

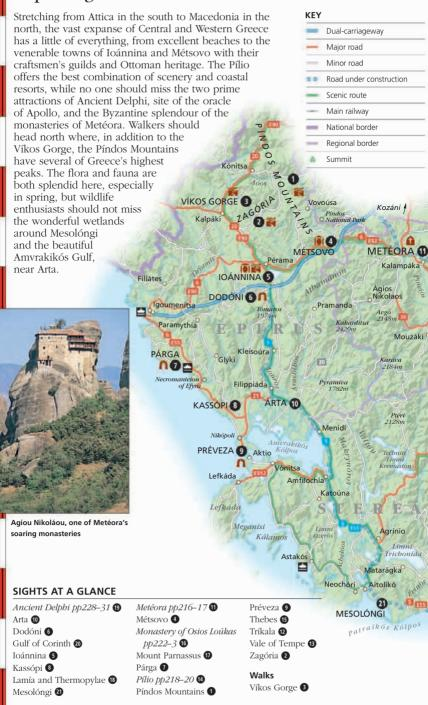
perhaps the finest of late Byzantine buildings, decorated with some of the period's greatest mosaics.

While the Gulf of Corinth has many popular resorts, the towns of Lamía. Arta, Tríkala, and Mesolóngi (where the British poet Lord Byron died) make few concessions to tourism and so offer a more accurate picture of life in Greece today: its markets, tavernas, church-going and the evening vólta.



Megálo Pápigko, one of the many remote, once-isolated villages of Zagória in the Epirus region

## **Exploring Central and Western Greece**





Thessaloníki

VALE OF

Sykoúri

Agiá

/elestino

Néa

TEMPE

Doric columns of the Temple of Apollo, Delphi

Flaccóna

Gónnoi 9

Týrnavos

Lárisa

Chalkiádes

Fársala 🖽

Kozáni

TRÍKALA

Techniti Limni

Verdikoússa

Kardítsa

Palamás

Sofádes

SEE ALSO

• Where to Stay pp270-73

• Where to Eat pp291-4



LOCATOR MAP

## **GETTING AROUND**

There are domestic airports at Préveza, which receives European charter flights in summer. Larisa and Ioánnina. Internal flights are fairly inexpensive if travelling from another part of Greece, but within the region a car is by far the best way to travel. Central Greece's main roads are generally good. though twisting mountain routes can make journeys longer than they seem on the map. The E55 is a good, fast road, as are the other major E roads which circle the region. Trains serve only a small part of the eastern side of the area, though bus Makrinits connections are good between major towns. with services to smaller villages.

Fleusis

25

25

0 kilometres

0 miles





Lake Drakolímni, behind the sheer cliffs of Astráka

## Píndos Mountains Οροσειρά Πίνδου

Epirus. Road map B2. 😿 🚃 loánnina. P Dodónis 39, Ioánnina (26510 41868). Mon-Sat.

The Píndos is a vast range stretching from the Greek border with Albania south bevond Métsovo. It extends east into Macedonia and west towards the Ionian Sea. incorporating two national parks. Greece's second longest gorge and its second highest mountain Oros Smólikas standing at 2.640 m (8.660 ft) The Pindos National Park lies iust inside western Macedonia. between Métsovo and Vovoúsa. while the Víkos-Aóos National Park is a boot-shaped area encompassing the Víkos Gorge (see p208) and the Aóos River.

The peaks are snow-covered from October until May, when the melting snows water the ground, producing swathes of lilac crocus, gentians,

grass-of-Parnassus and many species of orchid (see p23). The protection offered by the parks provides the visitor with an increased chance of seeing roe deer, wild boar and the European wild cat, all of which exist in small numbers

Smólikas is accessible during summertime for those who are well equipped and prepared for camping or staying in mountain huts. Slightly easier to reach from the fascinating Zagorian villages by the Víkos Gorge are Gamíla 2,500 m (8.200 ft) and Astráka 2.440 m. (8.000 ft), while the two mountain lakes both called Drakolímni are each worth the effort it takes to get to them. One is below Gamíla, near a sheer drop to the Aóos River, while the other stands beneath Smólikas.

Although there are good walking guides and maps of the area, with mountain huts to stay in and accommodation in some of the larger villages, visitors should not venture into the mountains unless they are prepared for the terrain and are experienced walkers. The weather can change quickly, and in many places you will be a long way from any kind of settlement - though this is one of the main attractions of the Píndos Mountains. They show the rugged side of Greece, offering remote valleys and routes where few visitors venture.

## WILDLIFF OF THE PINDOS MOUNTAINS

Visitors to the coastal lowlands are often sceptical when told that wolves and bears still survive in Greece. However, despite the severe erosion of their natural habitat over the last 20 years, both European wolves and European brown bears can be found. The Píndos mountains, and particularly the northern regions towards Albania, continue to harbour the greatest numbers of these endangered and now protected creatures

They are extremely wary of man, having been persecuted by farmers and goatherds down the centuries. Therefore, visitors should consider themselves very fortunate if they see a bear. Wolves are just as hard to see but more evident, as they can often be heard howling at dawn and dusk, and will even respond to imitations of their howls. They pose no real threat to visitors.



The silver European wolf, a rare native of the region



One of the 80 European brown bears of the northern Píndos

## Zagória 2

Ζαγόρια

Epirus. Road map B2.

Some of Europe's most spectacular scenery can be found only 25 km (15 miles) north of Ioánnina (see p210), in the area known as Zagória. Though the soil is largely uncultivable, on the forested hillsides some 45 traditional Epirot villages still survive; many of them boast imposing archontiká (mansions) dating to prosperous 18th- and 19th-century Ottoman times when

Zagória was granted autonomy. Vlach and Sarakatsan shepherds (see p209) make up most of the settled population. Over the winter months, the shepherds used to turn to crafts, forming into guilds of itinerant masons and woodcarvers, who would travel the Balkans selling their trades. This hard and ancient way of life is under threat, as the villagers, and especially the younger generation, prefer to earn their living from tourism.

A series of arched packhorse bridges are among the most memorable monuments to the skills of the local people and are unique features of the region. Two especially fine examples can be seen at either end of the village of **Kipoi**.



Vítsa village, by the Víkos Gorge

Southwestern Zagória is the busiest area, with a bus from Ioánnina to Monodéndri bringing in walkers and climbers. Some of the villages in the east of the region, such as **Vrysochóri**, were refuges for guerrillas during

World War II and therefore burnt by the Germans; they have recovered only slowly.

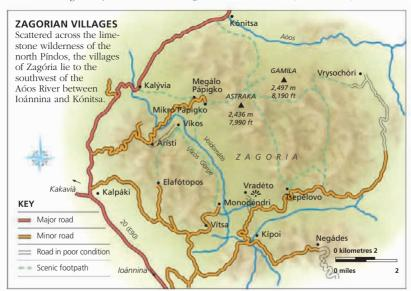
Near the almost deserted village of **Vradéto**, a 15th-century muletrack zigzags its way up a steep rockface beyond which the path leads to a stunning view of

the spectacular Víkos Gorge (see b208). Monodéndri. opposite Vradéto, is the usual starting point for the gorge trail, though another path can be taken from Vítsa. Nearby are the two villages of Megálo Pápigko and Mikró Pápigko. They are 4 km (2 miles) apart and their names reflect their sizes, but even "big" Pápigko is no more than a scattering of houses around cobbled streets with a choice of restaurants and rooms available in renovated mansions.

Further south, though still surrounded by mountains, is the relatively thriving village of **Tsepélovo**. It has a bus service to Ioánnina and a restored mansion which provides accommodation, as well as a number of *pensions* and tavernas. Its cobbled streets and slate-roofed houses provide a perfect portrait of a Zagorian village.



Packhorse bridge near the village of Kipoi



Greek tortoise

## Víkos Gorge Walk 3

To trek the length of the Víkos Gorge is to undertake what is arguably the greatest walk in Greece. Carved by the Voïdomátis River, the deeply eroded limestone walls rise to 915 m (3,000 ft). The gorge cuts

915 m (5,000 ft). The gorge cuts through the Víkos-Aóos National Park, established in 1975. Cairns and way-marks define the route which snakes through the boulder-strewn ravine bed and continues up through stands of beech, chestnut and maple to

the higher ground. Egyptian vultures, are commonly seen circling in the thermals, and lizards and tortoises abound. The walk begins at Monodéndri, but landslides and lack of maintenance make

the route challenging, and should only be attempted by experienced hikers. There is a shorter 4-km (2-mile) walk

Mikró


between the northern villages of Mikró Pápigko and Víkos.



Rock pinnacle ①
For the Pápigko villages, cross the gorge here beneath a landmark pinnacle of rock. The path branches to the west for Víkos village.



Agía Triáda ③
After 3 hours you pass the white shrine of Agía Triáda, standing opposite a well.



One of the area's protected traditional villages, stone-built Megálo Pápigko stands at 950 m (3,117 ft), beneath the cliffs of Pýrgi.



With its magnificent views over the gorge, this village is the most popular start for the walk. The path is signposted from the church in the lower square.



Oxiá Viewpoint ①
From Monodéndri, a road can be taken to the Oxiá site, one of the area's finest viewpoints, along with Mpelóï opposite.



## Starting point: Monodéndri. Getting there: 40 km (25 miles)

NW of loánnina, by car or bus. **Length:** 14 km (8 miles) to Megálo Pápigko. **Difficulty:** For experienced hikers only. Hiking equipment required.

Walking time: 6-7 hours.

# Métsovo 4

Epirus. **Road map** B2. 3,500.

Situated close by the Katára Pass (the route crossing the Píndos Mountains). Métsovo has a vitality unique among Greek mountain towns. It was originally a small village inhabited by Vlach shepherds. but it became one of the region's most important commercial centres after being granted tax privileges in return for guarding the pass during Ottoman times (see bb38-9). Local merchant families invested their new wealth in the town and continue to do so today by providing endowments and grants to encourage industry among the local craftspeople.

One such family was the Tosítsas, and some idea of the size of their wealth can be

rebuilt 18th-century
Archontikó Tosítsa,
which has been preserved as a museum.
Rising to three floors,
the mansion contains
an armoury and
washroom on the
ground floor, with
huge wood-panelled
reception rooms and

gained by touring the



Shepherds' crooks, rugs and silverware in a souvenir shop in Métsovo

bedrooms upstairs, carpeted with beautiful, locally woven *kilim* rugs. Intricate gold- and silverware are on display, as well as collections of Epirot costumes and embroidery. Would-be visitors must wait outside for the half-hourly guided tour.

Another of Métsovo's benefactors was the writer and politician Evángelos Avérof (1910–90) who founded the **Avérof Gallery**. The core of



Interior of the Archontikó Tosítsa, Métsovo

the gallery is Avérof's own collection of some 200 paintings and sculptures he acquired over the years, always with the ambition of opening a museum of modern Greek art in his home town. His collection has been expanded to show the work of several dozen Greek artists from the 19th and 20th centuries.

Ancient traditions have survived in the area, from the simple craft of carving shepherds' crooks (from the town's sheep farming days) to embroidery and wine- and cheese-making. Some of the older men (and a few women) still wear traditional costumes: you can see them, dressed in black, sitting in the shelters and cafés around the town square. The shelters are needed during winter when the town, at 1,156 m (3,793 ft) becomes a popular ski resort. The rugs on sale in the souvenir shops also reflect this alpine character.

## Archontikó Tosítsa

Off main thoroughfare. **Tel** 26560 41084. 9am–1pm & 4–5:30pm Fri–Wed.

## Avérof Gallery

Off central square. *Tel* 26560 41210.

Jul–Sep: 10am–7pm Wed–Mon;
Oct–Jun: 10am–4pm Wed–Mon. [7]

### **Environs**

Fifteen minutes' walk south, signposted from the centre of town, stands the small and charming 14th-century Moní Agíou Nikoláou. Today it is inhabited only by caretakers who are more than happy to show visitors the church's vivid post-Byzantine frescoes, the monks' living quarters and their own supplies of flowers, fruit and vegetables.

## VLACH SHEPHERDS

Of unknown origin, the nomadic Vlach shepherds are today centred in the Pińdos Mountains, particularly in and around Métsovo. Their language, which has no written form, is a dialect of Latin origin, and it is thought that they

might be descended from Roman settlers who moved through Illyria into the northern Balkans. Traditionally, their way of life has been transhumant – spending summers in the mountains before moving down to the plains of Thessaly with their sheep for

six months to avoid the worst of the winter snows. It is a hard way of life which is gradually disappearing, and the shepherds who remain can be found in such villages as Métsovo and Vovoúsa in Epirus, and Avdélla, Samarína and Smíxi in western Macedonia – their traditional summer settlements. Their winter homes lie mainly around Kastoriá (see p240).

Zagorian Vlach shepherd

## Ioánnina 6

Ιωάννινα cr

Chalice made of

The capital of the Epirus region, Ioánnina prospered during Ottoman times (see pp38–9) when its famous craftsmen's guilds, including the silversmiths', were formed. The Turkish influence is most visible in the fortress area which extends on a small headland into Lake Pamvótis (it was once moated on its landward side). Though dating to

the 13th century, the area was rebuilt in 1815 by Ali Pasha, the Turkish tyrant most closely associated with it. Inside the fortress precinct a village-like peace reigns, though the bustle of the bazaar and the modern area is a reminder that this is still the region's busiest city.



Ioánnina and the isle of Nisí, seen from the north

#### (a) Municipal Museum

Aslan Pasha Mosque. *Tel* 26510 26356.

Jun-Aug: 8am-7:30pm daily; Sep-May: 8:30am-3pm daily.

main public hols.

At the northern corner of the fortress, this small museum is housed within the Aslan Pasha Mosque, built by Aslan Pasha in 1618. While the mosque itself, which retains original decoration on its dome, makes a visit worthwhile, the weapons and costumes on display tell something of Ioánnina's recent past. Turkish furniture inlaid with mother-of-pearl can also be found, alongside Jewish rugs and tapestries.

### Byzantine Museum

Inner Fortress. *Tel* 26510 25989.

Jun-Sep: 8am-8pm Tue-Sun,
1:30-8pm Mon; Oct-May: 8am-5pm.

main public hols.

This modern museum contains a few items from local archaeological excavations, but the core is an imaginative display of icons from the 16th to the 19th centuries. Silverware, for which the town is renowned, is displayed in a separate annexe, once the treasury, with a reconstruction of a typical silversmith's workshop.

### (a) Archaeological Museum

Plateia 25 Martíou 6. **Tel** 26510 01050. Apr-Oct: 8am-8pm Tue-Sun, 1:30-8pm Mon; Nov-Mar: 8:30am-3pm Tue-Sun. S Set in a small park, this museum displays various



Aslan Pasha Mosque, housing the Popular Art Museum

artifacts that include items from the site of Dodóni. Among these is a bronze eagle from the 5th century BC, statuettes of young children and lead tablets inscribed with questions for the oracle.

## 👔 Popular Art Museum

Michail Angélou 42. Tel 26510 20515.


9 9am–2pm Mon–Fri (5:30–8pm Tue & Wed), 11am–2pm Sun.

main public hols.

Housed in a mansion, this museum has a collection of local crafts. As well as silver-work and traditional costumes, there are woven textiles made by the nomadic, tent-dwelling Sarakatsans who number less than the Vlach tribe (see p209).

### ALI PASHA

Ali Pasha was born in Albania in 1741 and, in 1788, was installed at Ioánnina by the Turks as Pasha of Epirus. Though a murderer, he was a great administrator who made the town one of the wealthiest in Greece. His aim was to gain independence from his overlords and by 1820 he had an empire stretching from Albania to the Peloponnese. When news spread of his intention to create a Greco-Albanian state, Sultan Mahmud II of Turkey dispatched troops to put him to death. After a long siege within the fortress at Ioánnina, Ali Pasha agreed to meet the Turkish commander on the island of Nisí



Tapestry of Ali Pasha (centre), Moní Agíou Panteleímonos, Nisí

### VISITORS' CHECKLIST

Enirus Road man B2 88 90,000 8 km (5 miles) NW/ of Ioánnina corner of Sina & Zossimadón (north & west Enirus) Rizaniou 28 (south & east Foirus).

Page 26510 41868)

Mon-Sat

### ¥≦ Nisí

15 minutes by boat NF from fortress. Though its first inhabitants were the monks who came here in the early years of the 13th century, the single village on the isle of Nisí owes its existence to 17th-century refugees from Mániot feuds (see p194). Its main building is Moní Agíou Panteleímonos, where the reconstructed room in which Ali Pasha was shot can be visited, the bullet holes still visible in the floor. Other rooms contain a few of his possessions, some costumes and period prints



Stalactites in the Pérama Caves

## **Environs**

Greece's largest cave network, the Pérama Caves, are near the village of Pérama, 4 km (2 miles) north of Ioánnina. They were discovered in 1940 by a shepherd hiding from the Germans, but only fully explored years later. Now there are regular guided tours taking visitors along the 1,700 m (5,600 ft) of passages, where multicoloured lights pick out the stalactites and stalagmites.

Pérama Caves Pérama. **Tel** 26510 81521. 9am-5pm daily. 🚳



The theatre of Dodóni, one of the largest in Greece

## Dodóni 6 Δωδώνη

Epirus, Road map B3, Tel 26510 82287. 🚃 🦳 8am-8pm daily (to 3pm Nov-Mar). main public hols. W

Dating to at least 1 000 BC the Oracle of Zeus at Dodóni. is the oldest in Greece and was second in status only to the one at Delphi (see pp228-9). The site is located 22 km (14 miles) southwest of Ioánnina in a placid green valley on the eastern slopes of Mount Tómaros

The oracle focused on a sacred oak tree ringed with tripods which held a number of bronze cauldrons placed so that they touched each other. Prophecies were divined from the sound these made, in harmony with the rustling of the oak leaves, when one of the cauldrons was struck. Petitioners would inscribe their questions on lead tablets

for the priestess to read to Zeus; some of these have been found on the site and can be seen in the Archaeological Museum in Ioánnina. The reputed power of the oak tree was such that Jason, on his quest for the Golden Fleece (see

p220), travelled across from the Pílio to acquire one of its branches to attach to his ship, the Argo. By the 3rd century BC a colonnaded courtyard was built around the tree for

protection; it contained a small temple of which only foundations remain. The tree was uprooted in AD 393 on the orders of the Roman Emperor Theodosios (ruled 379–395). in accordance with his policy of stamping out pagan practices. He also believed that buried treasure might be found beneath the site.

The main feature of Dodóni today is the theatre which, with its capacity for 17,000 spectators, is one of the largest in Greece. Its huge walls rise to 21 m (69 ft) and are supported by solid towers where kestrels now nest. Used by the ancient Greeks for dramatic performances, the theatre was later converted by the Romans into an arena for animal fights: bulls and big cats would have been kept in the two triangular pens on either side of the stage. The whole structure of the theatre was restored in the early 1960s

> performances in summer. Dodóni also includes the ruins of a stadium. acropolis and Byzantine basilica - all reminders of the time when this valley was the location of

a flourishing market town. Dodóni fell into ruin in the 6th century AD when the Roman Emperor Justinian decided to found the new and more easily defendable city of Ioánnina.

and is now used for

## Justinian, the last Roman Emperor to visit Dodóni



The tiered, amphitheatre-shaped town of Párga, seen across Párga Bay

# Párga Πάργα

Epirus. **Road map** B3. A 2,000. Alexandrou Pága 18 (26840 32511). Adaily in summer. Tue.

Párga, the main beach resort of Epirus, is a busy holiday town whose charms are often overwhelmed by the number of summer visitors. The Venetian fortress dominating the west side of the harbour was built in the late 16th century on the site of a building destroyed in 1537 during a brief period of Turkish rule. The Ottomans later returned under the command of Ali Pasha (see p210), who bought the town from the British in 1819. After this, many of Párga's inhabitants left for Corfu, though it was regained by the Greeks in 1913.

There are two small beaches within walking distance of the town centre and two larger ones about 2 km (1 mile) away: Váltos, the biggest, is to the north and Lychnos to the southwest. Fish restaurants line Párga's waterfront, affording fine views across the harbour to a group

of small islands.

### Environs

37 km (23 miles) south of Párga is the **Necromanteion** of Efyra (Oracle of the Dead), the mythological gateway to Hades. Steps descend to the vaults where, in the 4th century BC, drugs and mechanisms may have heightened the sensation of entering the Underworld for visitors who sought advice from the dead.

Necromanteion of Efyra

8am-3pm daily.

# Kassópi δ Κασσώπη

Zálongo, Epirus. **Road map** B3.

The Kassopians were a tribe which lived in this region in the 4th century BC. The remains of their capital city stand on a hillside plateau

overlooking the
Ionian Sea, from
where the island of
Paxoí is plainly
visible. Kassópi
is reached by a
pleasant walk
through pine
groves from
the village of
Kamarína. A
site plan

Greek Orthodox priests in illustrates the layout of the once-great city, now the home of birds and lizards.

Just above it is **Moní** 

Zalóngou, with its monument commemorating the women of Soúli who threw themselves from the cliffs in 1806 rather than be captured by Turkish-Albanian troops.



The remains of the city of Kassópi

## Préveza 9

Πρέβεζα

Epirus. Road map B3. A 13,000.

Epirus. Road map B3. A 13,000.

Epirus. Beftheríou Venizélou (26820 21078). A daily (fish).

Often seen as a transit point, the charming town of Préveza repays a longer visit, particularly for the lively atmosphere among its waterfront cafés and tavernas. It is picturesquely situated on the northern shore of the narrow "Channel of Cleopatra", at the mouth of the Amvrakikós Gulf. It was here that the naval Battle of Actium was fought in 31 BC (see p34).

Two ruined forts, on either side of the straits, recall the town's Venetian occupation in 1499, though in 1798 it passed. via the French into the hands of Ali Pasha (see p210).

#### Environs

Seven km (4 miles) north of Préveza stand the ruins of Nikópoli ("Victory City"). built by the Roman Emperor Octavian to celebrate his victory at Actium. The city was founded on the site where the emperor's army was camped. Later sacked by the Goths. it was finally destroyed by the Bulgars in 1034. The remains are dominated by the city walls and the theatre. A museum displays artifacts from the site which is quite overgrown.

i Nikópoli Tel 26820 41336. 8:30am-3pm daily. main public hols. (museum only).

## Arta @

`Αρτα

Epirus, Road map B3, R 33,000. Mon-Sat (veg).

Though it is the second largest town in Epirus, after Ioánnina. Arta remains largely untouched by tourism and offers a chance to see a traditional Greek market town. It has a lively, bazaarlike market area, established by the Turks who occupied Arta from 1449 to 1881. The fortress dates from the 13th century when the city was the capital of the despotate of Epirus. Stretching from Thessaloníki to Corfu, this was an independent Byzantine state set up after the fall of Constantinople in 1204 (see p37). It lasted until the start of the Turkish occupation.



Timber-framed houses in the Old Quarter of Trikala

Some of the town's many 13thand 14th-century Byzantine churches can be found in the streets near the fortress. The most striking is the Panagía Parigorítissa. Built between 1283 and 1296, it is a three-tier building topped with towers and domes. Agía Theódora. on Pýrrou, contains the marble tomb of the saintly wife of 13th-century Epirot ruler Michael II.

Approaching from the west. the main road into town crosses the river Arachthos by a 17th-century stone bridge. According to local folklore. the builder of the bridge, frustrated by each day's work being ruined by the river at night, was advised by a bird that the problem could be solved by putting his wife in the bridge's foundations. This he did, burying her alive, after which the bridge was successfully completed.

## Metéora 🛭

See pp216-17.

## Tríkala 🙉 Τοίκαλα

Thessaly. **Road map** C2. 🚮 68,000. ■ A Mon-Sat.

Tríkala was the home of Asklepios, the god of healing. and today is the market centre for the very fertile plain of Thessalv. As such it is a thriving town with a number of remains from its Turkish past. One is the market near the main square. another the Koursoum Tzamí. a graceful mosque built in 1550 on the south side of the River Lithaíos. Surrounding the fortross is the Old Ouarter of Varósi, with a number of Byzantine churches (see pp20-21). The fortress stands on the site of the ancient acropolis, which was built in the 4th century BC. It is situated in beautiful grounds overlooking the river.


## Vale of Tempe **®** Κοιλάδα των Τεμπών


Thessaly. Road map C2.

As the E75 approaches Macedonia, it follows the river Pineios through the Vale of Tempe - the fertile valley where Apollo was said to have purified himself after slaving the serpent Python. Close to the Wolf's Jaws or Lykostómio (the narrowest point of the gorge) is the Spring of Daphne, where a bridge leads to the chapel of Agía Paraskeví, carved out of the rock. The Kástro Gónnon at the northern end of the Vale was built by Perséas, leader of the Macedonians during the war with Rome (see pp32-3), to control what has long been a vital route between Central and Northern Greece.



The arched packhorse bridge of Arta, leading into town from the west





Outer

# Metéora o

Μετέωρα


The natural sandstone towers of Metéora (or "suspended rocks") were first used as a religious retreat when, in AD 985, a hermit named Barnabas occupied a cave here. In the mid-14th century Neílos, the Prior of Stagai convent, built a small church. Then in 1382 the monk Athanásios, from Mount Athos, founded the huge monastery of Megálo Metéoro on one of the many pinnacles. Twenty-three monasteries followed.

Icon of Our Lord, Varlaám

though most had fallen into ruin by the 19th century. In the 1920s stairs were cut to make the remaining six monasteries more accessible, and today a religious revival has seen the return of monks and nuns.




LOCATION OF MONASTERIES OF METEORA



### Rousánou

Moní Rousánou, perched precariously on the very tip of a narrow spire of rock, is the most spectacularly located of all the monasteries. Its church of the Metamórfosis (1545) is renowned for its harrowing frescoes, painted in 1560 by the iconographers of the Cretan school.



### VARLAAM

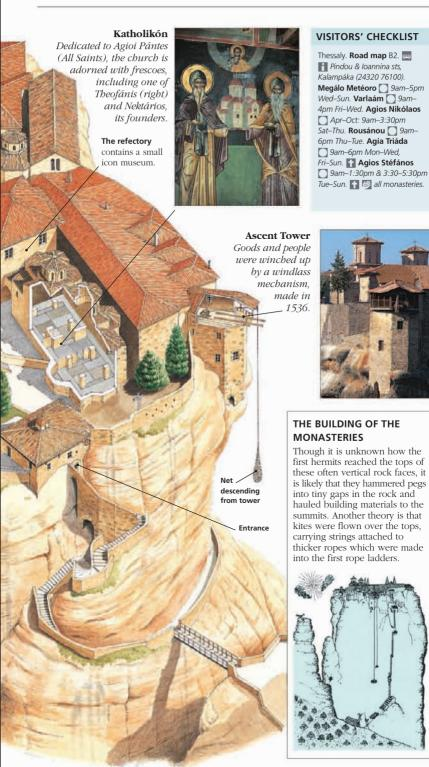
Founded in 1518, the monastery of Varlaám is named after the first hermit to live on this rock in 1350. The *katholikón* was built in 1542 and contains some frescoes by the Theban iconographer Frágkos Katelános.

Monactic

cells

### Megálo Metéoro

Also known as the Great Meteoron, this was the first and, at 623 m (2,045 ft), highest monastery to be founded. By the entrance is a cave in which Athanásios first lived. His body is buried in the main church.



For hotels and restaurants in this region see pp270-73 and pp291-4

# Pílio @



Taxiárchis church fresco, Miliés

The mythological home of the forestloving centaurs, the Pílio peninsula, with its woods of chestnut, oak and beech, is one of the most beautiful regions of the mainland. The mountain air is sweet with the scent of herbs which, in ancient times, were renowned for their healing powers. The area became populated in the 13th century by Greeks retreating from the

Ottomans (see pp38-9), under whose rule they were taxed onerously. Most villages were built close to mountain monasteries, though the thick stone walls and narrow windows of a typical Pílio house indicate how uncertain their freedom really was. After centuries of protecting their culture, this is now one of the few areas of Greece to have a strong local cuisine.



Agía Kvriakí

Overlooked by the isolated hilltop village of Tríkeri, this small fishing port lacks a beach and hotels but has a working boatyard and good, simple fish tavernas for those very few visitors who take the trouble to travel bere.

### THEOFILOS CHATZIMICHAIL

Born on Lésvos in 1873, Theófilos came to the Pílio in 1894 after reportedly killing a Turk in Smyrna. His favoured medium was the mural, though he also painted ceramics and the sides of fishing boats, *kafeneio* counters or horse carts when the mood struck him. He executed numerous mural commissions in the Pílio, notably at the Kontós



Konstantínos Palaiológos mural (1899) by Theófilos

mansion in Anakasiá. Though unhappily isolated, and mocked by the locals for his strange habits (he dressed in the costumes of his heroes, including Alexander the Great), he had a passion for all things Greek. After Lésvos's unification with Greece in 1912, he returned home destitute and ill. His fortunes changed after meeting his future patron Stratís Eleftheriádis who provided for the painter's needs until Theófilos's death in 1934.



### Makrinítsa

Cars are banned from the steep cobbled streets of this traditional village (see Pilio p220).

Makrinítsa

1,650 m

Anakasiá Vójos Lárisa Agria Geórgios Ano Lechonia

> Anakasiá, now little more than a suburb of Vólos, has a museum to the Greek painter Theófilos Chatzimichaïl.

Vólos is the capital of the region, straddling the only route into the peninsula. It has an excellent Archaeological Museum (see p220).

Palió Tríkeri

KEY Major road

Minor road

Non-asphalt road

Ferry route

Tourist information

Viewpoint



number of fish tavernas provide excellent seafood.

### Exploring the Pílio

Travelling by car, a circular tour of the northern villages can be made in a day following the road southeast from Vólos to Afétes, via Tsagkaráda. The hills in this region rise to 1,650 m (5,415 ft) at the summit of Mount Pílio, and in addition to dense woodlands, the area produces a large number of apples, pears, peaches and olives. While less dramatic, the southern Pílio is still hilly enough to ensure that many villages are at the end of single "dead end" roads. making travel here time consuming.



Restored traditional mansions on the hillside of Makrinitsa

### Válos

Vólos is one of Greece's fastest growing industrial centres and, since it was devastated by earthquakes in the 1950s, it is difficult to imagine its mythological past. Once the site of ancient Iolkós, the home of Jason, who went in search of the Golden Fleece, Vólos's history is illustrated by what can be found in the excellent

### Archaeological Museum.

The museum contains an extensive collection of painted funerary stelae from the 3rd century BC, found at Dimitriás



Fisherman with his nets at the waterfront, Vólos

on the far side of the Gulf of Vólos. Collections of Neolithic pottery from the nearby sites of Sésklo and Dimíni can also be found and there is a room dedicated to the Ancient games held in Thessaly, many of which involved horses

### Northern Villages

From Vólos the road leads southeast, past Ano Lechónia,

through the "Vólos Riviera". providing a circular route of the mountainous northern Pílio. On weekends during summer a traditional Pilion train runs from Káto Lechónia to Miliés. From the popular inland resorts of Miliés and Vvzítsa (the latter preserved as a "traditional settlement" by the government), the road turns north past Tsagkaráda to **Agios Ioánnis**. This is the main resort of the east coast: the beaches of Papa Neró and Pláka are particularly fine and are both within easy walking distance Some of the Pílio's best restaurants can be found in nearby **Moúresi** 

Returning towards Vólos. take the turning to Makrinítsa a traditional mountain village. regarded as the most important destination for any traveller of the area. Founded in the 13th century by refugees from the first sacking of Constantinople (see p37), the village has beautiful churches, the most impressive being Agios Ioánnis, and the Moni Theotókou Several traditional mansions also survive, some functioning as guest houses. Close to Agios Ioánnis, there is a café with an interior decorated with frescoes painted by the artist Theófilos (see p218).

**Anakasiá** is the last village before Vólos and home to the delightful Theófilos Museum.

### JASON AND THE ARGONAUTS

According to legend, the Golden Fleece came from a winged ram sent by Hermes, the gods' messenger, to protect two children, Helle and Phrixus, from their evil stepmother. Though Helle drowned, Phrixus was reared in Kolchis, in present-day Georgia, where the ram was sacrificed and its fleece given to the king, Aeëtes. Years later, Jason, Phrixus's cousin, set sail from the kingdom of Iolkós (now Vólos) after his half-brother usurped the throne. Jason was in search of the Fleece, which made its wearer invincible. With a crew

of 50, Jason came to Kolchis where King Aeëtes set several tasks before relinquishing the Fleece. After falling in love with the king's daughter, Medea, Jason achieved his tasks and the Argonauts carried the Fleece back to Iolkós in triumph.



Detail from *The Golden Fleece* (c.1905) by Herbert Draper (1864–1920)



Sarcophagus detail outside the Thebes Archaeological Museum

# Thebes 6

Stereá Elláda. **Road map** D4.

Although it was briefly the most powerful city of Greece, in the 4th century BC. the Thebes of today is little more than a quiet provincial town. It played an important role in the power struggles of Classical Greece, until defeated by Philip II of Macedon. Thebes' original acropolis has been built over through the vears, but excavations have unearthed Mycenaean walls as well as jewellery, pottery and important tablets of Linear B script which are now in the Archaeological Museum One of the highlights of the museum is the collection of Mycenaean sarcophagi, similar to those found on Crete.

ruined in 1311 by the Catalans. A bridge over the river bed, a short walk eastwards from the museum, marks the traditional site of the Fountain of Oedipus, where the legendary King Oedipus is said to have

The museum's courtvard

and well-tended garden

stand alongside a 13th-

century Frankish tower.

all that remains of a castle

### THE LEGEND OF OFDIPUS

According to legend, Oedipus was the ill-fated son of Laius and Jocasta, the king and queen of Thebes. Even before his birth, the Delphic Oracle (see p228) had foretold that he would kill his father and become his mother's husband. To defy the prophecy, Laius abandoned Oedipus, though the child was rescued and reared by the king and queen of

Corinth whom Oedipus believed to be his real parents. Years later, when he heard of the prophecy, Oedipus fled to Thebes, killing a man on his way, unaware that he was King Laius. On reaching Thebes, he found the city gates barred by the Sphinx which he vanquished by solving one of its riddles. The Thebans made him their king and he married the widowed Jocasta. When the truth about his past was revealed, Oedipus blinded himself and spent his final days as an outcast.



Oedipus and the Sphinx, from a 5th-century BC cup

washed blood from his hands after unwittingly killing his father on his way to the city.

# Archaeological

Plateía Threpsiádou 1. **Tel** 22620 27913. Temporarily closed.

### **Environs**

Ten km (6 miles) north lie the ruins of **Gla**, once a Mycenaean stronghold (*see pp178–80*). Its walls are 3 km (2 miles) long and up to 5 m (16 ft) high, surrounding a hill where the ruins of a palace and agora can be found.

# Monastery of Osios Loúkas 6

See pp222-3.



Fir-covered foothills beneath the ridge of Mount Parnassus

# Mount Parnassus **Φ** Όρος Παργασσός

Stereá Elláda. **Road map** C3.

Delfoí. Vasiléon Pávlou & Freideríkis 44, Delfoí (22650 82900).

7:30am-2:30am daily.

Rising to a height of 2,457 m (8,061 ft), the limestone mass of Mount Parnassus dominates the eastern region of Stereá Elláda. The lower slopes are covered with Cephalonian fir, and beneath them, in summer, the wildflower meadows burst into colour. Vultures and golden eagles are common, as are wolves which come down from the Píndos Mountains (see b206) in winter.

The village of **Aráchova** is the best base for exploring the area and is renowned for its wine, cheese and sheepskin rugs. There are many mountain trails for summer hikes, though a detailed walking map is recommended. Reaching the top of Liákoura, the highest peak, involves a long hike and camping overnight on the mountain.

From Aráchova, the ski centre at **Fterólaka** is only 26 km (16 miles) away. Open from December to April, it provides a chair lift to 1,900 m (6,250 ft); from here a ski lift can be taken up to the ski slopes. In summer, Fterólaka functions as an excursion centre.

# Monastery of Osios Loúkas 6 Μονή Οσίου Λουκά

Dedicated to a local hermit and healer, Holy Luke, Osios Loúkas monastery was architecturally one of medieval Greece's most important

buildings. It was built by Emperor Romanós in c.1011 who extended an earlier church dating from AD 944. The octagonal style of the main church became a hallmark of late Byzantine church

mosaic mark of late Byzantine church design (see pp20–21), while the mosaics inside lifted Byzantine art into its final great period. During the time of the Ottoman Empire (see pp38–9), Osios Loúkas witnessed a great deal of fighting, as the cannons in the courtyard testify. Here in 1821, Bishop Isaias declared his support for the Greek freedom fighters.



The north transept contains medallionshaped mosaics of saints.

The monastic cells are small with arched roofs.



The monastery seen from the west with the slopes of Mount Elikónas in the background





**★** Washing of the Apostles' Feet

Based on a style dating to the 6th century, this 11th-century work is the finest of the narthex mosaics. Set on a gold background, it depicts Christ teaching his apostles humility.

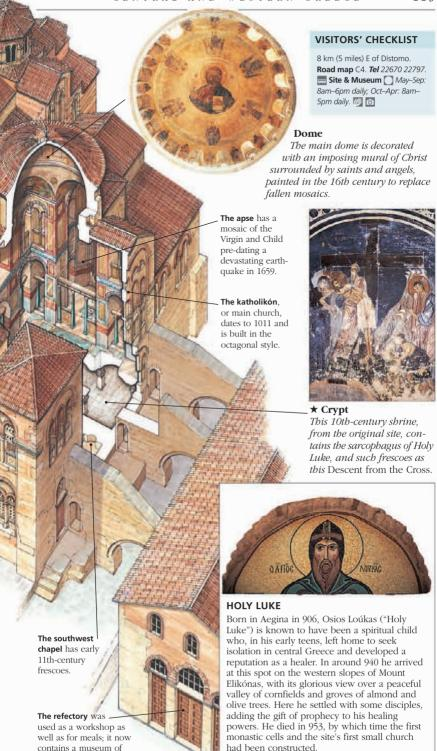
For hotels and restaurants in this region see pp270-73 and pp291-4

The narthex is the / western entrance hall; it contains a number of mosaics of Christ's Passion.


West portal

### STAR FEATURES

- ★ Washing of the Apostles' Feet
- ★ Crypt



Byzantine sculpture.



The waterfront houses of Galaxídi in the Gulf of Corinth

### Lamía and Thermopylae ®

Λαμία καί Θερμοπύλαι

Stereá Elláda. **Road map** C3. (A) 68,000. (22310 32289). Sat.

Set in the valley between two wooded hills, Lamía is typical of many medium-sized Greek towns; though it is little known, it has much to offer, with a lively Saturday market. A 14th-century Catalan kástro, built on the site of the town's ancient acropolis, provides excellent views over the roofs to the surrounding countryside.

Lamía is chiefly associated with the Lamian War (323–322 BC) when Athens tried to throw off Macedonian rule after the death of Alexander the Great (see pp32–3). This is recalled at the Lamía Museum, which also has displays of architectural remains from Delphi (see pp228–31).

A short drive east of Lamía, the Athens road crosses the Pass of Thermopylae. It was here, in 480 BC, that an army of some 7,000 soldiers, under the command of Leonidas I of Sparta, met an overwhelming force from Persia whose numbers Herodotus (see p56) cites as 2,641,610. Though Leonidas held the pass for a number of days, the Persians forced a path through and attacked the Greeks from the rear. Only two Greek soldiers survived the ordeal after which all of central Greece, including

Athens, fell to the Persians. The Persian land forces were eventually defeated by Athens and her allies at the Battle of Plataiai in 479 BC (see p.29).

An impressive bronze statue of King Leonidas, cast in 1955, stands at the roadside opposite the burial mound of the soldiers who died here. Just to the left of the

Statue of King Leonidas at the Pass of Thermopylae mound are the famous sulphur springs from which Thermopylae was given its name, which means the "Hot Gates".

The present landscape has changed considerably from the narrow gorge of old; the coastline to the north has been extended by the silt brought down by the River Spercheiós, pushing the sea back over 5 km (3 miles).

Lamía Museum
Kástro Tel 22310 29992

8:30am-3pm Tue-Sun.

### Ancient Delphi @

See pp228-31.

### Gulf of Corinth **②** Κορινθιακός Κόλπος

Stereá Elláda. 🚃 to Náfpaktos.

The northern coast of the Gulf of Corinth contains several well-known resorts as well as many tiny coastal villages far removed from the usual tourist route. All are served by major roads which, like the resorts, offer fine views across the gulf to the mountains of the Peloponnese.

From Delphi the main road leads southwards through the largest olive grove in Greece, passing **Itéa**, a busy port. The church of Agios Nikólaos, 17 km (11 miles) west, stands on a hill surrounded by the old stone buildings of **Galaxídi**. The history of the town is told

in the Nautical Museum while the 19th-century mansions at the waterfront are reminders of the great wealth brought by the town's shipbuilding industry. Though the industry cleared the region of trees, a reforestation scheme begun early in the 20th century has successfully restored the area to its former beauty. The next major town is Nafraktos. Though

**Náfpaktos**. Though perhaps less attractive than Galaxídi, it still possesses plenty of charm and character. A Venetian fortress stands above the town, its ramparts running down as far as the beach, almost enclosing the harbour. The Venetian name for the town was Lepanto. In 1571, the famous naval Battle of Lepanto (see p38), in which the Venetians, Spanish and Genoese defeated the

Ottomans, was fought here. A popular story to emerge from the battle purports that the Spanish author Miguel de Cervantes (1547-1616) lost an arm in the conflict. though in fact only his left hand was maimed.

At Antírrio the coast comes closest to the Peloponnese, and from here a new suspension bridge and regular car ferry cross the stretch of water known as the "Little Dardanelles" to Río, on the southern shore. Beside the harbour stands the originally Frankish and Venetian Kástro Roumelis Another

castle can be seen across the water on the Peloponnese.

### **(a)** Nautical Museum Mouseíou 4, Galaxídi. Tel 22650

41558. 10am-1:30pm & 5:30-8:30pm daily.3 main public hols. 🚳

Mesolóngi @ Μεσολόννι

Stereá Elláda, Road map B3. 12.000. Tue & Sat.

Meaning "amid the lagoons" Mesolóngi is a town perfectly located for fishing, though the industry is now in decline. In

1821 the town became a centre of resistance to the Turks during the War of Independence (see

pp40-41), when a leader. Aléxandros Mavrokordátos, set up his headquarters here. In January 1824 Lord Byron (see p149) came to fight for the liberation of Greece. but died of a fever in April His heart lies beneath his statue in the Garden of Heroes Nearby the Gate

of the Exodus is a tribute to those who fought the Turks in 1826. Nine thousand Byron at Mesolónai Greeks were killed

> in battle here and those that survived detonated their explosives as they were taken prisoner by the enemy. This self-sacrifice led to the Turks surrendering Mesolóngi in 1828 without firing a shot. A small museum charts the history of the town.

Statue of Lord

### SAITPAN BIRDLIFF


With its importance for food preservation, the production of salt is a major enterprise in the Mediterranean, the most extensive areas in Greece being around Mesolóngi and the Amyrakikós Gulf. Seawater is channelled into large artificial lakes, or saltpans, which, with their high concentrations of salt. attract a large amount of wildlife Brine shrimps thrive, providing food for a wide variety of birds. Two of the most striking waders are the avocet and the great egret, though also common is the blackwinged stilt with its long red legs.


The area is also home to Kentish plovers, stone curlews, and the shorttoed lark





The fortified harbour of Náfpaktos in the Gulf of Corinth





# Ancient Delphi o

Δελφοί

Sinhnian

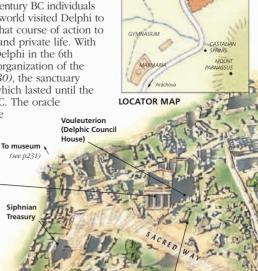
Treasury

carvatid

According to legend, when Zeus released two eagles from opposite ends of the world their paths crossed in the sky above Delphi, establishing the site as the centre of the earth. Renowned as a dwelling place of Apollo, from the end of the 8th century BC individuals from all over the ancient world visited Delphi to consult the god on what course of action to take, in both public and private life. With the political rise of Delphi in the 6th century BC and the reorganization of the Pythian Games (see p230), the sanctuary entered a golden age which lasted until the Romans came in 191 BC. The oracle

was abolished in AD 393 with the Christianization of the Byzantine Empire under Theodosius.

**The Athenian Treasury** was built after the Battle of Marathon (see p145) and reconstructed in 1906.



MUSEUM

### THE ORACLE OF DELPHI

The Delphic Oracle was the means through which worshippers could hear the words of the god Apollo, spoken through a priestess, or Pythia, over the age of 50. Questioners paid a levy called a pelanos and sacrificed an animal on the altar. The question was then put to the Pythia by a male priest. The Pythia would answer in a trance, perhaps induced by vapours from a crack in the ground over which she sat on a tripod. Her incantations were interpreted by the priest, though the answers were often ambiguous. King Croesus of Lydia (reigned 560-546 BC) came to ask if he should make war against Cyrus the Great of Persia and was told that if he crossed a river then he would destroy a great empire. In marching on Cyrus his troops crossed the River Halys and he did destroy an empire, though it turned out to be his own.

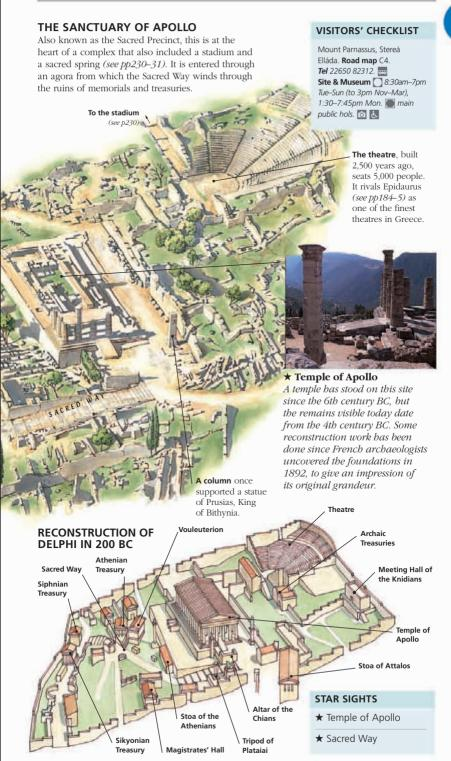
The main entrance
was once a market place
(agora) where religious
objects could be bought.

The Rock of the Sibyl marks the place where, according to legend, Delphi's first prophetess pronounced her oracles.



### ★ Sacred Way

Leading to the Temple of Apollo, this path was lined with up to 3,000 statues and treasuries, built by citystates to bouse their people's offerings.



For hotels and restaurants in this region see pp270-73 and pp291-4

### **Exploring Delphi**

The first excavations at Delphi began in 1892, uncovering a much larger area than is apparent now. Though it is most famous for the Sanctuary of Apollo, Delphi also had a sanctuary dedicated to the goddess Athena, whose temple, along with a structure known as the *tholos*,


can be seen in a second enclosure to the south. North of the theatre is the stadium where the Pythian Games were held. These, after the Olympic Games (see p173), were the most important sporting event in the Greek calendar, providing an opportunity for strengthening the ethnic bond of the Greek nation which was otherwise divided into predominantly rival city-states.



### ♠ Marmaria Precinct

Southeast of the Temple of Apollo, a path leads to the Marmaria Precinct, or "marble quarry", where the Sanctuary of Athena Pronaia can be found. At the sanctuary's entrance stand the ruins of a 4th-century BC temple dedicated to Athena. At the far end of the sanctuary are the remains of an earlier temple

to the goddess, which was built around 510 BC. Between the two temples stands the Marmaria's most remarkable, and most photographed, monument: the circular *tholos*. The purpose of this structure is still unknown. The rotunda dates from the start of the 4th century BC, and was originally surrounded by 20 columns. Three of



The tholos beside the Sanctuary of Athena Pronaia, Marmaria Precinct



The Stadium, viewed from the remains of the entrance archway

these columns were re-erected in 1938. They stand to provide some hint of the building's former beauty.

### ♠ Stadium

This is one of the very bestpreserved stadia in the country. Almost 200 m (655 ft) long and partly hewn out of the rocks above the main sanctuary, it held 7,000 spectators who gathered for the field and track events every four years during the Pythian Games. The games grew out of a musical festival. held in the theatre every eight vears, to celebrate Apollo's mythical slaving of the serpent Python. Though poetry and musical recitals remained central to the occasion, from 582 BC athletic events in the stadium were added and the festival became known as the Pythian Games. All prizes in these tournaments were purely honorary; each winner was awarded the traditional laurel wreath and the right to have his statue in the sanctuary.

Made entirely of limestone from Mount Parnassus, the present structure dates from Roman times and most of the seating is still intact. The best-preserved seats are the backed benches on the north side, made for the presidents of the games and honoured guests.

### ↑ Castalian Spring

Before entering the Sacred Precinct, it is believed that everyone visiting Delphi for religious purposes, including athletes, was required to purify themselves in the clear but icy waters of the Castalian Spring - this process principally involved the washing of their hair. The Oracle Pythia (see t)228) would also wash here before making her pronouncements. The visible remains of the fountain date either from the late Hellenistic or the early Roman period. A number of niches in the surrounding rock once held the votive offerings left for the nymph Castalia, to whom the spring was dedicated.

It is said that the British romantic poet Lord Byron (see p149) once plunged into the spring, inspired by the belief that the waters would enhance the poetic spirit.



The niches of the Castalian Spring

### Gymnasium

Water from the Castalian Spring ran down to this area to provide cold baths (until the Romans added hot baths in the 2nd century AD) for athletes training for the Pythian Games. The original cold baths, which can be seen in a square

courtvard, are some 9 m (30 ft) in diameter. East of the baths lies the Palaestra, or training area, surrounded by the remains of what once were changing rooms and training quarters. As well as an outdoor running track. a covered track 180 m (590 ft) in length was used in bad weather. The gymnasium was built on many levels due to the sloping terrain and was also used for intellectual pursuits - Delphi's poets and philosophers taught here.

### 🛋 Delphi Museum

The museum at Delphi contains a collection of sculptures and architectural remains of an importance second only to those of the Athenian Acropolis (see pp94–101).

There are 13 rooms of

exhibits, all on the ground floor. In one of the rooms there is a scale model that reconstructs the Sanctuary of Apollo in a triumph of limestone whites, blue marble, gold and terracotta. The sanctuary is surrounded by friezes and statues and its size and former beauty is represented vividly.


Votive chapels, or "treasuries", lined the Sacred Way (see p228) and contained offerings of thanks, in the form of money or works of art. from towns grateful for good fortune following a favourable prophecy The bronze from the Oracle. The Charioteer Theban Treasury, for example, was established after the victory of Thebes at the Battle of Leuktra in 371 BC. There are two rooms dedicated to the surviving sculpture from the Siphnian and Athenian treasuries, the wealth of the former illustrated by an outstanding frieze depicting the Greek heroes waging war on the

wealthy citizens of Náxos in 560 BC; it stands 2.3 m (7.5 ft) high and once had its place


atop a column reaching over 10 m (33 ft) in height. The most famous of the museum's exhibits is a

life-size bronze statue the Charioteer The statue was commissioned by a Sicilian tyrant named Polyzalos to commemorate a chariot victory in the Pythian Games in 478 BC. Another notable exhibit is the sculpture of Three Dancing Girls grouped around a column. The column is believed to have supported a tripod of the kind sat on by the *Pythia* as she went into her oracular trances. The girls are thought to be celebrating the feast of the god Dionysos (see p52) who also resided in

the sanctuary. His presence was honoured in the winter months when Apollo was resting or away elsewhere. Don't miss the Omphalos, or "navel" stone. This is a Hellenistic or Roman copy of the stone that was believed to have marked the place above which Zeus's eagles met, establishing the sanctuary of Delphi as the centre of the earth (see b228).



Detail from the frieze of the Siphnian Treasury on display in the Delphi Museum



# NORTHERN GREECE

### MACEDONIA · THRACE

acedonia is Greece's largest prefecture and contains the country's second city, Thessaloníki. It is the homeland of Alexander the Great, and the heart of the ancient Hellenistic Empire. In contrast, Thrace has been largely influenced by Turkish culture but, like Macedonia, it is an area of comparatively unexplored natural beauty, with many mountain ranges and rivers.

Museum

The name Macedonia derives from the Makednoi one of the tribes who first inhabited the region in the late 4th century BC. The legacy of the Macedonian Empire is evident in the many ancient sites, including Vergína, the location of King Philip II of Macedon's tomb; Pélla, the birthplace of Alexander; and

Díon, Philip's city in the foothills of Mount Olympos. During the reign of the Roman Emperor Galerius in the 3rd century AD, many fine monuments were built, including the landmark arch in Thessaloníki. The Byzantine era also left an outstanding legacy of architecture, seen in the many churches throughout Northern Greece. Muslim influences remain strong.



produce includes tobacco from Thrace. and wine from Náousa.

In contrast to the busy beaches on its western side, the Chalkidikí peninsula in Macedonia has the holy Mount Athos to the east. After a purported visit from the Virgin Mary, the Byzantine Emperor Monomáchos banished women and children from the site. This decree is still valid today.



Villagers at a taverna in the Néstos Valley

# Exploring Northern Greece Northern Greece offers varied pleasures. The bustle of modern Thessaloníki can be

combined with a beach holiday in Chalkidikí. or with an exploration of some of the ancient Macedonian sites. Lovers of natural history will appreciate the National Park around the Préspa Lakes on the border with Albania, and the Dadiá Forest and Evros River Delta to the east near Turkey. Walkers will want to explore the paths of Mount Olympos. Kastoriá and Kavála, two relatively little-known Greek towns, both reward a lengthy visit as well as making excellent bases for travelling further afield. Kavála offers access to the fascinating but little-visited region of Thrace. This region's three main towns - Xánthi, Komotiní and Alexandroúpoli – all offer the attractive combination of Greek and Turkish influence Alexandroúpoli is also ideal as a family holiday resort with its beaches and seafront cafés



Sofia

A typical stall at the fruit and vegetable market in Xánthi, selling local produce

Néstos Valley 16

Préspa Lakes 1

Siátista 3

Sithonía 13

Vergína 5

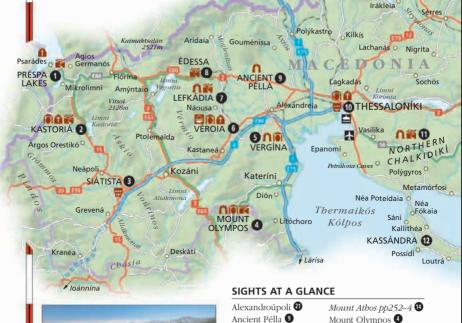
Véroia 6

Xánthi 10

Northern Chalkidikí 10

Thessaloníki pp244–8 🐠

Skopie



Avdira 13

Edessa 8

Kassándra 12

Kastoriá 2

Komotiní 19

Lefkádia 🕡

Maróneia 20

Kavála 🚯

Dadiá Forest 22

Reedbeds by the Mikrí Préspa lake



Major road Minor road

Road under construction
Scenic route
Main railway
International border
Regional border
Summit


### GETTING AROUND

Thessaloníki's airport serves both international and domestic routes. Airports at Kastoriá, Kozáni and Alexandroúpoli are for domestic flights only. Ferry connections link Thessaloníki with the Sporades, and Kavála and Alexandroúpoli with the northern Aegean islands. Fast trains travel south from Thessaloníki to Athens, and east into Thrace and beyond to Istanbul. The main E75 highway runs south to Athens while the E90 highway joins Thessaloníki to Thrace. Buses go from Thessaloníki to Alexandroúpoli and Kastoriá.



LOCATOR MAP







Beautiful landscape of the Préspa Lakes

# Préspa Lakes 1

Εθνικός Δρυμός Πρεσπών

Macedonia. **Road map** B1. to Flórina. Agios Germanós (23850 51452). 9:30am–2pm daily.

This is the only national park in Greece which is made up largely of water. It is one of the mainland's most beautiful and unspoilt places and was little visited in the past because of its rather inaccessible location. The border with Albania runs through the southwest corner of the Megáli Préspa lake, joining the border of the Former Yugoslav Republic of Macedonia. The Greek area of the lake, together with the smaller Mikrí Préspa lake and surrounding countryside, make up the 255 sq km (100 sq miles) of national park,

established in 1974. The area is so important for wildlife that Mikrí Préspa and the reedbeds that fringe it form a park within a park, a core of some 49 sq km (19 sq miles) regarded as a complete protection area. The boundary of the core area is clearly indicated by signs to prevent accidental trespass.

Over 1.300 species of plant can be found here, including the endemic Centaurea bresbana, which has small daisy-like flowers. There are over 40 species of mammal. such as bears, wolves, otters, roe deer, wild boar and wild cats. The area is also one of the last remaining breeding refuges in Europe for the Dalmatian pelican, whose numbers are down to less than 1,000 pairs worldwide. with about 150 of these nesting in the Préspa Lakes. Other birds more frequently

### Wetland Wildlife

In contrast to the dry and stony terrain found in much of Greece, the north has some outstanding wetlands with a range of different habitats. Reed-fringed lake margins hold large colonies of breeding birds and amphibians, while the open water is home to numerous fish and aquatic insects. The marshes are rich in flowers and full of songbirds; the manmade habitats such as saltpans and lagoons offer sanctuary to nesting waders.



villages, most of which bewe from nearry villages, most of white storks. In spring, terrapins and frogs gather in the shallow margins of the lake.



The Préspa Lakes support colonies of rare Dalmatian pelicans. When nesting they need the peace and quiet this protected area provides.



Kentish plovers nest on the

margins of wetlands, such






Whipsnakes are common in northern Greece, particularly around Lake Korónia.

seen include herons, cormorants, egrets, storks, golden eagles and goosanders.

Scattered around the lakes are several small villages. One of these, on the shore of Megáli Préspa, is **Psarádes**, a picturesque village where fishermen provide a boat service on to the lake. From the boat you can



Psarádes village on the banks of Megáli Préspa

see hermitages, icons painted on the rocks by the shore, and two churches: the 15thcentury **Panagia Eleoúsa** 

and the 13th-century Metamórfosi To the east of Mikrí Préspa is Mikrolímni The village has wet meadows to the north that are rich in birdlife Southwest of Mikrolímni a path leads to the Ellinikí Etaireía Biological Station, used as a base by

research scientists who want to stay in the area while studying. In summer, the beaches of fine, pale sand that stretch

fine, pale sand that stretch alongside Megáli Préspa can be enjoyed along with a dip in the blue, but rather cold, waters of the lake.

### Environs

Fresco from

Metamórfosi church

Northeast of the park lies the village of **Agios Germanós**, which has an 11th-century



around the park, but this must be arranged in advance.

Just out of the village, a road leads up to the summits of Kalo Neró, at 2,160 m (7,090 ft), and Mázi, at 2,060 m (6,760 ft), which give superb views across the lakes below.



Glossy ibises have one of their last remaining European strongholds in the wetlands of northern Greece. Seen in good light, their feathers have a metallic sheen.

Purple herons
nest in the reedbeds of the

Evros Delta

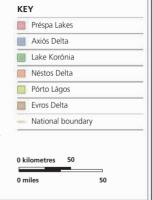






The Néstos Delta is one of the finest wetlands in Greece. Many species of birds inbabit the extensive reedbanks and clumps of trees, in particular large breeding colonies of berons and egrets.



The Evros Delta lies close to the border with Turkey and access to many of the best areas can be difficult. Numerous water birds, including little egrets, nest, and feed in easily viewed locations.







# Kastoriá A

Καστοριά

Macedonia. Road map B2. ₩ 17.000. 🛪 10 km (6 miles) S of Kastoriá. 📰 🚹 Plateía Olympiakí Flóga (24670 21490). A Wed.

Kastoría is the Greek for "place of beavers". These animals used to live in Lake Kastoriá (also known as Lake Orestiáda) by which the town stands, one of the loveliest settings in Greece Evidence of a prehistoric settlement was unearthed here in 1940. In 200 BC the Romans captured the town, then known as Keletron The beavers first brought the furriers here in the 17th century and, despite the fact that the animals were extinct in the area by the 19th century, trading continued.

By then the furriers were also importing unwanted fur scraps, including mink castoffs, and making desirable garments out of them. The fur trade exists today. with the crafts-

men still making the fur coats that can be bought in shops here. in Thessaloníki and Athens.

The town prospered as a result of the fur trade. as its several remaining 17th-

and 18th-century mansions testify. Most of these are found in the southeast quarter of the town. The elegant Skoutári and Nanzí mansions have interior courtyards and three floors. The ground floor in each case is built of stone; the upper two are made of wood. They have fine timbered rooms fitted with cupboards, hearths and raised platforms. The lower stone floor is used for storage, while the living quarters are in the wooden upper floor which juts out over the street.

The town's Folk Museum is housed in the Aïvazí mansion. Built in the 15th century, it was lived in until as recently as 1972. It now has an eloquent display of the lifestyle of the wealthy fur traders. There is typically elaborate woodwork



The Chautári mancion in Kastoriá huilt in the 18th century

in the salon on the upper floor. The kitchens beneath and the wine cellar have also been restored.

Another notable feature of the town are its many Byzantine churches. Fifty-four survive, and most are listed as ancient monuments, including

> the 11th-century Panagía Koumbelidiki situated towards the south end of Mitropóleos. The church is named after its unusually tall

dome (or kubbe, in

Turkish) Some of the churches are tiny and hidden away in Kastoriá's labyrinth of streets. as they were originally private chapels. Many are closed to the public, with some of their

Apse and cupola of Panagía Koumbelídiki icons removed most of which are now on

display in the Byzantine Museum, which is also sometimes referred to as the Archaeological Museum. The small collection has exquisite pieces on display, including some fine icons

iai Folk Museum Kapetán Lázou 10. **Tel** 24670 28603. 10am-5pm Tue-Sun. main public hols.

a Byzantine Museum Plateía Dexamenís. **Tel** 24670 26781. 8:30am–3pm Tue–Sun. main public hols.

### Siátista 6 Σιάτιστα

Macedonia. Road map B2. A 5.000. Plateia Tsistopoúlou (24650 21280).

Siátista was founded in the 1430s, after the Turkish conquest of Thessaloníki. Like Kastoriá, the town flourished as a result of the fur trade despite the lack of local fur Sable and martin remnants were brought in. mainly from Russia, made up into garments, and then traded or sold in Western Europe.

The wealth that this created in the 18th century went into the building of many fine mansion houses. The Ottoman influence in their decoration is strong. The Nerantzopoúlou mansion is one of several in the town that can be visited. Keys and directions to the other mansions, including the Manoúsi and Poulkídou. can also be obtained here

### Mansion Mansion Plateía Chorí. **Tel** 24650 22254. Tue-Sun. main public hols.



View across Siátista, in the Mount Askion range, western Macedonia



The impressive peaks of the Mount Olympos range rising above the village of Litóchoro

### Mount Olympos 4 Όλυμπος

17 km (10 miles) W of Litóchoro Macedonia. Road map C2. E Litóchoro. 1 Town Hall: Agios Nikoláou 17. Litóchoro (23523 50100).

The name Mount Olympos refers to the whole range of mountains, 20 km (12 miles)

across. The highest peak in the range. at 2.917 m (9.571 ft), is Mýtikas. The whole area constitutes the Olympos National Park.

Over 1.700 plant species are found here, many of them endemic to the park. Chamois, boars and roe deer also live in this area.

The base for walkers is the village of Litóchoro, a lively place with several hotels and tavernas. Walking maps are available and a marked trail leads up into the national park. Mýtikas can be reached in a demanding walk of at least six hours. It is imperative to camp out overnight or stay in one of the two mountain refuges, rather than attempt to get up and down in a day.

### **Environs**

About 10 km (6 miles) north of Litóchoro is the village of Díon, which has an excellent museum showing finds from Ancient Díon. This site is near the modern village and splendidly set between the coast

and the Olympian peaks, its very name deriving from Dios, or "of Zeus". To the Macedonians it was a holy city and in the 4th century BC some

15,000 people lived here. The flat plains were used as a military camp and rallying point by King Philip II of Macedon (see bb32-3). Although Díon was a military camp, rather than a

civilian city, there was a temple to Zeus a theatre and a stadium at the site. Later the Romans built a city here. The ruins that can be seen today date mainly from that era, and include fine mosaics from the 2nd century AD and

well-preserved Roman baths. There is also a theatre and the remnants of a sanctuary dedicated to the Egyptian goddess

Isis. She was worshipped by the Romans as a foreign deity. along with many others that were similarly "adopted" into the pantheon. A second temple, dedicated to Zeus. has also been unearthed here.

The bright and modern Díon Museum in the village shows films of the excavations. and it is worth seeing before visiting the site. Also on display are toys, kitchen utensils and jewellery, all finds from the sanctuary of Isis. Together they give a vivid picture of life in Ancient Dión.

### Ancient Díon


E of Dión. 8am-7pm daily (to 5pm in winter). main public hols.

### **Díon Museum**

Dión. **Tel** 23510 53206. Apr-Oct: 8am-8pm Tue-Sun. 1:30-8pm Mon; Nov–Mar: 10:30am–5pm Mon, 8am-5pm Tue-Fri, 8:30am-3pm Sat & Sun. main public hols.



Roman mosaic from Ancient Díon



### Vergína 🛭 Βεονίνα

12 km (7 miles) SF of Véroia, Macedonia. Road map C2. R Museum Tel 23310 92347. Jun-Oct: noon-7pm Mon. 8:30am-7pm Tue-Sun: Nov-Mav: 8:30am-3pm Tue-Sat (to 7pm Sun) (tickets also valid for Royal Tombs).

Outside the village of Vergína, during excavations in 1977, archaeologist Professor Manólis Andrónikos found an entrance to a tomb. The bones inside included a skull with one eve socket damaged, evidence that the tomb belonged to King Philip II of Macedon, who received such a wound in the siege of Methóni. The bones were discovered in a stunning gold funerary box, embellished with the symbol of the Macedonian Sun. The discovery confirmed that this area was the site of Aigai, the first capital of Macedon. The finds from this tomb, as well as finds from several other Royal Tombs nearby, are now on display in the museum here and are considered the most important in Greece since Schliemann's discoveries at Mycenae (see pp178-80).

A short walk further along the road from Philip's tomb are some earlier discoveries



Terracotta head of a young man. from the Museum at Véroia

known as the Macedonian Tombs The dark interior hides splendid solid marble doors and a beautiful marble throne.

The Palace of Palatitsia stands beyond on a mound. It is thought to have been first occupied in about 1000 BC. though the building itself dates from the 3rd century BC. Today only low foundations remain, along with the ruins of a theatre 100 m (330 ft) below, thought to be the site of Philip II's assassination.

Royal Tombs, Macedonian Tombs, Palace of Palatitsia Tel 23310 92394. Apr-Oct: 8am-7:30pm Tue-Sun, 1:30-7:30pm Mon: Nov-Mar: 8:30am-3pm Tue-Sun. main public hols.

### Véroia 6 Βέροια

Macedonia. Road map C2. 🔼 48,000. 🚃 🗒 🖨 Tue.

The largest town in the region. Véroia is interesting mainly for its 50 or so barnlike churches which have survived from the 17th and 18th centuries

The town's Archaeological Museum has a good selection of exhibits, discovered locally, and the bazaar area bustles on market days, as Véroia is the centre of the local peachgrowing industry.

Archaeological Museum Anoixéos 47. Tel 23310 24972. 8am-3pm Tue-Sun. main public hols.



Chília Déndra park at Náousa, noar Lofkádia

## Lefkádia 🛭

Λευκάδια

Macedonia. Road map C2. Tel 23320 41121. 🚃 💽 8:30am-3pm Tue-Sun. main public hols.

The four Macedonian Tombs of Lefkádia are set in a quiet agricultural area. The caretaker is usually at one of the two tombs that are signposted. The first of these is the Tomb of the Judges. or Great Tomb. This, the largest tomb, with a chamber 9 m (30 ft) square and a frescoed façade portraying Aiakos and Rhadamanthys, the Judges of Hades, has been restored. Beyond is the Anthemion Tomb, or Tomb of the

### THE MACEDONIAN ROYAL FAMILY

The gold burial casket found at Vergína is emblazoned with the Macedonian Sun, the symbol of the king. Philip II was from a long line of Macedonian kings that began in about 640 BC with Perdiccas I. Philip was the first ruler to unite the whole of Greece as it existed at that time. Also incorrectly known as the Macedonian Star, the Sun is often seen on flags within the region. Much of Greece's pride in the symbol lies in the fact that Alexander the Great used it throughout his empire (see pp32-3). He was just 20 when his father was assassinated at Aigai in 336



Macedonian Sun

already large empire and also his ambition to conquer the Persians. In 334 BC Alexander crossed the Dardanelles with 40,000 men and defeated the Persians in three different battles. advancing as far as the Indus Valley before he died at the age of 33. With his death the Macedonian Empire divided.



Pebble mosaic of the Lion Hunt from the House of the Lion Hunt at Ancient Pélla

Flowers, with well-preserved flower paintings on the roof. The key to the Tomb of Lyson and Kallikles is sometimes available from the caretaker. The entrance is through a metal grate in the roof. The fourth tomb, called the Tomb of Kinch after its Danish discoverer, or the Tomb of Niafsta after its one-time occupant, is closed to visitors.

### Environs

Renowned for the large park of Chília Déndra (1,000 trees), also known as Agios Nikólaos, **Náousa** is the home of the Boutari wine-making family. It is situated on the edge of the hills above the plain that extends east to Thessaloníki. Like Edessa, Náousa has waters flowing through it. Riverside tavernas in the park offer fresh trout as well as the good local wine.

### Edessa 8

Έδεσσα

Macedonia. **Road map** C1. 🚮 16,000. Parko Katarrákton (23810 20300). 10am–6pm daily. 🖨 Thu.

Edessa is the capital of the modern Pélla region and a popular summer resort. It is renowned for its waterfalls, which plunge down a ravine from the town to the valley floor below. The largest fall is the **Káranos**, at 24 m (79 ft), which has a cave behind it. The surrounding gardens and park are pleasant, with cafés and restaurants.

### Ancient Pélla 🛛

Πέλλα

38 km (24 miles) NW of Thessaloníki, Macedonia. **Road map** C1.

This small site, which straddles the main road, was once the

Káranos waterfall at Edessa

flourishing capital of Macedon. The court was moved here from Aigai (near modern Vergína) in 410 BC by King Archelaos, who ruled from 413 to 399 BC. It is here that Alexander the Great was born in 356 BC, and later tutored by the philosopher Aristotle. Some sense of the existence of a city can be gained from a plan of the site, which shows where the main street and

shops were located. King Archelaos's Palace is believed to have been north of the main site

The site has some of the best-preserved and most beautiful pebble mosaics in Greece. The stones are uncut and have been carefully picked not only for their size, but also for their warm, subtle colouring. Dating from about 300 BC, the mosaics include vivid hunting scenes. One of the most famous is of Dionysos riding a panther. The mosaic is protected from the weather in the nowcovered House of the Lion Hunt. This was built at the end of the 4th century BC and originally comprised 12 rooms around three open courtyards, the whole structure being 90 m (295 ft) long by 50 m (165 ft) wide.

# Thessaloníki o

Θεσσαλονίκη



Lion from the Archaeological Museum

Thessaloniki, also known as Salonica, is Greece's second city, founded by King

Kassandros in 315 BC. The Romans made it capital of their province of Macedonia Prima in 146 BC, and in AD 395 it became part of the Byzantine Empire. In 1430 it was captured by the Turks who held it until 1912. Today Thessaloníki is a bustling cosmopolitan city. It has a flourishing cultural life and is a major religious centre, with an array of splendid churches (see p248), such as Agía Sofía and Agios Dimítrios, which is the largest church in Greece.

### Exploring Thessaloníki

Greece's second city is also a very busy port, which adds to the bustle and the wealth of this fascinating metropolis Situated on the Thermaic Gulf, it has an attractive waterfront promenade, known as the *paralia*. and a pleasant leafy

park. It also boasts a large number of beautiful Byzantine churches (see p248). In recent years Thessaloníki has developed its international exhibition facilities and become a major trade fair centre. The city has many museums, including the Archaeological Museum (see pp246-7).

The Great Fire of August in 1917 destroyed nearly half the buildings within the medieval walls, including the entire Jewish quarter. Some, however, survived, and many from the



Furniture shop in the back streets

original Ottoman bazaar have been restored. One such building is the **Bezesténi** once a hall for valuables and now home to plush shops. The Modiáno, a covered meat and produce hall, is named after the Iewish family who once owned it. West of Modiáno are some of the best ouzerí bars, and Plateía Aristotélous is home to many posh cafés.

### Arch of Galerius

Egnatía.

The principal architectural

legacy of Roman rule is found at the eastern end of the long main street, Egnatía, which was itself a Roman construction, known as Via Egnatia, Here stands the Arch of Galerius, built in AD 303 by Galerius (then Caesar of the East, or deputy emperor) to celebrate his victory over the Persians in AD 297. Its carvings show scenes from the battle.



Section of carving from the Arch of Galerius



Cafés and fountains in the park near Plateía Chánth

There was once a double arch here, with a palace to the south Some of its remains can be seen in Plateia Navarinou

### White Tower

On the waterfront. Tel 2310 267832. 8:30am-3pm Tue-Sun. Probably Thessaloníki's most famous sight is the White Tower on the paralía. Built in 1430 the Turks added three such towers to the 8-km (5-mile) city walls. Today it houses rotating exhibitions on several floors of small circular rooms. The original stone steps climb up to a roof with lovely views of the paralía.

### Rotónda

Filinnou

Standing north of the Arch of Galerius is the Rotónda. It is thought that this impressive building was constructed as a mausoleum for Galerius. emperor of the eastern Roman Empire AD 305-311. Today it is closed, but it has been used in the past both as a church – it is also known as Agios Geórgios and as a mosque. The minaret nearby is now the only one in Thessaloníki.

### (a) Museum of Byzantine Culture

Leofórou Stratoú 2. Tel 2310 306400. Apr-Oct: 8am-8pm Tue-Sun, 1:30–8pm Mon; Nov–Mar: 8:30am– 3pm Tue-Sun. 10:30am-5pm Mon. main public hols. 🚳 👃 Situated behind the Archaeological Museum (see pp246-7), this small, modern museum was opened in 1995. On display are Byzantine icons that date from the 15th to the 19th centuries, and fine jewellery. All of the items are beautifully displayed and and there are plans to expand the collection.



White Tower on the seafront

# Museum of the Macedonian Struggle

Proxénou Koromilá 23. **Tel** 2310 229778. 10 10am-1pm Mon-Sat. 10 main public hols. This is situated in a late 19th-century mansion which originally housed the Greek Consulate when Thessaloníki

was under Turkish rule. Photographs. newspapers, weapons documents and personal items tell the story well. Vivid tableaux depict the struggle and its effect on ordinary people. In one, a Turk with a rifle bursts violently into a schoolroom while a Greek freedom fighter hides under the floorboards. This was the celebrated Pávlos Melás, who fought to free Macedonia from the Turks Also on display in the museum are his gun and dagger.

# Folklife and Ethnological Museum

Vasilíssis Olgas 68. **Tel** 2310 830591.

gam-3pm Fri-Tue, 9am-9pm

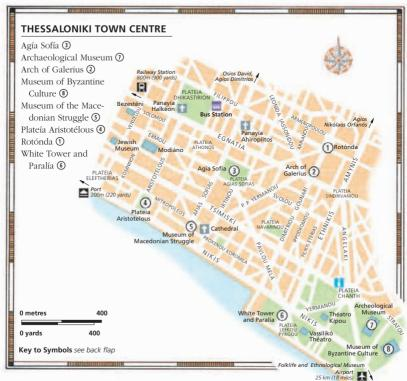
Wed. 88

This museum is a 20-minute walk from the Archaeological Museum. There are displays

### VISITORS' CHECKLIST

Macedonia. Road map C2. Mal 1,000,000. Mal 25 km (15 miles) SE of Thessaloniki. Mal off Koundouriótou. Mal Monastiriou. Mal (local bus), Monastiriou (Intercity buses). Mal Tsimisti 136 (2310 221100); Airport (2310 985000); Passenger Ferry Terminal (2310 500310). Mal Cultural Festival: Oct.

of folk costumes and detailed small models showing rural activities such as ploughing. winnowing, threshing, and children playing. The gruelling life of the nomadic Sarakatsan shepherds is well documented, and a vivid display shows the incredible events at the annual firewalking ceremony in Lagkadás, a village 20 km (12 miles) northeast of Thessaloníki. The museum also hosts several temporary exhibitions throughout the year and has an extensive archive of fascinating period photography showing the reality of life during the early 20th century.



# Thessaloníki Archaeological Museum

Αρχαιολογικό Μουσείο Θεσσαλονίκης

This modern museum, opened in 1963, contains a host of treasures. It concentrates on the finds made within the city and at the many sites in Macedonia. The displays progress chronologically through the ages, giving a clear picture of the area's history. The inner rooms surrounding the courtyard house a number of fabulous gold items from ancient Macedon, including the treasures discovered during excavations at Macedonian cemeteries. The annexe basement contains a small exhibition on the prehistory of Thessaloníki.

### Glass Vase

During the Roman period, the art of colouring glass came into use, as in this pink vase. Craftsmen experimented with shapes and colours, and a wide variety of glass items have been recovered from Roman tombs in Thessalonibi

# is Arr


### Faïence Vase

Found in a 2nd-century BC grave in Thessaloníki, this ornate vase is from Ptolemaic Egypt and is the only such faïence vase in Greece. Depicted on the basrelief, among other subjects, is a detail of the goddess

Artemis in a forest

### **GALLERY GUIDE**

An outer circle of rooms surrounds a block of inner rooms bousing a collection of Macedonian gold. The outer rooms contain treasures from the first centuries of Thessaloníki and the kingdom of Macedon. The basement of the annexe bolds an exhibition of prehistoric antiquities.

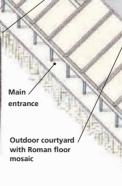


### ★ Floor Mosaics from a Thessaloníki House

These detailed mosaics depicting marine-world mythology are Roman. This mosaic shows a nereid (sea nymph) and a dolphin.

### Marble Sarcophagus

This 2nd- or 3rd-century Roman sarcophagus is decorated with a vivid relief depicting an Amazon battle. The Amazons, a mythical warrior tribe of women, were a favourite subject for artists (see p55).





### Statue of Harpokrates

The marble statue of Harbokrates. the son of Isis and Osiris, was found in Thessaloníki at the site of a sanctuary devoted to Seratis and other Egyptian gods. It has been dated to the end of the 2nd century.

### VISITORS' CHECKLIST

Manóli Andrónikou & Leof Stratoú Tel 2310 830538 ..... 3 Apr-Oct: 8am-8pm Tue-Sun 1:30–8pm Mon: Nov–Mar: 8:30am-3pm Tue-Sun. 10:30am-5pm Mon. public hols. # 1

### Head of Serapis

This fine marble head was discovered in the same sanctuary as the statue of Harbokrates and dates from the Roman period. Originally an Egyptian deity, Serapis was adopted by the Romans as a foreign cult.



### **★** Gold Bracelet from Europos

This gold bracelet is one of the highlights of the collection of Macedonian gold. It dates from the 3rd century BC and is accompanied in the exhibition by other gold finds of the 6th century BC to the 2nd century BC.

### KEY TO FLOORPI AN

Prehistoric collection

The Gold of Macedon

The Kingdom of Macedon

Manólis Andrónikos room

Thessaloníki: The First Centuries

Non-exhibition space



### STAR EXHIBITS

- ★ Gold Bracelet from Europos
- ★ Floor Mosaics from a Thessaloníki House
- ★ Dervéni Krater





### Exploring Thessaloníki's Churches

Thessaloníki has the richest collection of Byzantine churches in Greece. Of the hundreds of 5th-century basilicas that once stood across the country, only two remain. Both of these, Agios Dimítrios and Acheiropoítos, are in Thessaloníki. The 8th-century Agía Sofía is a very significant Byzantine building, both for its mosaics and its role in influencing future architectural development. Three different 14th-century churches – Agios Nikólaos Orfanós, Agioi Apóstoloi and Agía Aikateríni – give an insight into what was a period of architectural innovation.



The mosaic of Ezekiel's vision in Osios Davíd

Agios Dimítrios

Agíou Dimitríou. 6am-9:30pm daily. & Crypt 10:30am-8pm Sun, 12:30-7pm Mon. 8am-8pm Tue-Sat. This, the largest church in Greece, was entirely rebuilt after the fire of 1917, which destroyed the 7th- and 13thcentury fabric of the basilica. The oldest, 3rd-century AD portion is the crypt. Originally a Roman bath, this, according to legend, is the site of the imprisonment, torture and murder in 305 AD of the city's patron saint Dimítrios - a Roman soldier converted to Christianity and martyred on the orders of Emperor Galerius. Six small 5th-7thcentury mosaics are found both on the piers flanking the altar and high up on the west side of the church. These mosaics rank among the finest in Greece and include depictions of Dimítrios with young children, or in the company of the church's builders.

### Osios Davíd

Kástro. adaily.
This delightful small chapel was founded some time in the late 5th century. Behind

the altar is an original vivid mosaic of the Vision of Ezekiel, rare in that it depicts Christ without a beard. In marvellous condition it owes its freshness to having been concealed beneath plaster and only discovered in 1021 There


are also some

frescoes from the 12th century, including a fine *Baptism* and *Nativity*. Although the church is a caretaker who greets visitors and will unbolt the doors.

### Agía Sofía

Plateía Agías Sofías. 8:30am-2pm, 5:30-8pm daily.
The church of Agía Sofía is

The church of Agia Sofia is dedicated to the Holy Wisdom (Sofiá) of God, just like the mosque of the same name in Istanbul. It was built in the mid-8th century. In 1585 it



Agía Sofía church

became a mosque, but was reconsecrated as a church in 1912. It contains many mosaics and frescoes dating back to the 9th and 10th centuries, including a fine *Ascension* scene in the 30-m (100-ft) high dome. The entrance formerly had a portico, which was obliterated during an Italian air raid in 1941. The imposing nature of the building is emphasized by its location in a partially sunken garden.

### Agios Nikólaos Orfanós

Kástro. 8am-2:45pm Tue-Sun: kev available from warden at Irodhotou 17, opposite the church. Situated in a garden plot amongst the lanes of the ancient Kástra district, or upper town, this small, tripleapsed 14th-century church began life as a dependency of the larger Moni Vlatádon. further up the hill. Today. Agios Nikólaos Orfanós retains the richest and bestpreserved collection of late Byzantine frescoes in the city. Distributed over the central cella and both aisles, they show rare scenes from the Passion, including Christ mounting the Cross, and Pilate seated in judgment.



Agios Dimítrios, the largest church in Greece



The stretch of sandy beach at Kallithéa on Kassándra

### Northern Chalkidikí **0**

Βόρεια Χαλκιδική

Macedonia. **Road map** D2. to Polýgyros.

The north of Chalkidikí is a quiet and delightful hilly region, often overlooked by those whose main interests are the beaches to the south. A glimpse of the hidden interior is given when visiting the

Petrálona Caves situated on the edge of Mount Katsíka 55 km (34 miles) southeast of Thessaloníki It was in these red-rock caverns in 1960, the year after the caves were discovered by local villagers, that a skull was found. It was believed to be that of a young woman, aged about 25 when she died. A complete skeleton was subsequently discovered. and these are the oldest bones vet to be found in Greece, dating back at least 250,000 years, and possibly even 700,000. Amid the stalactites and stalagmites, reconstructions of the cave dwellers

In the northeast of the area is the small village of **Stágeira**, the birthplace of Aristotle (384–322 BC). On a hilltop, just outside the village, is a huge white marble statue of the philosopher, and there are sweeping views over the surrounding countryside.

have been arranged in the caves, along with the bones, teeth and tools that were also found here.

### Petrálona Caves

Mount Katsíka, 55 km (34 miles) SE of Thessaloníki. *Tel* 23730 71671.

9am-4pm daily. main public hols.

# Kassándra 🛭

Κασσάνδρα

Statue of

Aristotle

Stágeira

Southern Chalkidikí, Macedonia. **Road map** D2. to Kassándreia.

Much of this area's population was killed in the War of Independence in 1821, and the numbers never really recovered. Little was left on the promontory of Kassándra other than a few fishing villages. However, over the last 30 years, many resorts have sprung up.

Néa Poteídaia marks the start of Kassándra proper and straddles the narrow neck of the

peninsula, with a good sandy beach, a marina and an attractive town square. On the west coast, **Sáni** has excellent beaches and a luxury resort complex. There are quiet bays around the village of **Possídi**, on a promontory halfway down the west coast. On the east coast, **Néa Fókaia** still functions as a fishing village in spite of the steady invasion of tourism, whereas **Kallithéa**, to the south, is the largest resort on Kassándra.

### Sithonía **B**

Σιθωνία

Southern Chalkidikí, Macedonia. **Road map** D2. **=** to Agios Nikólaos.

While the peninsula of Sithonía is only marginally larger than Kassándra, it has fewer resorts and a thickly wooded interior. The peninsula begins at **Metamórfosi** which has a sandy beach shaded by pine trees. **Vourvouroú** is one of the first villages you come to on the north side. A collection of villas spreads along the coast, with a few hotels and a selection of eating places.

To the south of this area is a long undeveloped stretch of coast, with several unspoilt beaches, until you reach the large resort of **Sárti**. At the tip of Sithonía is Kalamítsi, little more than a sandy beach and a few bars, while Pórto Koufó at the end of the west coast is still a pleasant fishing village set on a bay amid wooded hills. The **Pórto Karrás** resort. halfway down the west coast. was set up by the Karrás wine family. It has three hotels, a marina, a shopping centre, watersports, horseriding, a golf course and tennis.



Boats docked at Pórto Koufó on Sithonía





# Mount Athos @

`ΑγιονΌρος



Mount Athos monk

To the Greeks, this is the Holy Mountain, which at 2,030 m (6,660 ft) is the highest point of Chalkidiki's most easterly peninsula. Unique in Greece, Athos is an autonomous republic ruled by the 1,700 monks who live in its 20 monasteries. Only

adult males may visit the

peninsula, but it is possible to see many of the monasteries from a boat trip along the coast. Together, they include some fine examples of Byzantine architecture and provide an insight into monastic life.



THE MONASTERIES OF ATHOS

Ferry route



# Ouranoúpoli

The main town on Athos is where boat trips around the peninsula start.

**Zográfou** was founded in AD 971, but the present buildings are 18th-and 19th-century.

# MOUNT ATHOS FROM THE WEST

This illustration shows the view seen when travelling by boat along the west of Athos. The most northerly monastery on this coast is Zográfou and the most southerly is Agíou Pávlou. The eastern monasteries are covered on p254.

Xiropotámou was founded in the 10th century, but the present buildings date from the 18th century.

0 miles

To Ouranoúpoli

**Kastamonítou** was founded in the 11th century by a hermit from Asia Minor.



# Docheiaríou

This 10th-century monastery houses a fragment of the True Cross and an icon of the Virgin with healing powers.

Xenofóntos was founded in the late 10th century. A second chapel was built in 1837, using some 14thcentury mosaic panels.



# Agíou Panteleimonos

Also known as Rosikón (of the Russians), this 11th-century monastery's imposing walls hide many colourful onion-domed churches, evidence of the Russian Orthodox influence on Athos.

Néa Skíti

Ασίου

Pávlou

belongs to



#### VISITORS' CHECKLIST

Athos Peninsula, Macedonia.

Road map D2 Dáfni (boat trips from Ouranoúpoli & Thessaloniki for the west coast, or from eirssós for the east coast). To the coast of the coast

# Agíou Pávlou

Mount

Athos

This monastery bouses 90 monks, many from Zákynthos and Kefalloniá, and has some 13,000 books and manuscribts in its library.

Símonos Pétras was named after Saint Simon who founded the monastery in the 14th century AD after seeing a strange light burning on this remote ridge one Christmas night.

**Dáfni** is Athos's port and has a population of 16. A bus goes from here to the capital, Karvés. 15 minutes away.

Agíou Dionysíou is perched 80 m (260 ft) above the sea. Its walls conceal the 16th-century church of Agios Ioánnis Pródromos.





# Grigoríou

Founded in the 14th century, this monastery was totally rebuilt after a disastrous fire in 1761 which destroyed all but a few holy relics. About 40 monks live here today.

# VISITING MOUNT ATHOS

Only 14 non-Orthodox men per day are allowed to visit Mount Athos, with a stay of 4 nights. To apply, send a fax request with your preferred start date to visit, together with a copy of your passport, to the Ministery of Macedonia and Thrace at +2310 270092. Apply well in advance. Once confirmed, you must book the monasteries you wish to visit; the Ministery has the monastery telephone numbers. On the day of your visit, be at the Ouranó-



Vatopedíou refectory

polis Pilgrims' Bureau by 8:30am to collect your *Diamenterion* (official permit); bring your confirmation and passport. Boats leave daily at 9:45am for the monasteries. For more information, contact the Pilgrims Bureau, 109 Egnatia Street, 54622 Thessaloníki, Greece (tel: +2310 833733).

# **Exploring Mount Athos**

Not all of the 20 monasteries on Athos can be seen from the popular boat trips from Ouranoúpoli. although some boats do go round the whole peninsula. A few are hidden in the mountains and others cling to the eastern coast of the peninsula. In addition to the Greek Orthodox monasteries on Mount Athos, there is one Russian (Agíou Panteleímonos), one Bulgarian (Zográfou) and one Serbian (Chelandaríou). Remote hermitages and monastic villages in the hills of the peninsula are preferred by some monks, as a quieter alternative to the relatively busy monastery life.

Painting in

Megístis Lávras

# The East Coast Monasteries The first monastery to be founded on Athos was the Megístis Lávras (Great Lavra).

It is situated at the southeastern end of the peninsula, on a rocky outcrop (see pp36-7). It was founded in AD 963 by Athanásios the Athonite, and is the only one of the monasteries never to have suffered from fire. It also has the largest font of all the monasteries.

planted over 1,000 years ago by Athanásios himself. Halfway along the eastern

which is outside, shaded by a

cypress tree said to have been

coast stand the monasteries of Ivíron and Stavronikíta. Moní Ivíron was founded in the late 10th century by a monk from Iberia (modern Georgia), hence its name. Its church was built in the early


11th century and restored in 1513. The monastery's main courtyard contains another 16 chapels, one housing a

> miraculous icon of the Virgin Mary. Stavronikíta, to the north, stands on top of a rocky headland. It was first mentioned in a document dated AD 1012.



of the east coast. It was founded in the latter half of the 10th century, and a notable feature is its katholikón, or main church. also built in the 10th century. It contains icons dating from the 14th century, though they have been retouched over the years. A wealthy monastery, it is among the best preserved on Mount Athos.

# ORTHODOX LIFE ON MOUNT ATHOS



Monks growing their own fruit and vegetables

Under the Byzantine time system operating on Athos. midnight is at dawn, and morning services begin about an hour before around 3 or 4am. Greek time. A monk walks around striking a small wooden símandro (a carved plank) with a mallet to wake the other monks and call them to prayer. The monks eat two meals a day, consisting mostly of food they grow themselves. There are 159 fasting days in the year when only one meal is allowed which must contain no fish, eggs, cheese, milk or even oil. Meals are eaten after the morning and evening services, and the time in between is spent working, resting and praying.



The Megístis Lávras monastery, with its red katholikón in the centre

# Kavála 6

Macedonia. **Road map** D1. \$\frac{1}{16}\$ 56,000. \$\overline{X}\$ 35 km (22 miles) SE of Kavála. \$\overline{A}\$ \$\overline{A}\$ daily.

Kavála's history goes back to its foundation in the 6th century BC by settlers from Thásos and Erétria. It became part of the Roman Empire in 168 BC, and is where St Paul first set foot on European soil in AD 50 or 51 on his way to Philippi. The biggest impact. however, was the Turkish occupation from 1371 to 1912. It was the Turks who built the 16th-century aqueduct here. Mehmet Ali (1769-1849), the Pasha of Egypt, was born in Kavála, His birthplace, a well-preserved house set in gardens, is marked by a bronze statue of Ali on horseback The house is closed to the

public but a bar in the grounds is open during the summer.

Kavála is a busy city, with an industrial port that also has a ferry service to the northeast Aegean islands.

Life centres around the harbour below Polygnotos Vágis

which is floodlit at night. At its eastern end there is a busy fish, fruit and vegetable market. To the west is the **Archaeological Museum**, which has finds from Avdira (see p256), including a dolphin mosaic and a painted sarcophagus. There are also some delicate 3rd-century BC gold laurel wreaths found at Amphipolis, west of Kavála, and a 4th-century BC bust of an unknown goddess.

The Municipal Museum is housed in a late 19th-century Neo-Classical building to the west of the town hall. It has a collection of costumes and household items, and a good display of work by local artists, in particular Thasiot sculptor Polýgnotos Vágis (1894–1965).

Mehmet Ali's Birthplace
Theodórou Poulídou 63. gardens
only – evenings in summer.



The town and harbour of Kavála

# Archaeological Museum Erythroù Stavroù 17 Tel 2510

Erythroú Stavroú 17. **Tel** 2510 222335. 8:30am–8pm Tue–Sun (to 3pm Nov–Mar), 1:30–8pm Mon. main public hols. 6

Municipal Museum Filippou 4. *Tel* 2510 222706. temporarily closed.

# Néstos Valley 6

The Néstos river rises high in the Rodópi mountains in Bulgaria and its meandering course down to the Aegean near the island of Thásos marks the boundary between Macedonia and Thrace. On its way it threads through remote and inaccessible gorges, fed by other rivers and streams, until it passes under the

scenic mountain road which links Xánthi in Thrace with the town of Dráma in Macedonia. This road. sometimes closed by snowdrifts in winter, makes for a spectacular scenic drive through the wooded gorge, past the valley's heavy beech forests and scattering of small villages. Stavroúpoli, the largest of these villages, has a good café in its village square.


# Xánthi 🛭

Ξάνθη

Thrace. **Road map** E1. A 25,000.

Founded in the 11th century it was not until the 1800s that Xánthi flourished with the development of the tobacco industry. Displays on tobacco are included in the Folk Museum, housed in two old mansions. The museum's collection includes embroidery. iewellery and costumes. Xánthi's main square has cafés and fountains, and east of the square is the bazaar. This is overflowing on Saturdays when people of all nationalities and religions visit the busiest market in the area

# Folk Museum Antiká 7. Tel 25410 25421. 9am-2:30pm Tue-Sun.



The lush landscape of the Néstos Valley



The monastery of Agios Nikólaos on the banks of Lake Vistonída

# Avdira Aβδηρα

6 km (4 miles) S of modern Avdira, Thrace. **Road map** E1. **Tel** 25410 51988. **3** 8am–2pm daily. **m** main public hols.

The ancient city of Avdira was founded in the mid-7th century BC by refugees from Klazomenae in Asia Minor. The site is quite dispersed and overgrown. Most of what can be seen today dates from the Roman period. Some Archaic and Classical ruins are also evident, including the acropolis. The remains of its walls stand on a small headland. and ancient graves have been discovered just outside the walls. Part of the original city wall can also be seen.

#### Environs

Along the road from Avdira to Maróneia is **Lake Vistonída**, a haven for wildlife. At one end is Pórto Lágos (see pp236–7), an old harbour with the white monastery of Agios Nikólaos.

# Komotiní **©** Κομοτηνή

Only 25 km (16 miles) from the Bulgarian border to the north, and less than 100 km (62 miles) from Turkey to the east, Komotiní is a fascinating mix of Greek and Turkish influence. First founded in the late 4th century AD, it was taken by the Turks in 1363, and remained part of the Ottoman Empire until 1920. Over 500 years of Turkish rule have left their mark on the town, especially since the area's Muslims were

area's Muslims were excluded from the population exchange following the Greek defeat in Asia Minor in 1922. There is a thriving market with fish, cattle and tobacco for sale, along with a good selection of fresh produce grown in fertile land. The many old wooden

shops sell everything from bric-a-brac to genuine, valuable antiques.

A feel of the town's recent past is given in the wellcared-for **Museum of Folk Life and History**. Its few room



The domed roof and tall minaret of a Turkish mosque, Komotiní

in an 18th-century mansion, are crammed with costumes, local copperware and domestic items. There is also a particularly good collection

of embroidery, including examples of a type known as Tsevrés, used in Thracian wedding ceremonies. The

town's Archaeological Museum displays the best of the finds from the sites at ancient Avdira and Maróneia, including gold jewellery found in 4th-century BC graves at Avdira. A 4th-century

BC clay mask of Dionysos is on display, found at the god's sanctuary at Maróneia. The museum also has an extensive coin collection, painted sarcophagi, votive reliefs and maps.

# Museum of Folk Life and History

Finial from a

gravestone,

Archaeological

Museum, Komotiní

Agíou Georgíou. **Tel** 25310 25975.

10am-1pm daily. main public hols.

# Archaeological Museum

Symeonídi 4. **Tel** 25310 22411. 8:30am–3pm daily. main public hols.

# Maróneia 🚳

Μαρώνεια

5 km (3 miles) SE of modern Maróneia, Thrace. **Road map** E1. to modern Maróneia. aily. main public hols.

The road to ancient Maróneia leads through tobacco and cotton fields, past woodland and small rural communities. A signpost to the harbour of Agios Charálampos shows the way down a track to the remains of the site, which is in a scenic position overlooking the sea. The city flourished from the 8th century BC until AD 1400 Olive groves now cover the area, which sits between Mount Ismaros and the sea but a small theatre has been discovered and renovated. Further down the track are the remnants of a sanctuary thought to have been dedicated to Dionysos. whose son, Maron, is credited with founding Maróneia.

Beyond the city of ancient Maróneia is the developing harbour of **Agios Charálampos**, surrounded by red cliffs, topped by a large hotel, a taverna and a scattering of houses.

#### Environs

Medieval **Maróneia** is a tiny but attractive place, mainly a farming community but with some larger mansions that provide evidence of a more prosperous past.

# Alexandroúpoli **4** Αλεξανδρούπολη

Αλεζανορουπολή

Alexandroúpoli lacks the cultural mix and history of other large Thracian towns. It was only built up in 1878, under the Turkish name of Dedeagaç (meaning "Tree of the Holy Man"), derived from a group of hermits who first settled here in the



The landmark lighthouse in Alexandroúpoli

15th century. Prior to that, it was simply an unremarkable fishing village. Alexandroúpoli was renamed in 1919 after the Greek king at the time, Aléxandros.

Today the town is a thriving holiday resort with a port, its own domestic airport, and train connections east to Istanbul, north into Bulgaria and west to Thessaloníki.

In the evening the promenade by the long stretch of beach is thronged with people, both visitors and locals. The lighthouse, built in 1800, is situated along the seafront. It is the town's most famous feature and is lit up at night.

Inland from the promenade is a warren of narrow streets with junk shops, grocers, cobblers, goldsmiths and fish restaurants. The best eating places are around tiny Plateía Polytechneíou. North from the square, beyond the main road, is the modern cathedral of Agios Nikólaos, notable for the Ecclesiastical Art Museum contained in its grounds. This fine collection of icons and other religious items is unfortunately seldom open, but those with a particular interest in seeing it may ask for access at the cathedral.

# Dadiá Forest **②** Δάσος Δαδιάς

27km (17 miles) N of Féres, Thrace.

Road map F1. Féres.

1 km (0.5 miles) N of Dadiá village
(25540 32209)

North of the small town of Féres in the Evros valley is the lovely Dadiá pine forest.

Covering a series of hills known as the Evros Mountains, it is considered to be one of the best places in Europe for observing rare birds. Of special interest is the presence of birds of prey, an indic-




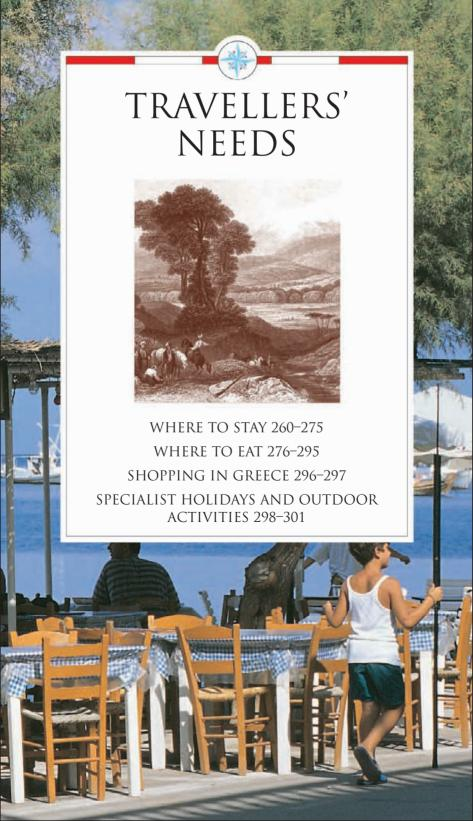
Rare black

live and nest in this region. There is an information centre in the heart of the forest, and observation huts have been placed near feeding stations, built to help preserve the rarer species that nest here. This is one of the black vulture's last refuges in eastern Europe. The forest is home to a huge number of protected and endangered species, including imperial eagles, golden eagles, griffon vultures, sparrowhawks and peregrines. Early morning is the best time to watch the different birds as they fly on the first thermals of the day.



Old mansion in modern Maróneia





# WHERE TO STAY

ccommodation in Greece is best described as functional in most cases, though a new generation of boutique hotels is slowly emerging. However, it is nearly always abundant in a country so heavily dependent on the tourist industry and, as a consequence, is good value compared with most European destinations. Despite inroads of commercialization in the busier resorts hospitality off

the beaten track can still be warm and heartfelt. Various types of accommodation are described over the next four pages. Information is included for the network of campsites and the more limited facilities for hostelling and alpine refuge stays. The listings section (see pp.264–75) includes over

Doorman at the Grande Brotagno hotel. Athens

150 places to stay, ranging from informal domátia (rooms) to luxurious hotels and accommodation in restored buildings



Malvásia Hotel (see p269) at Monemvasía, restored by the EOT during the 1970s

# **HOTELS**

Most Greek hotels are of standard Mediterranean concrete architecture, though in coastal resorts height limits restrict towering structures. Many surviving hotels date from the 1967-74 Junta era. when massive investment in "modern" tourism was encouraged. A very few Neo-Classical, or older, hotels remain, now benefiting from government preservation orders. Hotels built since the 1980s are generally designed with more imagination and sensitivity to the environment. The more expensive hotels will have a correspondingly higher level of service, offered by trained personnel.

# **CHAIN HOTELS**

Greece, with its tradition of family business ownership has not taken to the idea of chain hotels. However the largest chain Grecotel comprises 18 luxury and 4-star resort hotels, many of which offer facilities such as health centres and spas. both in the capital and across the mainland Other smaller chains, such as Chandris and Diváni, offer accommodation in the Athens area, and Diváni also has hotels in central Greece. Club Mediterranée and

Aldemar Hotels are two other well-known chains.

# RESTORED SETTLEMENTS AND BUILDINGS

During the 1970s, the EOT (Greek Tourist Office) began sponsoring the restoration of derelict buildings in vernacular style. The completed units usually offer value for money and an exceptionally atmospheric environment, though preservation considerations often mean that bathrooms are shared. Such properties are found at Areópoli and Vátheia in the Máni, at Makrinítsa on the Pílio, at Megálo Pápigko in Epirus, and at Monemvasía. Some, such as the complex at

Megálo Pápigko, have recently been privatized, with variable effects on efficiency.

In recent years, private entrepreneurs have seized the initiative in such renovation projects, installing small and medium-sized hotels in centuries-old buildings Particularly successful ventures can be found at Stemnítsa, Galaxídi, Náfolio, and in several villages of the Zagória region and the Pílio.

#### DOMATIA

A large proportion of Greek accommodation is in domátia, or rented rooms. In the past, these often used to be in the home of the managing family, but nowadays they are far more likely to be within a separate, modern, purpose-built structure. They tend to be good value compared with hotels of a similar standard. Increasingly they have en suite bathrooms. are well appointed with neutral pine furniture, and often have a kitchen for the use of guests. There is usually no communal area, however, and hot water is



Front exterior of the King Othon Hotel, Náfplio (see p269)



The luxurious spa at Diváni Apollon Palace & Spa, Vouliagmeni (see p268)

provided either by an electric immersion heater or by a solar heating device.

# GRADING

The EOT grade Greece's hotels and *domâtia*. Hotel categories range from 1-star up to 5-star and are graded according to the location and amount of facilities available.

Domátia range from 1-star to 3-star. There is supposed to be a direct correlation between amenities and the classification, but there are many local deviations – usually the result of a dispute with local authorities.

One-star hotels, with the most basic facilities and narrow profit margins, are almost extinct. Two-star still survive, and these should have at least some en suite rooms. In a 3-star hotel, all rooms must have en suite baths, and the hotel must have some sort of common area, if only a small combination bar and breakfast area where a basic continental breakfast can be served.

Four-star hotels have extra amenities such as a full-service restaurant, a more substantial breakfast, and at least one sports facility, such as a pool or tennis court. Five-star hotels are usually at seafront locations, and offer all conceivable diversions, as well as aids for the business traveller, such as conference halls and telecommunications facilities. Deluxe category

hotels are effectively selfcontained resort complexes. One-star domátia, with baths down the hall and "jail-like" decor, are on the way out, now supplanted by modern 2-star blocks that guarantee bathrooms en suite and often have the benefit of a shared kitchen for the use of visitors. Three-star domátia are nearly

synonymous with apartments. The furnishings are superior and there is generally landscaping outside the building. A well-equipped kitchen is fitted into each unit.

# to rent ir

A sign for rooms

The price of hotel rooms and domátia should correspond to their official category. though this depends on the season and their location. In Athens, for €50 or under, it is possible to find a 1-star *domátio* for two without en suite bathroom, or a 1/2-star hotel: €75 should cover a 2-star double domátio, while 3-star domátia and 3-star hotels charge €100. Four-star hotels ask €100 to €150 per double room; 5-star hotels typically cost €150 to €300. Deluxe resorts are exempt from the EOT price control scheme and

can run in excess of €300 per night

All of these rate approximations are for high season, including VAT and taxes; prices can drop by almost 50 per cent in early spring or late autumn. Hotel rates include breakfast. Stays of less than three nights can carry a surcharge in high season. In mainland skiing resorts there is often a vast difference in weekend and mid-week rates

# OPENING SEASONS

Mainland hotels stay open year-round, except those at seafront resorts, which operate only from May to October. Hotels in skiing areas, conversely, may open only during the winter period.

### BOOKING

The most common and costeffective way of booking accommodation is through a package holiday agency. If you contact a hotel direct, do so by fax so that the transaction is recorded in writing. You may need to provide a credit card number or send travellers' cheques to the value of the first night's stay. It is also possible to book a hotel via the internet. A useful address to try is www.united-hellas.com.



Conservatory at Grande Bretagne hotel, Athens (see p267)



Monastery on Mount Athos (see p252), Northern Greece

#### YOUTH HOSTELS

The Greek mainland has three IYHF (International Youth Hostel Federation) recognized youth hostels (xenón neótitos). They are all found in Athens For more information contact the IYHA (International Youth Hostel Association) in England, or the YHA (Youth Hostel Association) in Greece. In addition there are a handful of unofficial hostels, which can provide a standard of accommodation that is just as good if not better

Greek hostels are not nearly as regimented as their northern European equivalents. Even without an IYHF card you can usually stay if a vacancy is available. However, if there are two of you, a less expensive domátio is better value.

# **ALPINE REFUGES**

Mountains of the Greek mainland are dotted with over 40 alpine refuges (katafýgia). Very few are continuously staffed - two on Mount Olympos (see p241) and one on Mount Gamíla, in the Píndos range, being notable exceptions - so you must contact the relevant branch of the EOS (Greek Alpine Club) to rent keys. This is expensive and not worthwhile unless you muster a large group. The **EOHO** and **SEO** (see p263) may also provide information on refuges.

Some of the mountain huts make wonderful base camps, fully equipped with kitchens, bed linen, and well-designed common areas; others are little more than shacks originally built for shepherds or fire-control personnel. Another complication is that, as many were built at a time when approaches to the mountain ranges were quite different, today they are often located well away from the preferred hiking routes.

# RURAL TOURISM

Conceived during the 1980s to give women in the Greek provinces a measure of financial independence, rural tourism allows foreigners to stay on a bed-and-breakfast basis in a village house, but also provides the opportunity to participate, if desired, in the daily life of a farming community. Information on agrotourism can be obtained



Mountain refuge, Kóziakas mountain, Tríkala

from visiting www.agrotour.gr or from the Greek National Tourist Organisation website (see p305).

# MONASTERIES

The less-visited monasteries and convents in Greece operate *xentônes* or hostels, intended primarily for Greek Orthodox pilgrims on weekend visits. Pilgrims will always have priority, but it is often possible to find a vacancy at short notice.

Accommodation is of the spartan-dormitory variety, with a frugal evening meal and morning coffee also provided; it is customary to leave a donation in the *batholibón* (main church)

The monasteries on Mount Athos are the most accustomed to non-Orthodox visitors, though these are open to men only. Visits – especially in high season – need to be carefully planned, as the procedure for reserving space and obtaining an entry permit to this semi-autonomous monastic republic is suitably Byzantine (see p.253).

#### CAMPING

The Greek mainland has nearly 150 campsites that are officially recognized. Most of them are in attractive seafront settings, and usually cater to caravanners as well. The last few still owned by the EOT, or by the local municipality, are being sold off; most are privately run. All but the most primitive sites have

hot showers heated by solar power, shady landscaping and a snack bar or café. Power hookups are generally available for an extra fee.


The most luxurious campsites are miniature holiday villages, with swimming pool, tennis courts, laundry rooms, banking and postal facilities, and bungalows for the tentless. Established sites usually have the advantage of mature shady trees. The ground is often

sun-baked and very hard, so short pegs that can be banged in with a mallet are best. For a regularly updated booklet on campsites and their amenities confact the Panhellenic

Camping Association.

# DISABLED TRAVFILERS

The guide Holidays and Travel Abroad, published by RADAR (Royal Association for Disability and Rehabilitation) - see page 305 for their address - provides details on wheelchair access to the more established hotels in Greece. Write to the Holiday Care Service for an information sheet with hotels and useful




Greek information sources for disabled travellers tend to be rudimentary: the EOT only publishes a questionnaire. which can be sent to specific accommodation establishments to assess their suitability

# FURTHER INFORMATION

An invaluable booklet is published yearly by the Hellenic Chamber of Hotels It is called Guide to Hotels, and a

current copy can be obtained from their office. The booklet covers all officially registered hotels. indicating prices. facilities and their operating season. The guide does not however offer information on domátia or villas The EOT also periodically



Camping in one of the valleys of the Píndos mountain range

publishes an informative leaflet entitled Rural Tourism Two other hotel manuals which are both issued by private organizations, are the Greek Travel Pages (GTP) and the Tourist Guide of Greece. They are not as complete or authoritative as the EOT guides, but are published more frequently. The GTP is monthly, offering only skeletal information unless the hotel concerned has purchased advertising space; this is also true of the quarterly publication Tourist Guide of Greece.



Swimming pool at Karavostasi Beach hotel (see p271)

CHAIN HOTELS

Aldemar Hotels

aldemarkotels com

Fáliron, Athens,

Tel 210 948 4730.

www.chandris.gr

Vouliagmenis 576A.

994 7300. www.

Diváni Hotels

www.divanis.gr

clubmed com

Chandrís Hotels

Kifisias 262, 14562 Kifisia.

Tel 210 623 6150. www.

Syngroú 377, 17564 Paleó

Club Mediterranée

16451 Athens. Tel 210

# DIRFCTORY

# HOSTELS

#### IYHA (UK)

2nd Floor, Gate House. Fretherne Rd, Welwyn Garden City, Hertfordshire AL8 6RD, England. Tel 01707 324 170.

www.hihostels.com

# YHA (Greece)

Student & Traveller's Inn. Kydathinaion 16, Plaka, Athens. Tel 210 324 4808.

# **ALPINE REFUGES**

# EOHO (Ellinikí Omospondía Chionodromías kai Oreivasías)

(Hellenic Federation of Mountaineering & climbina) Milióni 5, 10673 Athens Tel 210 364 5904.

# EOS (Ellinikós Oreivatikós Sýndesmos)

(Greek Alpine Club) Corner of Ermou 64 & Aiólou, 10563, Athens, Tel 210 321 2355.

# SEO (Sýllogos Ellínon Oreivatón)

(Association of Greek Climbers) Plateía Aristotélous 5. Thessaloníki. Tel 2310 224710

# CAMPING

# **Panhellenic Camping** Association

Sólonos 102, 10680 Athens. Tel 210 362 1560.

# DISABLED TRAVELLERS

# Service Tourism for All,

**Holiday Care** 

c/o Vitalise, Shap Road Industrial Estate, Shap Road, Kendal, Cumbria LA9 6N2, England, Tel 0845 124 9971. www.holidaycare.org.uk

# INFORMATION

# **Greek Travel** Pages

Psýlla 6, corner Filellínon, 10557 Athens. Tel 210 324 7511, www.qtp.gr

# Hellenic Chamber of Hotels

Stadiou 24, Athens. Tel 213 216 9900. www.grhotels.gr

# Tourist Guide of Greece

Patission 137, 11251 Athens Tel 210 864 1688. www.tggr.com

# Grecotel

Ypsilantou 4, 10675 Athens. Tel 210 728 0433. www.grecotel.gr

Vas. Alexándrou 2, 16121

Athens. Tel 210 720 7000.

# Choosing a Hotel

The hotels in this guide have been selected across a wide price range for their good value, exceptional location, comfort or style. All rooms have private bath unless otherwise indicated. The chart lists hotels by region. starting with Athens. For Athens map references, see bb128-35; for other map references see inside back cover.

#### PRICE CATEGORIES

The following price ranges are for a standard double room with tax pe night during the high season. Breakfast is not included, unless specified.

€ under €50 €€€€90-€130 €€€€€€€130-€200 **€€€€©** over €200

# **ATHENS**

# **EXARCHEIA** Rest Western Museum Hotel

11 **■** P &

Mpoumpoulinas 16, 106 82 Tel 21038 05611 Fax 21038 00507 Rooms 90

Man 3 A1

This hotel takes its name from the National Archaeological Museum at the front, and is popular with academic visitors. The rooms are up to the standards of the Best Western chain without being especially distinctive. There are also triples and guads for families, www.bestwestern.gr

# **FXARCHEIA Exarchion**

■人

€€

Themistokléous 55, 106,83, Tel 21038,00731, Fax 21038,03296, Rooms 58

Man 2 F3

The dated rooms of this 1960s high-rise, with their linoleum floors and dark furniture, are ready for a facelift, but they do have fridges, air conditioning and TVs; given the price and the location in the heart of the district's nightlife scene, you can't complain. The mezzanine breakfast room is cheerful enough. www.exarchion.com

# **EXARCHEIA Orion-Dryades**

Anexartisías 5, corner Emmanouíl Mpenáki, 114 73 Tel 21038 27362 Fax 21038 05193 Rooms 38

€ € Map 3 A2

These co-managed adjacent hotels, opposite the Lófos Stréfis park, are a mecca for young travellers seeking mediumterm accommodation. The cheaper Orion (no en suite rooms) has a rooftop communal lounge with fantastic views: the Dryades has wood-panelled rooms, while both hotels have self-catering kitchens, http://orion-dryades.com

# ILISIA Airotel Alexandros

11 **■** P &

€€

Timoléontos Vássou 8, 115 21 Tel 21064 30464 Fax 21064 41084 Rooms 93

Man 4 F3

The bland facade gives nothing away, but once inside the Airotel proves welcoming, with a lively bar-brasserie and designer furniture in the lobby. Rooms (some non-smoking) without a balcony are a bit larger, as are the 19 suites. www.airotel.gr

# ILISIA Hilton

HE P & CCCC

Vassilísis Sofias 46, 115 28 Tel 21072 81000 Fax 21072 81111 Rooms 306

For years the only five-star hotel in the city centre, the Hilton's pre-Olympics overhaul has again vaulted it into the top rank, with the rooms retaining their large balconies. The hotel's three restaurants and huge outdoor pool (open to the public for a fee) are still major meeting points. www.hiltonathens.gr

# **KOLONAKI** Periscope

m 🗏

€€€€

Charitos 22, 106 75 Tel 21072 97200 Fax 21072 97206 Rooms 22

Map 3 B5

Just a 5-minute walk from Kolonaki Square, this smart design hotel opened in 2005. All rooms have wooden floors and minimalist furniture in blacks, greys and whites. The luxury penthouse suite occupies the roof terrace and has an open-air Jacuzzi with stunning city views. Facilities include a gym, restaurant and cocktail bar. www.periscope.gr

# **KOLONAKI St George Lycabettus**

11 & ■ P &

€€€€

Kleoménous 2, 106 75 Tel 21072 90711 Fax 21072 90439 Rooms 157

Map 3 B4

Situated just off Platía Dexamenís halfway up Lykavittós Hill, the St George offers a rooftop pool, two well-regarded restaurants, and a bar that's a popular local hangout. The rooms are a mix of retro and modern minimalist; try to get a south-facing one with a view over the city. www.sglycabettus.gr

# **KOUKAKI Marble House**

Map 5 C4

Alley off Anastasiou Zinni 35, 117 41 Tel 21092 28294 Fax 21092 26461 Rooms 16

The helpful Nikoloulias family's pension has an enviable location on a quiet cul-de-sac. The simple but tidy rooms upstairs, most with bath and balcony, are complete with pine furniture and white tiles. There are two slightly larger ground floor studios. Vastly popular in season, so book well in advance. www.marblehouse.gr

# KOUKAKI Art Gallery

€€€ Map 6 D4

Erechtheiou 5, 117 42 Tel 21092 38376 Fax 21092 33025 Rooms 21

This family-run pension-hotel, named for the artwork on the common-area walls, has received a make over, which means refreshed furnishings and upgraded bathrooms for the parquet-floored rooms. There are two family suites and a pleasant breakfast bar (with an Acropolis-view terrace). www.artgalleryhotel.gr

#### MAKRYGIANNI Acronolis View





Webster 10, 117 42 Tel 21092 17303 Fax 21092 30705 Rooms 32

Map 5 C3

Many rooms at this small hotel, located on a quiet street near the Acropolis, live up to the hotel's name, as does the popular roof garden. The white rooms are on the small side, but have been redecorated with black furniture and marble baths. Wi-Fi access and unusually low rates in Jun–Aug. www.acropolisview.gr

#### MAKRYGIANNI Herodion

m 🗏

**€**€

Rovértou Gkálli 4, 117 42 Tel 21092 36832 Fax 21092 11650 Rooms 90

Man 5 D3

The Herodion has lovely common areas: the café-restaurant with patio seating shaded by wild pistachios, and the roof garden with two Jacuzzi tubs and the Acropolis a stone's throw away. Functional but fair-sized rooms, some with disabled-friendly baths and Acropolis views, have coco-fibre mattresses, www.herodion.gr

## MAKRYGIANNI Diváni Palace Acropolis

11 # **E** P

€€€€

Parthenonos 19–25 117 42 Tel 21092 80100 Fax 21092 14993 Rooms 250

Map 6 D3

This popular business and conference hotel has vast common facilities, though the underground restaurant is gloomily lit. Equally subterranean are exhibited sections of the Themistoklean Long Walls, discovered when the hotel was built Rooms are a good size: there's also a small pool area and summer roofton garden, www.divanis.gr

#### MAKRYGIANNI Hera

#I ■ P

 $\mathbb{E} \mathbb{E} \mathbb{E}$ 

Falirou 9 117 42 Tel 21092 36682 Fax 21092 38269 Rooms 38

Map 6 F3

Refurbished as a boutique hotel, the Hera's rooms are on the small side but lack for nothing; it's worth paying extra for fifth floor suites with bigger balconies. Further delights are the dome-lit atrium breakfast room and the yearround rooftop bar-restaurant with great views of the Acropolis, www.herahotel.gr

# MAKRYGIANNI Philippos

m 🗏

Mitsaion 3, 117 42 Tel 21092 23611 Fax 21092 23615 Rooms 50

€EEE Map 5 D3

The Philippos, sister hotel of the Herodion around the corner, is probably better for families as there are many quad rooms; otherwise you've the same efficient service, the same stunning common areas, and a similar clientele avoiding the standard identikit mid-range hotels. As with the Herodion, book online for best prices, www.philipposhotel.gr

# MONASTIRAKI Carolina

(€)(€)

Kolokotróni 55, 105 60 Tel 21032 43551 Fax 21032 43550 Rooms 34

Map 2 E5

This budget hotel, occupying an interwar building in the heart of the bazaar, had a pre-Olympics refit which bumped prices up slightly in exchange for a better standard in the tile-floored rooms with their cheerful blue furniture. No frills in the common areas, other than a bar, www.hotelcarolina.gr

#### MONASTIRAKI Cecil

目

€€€

Athinas 39 105 54 Tel 21032 17079 Fax 21032 19606 Rooms 40

Man 2 D5

One of the oldest buildings in central Athens, dating from the 1850s, has been restored as a good-value character hotel with soundproofed, tastefully decorated, en suite rooms. Breakfast (charged separately) is abundant, featuring homemade jams, plus there's a roof terrace. www.cecil.gr

# NEOS KOSMOS Athenaeum Intercontinental

11 A ■ P &

€EEE

Leofóros Andréa Syngroú 89–93, 117 45 Tel 21092 06000 Fax 21092 06500 Rooms 603

Original artworks decorate both the sumptuous common areas and individual rooms at Athens' largest luxury hotel. Standard units are like suites elsewhere, with separate sitting area, though bathrooms are surprisingly small. Two floors of suites have their own lounge and breakfast area. Look for seasonal rates or Internet deals. www.ichotelsgroup.com

#### **NEOS KOSMOS Athenian Callirhoe**

11 E P &

€€€€

Kalliróis 32. corner Petmezá, 117 43 Tel 21092 15353 Fax 21092 15342 Rooms 84

Map 6 F4

Athens' first boutique hotel offers three grades of designer decorated rooms (including non-smoking), with Internet acccess and double glazing. An Oriental theme bar, a small gym and a branch of the superb Corfiot-Italian restaurant Etrusco (on the roof with Acropolis views in summer) complete the profile. www.tac.gr

# **NEOS KOSMOS Ledra Marriott**

11 & ■ P &

€€€€ Leofóros Andréa Syngroú 115, 117 45 Tel 21093 00000 Fax 21093 58603 Rooms 314 Map 5 B5

Like most other top hotels in town, the Ledra Marriott had a much-needed complete overhaul before the Olympics; most standard rooms have a balcony, and there's a gym and spa. The restaurants, particularly the Polynesian-themed Kona Kai, are worth a visit, www.marriott.com

# OMONOIA Art Athens Hotel

€€

Márnis 27/Aristotélous 16, 104 32 Tel 21052 40501 Fax 21052 43384 Rooms 30

Map 2 D2

Boutique hotels are now ten a penny in Athens, but this one – occupying a converted Neo-Classical mansion – is one of the best. Light cream tones characterize the wood-floored rooms, accented by colourful original artwork. Everything is hi-tech, from lighting to voice mail to individual thermostats. Service is excellent. www.arthotelathens.gr

# OMONOIA Delphi Art Hotel Agíou Konstantínou 27, 104 37 Tel 21052 44004 Fax 21052 39564 Rooms 40

11

€€€ Map 2 D3

Formerly a six-storey 1930s apartment block next to the National Theatre, this has been converted into a stylish hotel with all mod cons (including Internet access), without sacrificing original features such as bay windows and French doors opening onto balconies with wrought-iron railings. Common areas include three bar-cafés. www.delphiarthotel.com

# OMONOIA The Alassia

Sokrátous 50, 104 31, Tel 21052, 74000, Fax 21052, 74029, Rooms 82

11 **■** P & €€€

Man 2 D3

A designer hotel, deploying lots of polished metal, futuristic furniture, recessed lighting and marble surfaces in the common areas, and understated, soundproofed (if slightly small) guest rooms with Internet access. The location doesn't get much more central, but this is the least interesting corner of Omóngia, www.thealassia.com.gr

#### PEDION ÁREOS Athens Park

Leofóros Alexándras 10, 106 82 Tel 21088 94500 Fax 21082 38420 Rooms 152

PPP **Map** 3 A1

The refurbishment of this classic business hotel focused on the large, comfortable if not cutting-edge rooms, the best of which face the Pédion Áreos park across the boulevard. There's a conference centre and small roof gool, but the main draw is the roofton restaurant and bar, www.athensparkhotel.gr

#### **PLAKA Acropolis House**

园目

11 A B P &

€ €

Kódrou 6-8, 105 57 Tel 21032 22344 Fax 21032 44143 Rooms 19

Map 6 F1

Athens' first mansion turned pension-hotel, Acropolis House offers a mix of en suite and basic rooms, most with high ceilings (some with murals). The academic and student clientele swap books and use the communal fridge. The Neo-Classical building's listed status prevents a much-needed facelift from occurring, www.acropolishouse.gr

#### PLAKA Kimon

€ €

Apóllonos 27, 105 57 Tel 21033 14658 Fax 21032 14203 Rooms 14

**Map** 6 F1

Much the cheapest hotel in this part of Pláka, the Kimon – if you overlook a total lack of communal amenities – is a good option. The rooms are all en suite, painted cheerfully and come complete with mock-antique furniture (such as iron bedsteads), as well as TV and telephones, www.kimonhotelathens.com

#### PLAKA Phaedra

€ € Map 6 F2

Located at the intersection of two pedestrian lanes, the Phaedra had a thorough makeover before the Olympics and offers the best budget value in the area. Although not all tiled-floor rooms are en suite, each has an allocated bathroom and TV, while some have balconies. Pleasant ground floor breakfast room.

Chairefontos 16, corner of Adrianoú, 105 58 Tel 21032 38461 Fax 21032 27795 Rooms 21

#### PLAKA Student and Travellers Inn.

國目

Kydathinaion 16, 105 57 Tel 21032 44808 Fax 21032 10065 Rooms 30

**Map** 6 E2

(€)(€)

On a pretty pedestrian street in the heart of Pláka, this friendly, upscale hostel offers shared and individual accommodation in single, double, triple and quadruple rooms, some with en suite bathrooms. There's an internal courtvard for relaxing, plus Internet access, www.studenttravellersinn.com

# **PLAKA Central**

TI ■ P

€€€

Apóllonos 21, 105 57 Tel 21032 34357 Fax 21032 25244 Rooms 84

Map 6 F1

Italian designer furniture, marble-clad bathrooms and wooden flooring set the tone for this revamped hotel, with warm-toned soft furnishings in the comfortable, soundproofed rooms, some of which interconnect. There are four conference rooms, and a rooftop bar with a small spa and view of the Acropolis. www.centralhotel.gr

# PLAKA Hermes

χ∎

€€€€

Apóllonos 19, 105 57 Tel 21032 35514 Fax 21032 11800 Rooms 45

Part of a small group of four co-owned hotels, the Hermes has a very pleasant ground floor lounge-bar-café as well as the inevitable roof terrace. The rooms - some with balconies - vary in size, but all have polished wood floors. large, well-equipped bathrooms and designer touches. www.hermeshotel.gr

#### PLAKA Plaka

m 🗏

€€€€

Kapnikaréa 7, corner of Mitropóleos, 105 56 Tel 21032 22706 Fax 21032 11800 Rooms 67

Map 6 D1

A sister hotel to the Hermes, the Plaka anticipated by some years the Olympic Games renovation frenzy, and has worn well. From the leather sofas in the lobby to the striking colour schemes in the wood-floored rooms, the place is sleek and tasteful. Many nearby hotels boast roof gardens; the Plaka's is one of the best. www.plakahotel.gr

# PLAKA Flectra Palace

#1 **ﷺ** ■ P

 $\mathbb{E}$  $\mathbb{E}$  $\mathbb{E}$  $\mathbb{E}$ 

Navárchou Nikodhímou 18-20, 105 57 Tel 21033 70000 Fax 21032 41875 Rooms 131

**Map** 6 E1

This deluxe hotel in Pláka attracts attention with its Neo-Classical facade. The interior lives up to this promise, with plush rooms, antique and mock-antique decor, a wellness centre, plus plans for a rooftop pool. Rooms facing the garden are quieter. It's worth paying extra for a suite. www.electrahotels.gr

# **PSYRRI** Arion

 $\mathbb{E} \mathbb{E} \mathbb{E}$ 

Agíou Dimitríou 18, 105 54 Tel 21032 40415 Fax 21032 40419 Rooms 51

Map 2 D5

The Arion is yet another member of the Stathopoulos chain that also runs the Plaka and Hermes. It has a rather bland exterior without balconies, and slightly forbidding common areas, though the rooms have attractively glassed-in bathrooms. There is also a rooftop bar with Acropolis views. www.arionhotel.gr

# **PSYRRI** Fresh

11 💒 🗏

€€€€ Map 2 D4

Sofokléous 26 & Kleisthénous, 105 52 Tel 21052 48511 Fax 21052 48517 Rooms 133 The closest design hotel to the town centre, Fresh combines minimalist chic with shockingly vibrant colours, right down to the balcony partitions. Rooms are small but cleverly designed – you can control the blinds from your bed to

reveal views of the interior rock gardens. Stylish rooftop pool and bar. Wi-Fi access. www.freshhotel.gr

Key to Price Guide see p264 Key to Symbols see back cover flap

#### PSYRRI Ochre & Brown

п∎р €€€€

Leokoriou 7, 105 54 Tel 21033 12950 Fax 21033 12942 Rooms 10

Map 1 C5

This small, exclusive design hotel lies close to Thiseig metro station. Wood, leather and glass predominate, with splashes of orange. All the rooms have en suite marble bathrooms and Internet access. The bar-restaurant serves cocktails and Mediterranean cuisine www.ochreandbrown.com

#### STATHMOS I ARISSIS Occar

11 A ■ P

Filadélfias 25, 104 39 Tel 21088 34215 Fax 21082 16368 Rooms 124

Map 1 C1

€ €

The Oscar's main advantage is its position opposite the main Athens train station – ideal for late-night arrivals or early-morning departures to/from the airport or the north mainland. The common facilities, including a roofton pool. are more than you would expect for this price, though rooms are a little dull, www.oscar.gr

## SYNTAGMA Metropolis

Ø ■ P

PP

Mitropóleos 46, 105 63 Tel 21032 17871 Fax 21032 17469 Rooms 22

Man 6 D1

This small, five-storey hotel enjoys views over its namesake, the Mitrópoli (Cathedral), and on to the Acropolis from the upper rooms. Rooms are basic, with vinyl floors and balconies, though the staff are friendly and the price is reasonable. There are no common areas, and breakfast is not provided, www.hotelmetropolis.gr

#### SYNTAGMA Athens Cypria

(€)(€)

Diomeias 5, 105 57 Tel 21032 38034 Fax 21032 48792 Rooms 115

**Map** 6 F1

The exterior of this hotel just off pedestrianized Ermoú is deceptively bland. Inside, earth-toned rooms with small balconies are matched by the colour scheme and stone dressing in the lobby. A disadvantage is the complete lack of common areas, other than a small café-bar with tables on the payement, www.athenscypria.com

# SYNTAGMA Grande Bretagne

Vassiléos Georgiou 1. Plateía Syntágmatos, 105 64 Tel 21033 30000 Fax 21032 28034 Rooms 321 Map 6 F1

Originally built in 1842 for King Otto, the Grande Bretagne has always been Athens' most exclusive hotel. Its restaurants and bars stand out in their own right: Alexander's Bar has an 18th-century tapestry of Alexander the Great, and the brasserie and rooftop restaurant are justifiably busy. **www.grandebretagne.gr** 

# SYNTAGMA King George II

11 ﷺ 🖹 ₺

The 1936-founded King George is more intimate and personal than other luxury hotels in the immediate vicinity, but boasts similar antique Belle Epoque decor, a small pool in the fitness centre, and a rooftop restaurant. Rooms are a good size all unique, with handmade furniture in Second Empire style, and all mod cons. www.classicalhotels.com

Vassiléos Georgíou 3, Plateía Syntágmatos, 105 64 Tel 21032 22210 Fax 21032 50504 Rooms 102

# THISFIO Phidias

€ €

**Map** 6 F1

Apostólou Pávlou 39, 118 51 Tel 21034 59511 Fax 21034 59082 Rooms 15

Map 5 81

This small, quiet hotel had a light touch-up for the Olympics but prices haven't quite caught up yet. The lobby and breakfast area are 1970s relics, the rooms small but perfectly adequate, with refurbished showers and flooring. The front eight rooms have views towards the Acropolis that most mid-town de luxe outfits envy. www.phidias.gr

# AROUND ATHENS

#### KIFISIA Pentelikon

**Ⅲ ≅ ■ P €€€€€** 

Diligiánni 66, 145 62 Tel 21062 30650 Fax 21080 19223 Rooms 44

Road Map D4

Built in 1929, but Belle Epoque rather than Art Deco in style, the rambling Pentelikon, set in extensive landscaped gardens, is Athens' most elegant suburban hotel. There are extensive conference and banqueting facilities, including the Michelin-starred Vardis restaurant (closed Aug). Each spacious room is individually decorated. www.hotelpentelikon.gr

# KIFISIA Semiramis

Chariláou Trikoúpi 48, 145 62 Tel 21062 84400 Fax 21062 84499 Rooms 52

As cutting-edge as its near neighbours in Kefalári district are retro, this design hotel isn't for everyone. The colour scheme runs to chartreuse, dark lavender and hot pink, while the contemporary furniture is intended to be looked at as much as sat on. The rooms sport every hi-tech gadget imaginable. www.yeshotels.com

# **PIRAEUS Mistral**

11 **ﷺ** ■

€€€€

Alexándrou Papanastasíou 105, 185 33 Tel 21041 17150 Fax 21041 22096 Rooms 80

Road Map D4

This mid-range hotel overlooks Mikrolímano from a good site in Kastélla district. Rooms are low-key, with sea views; the common areas are light and airy and there is a rooftop pool. An ideal place for an overnight before an earlymorning ferry (though a taxi should be arranged as it's too far to walk to the port). www.mistral.gr

# **RAFINA Avra**

₹1 **■** P &

Arafinidon Álon 3, 190 09 Tel 22940 22780 Fax 22940 23320 Rooms 96

Road Map D4

This renovated hotel is well placed on the shore for a pre-ferry overnight stay. Not all of the being and tan rooms actually overlook the sea, however, and the Avra has set its sights firmly on the conference and business trade. www.hotelavra.gr

# SOUNIO Grand Resort Lagonissi

Lagonissi 40th klm Athens-Sovinio 190 10 Tel 22910 76000 Fax 22910 24514 Rooms 346

Road Man D4

Set on a landscaped, foot-shaped peninsula 7 km (4.3 miles) before Soúnio, this ultra-luxurious self-contained resort has several beaches and restaurants, a vast spa and its own helipad. There are four levels of rooms, bungalows and very expensive villas, the latter with their own pool and gym, Open Apr-Oct, www.grandresort.gr

# VOULIAGMENI Astir Palace Resort

HARTER & COCO

Apóllonos 40, 166 71 Tel 21089 02000 Fax 21089 62582 Rooms 570

Road Map D4

Superbly sited on a private pine-clad peninsula 25 km (15.5 miles) from central Athens, this all-inclusive resort comprises three separate units (in ascending order of cost and modernity: Aprhodite, Nafskika, Arion). Private beaches, marinas, and every activity from jet-skiing to paradiction to your Popular for international conferences. www.astir-palace.com

# VOULIAGMENI Diváni Apollon Palace & Spa

HERRIE PE COCO

Agiou Nikoláou 10, corner of Iliou, 166 71 Tel 21089 11100 Fax 21096 58010 Rooms 286

An ideal solution for a seaside holiday still within Greater Athens city limits, this all-inclusive resort dominates Kayoúri beach from a garden setting. Excellent sports facilities – including tennis courts and two outdoor sea water pools. two restaurants (Mythos is on the beach) and of course the thalassotherapy spa. www.divanis.or

# VOULIAGMENT The Margi

Litoús 11, 166 71 Tel 21089 29000 Fax 21089 29143 Rooms 90

Road Map D4

This boutique hotel has antiques and Persian rugs in the common areas, wood floors and tawny ochre decor in the rooms (some with hot tubs, but all with music systems and broadband), and a good buffet breakfast. There is an Oriental theme bar-café (with low divans) beside the outdoor pool. The beach is close by, www.themargi.gr

# THE PELOPONNESE

# ARFOPOLI Xenonas Lontas

(€)(€)

Off Plateía Taxiarchón, 230 62 Tel 27330 51360 Fax 27330 51012 Rooms 4

Road Map C5

This tower-mansion has been sympathetically converted into a small, sophisticated inn by lakoyos, painter and chef. and Han Jakob. The colourful textiles and wall tones are in the best of taste. Local honey and Jakovos's marmalade is served at breakfast

# **CHLEMOUTSI Katerina Lepida Apartments**

Ø ■ P

€€

Loutropóleos 9, 270 50, Tel 26230 95224 Fax 26230 95444 Rooms 5

Road Man R4

Conveniently situated near the centre of the village on the main through road, these self-catering units are nonetheless quiet. The rear six have magnificent views over the countryside and beyond to the castle. A good beach is just 3 km (2 miles) downhill. Open May-Oct.

# **CORINTH Hotel Ephira**

€€€

Ethnikis Antistaseos 52, 201 00 Tel 27410 22434 Fax 27410 24514 Rooms 45

Occupying a 1970s building in the centre of New Corinth, the Ephira offers clean and comfortable accommodation. An adequate buffet breakfast is served on a mezzanine level and there is a café with a small garden, but the hotel does not have a restaurant. Helpful and friendly staff. www.elphirahotel.gr

#### DIAKOFTO Chris-Paul

11 € **■** P &

(€)(€)

Next to railway station, 250 03 Tel 26910 41715 Fax 26910 42128 Rooms 24

Road Map C4

Named after the owners' children and situated a few minutes' walk from the railway station, this hotel is ideal for the Vouraikos Gorge cog-railway trip. Rooms are comfortable and well-maintained, with balconies overlooking the small pool or surrounding orchard; bathrooms are well-equipped. Bar for light meals. www.chrispaul-hotel.gr

# **DIMITSANA Xenonas Kazakou**

Near the top of the village, 220 07 Tel 27950 31660 Fax 27950 31660 Rooms 5

Road Map C4

Externally austere, this tastefully restored, stone and wood mansion is discreetly comfortable inside - with central heating for the chilly mountain winters. It is very quiet, apart from the Sunday church-bells. A rich traditional breakfast, including *loukomádes*, is served in the vaulted cellar.

# **FOINIKOUNTA Porto Finissia**

Near the waterfront, 240 06 Tel 27230 71358 Fax 27230 71458 Rooms 27

Road Map C5

Just a stone's throw from the central beach of Foinikounta, the Porto Finissia offers comfort and convenience. Rooms have a fridge, as well as balconies with pretty ironwork railings and useful fold-out sun-canopies; most have relaxing sea views towards the island of Schíza. There is a large breakfast room and bar. Open May-Oct.

# GYTHEIO Githio

河 大 🔳

€€ Road Map C5

Vassiléos Pávlou 33, 232 00 Tel 27330 23452 Fax 27330 23523 Rooms 6

This fine Neo-Classical building from 1864 was formerly a gentleman's club; it's now a stylishly refurbished hotel above an ice cream parlour, overlooking the seafront and harbour. Elegant, high-ceilinged rooms sleep two or three; two four-bed apartments have kitchen facilities. Breakfast is served in an area carved out of the natural rock. www.gythionhotel.gr

# KALAMATA Akti Taygetos Resort

H ■ P &

€€€

Mikri Mantineia south of Kalamata 241 00 Tel 27210 42000 Fax 27210 64501 Rooms 74

Road Man C5

A well-designed low-rise complex with sweeping sea views and extensive gardens threaded by stone paths and studded with palms around a large pool. Predominantly white rooms are furnished tastefully with iron beds and marble-top tables. There's a small swimming cove just below the grounds. Open Mar-Oct. www.aktitavgetos.gr

KALAVRYTA Filoxenia

TI E P &

Ethnikis Andistáseos 10, 250 01 Tel 26920 22493 Fax 26920 23009 Rooms 28

Road Map C4

With a distinct alpine ambience, wood panel decor and efficient service, the Filoxenia caters for skiers in winter and tourists and pilorims in summer. Rooms are well-equipped: facilities include Internet connection, hydromassage and central heating. Balconies have mountain views. Prices rise from Dec to Apr. www.hotelfiloxenia.gr

# KALOGRIA Kalógria Beach

HA + EPA

PPPP

North end of beach, 270 52 Tel 26930 31380 Fax 26930 31381 Rooms 96

Road Map B4

Sports-oriented hotel, particularly popular with French tourists, offering tennis, volleyball and mini-golf, in addition to a wide range of water sports at the Blue Flag-awarded beach: rock-climbing pitches are nearby. After dark, the nightclub kicks in. Three main buildings, plus bungalows, set in spacious gardens. www.peloponnestravel.gr

#### KARDAMYI I Cardamili Beach

Ø 11 & ■ P

(€)(€)

Northern end of Ritsia beach, 240 22 Tel 27210 73180 Fax 27210 73184 Rooms 34

Road Map C5

Situated in a large orchard on the beachfront, and a short distance from the village, the hotel has rooms in the main building and a number of garden bungalows; some of the latter have kitchen facilities. All rooms have a fridge and views of the sea or mountains. A tayerna and swimming pool on site. Open Apr-Oct.

# **KORONI Zaga Mylos**

II P &

On the ridge overlooking the town, 240 04 Tel 27250 22385 Fax 27250 29028 Rooms 32 Ten minutes' walk from the castle and from lovely Zánga Beach – after which it is named – this modern hotel has a

Road Man C5

cloth-sailed windmill decoratively incorporated into its whitewashed facade. Comfortable rooms are equipped with a fridge and have sea-view balconies. Open Apr-Oct. www.zagamiloshotel.gr

# METHONI Castello

Ø ■ P

(€)(€)

Odós Miaoúli, 240 06 Tel 27230 31300 Fax 27230 31300 Rooms 15

Road Map C5

A small hotel, almost opposite the entrance to Methoni's huge fortress and a few minutes' stroll from the beach. The rooms have balconies and lovely views of the castle, sea or the town, as does the roof bar. Breakfast is available in the attractive garden. Both the garden and building overflow with potted plants. Open May-Oct. www.castello.gr

# **MONEMVASIA** Belessis

■ P

€€

Harbour district 230 70 Tel 27320 61217 Rooms 20

Road Map C5

Belessis is a traditional, family-run questhouse offering quests a choice of two, three or four bedroom apartments. All apartments have their own kitchen and balcony, making it an ideal option for families. The biggest attraction, besides the pretty buildings, is its location just 50 m from the beach.

# MONEMVASIA Malvásia

€ €

Inside the Kástro, 230 70 Tel 27320 61160 Fax 27320 61722 Rooms 34

Named after the malmsey wine historically grown in the area and spread over three sites in the old city, Malvásia offers sympathetically restored rooms, each different, with traditional, low-key furnishings and antique furniture, some with wooden floors, fireplaces and kitchenette facilities. Most rooms have terraces or sea views. Competitively priced.

#### MYKINES Belle Helene

國田

€) Road Map C4

This historical building (built in 1862) is where Heinrich Schliemann stayed for some of his excavations in the 1870s – his bed is still in use. Later visitors included Agatha Christie and Virginia Woolf. The ambience is still almost Victorian

# **NAFPLIO Byron**

(€)(€)

Plátonos 2, 211 00 Tel 27520 22351 Fax 27520 26338 Rooms 18

and bathrooms are not en suite, but the restaurant and hospitality are excellent.

Tsounta 15, 212 00 Tel 27510 76225 Fax 27510 76179 Rooms 5

Road Map C4

An elegant hotel with antique furniture, in a tastefully restored mansion above Ágios Spyrídon church. Rooms are modestly decorated in a simple but charming style, with wooden floors and rugs. Some rooms have a view or balcony. Breakfast can be taken on the patio. Internet facilities are available, www.byronhotel.gr

# NAFPLIO King Othon 1 & 2

Farmakopoúlou 4/Spiliádou 5, 211 00 Tel 27520 27585 Fax 27520 27595 Rooms 21

Road Map C4

This restored mansion, originally the Ionian Bank and retaining its spectacular curving wooden staircase, is near the old town centre. Rooms vary, some having balconies, but bathrooms are small. Breakfast is served in a flower-filled courtyard. Othon 2, nearby, has slightly larger rooms and suites. www.kingothon.gr

# **NAFPLIO Grande Bretagne**

ا£ ≣ ا

€€€€ Road Map C4

Plateía Filellínon, 211 00 Tel 27520 96200 Fax 27520 96209 Rooms 20 This three-storey Neo-Classical building on the seafront has been transformed into an elegant hotel. All rooms feature

dark hardwood furniture, high ceilings and marble-trimmed bathrooms; a few lucky ones have balconies. The restaurant here serves international cuisine. www.grandebretagne.com.gr

#### NEOS MYSTRAS Byzantion

Ø € E P &

€€

€ €

Village centre 231 00 Tel 27310 83309 Fax 27310 20019 Rooms 22

Road Man C5

Ideally situated for exploration of the nearby Mystras site or walking in the foothills of Taygetos, the Byzantion offers quiet, spacious rooms with castle views and a pleasant pool-garden. The hotel has a bar and café, and tayernas are a few minutes stroll away. Popular with groups, so book early www.byzantionhotel.gr

#### **OLYMPIA Pelops**

H B P &

Varelás 2, 270 65 Tel 26240 22543 Fax 26240 22213 Rooms 18

Road Map B4

Stylishly refurbished by friendly Greek-Australian owners Theodore and Susanna, the well-equipped rooms all have balconies, and wireless Internet access is available. The hotel, where the Olympics Committee stays, is within easy walking distance of the archaeological sites. Cooking and art courses are offered. Open Mar-Oct. www.hotelpelops.gr

## PATRA Art Primarolia

田田

**€**€

Óthonos and Amalías 30, 262 21 Tel 2610 624900 Fax 2610 623559 Rooms 15

Road Map C4

Ensconced in a converted 1930s distillery, the 15 suites of this hotel have plenty of subdued soft furnishings and art on the walls. There's more contemporary Greek art displayed in the atrium, plus a sauna and bar downstairs. There are often substantial discounts off the steep rack rates. www.arthotel.gr

#### PORTO HELLAks Porto Heli

11 & \* = P &

 $\mathbb{C}$ Road Map D4

A complete seaside holiday village, popular with Athenians and tourists alike, the Aks Porto Heli is set in lovely mature gardens. All conceivable diversions are offered, including sailing, water-skiing, mini-golf, tennis and a scuba centre. The rooms are large though the suites are definitely worth the extra. Open all year, www.akshotels.com

# POULITHRA Akrogiali

Ø ■ P &

€ €

Shore road, 223,00, Tel, 27570, 29106, Fax, 27570, 29108, Rooms, 11

Shoreline 210.61 Tel 27540.98000 Fax 27540.51549 Rooms 214

Road Man C4

Family-run, stone-clad hotel in a large garden at the edge of the village, well-positioned for fabulous sunrises over the sea, just a few metres away. Spacious, comfortable rooms and apartments, the latter with a fridge and wellequipped kitchen; all have mosquito nets, and sea- or mountain-view balconies.

# SPARTI Sparta Inn

11 £ ■ P &

(€)(€)

Thermopylon 105-109, 231 00 Tel 27310 21021 Fax 27310 24855 Rooms 145

Road Map C5

Away from Sparti's noisiest main street, but within walking distance of both the centre and main archaeological site, this large hotel provides unexciting decor but comfortable rooms with fridges and large bathrooms. Two pools, the smaller on the roofton with the roof-garden bar and panoramic views. Wireless Internet facilities available www.spartainn.gr

# STAVRI GEROLIMENAS Tsitsiris Castle

11 ■ P

€€

Tsitsiris Castle 23 071 Tel 27330 56297 Fax 27830 56296 Rooms 20

Road Man C5

This two century-old complex of stone buildings and towers offers a remote, comfortable base for exploration of the Mani on foot or by car. Rooms overlook the attractive gardens; traditional furnishings and decor are in harmony with the architecture. At its heart is a cosy, vaulted breakfast-dining room.

# STEMNITSA Country Club Trikolonion

Pέ

€€€€

Arcadia, 220 24 Tel 27950 29500 Fax 27950 81512 Rooms 18

Sumptuous establishment with opulent yet intimate public areas reminiscent of a gentleman's club, decorated with Greek engravings and lithographs. Bedrooms are themed in olive-green, gold or blue; the four suites feature a hearth and hydromassage shower. Internet access. Trainer-supervised gym, sauna, Jacuzzi and massage. www.countryclub.gr

# ZACHLOROU Romantzo

國田

€)

Next to railway station, 250 01 Tel 26920 22758 Fax 26920 22758 Rooms 8

Road Map C4

Aptly named for its romantic setting, this basic but lovely rustic wooden hotel overlooks a tiny rural rail halt on the Kalavryta cog-railway. Rooms are small but have private bathrooms and balconies. The restaurant serves hearty food at a handful of tables under streamside trees. A good base for walkers.

# CENTRAL AND WESTERN GREECE

# ÁGIOS IOANNIS Sofokles

麗 絵 圖 ₺

Seafront, north end, 370 12 Tel 24260 31230 Fax 24260 31021 Rooms 20

Road Map C3

This professionally run hotel tries a bit harder than the competition at this beach resort. There is a century-old stone-walled ground floor lounge, oblique or direct sea views from most rooms, a tasteful breakfast terrace and an attractive pool. Unusually for this area, it's open all year. www.sofokleshotel.com

# ARACHOVA Xenonas Generali

**₩** ■

€ € Road Map C3

Down stair-path, below clocktower, 320 04 Tel 22670 31529 Fax 22670 32287 Rooms 10 This inn offers the best standard in town. The named rather than numbered rooms are each different, though most have fireplaces and views south to the Pleistós gorge. The decor is sweet yet a little outdated, but the welcome is warm and the breakfasts are unusual. Indoor pool, spa, Turkish bath and sauna. www.xenonas-generali.com

Key to Price Guide see p264 Key to Symbols see back cover flap

# ARGALASTI Agamemnon



€€

Village centre 370 06 Tel 24230 54557 Fax 24230 55867 Rooms 11

Road Man D3

This historic village-centre mansion – where the poet Kostas Varnalis stayed while posted as a teacher here in the early 1900s – has been restored in impeccable taste as a small hotel. Antiques adorn the common areas and the bar-restaurant. The quest rooms have stone or wood floors and some baye fireplaces. www.agamempon.gr

# DAMOUHARI Damouchari

# ■

€€

Hamlet centre, on Pilio Peninsula, 370 12 Tel/Fax 24260 49840 Rooms 14

Road Map C3

This mock village of stone-built studio cottages is arrayed under a small pool near the highest point of the sloping site. Antiques and wood trim enliven the units, while objet-trouvé decor dominates the Kleopatra Miramare bar. Block-booked much of the year by tour companies, but there's a waterside annexe of five state-of-the-art rooms. www.damouchari.gr

#### **DELFOI Orfeas**

lfigenías Syngroú 35, 330 54 **Tel** 22650 82077 **Fax** 22650 82079 **Rooms** 22

Road Map (3

Guest rooms at this quietly located hotel are spacious and well maintained, and the top floor (with superb views) has been refurbished. There's a lift – unusual in such a small hotel – and better-than-average parking on the street outside, blue a pleasant breakfast area.

#### DFI FOI Pan

31 E

€

Pávlou and Fredheríkis 53, 330 54 **Tel** 22650 82294 **Fax** 22650 83244 **Rooms** 20

Hirólakkas bay, west hillside, 330 52 Tel 22650 41620 Fax 22650 42053 Rooms 10

Road Map (3

Most rooms here have fine views of the gulf. The best rooms sleep four and are in the attic. Immediately across the street is a slightly pricier annexe, with larger rooms and bathrooms, including bathtubs, but without the views of the older building. www.panartemis.gr

#### **DELFOI Sun View**

層圖

€

Apóllonos 84, 330 54 Tel 22650 82349 Fax 22650 82815 Rooms 7

Road Map C3

At the far western end of the main commercial street, this pension offers fair-sized rooms in pastel colours with original wall art, though rear-facing units are a bit dark. There's a pleasant, four-table breakfast area on the ground floor, and good on-street parking adjacent.

# **GALAXIDI** Galaxa

**©® Road Map** ⊜

Management style at this superbly sited hotel might best be described as casual, but this has its advantages; your host is frequently drinking and eating with guests in the popular garden-bar, where breakfast is served. Most of the rooms have some sort of sea view, all share blue-and-white decor and miniature barbooms.

# GAI AXIDI Ganimede

**■** &

€€

Nikou Gourgoúri 20 330 52 **Tel** 22650 41328 **Fax** 22650 42160 **Rooms** 7

Road Man C3

Since 2005 the Ganimede has been under the energetic management of Chrissoula Papalexi, whose family have overhauled this much-loved 1960s inn. There are six doubles in the former captain's mansion and a family suite with loft and fireplace across the courtyard garden, where copious breakfasts are served. www.ganimede.gr

# IGOUMENITSA (REGION) Karavostasi Beach

Pérdika, 461 00 Tel 26650 91104 Fax 26650 91568 Rooms 47

**©©©**Road Map B3

The setting of this resort hotel – among lush gardens 140 m (460 ft) behind the best beach on the Epirot coast – is its biggest selling point. Some of the simply furnished, marble-clad rooms spread over four wings have sea views, while the landscaped pool-bar area makes an attractive breakfast venue. Open Easter–Oct. www.hotel-karavostasi.ar

#### **IOANNINA Kastro**

≣હ

ısı.gr

Androníkou Paleológou 57, 452 21 **Tel** 26510 22866 **Fax** 26510 22780 **Rooms** 7

©€ Road Map B2

This early 20th-century house inside loannina's Kastro has been tastefully restored as an inn. Its rooms are mostly equipped with double iron beds. Cooler downstairs units (fans but no air con) near the breakfast room are slightly cheaper, though upstairs rooms with wooden ceilings are preferable. Limited street parking just outside. **www.ameliko.gr** 

# **IOANNINA** Politeia

≣ P &

€€

Anexartisías 109, 454 44 Tel 26510 22235 Fax 26510 30090 Rooms 11

Road Map B2

Built on the site of an old tradesmen's hall, this hotel is an oasis of calm in the bazaar area. It retains some period details, such as stone walls and its original arrangement around a courtyard. Choose between standard studios at the back or upstairs apartments that can sleep four. Breakfast available in the bar-cafe. www.etip.gr

# KALAMPAKA Alsos House

€ €

Kanári 5, 422 00 Tel 24320 24097 Fax 24320 79191 Rooms 9

Road Map B2

This small inn at the heart of Kalampáka's oldest quarter offers a mix of doubles, triples and a 4-bed family suite, all with balconies and sharing a well-equipped communal kitchen. The multilingual proprietor is a mine of information on the surrounding area. **www.alsoshouse.gr** 

# KALAMPAKA Odyssion

Ø ■ P &

€€

Patriárchou Dimitríou 30, 422 00 Tel 24320 22320 Fax 24320 75307 Rooms 22

Road Map B2

Set back from the road and thus quieter than the norm for this town, this hotel offers good sized rooms with a mix of tile and parquet floors. There's a cheerful breakfast salon; plans for a pool and rear garden are pending permission from the archaeological authorities as the Odyssion backs right onto the rock formations. www.hotelodysseon.gr

# KARPENISSI (REGION) Amadryades

Voutvro, village centre, 361,00, Tel 22370,80921, Rooms 6

Road Man C3

This complex of two restored stone buildings comprises five wood- or tile-floored standard rooms plus one suite, all with working fireplaces and a shared balcony. Common facilities include a huge, sunny lawn with chaise longues. and a reasonably priced café where breakfast can be taken. Open all year, **www.amadryades.gr** 

# KARPENISSI (REGION) Hellas Country Club

H P

**€**€

Néo Mikró Horió, village centre, 360 75 Tel 22370 41570 Fax 22370 41577 Rooms 29

Road Map C3

This is the Karpenisiotis Valley's upmarket option; an established venue for adventure activities (especially rafting and canyoning) and skiing. The best rooms have balconies facing the garden and Mt Kaliakoudha. Extensive facilities include a gym. restaurant, conference/events hall and café. Five luxury suites. Open all year, www.countryclub.gr

# KARYTSA Dohos

11 AL + P

€€

At the edge of the village, 400 07 Tel 24950 92001 Fax 24950 92002 Rooms 9

Road Map (2)

Perched partway up the forested slope of Mt Kissayos, with views extending from Mt Ólympos to the Sithonia peninsula. Dohos occupies one of the most spectacular sites in Greece. Huge wood-floored rooms have fireplaces and balconies facing the Thermaic Gulf. Antique-filled common areas include a sauna-hammam and bar-breakfast salon, www.dohos.gr

# KASTRAKI Doupiani House

Ø H ■ P

West of Kastráki-Metéora access road, 422 00 Tel 24320 77555 Fax 24320 24078 Rooms 11 Road Map B2

The most peacefully set pension in Kastráki also has great views of the Metéora formations from most of the simple rooms. The proprietors serve breakfast in the fine hotel garden and can direct walkers to local hikes. Demand is such that an annexe is under construction, www.doupianihotel.gr

# **KONITSA Grand Hotel Dentro**

II ■ P &

€ €

Town access road from main road 441 00 Tel 26550 29365 Fax 26550 29366 Rooms 18

Road Man 82

While perhaps not grand, this hotel offers the best calibre of lodging for miles around. Standard doubles, some with balconies and views over the Aóös river plain, have good bathrooms. The four attic suites (two suitable for families) have fireplaces and hydromassage units. Take meals here or at To Dentro taverna up the road. www.grandhoteldentro.gr

#### MAKRYNITSA Pandora

I P &

Road Map C3

This three-storey archontikó (stately mansion) may not, with its 1859 vintage, be the oldest in the village, but it has plenty of charm in its interior staircase and fireplaces with porcelain hoods. Rooms are spacious, though bathrooms are small, owing to preservation considerations. Good breakfasts and views of the gulf. www.pandoramansion.gr

# MEGALO PAPIGKO Xenonas Kalliopi

國田

**(£)** 

On lane leading from church belfry, 440 04 Tel 26530 41081 Fax 26530 41081 Rooms 7

On the slope below the central lane, 370 11 Tel 24280 99404 Fax 24280 90113 Rooms 6

Road Man 82

About the best-value budget accommodation in Megálo Pápigko, the Kalliopi offers en suite, soberly furnished upstairs rooms, most with fireplaces and good views. An added bonus are the filling home-made meals available at the popular courtyard taverna downstairs. Open year-round. www.kalliopi-papigo.com

# MEGALO PAPIGKO Xenonas Papaevangelou

Ø P

Near the very top of the village, 440 04 **Tel** 26530 41135 **Fax** 26530 41988 **Rooms** 14

A bit hard to find, but worth the effort, this inn built in Zagorian style has large, unique, brightly lit rooms, many with views of Mt Gamíla. The best unit is a self-catering studio amid well-tended gardens. Inviting common areas include a combination breakfast salon and bar, where local snacks are served, www.hotelpapaevangelou.gr

#### METSOVO Kassaros

國色

(€)(€)

On road leading south from main square, 442 00 Tel 26560 41770 Fax 26560 41262 Rooms 24 Road Map B2

All rooms at this hotel have views across the ravine to Anílio village, though the attic units are the most spacious. There is typical Metsovan folk-kitsch decor in the common areas. The management organizes summer or winter outdoor activities in the nearby mountains, providing all the necessary equipment. www.kassaros.gr

# MIKRO PAPIGKO Xenonas Dias

(€)(€)

Village centre, 440 04 Tel 26530 41257 Fax 26530 41892 Rooms 12

Road Map B2

A trekker-friendly inn, distributed over two separate buildings (the older structure has more character). Rooms are simple but wood-floored, en suite and cheerful. The two buildings span a sometimes lively restaurant which also serves as the village bar and kafeneio. Open all year, with seasonal courtyard seating. www.diaspapigo.gr

# MOURESSI The Old Silk Store

Village centre, opposite the bakery, 370 12 Tel 24260 48864 Fax 24260 49565 Rooms 5

Road Map C3

This 19th-century mansion, lightly restored by Cornish proprietress Jill, features a lush garden with hydrangeas, distant sea views, a barbeque area and high-ceilinged rooms. There's also a self-contained, pricier studio cottage (formerly the village barbershop). Breakfasts include excellent bread and preserves. Closed Feb. www.pelionet.gr/oldsilkstore

#### NAFPAKTOS Akti

≣ P ఉ Northwest end of Grímpovo beach, 303 00 Tel 26340 28464 Fax 26340 24171 Rooms 46

(€)(€) Road Map C3

The Sakellaris brothers thoroughly updated this hotel in 2005, enlarging and modernizing its rooms – about half of which have gulf views. Rooftop suites (sleeping two to three) are palatial and worth the extra cost. An airy, cheerful

Key to Price Guide see p264 Key to Symbols see back cover flap

breakfast salon gives a good start to the day. www.akti.gr

# PARGA Lichnos Beach

11 **⋒ ★ ■** P

€€

Just south of town 480 60 Tel 26840 31257 Fax 26840 31157 Rooms 89

Road Man 83

This self-contained resort makes a good-value choice for families. A mix of standard rooms and bungalows set in lush grounds are numerous enough that tours don't completely monopolize it. Tenis court, pool, and a private hearth with watersport facilities compensate for somewhat dated rooms, www.lichnosbeach.gr

# **PARGA Magda's Apartments**

Æ ■ P

€€€

North end of town, off road to Agiá village, 480 60 **Tel** 26840 31228 **Fax** 26840 31690 **Rooms** 36 **Road Map** B3 This complex offers either older studios or superior apartments let by the week, in a hillside garden environment with mountain and partial sea views. There's a terrace pool, small spa, good breakfasts and live musical evenings. Hospitable

#### PORTARIA Kritsa

пПП

€€

Main village square, 370 11 Tel 24280 99121 Fax 24280 90008 Rooms 8

hosts. Book well in advance. Open Faster-late-Oct. www.magdas-apartments.parga.com

Road Map (3

A previously undistinguished interwar building has been transformed into some of the best-value accommodation on Pilio. There are two suites and four *platela-facing* rooms with balconies; more attention has been paid to the room furnishings and decor than the small bathrooms. Wonderful breakfasts and a very good restaurant. www.hotel-kritsa.gr

#### TRIKALA Panellinion

Η■P

€€

Plateia Ríga Feraíou, 421 00 **Tel** 24310 73545 **Fax** 24310 27350 **Rooms** 22

Road Map C2

Dating from 1914, this elegant building has hosted leading Greek politicians and artists of the era, and less happily served as the local Italian and German HQ during World War II. Individual rooms, some with balconies and small tubs in the bathrooms, are parquet-floored. There's a mezzanine bar and decent restaurant. www.hotelpanellinion.com

# TRIKALA (REGION) Pyrgos Mantania

11 P &

Road Man B2

This stone-clad complex was only built in 2002, but you wouldn't know it, so convincing are the architectural details. Rooms vary from large designer doubles on the first floor to even bigger top-floor family suites with fireplaces. There's an attractive bar-restaurant specializing in wild trout and other locally sourced products. www.mantania-ae.gr

Tria Potamiá district, pear Kalirrói village, 422 00. Tel 24310 87351. Fax 24310 87743. Rooms 29.

#### **TSEPELOVO Gouris**

**1** 

€

Easterly quarter of village, up cobbled lanes, 440 10 Tel 26530 81214 Rooms 8 Road Map B2

One of the friendlier hotels in Zagóri, run by Anthoula Gouri, widow of local tourism pioneer Alexis Gouris. She can usually be found at the traditional Kafeniou Gouri on the platela (where breakfast is served). Rooms are simple but en suite. Consider half-board, as independent restaurants in Tsenellovo are unremarkable www.epirus.com/hotelpouris

# VYZITSA Archontiko Karagiannopoulou

€€€

North of the through road 370 10 Tel 24230 86717 Fax 24230 86878 Rooms 6

Road Man C3

The best maintained of Vyzítsa's half-dozen restored mansion-inns, this four-storey structure was originally built in the late 18th century. The interior features wooden staircases, carved ceiling rosettes, stained-glass panels in the windows and extensive lounges on the second floor. Breakfast is served in the courtyard. **www.karagiannopoulou.com** 

# ZAGORA Archontiko Gayanni

P

€€

Near the village centre, 370 01 Tel 24260 23391 Fax 24260 22091 Rooms 9

Road Map C3

This gorgeous three-storey mansion dating from 1770 has Aegean views, a beautiful garden, ample parking, a genial host and copious breakfasts in a separate building that was once the family bakery. The en suite rooms have been meticulously but not overly restored, with tasteful decor and antiques in the hallways. Open all year. www.villaqayannis.gr

# NORTHERN GREECE

# ALISTRATI Archontiko Voziki

€)

Georgiou Stimenidi 11, 620 45 Tel 23240 20400 Fax 23240 20408 Rooms 9

Road Map D1

This little village between Serres and Dráma attracts increasing numbers of visitors to the nearby Alistráti caverns, some of the largest and most spectacular in Europe. Many stay at this sensitively restored old mansion with tasteful furnishings and a swimming pool. www.hotelboziki.gr

# **AMMOULIANI ISLET, ATHOS Gripos**

Ø 11 & ■ P &

€

Between Ágios Geórgios and Megáli Ámmos beaches, 630 75 Tel 23770 51049 Rooms 14

Road Map D2

Ammoulianí is Macedonia's only inhabited island, apart from Thássos. This inn, set between two of its best beaches, has terracotta-tiled rooms with copper antiques, beamed ceilings and broad balconies overlooking the pool and garden where peacocks and pheasants can be heard and a popular, good-value *ouzeri* operates.

# ARNAIA Oikia Alexandrou

ĭ1 **■** P

€€

Plateía Patriárchou Vartholomaíou tou Prótou, 630 74 **Tel/Fax** 23720 23210 **Rooms** 10

Road Map D2

This Macedonian-style mansion dating from 1812 has been lowingly restored by two architects, descendants of the original builders. The rooms (including one suite) are upstairs, most with working fireplaces and all with antique furnishings. Breakfast is served in the excellent restaurant, which is also open to non-guests. www.oikia-alexandrou.gr

# CHAI KIDIKI Gerakina Reach

H ∰ X ■ P &

€€€

Gerakina Beach 631 00 Tel 23710 52302 Rooms 577

Road Man D2

Set behind its own beach, this is a better-than-average resort complex comprising a high-rise wing of standard rooms and bungalows scattered across well-landscaped grounds. Common facilities include a gym. spa. two pools. two restaurants, golf and watersports. Open May-Oct. www.gerakina-beach.gr

# DADIA Ecotourism Hostel

Ø ■ P

(F)

1 km (0.5 miles) beyond Dadiá village, 684 00 **Tel** 25540 32263 **Fax** 25540 32463 **Rooms** 20

Road Map F1

To partake in raptor-sighting at the Dadiá Forest Reserve – one of Greece's most important habitats for birds of prey - you really have to stay the night locally. The spacious, balconied, en suite rooms at this low-rise inn are ideal. The café adjacent supplies drinks, breakfast and keys until 11pm; tavernas are in the village, www.ecoclub.com/dadja

EDESSA Varosi

目尾

Archiepiskópou Meletíou 45–47, 582 00 Tel 23810 21865 Fax 23810 28872 Rooms 8

Road Map (1

€ €

Named after the varósi or old quarter in which it's located, this family-run inn stands out for its warmth of welcome and copious breakfasts. The rooms have open fireplaces and period decor. Reservations are usually mandatory – book ahead to avoid disappointment www.varosi.gr

**FANARI** Fanari

11 **■** P &

East edge of village, behind the beach, 670 63 Tel 25350 31300 Fax 25350 31388 Rooms 32 Road Map E1

Hotels in nearby Xánthi tend to be noisy and overpriced, so the fishing-port and resort of Fanári provides a more attractive option. The Fanari hotel is white, modern and quietly sited; all rooms have a sea view, and fish tayernas are nearby. www.fanari-hotel.gr

KASTORIA Aeolis

■ P

€ €

Agiou Athanasiou 30, 521,00 Tel 24670,21070 Fax 24670,21086 Rooms 14

Road Man 82

A 1920s mansion opposite the Koursoun Tzami has become the other contender in the local bijou hotel sweepstakes, with flawless service (including breakfast in your room on request), hydromassage tubs, minibar and ground floor cafeteria as selling points. Aeolis is open all year.

KASTORIA Archontiko tou Vergoula

€€€

Aidítras 14, 521 00 Tel 24670 23415 Rooms 12

Road Map B2

This mansion in the Doultsó hillside quarter, dating from 1857, has been meticulously and tastefully restored as one of Kastoriá's premier boutique hotels. Rooms with unimpeded lake views are pricier. There's a breakfast salon and a wine bar that is only open at weekends, www.vergoulas.gr

KAVALA Esperia

# **■** P &

€ €

Erythroú Stavroú 44, 654 03 Tel 2510 229621 Fax 2510 220621 Rooms 105

Road Map D1

This 1970s-era building located opposite the archaeological museum was repoyated in 2004 and offers decent facilities, including a breakfast terrace, good soundproofing (side or rear rooms will be quietest) and a small conference centre. www.esperiakavala.gr

KAVALA Imaret

Poulídou 30-32, 651 10 Tel 2510 620151 Fax 2510 620156 Rooms 26

This Ottoman-era imaret or hostel for theological students has been stunningly refurbished as a five-star hotel with no detail overlooked. The former students' cells have music systems and original fireplaces; there's also a working hammam, wellness treatments, indoor pool and trickling fountain in the central courtyard. www.imaret.gr

**KERKINI** Oikoperiigitis

11 E P &

Village centre, 620 55 Tel 23270 41450 Fax 23270 41476 Rooms 18

Road Map D1

Lake Kerkíni, just 500 m (1,640 ft) from this inn, has become one of Greece's premier bird-watching venues. Oikoperiigitis organizes boating on the lake and excursions on nearby Mt Belés. The wood- and stone-built inn has rooms and apartments spread over two buildings. Snacks and drinks served in the lounge/library. Open all year. www.oikoperiigitis.gr

LITOCHORO Villa Drosos

**厘 11 益 ■ P &** 

Archeláou 20, Ágios Geórgios district, 602 00 Tel 23520 84561 Fax 23520 84563 Rooms 13

The Villa Drosos may not have the unimpeded mountain views of the central-square hotels, but it does offer excellent standards in its small but balconied rooms, the best of which overlook the swimming pool and a small wood. The breakfast room has a fireplace, and the restaurant serves good grills. Open all year. www.villadrosos.gr

MARONEIA Roxani Country House

Ø 11 & ■ P

€€€

Edge of village, 694 00 Tel 25330 21501 Fax 25330 21500 Rooms 26

Road Map E1

Rooms at this purpose-built hotel are large, if simply furnished, with all amenities and good views. Breakfasts, served outdoors in good weather, are copious, and the enthusiastic owner arranges every conceivable local activity for quests, from archery to sea-kayaking to mountain biking. Open all year. www.ecoexplorer.gr

**NEOS MARMARAS Kelyfos** 

11 **ﷺ** ★ **■** P

€€€

North of turning for Porto Karras complex, 630 81 Tel 23750 72833 Fax 23750 72247 Rooms 17 Road Map D2

On a hilltop near Néos Marmarás with sweeping sea views, this pleasant complex of buildings scattered among pines and palms comprises a mix of standard rooms, suites and studios, all spacious and tastefully appointed. Studios and suites have fireplaces and self-catering areas. The restaurant is excellent. www.kelyfos.gr

Key to Price Guide see p264 Key to Symbols see back cover flap

#### NYMEEO La Moara

ΠР

€€€€

Hillton beyond Nymfeo village 530 78 Tel 23860 31377 Fax 23105 24430 Rooms 8

Road Man F1

Opened by the wine-producing Boutari family in 1993 as one of Greece's first boutique hotels. La Moara offers quest rooms with wooden floors, fine linens and state-of-the-art bathrooms. The wine cellar has over 100 varieties of foreign and domestic vintages. There are two lounges as well as a garden. Closed Mon pm—Wed am: Ital www.lamoura.gr

#### PRESPA LAKES Agios Achilleios

**51 11** 

Agios Achilleios islet, Mikri Préspa lake, 530 77 Tel 23850 46601 Rooms 10

Road Map B1

Car-free Agios Achilleios island, ringed by reeds, is joined to the mainland by a metal pedestrian bridge, though in winter you can walk across the ice sheet to the island. The stone-clad inn comprises nine standard rooms and one attic suite, plus a ground-floor restaurant featuring local specialities.

#### PRESPA LAKES To Petrino

PP

Near top of Agios Germanós village, 530 77 Tel 23850 51344 Fax 23850 51854 Rooms 11

Road Map B1

The largest village in the Préspa basin. Agios Germanós offers late Byzantine churches and views of the larger lake. as well as this stone-built, wood-floored inn converted from a private dwelling, with heat provided in part by woodhurning stoves

#### THESSALONIKI Orestias Kastorias

國目

Agnóstou Stratiótou 14, corner Olymbou, 546 31 Tel 2310 276517 Fax 2310 276572 Rooms 37 Road Map C2 An unbeatable location – a quiet corner a few paces from Agios Dimítrios basilica – and keen pricing are this hotel's main selling points. Most rooms, which lack balconies but are fairly spacious, have been converted to en suite status.

There are no common areas to speak of, but complimentary coffee is always available, www.okhotel.gr

# THESSALONIKI Tourist

Ø ■ P &

€ €

Mitropóleos 21 546 24 Tel 2310 270501 Fax 2310 226865 Rooms 37

Road Man (2)

One of the few surviving interwar buildings in this area, the Tourist features parguet-floored lounges, a breakfast room accessed by a period lift and irregularly shaped rooms with en suite. It's been featured in many publications on the city and has a staunchly loyal word-of-mouth clientele, so reservations are mandatory. www.touristhotel.gr

# THESSALONIKI Le Palace

€€€

Tsimiski 12, 546 24 Tel 2310 257400 Fax 2310 256589 Rooms 53

Road Map C2

The city's first boutique hotel is located in a 1926 Art Deco building, transformed from 1998–2002. The large, doubleglazed rooms have contemporary bathrooms, while the common areas preserve some interwar touches. There's a mezzanine lounge and restaurant, which serves an outstanding buffet breakfast, and a café, www.lepalace.gr

# THESSALONIKI Nepheli

11 P

€€€

Komninon 1, Panorama, 552 36 Tel 2310 342002 Fax 2310 342080 Rooms 70

Road Man C2

The Nepheli offers spacious rooms with large balconies and all the amenities you would expect from a four-star hotel. Extras include a health club and extensive conference facilities. The rooftop restaurant offers fine dining and panoramic city views; a complimentary buffet breakfast is included in the price. www.nepheli.gr

# THESSALONIKI Panorama

ΪΙ **Ε** Ρ

€€€€

Analipseos 26, Panorama, 552 36 Tel 2310 344871 Fax 2310 344872 Rooms 50

Road Map C2

If you have a car, this hotel in the southeastern hillside suburb of Panórama is an excellent choice, as parking in the city centre is nearly impossible. This 1970s structure has been renovated and room furnishings updated. Despite the name, only third-floor rooms have a view over the city and Thermaic Gulf. www.hotelpanorama.gr

# THESSALONIKI Capsis Bristol

**∅** 11 **3 6 6 6 6 6 6 6** 

Oplopoioú 2, corner Katoúni, 546 25 Tel 2310 506500 Fax 2310 515177 Rooms 20

Road Map C2

Situated near the Ladádika nightlife district, the Capsis Bristol is Thessaloníki's second restoration hotel, in a converted 19th-century building. Breakfast is served in the central atrium, while there's a bistro-bar on-site as well as the respected Deipnosofistis restaurant. Rooms have varied colour schemes, wood floors and antique furnishings. www.capsisbristol.gr

#### THESSALONIKI Flectra Palace

Plateía Artistotélous 9, 546 24 Tel 2310 294000 Fax 2310 294001 Rooms 138 Road Map C2

This landmark semicircular building has been fully refurbished; common areas are palatially fitted with walnut and marble trim as well as chandeliers, while the wood-trimmed rooms – with every conceivable gadget – have ochre and red decor. Rooftop pool, fitness centre, English-themed bar and two restaurants. www.electrahotels.gr

# THESSALONIKI Macedonia Palace

Megálou Alexándrou 2, 546 40 Tel 2310 897197 Fax 2310 897211 Rooms 283

Road Map C2

A seafront hotel (though half the rooms face inland), the Macedonia Palace remains a favourite haunt of businessmen and VIPs. Accordingly, there are plenty of conference facilities and two celebrated restaurants (the Porphyra has sweeping views). There's also a gym, sauna and outdoor ground-level pool. www.classicalhotels.com

# VERGINA Vergina

**€**)

Main through road, Vergina Imatheias, 590 31 Tel 23310 92510 Fax 23310 92511 Rooms 10 Road Map C2

Modern Vergina village offers a quieter alternative to staving in Véria, the nearest town 16 km (10 miles) northwest. and allows an early-morning visit to the Royal Tombs before crowds appear. This block of simple but well-kept rented rooms, most with balconies, stands just a few steps from the tomb complex. A good breakfast is included in the price.

# WHERE TO EAT

o eat out in Greece is to experioil, yoghurt, vegetables, a little meat ence the democratic tradition at work Rich and poor, young and old, all eniov their favourite local restaurant taverna or café Greeks consider the best places to be where the food is fresh, plentiful and wellcooked, not necessarily where A local cheese the setting or the cuisine is the from Métsovo fanciest. Visitors too have come

of the traditional Greek kitchen - olive

and some wine, always shared

with friends. The traditional three-hour lunch and siesta still the daily rhythm of the countryside - is now only a fading memory for most city Greeks, who have adapted to a more Western European routine. But the combination of traditional cooking and outside

influences has produced a vast to appreciate the simplicity and health—range of eating places in Greece, with somewhere to suit almost everyone.



Casual dining in a central Athens restaurant

#### TYPES OF RESTAURANT

Often difficult to find in more developed tourist resorts, the estiatórion, or traditional Greek restaurant, is one of Europe's most enjoyable places to eat. Friendly, noisy and sometimes in lovely surroundings, estiatória are reliable purveyors of local recipes and wines, particularly if they have been owned by the same family for decades. Foreigners unfamiliar with Greek dishes may be invited into the kitchen to choose their fare. In Greece, the entire family dines together and takes plenty of time over the meal, especially at weekends.

Estiatória range from the very expensive in Athens, Thessaloníki and wealthier

suburbs to the incredibly inexpensive mageirió or koutoúki, popular with students and workers. Here there is little choice in either wines or dishes, all of which

will be mageireftá (readycooked). The food, however, is home made and tasty and the barrel wine is at the very least drinkable, often good. and sometimes comes from the owner's home village.

Some restaurants may specialize in a particular type of cuisine. In Thessaloníki, for example, and in the suburbs of Athens, where Asia Minor refugees settled after 1923, you may find food to be spicier than the Greek norm, with lots of red peppers and such dishes as giaurtlú (kebabs drenched in yoghurt and served on pitta bread) or lamb-brain salad.

The menu in a traditional restaurant tends to be short, comprising at most a dozen



A sign for a taverna in Párga

mezédes (starters or snacks), perhaps eight main dishes. four or five cooked vegetable dishes or salads, plus a dessert of fresh or cooked fruit and a selection of local and national wines.

Many hotels have restaurants open to non-residents. Smaller country hotels occasionally have excellent kitchens, and serve good local wines, so check on any that are close to where you are staying.

In the last few years a new breed of young Greek chefs has emerged in kultúra restaurants, developing a style of cooking that encompasses Greece's magnificent raw materials, flavours and colours, These dishes are served with the exciting new Greek wines.



Athenian restaurant interior fusing classic and contemporary styles



Waiter outside a restaurant in Pláka, Athens

# **TAVERNAS**

One of the great pleasures for the traveller in Greece is the tradition of the taverna a place to eat and drink, even if vou simply snack on mezédes (Greeks rarely drink without eating). Traditional tavernas are open from mid-evening and stay open late: occasionally they are open for lunch as well. Menus are short and seasonal - perhaps six or eight mezédes and four main courses comprising casseroles and dishes cooked tis óras (to order), along with the usual accompaniments of vegetables. salads, fruit and wine.

Like traditional restaurants, some tavernas specialize in the foods and wines of the owner's home region, some in a particular cooking style and others in certain foods.

A psarotavérna is the place to find good fish dishes but, because fish is expensive, these tavernas often resemble restaurants and are patronized mainly by wealthy Greeks and tourists. In small fishing villages it is quite different and you may find the rickety tables of a psarotavérna literally on the beach. Close to the lapping waves the owner may serve fish that he himself caught that morning.

For delicious grills try a psistariá, a taverna that specializes in spit-roasts and char-grilling (sta kárvouna). In countryside psistariés lamb, kid, pork, chicken, game,

offal, lambs' heads and even testicles are char-grilled. and whole lamb is roasted on the spit At the harbourside. fish and shellfish are orilled and served with fresh lemon juice and olive oil Country family-run tavernas and cafés will invariably provide simple meals, such as omelettes and salads throughout the day, but many of these places close quite early in the evening. After your meal in the

taverna, follow the Greeks and enjoy a visit to the local zacharoplasteio (see p278) for sweets and pastries.

# CAFES AND BARS

Cafés, known as kafeneía, are the pulse of Greek life, and even the tiniest hamlet has a place to drink coffee or wine. Equally important is the function it performs as the centre of communication mail is collected here. telephone calls made. Bottle of ouzo and newspapers read. dissected and discussed. Kafeneía serve Greek coffee, sometimes frappé (instant coffee served cold, in a tall glass), soft drinks, beer, ouzo and wine. Most also serve some kind of snack to order. All open early and remain open until late at night.

As the social hub of their communities, country *kafeneia*, as well as many in the city, open seven days a week.

A galaktopoleío, or "milk shop", has a seating area where you can enjoy fine yoghurt and honey; those around Plateía Omonoías in Athens remain open for most of the night

A kapileío (wine shop with a café-bar attached) is the place to try local wines from the cask, and you may find a few bottled wines as well. The owner is invariably from a wine village or family and will often cook some simple regional specialities to accompany the wine.

In a mezedopoleío, or mezés shop, the owner will not only serve the local wine and the mezédes that go with it, but also ouzo and the infamous

spirit, raki, both distilled from the remnants of the grape harvest. Their

accompanying *mezédes* are less salty than those served with wine.

No holiday in Greece is complete without a visit to an *ouzeri*. Some of the best of these are to be found in Thessaloníki and in Athens' central arcades. You can order a dozen or more little plates of

savoury meats, fish and vegetables and try the many varieties of ouzo that are served in small jugs. A jug or glass of water accompanies the ouzo to wash it down. These are traditionally inexpensive, noisy and fun places to eat and drink.



Outdoor tables on the patio at the Kritsá Hotel restaurant (see p293)



Enjoying outdoor dining in Pláka,

# FAST FOOD AND SNACKS

Visitors can be forgiven for thinking Greeks never stop eating, for there seem to be snack bars on every street and vendors selling sweets, nuts, rolls, and seasonal corn and chestnuts at every turn.

Although American style fast-food outlets dominate city streets, it is easy to avoid them by trying the traditional Greek eateries. The extremely cheap souvlatzidiko offers chunks of meat, fish or vegetables roasted on a skewer and served with bread, while an ovelistirio serves gýros – meat from a revolving spit in a pitta bread pocket. The food is sold sto chēri (in the hand).

Many bakeries serve savoury pies and a variety of tasty bread rolls, and in busy city neighbourhoods vou can always find a kafeneio serving substantial snacks and salads Street vendors sell koulourákia (rolls), small pies, corn on the cob, roast chestnuts. nut brittle and candies. Snacks are often local specialities: tiny open pizza-like pies in Thessaloníki; pies of wild greens or cheese in Métsovo; and small flavourful sausages in Ioánnina.

If you have a sweet tooth you will love the *zacharo-plasteio* (literally, "shop of the sugar sculptor"). The baker there makes traditional sweet breads, tiny sweet pastries and a whole variety of fragrant honey cakes.

#### BBEVKEVCT

For Greeks, this is the least important meal of the day. In traditional homes and cafés a small cup of Greek coffee accompanies paximádia (slices of rusk-like bread) koulourákia (firm, sesamecovered or slightly sweet rolls in rings or S-shapes) or pound cakes with home-made iam. Elsewhere, and in many city kafeneia this has been replaced by a large cup of brewed coffee and Frenchstyle croissants or delicious brioche-style rolls, also called koulourákia. In the summer, some kafeneía will still serve fresh figs, thick voghurt. pungent honey and slightly sweet currant bread

# RESERVATIONS

The more expensive the restaurant, the more advisable it is to make a reservation, and it is always worth doing so at the weekend. In country areas, and in the suburbs, it is the practice to visit the restaurant or taverna earlier in the day, or the day before, and check on the dishes to be served.

The proprietor will take your order and reserve any special dish that you request.

# WINE

Restaurateurs in Greece are only now learning to look after bottled wines. If the wine list contains the better bottles, such as Ktíma Merkoúri, Seméli or Strofiliá, the proprietor probably knows how to look after the wine and it will be safe to order a more expensive bottle. For a good-value bottle, there are the nationally known Cambás or Boutári wines.

Traditional restaurants and tavernas may only stock carafe wine, which is served straight from the barrel and is always inexpensive. Carafe wines are often of the region and, among Greek wines, the rosé in particular is noted for having an unusual but pleasing flavour.

# HOW TO PAY

Greece is still largely a cash society. If you need to pay by credit card, check first that the restaurant takes credit cards, and if so, that they take the card you intend to use –

many proprietors accept some but not others. *Kafeneia* almost never take credit cards, and café-bars rarely, but many will be happy to take travellers' cheques. In rural areas, country tavernas, restaurants and *kafeneia* will only accept cash.





Serving gýros on an Athens street

#### SERVICE AND TIPPING

Greeks take plenty of time when they eat out and expect a high level of attention. This means a great deal of running around on the part of



Patrons outside a kebab restaurant in Athens



Interior patio of Ouzerí Aristotélous in Thessaloníki (see p294)

the waiter, but in return they receive generous tips – as much as 20 per cent if the service is good, though more often a tip is 10–15 per cent. Prices in traditional establishments do include

lishments do include service, but the waiters still expect a tip so always have coins ready to hand.

Western-style restaurants and tourist tavernas sometimes add a service charge to the bill; their prices can be much higher because of trimmings, such as telephones and air conditioning.

Bread ring seller, Athens much higher because of trimmings, such as telephones and air conditioning.

#### DRESS CODE

The Greeks dress quite formally when dining out. Visitors should wear whatever is comfortable, but skimpy tops and shorts and active sportswear are not acceptable, except near the beach, although it is unlikely that tourist establishments would turn custom away. Some of the most expensive city restaurants, especially those attached to hotels, request formal dress; the listings indicate which places fall into this category.

In summer, if you intend dining outside, take a jacket or sweater for the evening.

# CHILDREN

Greek children become restaurant and taverna habitués at a very early age – it is an essential part of their education. Consequently, children are welcome everywhere in Greece except in the bars. In formal restaurants children are expected to be well behaved, but in summer, when Greeks enjoy eating outside, it is perfectly acceptable for children to play and enjoy themselves too. Facilities

such as highchairs are unknown except in the most considerate hotel dining rooms, but more casual restaurants and tavernas are fine for dining with children of any age.

#### SMOKING

Smoking is commonplace in Greece and until recently establishments maintaining a no-smoking policy have been difficult to find. However, new EU regulations make it obligatory for all restaurants to have no-smoking areas. In practice, of course, change is slow but for at least half the year you can always dine outdoors.



Drying octopus at a restaurant in Geroliménas, on the Máni peninsula (see p199)

#### WHEELCHAIR ACCESS

In country areas, where room is plentiful, there are few problems for wheelchair users In city restaurants, however, it is a different matter, and access is often restricted. The streets themselves have uneven pavements and many restaurants have narrow doorways and possibly steps. Restaurants that do have wheelchair access are indicated in the listings pages of this guide Also, the organizations that are listed on page 305 provide information for disabled travellers in Greece.

# **VEGETARIAN FOOD**

Greek cuisine provides plenty of choice for vegetarians. Greeks enjoy such a variety of dishes for each course that it is easy to order just vegetable dishes for first and main courses in traditional restaurants, tavernas or *kafeneia*. Vegetable dishes are substantial, inexpensive, imaginatively prepared and satisfying.

Vegans may have more of a problem, for there are few places in Greece catering for special diets. However, as Greek cooking relies little on dairy products, it is possible to follow a vegan diet almost anywhere in Greece.

#### PICNICS

The best time to picnic in Greece is in spring, when the countryside is at its most beautiful and the weather is

not too hot. The traditional seasonal foods, such as Lenten olive oil bread, sweet Easter bread, pies filled with wild greens, fresh cheese and new retsina wine. all make perfect fare for picnics. Summer is the ideal time for eating on the beach. The best foods for summer snacks are peaches and figs, yoghurt and cheese, and tomatoes, various breads and olives.

# The Flavours of Greece

The ancient Greeks regarded cooking as both a science and an art – even a topic for philosophy. In out-of-the-way places on the mainland and on the more far-flung islands, you will still find dishes, ingredients and culinary styles untouched by time. Elsewhere, Greek cookery has been much influenced by the Ottoman Empire, with its spiced meat dishes, and filled pastries and vegetables. In the recent past, Greek cuisine was often thought of as peasant food. Today, it is that very simplicity, and its reliance on seasonal, local produce, that makes Greek food so popular with visitors.



Island fisherman returning to harbour with the day's catch

# ATHENS AND THE PELOPONNESE

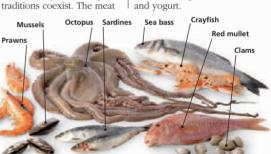
The capital is essentially a city of immigrants from the countryside, the islands and the shores of the eastern Mediterranean. That diversity is reflected in its markets and its cuisine. Street food is a quintessential part of Athens life. In the Peloponnese ingredients are as

varied as the terrain: fish from the sea and, from the mountains, sheep, goat and game. From the hills come several varieties of cheese, olives and honey.

# CENTRAL AND NORTHERN GREECE

Mainland Greece, with its long and chequered history, is a place where regional food boundaries are blurred and a variety of cooking traditions coexist. The meat and fruit dishes of Thessaloniki show a Jewish influence; the spices, sausages and oven cooking of Ioánnina stem from Ottoman times; while a love of sheep's cheese, pies and offal came to Métsovo and the Epirus mountains with the Vlach shepherds. The spicy food of the North is the legacy of the 1922 Greek immigrants from Asia Minor, while the Balkan influence is obvious in the use of pickles, walnuts and yogurt.

Oregano and thyme



Selection of seafood from the clear waters of Greece

# **REGIONAL DISHES AND SPECIALITIES**

candy), loukoumádes (yeast doughnuts in syrup) and chalvás (halva, or sweetmeats) have been a part of Greek street life since the days of Aristotle. They are sold in small shops or stalls. Píttes, or pies, are a speciality of the western Epirus region. Fillings range from game or offal to cheese and vegetables, often combined with rice or

Sweets such as nougat, pastéli (honey-sesame

pasta. Reflecting Middle-Eastern influences, soutzoukákia, a speciality of northern Thrace and Macedonia, are meat patties flavoured with coriander, pepper and cumin. Choirinó kritikó, the classic dish of inland Crete villages, is thick pork cutlets baked until tender, while sýka me tyrí is a summer mezés, dessert or snack, of fresh figs with mizythra cheese, made from whey.



Fakés is a sour Peloponnese soup of green lentils, lemon juice or wine vinegar, tomatoes, berbs and olive oil.



Produce on sale in a typical Greek market

# THE ISLANDS

Each group of islands has a distinct culinary identity reflecting its geographical location and history. Many Ionian dishes are pasta based, a legacy of the era of Venetian occupation. Those of the Cyclades are intensely flavoured. The cooks of the Dodecanese and Northeast Aegean benefit from the rich harvest of the surrounding sea. Crete is unique in its long Turkish occupation and taste for highly spiced dishes, and Cretan cooking has a number of recipes specific to the island. The use of pork. a legacy of antiquity, is more popular here than anywhere else in Greece. Some lovely kitchen utensils and unusual ingredients from Minoan times have been excavated by archaeologists on Crete.

# FISH AND SEAFOOD

The warm and sheltered waters of the Aegean are the migratory path for tuna and swordfish, and a feeding ground for tasty anchovies and sardines. Coves and caves around the hundreds of rocky islands shelter



Bread being baked in an outdoor communal oven

highly prized red mullet, dentex and parrot fish, while the long shoreline is home to shellfish and crustaceans. Fish are usually served with their heads on: to Greeks this is the tastiest part, and it helps to identify the variety.

#### OTHER PRODUCE

Greece is home to the largest variety of olives in the world. They are cured by methods used for thousands of years. The best quality olive oil, extra-virgin, is made by pressing just-ripe olives only. Greece produces sheep's, cow's and goat's cheeses, usually named by taste and texture, not place of origin.

# WHAT TO DRINK

Wine has been part of Greek cultural life from the earliest times. Major wine-producing areas include Attica, Macedonia and the Peloponnese. Mayrodaphne is a fortified dessert wine from Pátra. Traditional Greek specialities include tsíbouro, distilled from the residue of crushed grapes: retsina, a wine flavoured with pine resin (see p147); and the strong, aniseed-flavoured spirit ouzo. Coffee in Greece is traditionally made from very finely ground beans boiled up with water in a long-handled mpríki (coffee pot) and drunk from a tiny cup. It is served in cafés rather than tavernas.



Spetzofáï, from central Greece, is sautéed slices of spicy country sausage with berbs and vegetables.



Barboúnia, or red mullet, bas been the most esteemed fish in Greece since antiquity. It is usually simply fried.



Loukoumádes are a snack of small deep-fried doughnuts soaked in honey-syrup and sprinkled with cinnamon.

# The Classic Greek Menu

The traditional first course is a selection of *mezédes*, or snacks; these can also be eaten in *ouzerís*, or bars, throughout the day. Meat or fish dishes follow next, usually served with a salad. The wine list tends to be simple, and coffee and cakes are generally consumed after the meal in a nearby pastry shop. In rural areas traditional dishes can be chosen straight from the kitchen. Bread is considered by Greeks to be the staff of life and is served at every meal. Village bakers vary the bread each day with flavourings of currants, herbs, wild greens or cheese. The many Orthodox festivals are celebrated with special breads.



Greek pitta breads




Souvlákia are small chunks of pork, flavoured with lemon, herbs and olive oil, grilled on skewers.



Choriátiki saláta, Greek salad, combines tomatoes, cucumber, onions, herbs, capers and feta cheese.



Psária plakí is a whole fish baked in an open dish with vegetables in a tomato and olive oil sauce.




Scháras means "from the grill". It can be applied to meat or fish, or even vegetables. Here, grilled swordfish bas been marinated in lemon juice, olive oil and herbs before being swiftly char-grilled.

#### MEZEDES

Mezédes are eaten as a first course or as a snack with wine or other drinks. Taramosaláta is a purée of salted mullet roe and breadcrumbs or potato. Traditionally a dish for Lent, it is now on every taverna menu. Melitzanosaláta and revythosaláta are both purées. Melitzanosaláta is grilled aubergines (eggplant) and herbs; revythosaláta is chickpeas (garbanzos), coriander and garlic. Melitzánes imám baïldí are aubergines filled with a purée of onions, tomatoes and herbs. Ntolmádes are vine leaves stuffed with currants, pine nuts and rice.





ΓΛΥΚΑ

Φρέσκα φρούτα

Σύκα στο φούρνο με μαυροδάφνη

Sýka sto foúrno me mavrodáfni

Γιαούρτι και μέλι

Giaourti kai mëli

Fréska frouta •

Glyká .

Meat is more readily available on the mainland than on the islands

Moussaka (minced lamb and aubergine

Vegetables and salads often use wild produce

baked in lavers)

Fried aubergines (eggplant) and courgettes (zucchini)

Artichokes with potatoes, dill, lemon and oil

\_ Asparagus salad

Desserts are simple affairs of pastry, fruit or yogurt.

Fresh fruit

Figs baked in sweet, spiced Mavrodaphne wine with orange-flower water



Keftédes are meatballs of pork with egg and breadcrumbs, flavoured with berbs and cumin and fried in olive oil.



Kléftiko is usually goat meat wrapped in parchment paper and cooked so that the juices and flavours are sealed in.



Giaoúrti kai méli (yogurt with honey) is served in speciality "milk shops", to be eaten there or taken home.

Sweet pastries filled with nuts and honey, syrup-drenched cakes, pies, doughnuts and glyká (candied fruits) are mainly eaten in cafés. The most famous of all are baklavas, with layers of filo pastry and nuts, and kataïfi, known to tourists as "shredded wheat"

# Choosing a Restaurant

The restaurants in this guide have been selected across a wide range of price categories for their good value. traditional food and interesting location. This chart lists the restaurants by area starting with Athens Unless otherwise stated, the restaurants listed here are open for lunch and dinner daily

#### PRICE CATEGORIES

The following price ranges are for a three-course meal for one, including a half bottle of house wine (or equivalent), tax and service

€ under €15 © €15–€25 © € €25–€35 €€€€€€ **€€€€©** over €45

# **ATHENS**

# AMPFIOKIPOI Balthazar

Tsoha 27, 115 21 Tel 21064 41215

| | | | | | | |

€€€ Map 4 E2

This contemporary bar and restaurant boasts a beautiful, palm-filled garden illuminated by coloured lanterns. The Mediterranean cuisine includes creative dishes such as chicken couscous with orange sauce and there is a good selection of home-made desserts. In the evenings, Balthazar's resident DJ creates a vibrant club atmosphere. Book ahead,

#### AMPFIOKIPOI Vlassis

Pastér 8 off Plateia Mavili 115 21 Tel 21064 63060

 $\mathbb{E}\mathbb{E}\mathbb{E}$ Man 4 F3

Occupying a two-storey interwar house. Vlassis sticks to its tested formula of abundant, rich, retro cooking. Order mezédes like cabbage ntolmádes from the diskos, and then place your order for suckling pig or grilled thrápsalo (giant squid). The place fills by mid-evening, so book ahead. Closed Sun dinner; Aug.

# ANO PETRALONA Chrysa

Dimofóntos 81, 118 52 Tel 21034 12515

**国と** €€€€ Map 5 3A

This tastefully decorated tayerna is a trendy exception to the numerous traditional eateries in the area. The fare is a modern take on Greek cuisine, for example salmon, chicken and duck dishes in simple sauces, and the welcoming proprietress usually waits on you herself. Open for dinner (& lunch Sun): closed summer.

# **EXARCHEIA Cookou Food**

Themistokléos 66, 106 81 Tel 21038 31955

€€

Map 2 F3

Cookou Food is a small, café-style restaurant decorated in pastel colours. The clientele is a mix of students, gay men and women and trendy people who come for traditional dishes like meatballs in sauce and more subtle, herb-flavoured updates on Greek vegetarian recipes. Closed Sun.

# **EXARCHEIA Mparmpa Giannis**

Emmanouil Mpenáki 94, 106 81 Tel 21038 24138

(€)(€)

A favourite that hasn't changed much in decades, this place dishes up consistently good magaineftá and a handful of grills. On any given day there might be giouvarláki (rice and meat balls in avgolémono), stewed okra or baked pérka fish. The tables in pedestrianized Derveníon fill first in summer. Closed Sun dinner; Aug.

#### **EXARCHEIA Pinaleon**

Mavromicháli 152, 114 72 Tel 21064 40945

(€)(€) Map 3 B2

This well-loved winter taverna, named after the highest mountain on Chios (from where the owner hails), has a cult following for its rich mezédes, meaty mains and own-made wine. It's noisy, with closely packed tables and rempétiki music in the background. Book ahead. Closed Jun-Sep.

# **EXARCHEIA** Rozalia

Valtetsiou 58, 106 81 Tel 21033 02933

が は ま 月

€€ Map 2 F2

Rozalia has become more commercialized since its garden was enclosed for all-year use, but the food – a mix of mageireftá, a few grills and mezédes – is still worthwhile. Typical winter platters include spanakórizo (spinach rice), tiganiá (pork-chunk fry-up), cabbage ntolmádes and rabbit stew. As usual, the mezédes are offered on a dískos.

# **EXARCHEIA Fasoli**

Emmanouíl Mpenáki 45, 106 81 Tel 21033 00010

(€)(€) **Map** 2 F3

Opened in 2005, Fasoli has quickly grabbed a share of the local market, thanks to excellent value at mid-range prices, and stylish decor featuring suspended lighting. The food is Greek with creative twists, such as lentil salad, biftéki roulade and light pasta dishes. Read the chalkboard for daily specials and desserts. Closed Sun.

#### EXARCHEIA I Lefka

Mavromicháli 121, 114 72 Tel 21036 14038

€€€ 戸と 🟗

Map 3 B2

Last of this district's old-style tavernas, I Lefka has winter seating indoors under the retsina barrels and a summer courtyard with scuffed tables. Try the mavromátika (black-eyed peas), beef stew, koukiá (broad beans) or the baked quince dessert. Closed lunch; Sun and part of Aug.

#### EXARCHEIA Giantes

Valtetsiou 44 106 81 Tel 21033 01369

€€€€ Man 2 F3

The modern Greek menu at Exárcheia's most upscale eatery changes by the month, according to the organically produced ingredients sourced. You might be served wild greens, monkfish, lamb and sun-dried tomatoes or tas kebab stew. In summer dine in the tiled courtvard: in winter in the warm-toned interior

#### **GAZI Sardelles**

PPP

Persefónis 15, 104 35 Tel 21034 78050

Located in a neighbourhood not generally known for inexpensive restaurants, Sardelles has carved out a niche purveying the humbler varieties of seafood like sardélles (sardines). The prices may be cheap but the decor is modern enough

#### GAZI Mamacas

**€**€

Persefónis 41, 104 35 Tel 21034 64984

Map 1 A5

The original new-wave tayerna that kick-started the gentrifiction of Gázi. Mamacas is still steaming along after its 1998 opening. The fare is wholesome, updated Greek like Cretan dákos salad (rusks, tomato, cheese, oregano) and cuttlefish with greens. The decor is trendy and the clientele equally so. After midnight DI sounds predominate

#### GAZI Varoulko

**#** 

 $\mathbb{E} \mathbb{E} \mathbb{E} \mathbb{E}$ 

Pireós 80, 104 35 Tel 21052 28400

Map 1 C4

Michelin-starred chef Lefteris Lazarou has diversified from the innovative fish dishes at the original Piraeus branch of Varoulko to create unlikely recipes such as goat risotto and cold tropical-fruit soup for dessert. Booking ahead is recommended despite the vast, multilevel and somewhat clinical space. Closed lunch: Sun.

#### ILISIA Galaxy Restaurant

長 章 ■

€€€€

Hilton Vassilísis Sofías 46, 115 28, Tel 21072, 81407

Map 4 D5

Located at the Hilton Athens hotel (see p.264), the Galaxy Restaurant has a spectacular roof-top setting with incredible views of the Acropolis. The menu is full of mouth-watering Mediterranean and Japanese dishes, such as fresh-grilled fish cooked on charcoal barbecues. On long summer evenings relax with a martini. Open May-Oct; evenings only,

# KOLONAKI Prytaneion

€ E Map 3 A5

Milioni 7-9, 106 73 Tel 21036 43353

Laid out over three floors, this restaurant offers a good choice of Mediterranean cuisine. Enjoy a coffee or a light snack; more substantial options include a variety of pasta dishes, fresh seafood, grilled meats and organic salads. The walls are decorated with works by well-known Greek artists.

# KOLONAKI T.G.I. Friday's

**1** 

€€€

Neofytou Vamva 2, 106 82 Tel 21072 27773

**Map** 7 B1

This bar-restaurant provides a wide range of signature dishes, such as Strawberry Fields Salad and Jack Daniel's Grill with the secret Jack Daniel's sauce recipe. Enjoy a variety of refreshing and innovative cocktails mixed by the talented bartenders. The unique atmosphere and cheerful service has made T.G.I Friday's a popular meeting point in Kolonaki.

# KOLONAKI II Postino

€€€€

Grivaion 3, allev off Skoufá, 106 73 Tel 21036 41414

Cosy, genuine osteria with old-photo decor and equally retro music on the sound system. The unpretentious, home-made cooking, supervised by an Italian chef with an illustrious track record in Athens, comprises of pasta dishes, rabbit stew and starters like marinated anchovies. Open from lunch until the small hours.

# **KOLONAKI** To Kioupi

Plateia Kolonakiou 4, 106 73 Tel 21036 14033

€€€€ Map 3 A5

A classic basement magereío that had a light refit around the millennium. Gída vrastí (stewed goat), gouronópoulo (suckling pig), baked fish, anginares ala políta (artichokes with carrots, potatoes and dill), chorta and beans, plus palatable wines feature on the menu. Closed Sun; Aug and summer evenings.

# KOLONAKI Ouzadiko

# |

€€€€ Map 3 5C

Karneádou 25-29, 106 76 Tel 21072 95484

This ouzer claims to offer more varieties of ouzo and tsipouro to wash down lakerda (white-fleshed marinated bonito), hortópitta and revythokeftédes (chickpea croquettes) than anywhere else in town. Always crowded and convivial, it's a popular hangout for politicians and journalists. Closed Sun-Mon; Aug.

# KOLONAKI Kiku

 $\mathbb{E} \mathbb{E} \mathbb{E} \mathbb{E}$ 

Dimokritou 12 106 73 Tel 21036 47033

Map 3 A5

An award-winning Japanese eatery, Kiku blends a contemporary minimalist interior with sushi (served at a separate bar), sashimi and tempura. There are also some less common options on offer including udon noodles and yaki soba. Closed lunch: Sun.

# **KOLONAKI Orizontes Lykavittou**

€€€€€

Lykavittós Hill, 106 75 Tel 21072 27065

Map 3 B4

The views are sky-high and so are the prices (for dishes like sea bass with tagliatelle) at this spot near the summit of the hill, accessible only by the funicular or a long hike up through the pines. Seating is either in a conservatory or on a terrace.

#### KOLIKAKI Edodi

Veikou 80 117 42 Tel 21092 13013

€€€€€

Map 5 C4

The winner of several national awards, this intimate, eight-table restaurant on the upper floor of a Neo-Classical house is tucked away in a quiet part of town. Creations such as duck in cherry sauce or smoked-goose carpaccio feature on the menu. Save room for the creative desserts. Good wine list. Closed lunch: Sun and summer.

#### MAKRYGIANNI Manimani

Falirou 10 117 42 Tel 21092 18180

€€€ Map 6 D3

Discretely occupying the top storey of a 1930s house, this outfit takes its name from the Máni peninsula, but the food is in fact pan-Greek-mainland; meat, salads, mezédes, rare cheeses and a few desserts. Willing staff, a decent wine list and a dearth of nearby eateries mean mandatory bookings. Open Tue-Sat dinner, Sun Junch: closed Mon.

## METAXOLIRGEIO Alexander the Great

**€**€

Megalou Alexandrou 3-7, 104 37 Tel 21052 27990

Map 1 C3

Renowned for its Greek hospitality, this restaurant offers diners wonderfully authentic cuisine at an affordable price. Specials include spetsofáï (sausages with tomatoes and green peppers) and cabbage rolls stuffed with herby heef and béchamel sauce. Be sure to take advantage of the garden in summer.

# MONASTIRAKI Thanassis

河 田 目

€ €

Mitropóleos 69, 105 55 Tel 21032 44705

Map 6 D1

Perennial candidate for best purveyor of souvlákia and yíros in town, Thanassis is always packed with Athenians queuing for a take-away or waiting for a table (you can't book ahead). It's frenetic and there's pressure to give up your seat quickly, but for a quick bite you can't beat it. The side dish of peppers is delicious.

# MONASTIRAKI Café Avissynia

**€€** 

Kvnéttou 7. off Plateia Avissvnias, 105 55 Tel 21032 17047

Map 5 C1

Tables indoors and out are always packed at weekend lunchtimes and Friday evenings when entertainment is provided by an accordionist and singer. The food – Macedonian staples, mussel pilat, baked feta – is rich and the clientele verging on the bohemian. Closed Sun dinner, Mon; summer,

#### MONASTIRAKI To Kouti

Adrianou 23, 105 55 Tel 21032 13229

€€€€€ Map 5 C1

On a pedestrian street skirting the ancient Agora and offering fine Acropolis views, this long-standing eatery attracts a young, arty crowd. The menu features colourful salads, pasta and inspired meat and fish dishes. A great spot for lunch while sightseeing

# **OMONOIA** Obi

**A** 

**(** 

Plateía Agion Theodoron 4 & Skouleniou 2, 105 59 Tel 21033 14330

Map 2 F5

An informal café-restaurant in a Neo-Classical building close to Plateía Klafthmonos, just off the busy thoroughfare of Stadiou. Local business people come here for a light lunch of reasonably priced, regional Greek specialities. Closed Sun

#### OMONOIA Restó

(€)(€)

Map 2 E3

Restó is all about organic, healthy eating. The meals here are freshly prepared using locally grown produce that is entirely free from pesticides. A wide choice of salads is available as well as sandwiches and soups. Those with a larger appetite can opt for one of the Greek-Mediterranean hot dishes on offer. Closed Sun.

# OMONOIA Athinaïkon

國目

€€€

Themistokléous 2, 106 78 Tel 21038 38485

Akadimias 84, 106 78 Tel 21038 10026

Map 2 F3

This busy ouzerí was established in 1932 but moved here in the early 1990s. It is renowned for its good service, marble tables and fresh seafood mezédes like mussels saganáki, paella and fried gávros (anchovies), though meat platters also appear on the menu. Decorated in wood trim, old photos and black-and-white-tiled floors. Closed Sun; Aug.

# OMONOIA Olive Garden

Panepistimiou 52 (Titania Hotel), 106 78 Tel 21038 38511

€ E

Map 2 E3

Olive Garden is set on an elegant roof top at the heart of Athens. The focus of the menu is contemporary Mediterranean cuisine which is complemented by the attentive service. The restaurant attracts both locals and hotel guests with its wonderful views. A less atmospheric branch with similar fare is on Mitropóleos, just off Sýntagma.

# **OMONOIA Bacaro**

**& ■ ■ ● ● ● ● ●** 

Map 2 E4

Sofokleous 1 and Aristeidou, 105 59 Tel 21032 11882

This smart bar-restaurant is located inside a peaceful courtyard adorned with potted olive trees. The menu features creative Mediterranean cuisine and the complex also includes an art gallery and a delicatessen stocking quality Greek products. Closed Sun dinner

# **OMONOIA** Ideal

€€€€€

Map 2 E3

Panepistimiou 46, 106 78 Tel 21033 03000

A city centre institution since 1922, serving international cuisine (schnitzel and chops) along with more exciting, and more Hellenic dishes of the day such as milk-fed veal with aubergine (eggplant) and stuffed courgettes (zucchini). Locals love both the consistent food quality and the Art Nouveau interior. Closed Sun.

# **PANGRATI O Vvrinis**

€€€€

Archimidous 11 & Arátou 116 36 Tel 21070 12153

Man 7 83

A much-loved neighbourhood taverna, now being managed by the grandsons of the founder. They've spruced up the interior, but left alone the grnamental wine barrels and the good-value fare, which includes salads, merédes and creative main dishes. Popular garden in summer. Closed Sun: Aug.

### PANGRATI The Sushi Bar

Plateia Varnáva, corner Stílponos, 116 36 Tel 21075 24354

Map 7 B4

Part of a small Athens-based chain, this outlet has a wooden-floored and high-ceilinged dining area with a few tables, though they're equally geared up for take-away orders. All the sushi standards are on offer, alongside a few tempura spacks as well. Open dinner: Sat-Sun lunch.

### PANGRATI Spondi

Pyrronos 5, 116 38 Tel 21075 64021

Map 7 B4

Under the command of a French chef. Michelin-starred Spondi is among the best special-occasion Athens eateries. Housed in a Neo-Classical building with a stone courtyard, it offers rich cuisine that combines Continental and Pacific influences, such as herb- or truffle-flavoured duck, followed by decadent desserts. Closed lunch: Aug.

### PEDION AREOS St'Astra

₩ 🗏

€€€€

Leofóros Alexándras 10, 106 82 Tel 21088 94500

Map 2 F1

This designer-furnished restaurant on the top floor of the Park Hotel enjoys enviable views of the Acropolis and Lykavitós Hill through its ample windows. The cuisine is slightly overpriced but includes such delights as duck with ginger and redcurrant sauce and terrine of foie gras. Closed lunch: Sun.

### PLAKA Klimataria

€ €

Klensydras 5 105 57 Tel 21032 11215

Map 6 D2

Within walking distance of the Acropolis, Klimataria is in a prime location. The style is typical of a Greek tayerna and has retained the same decor since the 1960s. Klimataria serves up all of the old favourites including moussaka. tzatziki and slow-cooked meat dishes and breads from its own bread oven. Live music at weekends.

# PLAKA O Damigos (Ta Bakalarákia)

(€)(€)

Kydathinaion 41, 105 58 Tel 21032 25084

Map 6 E2

The last surviving basement joint in the area, O Damigos has decor that seemingly hasn't changed since the place was founded in 1865. The barrels here actually contain good retsina, and the cod with garlic sauce (bakalarákia) is the big attraction. Closed lunch: Sun and summer.

# PLAKA O Kouklis (Scholarchio)

€ €

Tripódon 14, 105 57 Tel 21032 47605

Map 6 F2

Founded in 1935, this ouzeri-mezedopoleio with its ever-popular terrace has managed to maintain low prices without sacrificing quality. The waiter brings 18 different platters – including flaming sausages – to choose from on the diskos (giant tray); wash it all down with the house wine or a carafe of ouzo.

# PLAKA O Platanos

(€)(€)

Diogénous 4, 105 57 Tel 21032 20666

Taking its name from the plátanos (plane) tree outside, this 1932-founded taverna showcases meat-based stews and laderá (cooked vegetable dishes) in its repertoire. Their exceptionally good barrelled retsina has been profiled in Niko Manesi's The Greek Wine Guide, Closed Sun.

# PLAKA Psarras (Palaia Taverna tou Psarra)

**最** 目 月

€€€

Erechthéos 16, corner Erotokrítou, 105 57 Tel 21032 18733

Map 6 D2

In business since 1898, this classic taverna operates out of two restored old premises across from each other on a landscaped square. The standard but well-presented Greek starters are usually more accomplished than the mains (which always include fish). Celebrity patronage over the years means prices are on the up.

# **PSYRRI** Kouzina

Sarri 44, 105 54 Tel 21032 15534

Map 1 C5

**€**(€)

This bar-restaurant occupies a cosy, stone and wood, double-height interior space during winter, with tables moving up to the roof terrace in summer. The menu features creative Mediterranean cuisine and there's also an adjoining open-air cinema from Jun-Sep. Closed Sun.

# PSYRRI Taverna tou Psyrri

92

€€€

Aischylou 12, 105 52 Tel 21032 14923

Map 1 C5-C6

The first to open its doors and still one of the most popular tavernas in Pysrrí, Tou Psyrrí has two levels of noisy indoor seating and features all the traditional favourites in big portions. The chalkboard menu (in Greek only) is strong on fish. Show up early to get a seat as bookings are not accepted.

# **PSYRRI** Hytra

€€€€

Navárchou Apostóli 7, 105 52 Tel 21033 16767

Map 1 C5

The nouvelle Greek cuisine at this eatery matches the minimalist decor. Mains like synagrida fish with spinach and mavromátika (black-eyed peas) are followed by artisanal desserts such as yogurt and coffee mousse. There's also a set 15-platter mezédes menu. Closed lunch; Sun and Jun-Sep.

### PSYRRI To Zeideron

Taki 10-12 105 52 Tel 21032 15368



Psyrrí has firmly established itself as Athens' favourite nighttime playground and To Zeideron is a fine place to kick off the evening. Diners feast on modern tayerna fare in an old stone building with a light and airy upper-level glass extension. There are also several highly coveted tables outside on the street

# THISEIO Stavlos

Iraklidón 10. 118 51 Tel 21034 67206

**國金**目目 € € Map 5 B1

Housed in what were royal stables during the 19th century, Stavlos was one of the first cafés to colonize the area in the late 1990s. There is a stone- and wood-trimmed bar, club, gallery and upscale restaurant. The fare is Greek with Italian influences

### THISEIO To Steki tou Ilia

**51 ...** 

Thessaloníkis 7 & Eptachálkou 5, 118 51 Tel 21034 22407, 21034 58052

**€**€ Map 1 A5

Both premises put tables out in the street in summer and serve little other than the païdákia (lamb chops) for which they are famous (though there are also salads and a few dips). Open for dinner (and lunch on weekends): closed Mon (winter) and part of Aug.

### THISFIO Filistron

€€€

Apostólou Pávlou 23, 118 51 Tel 21034 67554

Map 5 B1

Filistron is not really a full-on taverna but more of a light-snack café/bar with mezédes platters, a good-quality, full Greek wine list, tsipouro (the north-mainland distilled spirit), ouzo, coffees and novelty drinks like vinsanto from Santorini. The big draw is the summer roof terrace with striking views of the Acropolis. Closed Mon.

#### THISFIO Pil Poul

Apostólou Pávlou 51 and corner Poulopoúlou, 118 51 Tel 21034 23665

Map 5 81

Diners sit in tastefully decorated rooms in this former Neo-Classical mansion, with roof-terrace seating in summer. The menu offers French and Mediterranean-tinged creative cooking like beef fillet with truffles or grouper baked in champagne sauce, served by uniformed waiters. Open dinner; closed Mon.

# AROUND ATHENS

# **KESSARIANI Trata O Stelios**

Plateia Anagenisseos 7-9 161 21 Tel 21072 91533

Road Man D4

One of the best of a handful of seafood restaurants around this central square, Trata combines the virtues of fresh ingredients with efficient service, especially at crowded Sunday lunches. There's fish soup as well as the usual grilled and fried seafood. Closed Aug.

### KIFISIA Souvlakia Kifissias

(€)(€)

Othonos 99 145 61 Tel 21080 11093

Road Man D4

Souvlákia and gyros (spit-roast pork served in wraps) are the speciality at this informal eatery. Other menu choices range from hearty salads, garlic pie and marinated lamb ribs to more unusual options such as spit-roasted ostrich. Eat in or take away.

### KIFISIA Berdema

 $\mathbb{E} \mathbb{E} \mathbb{E}$ 

Vasilissis Amalias 20, 145 61 Tel 21080 13853

Road Map D4

Sister restaurant to Berdema in Kolonáki, this branch is located in the upmarket district of Kifisia. This cosy restaurant with a warm atmosphere serves traditional specialities from Northeast Greece as well as oriental dishes. The food here is unbeatable, especially signature dishes such as the spit-roasted meat with hot tomato sauce.

# PIRAFIIS Vasilenas

Aitolikoú 72. 185 45 Tel 21046 12457

Road Map D4

A well-loved haunt in a less glamorous part of Piraeus. Vasilenas has undergone a comprehensive refurbishment. Set menus are rarely good value in Greece but this one - consisting of 16 courses - is. It features meat choices in addition to the fish and seafood repertoire. Open dinner; closed Sun, part of Aug.

# PIRAEUS Jimmy and the Fish

**a** 

國目

 $\mathbb{E} \mathbb{E} \mathbb{E}$ 

 $\mathbb{C}$ 

Aktí Koumoundoúrou 46, Mikrolímano, 185 33 Tel 21041 24417

Road Map D4

Among various waterside establishments at Mikrolímano, Jimmy and the Fish with its Hellenic blue and white decor has the best position, some of the best service and seafood, in a see-and-be-seen environment. Fish, salads, grilled octopus and steamed mussels all feature on the menu. Book ahead at weekends

### PIRAEUS Achinos

Aktí Themistokléous 51, 185 34 Tel 21045 26944

Road Map D4

This split-level restaurant built against a seaside cliff is a mezedopolío strong on seafood, offering good value in a somewhat touristy area near the Naval Museum. If you order scaly fish you'll exceed the stated price category but you can fill up perfectly well on less expensive vegetarian and seafood platters.

Key to Price Guide see p284 Key to Symbols see back cover flap

# PIRAFUS Kollias

Stratigoù Plastira 3 Tamboùria district 187 56 Tel 21046 29620

Road Man D4

It's worth the trek to this out of the way seafood specialist hidden behind an apartment block. Owner-chef Tassos Kollias sources shellfish and other seafood delicacies like sea urchins, oysters and barracuda from across the country for mezédes to accompany more usual scaly fish. Closed Sun dinner: two weeks Aug.

### PORTO RAFTI Psaropoula-Bibikos

SI TO P

PPP

Leofóros Avlakíou 118, 190 09 Tel 22990 71292 Road Map D4 Ideally placed in this family beach resort for a tasty lunch after touring the ruins at Brauron, the long-running Psaropoula-Bibikos restaurant offers seafood mezédes followed by grilled fish or meat plus a few mageireftá dishes

RAFINA loakeim

of the day

**€**€

Harbourfront, 190 09 Tel 22940 23421

Road Map D4

One of the best – and priciest – of several seafood tavernas around Rafína's scenic harbour, loakeim has been around since the 1950s. Try the grilled or fried fish garnished with leaf salads or kritamo (rock samphire), and the various bean-based *mezédes*. Popular with locals. Closed Tue

### RAFINA Kayouria tou Asimaki

€€€

Harbourfront 190 09 Tel 22940 24551

Road Map D4

Kavouria tou Asimaki is the first restaurant you come to as you descend to the harbour from Rafina main square. Not to be bypassed, it is considered by many to be the town's finest. The kitchen serves a cornucopia of fish and seafood, but there are also some good Greek meat specialities on the menu. Splendid views of the port and sea beyond.

### SOUNIO Syrtaki

2km (1 mile) north of Poseidon Temple, 195 50 Tel 22920 39125

Road Man D4

One of the closest non-touristy tayernas to the ancient site, this has a traditional menu featuring various pittes (turnovers) as mezédes and spit-roasted meat and grilled fish for mains. The shaded terrace has sweeping views of the sea

# VARKIZA Island

æ P

€€€€

Km 27 on Athens-Sounio road, 166 72 Tel 21096 53563

Road Map D4

Island is a combination bar/restaurant/club on a clifftop, which attracts a glamorous clientele. The cuisine is modern Mediterranean, along with a tapas bar; booking is vital at weekends (seatings from 9pm on). The club, with dance floor, only gets going after midnight. Open dinner May–Oct.

# THE PELOPONNESS

# ANCIENT CORINTH Archontikó

€€€€

Paralía Lechaiou, 200 06 Tel 27410 27968

Road Man C4

Overlooking the coastal road, about 3.5 km (2 miles) west of town, near the Lechaion archaeological site, this taverna offers well-prepared meat dishes and mezédes. Specialities include kokkinistó Archontiko, a wine-based meat stew with mushrooms, and cockerel kokkinistó with pasta. Popular with locals, so book ahead. Open lunch (weekends only).

# GIALOVA, NEAR PYLOS Chelonaki

河 乗 月

€€€

Waterfront, 240 01 Tel 27230 23080

Road Map 85

The seafront 'Little Turtle' looks out over the serene waters of the Navaríno Bay, which is particularly beautiful at sunset. Home-made food, fresh fish, and a friendly, laid-back atmosphere make it popular with unhurried locals and tourists alike. Occasional live music. Rooms are also available.

# GYTHEIO I Gonia

(€)(€)

Harbourfront, 232 00 Tel 27330 22122

Road Map C5

This well-established tayerna overlooks a picturesque harbour dotted with traditional fishing boats. On offer is a good selection of barbecued meat and fish dishes, as well as typical Greek appetisers; specials include freshly caught fish of the day. The atmosphere here is warm and the service friendly.

# **GYTHEIO Saga**

**国 &** 翻

(€)(€)

Odós Tzanetáki, opposite Marathonísi, 232 00 Tel 27330 23220

Road Map C5

From ground-floor premises under the eponymous French-Greek-owned pension, this restaurant spreads tables across the narrow pavement and along the sea wall opposite. Excellent for fresh fish, with a wide choice in the chiller cabinet – including several types of sea bream – plus fish soup, shrimp saganáki with cheese, and charcoal-grilled octopus.

**ILIAS** Irene Krestena, Ilias Tel 26250 24833

Road Map C4

Irene restaurant prides itself on producing delicious. Greek home-made dishes, Locally sourced ingredients are used such as seasonal vegetables and oil from the Peloponnese. Wash it all down with some local wine and take in the fine Greek hospitality as well as the great views.

# KALAMATA Kríni

Evangelistrias 40, 241,00 **Tel** 27210,24474

Road Man C5

Set in the up and coming Marina neighbourhood, Krini is a cosy taverna open most of the year providing a good selection of fish and seafood, as well as more traditional meat grills and mageireftá. Good wine, service and hospitality. Closed Sun

# KORONI Kagkelários

Harbourfront, 240 04 Tel 27250 22648

**Road Map** C5

Situated by the water's edge in the small harbour of Koroni, this very popular fish taverna and *ouzeri* has fresh seafood delivered directly from the owner's small boat each evening. Specialities include small fish, lobster with pasta, and sea-urchin salad, but its signature dish is plain octoous. cooked to perfection.

# **KOSMAS Maleatis Apollion**

**∌** & ∰

€€

Central plateía, 210 52 Tel 27570 31494

Road Map C5

The mountain village of Kósmas, just below a pass through the Párnon range, makes an ideal lunch stop when travelling between Geráki and Náfplio. Of several tavernas on the leafy and beautifully paved square, Máleatis Apollion offers good mountain food such as bean soup and local lamb and goat. Wonderfully cool in summer.

# **KYPARISSI Tíris**

€€

Mitrópoli district, north side of bay, 230 52 Tel 27320 55260

Road Map C5

A delightful family-run taverna, where several relatives help out in the kitchen from noon until late. The speciality is excellent seafood and fish, but there are also meat grills and a *mageireftá* dish of the day. Friendly service and superb value.

### LYGOURIO Leonídas

€€

Village centre, 210 52 Tel 27530 22115

Road Map C4

Leonidas offers hearty Greek dishes (grills, stews and *mageireftá*) with a home-cooked flavour, in a rustic taverna and garden. Immensely popular with both the audience and performers at the Epidaurus theatre 4 km (2.5 miles) away. The walls are decorated with photos of famous patrons – actors, presidents and prime ministers. Book ahead.

# METHONI Klimatariá

Odós Miaoúli, 240 06 Tel 27230 31544

Road Map B5

This family-run establishment is famed for its beautifully prepared and extensive range of mezédes and mageireftá, featuring both traditional dishes with a twist and exotic dishes, with plenty for vegetarians. There's a small, romantic, flower-filled courtvard with vine-covered perpolas. Excellent wine.

# MONEMVASIA Matoúla

Inside the Kástro, 230 70 Tel 27320 61660

Road Man C5

Opened in 1950, Matoúla is traditional inside, with old photos of Monemvasiá, however most diners gravitate towards the walled garden, which is partly shaded by trees and overlooks the sea and red-tiled roofs of Kástro. Try

# MONEMVASIA Skorpiós

South coast road, Géfvra district, 230 70 Tel 27320 62090

simple dishes such as local macaroni, pastítsio and fresh fish.

**∅ € ₹ € € €** 

South of the bridge linking the mainland with the rock of Monemvasiá is Skorpios, with seating outside and unimpeded views towards the rock. Good *mezédes* like *tzatzíki* and *tyrokafteri* (spicy cheese dip) and simple small fish like marinated dávros and *atherina* are served. Good wine.

### NAFPLIO Ta Fanária

**1** 

**國 第 目** 

€€

€€€

Staïkopoulou 13, corner Soútsou, 211 00 Tel 27520 27141

Road Map C4

This long-running restaurant offers outdoor seating under climbing vines; indoor seating is limited and for winter only. Ta Fanária is best for lunch when mageireftá such as moussakás and soutzoukákia emerge fresh from the oven. There's good retsina from Mégara to wash it all down.

# NAFPLIO Ómorfo Tavernáki

Vassilísis Ólgas 16, 211 00 Tel 27520 25944

Road Map C4

This taverna on one of old Náfplio's narrower lanes is famous for its kolokotroneïko (pork in a wine sauce), bekri mezé (pork morsels in red sauce), and spetzofäi (sausage and pepper stew), plus grills and seafood. Cheerful decor, reliable quality and speedy service, with seating inside and on the lane.

### PATRA Mýthos

**∅** & **≡** 

€ €

Trión Navárhon 181, corner Ríga Feraíou, 262 22 Tel 26103 29984

Road Map C4

Pedestrianized Trión Navárhon, linking the fishing port with Áyios Andréas basilica, is home to numerous tavernas. One of the best and oldest is Mýthos, with imaginative lighting and antiques. The proprietress serves up pittes (turnovers), salads and pasta dishes. There's a separately managed beer bar on the top floor. Open dinner. Closed Aug.

# PLAKA LEONIDIOU Bekárou (Michael & Margaret)

**運 と 赤** 

**©©© Road Map** C5

Harbourfront, 223 00 Tel 27570 23455

noad map Cs

Run by the Bekárou clan since 1830, this taverna is named after the current owners. It is an atmospheric, historic seafront taverna in the picturesque centre of the port. Fresh fish is on offer (though squid may be frozen). Try the sweet-tasting local tsakoniki aubergines.

# PYLOS Gregory's

■ 無 ■

€€

Odós Georgiou Krasánou, 240 01 Tel 27230 22621

Road Man 85

An unassuming, old-fashioned taverna hidden away on a quiet back street above the main square of Pylos, serving traditional Greek mageireftä – including goat and kokkinistö (meat stewed with wine) – plus local pasta, grilled meat and grilled fish. At the back is a oleasant garden. open to diners in the summer.

### RIO Téssereis Epochés

**A** 

€€€

Somerset 64, 265 00 Tel 26109 94923

Road Map C4

The "Four Seasons" taverna is just 10 minutes from Pátra main train station, and offers romantic open-air dining on attractive wooden decking surrounded by colourful flowers. A good choice of *mezédes* is available, alongside some thoughtful interpretations of Mediterranean cuisine. Efficient, friendly service. Closed Mon.

### SPARTI Elvsé

Konstantínou Palaiológou 113, 231 00 Tel 27310 29896

Road Map C5

€ €

This elegant restaurant with pastel-pink decor offers a good range of traditional Greek casseroles and grills, made from sheep, goat and game, and seasoned well. There are also delicious vegetable and fish dishes. Dine outside in the summer

### VYTINA Ta Kókkina Pitharia

國目

€€€

Town centre, 220 10 Tel 27950 22540

Road Map (4

Situated near the centre of town, this taverna has a cosy, stone-walled interior with an impressive fireplace. A wide range of local specialities include rabbit, hare or venison stifádo, roast wild boar in a claypot, kioulmbási (lamb with garlic and graviera cheese) and argeítiko (lamb cooked in the oven for 14 hours). Vegetarians will find plenty to eat, too.

# CENTRAL AND WESTERN GREECE

# AGIOS DIMITRIOS (PILIO) Ta Pénte Platánia

**A** 

€€€

Plateía Xyróvrysi, 370 12 **Tel** 24260 32140

Road Map D3

Set on a lovely, terraced plaza in this quiet village 2 km (1 mile) above Agios Ioánnis, this seasonal grillhouse serves up reasonably priced, simply presented chops and vegetarian *mezédes* at tables under the five plane trees after which it is named.

# AGIOS IOANNIS (PILIO) Poseidónas

■ 乗

€€€

On shore road, 370 12 Tel 24260 31222

Road Map D3

A rarity in a resort such as Agios Ioánnis, Poseidónas is a year-round fish taverna, the oldest one here, with a guaranteed source of fresh seafood. Fish is plainly prepared and reasonably priced. The speciality is kakaviá (fish soup), which should be ordered in advance.

### ARACHOVA Panagióta

厘

€)

Top of village, 320 04 Tel 22670 32735

Road Man C3

This taverna up near Agios Geórgios church is a good place to sample local specialities in a white-tablecloth environment, away from the commercialization of the main road. Dishes include chicken soup, stewed lamb, and cheese-based recipes. Closed Mon-Fri Jul-Sep.

### **DELPHOI** Vakchos

€€€

Apollonos 31, Fokida, 330 54 Tel 22650 83186

Road Map C3

Located on the upper street in Delphoi town centre, this charming, family-run taverna serves traditional Greek food and a good selection of wines and spirits. The terrace is open all year round and boasts splendid views over the hills and the Gulf of Corinth beyond.

# DIAVA (KALAMPAKA ENVIRONS) Neromylos

₽ st P

€€€

Pigí Goúra, top end of Diáva village, 422 00 Tel 24320 25224

Road Map B2

This village taverna in a former watermill some 4 km (2.4 miles) southwest of Kalampáka is a favourite with local families. The summer terrace seating is attractive. Besides trout, high calibre ingredients include their own meat and *galotyri* as well as vegetarian *mezédes*. Open dinner, Sun lunch; closed Mon in low season.

### **ELATI Sta Rizá**

**A** 

€€€

Village centre, 420 32 Tel 26530 71550

Road Map B2

Opened in 2005, Sta Rizá has quickly gained a reputation for good local cuisine, with such dishes as zygoúri (lamb stew) and lachandpita (green vegetable turnover) coming to the fore. Weather permitting, there's table seating out on the terrace with full views of the Gamíla summit-ridge. Closed Tue.

### **GALAXIDI** Albatross

€€€

Inland, on the road between the two churches, 330 52 Tel 22650 42233

Road Map (3

The cheapest and one of the best tavernas in Galaxidi offers good mageireftá from a brief daily menu. This might include octopus, spinach/cheese pie, rabbit stew, pale taramosaláta and the house speciality samári (pancetta in savoury sauce). Limited quantities are cooked and reservations are not taken, so get there early.

### GAVROS (KARPENISSI REGION) To Spíti tou Psará



€€€

On through road, 360 75 Tel 22370 41202

Road Man C3

"The Fisherman's House" might seem an odd name for this taverna at the bottom of the valley between Megálo Hório and Mikró Horió, but if receives top marks for its grilled trout, as well as pittes, dips, vegetable starters and local wine. Summer seating on the rear terrace overlooks the riverside trees.

# IOANNINA Fýsa Roúfa

EE.

Avéroff 55, 452 21 Tel 26510 26262

Road Map B2

Slightly elevated prices for mageireftá such as baked fish, suckling pig and spetzofáï are amply justified by the calibre of the cooking, quick service and large portions. Unusually, there's also plenty of desserts at this busy venue. Cosy loft seating for winter and decorated with old photos from Parga, the proprietor's birthplace. Open 24 hours a day.

# **IOANNINA** To Agnanti

A ⊕ P ■

€€€€

Pamvotides 2, Molos, 452 21 Tel 26510 22010

Road Map B2

In the centre of town, with a large terrace overlooking Lake Pamvotis and the Isle of Ali Pasha, this sophisticated restaurant serves regional specialities, such as smoked trout and armáki limonato (lamb in lemon sauce), made from locally-sourced ingredients. This is a popular venue for wedding receptions.

### KALAMPAKA Archontariki

も国月

€€

Town Centre, 422 00 Tel 24320 22449

Road Map B2

Located opposite the post office in the centre of Kalampáka, this eatery has a spacious dining room with floor-to-ceiling windows, and a front terrace. The typical Greek taverna fare includes choriátiki saláta (Greek salad), gemistá (tomatoes and peppers stuffed with rice) and kokkinisto (beef cooked in a thick red sauce).

### KASTRAKI Parádeisos

**建** 

€€€

Main through road, below village centre, 422 00 Tel 24320 22723

Road Map B2

Most of Kastráki's dozen or so places to eat are psistariés (grillhouses); the best is probably Parádeisos, with fine views from its terrace. Here you can feast on kebab (loose chunks, not wrapped in pitta), red-bean salad, red peppers and a beer.

# **KATIGIORGIS Flísvos**

**国** 

€€

On the beach, 370 06 **Tel** 24230 71071

Road Map D3

Both mageireftá and famously fresh fish are served at tables on the sand, with only slightly bumped-up prices considering the number of excursion boats that call here from Skiáthos. Dishes might be garnished with ftéri (fried fern) and tsitsiravla (marinated terebinth shoots). Closed Nov–Mar.

# KIPOI Stou Miháli

F2

€€€

South edge of village, on through road, 440 10 Tel 26530 71630

Road Map B2

The only full-service taverna for quite some distance around is fortunately excellent, with an emphasis on traditional Zagorian *pittes*, game like wild boar and venison, broad beans with greens and more conventional stews, all washed down with a purplish wine. Seating outdoors in summer, otherwise indoors near a fireplace.

### **KONITSA** To Déndro

**∌** 🗊 P

€

At sharp bend in town access road from main highway, 441 00 Tel 26550 23982

Road Map B

To Déndro takes its name from the enormous plane tree out the front, nurtured by the burbling fountain. The restaurant is strong on baked goat (gástra) or lamb, proprietor Yiannis's famous féta psiti (baked cheese spiked with hot green chillies) and good wine from Zitsa.

### KONITSA Bourazani

國

€€

54 km from Joannina towards Konitsa Tel 26550 61283

Road Map B2

Bourazani is located just a stone's throw away from the environmental park in Konitsa. A wide variety of dishes are available, all made using fresh, organic produce. The dishes based around deer or rabbit come highly recommended. Open all year round.

# KORONISIA Myrtariá (Paténtas)

**國**爾 **国** 

**●●●●** 

Shore road, south flank of village, 471 00 Tel 26810 24021

Road Map B3

On the shore of the Amvrakikós Gulf 25 km (15.5 miles) southwest of Arta, sleepy Koronisía, an island joined to the mainland by a long causeway, is a favourite destination of seafood enthusiasts. Myrtariá is the most consistently open and reliable taverna, with fair prices for impeccably prepared sole, mullet and the famous gulf-raised prawns.

### LAMIA Ouzou Mélathron

---

Aristotélous 3, up steps from Plateía Laoú, 351 00 **Tel** 22310 31502

Road Map C3

Housed in a building which dates back to 1891, with a stunning interior for winter seating and an alluring summer courtyard, this restaurant serves up rich Middle-Eastern and Macedonian recipes. Many dishes are cheese- or fishbased. Wash mains down with Limnos wine and enjoy the complimentary dessert crôpes.

### MILINA (PILIO) Sákis

**F** 

**©©** 

South end of waterfront, 370 06 **Tel** 24230 66078

Road Map D3

Sákis is a consistently good, traditional eatery with reasonable prices. You can assemble a tasty meal of seafood, plus two or three *mezédes* and wine and still have change from a 20-euro note. Try *gávros* (anchovy) or *soupiés* (cuttlefish).

### MONASTIRAKI Iliónoulos

€€€

11 km (7 miles) east of Nafnaktos: east end of village on gulf shore 330 56. Tel 26340 52111

Road Man (3)

This, the most celebrated of a handful of tavernas in an attractive gulf-side village, has a superb selection of fish, plus a few shellfish appetizers and home-made pittes. For a pre- or post-prandial swim, there's a pebble beach just helpow the putdoor seating servace. Closed Sun (winter)

### **NAFPAKTOS Papoúlis**

■ 乗 ■

■ ••

Pedestrian zone, old port, 303 00 **Tel** 26340 21578

Road Map (3

This popular, genuine ouzeri, near the mosque, offers a good mix of meat and seafood (not over-fried or oily, as is common), local wine and, of course, ouzo. There's seating indoors, including some tables with sea views, and outside in the pedestrian zone.

# NEO MIKRO HORIO (KARPENISSI REGION) To Horiátiko

Central plateia, 360 75 Tel 22370 41257

Road Map (3)

To Horiátiko is a popular, reliable eatery for grilled meat that draws customers from miles around. Other dishes include fasolákia (French beans), sausages, tzatziki and various turnovers. The staff cope well with the crowds, and it is popular for weddings and parties. Closed Mon.

### PARGA Golfo Beach

河 肃 月

€€

Behind Gólfo cove. 480 60 Tel 26840 32336

Road Map B3

Kyria Evangelia is the heart and soul of one of the oldest tavernas in town, with a cult following for her sustaining, home-made *mageireftâ*, encompassing all the usual stews, *ntolmâdes* and dips. Golfo Beach is open from breakfast (for those staying in the rooms upstains) until 11pm. There is live music some nights.

# PARGA Kastro 1380

€€€

Town centre, 480 60 Tel 26840 32164

Road Map B3

Located at the top of the hill, at the entrance to the castle, this romantic dining spot boasts superb town and sea views. The extensive menu is made up of Greek classics and other European cuisine, and the meat and seafood dishes are excellent. The restaurant is only open for dinner but the addining bar serves drinks and snacks during the day.

# PARGA ENVIRONS: SARAKINIKO BAY Tou Christou

∄ P

€€€

Sarakiniko cove, 5 km (3 miles) below Agiá village, 480 60 **Tel** 26840 35207 or 69779 82207 **Road Map** B3

Only a few select vegetable dishes are cooked daily at this beach taverna, but quality is high and seafood (except for squid and octopus) is served fresh. Excellent micro-winery products and an eclectic moundrack are added bonuses, as it be garden with a swimming pool to keen children entertained. It's advisable to book and pre-order in peak season.

# PILIOU Dipnosofistis

€€

Tsagkarada Piliou **Tel** 24260 49825

Road Man 83

Coffee bar/restaurant Dipnosofistis opened in 1992 in one of the greatest areas of Piliou, Tsagkarada. Its founders were inspired by the mythical mountain and the harmony of the colours and the landscape. All dishes are traditional Greek in style and home-made. There are also sweets to buy and take home as a tasty reminder.

### PINAKATES Drosiá (Tou Papa)

**3** 

€€€

Far west edge of village, 370 10 Tel 24230 86772

Pond Man

The fare at this popular hangout – including leafy ntoImádes and gidha lemonáti (lemon–sauce goat) – uses local, free-range meat and poultry. Excellent mezédes are available (off-menu) to accompany a karafáki (vial) of tsipouro or a jug of their deceptively potent red wine.

### PORTARIA Kritsá

**a a** 

Central plateía, 370 11 Tel 24280 90006

Road Map (3

On the ground floor of the eponymous hotel, this restaurant provides similarly high standards, with large portions, professional service, an elegant environment including table linens and specialities such as parsley-purée dip, Skópelos olive biscuits and a hearty rendition of spectofái, accompanied by excellent local wine.

# PREVEZA Skaloma

と m P 月

€€

Lygia Harbour, 481 00 Tel 24280 90006

Road Map B3

Affording lovely views over the fishing harbour, Skaloma serves generous portions of reasonably priced seafood. Choices include fresh squid, sardines and mussels, and the house wine is excellent. There is a neatly kept garden for outdoor dining and occasional live music.

### TRIKALA Palaiá Istoriá

**A** 

€€

Ypsilántou 3, Manávika district, 421 00 Tel 24310 77627

Road Map C2

One of the best and more consistently open of the *ouzeri* in this warren of lanes, Palaiá Istoriá displays a light touch and fair prices in dishes such as sardines, grilled portobello mushrooms and hot peppers. The interior decor features photos honouring Tríkala's favourite son, *rempétika* great Vassilis Tsitsanis.

# TRIKALA Mezedokamómata

€€

Ypsilántou 16-18, 421 00 Tel 24310 76741

Road Map C2

Opened in 1997, Mezedokamómata was the first of many small tavernas and tsipourádika (the local variant of an ouzeri) to colonize and gentrify the old tradesmen's quarter of Manávika. It's still going strong, though the food – standard fried ouzeri fare – can be heavy. There's a vast, bare-brick interior for the cooler months.

### **VOLOS Terpsis**

Kontaratou 4 385 00 Tel 24210 20123



€€€ Road Man C3

On a pedestrianized side street, four blocks back from the seafront, this friendly bar-restaurant has a chic, minimalist interior. Come here for creative Mediterranean cuisine including falafels, colourful seasonal salads and delights such as fillet steak with porcini and truffle sauce

### ZAGORA (PILIO) Pétros Lándis

**1** 

€€

Plateia Agiou Georgiou, 370 01 Tel 24260 22995

Road Map C3

Just off the cobbled path leading up from the square, this long-running taverna claims to be open all day every day. Portions of goat in lemon sauce, sausage, grilled meats, chórta and various pittes may be on the small side, but views over the church and its belfry to the Sporades islands provide ample compensation. Closed Nov-Mar.

# NORTHERN GREECE

# ALEXANDROUPOLL To Nisiótiko G. Zarifi 1 681 00 Tel 25510 20990

Road Map E1

It is worth heading 400 m (quarter of a mile) west of the ferry dock and train station area, with their overpriced tayernas, to this seafood specialist with its nautical decor. Besides the usual grilled, fried and raw scaly fish and shellfish, they serve a dill-flavoured seafood risotto. Closed Oct–May: Sun dinner, Mon.

#### KASTORIA Krontíri

PPP

Orestiádos 13 Doultsó district 521 00 Tel 24670 28358

Road Man 82

This mezedopoleio would be popular just for its lakeside setting, with tables at the shoreline (as well as indoors during winter). But what draws crowds is its impeccable cuisine based largely on local recipies – such as pickledcabbage ntolamádes, pork and cheese in a clav pot, or yeal with plums.

#### KΔVΔI Δ Ammos Taverna

€€€

Batis beach, 653 02 Tel 25102 45918

Road Map D1

Located on Batis beach, 4 km (2 miles) west of Kavála city centre, Ammos is a charming eatery serving modern Greek fare. Dishes, including meat and seafood options and colourful salads, are served at whitewashed tables overlooking the sea. Relax and enjoy the view with a glass of wine or tsipouro.

# KAVALA Pános Zafíra

€€€

Plateia Karaóli ke Dimitriou 20, 653 02 Tel 25102 27978

Road Map D1

Tavernas on this harbourside have a reputation for being touristy and overpriced, but Pános Zafíra provides fresh fish and a wide range of casserole dishes – pastitsio (macaroni pie), aubergine (eggplant) recipes, stews – to discerning locals and those waiting for an afternoon or late-night ferry.

### KOMOTINI Oinopion

(€)(€)

Plateía Eirínis 67, 691 00 Tel 25310 36082

The chef at this eatery has successfully combined local recipes with international influences, and especially delicious are the meat-based dishes. Oinopion is an airy, upstairs restaurant with tasteful, low-key decor. Closed mid-Jul-Aug.

# LITOCHORO Gastrodromío en Olympo Kentriki Plateia, 602 00 Tel 23520 21300

 $\mathbb{E} \mathbb{E} \mathbb{E} \mathbb{E}$ Road Map (2)

Most tavernas in Litóchoro, used to a stream of visitors heading quickly through town en route to the mountain, don't make a special effort; Gastrodromeo does, with good renditions of suckling pig and rabbit stew, plus a decent wine list - at a price.

# PRESPA REGION, PSARADES VILLAGE Syntrofía

層圖

€€€

Village centre, 530 77 Tel 23850 46107

Road Map B1

Syntrofía offers home-made dishes such as fasoláda (bean soup) made from the famous Préspa beans, fried fish of a species found only in the lake here, and the proprietor's own wine. If you're especially taken with the place, there are simple rooms to rent upstairs

### THESSALONIKI Aristotélous

€ €

Aristotélous 8 546 23 Tel 23102 33195

Road Map C2

This is a classic, long-running ouzerí with two arcaded salons separated by a summer courtyard dotted with marbletop tables. The fare is strong on seafood such as mydopilafo (rice with mussels), stuffed cuttlefish, and galéos skordaliá (small shark with garlic sauce). Closed Sun dinner; mid-Jul-mid-Aug.

# THESSALONIKI Ta Koumparákia Egnatía 140, 546 22 Tel 23102 71905

**F** 

Road Map C2

Hiding inconspicuously in a pedestrian zone behind the Byzantine church of the Transfiguration, this little ouzeri offers an array of Macedonian-style cuisine, including some spicy dishes and tursi (pickled vegetables), as well as the more usual salads, grills and meat dishes. Closed Sun dinner.

Key to Price Guide see p284 Key to Symbols see back cover flap

### THESSALONIKI Tiffany's

**A** 

€€

Iktinou 3 546 22 Tel 23102 74081 or 23102 74022

.

Road Man (2

Long-running meat specialist with a loyal local clientele drawn by the consistent quality of its classic menu, which includes such favourites as T-bone steak, yeal with okra and aubergine (eggplant) bourekákía (turnovers). There are outdoor tables in the pedestrian lane here.

### THESSALONIKI Tsaroúchas

■ 🟗

€€

Olymbou 78, 546 46 Tel 23102 71621

Road Map C2

This is one of the oldest and best of the city's patsatzidika (restaurants specializing in tripe-and-trotter soup – the classic Greek hangover cure). There are other choices for the squeamish, as well as Anatolian sweets such as kazandibi (upside-down baked pudding). Closed mid-Jul–mid-Auq.

# THESSALONIKI I Myrovólos Smýrni

國人民国月

€€€

Komninón 32, 546 24 Tel 23102 74170

Road Map (2

The most popular of several *ouzeris* near the west entrance of the Modiáno (covered market), I Myrovólos Smýrni serves market stallholders and manual labourers early on, office workers for lunch, and students and young people at night. Try the cheese-stuffed squid Smyripoit meathalls or scallons washed down with *stingur* or wine.

### THESSALONIKI Kamares

**21 33** 

€€€

Plateia Agiou Georgiou 11 Tel 23102 19686

Road Map C2

Located close to the Roman-Byzantine *Rotónda*, this neighbourhood favourite offers salads, attractively priced seafood and a few meat grills, accompanied by white wine from Límnos. In summer Kamares has seating beside the little park.

### THESSALONIKI Kitchen Bar

& 🗊 🗏 P

€€€

B' Port Depot, 546 27 Tel 23105 02241

Road Map C2

Sitting on the jetty of the town's harbour, this eatery occupies a restored warehouse with views of Thessaloniki's famous White Tower. Expect Mediterranean cuisine, with an emphasis on barbecued meat and fish dishes. The open-plan kitchen means you can watch the chefs at work.

# THESSALONIKI Louloudádika

**F** 

€€€

Komninón 20, 546 24 **Tel** 23102 25624

Road Map C2

The name comes from this *ouzeri's* location in the flower market, opposite the former Jewish women's baths. The decor is smart, with cheerfully painted walls and proper tablecloths and the fare is strong on seafood, includes cuttlefish, fresh scaly fish and humbler items such as bean soup and barrelled wine. Closed Sun dinner.

# THESSALONIKI Ta Nisiá

€€€

Proxénou Koromilá 13, 546 23 Tel 23210 22447

Road Map C2

Open since 1981, this upscale restaurant purveys a balanced mix of scaly fish, shellfish and meat recipes. Typical platters include *kākaviā* (fish soup), stewed octopus, roast pork in wine sauce and creative desserts. The wine list is unusually comprehensive. Pleasant interior, with island colours and decor. Closed Sun, Auq.

### THESSALONIKI To Yedi

€€€

Paparéska 13, Áno Póli Tel 23102 46495

Road Map

At the top of the old town, just below the Yedi Kule citadel, this popular ouzeri has a variable menu offering mainland dishes such as cababage ntoImádes, Piliot spetzofáï and day-pot casseroles. House ouzo, tsipouro or retsina is the norm, though there is also bottled wine. Spontaneous music sessions on bouzoù and baglamás. Open dinner. Closed Sun.

### THESSALONIKI Vrotós

**夏** 

€€€

Metropolítou Gennadíou 6, off Plateía Áthonos, 546 30 Tel 23102 23958

Road Map C2

Around the millennium Plateía Áthonos became the focus of a restaurant/ouzerí boom. Vrotós is one of the best and most popular, with something for everyone: vegetable dishes with or without cheese, meat, seafood, and a good wine list. Narrow indoor premises; reservations recommended in the cooler months. Closed Sun.

# THESSALONIKI Zythos Dore

**国** 

**©©®** Road Map C2

Tsirogiánni 7, by White Tower, 546 21 **Tel** 23102 79010 **Road Map** C2 More or less opposite the White Tower, Zythos Dore combines retro decor – marble tables, floor tiles, ceiling fans – with contemporary Greek and Continental recipes. There are lots of choices for vegetarians (vegetable soup, lentil/bean salad) as well as plenty of meat and game dishes and a wide range of bottled and barrel bea Book ahead at weekends.

### THESSALONIKI Archipélagos

æ P

€€€€

Kanári 1, Néa Kríni suburb Tel 23104 35800

Road Map C2

Archipélagos sports a nautical/marine decor complete with life jackets, oars and an aquarium. Professional service delivers scaly fish, mussels and garides saganáki (shrimp in piquant red cheese sauce) to the numerous indoor or (in fine weather) outdoor tables.

# XANTHI Ta Fanarakia

**©©** 

Georgiou Stávrou 14, 671 00 **Tel** 25410 73606

Road Map E1

The student population of the local University of Thrace guarantees a wide choice of *ouzeris* in the old quarter, especially along this pedestrianized street. The menu is written in school copybooks and the stock trade is Turkish-influenced meat platters as well as *pansetta* (pork spare ribs). Occasional improvised music nights in winter.

# SHOPPING IN GREECE

hopping in Greece can be entertaining, particularly when you buy directly from the producer. There is a wide range of shops and boutiques, as well as corner stores and department stores. Markets provide a colourful shopping experience, whether you are looking for olives, sugary sweets or traditional

handicrafts. In smaller villages, embroiderers, lace makers and potters can often be seen at work. Leather goods, carpets, rugs and jewellery are also widely available, as are religious icons. Most other goods in Greece have been imported and carry a heavy mark-up. For information on shopping in Athens see pages 114–17.

# VAT AND TAX-FREE SHOPPING

Almost always included in the price, FPA (Fóros Prostitheménis Axías) – the equivalent of VAT – is about

of VAT – is about 23 per cent in Greece.

Visitors from outside the EU who stay less than three months may claim this money back on purchases over €120. A "Tax-Free Cheque" form must be

Cheque" form must be completed in the shop, a copy of which is then given to the customs authorities on departure. You may be asked to show your receipt or goods as proof of purchase.

### **OPENING HOURS**

Allowing for plenty of exceptions, shops and boutiques are generally open on Monday, Wednesday and Saturday from 9am to 2:30pm, and on Tuesday, Thursday and Friday from 9am to 1:30pm and 5 to 9pm. Department stores remain open Monday to Friday from 9am to 9pm and Saturday from 9am to 6pm. Supermarkets, found in all but the smallest communities, are often family-run and open

long hours, typically Monday to Saturday from 8 or 9am to 8 or 9pm. Sunday shopping is possible in most tourist resorts and also in some of the suburban shopping malls in

Athens. The corner períptero (street kiosk), found in nearly every town, is open from around 7am to 11pm or midnight, selling everything from aspirins

to ice cream, as well as bus tickets and phonecards.

#### MARKETS

Tax-free shop

symbol

Most towns in Greece have their weekly street market (laïkí agorá), a colourful selection of fresh fruit and vegetables, herbs, fish, meat and poultry - often juxtaposed with shoes and underwear, fabrics, household items and sundry electronic equipment. In the larger cities, the street markets are in a different area each day. usually opening early and packing up by about 2pm, in time for the siesta. Prices are generally cheaper than in the supermarkets, and a certain amount of bargaining is also acceptable, at least for

non-perishables. This guide gives market days in the information under each town entry.

In Athens, there is a famous Sunday-morning flea market that is held around Plateía Monastirakíou and its radiating streets, which should not be missed if you are in the city (see p87).



"Brettos" distillery and liquor store, in Athens

# FOOD AND DRINK

Culinary delights to look out for in Greece include honey – the best varieties coming from the mountain villages – a wide selection of cured olives, high quality olive oil, and fresh and dried herbs and spices. A great selection of nuts is also available, including pistachios, hazelnuts and sunflower seeds.

The famous Greek feta cheese is widely available, and delicious in a salad or with rustic bread. The sweet breads and biscuits of the *zacharoplasteio* (cake and pastry shop) are another must. Sweetened with honey and syrup, Greek pastries are mouthwateringly good.

Greece is also renowned for several alcoholic drinks, including *oúzo* (an aniseed-flavoured spirit), *retsína* (a resinated wine), brandy and the firewater *tsípouro*.



Souvenir shop window in Párga, central Greece

# What to Buy in Greece

Traditional handicrafts though not particularly cheap, do offer the most genuinely Greek souvenirs Handicrafts cover a range of items from finely wrought gold reproductions of ancient pendants to rustic pots. wooden spoons and handmade sandals. Some of the country's best ceramics can be found in the markets and shops of Athens' northern suburb, Maroúsi, Brightly coloured embroidery and

wall-hangings are produced in many villages throughout Greece, where they are often seen hanging out for



at Aráchova

sale along with thick flokáti rugs, which are handwoven from sheep or goat's wool. These are made mainly in the Píndos Mountains and can also be found at Aráchova, near Delphi (see p221). In the small. rural communities crafts are often cottage industries, earning the family a large chunk of its annual income Here there is room to engage in some bartering over the price. The Shopping in Athens

section, on pages 114–17, indicates places within the capital where traditional crafts may be bought.



Gold jewellery is sold in larger towns or cities. Modern designs are found in jewellers such as Lalaounis, and reproductions of ancient designs in museum gift shops.

generally sold in shots and monasteries. They range from verv small portraits to substantial pictures. Some of the most beautiful, and expensive, use only age-old traditional techniques and materials

Irons are



Ornate utensils, such as these wooden spoons, are found in traditional craft shops. As here, they are often hand-carved into the shapes of figures and produced from the rich-textured wood of the native olive tree.

Kombolóï, or worry beads, are a traditional sight in Greece; the beads are counted as a way to relax. They are sold in souvenir shops and jewellers.

Kitchenware is found in most markets and in specialist shops. This copper coffee pot (mpriki) is used for making Greek coffee.



Leather goods

are sold throughout Greece. The bags, backpacks and sandals make useful and good-value souvenirs.



Ornamental ceramics come in many shapes and finishes. Traditional earthenware, often simple, functional and unglazed, is frequently for sale by the roads on the outskirts of Athens and the larger towns.

# SPECIALIST HOLIDAYS AND **OUTDOOR ACTIVITIES**

rafting

any organized tours and courses cater for the special interests of visitors to Greece You can follow in the footsteps of the apostle Paul or take a train ride through history: you can visit ancient archaeological sites with a learned academic as your

writing skills, draw wild flowers or paint the Greek landscape, Sailing and windsurfing holidays are available, as are walking tours and botanical and birdwatching expeditions. There are also plenty of opportunities White-water to watch sporting events. Many organized holidays include food

guide, sample Greek wine, improve your and accommodation in the price.



A scenic railway journey through the Greek countryside

# ARCHAFOLOGICAL TOURS

For those interested in Greece's ancient past, a tour to some of the famous archaeological sites can make a fascinating and memorable holiday. You can choose from an array of destinations and itineraries, all guided by qualified archaeologists. As well as visiting ancient ruins, many tours also take in Venetian fortresses, Byzantine churches and frescoes. museums and monasteries



An archaeological guided tour

en route to the archaeological sites. Andante Travels runs specialist tours guided by archaeologists, while Ramblers Holidays, ACE Study Tours, Travelsphere and Martin Randall all organize tours of Classical sites.

# WRITING AND PAINTING

With its vivid landscape and renowned quality of light, Greece is an inspirational destination for artistic endeavour. Courses in creative writing or drawing and painting are available at all levels and are conducted by professional tutors well established in their craft. Greeka.com offers a range of painting and drawing courses, as well as creative writing workshops.

# WINE TASTING

The quality of Greek wine has increased enormously in recent years, with some vineyards winning international medals, a prospect that was unlikely a decade ago. A variety of tours of vineyards

around Athens are arranged by the wine tour specialists Arblaster and Clarke

# RAILWAY HOLIDAYS

The rail network in Greece is not extensive nor is it used much by visitors, who tend to prefer the country's excellent bus system. It does, however. have one of the greatest railway journeys in Europe. on the narrow-gauge track to the mountain town of Kalávryta (see p168) from Diakoftó. A trip on this railway can be arranged as part of a larger Greek tour through Great Rail Journeys in the UK. Ffestiniog Travel also arranges tailor-made rail trips around Greece, going east as far as Alexandroúpoli (see p257).



Beautiful spring wildflowers

# **NATURE TOURS**

Much of the Greek countryside is rich in birdlife and noted for its spring flowers. The shorelines are also good for wildlife. Specialist tour operators, such as Limosa Holidays, The Travelling Naturalist, Naturetrek or Sunbird, offer package



A horse-riding holiday along the azure coast

holidays that guide visitors through the ornithology and botany of Northern Greece and the Peloponnese. The Hellenic Ornithological Society can also be contacted for advice on birdwatching in Greece.

# WALKING AND CYCLING

Greece is a paradise for walkers, particularly in the spring when the countryside is at its greenest and the wild flowers are in bloom. The hest locations are in the mountain ranges of the Taÿgetos in the Peloponnese (see p195) and the Pindos range in central Greece (see p206), where Sherpa Expeditions has both guided and self-guided tours. Trekking Hellas arranges walking holidays in these regions as well as tours to the remote mountain areas of Agrafa and Stereá, offering a harsh landscape to explore at the southern end of the Pindos range. Exodus offers a similar service in these and other regions, using its own hiking leaders and tour guides.

**Greek Options** includes walking holidays in the Máni, based in the resort of Stoúpa (*see p195*) and organized by a local travel agent. The Máni also features in the **Inntravel** programme of walking holidays, as does the Pílio peninsula (*see pp218–20*).

**Travelsphere** Offers a week's trekking in Chalkidikí (see p249), while walking and cycling trips in and around Athens, using a local company, can be booked through **Hidden Greece. Bikegreece** offers coast to coast cycling tours that are suitable for

all abilities and can also arrange tailor-made holidays for families.



Downhill skiing on Mount Parnassus

### RIDING

The Pflio peninsula (see pp218-20), home to the legendary Centaurs – half-man and half-horse – is an ideal place for a riding holiday. Ride World Wide offers two different riding itineraries. One follows a coastal route, while the other takes you into the lushly wooded hills of this unspoiled corner of Greece.

### SKIING

There are several ski centres throughout the mainland, including some within easy reach of Athens – the closest being Mount Parnassus, near Delphi (see p221). Depending on snow conditions, the season runs from the start of January to the end of April.

Costs are low compared with other European resorts, though facilities are quite basic. However, the Greek mountain resorts certainly provide an interesting alternative to the all-too-familiar names elsewhere in southern Europe.

For more information on skiing in Greece, contact the Hellenic Skiing Federation, or pick up a copy of the EOT's booklet entitled Mountain Refuges and Ski Centres; it is free from tourist offices and describes all the major ski centres

### WATERSPORTS

All along Greece's coastline. facilities for watersports are numerous. Visitors will find everything from windsurfing and water-skiing to jet-skiing and parasailing in the larger resorts, and many of the shops and beach huts that rent equipment also offer instruction, Kavaking, whitewater rafting and canoeing holidays are organized by Trekking Hellas. Canoeing and rafting trips on the Gulf of Corinth near Pátra can also be booked through Hidden Greece.



Windsurfing in the Peloponnese

# SNORKELLING AND SCURA DIVING

The amazingly clear waters of the Mediterranean reveal a world of submarine life and ancient archaeological remains. Snorkelling can be enjoyed almost anywhere along the coast, though scuba diving is restricted due to many submerged ancient artifacts. Greece is highly protective of its antiquities and it is forbidden to remove them or even to photograph them. The law was eased a little in 2006, but is still strict and you must be sure to go with a reputable company.

A list of places where oxygen equipment may be used is available from the Greek Tourist Office (EOT) (see p306). The Athens-based Aegean Dive Centre organizes diving trips along the Attica coast, and tuition is available for those with no previous diving experience.

### SAILING HOLIDAYS

Sailing holidays can be booked through charter companies either in Greece or abroad The season runs from April to late October, and itineraries range from a few days to several weeks.

Charters fall into four main



A sailboat under power along the Corinth Canal in the Peloponnese (see p167)



Scuba diver exploring the submarine life

without a skipper or crew. is available to anyone with sailing experience (most companies require at least two crew members to have a basic skipper's licence) Crewed charters range from the services of a paid skipper. assistant or cook to fully crewed vachts with every imaginable luxury. Chartering a vacht as part of a flotilla typically in a group of six to 12 vachts - provides the opportunity of independent sailing with the support of a lead boat contactable by radio Sunsail and Thomas Cook offer this kind of holiday, as well as holidays that mix cruiser sailing with shore-based dinghy sailing

> and windsurfing. Contact the Hellenic Yachting Federation for more information.

### CRUISES AND **BOAT TRIPS**

Running from April to October, cruise options range from the luxury of a large liner or handsome tall sailing ship to inexpensive mini-cruises and boat trips. The former can be booked through the big operators such as Swan Hellenic. Sunvil or Voyages of Discovery, while the tall ships belong to Star Clippers. Mini-cruises and boat trips can be organized locally and are best booked through Ghiolman Yachts or at a travel

agent on the spot. For a listing of cruise companies sailing to Greece, visit the Passenger Shipping Association website (www.discovercruises co uk)



A luxury cruise ship

# SPAS

The Greek mainland is not as well served with spas as some of the islands, such as Crete and Santorini, but several of the resort hotels on Chalkidikí (see p249) do have excellent facilities. Many tour operators feature them, including Seasons in Style in the UK.

# UNUSUAL ACTIVITIES

Not everyone wants to do a bungee-jump into the Corinth Canal, but for those who do, it can be arranged. The tour operator Hidden Greece specializes in finding places off the beaten track and also offers unusual activities. In addition to the bungee-jump they can book you two actor-guides in character as citizens from 460 BC to take you on a tour around Athens.

# DIRECTORY

# ARCHAFOLOGICAL TOURS

# **ACE Study Tours**

Bahraham Cambridge CB22 3 AP LIK Tal 01222 835055

www acestudytours coluk

# Andante Travels

The Old Barn, Old Road. Alderbury, Salisbury, SP5 3AR LIK Tel 01722 713800 www.andantetravels

# Martin Randall

Voysey House. Barley Mow Passage. London W4 4GE UK. Tel 020 8742 3355 www martinrandall com

### Ramblers Holidays

Lemsford Mill, Lemsford Village, Welwyn Garden City, Herts, ALS 7TR, UK. Tel 01707 331133 www.ramblersholidays. co uk

# Travelsphere

Compass House. Rockingham Road, Market Harborough, Leicestershire. LF16 70D, UK. Tel 0800 567 7372.

www.travelsphere.co.uk

# WRITING AND PAINTING

# Greeka.com

Makrigianni 26A, 18537 Piraeus. Tel 210 4526 900. www.greeka.com

#### WINE TASTING

# Arblaster and Clarke Wine Tours

Cedar Court, 5 College Street, Petersfield, Hampshire, GU31 4AF, UK, Tel 01730 263111. www.winetours.co.uk

# **RAIIWAY HOLIDAYS**

# Ffestiniog Travel

First Floor, Unit 6. Snowdonia Business Park. Penrhyndeudraeth. Gwynedd, LL48 6LD, UK. Tel 01766 722 957. www.festtravel.co.uk

# Great Rail Journeys

Saviour House 9 St Saviourgate. York, YO1 8NL, UK. Tel 01904 521936 www greatrail com

# NATURE TOURS

# Hellenic Ornithological Society

Vasileos Irakleion 24. 10682 Athens Tel 210 822 7937 www ornithologiki ar

# Limosa Holidavs

Suffield House, Northrepps, Norfolk, NR27 OLZ. UK. Tel 01263 578143. www.limosaholidavs. coul

### Naturetrek

Cheriton Mill Cheriton, Alresford, Hants, SO24 ONG, UK. Tel 01962 733051. www.naturetrek.co.uk

### Sunbird

26B Market Sq. Potton. Bedfordshire, SG19 1DF. UK. Tel 01767 262522. www.sunbirdtours.co.uk

# The Travelling Naturalist

PO Box 3141. Dorchester. Dorset, DT1 2XD, UK. Tel 01305 267994 www.naturalist.co.uk

# WALKING AND **CYCLING**

# **Bikeareece**

145 Kolokotroni Street. 6th floor, 18536 Piraeus. Tel 210 4282 765. www.bikegreece.com

# Exodus

Grange Mills, Weir Road, London, SW12 ONE, UK. Tel 020 8675 5550. www.exodus.co.uk

# **Greek Options**

26 High Street, Tring. Herts, HP23 5AH, UK. Tel 0844 800 4787. www.greekoptions.co.uk

# **Hidden Greece**

10 Upper Square, Old Isleworth, TW7 7BJ, UK. Tel 020 8758 4707. www.hiddengreece.co.uk

#### Inntravel

Castle Howard, York. Y060 7111 11K Tel 01653 617755 vananar inntraval co.uk

# Sherpa Expeditions

131a Heston Road Hounslow Middlesex TIMS ORE LIK Tel 020 8577 2717

www.sherpa-walkingholidays.co.uk

# Travelsphere

See Archaeological Tours.

# Trekking Hellas

10 Rethymnou St. 10682 Athens. Tel 210 331 0323. www.trekking.gr

# RIDING

# Ride World Wide

Staddon Farm, North Tawton, Devon, EX20 2BX. UK **Tel** 01837 82544 www.rideworldwide. co uk

# SKIING

# Hellenic Skiina Federation

Karagiórgi Servías 7. 10563 Athens Tel 210 323 4412.

# WATERSPORTS

# **Hidden Greece**

See Walking and Cycling.

# Trekking Hellas

See Walking and Cycling.

# **SCUBA AND** SNORKFILING

# Aegean Dive Centre

Zamanou 53 & Pandoras Glyfáda, 16674 Athens, Tel 210 894 5409. www.adc.gr

# SAILING HOLIDAYS

# Hellenic Yachting Federation

17602 Paleo Faliro, Attiki, Tel 210 940 4825. www.eio.gr

### Sunsail (in UK)

The Port House Port Solent, Portsmouth, PO6 4TH LIK Tel 02392 222300 www.sunsail coul

# Sunsail (in USA)

93 North Park Coast Boulevard Clearwater FI 33750 LISA Tel 888 350 3568 MANANAY SUNSAIL COM

# Thomas Cook (in UK)

Tel 0870 750 5711. www.thomascook.com

# CRIJISES AND BOAT TRIPS

### Ghiolman Yachts

8 Propileon St. Acropolis. Athens. Tel 210 325 5000

# Star Clippers

Olympus House, 2 Olympus Close, Ipswich. Suffolk, IP1 5I N. UK. Tel 0845 200 6145. www.starclippers.co.uk

# Sunvil

Upper Square. Old Isleworth, Middlesex, TW7 7RI UK Tel 020 8568 4499 www.sunvil.co.uk

### Swan Hellenic Cruises

Lynnem House, 1 Victoria Way, Burgess Hill, West Sussex, RH15 9NF, UK. Tel 01444 462 180 www.swanhellenic.com

# Voyages of Discovery

Lynnem House. 1 Victoria Way, Burgess Hill, West Sussex, RH15 9NF. Tel 0844 822 0802. www.voyagesofdiscovery. co.uk

# SPAS

# Seasons in Style

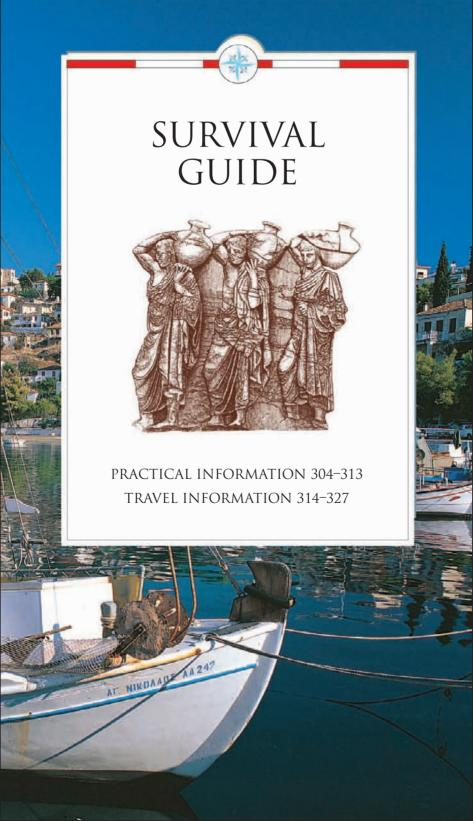
Lakeside. St David's Park. Nr Chester, CH5 3YE, UK. Tel 01244 202002. www.seasonsinstyle.com

# UNUSUAL **ACTIVITIES**

# **Hidden Greece**

See Walking and Cycling.





# PRACTICAL INFORMATION

reece's appeal is both cultural and hedonistic. Its physical beauty, hot climate and warm seas, together with the easy-going outlook of its people, are all conducive to a relaxed holiday. It does pay, however, to know something about the nuts and bolts of Greek life to avoid unnecessary frustrations – when to visit, what to bring, how to get around and what to

do if things go wrong. Greece is no longer the cheap holiday destination it once was, though public transport, vehicle hire, eating out and hotel accommodation are still relatively inexpensive compared with most west European countries. Tourist information is available through the many EOT offices (see p306), which offer plenty of advice on the practical aspects of your stay.

### WHEN TO VISIT

High season in Greece – late June to early September – is the hottest (see p49) and most expensive time to visit, as well as being very crowded. December to March are the coldest and wettest months everywhere, with reduced public transport, and many hotels and restaurants closed for the winter.

Skiing in Greece is possible from January to April, with around 20 mainland resorts to choose from (see p.298).

Spring (late April–May) is one of the loveliest times to visit – the weather is sunny but not yet debilitatingly hot, there are relatively few tourists about, and the countryside is ablaze with brightly coloured wild flowers and fresh, brilliant greenery (see pp22–3).

# WHAT TO BRING

Most of life's comforts are available in Greece, although it is advisable to take a good map of the area in which you intend to stay (see p.321), an AC adaptor

for your electrical gadgetry (see p307), sunglasses and a sun hat, mosquito repellent, any medical supplies you might need and a high factor (15 and up) suntan lotion.

Apart from swimwear, light clothing is all you need for most of the year, though a sweater or light jacket for the evening is also recommended, and is essential in May and October. During winter and spring, rainwear should be taken, as well as warm clothes. Many religious buildings have dress codes that should always be adhered to (see p307).

PASSPORT CONTROL

Greek airport passport control sign

# **VISA REOUIREMENTS**

Visitors from EU countries, the US, Canada, Australia and New Zealand need only a valid passport for entry to Greece (no visa is required), and can stay for a period of up to 90 days (there is no maximum stay for EU visitors). For longer stays a resident's permit must be obtained from the **Aliens' Bureau** in Athens, or the local police.

Any non-EU citizen planning to work or study in Greece should contact their local Greek consulate about visas and work permits.

### CUSTOMS

Visitors entering Greece from within the EU are no longer subject to any customs controls or other formalities. Limits for duty-paid goods have been similarly relaxed in

recent years, though anything valuable should be recorded in your passport upon entry if it is to be re-exported. Visitors coming from non-EU

countries may be subject to the occasional spot check on arrival in Greece.

However, visitors should be aware that the unauthorized export of antiquities and archaeological artifacts from Greece is treated as a serious offence, with penalties ranging from hefty fines to prison sentences.

Any prescription drugs that are brought into the country should be accompanied by a copy of the prescription for the purposes of the customs authorities (see pp.308–9).

On 30 June 1999, the intra-EU Duty and Tax Free Allowances, better known as Duty Free and mainly affecting such luxury items as alcohol, perfumes and tobacco, were abolished. EU residents can now import greater amounts of these goods, as long as they are for personal use.



Visitors on the beach in high summer



A family arriving at Athens airport

# TRAVELLING WITH

Children are much loved by the Greeks and welcomed just about everywhere. Baby-sitting facilities are provided by most hotels on request, though you should check this before you book in (see p261).

Concessions of up to 50 per cent are offered on most forms of public transport for children aged 10 and under, but in some cases it is 8 and under.

Swimming in the sea is generally safe for kids, but keep a close eye on them as lifeguards are rare in Greece. Also be aware of the hazards of overexposure to the sun and dehydration.

# WOMEN TRAVELLERS

Greece is a very safe country and local communities are generally welcoming. Foreign women travelling alone are usually treated with respect, especially if dressed modestly (see p307). However, like elsewhere, hitchhiking alone in Greece carries potential risks and is not advisable.

# STUDENT AND YOUTH TRAVELLERS

Within Greece itself, no concessions are offered on ferry, bus or train travel, except to students actually studying in Greece. However, there are plenty of deals to be had getting to Greece, especially during low season. There

are scores of agencies for student and youth travel including STA Travel which has 120 offices worldwide IYHF (International Youth Hostel Federation) membership cards are rarely asked for in Greek hostels but to be on the safe side it is worth joining before setting off.

Most state-run museums and archaeological sites are free to EU students with a valid International Student Identity Card (ISIC); non-EU students

with an ISIC card are usually entitled to a 50 per cent reduction. There are no youth concessions available for these entrance fees, but occasional discounts are possible with

are possible with a "Go 25" card, which can be obtained from any STA office by travellers who are under 26

International

student

# FACILITIES FOR THE DISABLED

There are few facilities in Greece for assisting the disabled, so careful planning is essential – sights that have wheelchair access are indicated at the beginning of each entry in this guide. Organizations such as Holiday Care Service, RADAR and Tripscope are worth contacting for advice. Agencies such as Accessible Travel and Leisure organize holidays specifically for



A sign directing access for wheelchairs at a Greek airport

# DIRECTORY

# GREEK TOURIST

Greek National Tourist Board Internet Site www.anto.ar

### Athens

Head Office
Tsoha 7, 11521 Athens.

Tel 210 870 7000.
Information Centre
Amalias 26, 10557 Athens.
Tel 210 331 0392.

# Australia

51–57 Pitt St, Sydney, NSW 2000. **Tel** (2) 9241 1663

### Canada

1500 Don Mills Road, Suite 102, Toronto M3B 3K4. **Tel** (1416) 968-2220

# United Kingdom and Republic of Ireland

4 Conduit St, London W1S 2DJ. **Tel** 020 7495 9300.

#### ICΛ

Olympic Tower, 645 Fifth Ave, New York, NY 10022. Tel (1212) 421-5777.

### **USEFUL ADDRESSES**

# Accessible Travel and

Avionics House, Naas Lane, Quedegely Enterprise Centre, Quedegely, Gloucester GL2 4SN. *Tel* 01452 729 739.

www.accessibletravel.co.uk

# Aliens' Bureau

Leofóros Alexándras 173, Athens. **Tel** 210 646 8103.

### Holiday Care Service

Tourism for All, Hawkins Suite, Enham Place, Enham Alamein, Andover SP11 6JS. *Tel* 0845 124 9971. www.holidaycare.org.uk

# RADAR

12 City Forum, 250 City Road, London EC1V 8AF. *Tel* 020 7250 3222. www.radar.org.uk

# **STA Travel**

52 Grosvenor Gardens, London SW1W 0AG. *Tel* 0871 702 9849. www.statrayel.co.uk

# Tripscope

The Vassall Centre, Gill Avenue, Bristol BS16 2QQ. **Tel** 0845 758 5641.

# **Holiday Essentials**



The FOT's Greek tourism emblem

For a carefree holiday in Greece **EECC** it is best to adopt the philosophy sigá, sigá (slowly, slowly). Within this principle is the ritual of the afternoon siesta a practice that should be taken seriously, particu-

larly during the hottest months when it is almost a physiological necessity. Almost everything closes for a few hours after lunch, reopening later in the day when the air cools and Greece comes to life again. The shops reopen their doors and the restaurants start filling up. At seafront locales, practically everyone partakes in the vólta, or evening stroll – a delightful Greek institution and a great way of getting to know the locals.

# TOURIST INFORMATION

Tourist information is available in many towns and villages in Greece, either in the form of government-run FOT offices (Ellinikós Organismós Tourismoú, or National Tourist Organization of Greece), municipally run tourist offices, the local tourist police (see p308), or privately owned travel agencies. The EOT publishes an array of tourist literature, including mans, brochures and leaflets on transport and accommodation - be aware though that not all of their information is up-to-date and reliable. The addresses and phone numbers of the EOT and municipal tourist offices, as well as the tourist police, are listed throughout this guide.

### GREEK TIME

Greece is always 2 hours ahead of Britain (GMT), 1 hour ahead of European countries on Central Éuropean Time (such as France), 7 hours ahead of New York. 10 hours ahead of Los Angeles and 8 hours behind Sydney.

As Greece is now part of the EU, it follows the rule that all EU countries must put their clocks forward to summertime, and back again to wintertime, on the same days, in order to avoid any confusion when travelling between countries. This should lessen the chance of missing a ferry or flight due to confusion over the time!



Entry ticket to an archaeological site

### OPENING HOURS

Opening hours tend to be vague in Greece, varving from day to day, season to season and place to place. It is therefore advisable to use the times given in this book as rough guidelines only and to check with local information centres for accurate times.

State-run museums and archaeological sites generally open from around 8:30am to 2:45pm (the major ones stav open as late as 8 or 9pm in the summer months).

Mondays and main public holidays (see p48) are the usual closing days for most tourist attractions. Locally run and private museums may be closed on additional public holidays and also on local festival days

Monasteries and convents are open during daylight hours. but will close for a few hours in the afternoon Opening times for shops are

covered on page 296, pharmacies on page 309, banks on page 310, post offices on page 313 and OTE (telephone) offices on page 312.

Most shops and offices are closed on public holidays and local festival days, with the exception of some shops within tourist resorts

The dates of major local festivals are included in the Visitors' Checklists in each main town entry in this guide.

### ADMISSION CHARGES

Most state-run museums and archaeological sites charge an entrance fee of between €1.50 and €7 Reductions are available however, ranging from around 25 per cent for EU citizens aged 60 years and over (use your passport as proof of age) to 50 per cent for non-EU students armed with an International Student Identity Card (ISIC) (see p305).

Though most museums and sites are closed on public holidays, the ones that do remain open are free of charge.

# **EVENTS**

The English-language paper Athens News has a What's On column, gazetting events all over the city and also those of special interest to children. The tourist office in Amalias Street has a free monthly English-language magazine. Now in Athens.

which details cultural events and entertainment in Athens. as does the weekly

Greek-language Athinorama (see bb118-21).

A list of Greek festivals and cultural events is given on pages 44-8, but it is worth asking your nearest tourist office about what's happening locally. Other forms of entertainment include the outdoor cinema in summer, which is very popular with the Greeks; most films are in English with Greek subtitles. There are also



A períptero, or kiosk, with a wide array of papers and periodicals



A sign about dress codes at a monastery in Metéora, central Greece

A Greek

priest

bars, discos and nightclubs in the resorts, as well as tavernas and kafeneia (coffee shops). found in every village and often the centre of social life.

# RELIGION

Greece is almost entirely Greek Orthodox The symbols and rituals of the religion are deeply rooted in Greek culture and are visible everywhere. Saints' days are celebrated throughout Greece (see p48), sometimes on a local scale and sometimes across the entire country

The largest religious minority are the Muslims of Thrace, though they constitute less than 2 per cent of the country's total population. Places of worship for other religions are mostly situated within Athens and its environs.

**ETIOUETTE** 

Like anywhere else, common courtesy and respect is appreciated in Greece, so try speaking a few words of the language, even if your vocabulary only extends as far as the basics (see pp348-52).

Though formal attire is rarely needed, modest clothing (trousers for men and skirts for women) is de rigueur for visits to churches and monasteries.

Topless sunbathing is generally tolerated, but nude bathing is officially restricted to a few designated beaches.

In restaurants, the service charge is always included in the bill, but tips are still appreciated - the custom is to | two round pins, or three

leave between 10 and 15 per cent. Public toilet attendants should also be tipped. Taxi drivers do not expect a tip, but they are not averse to them either: likewise hotel porters and chambermaids

# **PHOTOGRAPHY**

Photographic film is readily available in Greece, though it is often quite expensive in tourist areas and close to the major sights.

> Taking photographs inside churches and monasteries is officially forbidden: within museums photography is usually permitted, but flashes and tripods are often not. In most cases where a stills camera is allowed. a video camera will also be fine, but you may

have to pay an extra fee. At sites, museums or religious buildings it is best to gain permission before using a camera, as rules do vary.

# **ELECTRICAL APPLIANCES**



Two-pin adaptor, for use with all British appliances when in Greece

Greece, like other European countries, runs on 220 volts/50 Hz AC. Plugs have

round pins for appliances that need to be earthed. The adaptors required for British electrical appliances are difficult to find in Greece so. bring one with you. Similarly. transformers are needed for North American equipment.

### CONVERSION CHART

Greece uses the metric system, with two small exceptions: sea distances are expressed in nautical miles and land is measured in strémmata, the equivalent of about 0.1 ha (0.25 acre).

### Imperial to Metric

1 inch = 2.54 centimetres 1 foot = 30 centimetres 1 mile = 1.6 kilometres 1 ounce = 28 grams 1 pound = 454 grams 1 pint = 0.6 litres 1 gallon = 46 litres

### Metric to Imperial

1 millimetre = 0.04 inches 1 centimetre = 0.4 inches 1 metre = 3 feet 3 inches 1 kilometre = 0.64 miles 1 gram = 0.04 ounces1 kilogram = 2.2 pounds 1 litre = 1.8 pints

# DIRFCTORY

# **EMBASSIES IN GREECE**

# Australia

Thon Building, Kifisias Street & Alexandrias Avenue. Ambelokipi, 11523 Athens. Tel 210 870 4000.

### Canada

Gennadíou 4, 11521 Athens, Tel 210 727 3400.

# Republic of Ireland

Vassiléos Konstantínou 7. 10674 Athens Tel 210 723 2405.

### New Zealand

Kifissias 268. Xalandri. Tel 210 687 4700.

# **United Kinadom**

Ploutárchou 1, 10675 Athens. Tel 210 723 6211.

Vasilíssis Sofías 91. 10160 Athens Tel 210 721 2951.

# Personal Health and Security

Greece is one of the safest European countries to visit, with a time-honoured tradition of honesty that still survives despite the onslaught of mass tourism.

But, like travelling anywhere else, it is still advisable to take out a comprehence.

But, like travelling anywhere else, it is still advisable to take out a comprehensive travel insurance policy. One place where danger is ever present, however, is on the road. Driving is a volatile matter in Greece, and it now has the

highest accident rate in Europe. Considerable caution is recommended. for drivers and pedestrians.

# PERSONAL SECURITY

emblem

The crime rate in Greece is very low compared with other European countries. Nevertheless, a few precautions are worth taking, like keeping cars and hotel rooms locked, watching your handbag in public, and not keeping all your documents together in one place. If you do have anything stolen, contact the police or tourist police.

### POLICE

Greece's police are split into three forces: the regular police. the port police and the fourist police. The tourist police are the most useful for holidaymakers, combining normal police duties with tourist advice. Should you suffer a theft, lose your passport or have cause to complain about shops, restaurants, tour guides or taxi drivers, your case should first be made to them. As every tourist police office claims to have at least one English speaker, they can act as interpreters if the case needs to involve the local police. Their offices also offer maps, brochures, and advice on finding accommodation.

# LEGAL ASSISTANCE FOR TOURISTS

European consumers' associations together with the European Commission have created a programme, known as **EKPIZO**, to inform tourists of their rights. Its aim is specifically to help holiday-makers who experience problems with hotels, campsites, travel



A policeman giving directions to holiday-makers

agencies and so forth. They will furnish tourists with the relevant information and, if necessary, arrange legal advice from lawyers in English, French or German. Contact the main Athens branch for their local telephone numbers.

# MEDICAL TREATMENT AND INSURANCE

Emergency medical care in Greece is free for all EU citizens. The European Health Insurance Card, which is available from the UK Department of Health or from a main post office, covers emergencies only; private medical insurance is needed for all other types of treatment. Be aware, however, that public health facilities are limited in Greece and private clinics are expensive. Visitors are strongly advised to take out comprehensive travel insurance available from travel agents, banks and insurance brokers covering both private medical treatment and loss or theft of personal possessions. Be sure

to read the small print: not all policies, for instance, will cover you for activities of a "dangerous" nature, such as motorcycling and trekking not all policies will pay for doctors' or hospital fees direct, and only some will cover you for ambulances and emergency flights home. Paving for your flight with a credit card such as Visa or American Express will also provide limited travel insurance including reimbursement of your air fare if the agent happens to go bankrupt.

### HEALTH PRECAUTIONS

It costs little or nothing to take a few sensible precautions when travelling abroad, and certain measures are essential if holidaving in the extreme heat of summer. The most obvious thing to avoid is overexposure to the sun particularly for the fair skinned: wear a hat and goodquality sunglasses, as well as a high-factor suntan lotion. If vou do burn, calamine lotion is soothing. Heat stroke is a real hazard for which medical attention should be sought immediately, while heat exhaustion and dehydration are also serious. Be sure to drink plenty of water, even if you don't feel thirsty, and if in any doubt invest in a packet of electrolyte tablets (a mixture of potassium salts and glucose) available at any pharmacy, to avoid dehydration and replace lost minerals.







City policeman's uniform



An ambulance with the emergency number emblazoned on its side



Fire engine



Police car

Always go prepared with an adequate supply of any medication you may need while away, as well as a copy of the prescription with the generic name of the drug - this is useful not only in case you run out, but also for the purposes of customs when you enter the country. Also be aware that codeine, a painkiller commonly found in headache tablets, is

illegal in Greece. Tap water in Greece is generally safe to drink, but in remote communities it is a good precaution to check with the locals. Bottled spring water is for sale throughout the country, and often has the

advantage of being chilled. However tempting the sea may look, swimming after a meal is not recommended for at least two hours, since

be fatal. Underwater hazards to be aware of are weaver fish. iellyfish and sea urchins. The latter are not uncommon and are extremely unpleasant if trodden on. If you do tread on one, the spine will need to be extracted using olive oil and a sterilized needle. Jellyfish stings can be relieved by vinegar, baking soda, or by various remedies sold at Greek pharmacies. Though a rare occurrence, the sand-dwelling weaver fish has a powerful sting, its poison causing extreme pain. The immediate treatment is to immerse the affected area in very hot water to dilute the venom's strength.

No inoculations are required for visitors to Greece, though tetanus and typhoid boosters may be recommended by your doctor.

# **PHARMACIES**

Pharmacy sign

Greek pharmacists are highly qualified and can not only advise on minor ailments, but also dispense medication not usually available over the counter back home. Their

> premises, farmakeía, are identified by a red or green cross on a white background. Pharmacies are open from 8:30am to 2pm, but are usually closed in the afternoon and on Saturday mornings.

However, in larger towns there is usually a rota system to maintain a service from 7:30am to 2pm and from 5:30 to 10pm. Details are posted in pharmacy windows, in both stomach cramps out at sea can | Greek and English.

### EMERGENCY SERVICES

In case of emergencies the appropriate services to call are listed in the directory below. For accidents or other medical emergencies. a 24-hour ambulance service operates within Athens.

Outside Athens, in rural towns and on the islands. it is unlikely that ambulances will be on

24-hour call. If necessary natients can be transferred from local ESY (Greek National Health Service) hospitals or surgeries to a main ESY hospital in Athens by ambulance or helicopter.

A complete list of ESY hospitals, private hospitals and clinics is available from the tourist police.

# DIRECTORY

# NATIONWIDE **EMERGENCY NUMBERS**

Police Tel 100

Ambulance **Tel** 166

Fire

**Tel** 199

Road assistance Tel 210 523 0111.

Coastquard patrol Tel 108

# ATHENS EMERGENCY NUMBERS

Tourist police Tel 171.

Doctors

Tel 1434 (2pm-7am).

# **Pharmacies**

For information on 24-hour pharmacies:

**(+)** 107.

Poison treatment centre Tel 210 779 3777.

# **EKPIZO BUREAU**

# Athens branch

Valtetsíou 43-45. 10681 Athens. Tel 210 330 4444.

# Banking and Local Currency

Greece has now converted to the common European currency, the euro, which replaces the former drachma. Changing money from other currencies into euros is straightforward and can be done at banks or post offices. Even in small towns and resorts you can expect to find a car-hire firm or travel agency that will change travellers' cheques and cash, albeit with a sizeable commission. Larger towns and tourist centres all have the usual banking facilities, including a growing number of cash machines (ATMs), although customers should be aware this service may incur a fee.

# **BANKING HOURS**

All banks are open from 8am to 2pm Monday to Thursday, and from 8am to 1:30pm on Friday. In the larger cities and tourist resorts there is usually at least one bank that reopens its exchange desk for a few hours in the evening and on Saturday mornings.

Cash machines, though seldom found outside the major towns and resorts, are in operation 24 hours a day. All banks are closed on public holidays (see p48) and may also be closed on any local festival days.

# BANKS AND EXCHANGE FACILITIES

There are banks in all major towns and resorts, as well as exchange facilities at post offices (which tend to charge lower commissions and are found in the more remote areas of Greece), travel agents, hotels, tourist offices and carhire agencies. Always take your passport with you when cashing travellers' cheques, and check exchange rates and commission charges beforehand, as they vary greatly. In major towns and tourist areas you may find a foreign exchange machine for changing money at any



Foreign exchange machine

time of day or night. These operate in several languages, as do the ATMs.

# CARDS, CHEQUES AND EUROCHEQUES

Visa, MasterCard, American Express and Diners Club are the most widely accepted credit cards in Greece. They are the most convenient way to pay for air tickets, international ferry journeys, car hire, some hotels and larger purchases. Cheaper tavernas, shops and hotels as a rule do not accept credit cards.

You can get a cash advance on a foreign credit card at some banks, though the minimum amount is €44, and you will need to take your passport with you as proof of identity. A credit card can be used for drawing local currency at cash machines. At a bank or ATM, a 1.5 per cent processing charge is usually levied for Visa, but none for other cards.

Cirrus and Plus debit card systems operate in Greece. Cash can be obtained using the Cirrus system at National Bank of Greece ATMs and the Plus system at Commercial Bank ATMs.

Travellers' cheques are the safest way to carry large sums of money. They are refundable if lost or stolen, though the process can be time-consuming. American Express and Travelex are the best-known brands of travellers' cheques in Greece. They usually incur two sets of commissions: one when you buy them (1–1.5 per cent) and another when you cash them. Rates for the latter vary considerably, so shop around



Visitors changing money at a foreign exchange bureau

before changing your money. Travellers' cheques can be cashed at large post offices (see p313) – an important consideration if you are travelling to a piral area or remote island

Eurocheques, available only to holders of a European bank account in the form of a chequebook, are honoured at banks and post offices throughout Greece, as well as many hotels, shops and travel agencies. There is no commission charged when cashing Eurocheques, though there is an annual fee of about £8 for holding a European account and a fee of about 2 per cent. for each cheque used. All fees are debited directly from the account.

# DIRECTORY

To report a lost or stolen credit card call the following numbers collect from Greece:

American Express Tel 00 44 1273 696933.

Diners Club
Tel 00 44 1252 513500

MasterCard

**Tel** 00 800 11887 0303.

**Tel** 00 800 11638 0304.

To report lost or stolen travellers' cheques call the following numbers collect from Greece:

American Express Tel 00 800 44 127569.

Travelex

Tel 00 800 44 131409.

Visa

Tel 00 800 44 131410.

#### THE FLIRO

The Euro (€) is the common currency of the European Union. It went into general circulation on 1 January 2002, initially for twelve participating countries, including Greece (the Greek drachma was

phased out in March 2002). EU members using the Euro as sole official currency are known as the Eurozone. Several EU members have opted out of joining this common currency. Euro notes are identical throughout the Eurozone countries, each one

including designs of fictional architectural structures and monuments. The coins have one side identical (the value side), and one side with an image unique to each country. Both notes and coins are exchangeable in each of the participating Euro countries.

# Bank Notes



The euro has eight coin denominations: \$\xi2\$ and \$\xi1\$; 50 cents, 20 cents, 10 cents, 5 cents, 2 cents and 1 cent. The \$\xi2\$ and \$\xi1\$ coins are both silver and gold in colour. The 50-, 20- and 10-cent coins are gold. The 5-, 2- and 1-cent coins are bronze.







# Communications



Post office logo

The Greek national telephone company is the OTE (Organismós Tilepikoinonión Elládos). Telecommunications have improved dramatically in recent years, and now there are direct lines to all major countries. These are often

better than local lines, but the rates are among the highest in Europe. Greek post is reasonably reliable and efficient, especially from the larger towns and resorts; faxes are also easy to send and receive. The Greeks are avid newspaper readers, and in addition to a vast array of Greek publications, there are also a few good English-language papers and magazines. Foreign newspapers are also available.

# **TELEPHONES AND FAXES**

Public telephones can be found in hotel fovers and telephone booths, but as more and more people have mobile (cell) phones, the public phone booth is becoming less popular and less widely available. Longdistance calls are best made in a telephone booth using a phonecard - available at any kiosk in a variety of different values. Call charges are variable, but in general local calls are cheap, out-of-town domestic calls are surprisingly expensive, and long-distance calls are extortionate. To

prevent unpleasant surprises, you can ring the operator first to find out specific rates, as well as information about peak and cheap times, which vary depending on the country you are phoning.

Ship-to-shore and shore-to-ship calls can be made through INMARSAT; for information on this service contact the marine operator from Greece on 158.

Faxes can be sent from a few city post offices, and some car-hire and travel agencies, though expect to pay a heavy surcharge wherever you go. The easiest way to receive a fax is to become friendly with your nearest car-hire or travel agency – both will usually oblige and keep faxes aside for you.

### RADIO AND TV

With three state-owned radio channels and a plethora of local stations, the airwaves are positively jammed in Greece, and reception is not always dependable. There are many Greek music stations to listen to, as well as classical music stations such as ERA-TRITO, one of the three state-run channels, which can be heard

on 95.6 FM. Daily news summaries are broadcast in English, French and German, and with a shortwave radio you will be able to pick up the BBC World Service in most parts of Greece. Its frequency varies, but in the Greater Athens area it can be heard on 107.1 FM. There is another 24-hour English-language

A public area it can be heard on 107.1 FM. There is anothe 24-hour English-language station, Galaxy, which is

Greek TV is broadcast by two state-run, and several privately run, channels, plus a host of cable and satellite stations from across Europe. Most Greek stations cater to popular taste, with a mix of dubbed foreign soap operas, game shows, sport and films. Fortunately for visitors, foreign language films tend to be subtitled rather than dubbed. Satellite stations CNN and Euronews televise international news in English as it breaks around the clock. Guides that give details of the coming week's television programmes are published in all the English-language papers.



A pictorial telephone card

#### USING A PHONECARD TELEPHONE IN GREECE





The standard bright yellow post box

# NEWSPAPERS AND MAGAZINES

The trusty corner períptera (kiosks), bookshops in larger towns and tourist shops in the resorts often sell dayold foreign newspapers and magazines, though the markup is substantial. A much cheaper, and also widely available option, is the English-language paper published in Athens. Athens News, which is printed weekly and issued on Fridays. The Odvssev, a bi-monthly, glossy magazine, is available in most resorts as well as the capital. These two publications are excellent sources of information on local entertainment, festivals and other cultural goings-on, while also providing decent coverage of domestic and international news events. The most popular Greek

language newspapers are Eleftherotypía, Eléftheros Týpos and Kathemeriní.

### POST

Greek post offices (tachydromeia) are generally open from 7:30am to 2pm Monday to Friday, with some main branches, especially in larger towns or cities, staying open as late as 8pm (main branches occasionally open for a few hours at weekends). All post offices are closed on public holidays (see p48). Those with an "Exchange" sign will change money in addition to the

Post boxes are usually bright yellow; those with two slots are marked *esoterikó*, meaning domestic, and *exoterikó*, meaning overseas. Bright red post boxes are reserved for express mail, both domestic and overseas. Express is a little more expensive, but cuts delivery time by a few days.

Stamps (grammatósima) can be bought over the counter at post offices and also at períptera, the latter usually charging a 10 per cent commission. Airmail letters to most European countries take three to six days, and anywhere from five days to a week or more to North America, Australia and New Zealand. If you are sending postcards allow additional time for reaching any destination.

The poste restante system – whereby mail can be sent to,

and picked up from, a post office – is widely used in Greece. Mail should be clearly marked "Poste Restante", with the recipient's surname underlined so that it gets filed in the right place. A passport, or some other proof identity, is needed when collecting the post, which is kept for a maximum of 30 days before being returned to the sender.

If you are sending a parcel from Greece to a non-EU country, do not seal it before going to the post office. The contents will need to be inspected by security before it is sent, and if the package is sealed they will unwrap it.

The main post offices in the centre of Athens are indicated on the Street Finder map (see pp122–35) at Plateía Omonoías, Plateía Syntágmatos and on Aiólou.

# DIRECTORY

### Domestic Calls

**Tel** 11888 (directory assistance for local calls anywhere in Greece).

### International Calls

**Tel** 139 (international operator and directory assistance).

# International Calls from Greece

Dial 00, the country code (a list is given below), the local area code (minus the initial 0) and then the number itself.

Australia 61

Ireland 353.

New Zealand 64

UK 44

USA & Canada 1.

# International Calls to Greece from Abroad

Dial the international access code (a list is given below), 30 (country code), the area code then the number itself.

Australia 0011.

Ireland, UK & New Zealand 00.

USA & Canada 011.



Athenians reading newspapers on a clothes line at a street kiosk

# TRAVEL INFORMATION

Olympic Airlines

passenger aeroplane

Reliably hot, sunny weather makes Greece an extremely popular destination for holiday-makers, particularly from the colder parts of northern Europe. During high season

(May to October) there are countless flights, bringing millions to the shores of

Greece. For those with more time, it is also possible to

reach Greece by car, rail and coach. Travelling on the Greek mainland is easy enough. There is an extensive bus network reaching even the tiniest communities, with frequent services

on all major routes. Greece's rail network is skeletal by comparison and, aside from the intercity expresses, service is much slower. Travelling around by car offers the most flexibility,

allowing the visitor to dictate the pace, and to reach places that are not accessible by public transport. However, road conditions are variable

and in remoter parts can be rough, pot-holed and dangerous (see p322). Some of the larger centres and popular tourist destinations can also be visited by plane from Athens and Thessaloníki.

# GETTING TO GREECE BY AIR

The main airlines operating direct scheduled flights from London to Athens and Thessaloníki are **Olympic** 

Airlines (the Greek national airline) and British Airways.

Athens' Elefthérios Venizélos airport handles all international and domestic flights. The previous airport (Hellinikon) is no longer in use.

From Europe, there are around 20 international airports in Greece that can be reached directly. On the mainland, only Athens and Thessaloniki handle scheduled flights. The other mainland international airports – Préveza, Kalamáta and Kavála – can be reached directly only by charter flights. From outside Europe, all

scheduled flights to Greece arrive in Athens, although only a few airlines offer direct flights – most will require changing planes, and often airlines, at a connecting European city.

There are direct flights daily from New York operated by Olympic

and Delta.
From Australia,
Olympic Airways
operates flights out of
Sydney, Brisbane and
Melbourne. These
generally necessitate a
stop-off in Southeast
Asia or Europe, but there
are two direct flights a
week from Australia,

shopping which leave from Melbourne and Sydney.
Flights from New Jealand are also via Mel-

bourne or Sydney. Other carriers with services from Australasian cities to Athens include Singapore Airlines and KLM.



Check-in desks at Athens' Elefthérios Venizélos Airport

# CHARTERS AND PACKAGE

Charter flights to Greece are nearly all from within Europe, and mostly operate between May and October. Tickets are sold by travel agencies either as part of an all-inclusive package holiday or as a flight-only deal.

Although they tend to be the cheapest flights available, charters do carry certain restrictions: departure dates cannot be changed once booked and there are usually minimum and maximum limits to one's stay (typically between three days and a month). And if you plan to visit Turkey from Greece, bear in mind that charter passengers can only do so for a day trip; staying any longer will forfeit the return ticket for your flight home from Greece.



Athens' Elefthérios Venizélos International Airport



Booking agency in Athens

# **FLIGHT TIMES**

Flying to Athens from London or Amsterdam takes about 3.5 hours: the journey time from Paris and Berlin is around 3 hours the trip from Berlin being a little quicker. From Madrid it takes just over 4 hours and from Rome a little under 2 hours. There are direct flights to Athens from New York which take 10 hours although a non-direct flight can take more than 12. From Los Angeles the flight's duration is from 17 to 19 hours, depending on the European connection. From Sydney, via Bangkok, it is a 19-hour flight.

# **AIR FARES**

Fares to Greece are

generally at their highest from June to September, but how much you pay will Departure gate symbol depend more on the type of ticket you decide to purchase. Charters are usually the cheapest option during peak season, though discounted scheduled flights are also common and worth considering for longer visits or during the low season, when there are few charters available. Reasonable savings can also be made by booking an APEX (Advance Purchase Excursion) ticket well in advance but, like charters, these are subject to minimum and maximum limits to one's stay and other

restrictions. Budget travellers can often pick up bargains through agents advertising in the national press, and chean last-minute deals are also advertised on Teletext and Ceefax in the LIK Whoever you book through, be sure that the company is a fully bonded and licensed member of ABTA (the Association of British Travel Agents) or an equivalent authority - this will

ensure that you can get home should the company go bankrupt during your stay; it also should ensure that you receive compensation. Note that domestic flights in Greece are subject to an airport tax (see b316).

# ATHENS AIRPORT

Greece's largest and most prestigious infrastructure development project for the millennium opened to air traffic in 2001. Located at Spata, 27 km (17 miles) southeast of the city centre, Athens airport now handles all the city's passenger and cargo flights. It has two runways, designed for simultaneous.

round-the-clock operation, and a Main Terminal Building for all arrivals and departures. Arrivals are located on the ground floor (level 1) and departures on the first floor (level 2). The smaller Satellite Building is accessed along

an underground corridor with moving walkways. The airport has been designed to allow for a 45-minute connection time between two scheduled flights. The airport's modern business and service facilities include a shopping mall, restaurants and cafés in the Main Terminal Building and a four-star hotel in the airport complex. Car-rental firms, banks, bureaux de change and travel agencies are in the arrivals area.

# TRANSPORT FROM

A six-lane highway links the airport to the Athens City Ring Road, while metro line 3



Light, space and accessibility are features of Athens airport

connects the airport to Sýntagma and Monastiráki. From the airport, the X95 bus runs to and from Plateia Syntágmatos in the city centre every 10-15 minutes with a journey time of about 1 hour. Bus X96 runs to and from Piraeus every 20 minutes, taking about 100 minutes. Tickets for both journeys cost €3.20. These tickets are in effect one-day travel cards and can also be used to travel around the city (see p327). A taxi-ride into town costs around €35.



One of the smaller planes in Olympic's fleet, for short-haul flights



Athens' new airport, designed in the blue and white national colours

# FLIGHT CONNECTIONS IN GREECE

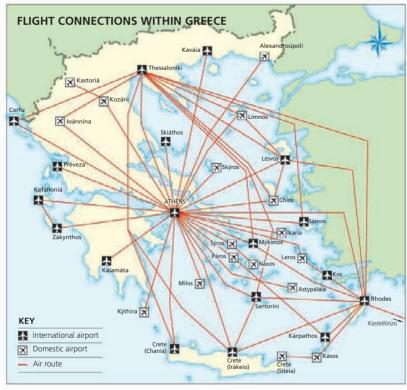
As well as having the largest number of international flights in Greece, Athens also has the most connecting air services to other parts of the country. Both international and domestic flights now arrive at and depart from the main terminal at the city's Elefthérios Venizélos airport. Thessaloníki also handles scheduled flights. but only from within Europe. Greece's other international airports are served by charters only, mostly from the UK, Germany, the Netherlands and Scandinavia.

### DOMESTIC FLIGHTS

Greece's domestic airline network is extensive. **Olympic Airlines** operate most internal flights, though there are also a number of private companies, such as Aegean Airlines, providing services between Athens and the rest of the country. Fares for domestic flights are at least double the equivalent bus journey or deck-class ferry trip. Tickets and timetables for Olympic flights are available from any Olympic Airlines office in Greece or abroad, as well as from most major travel agencies. Reservations are essential in peak season.

Olympic Áirlines operates direct flights from Athens to eight mainland towns, including Thessaloníki, Ioánnina and Alexandroúpoli, and to over two dozen islands. A number of interisland services operate during the summer, and about a dozen of these fly year round (see b315).

A small airport departure tax is charged on domestic flights of between 62 and 466 air miles. For "international" flights (that is, those over 466 air miles) the tax is doubled.



ISLAND	DISTANCE	FLYING TIME	ISLAND	DISTANCE	FLYING TIME
Corfu	381 km (237 miles)	40 minutes	Crete (Chaniá)	318 km (198 miles)	45 minutes
Rhodes	426 km (265 miles)	45 minutes	Santoríni	228 km (142 miles)	40 minutes
Skýros	128 km (80 miles)	40 minutes	Kos	324 km (201 miles)	45 minutes
Skiáthos	135 km (84 miles)	30 minutes	Mykonos	153 km (95 miles)	30 minutes
Límnos	252 km (157 miles)	45 minutes	Páros	157 km (98 miles)	35 minutes

# DIRECTORY

# ATHENS AIRPORT

# Elefthérios Venizélos – Athens International

5th km Spata-Loutsa Ave.. 19019 Spata.

Tel 210 353 0000

Fax 210 353 0001.

www.aia.gr

Airport

# **OLYMPIC AIRLINES**

# Arrivals and **Departures**

Tel 210 353 0000.

TH 1440.

# Athens Office

Svnaroú 96.

11741 Athens.

Tel 210 926 9111

# Thessaloníki Office

Kountouriótou 3, Thessaloníki

Tel 2310 368 311.

www.olympicair.com

# OTHER **AIRLINES**

### **Aegean Airlines**

Viltanioti 31.

14564 Athens

Tel 801 112 0000.

www.aegeanair.com

# Air Canada

Svnaroú 5. 11743 Athens

Tel 210 900 6081

www.aircanada.ca

### Air France

Leof. Vouliagménis 18. 16674 Athens.

Tel 210 960 1100.

www.airfrance.com

# British **Airways**

Themistokleous 1. 16674 Athens

Tel 801 115 6000. (Phone for details of

Qantas Airline services). www.british-airways.com

# **Delta Airlines**

Athens Airport. Tel 00800 4412 9506.

www.delta.com

# Easyjet

Tel 210 353 0300.

www.easyjet.com

# KLM

Vouliagménis 41, 16675 Athens. Tel 210 911 0000

www.klm.com

# Singapore Airlines

Xenofóntos 9. 10557 Athens.

Tel 210 372 8000. www.singapore

air.com

# United Airlines

Svnaroú 5.

11743 Athens. Tel 210 924 2645

www.united.com

(reservations)

# TRAVEL AGENCIES IN ATHENS

# American Express Travel Services

Ermou 2, 10225 Athens. Tel 210 324 4975.

# Blue Star **Ferries**

Amalias 30, 10558

Δthens

Tel 210 891 9800.

# Himalaya Student Travel

Filellinon 4, 4th Floor

10557 Athens.

Tel 210 322 5159.

www.himalayatravel.gr

# Oxygen Travel

Fslin 4.

11523 Athens.

Tel 210 641 0881.

www.oxygentravel.gr

# **Superfast Ferries**

Amalias 30, 10558 Athens

Tel 210 891 9130.

# True Greece

Perikleous 21. Maroúsi. 15122 Athens

Tel 1800 817 7098

OLYMPIC AIRLINES OFFICES ARROAD

# Australia

37\_49 Pitt Street

Suite 303, Level 3.

Underwood House.

Royal Exchange.

Sydney, NSW 2001.

Tel (02) 9251 1047.

# Canada

80 Bloor Street, Suite 502.

Toronto, Ontario M5S F2V/1

Tel (416) 964 2720.

### UK

11 Conduit Street.

London W1R OLP

Tel (020) 7629 9891.

Tel 0870 606 0460

(reservations).

# USA

Satellite Airlines Terminal,

125 Park Avenue,

New York, NY 10017.

Tel (718) 269-2200.

# Travelling by Train

Greece's rail network is limited to the mainland, and the system is fairly skeletal by European standards. With the exception of intercity express trains, service tends to be slow. In compensation, non-express tickets are very inexpensive (much less than coaches in fact) and some lines are pleasurable in themselves, travelling as they do through rugged and beautiful countryside. Fast and efficient intercity trains operate on some of the major lines, though tickets for these trains are more expensive. An overnight sleeper service is also available on the Athens–Thessaloníki and Thessaloníki–Alexandroúpoli routes.



First- and second-class carriages of a non-express train

# TRAVELLING TO GREECE

Travelling to Greece by train is expensive, but may be useful if you wish to make stopovers en route. From London to Athens, the main route takes around three and a half days. The journey is through France, Switzerland and Italy, then by ferry from the Adriatic ports of Ancona, Bari or Brindisi, via the Greek island of Corfu, to the port of Pátra, and finally on to Athens.

The other route is through the region of the former Yugoslavia, and does not necessitate a ferry crossing. The train travels overland via Budapest in Hungary, on to Belgrade and Skopje to arrive in Greece at Thessaloníki.

# TRAVELLING AROUND GREECE BY TRAIN

Greece's rail network is run by the state-owned OSE (Organismós Sidirodrómon Elládos), and Athens forms the hub of the system. A northbound line from Laríssis station links Athens and Thessaloníki, with branch lines to Chalkída (Evvoia); Vólos; Kardítsa, Tríkala and Kalampáka: and Edessa and Kozáni. Trains to the Peloponnese depart from Laríssis station on the Proastiakos network to Corinth, and from Corinth to further destinations with Hellenic Railways. Some routes are extremely picturesque, two of the best being the rackand-pinion line between Diakoftó and Kalávryta in the Peloponnese (see p168), and the elevated section of line between Leivadiá and Lamía in central Greece.

From Thessaloníki there are three lines. The Polýkastro line continues to Budapest, via Belgrade; the line via



Greek railways

Alexandroúpoli splits, going to Sofia and Istanbul; and the line to Flórina continues to Skopie.

Intercity express trains run from Athens to Thessaloníki, Alexandroúpoli, Vólos and Kozáni; and from Pireaus to Pátra, Kyparissía and Thessaloníki. From Thessaloníki express trains run to Kozáni, Alexandroúpoli and Vólos.

### TRAIN TICKETS

Train tickets can be bought at any OSE office or railway station, plus some authorized travel agencies. It is worth getting your ticket – and reserving a seat at no extra charge – several days in advance, especially in summer. A 50 per cent surcharge is levied for tickets issued on the train.

There are three basic types of ticket: first class, second class and intercity express. The first two are at least half the price of the equivalent coach journey, though service tends to be slower: tickets for intercity express trains are more costly but worth it for the time they save. A 20 per cent reduction is offered on all return journeys, and a 30 per cent discount for groups of six or more. In addition, a Greek Rail Pass is available which allows the user 3 or 5 days of unlimited rail travel in one month on first-class trains, anywhere in Greece. The only exclusion with this pass is travel on the intercity express trains, which is not included in



Athens' Laríssis station, for trains to northern Greece



Train station ticket window

the fixed price. InterRail and Eurail passes are both honoured in Greece, though supplements are payable on some lines. The passes also allow reductions on some ferries between Italy and Greece.

# TRAIN STATIONS IN ATHENS

Athens has one main station, Laríssis station, about a 15-minute walk northwest of Plateía Omonoías. Located on Deligiánni, it serves northern Greece (Thessaloníki, Vólos and Lárisa). the Balkans, Turkey and western Europe. Additionally. tickets for OSE coaches abroad are sold here, and there are baggage storage facilities. The former Peloponnísou station has closed and is not expected to reopen; trains for the Peloponnese. including Pátra which is the main port for ferries to

Italy, now depart from Laríssis station. Laríssis station is served by the metro, and by trolleybus No. 1 from Plateía Syntágmatos. Alternatively, taxis are abundant and inexpensive compared to other European cities.



The distinctive front end of an intercity express train

# GREEK RAIL NETWORK Sidirókastro Xánthi Sérres • Komotin Kilkís Polýkastro Edessa lórina Alexandround Am vnta Kozáni Katerini Litáchoro Kalampáka Tríkala Kardite · Válos Stilida Chalkída Thebes Xvlókastro Kyllíni Kalávryta Corint Argos Olympía Tripol Megalópol Principal rail routes Messin 0 kilometres 200 0 miles 100

# DIRECTORY

### OSE OFFICES

#### Athons

Sína 6

Tel 210 362 7947

Karólou 1 (information)

Tel 1110

# Lárisa

Papakyriazi 137.

Tel 2410 590239.

# Thessaloníki

Aristotélous 18.

**Tel** 2310 598120.

### Vólos

lásonos 17.

Tel 24210 28555.

### OSE website

www.ose.gr

# RECORDED INFORMATION

**(F)** 1440.

# **RAILWAY STATIONS**

# Athens

Laríssis station.

**Tel** 210 823 7741.

Anargyroi station.

Tel 210 419 5207.

### Lárisa

Tel 2410 236250.

#### Pátra

**Tel** 2610 639108 or 639109

### Thessaloníki

Tel 2310 517517.

### Vólos

Tel 24210 24056.

# RAIL TRAVEL FROM THE UK

# Rail Europe (InterRail)

178 Piccadilly,

London W1.

Tel 08708 371 371.

www.raileurope.co.uk

# Travelling by Road



Road sign to port

Travelling around Greece by car gives you the flexibility to explore at your own pace. There are express highways between Athens, Thessaloníki, Vólos and Pátra, which are very fast, though

tolls are charged for their use. The maps in this guide categorize the roads into four groups, from the express routes in blue to non-asphalt roads in yellow (see back flap). The road system is continually being upgraded, and most routes are now surfaced.



You have priority

You have right of way





Do not use car

Wild animals





Hairpin bend

Roundabout

# TRAVELLING TO GREECE BY CAR

The most direct overland routes to Greece are through the countries that made up the former Yugoslavia. For a small fee, the AA and RAC will compile individual itineraries for motorists. They can also supply up-to-date information on route closures and potential hotspots. It is worth asking their advice on insurance needs and on any special driving regulations for those countries en route.

In order to drive in Greece, you will need to take a full, valid national driving licence, and have insurance cover (at least third party is compulsory). **ELPA** (the Automobile and Touring Club of Greece) offer useful information on driving in Greece.

# **RULES OF THE ROAD**

Driving is on the right in Greece and road signs conform to European norms. There may be exceptions on small rural back roads, where the names of villages are often signposted in Greek only.

The speed limit on national highways is 120 km/h (75 mph)

for cars; on country roads it is 90 km/h (55 mph) and in towns 50 km/h (30 mph). The speed limit on national highways for motorbikes up to 100 cc is 70 km/h (45 mph), and 90 km/h (55 mph) for larger motorbikes.


Although usually ignored, the use of seatbelts in cars is required by law, and children under the age of ten are not allowed to sit in the front seat. Parking and speeding tickets must be paid at the local police station or your car-hire agency.

#### CAR HIRE

There are scores of car-hire agencies in every tourist resort and major town, offering a full range of cars and four-wheel-drive vehicles.



A line of mopeds for hire



An express recovery vehicle

International companies such as **Budget**, **Avis**, **Hertz** and **Sixt** tend to be more expensive than their local counterparts, though the latter are generally as reliable.

The car-hire agency should have an agreement with an emergency recovery company, such as **Express**, **Hellas** or

EuroHire

PRINCES ACCURATED

QUALITAT

UND SERVICE GARANTIERT

EXCELLENCE

QUALITY

Sign for car hire

the InterAmerican
Towing Company in
the event of a
vehicle breakdown.
Also, be sure to
check the insurance
policy cover: third
party is required by
law, but personal
accident insurance
is strongly recommended. A valid

national driving licence that has been held for at least one year is needed, and there is a minimum age requirement, ranging from 21 to 25 years.

# MOTORBIKE, MOPED AND BICYCLE HIRE

Motorbikes and mopeds are readily available for hire in all the tourist resorts. Mopeds are ideal for short distances on fairly flat terrain, but for travel in more remote or mountainous areas a motorbike is

Whatever you decide to hire, make sure that the vehicle is in good condition before you set out, and that you have adequate insurance cover; also check whether your own travel insurance covers you for motorbike accidents (many do not).

Speeding in Greece is penalized by fines, drink-driving laws are strict and helmets are compulsory.

Though less widely available. bicycles can be hired in some tourist researce

The hot weather and tough terrain make cycling extremely hard work but on the positive side, bikes can be transported free on most Greek ferries and buses and for a small fee on trains.

### PETROL STATIONS

Petrol stations are plentiful in towns. though in rural areas they are few and far between - always set out with a full tank to be on the safe side. Fuel is sold by the litre, and the price is comparable to most other European coun-

tries. There are usually either three or four grades available: super (95 octane), unleaded. super unleaded and diesel. which is confusingly called betrélaio in Greece.

Filling stations set their own working hours in Greece. Generally they are open seven days a week, from around 7am or 8am to between 7pm and 9pm. Some stations in the larger towns remain open 24 hours a day.

### TAXIS

Taxis provide a reasonably priced way of making short trips around Greece. All taxis are metered, but for longer journeys a price can usually be negotiated per diem, or per trip. Also, drivers are generally amenable to



Dual-language road sign, found on most routes

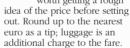


Rack of bicycles for hire at a coastal resort

dropping you off somewhere and returning to pick you up a few hours later.

In Athens taxis are plentiful and can simply be hailed. In smaller towns it is best to find one at a taxi rank, which is likely to be either in the centre or by the bus or train station.

Most rural villages have at least one taxi and the best place to arrange for one is at the local kafeneio (café) In Greece taxis are often shared with other passengers: each pays for their part of the journey. Although taxis are metered, it is worth getting a rough



### HITCHHIKING

Unleaded and

super petrol

Greece is a relatively safe place for hitchhiking but, like anywhere else, there are potential risks. Women especially are advised against hitching alone.

If you do hitchhike, finding a lift is usually easier in the less populated, rural areas, than on busy roads heading out from major towns and cities.

# MAPS

Not too much reliance should be given to maps issued by local travel agents and car-hire agencies. Visitors

intending to do much motoring are advised to bring with them the GeoCenter regional road maps (1:300,000 range), the single-sheet Freytag & Berndt maps (1:650,000), or to buy regional Road Editions maps when in Greece.

# DIRECTORY

MOTORING ORGANIZATIONS IN THE UK

AA Continental Road Service Tel 0870 850 1502 (in UK)

Tel 0800 550055 (in UK)

MOTORING ORGANIZATIONS IN GREECE

FLPA (Ellinikí Léschi Periigiseon kai Aftokinítou)

Mesogeion 395. 15343 Agía Paraskeví Tel 210 606 8800 Tel 10400 (road assistance). www.elpa.gr

**Express Service** Tel 1154.

InterAmerican Towing Company Tel 1158.

### CAR HIRE AGENCIES IN GREECE

# Avis

Leofóros Amalías 48 10558 Athens Tel 210 6879 615. www.avis.gr

### Budget

Metaxa 29, 16674 Glyfáda. Tel 210 898 1444. www.budget-athens.gr

**European Car Rental** Svnaroú 36-38.

11742 Athens. Tel 210 924 6777.

# Europcar

Svnaroú 25. 11742 Athens Tel 210 922 1444 www.europcar.com.gr

Viltanioti 31, 14564 Kifisiá. Tel 210 626 4000. www.hertz.ar

Morphis Rent a Car

Posidonos 4. Varkiza, 16672 Athens. Tel 210 897 4197. www.morphis.gr

Kifisou 138-140, 12131 Peristeri. Tel 210 577 0006. www.sixt.gr



# Travelling by Coach and Bus

Greece's bus system is operated by KTEL (Koinó Tameío Eispráxeon Leoforeíon), a syndicate of privately run companies. The network is comprehensive in that it provides every community with services of some sort. In rural villages this may be once a day or in remoter places, once or twice a week. Services between the larger centres are frequent and efficient. Time permitting. bus travel is a good way of experiencing the country.

International coaches also connect Greece with the rest of Europe, though fares do not compare well with charter bargains during the summer holiday season.

# **EUROPEAN COACH** SERVICES TO GREECE

Coach journeys from London to Athens take many days and are not as cheap as a bargain air fare. However, if you are not in a hurry, it is cheaper than taking the train.

**Eurolines** is a very reliable company, with a huge network of European destinations. Its coaches have reclining seats. toilets and washing facilities. and there are frequent short stops en route. Tickets can be booked in person, or by telephone using a credit card. Eurolines coaches depart once a week from London's Victoria coach station to Ancona in Italy, from where vou can then take the ferry across to Greece.

Top Deck is an adventure tour operator used mainly by young travellers. Tours to Greece take about 20 days. and include many stops on the way.

### **UK COACH OFFICES**

### **Eurolines (UK)**

4 Cardiff Road, Luton. Bedfordshire LU1 1PP Tel 0817 818181. www.eurolines.co.uk

# Top Deck

Level 2, 107 Power Road. Chiswick W4 5PY. Tel 020 8987 3300. www.topdecktours.co.uk

### TRAVELLING IN GREECE BY COACH AND BUS

The Greek coach and bus system is extensive, with services to even the remotest destinations and frequent



Domestic coach, run by KTEL

express coaches on all the major routes. Large centres, such as Athens, usually have more than one terminal and each serves a different set of destinations

Ticket sales are computerized for all major routes, with reserved seating on modern. air-conditioned coaches. It pays to buy your ticket at least 20 minutes before the coach is scheduled to depart, as

seats often get sold out on popular routes, and Greek coaches have a habit of leaving a few

In the villages of the countryside, the local kafeneio (café) often serves as the bus and coach station. You can usually buy your ticket from the proprietor of the kafeneio, who may also have a timetable. Otherwise it is possible to buy a ticket

# COACH TOURS

In the resort areas travel agents offer a wide range of excursions on air-conditioned coaches accompanied by qualified guides. These include trips to major archaeological and historical sites, other towns and seaside resorts popular beaches and specially organized events. Depending on the destination, some coach tours leave very early in the morning, so they are best booked a day in advance.

# COACH SERVICES FROM ATHENS

From Athens there are frequent coach services to all the larger mainland towns. apart from those in Thrace. which are served by coaches from Thessaloníki Athens' Terminal A is situated 4 km (2 miles) northeast of the city centre at Kifisoú 10 (see p327). The terminal serves Epirus, Macedonia, the Peloponnese and the Ionian islands of Corfu. Kefalloniá. Lefkáda and Zákvnthos (ferry crossings are included in the price of the ticket). It takes 7.5 hours to Thessaloníki, and 7 hours to the port of Párga.

Terminal B is at Liosíon 260. north of Agios Nikólaos metro station, but most easily reached by taxi. It serves most destina-

tions in central Greece, including Delphi, which takes 3 hours, and Vólos. which takes 6 Coaches to

destinations around Attica, including Soúnio, Lávrio, Rafína and Marathónas, leave from the Mayrommataion coach terminal in Athens a short walk north from the National Archaeological Museum on the corner of Leofóros Alexándras and 28 Oktovríou (Patisíon).







**Eurolines international coach** 



Greek catamaran

# Travelling by Sea

Greece has always been a nation of seafarers and with its hundreds of islands and thousands of miles of coastline, the sea plays an important part in the life and history of the country.

Today, it is a major source of revenue for Greece, with millions of tourists descending each year for seaside holidays in the Mediterranean and Aegean. The Greek mainland and islands are linked by a vast network of ferries, hydrofoils and catamarans.

#### TRAVELLING TO GREECE **RY SFA**

There are regular year-round ferry crossings from the Italian ports of Ancona, Bari, Brindisi and Venice to the



Passengers on the walkways of a car ferry leaving dock

Greek ports of Igoumenítsa in Epirus and Pátra in the Peloponnese. Journey times and fares vary greatly, depending on time of year, point of embarkation, ferry Minoan Lines logo company, type of ticket and reductions (for young people, students or rail-card holders). Several shipping lines cover the Italy-Greece routes, so it is best to shop around. In summer, reservations are advisable, especially if you have a car or want a cabin

#### GREEK FERRY SERVICE

The government is implementing stricter checks on ferries, which should result in higher safety standards. However, ferry service schedules and departure times are

notoriously flexible. From the smaller ports, your only concern will be getting a ferry that leaves on the day and for the destination that you want Check the timetable on arrival for frequency and times of services, as schedules are changed each week

Matters get more complicated from Piraeus. Greece's busiest port Each of the many competing companies have agents at the quavside. Tickets and

> bookings (essential in high season) should be made through them, or at a travel agency. Greece also has a

network of hydrofoils and catamarans. They are twice as fast as ferries, though twice as expensive. As well as serving the islands, many stop at ports along the mainland coast. Most depart from Rafina, but those going to the Peloponnese coast leave from Piraeus, nearly all from Zéa port. Advanced booking is usually essential.

The Greek tourist office's weekly schedules can serve as a useful guideline for all departures, and some of the English-language papers also print summer sailings.

If you are travelling out of season, expect all services to be significantly reduced and some routes to be suspended.

PIRAFIIS PORT MAP

This shows where you are likely to find ferries to various destinations.

**Piraeus Port Authority:** Tel 210 455 0000. Coastal Services Timetables: **Tel** 14541

#### **KEY TO DEPARTURE POINTS**



Key to symbols see back flap



# **Getting Around Athens**



Trollevhus stop sign

The sights of Athens' city centre are closely packed, and almost everything of interest can be reached on foot. This is the best way of sightseeing, especially in view of the appalling traffic congestion, which can make both public and private transport slow and inefficient. The expansion of the metro system, though not vet complete, already provides a good alternative to the roads

for some journeys. However, the bus and trolleybus network still provides the majority of public transport in the capital for Athenians and visitors alike. Taxis are a useful alternative and, with the lowest tariffs of any EU capital, are worth considering even for longer journeys.



One of the fleet of vellow, blue and white buses

#### **BUS SERVICES IN ATHENS**

Athens is served by an extensive bus network. Bus journeys are inexpensive, but can be slow and uncomfortably crowded, particularly in the city centre and during rush hours: the worst times

are from 7am to 8:30am, 2pm to 3:30pm and 7:30pm to 9pm. Timetables and route maps, only written in Greek are available from the Athens Urban Transport

Organisation (OASA), located at Metsovou 15. Tickets can be bought individually or in a book of ten and must be purchased in advance from a *períptero* (street kiosk), a metro station, or certain other designated places. The brown, red and white logo,



Orange and white regional bus for the Attica area

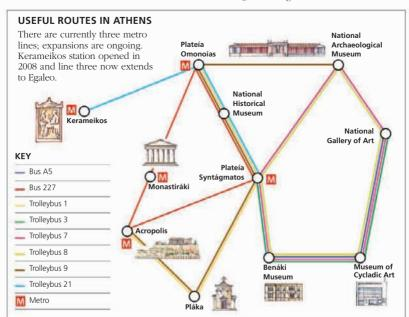
with the words eisitíria edó indicates where you can buy tickets. The same ticket can be used on any bus. trolleybus, metro or tram, and must be stamped in a ticket machine to validate it when you board. There is a penalty fine for not stamping your ticket and tourists who are unfamiliar with this are often caught out by inspectors who board buses to carry out random

checks. Tickets are

valid for one ride only.

regardless of the distance.

Athens bus ticket booth



# MONASTHPION Monastirion

Monastiráki metro sign

#### ATHENS BUS NETWORKS

There are three principal bus networks serving greater Athens and the Attica region. They are colour coded blue, vellow and white: orange and white: and green. Blue, vellow and white buses cover an extensive network of over 300 routes in greater Athens, connecting districts to each other and to central Athens In order to reduce Athensi smog, some of these are being replaced with green and white "ecological" buses running on natural gas.

Orange and white

buses serve the Attica

area (see bb142-3). On these you pay the conductor and as distances are greater, fares are also more expensive. The two terminals for orange and white buses are both situated on Mayrommataión, by Pedío tou Areos (Areos Park), Though vou can board at any designated orange stop, usually you cannot get off until you are outside the city area. These buses are less frequent than the blue, yellow and white service, and on some routes stop running in the early evening.

Green express buses, the third category, travel between central Athens and Piraeus. Numbers 040 and 049 are very frequent – about every 6 minutes – running from Athinas, by Plateía Omonoías, to various stops in Piraeus, including Plateía Karaïskáki, at the main harbour.

# TROLLEYBUSES IN ATHENS

Athens has a good network of trolleybuses, which are purple and yellow in colour. There are over 20 routes that criss-cross the city. They provide a good way of getting around the central sights. All routes pass the Pláka area. Route 3 is useful for visiting the National Archaeological Museum from Plateía Syntágmatos, and route 1 links Lárissis railway station with Plateía Omonoías and Plateía Syntágmatos.



An Athens trolleybus

#### ATHENS' METRO

The metro, which has three lines, is a fast and reliable means of transport in Athens.

Line 1 runs from Kifissiá in the north to Piraeus in the south, with central stations at Thiseío, Monastiráki, Omónoia and Victoria. The majority of the line is overland and only runs underground between Attikí and Monastiráki stations. The line is used mainly by commuters, but offers visitors a useful alternative means of reaching Piraeus (see p327).

Lines 2 and 3 form part of a huge expansion of the system, most of which was completed in time for the 2004 Olympic Games. These lines have been built 20 m (66 ft) underground in order to avoid material of archaeological interest. Sýntagma and Acropolis stations have displays of archaeological finds.

Line 2 runs from Agios Antónios in northwest Athens to Agios Dimitrios in the southeast. Line 3 runs from Egaleo to Doukissis Plakentias in the northeast, with some trains continuing to Eleftheríos Venizélos airport. Three extensions – northbound to Agia Paraskeví, westbound to Haidari and eastbound to Elliniko – are scheduled for completion by 2010, 2011 and 2012 respectively.

One ticket allows travel on any of the three lines and is valid for 90 minutes in one direction. You cannot exit a station, then go back to continue your journey with the same ticket. A cheaper ticket is sold for single journeys on Line 1. Tickets must be validated before entering the train - use the machines at the entrances to all platforms. Trains run every five minutes from 5am to midnight on Line 1, and from 5:30am to midnight on Lines 2 and 3. At weekends trains run from 5am to 2am.



Archaeological remains on display at Sýntagma metro station

#### DRIVING IN ATHENS

Driving in Athens can be a nerve-racking experience. especially if you are not accustomed to Greek road habits. Many streets in the centre are pedestrianized and there are also plenty of oneway streets, so you need to plan routes carefully. Finding a parking space can also be very difficult. Despite appearances to the contrary, parking in front of a no-parking sign or on a single vellow line is illegal. There are pay-anddisplay machines for legal on-street parking, as well as underground car parks, though these usually fill up quickly.

In an attempt to reduce dangerously high air pollution levels, there is an "odd-even" driving system in force. Cars that have an odd number at the end of their licence plates can enter the central grid. also called the daktúlios, only on dates with an odd number. and cars with an even number at the end of their plates are allowed into it only on dates with an even number To avoid this, some people have two cars = with an odd and even plate. The rule does not apply to foreign cars but, if possible, avoid taking your car into the city centre.



No parking on odd-numbered days of the month



No parking on even-numbered days of the month



Yellow Athens Taxi

#### ATHENIAN TAXIS

Swarms of yellow taxis can be seen cruising around Athens at most times of the day or night. However, trying to persuade one to stop for you can be difficult, especially between 2pm and 3pm when taxi drivers usually change shifts. Then, they will only pick you up if you happen to be going in a direction that is convenient for them.

To hail a taxi, stand on the edge of the pavement and shout out your destination to any cab that slows down. If a cab's "TAXI" sign is lit up. then it is definitely for hire (but often a taxi is also for hire when the sign is not lit) It is also common practice for drivers to pick up extra passengers along the way, so do not ignore the occupied cabs. If you are not the first passenger, take note of the meter reading immediately: there is no fare-sharing, so you should be charged for your portion of the journey only, (or the minimum fare of €1.70, whichever is greater).

Athenian taxis are extremely cheap by European standards - depending on traffic, you should not have to pay more than €3 to go anywhere in the downtown area and between €4.50 and €7.50 from the centre to Piraeus. Higher tariffs come into effect between midnight and 5am, and for journeys that exceed certain distances from the city centre. Fares to the airport. which is out of town at Spata, are around €35. There are also small surcharges for extra pieces of luggage weighing over 10 kg (22 lbs), and for journeys from the ferry or railway terminals.

Taxi fares are increased during holiday periods, such as Christmas and Faster

For an extra charge.

(£1–£2.50), you can make a phone call to a radio taxi company and arrange for a car to pick you up at an appointed place and time.

Radio taxis are plentiful in the Athens area. Listed below are

the telephone numbers of a few companies:

Athina 1
Tel 210 921 7942.
Ermis
Tel 210 411 5200.
Hellas
Tel 210 645 7000.

#### WALKING

The centre of Athens is very compact, and almost all major sights and museums are to be found

are to be found within a 20- or 25-minute walk of Plateía Syntágmatos, which is generally regarded as the city's centre. This is worth bearing in mind, particularly



when traffic is congested, all buses are full, and no taxi will stop. Athens is still one of the safest European cities in which to walk around, though, as in any sizeable metropolis, it pays to be vigilant, especially at night.



Visitors to Athens, walking up Areopagos hill

# ATHENS TRANSPORT

The hub of Athens' city transport is the area around Plateia Syntágmatos and Plateia Omonoías. From this central area trolleybuses or buses can be taken to the airport, the sea port at Piraeus, Athens' two train stations, and its domestic and international coach terminals. In addition, there are three tram lines that connect the city centre with

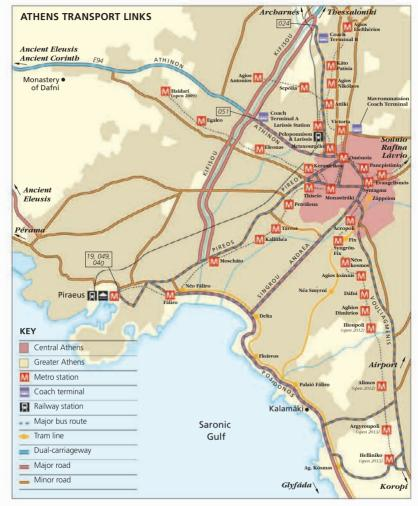
Bus E95 runs between the airport and Syntágma and bus E96 between the airport and Piraeus (see p315).

Buses 040 and 049 link Piraeus harbour with Syntágma and Omonoías in the city centre. The metro also extends to Piraeus harbour and the journey from the city centre to the harbour takes about half an hour.

Trolleybus route 1 goes past Lárissis metro station, as well as Lárissis train station, with the Peloponnísou station (see p318) a short walk away from them. Bus 024 goes to coach terminal B, on Liosíon, and bus 051 to coach terminal A. on Kifisoú (see p322).

Tram line 1 (T1) runs from Syntágma to Néo Fáliro on the coast; T2 runs from Néo Fáliro to the Athens suburb of Voúla; T3 runs from Voúla to Sýntagma.

Though more expensive than public transport, the most convenient way of getting to and from any of these destinations is by taxi. The journey times vary greatly but, if traffic is free-flowing. from the city centre to the airport takes about 40 minutes: the journey from the city centre to the port of Piraeus takes around 40 minutes: and the journey from Piraeus to the airport takes about 90 minutes. Taxis are abundant in Athens and are relatively inexpensive compared with most other European cities.



# General Index

Page numbers in **bold** type refer to main entries

AA Continental Road Service 320

Aavóra (Athens) 121 AB Vassilópoulos

(Athens) 117 Abdera see Avdira

Access 310

ACE Study Tours 311

Achaïa Klauss Winery (Pátra) 169

Acharnés 151

Achilles

Archaic art 71 Trojan War 54-5

"Achilles Painter" 71

Acrocorinth 166

Acropolis (Athens) 94–101

Acropolis Museum 97 Acropolis Study Centre 100

Agios Dimítrios 101 Areopagus Hill 101

Beulé Gate 96

construction 58

Elgin Marbles 97

Erechtheion 96-7

Filopáppos Hill 101

Hill of the Nymphs 101 layout 94-5

Parthenon 98-9

Pnyx Hill 101

Propvlaia 96

restaurants 286

Temple of Athena Nike 96

Theatre of Dionysos 100

Theatre of Herodes

Attions 100

Timeline 95

Visitors' Checklist 95

Acropolis Museum (Athens) 97

Actium, Battle of (31 BC) 34, 212-13

Admission charges 306

Aeëtes, King 220

Aegean/Olympic Air 315

Aegean Dive Centre 121

Aegeus, King 96

Aeneas 55

Aérides (Athens) see Tower

of the Winds

Aeschylus 30, 57 Eumenides 101

Theatre of Dionysos

(Athens) 97

Afoi Asimakópouli (Athens)

Agamemnon, King of

Mycenae 181 curse of the House of

Atreus 179 death 55

Mask of Agamemnon 69, 70

Mycenae 27, 139

Agamemnon, King of Mycenae (cont.)

Treasury of Atreus

(Mycenae) 180

Trojan War 54

Agía Filothéi, tomb of 108

Agía Kyriakí 218

Agía Marina 46 Agía Moní 183

Agía Paraskeví 46, 213

Agía Triáda 181 Agía Triáda, shrine of

Víkos Gorge walk 208

Agioi Apóstoloi Pétros kai

Pávlos 46

Agion Oros see Mount Athos Agios Andréas 47, 174

Agios Charálampos 257

Agios Dimítrios (Athens) 101 Agios Dimítrios festival 47

Agios Elefthérios (Athens) see

Panagía Gorgoepíkoös

Agios Geórgios 45

Agios Germanós (Préspa

Lakes) 237

Agios Ioánnis (Pílio) 219. 220 hotels 271

restaurants 293

Agios Ioánnis (St John's Day) 46

Agios Konstantínos kai Agía

Fléni 45

Agios Nikólaos (Outer Máni)

Agios Nikólaos (St Nicholas)

Agios Nikólaos Ragavás

(Athens) 108

Street-by-Street map 103

Agios Panteleímon 47 Agios Stratigós (Ano Mpoulárioi)

19

Agios Vasíleios 48

Agíou Dionysíou Moni (Mount Athos) 253

Agíou Georgíou Feneoú 168

Agíou Nikoláou Moní

(Metéora) 204

Agíou Panteleímonos Moní

(Mount Athos) 252 Agíou Pávlou Moní

(Mount Athos) 253

Agíou Pnévmatos 46

Agora (Athens) see Ancient

Agora

Agorakritos 145

Aigisthos 55, 179 Air Canada 317

Air France 317

Air Greece 317

Air travel 314-17

flight connections in Greece 316-17

Airports, Athens 316-7

Ajax 54

Akronafplía (Náfplio) 183

Akrópoli (Athens) see Acropolis

Akrotíri (Athens) 121

Akrotírio Soúnio see Soúnio Alaric, King of the Goths 156

Alcaeus 56 Alcman 56

Alcohol duty-free

allowances 304

Alexander II. Tsar 111 Alexander the Great 25, 218

2/2

Alexander's Empire and Hellenistic Greece 32-3

Aristotle 243

birthplace 243

death 33

succeeds his father 31 Alexander Severus, Emperor

139

Alexandhroúpoli see Alexandroúpoli

Alexandria 32

Aléxandros King of

Greece 257

Alexandroúpoli 257

restaurants 294

Alfa (Athens) 121

Alfeiós, River 170, 173,

174, 176 Ali Pasha 39. 210

death 211

Pároa 212

Préveza 213

Aliens' Bureau (Athens) 305 Álimos 149

Alkibiades 189

Alkmene 53

Alónnisos 26

Alphaville-Highlights-Cinema

(Athens) 121

Alpine refuges 262, 263

Amalía, Queen

City of Athens Museum 77

Mitrópoli (Athens) 108

National Gardens

(Athens) 112 National Historical Museum

(Athens) 80

Amazons 55 Ambulances 309

American Embassy 307

American Express 310

American Express Travel

Services 317 American School of Classical

Studies 90

Ammon oracle 32

Amorgós 70 Amorgós (craft shop, Athens) 117

Amphiáraos 144

Amphitrite 52 An Club (Athens) 121

Anafiótika (Athens) 108-9

Street-by-Street map 103

Anagnostópoulos (Athens) 117	Apollo (cont.)	Ares 84, 101
Anakasiá 218, 220	Battle of the Lapiths and	Argalastí 219
Anáktoro tou Néstora see	the Centaurs 172	Argive Heraion 181
Nestor's Palace	Greek myths 53	Argonauts, Jason and the 220
Análipsi 45	Monastery of Dafní 152	Argos 19, 177
Anávysos 149	Oracle of Delphi 30, 228	Argyrós 73
Ancient Agora (Athens) 59,	Pythian Games 230	Aristeides the Just 91
90–91	Vale of Tempe 213	Aristion 145
Ancient Brauron 141, 146–7	Apollo Coast see Attic Coast	Aristokratikón (Athens) 117
Ancient Corinth 139, 162–5	Apotomí Kefalís Ioánnou	Aristonoë 144
Acrocorinth 166	Prodrómou 47	Aristophanes 56
hotels 268	Aráchova 221, 263 hotels 270	Frogs 72
League of Corinth 31 restaurants 291	restaurants 291	Lysistrata 146 Theatre of Dionysos
Roman Corinth 34–5	Aravantinós, Pános 155	(Athens) 100
Ancient Delphi 138, 205,	Araxos River 169	Aristotle 30, 57
228–31	Arcadia 159	Ancient Pélla 243
hotels 271	Arcadius, Emperor 144	birthplace 249
Oracle of Delphi 30, 221,	Arch of Galerius	death 32
228	(Thessaloníki) 244	school of philosophy 36
Sanctuary of Delphi 30–31	Archaeological Museum	statue of 249
Ancient Díon 241	(Argos) 177	Arkadía see Arcadia
Ancient Eleusis 156-7	Archaeological Museum	Aroánia see Mount Chelmós
Ancient Gortys 174	(Ioánnina) 210	Around Athens (Attica)
Ancient Isthmia 167	Archaeological Museum	141–57
Ancient Messene 201	(Kavála) 255	hotels 267–8
Ancient Neméa 167	Archaeological Museum	map 142-3
Ancient Olympia 138, 170-72	(Komotiní) 256	restaurants 288–9
hotels 270	Archaeological Museum	Art
layout 170-71	(Náfplio) 182	Greek myths in
Olympia Archaeological	Archaeological Museum	Western Art 55
Museum 172	(Piraeus) 155	icon painters in Pláka
restaurants 290	Archaeological Museum	(Athens) 109
Visitors' Checklist 171	(Spárti) 189	painting holidays 298
Ancient Oropós 144	Archaeological Museum	shops in Athens 114–15,
Ancient Pélla 32, 243	(Thebes) 221	117
mosaics 42, 243	Archaeological Museum	vase painting 60-61
Ancient Sparta 30, 31, <b>189</b> , 198,	(Véroia) 242	see also Museums and
see also Spárti	Archaeological Museum	galleries
Ancient Tegéa 177	(Vólos) 220	Arta 213
Ancient Tiryns 27, <b>181</b>	Archaeological tours 298	Artemis 53
Ancient Troezen 181 Andante Travels 311	Archaía Agorá (Athens) see	Ancient Brauron 146
Andhrítsena see Andrítsaina	Ancient Agora Archaía Kórinthos see	Theatre of Dionysos (Athens) 100
Andrew, St 47, 76, 169	Ancient Corinth	Ascension Day 45
Andritsena see Andritsaina	Archaía Messíni see Ancient	Asklepios
Andritsaina 177	Messene	Asklepieion (Epidaurus)
Andrónikos II, Emperor	Archaía Neméa see Ancient	184–5
188	Neméa	Sanctuary of Asklepios
Andrónikos, Professor	Archaía Olympía see Ancient	(Athens) 100
Manólis 242	Olympia	shrine (Acrocorinth) 166
Andrónikos Kyrrestes 86	Archaic art 71	Tríkala 213
Anne, St 79	Archaic Period 28	Aslan Pasha 210
Anogianákis, Phoebus 104	Archelaos, King 243	Aslánis (Athens) 117
Antiochus IV, King 101	Archer, A 97	Assumption of the Virgin
Antiqua (Athens) 117	Archilochus 56	Mary 47
Antique shops	Archimedes 33	Asteroskopeíon (Athens)
Athens <b>114–15</b> , 117	Architecture	101
Antírrio 225	Athenian Neo-Classical 81	Astor Nescafé (Athens) 121
Antoninus Pius, Emperor	Byzantine 20–21	Athanásios, Metéora 216
157	temples 58–9	Athanásios the Athonite 254
Apeliotes 87	Archontikó Tosítsa	Athena 52
Aphrodite 52–3	(Métsovo) 209	Erechtheion (Athens) 96
Apókries 44	Areopagus Hill (Athens) 101	Greek myths 53

Areópoli 198 hotels 268

Apollo

Ancient Delphi 228

the Just 91 ikón (Athens) 117 144 nes 56 ta 146 of Dionysos 100 30, 57 Pélla 243 ice 249 of philosophy 36 of 249 ee Arcadia ee Mount Chelmós thens (Attica) 267-8 2-3 ints 288–9 nyths in Art 55 inters in Pláka 109 g holidays 298 n Athens **114–15**, inting 60-61 Museums and Brauron 146 of Dionysos 100 Day 45 eion (Epidaurus) ry of Asklepios 100 Acrocorinth) 166 213 ha 210 thens) 117 on of the Virgin peíon (Athens) café (Athens) 121 s, Metéora 216 s the Athonite 254 eion (Athens) 96 nyths 53 Lykavittós Hill 72 Parthenon (Athens) 95, 98, 99 Athona (cont.) Attica saa Around Athens Sanctuary of Athena Attica (Athens) 117 Pronaia (Delphi) 230 statues of 71, 155 Australia Temple of Athena Nike (Athens) 96 Trojan War 55 Athena Lemnia (Pheidias) 31 Athena Polias 96, 97 Avar tribes 36 200 Avdira 256 Athenian Treasury (Delphi) 231 Athens 63-135 Acropolis 94-101 Ancient Agora 90-91 Avérof Gallery Benáki Museum 78-9 (Métsovo) 209 Central Athens North 67-81 Avic 321 Central Athens South 83-113 climate 49 Axiós Delta 236 coach services from 322 driving in 326 emergency numbers 309 R entertainment 118-21 hotels 264-7 Baby-sitting facilities, hotels Kerameikós 88-9 Bahar (Athens) 117 map 64-5 Museum of Cycladic Art 74-5 Balkan Wars 41 National Archaeological Bank notes 311 Museum 68-71 Neo-Classical architecture 81 Banks 310 OSE office 317 Barnabas 216 Panagía Gorgoepíkoös 102. 105 Bars 277 Parthenon 98-9 restaurants 284-8 Emperor 37 shopping 114-17 Basketball 120 Street-by-Street maps Central Pláka 102-3 Monastiráki 84-5 78\_9 Street Finder 122-35 Benákis, Antónis 78 taxis 326 Benákis. Emmanouíl 78 Tower of the Winds 86-7 Beulé, Ernest 96 train stations 319 transport links 327 travel 324-5 travel agencies 317 walking in 326 Birds Athens Academy 81 Dadiá Forest 257 Athens Airport 316-17 Athens Cathedral see see also Wildlife Mitrópoli Blegen, Carl 201 Athens Design Centre 117 Boats Athens Festival 46 boat trips 299 Athens Friends of the Tree Society 150 sea travel 323 Bonastro 80 Athens Gallery 117 Athens Memorial Book shops (Palaió Fáliro) 149 Athens 116, 117 Athinón (Athens) 121 Boreas 86 Athinon Arena (Athens) 121 Athos, Mount see Mount Athos Atlantis 71 Atreid kings 159 (Athens) 121 Atreus, King 55, 179 Treasury of Atreus (Mycenae) 180 Attalos, King of Pergamon 91 Bread 281 Attic Coast 149

Attikí see Around Athens Australian Embassy 307 Greek Tourist Office 305 Olympic Airways office 317 Autumn in Greece 47 Avérof, Evángelos 209 Avérof, Geórgios 113 Avramídis, Minás 86

Balux (Athens) 121 Basil the Bulgar Slaver, Bassai see Temple of Bassae

Benáki Museum (Athens)

Bettina (Athens) 117 Beulé Gate (Athens) 96 Bicycles, hiring 320-21 Bio-Bio (Athens) 121

saltpan birdlife 225

sailing holidays 299

"Bosanguet Painter" 71 Boulanger, François 80, 108 Boúrtzi (Náfplio) 182-3

Bowling Centre of Piraeus Braque, Georges 73

Brauron see Ancient Brauron Brauronia ceremony 146 Breakfast 278

Bricoic 5/ British Airways 317 British Museum (London) 97 Bronze Age 26 Greek myths 52 Mycenae 178 Brueghel, Pieter 73 Budget (car hire) 321 Bulgars 36 Buses 322 Athens 324-5, 327

Byron, Lord 149 Childe Harold 109, 149 death 40 Delphi 231 Gennádeion (Athens) 73 Mesolóngi 225

Plateía Lysikrátous (Athens) 103 109 sword 80 Temple of Poseidon (Soúnio) 149

Byzantine Greece 36-7 Byzantine Museum (Athens) Byzantine Museum (Ioánnina)

Byzantine architecture 20-21

Byzantine Museum (Kastoriá) 2/10

Caesar, Julius 34 Cafés 277 Camping 262-3 Canada Canadian Embassy 307 Greek Tourist Office 305 Olympic Airlines office 317 Candlemas 48 Cape Matapan 167 Cape Sounion see Soúnio Caravaggio 73 Carnivals 44 Carrefour (Athens) 117 Cars 320-21 driving in Athens 326 hiring 320, 321 hitchhiking 321 maps 319 motoring organizations 321 petrol stations 321 road assistance 309 road signs 320, 326 rules of the road 320 safety 308 travelling to Greece 320 Caryatids 59 Cash machines 310 Cassandra see Kassándra

Castalia 231

230-31

Castalian Spring (Delphi)

Castles	Cheeses 284	Constantine I, King 41
Castle of Passavá 198	Cheímarros, River 144	Constantine II, King 43, 112
Chlemoútsi Castle 37, 169	Cheiron 71	Constantinople
Kelefá Castle 198–9	Chelmós, Mount see Mount	fall of 25, 36
Methóni 200	Chelmós	founding of 34
Cathedrals	"Chigi" vase 28–9	in the 20th century 25
Mitrópoli (Athens) 102, 108	Children 305	Ottoman rule 25, 38
Cavafy, Constantine (CP) 42	in restaurants 279	Constitution 40
Caves	Chília Déndra (Náousa) 242, 243	Conversion chart 307
Cave of the Lakes 168	Chíos, massacre at (1822) 40	Corinth see Ancient Corinth
Koutoúki Cave 150	Chlemoútsi	Corinth, Gulf of see Gulf of
Pérama Caves 211	hotels 268	Corinth
Petrálona Caves 249	Chlemoútsi Castle 37, 169	Corinth Canal 41, 167
Pýrgos Diroú Caves 199	Chremonidean War 32, 147	Corinthian temples 59
Spiliá tou Néstora 201	Christmas 48	Coubertin, Baron
Vári 149	Christoúgenna 48	Pierre de 173
Cefalù 30	Churches	Crafts
Cellier (Athens) 117	Byzantine architecture	shops in Athens 115, 117
Cem, Prince 38–9	20–21	What to Buy in Greece 297
Cemeteries	dress code 307	Credit cards 310
First Cemetery of Athens	photography in 307	in restaurants 278
113	Thessaloníki 248	Crete
Kerameikós (Athens) 88	Churches in Athens	prehistoric Greece 26
Central and Western Greece	Agios Dimítrios 101	Crete, School of 38, 216
203–31	Agios Nikólaos Ragavás	Crime 308
climate 49	103, <b>108</b>	Croesus, King of Lydia 228
Exploring Central and	Kapnikaréa 80	Cromek, Thomas Hartley 77
Western Greece 204–5	Mitrópoli 102, <b>108</b>	Cruises 299
hotels 270–73	Panagía Gorgoepíkoös	Crusaders 36–7
restaurants 291–4 Central Athens North <b>67–81</b>	102, <b>105</b>	Cubanita Havana Club
	Panagía i Spiliótissa 100	(Athens) 121
area map 67 Central Athens South <b>83–113</b>	Russian Church of the Holy Trinity 111	Currency 311
area map 83	Churchill, Winston 42	Currency exchange 310 Curse of the House of Atreus
Central Market (Athens) 117	Cigarettes	179
Centre of Hellenic Tradition	duty-free allowances 304	Customs and excise 304
(Athens) 117	Cinema	Cybele 33
Ceramics	Athens <b>119</b> , 121	Cycladic art 26, 70
Geometric pottery 28	Cistercian order 152	Museum of Cycladic Art
Kyriazópoulos Folk	Civil War 42	(Athens) 74–5
Ceramic Museum (Athens) 86	Classical Greece 30–31	sculpture 68
vases and vase painting	Classical sculpture 71	"Cyclopean" walls (Mycenae)
60-61	Clean Monday 44	179, 181
What to Buy in Greece 297	Cleopatra, Queen of	Cyprus 42
Cervantes, Miguel de 225	Egypt 34	Cyrus the Great, King of
Cézanne, Paul 73	Climate 49	Persia 228
Chain hotels 260, 263	when to visit Greece 304	
Chaironeia, Battle of	Clothes	
(338 BC) 31	in churches and	_
Chalcidice see Northern	monasteries 307	D
Chalkidikí	in restaurants 279	Dadiá Forest 257
Chalepás, Giannoúlis 113	shops in Athens 116, 117	Dafní see Monastery of Dafní
Sleeping Girl 42	what to bring 304	Dáfni (Mount Athos) 253
Chalkidikí see Northern	Club Mediterranée 263	Dance
Chalkidikí	Clymene 52	Athens 118, 121
Chandrís Hotels 263	Coach travel 322	Daphni see Monastery of Dafní
Charioteer 231	Coastguard patrol 309	Darius I, King of Persia 29, 145
Charter flights 314	Codrington, Admiral 200	Darius III, King of Persia 32
Chateaubriand, François	Coins 311	Dark Ages 28
René, Vicomte de 109	Colossus of Rhodes 33	Dássos Dadiás see Dadiá
Chatzidákis, Mános 42	Communications 312–13	Forest
Chatzikyriákos-Gkíkas 73	Communists 42	de Neuilly clan 198

Constantine I, Emperor 34,

Agios Konstantínos kai

35, **37** 

Agía Eléni 45

Chatzimichaïl, Theófilos 73,

Konstantínos Palaiológos

110, **218** 

218

Debit cards 310

Scio 40

Delacroix, Eugène 73

Scènes de Massacres de

Delfí see Ancient Delphi Delfoi see Ancient Delphi Delfoí (modern town) hotels 271 Delian League 30 Delphi see Ancient Delphi Delphi Museum (Ancient Delphi) 231 Delta Airlines 317 Demeter Ancient Fleusis 157 Eleusinian Mysteries 156 Greek myths 52 Demetria 89 Demosthenes 57 birthplace 150 Pnyx Hill (Athens) 101 Déntra 70 Department stores Athens 114, 117 Descent from the Cross (fresco) 223 Despots' Palace (Mystrás) 193 Dexileos 89 Dhelfí see Ancient Delphi Diakoftó hotels 268 Dialling codes 313 Diligiánnis, Theódoros 80 Dimítrios, St 248 Dimitsána 174. 176 hotels 268 Diners Club 310 Diocletian, Emperor 189 Diogenes the Cynic 32, 57 Díon see Ancient Díon Díon Museum (Ancient Díon) 241 Dionysios the Areopagite, St 101 Dionysios of Kollytos tomb of 88 Dionysos 52, 89, 256 drama festivals 110 Maróneia 257 origins of Greek drama 185 Pélla mosaics 243 Sanctuary of Apollo (Ancient Delphi) 231 statues of 157 Dionysus Rent a Car 321 Dióriga Kórinthos see Corinth Canal Dipylon Amphora 68, 71 Disabled travellers 305 in hotels 263 in restaurants 279 Discounts students 305 Diváni Hotels 263 Diving 299 Docheiaríou Moní (Mount Athos) 252 Doctors 308

Dodecanese 42 Dodekánisa see Dodecanese Dodona see Dodóni Dodóni 211 Dodwell Edward 77 Domátia 260-61 Domestic air flights 316-17 Dóra Strátou Dance Theatre (Athens) 121 Doric temples 59 Drakolímni Lake 206 Draper Herbert The Golden Fleece 220 Dress code in restaurants 279 in churches 307 Drinks see Food and drink Driving licences 320 customs requirements 304 prescription drugs 309 Dupré, L 25 Dürer, Albrecht 73 Duty-free allowances 304

#### F Faster 44-5 Easviet 317 Ecclesiastical Art Museum (Alexandroúpoli) 257 Edessa 243 Edhessa see Edessa Eisódia tis Theotókou 47 Ekdotikí Athinón (Athens) 117 EKPIZO 309 Electrical appliances 307 Elefsína see Ancient Eleusis Eleftheriádis, Stratís 218 Elefthérios Venizélos (airport) 316-17 Eleftheríou, Mános 17 Eleftheroudákis (Athens) 117 Elektra 55, 179 Eleusinian Mysteries 156 Eleusis see Ancient Eleusis Eleusis Museum (Ancient Eleusis) 157 Elgin, Lord 39, 97, 109 Elgin Marbles 43, 100, 98 Elijah, Prophet 46 Ellinikó 177 Elly (Athens) 121 ELPA (Ellinikí Léschi Periigíseon kai Aftokinítou) 321 Embassies 307 Emergency services 309 Enosis 40

Entertainment

Athens 118-21

listings magazines 306

EOHO (Ellinikí Omospondía Chionodromías kai Oreivasias) 263 FOS (Ellinikós Oreivatikós Sýndesmos) 263 EOT (Ellinikós Organismós Tourismoú) 306 Ephialtes 30 Epic poetry 56 Epicurus 57 Epidaurus 139. **184–5** Epidaurus Festival 46 Epídavros see Epidaurus Epiphany 48 Epirus 203 Erechtheion (Athens) 96–7 construction 58 Porch of the Carvatids 94 Erechtheus, King 96 Eridanos, River 89 Eris 52 Estiatória 276 Ethnikí Pinakothíki (Athens) see National Gallery of Art Ethnikó Archaiologikó Mouseio (Athens) see National Archaeological Museum Ethnikó Istorikó Mouseío (Athens) see National Historical Museum Ethnikós Drymós Prespón see Préspa Lakes Ethnikós Kípos (Athens) see National Gardens Etiquette 307 Fuelid 57 Euripides 30, 57 Hibbolytus 181 Theatre of Dionysos (Athens) 100 Eurocheques 310 Eurolines 322 Europear 321 European Car Rental 321 European Union (EU) 17, 18 Euros 87 Eurotrain 319 Eurystheus, King of Mycenae 53 Evangelismós 44 Evans, Arthur 41 Evraïko Mouseío tis Elládos (Athens) see Jewish Museum of Greece Evros Delta 237 Evvoia, gulf of 144 Exaltation of the True Cross Exárcheia (Athens) 72 hotels 264 restaurants 284 Exekias 52 Exo Máni see Outer Máni Express (taxis) 326

Express Service 321

_
F
Fanári
hotels 274
Farángi tou Lousíou see
Loúsios Gorge
Farángi Víkou see Víkos
Gorge walk
Fast food 278
Faxes 312
Feast of the Holy Spirit 46
Ferries 323 Festivals 44–8
Fethiye Mosque (Athens)
Street-by-Street map 84
Feuds, Mániot 194
Figaleía 177
Filikí Etaireía 39, 40, <b>41</b>
Films see Cinema
Filopáppos Hill (Athens) 101
Filothéi, Agía tomb of 108
Filoxenía 299
Finlay, George
tomb of 113
Fire services 309
Firewalking 45
First Cemetery of Athens 113
Flea Market (Athens) 87
Street-by-Street map 84
Flight connections in Greece
316–17
Florás-Karavías 73
Flowers 23
Foinikoúnta
hotels 268 Folk Art
Folk Art Museum
(Náfplio) 182
Greek Folk Art Museum
(Athens) 110
shops in Athens <b>115</b> , 117
Folk Art - I.S.P.S. (Athens) 117
Folk Museum (Andrítsaina) 177
Folk Museum (Kastoriá) 240
Folk Museum (Stemnítsa) 176
Folk Museum (Xánthi) 255
Folklife and Ethnological
Museum (Thessaloníki) 245
Food and drink
breakfast 278
fast food and snacks 278
The Flavours of Greece
280-83
retsina 147
shops 296
shops in Athens 116, 117
vegetarian food 279
see also Restaurants
Football 120
Franks 36, 192
French Institute (Athens) 121
Frescoes
Byzantine churches 21
Thíra <b>71</b>

Freud, Sigmund 55

Fterólaka 221

G Gagarin 205 Live Music Space (Athens) 121 Galaktopoleío 277 Galaxídi 224 hotels 271 Galerius, Emperor 35, 248 Arch of Galerius (Thessaloníki) 35 244 Rotónda (Thessaloníki) 244 Galleries see Museums and galleries Gardens see Parks and gardens Gátsos Níkos 17 Gazarte (Athens) 121 Gennádeion (Athens) 73 Gennadion Library (Athens) see Gennádeion Gennádios, Ioánnis 73 Génnisis tis Theotókou 47 Geometric art 71 Geometric pottery 28 George, St 45 George I, King 81 Geórgios, Agios (Athens) 72 Geráki 189 Germanós, Archishop of Pátra 41 birthplace 176 Geroliménas restaurants 291 Ghiolman Yachts 300 Giannena see Ioánnina Gla 221 Glyfáda 149 Glyfáda Golf Course (Athens) 121 Gods, goddesses and heroes 52-3 Goethe, Johann Wolfgang von 193 Golden Fleece 220 The Golden Fleece (Draper) 220 Golden Hall (Athens) 117 Golf 120 Gortys see Ancient Gortys Goths 35 Goulandrí, Nikólaos and Dolly 74 Goulandrís Natural History Museum (Kifisiá) 151 "Great Idea" 40, 41 Great Lávra 36-7 Great Powers 40 El Greco 73 Grecotel 263 Greek Camping Association 263 Greek Folk Art Museum (Athens) 110 Street-by-Street map 103 Greek language 17 Greek Myths in Western

Art 55

Greek Orthodox Church 14, 307 Faster 44-5 icons 76 Greek Revolution (1821) see War of Independence Greek Tourist Office (FOT) 306 Greek Travel Pages 263 Green Farm (Athens) 117 Gregory V. Patriarch 81. 108, 176 Grigorákis, Tzanetakis 198 Grigorákis clan 194 Grigoriou (Mount Athos) 253 Gucci 117 Gulf of Corinth 162, 224-5 Gymnasium (Ancient Delphi) 231 Gvnaikokratía 48 Gýtheio 160, 198 hotels 268 restaurants 289 Gýzis. Nikólaos 73 The Carnival in Athens 77

н Hades Ancient Fleusis 157 Eleusinian Mysteries 156 Greek myths 52 Necromanteion of Efvra 212 Hadrian, Emperor 34 Ancient Olympia 170 Panathenaic Stadium (Athens) 113 statue of 91 Temple of Olympian Zeus (Athens) 111 Hadrian's Arch (Athens) 111 Hadrian's Library Street-by-Street map 85 Half Note Jazz Club (Athens) 121 Halkidikí see Northern Chalkidikí Halys, River 228 Hansen, Christian 81 Hansen, Theophil 81 Asteroskopeíon (Athens) Athens Academy 81 Mitrópoli (Athens) 108 National Library (Athens) 81 Záppeion (Athens) 112 Harpokrates 247 Haseki, Hadji Ali 111 Health 308-9 Hector 54 Hegeso 71, 88 Helen (mother of

Constantine I) 37, 45

Helen of Troy 27, 89	Holidays, public 48	Insurance
curse of the House of	Holy Luke 222, <b>223</b>	cars 320
Atreus 179	Homer 198	medical 308
Gýtheio 198	Ancient Tiryns 181	travel 308
Trojan War 52, <b>54</b>	Iliad 29, 54, 56	InterAmerican Towing
Helios 52, 53	Odyssey 29, 55, 56	Company 321
Hellas (taxis) 326	Spiliá tou Néstora 201	International Student and
Hellas Service 321	Homeric kingdoms 28	Youth Travel Service 305,
Helle 220	Hoplite warriors 28–9	317
Hellenic Chamber of Hotels	Horse of Troy 55	Ioánnina 210–11
263	Hospitals 309	hotels 271
Hellenic Maritime Museum (Piraeus) 155	Hotels 260–75	restaurants 292 Ioánnina's Cultural Summer
Hellenic Ornithological	alpine refuges <b>262</b> , 263 Around Athens 268	46
Society 299	Athens 264–7	Iolkós 220
Hellenic Skiing Federation 299	baby-sitting facilities 305	Ionian Islands 39
Hellenic Yachting Federation	booking 261	Ionic temples 59
300	Central and Western	Iphigéneia 54, 55
Hellenistic Greece 32–3	Greece 270–73	Ancient Brauron 146
sculpture 71	chain hotels <b>260</b> , 263	Ipsus, Battle of (301 BC)
Helmós see Mount	disabled travellers 263	32
Chelmós	domátia 260–61	Iraíon Perachóras see
Hephaisteion (Athens) 91	grading 261	Heraion of Perachóra
Hephaistos 84	monasteries 262	Ireland
Hera 52, 53	Northern Greece 273-5	Irish Embassy 307
Amymone 183	opening seasons 261	Greek Tourist Office 305
Argive Heraion 181	Peloponnese 268–70	Irene, Empress 36, 80
statue of 71	prices 261	Iréon Perachóras see
Heraion of Perachóra 167	restored settlements and	Heraion of Perachóra
Herakles	buildings 260	Isaias, Bishop 222
Ancient Olympia 172	rural tourism <b>262</b> , 263	Isis 241
Greek myths 52 The Labours of Herakles 53	tipping 307	Island (Athens) 121
statues of 97	youth hostels <b>262</b> , 263 House of Atreus,	Issus 32 Isthmia <i>see</i> Ancient
Hercules see Herakles	Curse of 179	Isthmia see Ancient
Hermes 52–3	House of Masks (Delos) 35	Isthmos tis Korínthou see
Golden Fleece 220	Hoxton (Athens) 121	Corinth Canal
Trojan War 54	Hydra 177	Itéa 224
Hermes (Praxiteles) 172	,	Ithómi see Ancient Messene
Herodes Atticus 145, 172		Ivíron Moní
Odeion (Ancient Corinth) 163		(Mount Athos) 254
Panathenaic Stadium (Athens)	I	IYHF (International Youth Hostel
113	Ibrahim Pasha 200	Federation) 262, 305
Herodes Atticus Theatre	Icons 76	see also YHA (Greece),
(Athens) see Theatre of	icon painters in Pláka	YHA (UK)
Herodes Atticus	(Athens) 109	
Herodotus 30, 56	School of Crete 38	
Battle of Thermopylae 224	Virgin Mary 21	J
death 30	What to Buy in Greece	
Heroes 52–3	297 Ideál (Athens) 121	Jason 211, <b>220</b> Jazz
Hertz 321 Heruli tribe 91, 95, 96	Igoumenítsa	Athens <b>120</b> , 121
Hesiod 56	hotels 272	Jellyfish stings 309
Heyden, Admiral 200	Iktinos 98, 156	Jewellery
Hill of the Nymphs	Iliad 29, 54, 56	shops in Athens <b>115</b> , 117
(Athens) 101	Ilías, Profítis (Prophet	What to Buy in Greece
Hippodameia 172	Elijah) 72	297
Hipponax 56	Ilías Lalaoúnis Jewellery Museum	Jewish Museum of Greece
Hiring cars <b>320</b> , 321	(Athens) 117	(Athens) 110
Historical and Ethnological	Ilisia (Athens)	Jocasta 221
Society of Greece 80	hotels 264	John of Austria, Don 38
History 25–43	Illisós, River 150–51	John the Baptist, St 46, 47
Hitchhiking 305, 321	Immunization 309	Jung, C G 55
Hlemoútsi see Chlemoútsi	Independence Day 44	Junta 43
Castle	Inner Máni 198–9	Justinian, Emperor
Holiday Care Service 263, 305	Inoculations 309	211

Professor

K	Kazantzákis, Níkos 42, 195	Kyriazópoulos
Kafeneía 277, 278	Kelefá Castle 198	Vasíleios 86
Kaïkias 87	Kerameikós (Athens) 60, 71,	Kyriazópoulos
KAL Aviation 317	88–9	Museum (At
Kalamáta	Keramikós (Athens) see	Street-by-Stre
hotels 269	Kerameikós	Kyrrestes, And
restaurants 289	Kéros 70	
Kalamítsi 249	Kéros-Sýros culture 26	
Kalampáka	Kesariani Monastery see Moní	L
hotels 271	Kaïsarianís	_
restaurants 292	Khalkidhikí see Northern	Laius 221
Kalávryta 41	Chalkidikí	Lambrópoulos
hotels 269	Khlemoútsi see Chlemoútsi Castle	Lamía 224 Lamian War 22
Kalávryta-Diakoftó Railway	Kifisiá <b>151</b>	Lampéti, Elli 7
168	hotels 267	Lampéti (Ather
Kaldarás, Apóstolos 17	restaurants 288	Landscape of M
Kálkos, Panagiótis 88	Kifissiá see Kifisiá	Greece 22–3
Kallikrates	Kípoi 207	Language 17
Parthenon (Athens) 98	Kitchenware shops <b>116,</b> 117	Lárisa
Temple of Athena Nike	Kládeos, River 170	OSE office 3
(Athens) 96	Kleánthis, Stamátis 76	railway statio
Kallimármaro Stadium 113, 120	KLM 317	Lausanne, Trea
Kallithéa 249	Klytemnestra 55	41
Kalógria 169	curse of the House of	Lávrio 141, 148
hotels 269	Atreus 179	Lavrion see Láv
Kanellópoulos Museum	tomb of 180	Lazarímos, Ioá
(Athens) 104	Knights of St John 38-9	League of Cori
Street-by-Street map 102	Knosós 27, 41	Lear, Edward 7
Kanellópoulos, Pávlos and	Knossós see Knosós	Leather goods
Alexándra 104	Koímisis tis Theotókou 47	What to Buy
Kantakouzinós, Prince 188	Kókkoras Bridge 174	Lechaion Way
Kapnikaréa (Athens) 80	Kokonáki Square (Athens)	Lefkádia 242–3
Kapodístrias, Ioánnis 182 assassination 40, 182	see Plateía Kolonakíou	Legal assistanc
becomes first president of	Kolokotrónis, General	Leighton, Lord
Greece 40	Theódoros 73	Lent 45
Karaïskáki Stadium	death mask 73	Leo III, Pope 3
(Athens) 120	Karýtaina 176	Leo IX, Pope 3
Karamanlís, Konstantínos 17, 43	tomb of 113	Leonidas I of S Battle of The
Káranos waterfall (Edessa)	weapons 80 Kolonáki (Athens) <i>see</i> Plateía	statue of 224
243	Kolonakíou	Lepanto, Battle
Kardamýli 195	Komotiní 256	<b>38</b> , 225
hotels 269	Konstantínos Palaiológos	Lérna 177
Karýtaina 160, 176	169, 192	Lernaean hydra
Kartsonákis, Nikólaos 88	Konstantínos Palaiológos	Leukadia see Lo
Kassándra 249	(Chatzimichaïl) 218	Leuktra, Battle
Kassandros, King 244	Kóntoglou, Fótis 80, 150	Libraries
Kassope see Kassópi	Korinthiakós Kólpos see Gulf	Gennádeion
Kassópi 212	of Corinth	Hadrian's Lib
Kassopians 212	Koroibos of Melite 88	Street-by-Stre
Kastamonítou Moní (Mount	Koroivos 173	National Libi
Athos) 252	Koróni 147, 200, 260	(Athens) 81
Kastoriá 240	hotels 269	Likavitos Hill (
hotels 274	restaurants 290	Lykavittós H
restaurants 294	Korónia, Lake 236	Límnes Préspo
Kastráki	Kosmos (taxis) 326	Lakes
restaurants 292	Kotsóvolos (Athens) 117	Limosa Holiday
Kástro (Mystrás) 193	Kotýchi lagoon 169	Lion Gate (My
Kástro Gónnon 213	Koukáki (Athens)	Lips 87
Katerína Avdelopoúlou- Vonta 117	hotels 264	Listings magaz
Katharí Deftéra (Pátra) 44	Koun, Károlos 77 Koúros 28	Athens 118 Literature 56–7
Kaufali Dellela (Falla) 44 Kavála (Kaválla) 235, <b>255</b>	Koutoúki 276	Litóchoro 241
hotels 274	Koutoúki Cave 150	hotels 274

Ksánthi see Xánthi

restaurants 294

Folk Ceramic hens) 86 eet map 85 rónikos 85 (Athens) 117 24 ns) 121 Mainland 19 on 319 aty of (1923) vrio nnis 154 inth 31 73, 77 in Greece 297 162 e for tourists 308 55 36 Sparta 189 ermopylae 224 e of (1571) a 53 efkádia of (371 BC) 31 (Athens) 73 orary eet map 85 rary Athens) see n *see* Préspa vs 299 cenae) 178 ines 306 hotels 274 restaurants 294

Lófos tou Lykavittóu see Lykavittós Hill Lófos tou Stréfi (Athens) see Stréfi Hill Loúis, Spyrídon 41 Loumidis (Athens) 117 Loúsios Gorge 174-5, 176 Ludwio King of Bayaria 80 Lycabettus (Athens) see Lvkavittós Hill Lvgourió 185 Lvkabettus (Athens) see Lvkavittós Hill Lykavittós Hill (Athens) 72 restaurants 287 Lykavittós Theatre (Athens) 121 Lykodímou family 111 Lykourgos 29 Panathenaic Stadium (Athens) 113 Theatre of Dionysos (Athens) 95, 100 Lyrikí Skiní Olympia Theatre (Athens) 121 Lysanias 89 Lysias 57 Lysicrates Square (Athens) see Plateía Lysikrátous Lysikrates 109 Lysikrates Square (Athens) see Plateía Lysikrátous Lýtras, Nikifóros 73 Lýtras, Nikólaos 73 M Macedonia 233 Macedonian Royal Family Macedonian Tombs (Vergína) 242 Magazines 313 Athens 116, 117 entertainments listings 118, 306 Mageirió 276 Mahmud II. Sultan 210 Makedonía see Macedonia Makrigiánnis, General 80 Makrygianni (Athens)

hotels 265 restaurants 285

Makrynítsa 218, **220** hotels 272 Máni

Inner Máni 198–9 Outer Máni 194–5 Maniot Feuds 194

Maps Ancient Delphi 228

Around Athens 142–3 Athens 64–5 Athens: Central Athens North 67 Maps (cont.) Athens: Central Athens South 83 Athens: Central Pláka 102–3

Athens: getting around 324 Athens: Monastiráki 84–5 Athens Street-Finder 122–35 Athens transport links 327 Byzantine Greece 36 Central and Western Greece

Central and Western Greece 204–5 Classical Greece 30 Dark Ages and Archaic

Period 28 Emerging Greek State 40 Europe and North Africa

flight connections within Greece 316 Greece 12–13

Greece in 1493 38 Hellenistic Greece 32–3 Inner Máni 198

Kerameikós (Athens) 88–9 Loúsios Gorge 174–5

Mainland Greece 138–9 Metéora 216 Mount Athos 252

Náfplio 183 Northern Greece 234–5 Outer Máni 194

Mystrás 192

Peloponnese 160–61 Pílio 218–19 Piraeus 155

Piraeus port 323 Prehistoric Greece 26 rail network 319

road maps 321 Roman Greece 34 Thessaloníki 245

Víkos Gorge walk 208 wetland wildlife 236–7 Zagórian villages 207

Maquis 22–3 Marathon see Marathónas

Marathon, Battle of (490 BC) 29, **145** Marathon, Lake 145

Marathon Boy 70, 71 Marathónas 145

Marcellinus, Flavius Septimius 96

Marína Zéas 154 Maris (Athens) 117 Mark Antony 34 Markets **296** 

Athens **114**, 117 Flea Market (Athens) 87 Markópoulo 147 Marmaria Precinct (Ancient

Delphi) 230 Maron 257 Maróneia 256–7

Maronia see Maróneia

Maroúsi restaurants 290

Martínos (Athens) 117 Martin Randall 298

Mary see Virgin Mary
Mask of Agamemnon 69, 70
MasterCard 310

Máti 145 Mausoleum, Halicarnassus

Mavrokordátos, Aléxandros

Mavromáti see Ancient Messene

Mavromichális, Pétros 194, 198 Mavromichális clan

Mavromichalis cian Areópoli 198 Kardamýli 195

Maniot feuds 194 Mavronéri 168 Max Mara (Athens) 117

Max Mara (Athens) 11/ May Day 45 Medea 220

Medical insurance 308 Medical treatment 308 Megáli Evdomáda 45

Megáli Evdomáda 45 Megálo Metéoro 216 Megálo Pápigko 203, **207** 

hotels 272 Víkos Gorge walk 208

Megístis Lávras Moní (Mount Athos) 254 Mehmet II, Sultan 38, 150

Mehmet II, Sultan 38, 150 Mehmet Ali, birthplace 255 Melás. Pávlos 245

Meltémi (wind) 46 Menelaos, King of Sparta 52,

54 Menu, classic Greek 280–81 Merkoúri. Melína 43, 97

tomb of 113 Mésa Máni *see* Inner Máni Mesolóngi 225

Messene see Ancient Messene Messíni see Ancient Messene Messolongi see Mesolóngi

Messolongi *see* Mesolóngi Metamórfosi (Préspa Lakes) 237

Metamórfosi (Sithonía) 249 Metamórfosi (Transfiguration of Christ) 47

Metaxás, Anastásios 113 Metéora 138, **216–17** 

Methóni **200** hotels 269 restaurants 290

Athens 325, 327 Métsovo **209** hotels 272

Mezedopoleío 277 Michael, St 76 Michael II of Epirus 213 Mikínes see Mykínes Mikrí Mitrópoli (Athens) see Monasterias (cont.) Panagía Gorgoeníkoïs Varlaám (Metéora) 216 Mikró Pápigko 207 Vatopedíou (Mount Athos) hotels 272 Mikrolímano 142 154 Zalóngou 212 Monastiráki (Athens) 117 Mikrolímni 237 hotels 265 Miliés 19. 219. 220 Mílos 70 restaurants 285-6 Miltiades 145, 172 Street-by-Street map 84-5 Mineralogical Museum Monemvasía 13, 139, 186-8 (Lávrio) 148 hotels 269 Minoan civilization 26-7 restaurants 290 Missolongi see Mesolóngi siege of (1821) 188 Miss TK (Mitarákis) 88 Monemvassía see Monemvasía Mitarákis, Giánnis Money 311 Miss TK 88 banks 310 Mithridates 34 credit cards 310 Mitrópoli (Athens) 108 currency exchange 310 Street-by-Street map 102 debit cards 310 travellers' cheques 30 Mitrópolis (Athens) see Mitrópoli Moní Agías Lávras 168 Mitrópolis (Mystrás) 192 Moní Agíou Ioánnou Mnesikles 96 Prodrómou 175 Mnimeio Lysikrátous (Athens) Moní Agíou Nikoláou 209 see Plateia Lysikrátous Moní Aimvalón 175 Mnisikléous (Athens) 121 Moní Dekoúlou 194 Modern Greece 40-41 Moní Grigoríou 233 Modigliani, Amedeo 74 Moní Kaïsarianís 143, Mohnblumchen (Athens) 150\_51 117 Moní Megálou Spilaíou 168 Monasteries Moní Néa Filosófou 174 dress code 307 Moní Pantánassas (Mystrás) opening hours 306 192 193 photography in 307 Moní Perivléptou (Mystrás) Agías Lávras 168 19. 192 Agíou Georgíou Moní Zalóngou 212 Feneoú 168 Monodéndri 207 Agíou Ioánnou Víkos Gorge walk 208 Prodrómou 175 Moore, Henry 68, 74 Agíou Nikoláou 209 Mopeds Agiou Nikoláou hiring 320-21 (Metéora) 204 Móralis 73 Aimvalón 175 Moreas, Jean 112 Dekoúlou 194 Morosini, General Francesco Great Lávra 36-7 98. 101 Grigoríou 233 Mosaics Ivíron (Mount Athos) 254 Ancient Pélla 42, 243 Kaïsarianís 143, 150-51 Monastery of Osios Loukás 222, Megá Spílaio 168 Megálo Metéoro 216 Osios Davíd (Thessaloníki) Megístis Lávras (Mount 248 Athos) 254 Thessaloníki Archaeological Museum 246 Metéora 216-17 Monastery of Dafní 139, Moschophoros 97 Motorbikes, hiring 320-21 141. 152-3 Monastery of Osios Loúkas Mount Athos 139, 203, 222-3 233, 252-4 Mount Athos 252-4 Orthodox life on Mount Néa Moní Filosófou 174 Athos 254 Paleá Moní Filosófou 175 Mount Chelmós 168 Pantánassas (Mystrás) 192, Mount Erymanthus 53 Mount Ida 52 Perivléptou (Mystrás) 19, 192 Mount Olympos 241 Rousánou (Metéora) 216 Mount Parnassus 221 Stavronikíta (Mount Athos) Mount Párnitha 151 254 Mount Pentéli 141

Mount Taÿgetos 195 Mount Ymittós 141 Mountains alpine refuges 262, 263 Moúresi 220 Mouseío Ellinikís Laïkís Téchnis (Athens) see Greek Folk Art Museum Mouseío Ellinikón Laïkón Mousikón Orgánon (Athens) see Museum of Greek Popular Musical Instruments Mouseío Istorías tou Panepistimíou Athinón (Athens) see University of Athens Museum Mouseío kai Kéntro Melétis tou Ellinikoú Theátrou (Athens) see Theatrical Museum Mouseío Kanellopoúlou (Athens) see Kanellópoulos Museum Mouseio Kykladikis kai Archaías Ellinikís Téchnis (Athens) see Museum of Cycladic Art Mouseío Mpenáki (Athens) see Benáki Museum Mouseío tis Póleos ton Athinón (Athens) see City of Athens Museum Mousikís Mégaron Concert Hall 121 Movies see Cinema Mpoémissa (Athens) 121 Mpoúrtzi see Boúrtzi (Náfplio) Mpraésas, Dímos 88 Municipal Art Gallery (Athens) 88 Municipal Art Gallery (Piraeus) 155 Municipal Museum (Ioánnina) 210 Municipal Museum (Kavála) 255 Municipal Theatre (Piraeus) 154\_5 Museums and galleries admission charges 306 opening hours 306 photography in 307 shops 115, 117 Acrocorinth 166 Acropolis Museum (Athens) 94, 100 Ancient Neméa 167 Ancient Tegéa 177 Archaeological Museum (Argos) 177 Archaeological Museum (Ioánnina) 210 Archaeological Museum (Kavála) 255 Archaeological Museum (Komotiní) 256

Museums and galleries (cont.) Archaeological Museum (Náfolio) 182 Archaeological Museum (Piraeus) 155 Archaeological Museum (Spárti) 189 Archaeological Museum (Thebes) 221 Archaeological Museum (Véroia) 242 Archaeological Museum (Vólos) 220 Archontikó Tosítsa (Métsovo) 209 Avérof Gallery (Métsovo) Benáki Museum (Athens) Botanical Museum (Athens) 112 Brauron Museum (Ancient Brauron) 147 Byzantine Museum (Athens) 76 Byzantine Museum (Ioánnina) 210 Byzantine Museum (Kastoriá) 240 City of Athens Museum (Athens) 77 Delphi Museum (Ancient Delphi) 231 Díon Museum (Ancient Díon) 241 Ecclesiastical Art Museum (Alexandroúpoli) 257 Eleusis Museum (Ancient Eleusis) 157 Folk Art Museum (Náfolio) 182 Folk Museum (Andrítsaina) Folk Museum (Ioánnina) 210 Folk Museum (Kastoriá) 240 Folk Museum (Stemnítsa) 176 Folk Museum (Xánthi) 255 Folklife and Ethnological Museum (Thessaloníki) 245 Goulandrís Natural History Museum (Kifisiá) 151 Greek Folk Art Museum (Athens) 103, 110 Hellenic Maritime Museum (Piraeus) 155 Ilías Lalaoúnis Jewellery Museum (Athens) 83, 104 Jewish Museum of Greece (Athens) 110 Kanellópoulos Museum (Athens) 102, 104 Kyriazópoulos Folk Ceramic Museum (Athens) 85, 86 Lamía Museum 224

Museums and galleries (cont.) Marathon Museum (Marathónas) 145 Mehmet Ali's Birthplace (Kavála) 255 Mineralogical Museum (Lávrio) 148 Municipal Art Gallery (Athens) 88 Municipal Art Gallery (Piraeus) 155 Municipal Museum (Ioánnina) 210 Municipal Museum (Kavála) 255 Museum of Byzantine Culture (Thessaloníki) 244 Museum of the City of Athens Museum of Cycladic Art (Athens) 74-5 Museum of Folk Life and History (Komotiní) 256 Museum of Greek Popular Musical Instruments (Athens) 102. 104 Museum of the Macedonian Struggle (Thessaloníki) 245 Museum of the Máni (Gýtheio) 198 National Archaeological Museum (Athens) 68-71 National Gallery of Art (Athens) 73 National Historical Museum (Athens) 80 Nautical Museum (Galaxídi) 225 Numismatic Museum (Athens) 81 Oberlander Museum (Athens) 89 Olympia Archaeological Museum 172 Pánou Azavantinoú Museum of Stage Decor (Piraeus) 155 Popular Art Museum (Ioánnina) 210 Spathári Museum of Shadow Theatre (Maroúsi) 151 Stathátos Mansion (Museum of Cycladic Art, Athens) 75 Theatrical Museum (Athens) 77 Theófilos Museum (Anakasiá) 220 Thessaloníki Archaeological Museum 246-7 University of Athens Museum 102, 104 Vorrés Museum (Paianía) 150 War Museum (Athens) 73 Music classical 119, 121

Mucic (cont.) Museum of Greek Popular Musical Instruments (Athens) 102. 104 rock and jazz 120 121 traditional Greek 119 121 Muslims 307 Mussolini Benito 47 Mycenae 139. 178-9 oet 70 civilization 26-7 hotels 270 Tombs of Mycenae 180 Trojan War 54 Mygdalinós, Dimítrios 86 Mvkínai *see* Mvcenae Mykínes 179 Mystra see Mystrás Mystrás 22, 37, 138, 192-3 Myths 52-3

# N

Náfoaktos 224-5 hotels 273 Náfpaktos, Peace of (217 BC) 33 Náfplio 17, 18, 159, 182-3 hotels 269 map 183 restaurants 290 Name days 48 Naós tou Olympíou Diós (Athens) see Temple of Olympian Zeus Náousa 243 Napoleon I, Emperor 194 National Archaeological Museum (Athens) 68-71 classical sculpture 71 floorplan 68-9 Geometric and Archaic art Mycenaean art 70 Neolithic and Cycladic art 70 pottery collection 71 Roman and Hellenistic sculpture 71 Thíra frescoes 71 Visitors' Checklist 69 National Gallery of Art (Athens) 73 National Gardens (Athens) 112 National Historical Museum (Athens) 80 National Library (Athens) 81 National Museum see National Archaeological Museum (Athens) National Theatre (Athens) 81, 121 NATO 42 Nature tours 298

Naturetrek 298

Nauplia see Náfplio

Nauplion see Náfplio Nautical Museum (Galaxídi) Navarino, Battle of (1827) 40 200 Néa Fókaia 249 restaurants 205 Néa Poteídaia 249 Necromanteion of Efvra 212 Naktários 217 Neméa see Ancient Neméa Nemean lion 53 Nemesis 144, 145 Neo-Classical architecture 21 81 Néo Oítvlo 194 Neolithic Greece 26, 70 Néos Kósmos (Athens) hotels 265 Néos Marmarás hotels 27/1 Néos Mystrás hotels 270 Nero, Emperor 34 Corinth Canal 167 Olympic Games 173 Theatre of Dionysos (Athens) 100 Nestor, King 201 Nestor's Palace 70. 201 Néstos Delta 237 Néstos Valley 233, 255 New Year 48 New Zealand Embassy 307 Newspapers 313 Athens 116, 117 Nicholas, St 48, 76 Nightclubs Athens 120, 121 Nike 33 Nikias 96 Nikópoli 213 Nikópolis see Nikópoli Nisí 211 Nivelet, Jean de 189 Normans 37 Northern Chalkidikí 249 Northern Greece 233-57 climate 49 Exploring Northern Greece 234-5 hotels 273-5 restaurants 294-5 Notos 87 Notos Galleries 117 Notos Home (Athens) 117 Nude bathing 307

# 0

Nyklians 194

Oberlander, Gustav 89 Oberlander Museum (Athens) 89

Ochi Day 47 Octavia 163 Octavian, Emperor 213 Odeion of Agrippa 90 Odvssev 29, 55, 56 Oedinus, legend of 221 Oino-Pnévmata (Athens) 117 Oinomaos 172 Oítylo 194 Olimbos Oros see Mount Olympos Olive trees 22-3 Olives and olive oil 283 Olymbia see Ancient Olympia Olympia see Ancient Olympia Olympia Archaeological Museum 172 Olympiakó Stadium 120 Olympic Airlines 314, 316. 317 Olympic Aviation 317 Olympic Games 41, 173 Olympos, Mount see Mount Olympos Olympos National Park 241 Omónoia (Athens) hotels 265\_6 restaurants 286 Onassis, Aristotle 42, 43 Opening hours 306 banks 310 shops 296 shops in Athens 114 Opening seasons hotels 261 Oracle of Delphi 30, 221, 228 Oracle of Zeus (Dodóni) 211 Oratory 57 Orchids 23 Orestes 55 Ancient Brauron 146 curse of the House of Atreus 179 Eumenides 101 Oropós see Ancient Oronós Oroseirá Píndou see Píndos Mountains Orpheus 76, 117 Ortelius, Abraham 25 Orthodox Church see Greek Orthodox Church

OSE (Organismós

of Osios Loúkas

Otto, King 80

portrait of 40

Sidirodrómon Elládos) 319

City of Athens Museum 77

Neo-Classical architecture

Royal Palace (Athens) 40

Mitrópoli (Athens) 108

Osios Loúkas see Monastery

Otto de la Roche, Duke of Athens 152 Ottoman Greece 37, **38–9** Ouranoúpoli (Mount Athos) 252 Outdoor activities 298–301 Outer Máni 194–5 *Ouzerí* 277 *Ovelistírio* 278 Oxíá Viewpoint Víkos Gorge walk 208

Pachómios, Abbot 193 Package holidays 314 Paeania see Paianía Pajanía 150 Painting see Art Paionios 172 Palaeolithic civilization 26 Palaió Fáliro 149 Palamedes 183 Palamídi (Náfolio) 183 Paleoú Filosófou 175 Pamphile 89 Panagía Eleoúsa 237 Panagía Gorgoepíkoos (Athens) 105 Street-by-Street map 102 Panagía i Spiliótissa (Athens) 95 Panathenaic Stadium see Kallimármaro Stadium Panathenaic Way 90 Pangráti (Athens) restaurants 286-7 Panhellenic Games 138 Panhellenic Socialist Movement (PASOK) 17. Pános Aravantinoú Museum of Stage Decor (Piraeus) Pantánassa church Street-by-Street map 85 Panteleímon, St 47 Papadáki, Eléni 77 Papadópoulos, Colonel 43 Papandréou, Andréas 17, 43 Papandréou, Geórgios 19, 42, 43 Párga 205, 212 hotels 273 restaurants 293 Paris 52 Curse of the House of Atreus 179 Gýtheio 198 Trojan War 54, 55 Parking, in Athens 326 Parks and gardens Attica Zoological Park 143, 150 Chília Déndra (Náousa)

242, 243

Pelopónnisos see

Peloponnese

Parks and gardens (cont.) Pelons 159 172 Píndos Mountains 16. 206. 209 National Gardens Pentecost 46 wildlife 206 (Athens) 112 Pentéli, Mount see Mount Pentéli Pindus see Pindos Mountains Stréfi Hill (Athens) 72 Penthesileia 55 Pineios River 213 Parnassós see Mount Pentikosti 46 Piraeus 154-5 Pérama Caves 211 hotels 267 Darracene Perati 147 Parnes see Mount Párnitha map 155 Párnitha Mount see Mount Perdiccas I. King of port map 321 Dámitha Macedon 242 restaurants 288–9 Parthénis, Konstantinos 88 Perfumes Pireás see Piraeus Parthénis (Athens) 117 duty-free allowances 304 Plaisance Duchesse de 76 Parthenon (Athens) 95 98-9 Perikles 30 Pláka (Athens) frieze 30 Acropolis (Athens) 94, 95 hotels 266 history 30 Lávrio silver mines 148 icon painters 109 Venetians damage 39 Pnvx Hill (Athens) 101 restaurants 287 Parthenon of the Bear Maidens statue of 77 Street-by-Street map 102-3 (Ancient Brauron) 141 Tomb of the Unknown Plants 22-3 Soldier (Athens) 112 Plataiai, Battle of (479 BC) 29, 224 Pasalimáni (Zéa) 154 PASOK see Panhellenic Plataians 145 Persenhone Plataniá 219 Socialist Movement Ancient Eleusis 157 Plateía Filikís Etaireías Pass of Thermopylae 224 Eleusinian Mysteries 156 Passavá, Castle of 198 Greek myths 52 (Athens) see Plateía Passports 304 Personal security 308 Kolonakíou Petrálona Caves 249 Plateia Kolonakiou (Athens) Pátra 169 Petrol stations 321 festivals 44 hotels 271 Pharmacies 309 Plateía Lysikrátous railway station 319 Pheidias 70 (Athens) 109 restaurants 290 Ancient Olympia 170 Street-by-Street map 103 Pátra Summer Festival 47 Athena Lemnia 31 Plateía Syntágmatos Datras son Dátra Athena Parthenos 98 (Athens) 112 Patroklos 54 Parthenon 58, 98 Plato 30, 57 Paul St statue of Olympian Zeus Academy 31, 36 Areopagos Hill Kritías 72 (Athens) 101 Philip II. King of Macedon Plethon or Geórgios Corinth 34, 162 25. 30. 233. 242 Gemistós 193 Kavála 255 Ancient Díon 241 Pnyx Hill (Athens) 101 "letters to the Corinthians" Demosthenes attacks 57 Poetry 56 166 League of Corinth 31 Poison treatment centre Pausanias Pélla 42 (Athens) 309 Asklepieion (Epidaurus) 184 Polemikó Mouseío (Athens) Philippeion (Ancient see War Museum Guide to Greece 35, 56, 113 Olympia) 170 Thebes 221 Peania see Paianía Police 308, 309 Pefki Tennis Club (Athens) tomb of 31. 242 Poliorketes, Demetrios 101 Tower of the Winds Politeia (Athens) 117 Peiraías see Piraeus (Athens) 86 Pollution Peiraievs see Piraeus treasures of 246 in Athens 326 Peirithous, King 172 Philip V, King of Macedon Polykleitos the Younger Peisistratos 29 33 184, 185 Ancient Brauron 146 Philopappus, Caius Julius Polyzalos 231 Temple of Olympian Zeus Antiochus Popular Art Museum (Athens) 111 Monument of (Athens) 101 (Ioánnina) 210 Péla see Ancient Pélla Philosophers 57 Poros, King of India 33 Peleus 71 Pórto Karrás 249 Phonecards 312 Pelion see Pílio Photography 307 Pórto Koufó 249 Pélla see Ancient Pélla Phrixus 220 Pórto Lágos 237 Pelopia 179 Phrygana 22-3 Pórto Ráfti 147 Picasso, Pablo 73, 74 Peloponnese 159-201 Portochéli climate 49 Picnics 279 hotels 270 hotels 268-70 Pílio 218-20 Poseidon 52 map 160-61 Pílion see Pílio Ancient Isthmia 167 restaurants 289-91 Pílos see Pýlos Erechtheion (Athens) 96 Peloponnesian Folklore Pinakothíki tou Dímou Temple of Poseidon Foundation 182 Athinaíon (Athens) see (Soúnio) 148-9 Peloponnesian War 30 Municipal Art Gallery Posidonio (Athens) 121

Píndhos see Píndos

Mountains

Possídi 249

Postal services 313

Poste restante 313 Dombrandt 72 5 Pottery see Ceramics Rempétiki Istoria (Athens) Safety 308 Praviteles 70 121 Sailing holidays 299 Hormos 172 Resident's permits 298 St John's Day 46 Prehistoric Greece 26-7 Restaurants 276-95 St Nicholaos Rangayas Presentation of the Virgin in the Around Athens 288-9 (Athens) see Agios Nikólaos Athens 284\_8 Temple 47 Ragavás Presidential Palace (Athens) 112 breakfast 278 Salamis, Battle of (480 BC) Préspa Lakes 236-7 cafés and bars 277 1/10 Central and Western hotels 275 Salonica saa Thessaloníki Prespes see Préspa Lakes Greece 293-4 Salonika saa Thessaloniki Préveza **212–13** children in 279 Saltnan birdlife 225 Priam, King of Trov 54, dress code 279 Sáni 249 55 fast food and snacks Santoríni see Thíra Prime (Athens) 121 Sappho 29, 56 Privilege (Athens) 121 how to pay 278 Sarakatsans 210 Proedrikó Mégaro (Athens) Northern Greece 294-5 Saronic gulf 162 see Presidential Palace Peloponnese 289-91 Sárti 249 Profitic Ilíac 46 reservations 278 Savvopoúlou family 176 Prometheus 52 service and tipping Scènes de Massacres de Scio Propvlaia (Athens) 94. 96 278\_0 (Delacroix) 40 Próto Nekrotafeío Athinón smoking in 279 Schliemann, Heinrich 180 (Athens) see First Cemetery of tavernas 277 Mask of Agamemnon 69 Athens tipping 307 Mycenae 40, 178 types of 276 Protochroniá tomb of 113 (New Year) 48 vegetarian food 279 Schliemann's House (Athens) wheelchair access 279 Protomagiá 45 wine 278 Psarádes 17, 237 Schmidt, Friedrich 112 Psarotavérna 277 Restored settlements and School of Crete 38, 216 buildings, accommodation Peietariá 277 Scuba diving 120, 311 in 260 Psvrrí (Athens) Sculpture Retsina 147 restaurants 289 development of 70 Puaux, René 200 Rhamnous see Ramnoús National Archaeological Public holidays 48 Rhea 171 Museum (Athens) 71 Pýlos 200-201 Rhodes 38-9 Roman 71 restaurants 291 Colossus of Rhodes 33 Sea travel 323 Rigny, Admiral de Trojan War 54 Sea urchin stings 309 Pýrgos Diroú Caves 200 Seasons 44-7 199 Rítsos, Giánnis Seféris, Giórgos (George) 43 Giánnis Rítsos's House Pyrros, King of Epirus 32 tomb of 113 (Monemyasía) 186 Pvthia 231 SEO (Sýllogos Ellínon Riviéra (Athens) 121 Pythian Games 228, 230 Oreivatón) 263 Python 230 Road assistance 309 Road signs 320, 326 Serafetinídis (Athens) 117 Road travel 320-21 Serapian Iákovos (Athens) 117 Rock music R Serapis 233, 247 Athens 120, 121 Seven Wonders of the RAC 321 Rockefeller, John D Jr Ancient World 32 RADAR 305 Sèvres, Treaty of 41 Ródon (Athens) 121 Radio 312 Sfaktiría 201 Rafína 145 Roman Greece 34-5 Shadowed Coast 199 Ráfti island 147 Roman sculpture 71 Shepherds, Vlach 207, 209 Rail Europe (InterRail) Rossikí Eklisía Agiás Triádas Shopping 296-7 319 (Athens) see Russian Athens 114-17 Railways see Trains Church of the Holy Trinity Flea Market (Athens) 84, Rainfall 49 Rotónda (Thessaloníki) Ralph Lauren (Athens) 117 244 87 Ramblers Holidays 299 Rousánou (Metéora) food and drink 296 Ramnoús 144-5 markets 296 216 Raphael 57 opening hours 296, 306 Roxane 33

Royal Family, Macedonian

Rules of the road 320

Rural tourism 262, 263

Trinity (Athens) 111

Russian Church of the Holy

242

VAT and tax-free

What to Buy in Greece

shopping 296

Siátista 20, 240

297

Siestas 306

Raÿmóndos (Athens) 117

gods, goddesses and

Religion 14-15, 307

heroes 52-3

icons 76

Regilla 172

Sifnían Treasury (Ancient	Stathátos, Otho and Athiná	Tempe see Vale of Tempe
Delphi) 231	75	Temperatures 49
Silenus 95	Stathátos Mansion (Museum	Témpi see Vale of Tempe
Simítis, Kóstas 43	of Cycladic Art, Athens)	Temples
Simon, St 253	75	architecture 58-9
Simonides 145	Stathmós Laríssis (Athens)	Parthenon (Athens) 98-9
Símonos Pétras (Mount	hotels 267	Temple of Apollo (Ancient
Athos) 253	Stathópoulos Hotels 263	Corinth) 58
Sína, Baron 101	Stavronikíta Moní (Mount	Temple of Apollo (Ancient
Singapore Airlines 317	Athos) 254	Delphi) 58, 205, 229
Sithonía 249	Stávros Melissinós	Temple of Artemis (Ancient
Sixt 321	(Athens) 117	Brauron) 58
Skiing 298, <b>304</b>	Stavros tou Notou (Athens) 117	Temple of Athena Aléa
Skiron 86	Stavroúpoli 255	(Ancient Tegéa) 58
Slavs 36	Stefanópoulos clan 194	Temple of Athena Nike
Sleeping Girl (Chalepás) 42	Stemnítsa 175, <b>176</b> hotels 271	(Athens) 58, 94, <b>96</b>
Smoking duty-free allowances 304	Stereá Elláda 203	Temple of Bassae (Andrítsaina) 58, <b>177</b>
in restaurants 279	Stings, marine creatures 309	Temple of Hera (Ancient
Smyrna 41	Stoa of Attalos (Athens) 91	Olympia) 29, 58
Snacks 278	Stoúpa 195	Temple of Olympian Zeus
Snorkelling 299	Stravroulákis, Nikólaos 110	(Athens) 58, 83, <b>111</b>
Sóchos, Lázaros 80	Street of the Tombs (Athens)	Temple of Poseidon
Socrates 30, 57	88	(Ancient Isthmia) 58
Ancient Agora (Athens)	Stréfi Hill (Athens) 72	Temple of Poseidon
90	Strofiliá marsh 169	(Soúnio) 58
Tower of the Winds	Students 305	Temple of Zeus (Olympia)
(Athens) 86	Stymfalía, Lake 23	58
trial and execution 31	Stymfalían birds 53	Tennis 120
Solomós, Dionýsios 112	Styx, River 168	The Mall Athens 117
Solon 28	Sulla 34	Theatre
Sophocles 30, 56, 57	Summer in Greece 46–7	Argos 177
Theatre of Dionysos	Sunbathing 308	Athens 118, 121
(Athens) 100	topless 307	Dodóni 211
Sotiríou, Geórgios 76	Sunsail 299	Epidaurus 184
Sótris (Athens) 121	Sunshine 49	Greek drama 57, 185
Soúnio 143, 148–9	Superfast Ferries 317	National Theatre (Athens)
hotels 268 Sounion <i>see</i> Soúnio	Supermarkets	81 Spathári Museum of
Souvlatzídiko 278	Athens <b>114</b> , 117 Susa 33	Shadow Theatre (Maroúsi)
Sparta see Spárti	Swan Hellenic Cruises 300	151
Spárti 189	Swimming	Theatre of Dionysos
hotels 270	children's safety 305	(Athens) 95, <b>97</b>
life in ancient Sparta	safety 309	Theatre of Herodes
189	Sýnaxis tis Theotókou 48	Atticus (Athens) 48, 94,
Peloponnesian War 30	Sýntagma Square (Athens)	<b>97</b> , 121
restaurants 291	see Plateía Syntágmatos	Theatrical Museum (Athens)
Spathári family 151		77
Spathári Museum of Shadow		Thebes 221
Theatre (Maroúsi) 151	-	Theft 308
Specialist holidays 298–301	T	Themistokles 91
Speed limits 320	Taksími (Athens) 121	Battle of Salamis 148
Spiliá tou Néstora 201	Tanágra 75	Pnyx Hill (Athens) 101
Sports 298–301	Tantalos 159	Theodosius I, Emperor
Athens <b>120</b> , 121	Tavernas 277	Ancient Delphi 228
Origins of the Olympic	Tax, VAT 296	Ancient Eleusis 156
Games 173 Spring in Greece 44–5	Taxis 321	death 35 Dodóni 211
Spring of Daphne 213	Athens 326 tipping 307	Olympic Games forbidden
STA Travel 305	Taÿgetos, Mount see Mount	by 173
Stádio (Athens) see	Taÿgetos, Mount see Mount Taÿgetos	Theofánia (Epiphany) 48
Kallimármaro Stadium	Tegéa see Ancient Tegéa	Theofánis 217
Stadium (Ancient Delphi)	Telemachos 201	Theofilos 25
230	Telephones 312, 313	Thermopylae 224
Stágeira 249	Television 312	Thermopylae, Battle of
Staïkópoulos, Stáïkos 183	Témbi see Vale of Tempe	(480 BC) 29, 224

Thermopýles see	Tourist Gu
Thermopylae	263
Theseus 96	Tourist info
Ancient Troezen 181	Tourist offi
Battle of the Lapiths and	Tourist pol
the Centaurs 172	Tower of t
Greek myths 52	(Athens)
Temple of Poseidon	Street-by
(Soúnio) 148	Trains 318-
Γhessalía <i>see</i> Thessaly	Kalávryta
Γhessalonika <i>see</i>	Railway
Thessaloníki	Transfigur
Γhessaloníki 36, 139,	47
244-5	Travel 314
churches 248	air 314–1
festivals 47	Around .
hotels 275	Athens to
map 245	327
OSE office 319	bicycles
railway station 319	buses 32
restaurants 294–5	Central a
Thessaloníki Archaeological	Greece 2
Museum 246–7	coaches
Thessaly 203	getting a
Thiersch, Ludwig 111	323-4
Thíra (Santoríni)	mopeds
volcanic eruption 27	motorbil
Thiseio (Athens)	Northern
restaurants 289	Pelopon
Thiseion (Athens) 121	roads 32
Γhíva see Thebes	sea 323
Thomas Cook 310	taxis 321
Γhoukydídou (Athens)	trains 31
Street-by-Street map 102	Travel age
Thrace 233	Athens 3
Thráki <i>see</i> Thrace 233	Travellers'
Γhrasyllos 100	Travelieis Travlós, Gi
Thucydides 56	Treasury o
birthplace 149	180
Thoukydídou (Athens)	Trekking F
102	Triantafyllí
Γhyestes 179	88
Γickets	Tríkala 21
for entertainments 118	hotels 27
trains 318–19	Trikoúpis,
Firme Out 118	Tripolitsá 4
Time zones 306	Tripscope
Tipping 307	Trizína see
in restaurants 278–9	Troezen se
Tírintha see Ancient Tiryns	Troizina se
Tiryns see Ancient Tiryns	Trojan Hor
Tíryntha see Ancient Tiryns	Trojan Wai
Говассо	Trolleybus
duty-free allowances	Athens 3
304	Troupákis
Гombs	Troy 27
Macedonian (Lefkádia)	Tsagkaráda
242-3	Tsaroúchis
Tomb of Klytemnestra	182
(Mycenae) 180	Tsepélovo
Tomb of Stáfylos	Tzistarákis
(Skópelos) 70	Tzistarákis
Tombs of Mycenae 180	see Kyria
Ton Taxiarchón Archangélou	Ceramic
Michaïl kai Gavriíl 47	Twentieth-

Tosítsas family 209

ide of Greece ormation 306 ices 305 ice 308, 309 he Winds 86-7 -Street map 85 10 a-Diakoftó 168 ation of Christ -27 Athens 142 ransport links 320-21 2 ind Western 205 322 round Athens 320-21 xes 320-21 Greece 235 nese 160 0-21 , 326 8\_19 ncies 17 cheques 310 ánnis 77 f Atreus (Mycenae) Hellas 299 dis, Theófrastos 73 Chárilaos 80 305 Ancient Troezen e Ancient Troezen e Ancient Troezen se 55 52, **54-5** 25, 327 clan 194, 195 a 219 . Giánnis 42, 73, 207 voivode 86 Mosque (Athens) zópoulos Folk Museum century Greece



United Airlines 317 United Kingdom Embassy 307 Greek Tourist Office 305 Olympic Airlines office 317 United States of America Embassy 307 Greek Tourist Office 305 Olympic Airlines office 317 University of Athens 67, 81 University of Athens Museum 104 Street-by-Street map 102 Utrillo, Maurice 73



Vafeió 70 Vágis, Polýgnotos 255 Valaorítis, Aristotélis 112 Vale of Tempe 213 Van Dyck, Anthony 73 Van Pelt and Thompson 73 Vári 149 Várkiza 149 restaurants 291 Varlaám Moní (Metéora) 216 Vases and vase painting 60-61 Vassés see Temple of Bassae VAT 296 Vátheia 198, 199 Vatopedíou Moní (Mount Athos) 254 Vegetarian food 279 Venetian Greece 36, 38-9 Venizélos, Elefthérios 16, 41 Treaty of Sèvres 80 Ventrís, Michaïl 179 Venue (Athens) 121 Vergína 242 Véria see Véroia Véroia 242 Veryina see Vergina Víkos-Aóos National Park Víkos Gorge walk 208 Villehardouin, Guillaume de Virgil Aeneid 54 Virgin Mary festivals 47 icons 21 Visa (credit cards) 310 Visas 304 Vision of Ezekiel

(mosaic) 248

Vítsa 21, 207

Vistonída, Lake 256

Vlach shepherds 207. 209 Vlachopanagiá 47 Voïdokoiliá 201 Voïdomátis River 208 Vólos 17 218 **220** hotels 273 OSE office 319 railway station 319 Volamándra Koúros 70 Vorrés, Ion 150 Vouliagméni Lake 167 Vouliagméni 149 hotels 268 Vourákis (Athens) 117 Vourvouroù 249 Vradéto 207 Vravróna see Ancient Brauron Vrettánia (Athens) 121 Vrettós (Athens) 117 Vrontóchion (Mystrás) 193 Vrysochóri 14. 207 Vvrós Gorge 195 Vyzantinó Mouseío (Athens) see Byzantine Museum Vyzítsa 219. 220 hotels 273

## W

Walking 298 in Athens 326 Víkos Gorge walk 208 War of Independence 25,

**40–41**Battle of Navarino 40,

**200** Loúsios Gorge 174 Mesolóngi 225

siege of Monemvasía 188 War Museum (Athens) 73

Washing of the Apostles' Feet (mosaic) 222

Water, drinking 309 Water-skiing 120

Waterfalls Edessa 243

Watersports 120, 299 Watteau, Antoine 73

Weather 49 when to visit Greece 304

Weaver fish stings 309 Western Greece see Central and Western Greece

Wetland wildlife 236–7 Wheelchair access see

Disabled travellers Whirling dervishes 87 "White Terror" 42

White Tower (Thessaloníki) 244

Whitsun 46 Wild flowers of Greece

23

Wildlife

Dadiá Forest 257 Kalogriá 169 Mount Párnitha 151 nature tours 298 Olympos National Park Píndos Mountains 206 Préspa Lakes 236-7 saltpan birdlife 225 wetland wildlife 236-7 Wind-surfing 120 duty-free allowances 304 in restaurants 278 retsina 147 Winter in Greece 48 Wolf's Jaws 213 Women travellers 305 World War I 40, 41 World War II 42 Writers 56-7

# X

Xánthi 234, **255**Xenofóntos (Mount Athos) 252
Xenokrátous (Athens) 117
Xiropotámou (Mount Athos) 252

Writing holidays 298

# Υ

Yeráki see Geráki
YHA (Greece) 263
YHA (UK) 263
Ymittós, Mount see Mount
Ymittós
Youth of Antikýthira 69, 71
Youth hostels 262, 263, 305
Ypapantí 48
Ypatos, Ioánnis 150
Ypsosis tou Timíou
Stavroú 47
Yusuf Aga 101

#### \_

Zacbaroplasteío 277, 278 Zachloroú, hotels 271 Záchos, Aristotélis 76 Zagori see Zagória Zagória 207 Záppas, Evángelos and Konstantínos 112 Záppeion (Athens) 112 Zara (Athens) 117 Zephyros 86

#### Zeus

Ancient Delphi 228 Ancient Olympia 170\_72 Dodóni 211 Greek myths 52 Mount Olympos 241 Omphalos (Delphi) 231 Pnyx Hill (Athens) 101 Temple of Zeus (Ancient Neméa) 167 Trojan War 54 Zeus and Ganymede 172 Zézos, Dimítrios 108 Ziller, Ernst 81 National Theatre (Athens) 81 Olympic Stadium (Athens) 113 Presidential Palace (Athens) 112 Schliemann's House (Athens) 81 Stathátos Mansion (Museum of Cycladic Art. Athens) 75 Zográfou (Mount Athos) 252 Zolótas (Athens) 117 Zoom (Athens) 121

Zoumpouláki Galleries

(Athens) 117

# Acknowledgments

Dorling Kindersley would like to thank the following people whose contributions and assistance have made the preparation of this book possible.

#### Main Contributors

Marc Dubin is an American expatriate who divides his time between London and Sámos. Since 1978 he has travelled in every province of Greece. He has written or contributed to numerous guides to Greece.

Mike Gerrard is a travel writer and broadcaster who has written several guides to various parts of Greece, which he has been visiting annually since 1964.

Andy Harris is a travel and food journalist based in Athens. He is the author of *A Taste of the Aegean*.

Tanya Tsikas is a Canadian writer and travel guide editor. Married to a Greek, she has spent time in Crete and currently lives in Oxford.

DEPUTY EDITORIAL DIRECTOR Douglas Amrine

DEPUTY ART DIRECTOR Gillian Allan

Managing Editor Georgina Matthews

Managing Art Editor Annette Jacobs

#### **Additional Illustrations**

Richard Bonson, Louise Boulton, Gary Cross, Kevin Goold, Roger Hutchins, Claire Littleiohn.

#### **Design and Editorial Assistance**

Emma Anacootee, Hilary Bird, Julie Bond, Elspeth Collier, Michelle Crane, Catherine Day, Mariana Evmolpidou, Jim Evoy, Jane Foster, Michael Fullalove, Emily Green, Lydia Halliday, Emily Hatchwell, Leanne Hogbin, Kim Inglis, Despoina Kanakoglou, Lorien Kite, Esther Labi, Maite Lantaron, Felicity Laughton, Delphine Lawrance, Nicola Malone, Alison McGill, Andreas Michael, Rebecca Milner, Ella Milroy, Lisa Minsky, Robert Mitchell, Adam Moore, Jennifer Mussett, Tamsin Pender, Marianne Petrou, Jake Reimann, Ellen Root, Simon Ryder, Collette Sadler, Rita Selvaggio, Ellie Smith, Susana Smith, Claire Stewart, Claire Tennant-Scull, Amanda Tomeh, Helen Townsend. Dora Whitaker.

Dorling Kindersley would also like to thank the following for their assistance: The Greek Wine Bureau, Odysea.

#### **Additional Research**

Anna Antoniou, Garifalia Boussiopoulou, Anastasia Caramanis, Michele Crawford, Magda Dimouti, Shirley Durant, Jane Foster, Panos Gotsi, Zoi Groummouti, Peter Millett, Eva Petrou, Ellen Root, Tasos Schizas, Linda Theodora, Garifalia Tsiola, Veronica Wood.

#### Additional Photography

Stephen Bere, John Heseltine, Ian O'Leary, Steven Ling. Clive Streeter. Jerry Young.

#### Artwork Reference

Ideal Photo S.A., The Image Bank, Tony Stone Worldwide.

#### **Photography Permissions**

Dorling Kindersley would like to thank the following for their assistance and kind permission to photograph at their establishments:

Ali Pasha Museum, Ioannina; City of Athens Museum; Museum of Greek Folk Art, Athens; V Kyriazopoulos Ceramic Collection; Kavala Modern Art Gallery; National Gallery of Art, Athens; National War Museum, Athens; Nicholas P Goulandris Foundation Museum of Cycladic and Ancient Art, Athens; Theatrical Museum, Athens; University of Athens Museum; Polygnotos Vagis Museum, Thassos. Also all other cathedrals, churches, museums, hotels, restaurants, shops, galleries, and sights too numerous to thank individually.

#### **Picture Credits**

t = top; tl = top left; tlc = top left centre; tc = top centre; trc = top right centre; tr = top right; cla = centre left above; ca = centre above; cra = centre right above; cl = centre left; c = centre; cr = centre right; clb = centre left below; cb = centre below; crb = centre right below; bl = bottom left; b = bottom; bc = bottom centre; bcl = bottom centre left; br = bottom right; bottom right above = bra; bottom right below = brb; d = detail

Works of art have been reproduced with the permission of the following copyright holders: Vorres Museum *Water Nymph* (1995) Apostolos Petridis 150t.

The publisher would like to thank the following individuals, companies and picture libraries for permission to reproduce their photographs:

ALAMY IMAGES: blphoto 46bl; CW Images/ Chris Warren 298bl; FAN Travelstock/Katja Kreder 278tl; GreekSportStock 299c; Andrew Holt 298cl; Peter Horree 10br. 11cl. 281tl: Werner Otto 298crb; Picpics 299br; picturescolourlibrary.com 11br; Robert Harding Picture Library Ltd/ Robert Harding World Imagery 281c, Terry Harris Just Greece Photo Library 47bl; AISA ARCHIVO Icongrafico, Barcelona: Museo Archeologique Bari 57tr; Museo Archeologique Florence 54tl; AKG, London: 173t, 259; Antiquario Palatino 53bl; Bilder aus dem Altherthume, Heinrich Leutemann 228c: British Museum 95br: Edward Dodwell 87cr: Erich Lessing Akademie der Bildenden Künste. Vienna 54c: Musée du Louvre 53tl: National Archaeological Museum, Athens 26-7(d), 27t;

Staatliche Kunstsammlungen, Albertinum, Dresden 31crb: Liebighaus, Frankfurt/Main 33c: Museum Narodowe, Warsaw 145b: Staatliche Antikensammlungen und Glyptotek, München 4, 52b: Mykonos Museum 55t: Allsport: Mike Hewitt 120t: Ancient Art and Architecture: 29cl 30t 34t 34ca, 35cl, 37t, 56cb, 56b(d), 246cb, 254c; Antikenmuseum Basel und Sammlung Ludwig: 60-1. 185br(d): Aperion: John Hios 184c: Kamarias Tsigamos 118c: Apollo Editions: 185t: ARGYROPOLIJOS PHOTO PRESS: 45t 45ca 47t 47cb 48cb: CENTRE FOR ASIA MINOR STUDIES: Museum of Greek Popular Musical Instruments Fivos Anovianakis Collection 104t: Athens International AIRPORT: 314cr/b. 315cr. 316: ATHENS URBAN Transport Organization: 324cla. 325c.

Beau Brummel Restaurant: 276br: Benaki Museum: 25b, 36ca, 39t, 39c, 41ca, 65br, 78-9 all: Paul Bernard: 33t: Bibliotheoue National. Paris: Caoursin folio 175 38-9(d): BODLEIAN LIBRARY, Oxford: MS Canon Misc 378, 170v. 34cb; Bridgeman Art Library, London: Birmingham City Museums and Art Galleries Pheidias Completing the Parthenon Frieze, Sir Lawrence Alma-Tadema 58t: Bradford Art Galleries and Museums The Golden Fleece (c.1904), Herbert James Draper 220br; British Museum, London Cup. Tondo, with Scene of Huntsmen Returning Home 29cr, Black-necked Amphora, Depicting Boxers and Wrestlers (c,550-525 BC) Nidosthenes 173cra: Fitzwilliam Museum, University of Cambridge Figurine of Demosthenes. Enoch Wood of Burslem (c.1790) (lead glazed earthenware) 57tl: Giraudon, Louvre, Paris Alexander the Great, portrait head (3rd century BC) Greek (marble) 32tr; House of Masks, Delos Mosaic of Dionysus Riding a Leopard (c.AD 180) 35t; Guildhall Art Library Clytemnestra, John Collier 179c; Louvre, Paris Double Bust of Aristophanes and Sophocles (15th century) 56t; National Archaeological Museum, Athens Bronze Statue of Poseidon (c.460-450 BC) photo Bernard Cox 52ca; Private Collection Two-tiered Icon of the Virgin and Child and Two Saints. Cretan School (15th century) 38cl: © The British Museum: 26clb, 27cb, 28t, 30cb, 31clb, 53tr(d), 53br, 55c(d), 60tl, 61tl, 61tr, 100br, 173cla(d), 185bl.

Camera Press, London: ANAG 43tl, 43bl(d); Wim Swaan 62–3, 243t; Bruce Coleman Ltd: Udo Hirsch 236b; Dr Eckart Pott 257c; Hans Reinhard 22t, 23cla, 206b. C M Dixon Photo Resources: 27ca; Staatliche Antiken-sammlung und Glyptotek, München 32tr; Corbis: John Heseltine 280cl; Kevin Schafer 10cl; Zefa/Rainer Hackenberg 11tl.

DIVANI APOLLON PALACE & SPA: 261tl; DK IMAGES:

©The Trustees of the British Museum/ Nick Nicholls 10tc; Marc Dubin: 19t, 168b, 206t, 208cr, 253t, 253br; L Dupré: Bibliotheque des Artes Decoratifs 24(d). Ecole Nationale Superieure Des Beaux Arts, Paris: Delphes Restauration du Sanctuaire Envoi Tourn-aire (1894) 30–1; Ekdotiki Athinon: 21br, 26crb; Elia: 186c; ET Archive: British Museum 185c; National Archaeology Museum, Naples 32ca; European Commission: 305; Mary Evans Picture Library: 241b.

Ferens Art Gallery: Hull City Museums and Art Galleries and Archives *Electra at the Tomb of Agamennon* (1869), Lord Frederick Leighton 55b; Folk Art Museum, Athens: 110t, 110b.

Giraudon, Paris: Laturos Versailles Chateau *Le Batille de Navarin*, Louis Ambroise Garneray 200t; Louvre, Paris 60c, *Scene de Massacres de Scio*, Delacroix 40ca(d); Musee Nationale Gustave Moreau *Hesiode et Les Muses* Gustave Moreau 56ca; Musee d'Art Catalan, Barcelona 95bra; National Portrait Gallery, London *Portrait of George Gordon Byron*, Thomas Phillips (1813) 149tr(d); Grande Bretagne Hotel: 261br; Greek National Tourist Organization: 306tl; Nicholas P Goulandris Foundation Museum of Cycladic and Ancient Greek Art: 65tr. 74–5 all.

ROBERT HARDING PICTURE LIBRARY: David Beatty 44br; N A Callow 263t; Tony Gervis 44cla, 44bl; Adam Woolfitt 46c; Helio Photo: 254b; Hellenic Post Service: 43cla, 313tl; Michael Holford: British Museum 32cb, 52t; Hotel Kritsa: 277br; Hulton Getty Collection: 41cb(d); Central Press Photo 42clb(d); Hutchison Library: Hilly Janes 98t.

Ideal Photo SA: N. Adams 116cl; T Dassios 45br, 175t, 232, 252t, 252bl, 252br, 253cl, 262b; C. Vergas 48b,178b; Images Colour Library: 99b; Impact Photos: Caroline Penn 45bl.

Karavostasi Beach Hotel: 263cl; Kostos Kontos: 26cr, 42cra, 42cla, 45crb, 119h, 120b, 140, 152tr, 153tl, 153ca, 153b, 170t, 175c, 178c, 184t, 189tr, 309t, 317t. Ilias LaLaounis: 297cla.

Lampropoulos:114c. Magnum Photos Ltd: Constantine Manos 44t; Mansell Collection: 52–3; Municipal Art Gallery of Athens: Despinis TK Mitarakis Yannis 88t.

NATIONAL GALLERY OF VICTORIA, Melbourne: Felton Bequest (1956) *Greek by the Inscriptions Painter Challidian* 54b; NATIONAL HISTORICAL MUSEUM, Athens: 38t, 40t, 40–1(d), 41t, 42b, 173clb, 188c(d), 194c; NATURAL IMAGE: Bob Gibbons 23rb; Peter Wilson 237cr; NATURE PHOTOGRAPHERS: S C Bisserot 236c; Brinsley

Burbridge 23clb, 23br; N A Callow 22b; Andrew Cleave 23bc, 237b; Peter Craig Cooper 237cl; Paul Sterry 23t, 23cra, 225cr; New Acropolis Museum: 100cl: Antonis Nicolopolios: 299t.

Octopus Sea Trips: Peter Nicolaides 300tr;
Olympic Airways: 314t; Oronoz Archivo
Fotografico: 211b; Biblioteca National
Madrid Invasions Bulgares Historia
Matriksiscronica FIIIV 36cb(d); Charlottenberg, Berlin 54tr; El Escorial, Madrid Battle
Lepanto Cambiaso Luca 38cr(d); Museo Julia
53c(d); Musee Louvre 60b; Museo Vaticano
61bl 221tr

Romylos Parisis: 14t, 104b, 136–7, 218b; City of Athens Museum 40cb; Pictures: 12, 14b, 44crb, 298c; Popperfoto: 42crb, 43cra, 43br, 98b, 180t, 262t; Michalis Pornalis: 218c, 219cb, 219b; Private Collections: 5t, 216t, 217t, 217b.

RIDE WORLD WIDE: 299tl; REX FEATURES: 17c; Argyropoulos/Sipa 48t; Sipa/C.Brown 43tr.

Scala, Florence: Gallerie degli Uffizi 28b; Museo Archeologico, Firenze 29t; Museo Mandralisca Cefalu 30ca; Museo Nationale Tarquinia 61br; Museo de Villa Giulia 28–9, 60tr; Spathario Shadow Theatre Museum: 151c; Spectrum Colour Library: 244b; Maria Stefossi: 118b; Theodoros-Patroklos Stellakis: 154b; Carmel Stewart: 279c; Tony Stone Images: Aperion 152tl(d); Sunvil: 300bl; Swan Hellenic: 300cr.

Tap Service Archaeological Receipts Fund
Hellenic Republic Ministry of Culture:
A Epharat of Antiquities 5b, 43cb, 58b, 94bl,
94br, 95t, 95c, 96b, 97c, 97tl, 98c, 99cr; Acropolis
Museum 96t, 100tl; Ancient Corinth
Archaeological Museum 166c; B Epharat of
Antiquities 82, 141b, 144 all, 146c, 146bl, 146br,
147tl, 147c, 148c, 148b; Byzantine Museum,
Athens 67t, 76 all; D Epharat of Antiquities 139c,
139bl, 162–3 all, 164–5, 167bl, 177b, 178t, 179t,
179b, 180c, 181c; Delphi Archaeological Museum
50–1, 228t, 230tl, 231t, 231b; E Epharat of
Antiquities 174cb; Elefis Archaeological Museum
156b; 11th Epharat of Byzantine Antiquities 237tr;

5th Epharat of Byzantine Antiquities 21tl. 21cl. 37c. 190-1, 192t. 192b: 1st Epharat of Byzantine Antiquities 139cra, 152c, 153cb, 222-3 all: I Epharat of Antiquities 138ca, 205t, 226-7. 228b, 229c, 230tr, 230b; IB Epharat of Antiquities 211t, 212c; IO Epharat of Antiquities 256c: IST Epharat of Antiquities 241c: Keramikos Archaeological Museum 89t. 89cr. 89br. 91t. 91car: Marathon Archaeological Museum 145c: National Archeological Museum. Athens 3c, 26t, 28tr, 65tl, 68t, 68c, 68b, 69t, 69c, 69b, 70-1 all, 99t, 155t, 157cr; 9th Epharat of Byzantine Antiquities 248c, 248b; Pireaus Archaeological Museum 155t: 2nd Epharat of Byzantine Antiquities 21tr; 6th Epharat of Byzantine Antiquities 13t, 21cr: 7th Epharat of Byzantine Antiquities 21bl, 218tl, 219ca; Thebes Archaeological Museum 221t; Thessaloníki Archaeological Museum 31t. 139t, 233t, 242b(d), 244t, 246t, 246ca, 246b, 247 all: I Epharat of Antiquities 88c, 88b, 89cl, 89bl. 90t, 90b, 91t, 91cla, 91cb, 91b, 156t, 156c, 157cl, 157bl, 157bc; Z Epharat of Antiquities 138cb, 170c, 170b, 171t, 171b, 172 all. 201c. 201b, 298c; Trekking Hellas: 298tc; Trip Photographic Library: Marc Dubin 250-1: YANNIS TSAROLIHIS FOUNDATION: Private Collection Barber Shop in Marousi (1947) 42tr.

WADSWORTH ATHENEUM, Hartford Connecticut: T Pierpont Morgan Collection 189b; Werner Forman Archive: 36t; Alan Williams: 49t; Peter Wilson: 59bl, 92–3, 94t, 97br, 106–7, 214–5, 216c; Woodfin Camp & Associates: John Marmaras 254t; Adam Woolfitt 45clb.

Front Endpaper: all special photography except Rt IDEAL PHOTO SA: T Dassios and Rbl Kostos Kontos (d).

## JACKET

Front – AWL Images: Jon Arnold. Back – Alamy Images: Chris Batson cla; Images&Stories clb; Dorling Kindersley: Joe Cornish tl; Peter Wilson clb. Spine – AWL Images: Jon Arnold t.

All other images © Dorling Kindersley. For further information see: www.dkimages.com

#### **SPECIAL EDITIONS OF DK TRAVEL GUIDES**

DK Travel Guides can be purchased in bulk quantities at discounted prices for use in promotions or as premiums. We are also able to offer special editions and personalized jackets, corporate imprints, and excerpts from all of our books, tailored specifically to meet your own needs.

To find out more, please contact:

(in the United States) SpecialSales@dk.com (in the UK) travelspecialsales@uk.dk.com (in Canada) DK Special Sales at

#### general@tourmaline.ca

(in Australia)

business.development@pearson.com.au

# Phrase Book

There is no universally accepted system for representing the modern Greek language in the Roman alphabet. The system of transliteration adopted in this guide is the one used by the Greek Government. Though not yet fully applied throughout Greece, most of the street and place names have been transliterated according to this system. For Classical names this

guide uses the k, os, on and f spelling, in keeping with the modern system of transliteration. In a few cases, such as Socrates, the more familiar Latin form has been used. Classical names do not have accents. Where a well-known English form of a name exists, such as Athens or Corfu, this has been used. Variations in transliteration are given in the index.

#### **GUIDELINES FOR PRONUNCIATION**

The accent over Greek and transliterated words indicates the stressed syllable. In this guide the accent is not written over capital letters nor over monosyllables, except for question words and the conjunction  $\dot{\eta}$  (meaning "or"). In the right-hand "Pronunciation" column below, the syllable to stress is given in bold type.

On the following pages, the English is given in the left-hand column with the Greek and its transliteration in the middle column. The right-hand column provides a literal system of pronunciation and indicates the stressed syllable in bold.

#### THE GREEK ALPHABET

Αα	A a	arm
Вβ	V v	vote
Γγ	G g	year (when followed
		by e and i sounds) no
		(when followed by $\xi$ or $\gamma$ )
Δδ	D d	<b>th</b> at
Εε	Εe	egg
Ζζ	Ζz	<b>Z</b> 00
Нη	Ιi	bel <b>ie</b> ve
Θθ	Th th	<b>th</b> ink
Iι	Ιi	bel <b>ie</b> ve
Кκ	K k	<b>k</b> id
Λλ	L1	<b>l</b> and
Мμ	M m	<b>m</b> an
Nν	N n	no
Ξξ	Хx	ta <b>x</b> i
Oo	Оo	fox
Ππ	Pр	<b>p</b> ort
Ρρ	Rr	<b>r</b> oom
Σσ	S s	sorry (zero when
		followed by μ)
ς	S	(used at end of word)
Ττ	T t	<b>t</b> ea
Υυ	Y y	bel <b>ie</b> ve
Φφ	Ff	<b>f</b> ish
Χχ	Ch ch	loch in most cases, but
		he when followed by
		a, e or i sounds
Ψψ	Ps ps	ma <b>ps</b>
Ωω	Оо	fox

#### **COMBINATIONS OF LETTERS**

In Greek there are two-letter vowels that are pronounced as one sound:

Αι αι	Ai ai	egg
Ειει	Ei ei	bel <b>ie</b> ve
Οι οι	Oi oi	bel <b>ie</b> ve
Ου ου	Ou ou	l <b>u</b> te

There are also some two-letter consonants that are pronounced as one sound:

Μπ μπ	Mp mp	<b>b</b> ut, sometimes nu <b>mb</b> er
		in the middle of a word
Ντ ντ	Nt nt	desk, sometimes under
		in the middle of a word
Γκ γκ	Gk gk	go, sometimes bingo in
		the middle of a word
Γξ γξ	Nx	a <b>nx</b> iety
Τζ τζ	Tz tz	han <b>ds</b>
Τσ τσ	Ts ts	i <b>t's</b>
Γγ γγ	Gg gg	bi <b>ng</b> o

## In an Emergency

	•	
Help!	Βοήθεια! Voitheia	vo-e <b>e</b> -theea
Stop!	Σταματήστε!	sta-ma-te <b>e</b> -steh
	Stamatiste	
Call a doctor!	Φωνάξτε ένα	fo-nak-steh e-na
	γιατρό	ya-tr <b>o</b>
	Fonáxte éna giatró	
Call an ambulance/	Καλέστε το	ka-le-steh to as-the-
the police/the fire	ασθενοφόρο/την	no-fo-ro/teen a-sti-
brigade!	αστυνομία/την	no-mia/teen pee-ro-
	πυροσβεστική	zve-stee-ke <b>e</b>
	Kaléste to	
	asthenofóro/tin	
	astynomía/tin	
	pyrosvestikí	
Where is the nearest	Πού είναι το	poo ee-ne to plee-
telephone/hospital/	πλησιέστερο	see-e-ste-ro tee-le-
pharmacy?	τήλεφωνο/νοσοκο-	pho-no/no-so-ko-
	μείο/φαρμακείο;	me <b>e</b> -o/far-ma-ke <b>e</b> -o?
	Poú eínai to plisiés-	
	tero tiléfono/nosoko	-

meio/farmakeio?

#### Communication Essentials

Communicatio	on Essentials	
Yes	Ναι	neh
	Nai	
No	Οχι	o-chee
	Ochi	
Please	Παρακαλώ	pa-ra-ka-lo
	Parakaló	1
Thank you	Ευχαριστώ	ef-cha-ree-sto
*	Efcharistó	
You are welcome	Παρακαλώ	pa-ra-ka-lo
	Parakaló	1
OK/alright	Εντάξει	en-dak-zee
	Entáxei	
Excuse me	Με συγχωρείτε	me seen-cho-ree-teh
arease me	Me synchoreite	me seen eno ree ten
Hello	Γειά σας	yeea sas
TCHO .	Geiá sas	y ceu ouo
Goodbye	Αντίο	an-de <b>e</b> -o
Joodbyc	Antío	an-dec-o
Good morning	Καλημέρα	ka-lee-m <b>e</b> -ra
JOOU MOHING	Kaliméra	Ka-icc-inc-ia
San di atala		ka-lee-ne <b>e</b> ch-ta
Good night	Καληνύχτα Kalinýchto	ka-iee-ne <b>e</b> cn-ta
formation	Kalinýchta	
Morning	Πρωί	pro-e <b>e</b>
Afternoon	Proí	
Alternoon	Απόγευμα	a-p <b>o</b> -yev-ma
	Apógevma	vrath-i
Evening	Βράδυ	Vr <b>a</b> In-1
et ·	Vrádi	
This morning	Σήμερα το πρωί	see-me-ra to pro-ee
r1	Símera to proí	chthes
resterday	Χθές	chines
e 1	Chthés	
Гoday	Σήμερα	se <b>e</b> -me-ra
	Símera	
Tomorrow	Αύριο	av-ree-o
	Avrio	,
Here	Εδώ	ed-o
et	Edó	1
There	Εκεί	e-ke <b>e</b>
	Ekeí	
What?	Τί;	te <b>e</b> ?
and a	T?	
Why?	Γιατί;	ya-te <b>e</b> ?
	Giatí?	
Where?	Πού;	po <b>o</b> ?
	Poú?	
How?	Πώς;	p <b>o</b> s?
	Pós?	
Wait!	Περίμενε!	pe-re <b>e</b> -me-neh

Perímene!

Useful Phrases			unoccupied/vacant	Ελεύθερη Εléfthori	e-l <b>e</b> f-the-ree
How are you?	Tί κάνεις; Tí kááneis?	tee ka-nees	free/no charge	Eléftheri Δωρεάν	tho-re-an
Very well, thank you		po-lee ka-la, ef-cha- ree-sto	in/out	Doreán Μέσα /Εξω Mésa/ Exo	m <b>e</b> -sa/ <b>e</b> k-so
How do you do?	Πώς είστε; Pós eíste?	pos ees-te?	Making a Tele	ohone Call	
Pleased to meet you		ch <b>e</b> -ro po-le <b>e</b>	Where is the nearest	Πού βρίσκεται ο	poo vrees-ke-teh o
What is your name?	Πώς λέγεστε;	pos le-ye-ste?	public telephone ?	πλησιέστερος τηλεφωνικός	plee-see-e-ste-ros tee-le-fo-ni-kos tha-
Where is/are?	Pós légeste? Πού είναι; Ρού eínai?	po <b>o</b> e <b>e</b> -ne?		θάλαμος; Poú vrísketai o	la-mos?
How far is it to?	Πόσο απέχει; Póso apéchei?	p <b>o</b> -so a-p <b>e</b> -chee?		plisiésteros tilefonikós thálamos?	
How do I get to?	Πώς μπορώ να πάω;	p <b>o</b> s bo-r <b>o</b> -na p <b>a</b> -o?	I would like to place a long-distance call	Θα ήθελα να κάνω ένα υπεραστικό	tha <b>e</b> e-the-la na k <b>a</b> - no <b>e</b> -na ee-pe-ra-sti-
Do you speak	Ρόs mporó na páo Μιλάτε Αγγλικά;	? mee-la-te an-glee-ka?		τηλεφώνημα Tha íthela na káno én	k <b>o</b> tee-le-f <b>o</b> -nee-ma
English? I understand	Miláte Angliká? Καταλαβαίνω	ka-ta-la-v <b>e</b> -no	I would like to	yperastikó tilefónima Θα ήθελα να	tha ee-the-la na chre-
	Katalavaíno		reverse the charges	χρεώσω το	o-so to tee-le-fo-nee-
I don't understand	Δεν καταλαβαίνω Den katalavaíno	then ka-ta-la-ve-no		τηλεφώνημα στον παραλήπτη	ma ston pa-ra-lep-tee
Could you speak slowly?	Μιλάτε λίγο πιο αργά παρακαλώ;	mee-la-te lee-go pyo ar-ga pa-ra-ka-lo?		Tha íthela na chreóso to tilefónima	
	Miláte lígo pio argá parakaló?		I will try again later	ston paralípti Θα ξανατηλεφωνήσω	
I'm sorry	Με συγχωρείτε Me synchoreite	me seen-cho-re <b>e</b> teh	. am uy agam ialei	αργότερα Tha xanatilefoniso	n <b>i</b> -so ar-g <b>o</b> -te-ra
Does anyone have a	Εχει κανένας	<b>e</b> -chee ka-n <b>e</b> -nas klee-de <b>e</b> ?		argótera	
key?	κλειδί; Echei kanénas	Kicc-uce:	Can I leave a message?	Μπορείτε να του αφήσετε ένα	bo-ree-te na too a- fee-se-teh e-na mee-
	kleidí?			μήνυμα; Mporeíte na tou	nee-ma?
Useful Words			Could you speak up	afísete éna mínyma?	maa la tah daa aa ta
big	Μεγάλο Megálo	me-g <b>a</b> -lo	a little please?	Μιλάτε δυνατότερα, παρακαλώ;	te-ra, pa-ra-ka-lo
small	Μικρό Mikró	mi-kr <b>o</b>		Miláte dynatótera, parakaló	
hot	Ζεστό Zestó	zes-to	Local call	Τοπικό τηλεφώνημα Τορικό tilefónima	to-pi-k <b>o</b> tee-le-f <b>o</b> - nee-ma
cold	Κρύο	kre <b>e</b> -o	Hold on	Περιμένετε Periménete	pe-ri-m <b>e</b> -ne-teh
good	Κιγόο Καλό	ka-lo	OTE telephone office	O OTE/To	o O-T <b>E</b> /To tee-le-fo-
bad	Kaló Κακό	ka-k <b>o</b>		τηλεφωνείο Ο ΟΤΕ / Το	ne <b>e</b> -o
enough	Κακό Αρκετά	ar-ke-t <b>a</b>	Phone box/kiosk	tilefoneío Ο τηλεφωνικός	o tee-le-fo-ni-kos tha-
well	Arketá Καλά	ka-l <b>a</b>		θάλαμος Ο tilefonikós	la-mos
open	Kalá Ανοιχτά	a-neech-ta	Phone card	thálamos Η τηλεκάρτα	ee tee-le-k <b>a</b> r-ta
closed	Anoichtá Κλειστά	klee-sta		I tilekárta	
left	Kleistá Αριστερά	a-ree-ste-r <b>a</b>	Shopping		
right	Aristerá Δεξιά	dek-see-a	How much does this cost?	Πόσο κάνει; Póso kánei?	p <b>o</b> -so k <b>a</b> -nee?
straight on	Dexiá Ευθεία	ef-the <b>e</b> -a	I would like	Θα ήθελα Tha ithela	tha e <b>e</b> -the-la
between	Eftheía Ανάμεσα / Μεταξύ	a-n <b>a</b> -me-sa/me-tak-	Do you have?	Εχετε;	e-che-teh
on the corner of	Anámesa / Metaxý Στη γωνία του	see	I am just looking	Echete? Απλώς κοιτάω	a-plos kee-ta-o
	Sti gonía tou	stee go-ne <b>e</b> -a too kon-d <b>a</b>	Do you take credit		the-ches-teh pee-sto-
near far	Κοντά Kontá Μακριά	ma-kree-a	cards/travellers' cheques?	cheques;	tee-kes kar-tes/ travellers' cheques?
up	Makriá Επάνω	e-pa-no		Décheste pistotikés kártes / travellers'	
down	Εράπο Κάτω	k <b>a</b> -to	What time do you	cheques? Ποτέ ανοίγετε/	po-teh a-nee-ye-teh/
early	Κάτο Νωρίς	no-re <b>e</b> s	open/close?	κλείνετε; Póte anoígete/	kle <b>e</b> -ne-teh?
late	Norís Αργά	ar-g <b>a</b>	Can you ship this	kleinete? Μπορείτε να το	bo-re <b>e</b> -teh na to
entrance	Argá Η είσοδος	ee e <b>e</b> -so-thos	overseas?	στείλετε στο εξωτερικό;	ste <b>e</b> -le-teh sto e-xo- te-ree k <b>o</b> ?
exit	I eísodos Η έξοδος	ee <b>e</b> -kso-dos		Mporeíte na to steílete sto	
toilet	Ι έxodos Οι τουαλέτες /WC	ee-too-a-le-tes	This one	exoterikó? Αυτό εδώ	af-t <b>o</b> e-d <b>o</b>
occupied/engaged	Oi toualétes / WC Κατειλημμένη	ka-tee-le <b>e</b> -m <b>e</b> -nee	That one	Aftó edó Εκείνο	e-ke <b>e</b> -no
occupied/engaged	Kateiliméni	an tee tee me-nee	That One	Ekeíno	C ACC III

expensive	Ακριβό	a-kree-v <b>o</b>	art gallery	Η γκαλερί	ee ga-le-re <b>e</b>
cheap	Akrivó Φθηνό	fthee-no	beach	I gkalerí Η παραλία	ee pa-ra-le <b>e</b> -a
size	Fthinó Το μέγεθος	to m <b>e</b> -ge-thos	Byzantine	I paralía βυζαντινός vyzantinós	vee-zan-dee-n <b>o</b> s
white	To mégethos Λευκό	lef-k <b>o</b>	castle	Το κάστρο Το kástro	to k <b>a</b> -stro
black	Lefkó Μαύρο	m <b>a</b> v-ro	cathedral	Η μητρόπολη Ι mitrópoli	ee mee-tr <b>o</b> -po-lee
red	Mávro Κόκκινο	k <b>o</b> -kee-no	cave	Το σπήλαιο Το spílaio	to spe <b>e</b> -le-o
yellow	Kókkino Κίτρινο	ke <b>e</b> -tree-no	church	Η εκκλησία I ekklisía	ee e-klee-se <b>e</b> -a
green	Κίτrino Πράσινο	pr <b>a</b> -see-no	folk art	λαϊκή τέχνη laïkí téchni	la-ee-ke <b>e</b> t <b>e</b> ch-nee
blue	Prásino Μπλε	bl <b>e</b> h	fountain	Το συντριβάνι Το syntriváni	to seen-dree-va-nee
	Mple		garden	Ο κήπος Ο kípos	o ke <b>e</b> -pos
Types of Shop			gorge	Το φαράγγι Το farángi	to fa-ran-gee
antique shop	Μαγαζί με αντίκες Magazí me antíkes	ma-ga-ze <b>e</b> me an- de <b>e</b> -kes	grave of	Ο τάφος του	o ta-fos too
bakery	O φούρνος O foúrnos	o fo <b>o</b> r-nos	hill	Ο λόφος Ο lófos	o l <b>o</b> -fos
bank	Η τράπεζα I trápeza	ee tr <b>a</b> -pe-za	historical	ιστορικός istorikós	ee-sto-ree-k <b>o</b> s
bazaar	Το παζάρι Το pazári	to pa-z <b>a</b> -ree	island	Το νησί Το nisí	to nee-see
bookshop	Το βιβλιοπωλείο Το vivliopoleío	to vee-vlee-o-po-le <b>e</b> -o	library	Η λίμνη Ι límni Η βιβλιοθήκη	ee le <b>e</b> m-nee
butcher	Το κρεοπωλείο Το kreopoleío	to kre-o-po-le <b>e</b> -o	mansion	I vivliothíki Η έπαυλις	ee veev-lee-o-the <b>e</b> -kee ee <b>e</b> -pav-lees
cake shop	To zacharoplasteío	to za-cha-ro-pla-ste <b>e</b> -o	monastery	I épavlis Μονή	mo-ni
cheese shop	Mαγαζί με αλλαντικό Magazí me allantiká	i ma-ga-ze <b>e</b> me a-lan- dee-k <b>a</b>	mountain	moní Το βουνό	to voo-no
department store	Πολυκάταστημα Polykatástima	Po-lee-ka-ta-stee-ma	municipal	Το vounó δημοτικός	thee-mo-tee-kos
fishmarket	Το ιχθυοπωλείο/ ψαράδικο	to eech-thee-o-po-le <b>e</b> - o/psa-rá-dee-ko	museum	dimotikós Το μουσείο	to moo-se <b>e</b> -o
	To ichthyopoleío/ psarádiko		national	Το mouseío εθνικός	eth-nee-k <b>o</b> s
greengrocer	Το μανάβικο Το manáviko	to ma-n <b>a</b> -vee-ko	park	ethnikós Το πάρκο	to p <b>a</b> r-ko
hairdresser	Το κομμωτήριο Το kommotírio	to ko-mo-te <b>e</b> -ree-o		To párko O táfos tou	
kiosk	Το περίπτερο Το períptero	to pe-re <b>e</b> p-te-ro	river	Το ποτάμι Το potámi	to po-t <b>a</b> -mee
leather shop	Μαγαζί με δερμάτινα είδη	ma-ga-zee me ther- ma-tee-na ee-thee	road	O δρόμος O drómos	o thr <b>o</b> -mos
	Magazí me dermátin eídi	a	saint	άγιος/άγιοι/αγία /αγίες	a-yee-os/a-yee-ee/a- ye <b>e</b> -a/a-ye <b>e</b> -es
street market	Η λαϊκή αγορά I laïkí agorá	ee la-e <b>e</b> -ke <b>e</b> a-go-r <b>a</b>	spring	ágios/ágioi/agía/agíes Η πηγή	ee pee-ye <b>e</b>
newsagent	Ο εφημεριδοπώλης Ο efimeridopólis	O e-fee-me-ree-tho- p <b>o</b> -lees	square	I pigí Η πλατεία I plateía	ee pla-te <b>e</b> -a
pharmacy	Το φαρμακείο Το farmakeío	to far-ma-kee-o	stadium	Το στάδιο Το stádio	to sta-thee-o
post office	Το ταχυδρομείο Το tachydromeio	to ta-chee-thro-me <b>e</b> -o	statue	Το άγαλμα Το ágalma	to a-gal-ma
shoe shop	Κατάστημα υποδημάτων	ka-t <b>a</b> -stee-ma ee-po- dee-m <b>a</b> -ton	theatre	Το θέατρο Το théatro	to th <b>e</b> -a-tro
	Katástima vpodimáton		town hall	Το δημαρχείο Το dimarcheío	To thee-mar-chee-o
souvenir shop	Μαγαζί με "souvenir' Magazí me "souvenir'		closed on public holidays	κλειστό τις αργίες kleistó tis argíes	klee-sto tees arye <b>e</b> -es
supermarket	Σουπερμάρκετ/ Υπεραγορά	"Supermarket" /ee-per-a-go-r <b>a</b>	Transport		
	"Supermarket"/ Yperagorá		When does the		p <b>o</b> -teh f <b>e</b> v-yee to?
tobacconist	Είδη καπνιστού Eídi kapnistoú	Ee-thee kap-nees	leave? Where is the bus stop?	Póte févgei to? Πού είναι η στάση	poo ee-neh ee sta-
travel agent	Το ταξειδιωτικό γραφείο	to tak-see-thy-o-tee- k <b>o</b> gra-fe <b>e</b> -o		του λεωφορείο υ; Poú eínai i stási tou	see too le-o-fo-ree-oo?
	To taxeidiotikó grafeío	8	Is there a bus to?	leoforeίου? Υπάρχει λεωφορείο	
Ciabtessine	g			για; Ypárchei leoforeío	re <b>e</b> -o yia?
Sightseeing tourist information	O EOT	o E-OT	ticket office	gia? Εκδοτήρια	Ek-tho-te <b>e</b> -reea ee-
tourist police	Ο ΕΟΤ Η τουριστική	ee too-rees-tee-ke <b>e</b> a-	return ticket	εισιτηρίων Ekdotíria eisitiríon Εισίτήριο με	see-tee-ree-on ee-see-tee-ree-o meh
1	αστυνομία I touristikí astynomí:	stee-no-me <b>e</b> -a	return nexet	επιστροφή Eisitírio me epistrofí	e-pee-stro-fe <b>e</b>
archaeological	αρχαιολογικός archaiologikós	ar-che-o-lo-yee-k <b>o</b> s	single journey	Απλό εισιτήριο Apló eisitírio	a-plo ee-see-tee-reeo
	0			*	

bus station	Ο σταθμός λεωφορείων Ο stathmós	o stath-m <b>o</b> s leo-fo- re <b>e</b> -on	waiter/waitress	Κύριε / Γκαρσόν / Κυρία (female) Κýrie/Garson/Kyría	Ke <b>e</b> -ree-eh/Gar- s <b>o</b> n/Kee-re <b>e</b> -a
bus ticket	leoforeíon	ee-see-te <b>e</b> -ree-o leo-	menu	Ο κατάλογος	o ka-t <b>a</b> -lo-gos
Dus ticket	Εισιτήριο λεωφορείου	fo-re <b>e</b> -oo	cover charge	O katálogos Το κουβέρ	to koo-v <b>e</b> r
trolley bus	Eisitírio leoforeíou Το τρόλλεϋ	to tr <b>o</b> -le-ee	wine list	Το "couvert" Ο κατάλογος με τα	o ka-t <b>a</b> -lo-gos meh
	To trólley			οινοπνευματώδη	ta ee-no-pnev-ma-
port	To λιμάνι To limáni	to lee-ma-nee		O katálogos me ta oinopnevmatódi	to-thee
train/metro	Το τρένο Το tréno	to tr <b>e</b> -no	glass	Το ποτήρι Το potíri	to po-te <b>e</b> -ree
railway station	σιδηροδρομικός	see-thee-ro-thro-mee-	bottle	Το μπουκάλι	to bou-k <b>a</b> -lee
	σταθμός sidirodromikós stathmós	kos stath-mos	knife	To mpoukáli To μαχαίρι To machaíri	to ma-ch <b>e</b> -ree
moped	Το μοτοποδήλατο /		fork	Το πηρούνι	to pee-roo-nee
	το μηχανάκι Το motopodilato / Το	to/to mee-cha-n <b>a</b> - kee	spoon	Το piroúni Το κουτάλι	to koo-t <b>a</b> -lee
bicycle	michanáki Το ποδήλατο	to po-the <b>e</b> -la-to	breakfast	To koutáli Το πρωινό	to pro-e <b>e</b> -n <b>o</b>
taxi	To podílato Το ταξί	to tak-se <b>e</b>	lunch	Το proïnó Το μεσημεριανό	to me-see-mer-ya-no
	To taxí			To mesimerianó	·
airport	Το αεροδρόμιο Το aerodrómio	to a-e-ro-thr <b>o</b> -mee-o	dinner	Το δείπνο Το deípno	to the <b>e</b> p-no
ferry	To φερυμπότ To "ferry-boat"	to fe-ree-bot	main course	Το κυρίως γεύμα Το kyríos gévma	to kee-re <b>e</b> -os y <b>e</b> v-ma
hydrofoil	Το δελφίνι / Το υδροπτέρυγο	to del-fe <b>e</b> -nee/To ee-throp-t <b>e</b> -ree-go	starter/first course	Τα ορεκτικά Τα orektiká	ta o-rek-tee-k <b>a</b>
	To delfíni / To	cc-unop-tc-ree-go	dessert	Το γλυκό	to ylee-k <b>o</b>
catamaran	ydroptérygo Το καταμαράν	to catamar <b>a</b> n	dish of the day	Το glykό Το πιάτο της ημέρας	to pya-to tees ee-
for hire	To katamarán Ενοικιάζονται	e-nee-ky <b>a</b> -zon-deh	bar	To piáto tis iméras Το μπαρ	m <b>e</b> -ras To bar
	Enoikiázontai		taverna	Το "bar" Η ταβέρνα	ee ta-v <b>e</b> r-na
Staying in a H	lotel			I tavérna	
Do you have a	Εχετε δωμάτια;	e-che-teh tho-ma-	café	Το καφενείο Το kafeneio	to ka-fe-ne <b>e</b> -o
vacant room? double room with	Echete domátia? Δίκλινο με διπλό	tee-a? the <b>e</b> -klee-no meh	fish taverna	Η ψαροταβέρνα I psarotavérna	ee psa-ro-ta-v <b>e</b> r-na
double bed	κρεβάτι Díklino me dipló	thee-plo kre-va-tee	grill house	Η ψησταριά I psistariá	ee psee-sta-ry <b>a</b>
twin room	kreváti Δίκλινο με μονά	the <b>e</b> -klee-no meh	wine shop	Το οινοπωλείο Το oinopoleío	to ee-no-po-le <b>e</b> -o
	κρεβάτια Díklino me moná	mo-na kre-vat-ya	dairy shop	Το γαλακτοπωλείο Το galaktopoleío	to ga-lak-to-po-le <b>e</b> -o
single room	krevátia Μονόκλινο	mo-n <b>o</b> -klee-no	restaurant	Το εστιατόριο Το estiatório	to e-stee-a-t <b>o</b> -ree-o
room with a bath	Monóklino Δωμάτιο με μπάνιο	tho-ma-tee-o meh	ouzeri	Το ουζερί Το ouzerí	to oo-ze-re <b>e</b>
	Domátio me mpánio	ban-yo	meze shop	Το μεζεδοπωλείο	To me-ze-do-po-le <b>e</b> -o
shower	To ντουζ To douz	To dooz	take away kebabs	To mezedopoleío Το σουβλατζίδικο	To soo-vlat-ze <b>e</b> -dee-ko
porter	O πορτιέρης O portiéris	o por-ty <b>e</b> -rees	rare	To souvlatzídiko Ελάχιστα ψημένο	e-lach-ees-ta psee-
key	Το κλειδί	to klee-de ${f e}$		Eláchista psiméno	m <b>e</b> -no
I have a reservation	To kleidí Εχω κάνει κράτηση	e-cho ka-nee kra-tee-	medium	Μέτρια ψημένο Métria psiméno	m <b>e</b> t-ree-a psee-m <b>e</b> -no
room with a sea	Echo kánei krátisi Δωμάτιο με θέα στη	see tho-ma-tee-o meh	well done	Καλοψημένο Kalopsiméno	ka-lo-psee-m <b>e</b> -no
view/balcony	θάλασσα/μπαλκόνι Domátio me théa sti	the-a stee tha-la-			
	thálassa / mpalkóni		Basic Food and		
Does the price include breakfast?		to pro-e <b>e</b> -n <b>o</b> seem- be-ree-lam-v <b>a</b> -ne-t <b>eh</b>	coffee	Ο καφές Ο Kafés	o ka-f <b>e</b> s
	στην τιμή; Το proïnó symperi-	steen tee-me <b>e</b> ?	with milk	με γάλα me gála	me g <b>a</b> -la
	lamvánetai stin timí?		black coffee	σκέτος skétos	sk <b>e</b> -tos
<b>Eating Out</b>			without sugar	χωρίς ζάχαρη chorís záchari	cho-rees za-cha-ree
Have you got a table	Εχετε τραπέζι; Echete trapézi?	<b>e</b> -che-te tra-p <b>e</b> -zee?	medium sweet	μέτριος métrios	m <b>e</b> -tree-os
I want to reserve a table	Θέλω να κρατήσω ένα τραπέζι	th <b>e</b> -lo na kra-te <b>e</b> -so <b>e</b> -na tra-p <b>e</b> -zee	very sweet	γλυκύς glykýs	glee-ke <b>e</b> s
tal AC	Thélo na kratíso éna		tea	τσάι	tsa-ee
The bill, please	trapézi Τον λογαριασμό,	ton lo-gar-yas-mo pa-	hot chocolate	tsái ζεστή σοκολάτα	ze-ste <b>e</b> so-ko-l <b>a</b> -ta
	παρακαλώ Ton logariazmó parakaló	ra-ka-l <b>o</b>	wine	zestí sokoláta κρασί krasí	kra-se <b>e</b>
I am a vegetarian	Είμαι χορτοφάγος Eímai chortofágos	ee-meh chor-to-fa-gos	red	κόκκινο	k <b>o</b> -kee-no
What is fresh today?		tee fres-ko e-che-teh see-me-ra?	white	kókkino λευκό lefkó	lef-k <b>o</b>
	Tí frésko échete		rosé	ροζέ	ro-z <b>e</b>

símera?

352		PHRAS	Е ВООК		
raki	Το ρακί Το rakí	to ra-ke <b>e</b>	80	ογδόντα ogdónta	og-th <b>o</b> n-da
ouzo	Το ούζο Το ούzο	to o <b>o</b> -zo	90	ενενήντα enenínta	e-ne-ne <b>e</b> n-da
retsina	Η ρετσίνα Ι retsina	ee ret-se <b>e</b> -na	100	εκατό ekató	e-ka-t <b>o</b>
water	To νερό To neró	to ne-ro	200	διακόσια diakósia	thya-k <b>o</b> s-ya
octopus	To χταπόδι To chtapódi	to chta-p <b>o</b> -dee	1,000	χίλια chília	che <b>e</b> l-ya
fish	To ψάρι To psári	to psa-ree	2,000	δύο χιλιάδες dýo chiliádes	thee-o cheel-ya-thes
cheese	Το τυρί Το tyrí	to tee-re <b>e</b>	1,000,000	ένα εκατομμύριο éna ekatommýrio	<b>e</b> -na e-ka-to-me <b>e</b> -ree-o
halloumi	To χαλούμι Το chaloúmi	to cha-lo <b>o</b> -mee	Time Days as	,	
feta	Η φέτα	ee f <b>e</b> -ta	one minute	ένα λεπτό	e-na lep-to
bread	I féta Το ψωμί	to pso-mee	one hour	éna leptó μία ώρα	me <b>e</b> -a <b>o</b> -ra
bean soup	Το psomí Η φασολάδα	ee fa-so-l <b>a</b> -da	half an hour	mía óra μισή ώρα	mee-see o-ra
houmous	I fasoláda Το χούμους	to choo-moos	quarter of an hour	misí óra ένα τέταρτο	e-na te-tar-to
halva	To houmous Ο χαλβάς	o chal-v <b>a</b> s	half past one	éna tétarto μία και μισή	mee-a keh mee-see
meat kebabs	O chalvás Ο γύρος	o ye <b>e</b> -ros	quarter past one	mía kai misí μία και τέταρτο	me <b>e</b> -a keh t <b>e</b> -tar-to
Turkish delight	Ο gýros Το λουκούμι	to loo-ko <b>o</b> -mee	ten past one	mía kai tétarto μία και δέκα	me <b>e</b> -a keh th <b>e</b> -ka
baklava	To loukoúmi Ο μπακλαβάς	o bak-la-v <b>a</b> s	quarter to two	mía kai déka δύο παρά τέταρτο	thee-o pa-ra te-tar-to
klephtiko	Ο mpaklavás Το κλέφτικο	to kl <b>e</b> f-tee-ko	ten to two	dýo pará tétarto δύο παρά δέκα	thee-o pa-ra the-ka
	To kléftiko			dýo pará déka	me <b>e</b> -a m <b>e</b> -ra
Numbers			a day	μία μέρα mía méra	
1	ένα éna	<b>e</b> -na	a week	μία εβδομάδα mía evdomáda	me <b>e</b> -a ev-tho-m <b>a</b> -tha
2	δύο	the <b>e</b> -o	a month	ένας μήναςénas mínas	e-nas mee-nas

1	ένα	<b>e</b> -na
2	éna δύο	the <b>e</b> -o
	dýo	
3	τρία	tre <b>e</b> -a
	tría	
4	τέσσερα	te-se-ra
	téssera	
5	πέντε	p <b>e</b> n-deh
	pénte	
6	έξι	<b>e</b> k-si
	éxi	
7	επτά	ep-ta
	eptá	
8	οχτώ	och-to
	ochtó	
9	εννέα	e-n <b>e</b> -a
	ennéa	
10	δέκα	th <b>e</b> -ka
	déka ,	1 1
11	έντεκα	<b>e</b> n-de-ka
12	énteka δώδεκα	th <b>o</b> -the-ka
12	dódeka	шю-шс-ка
13	δεκατρία	de-ka-tre <b>e</b> -a
1.)	dekatría	uc-ka-tree-a
14	δεκατέσσερα	the-ka-tes-se-ra
11	dekatéssera	tire ka tes se ta
15	δεκαπέντε	the-ka-p <b>e</b> n-de
	dekapénte	the na pen de
16	δεκαέξι	the-ka- <b>e</b> k-si
	dekaéxi	
17	δεκαεπτά	the-ka-ep-ta
	dekaeptá	
18	δεκαοχτώ	the-ka-och-to
	dekaochtó	
19	δεκαεννέα	the-ka-e-n <b>e</b> -a
	dekaennéa	
20	είκοσι	e <b>e</b> -ko-see
	eíkosi	
21	εικοσιένα	ee-ko-see- <b>e</b> -na
	eikosiéna	
30	τριάντα	tree- <b>a</b> n-da
	triánta	
40	σαράντα	sa-r <b>a</b> n-da
***	saránta	,
50	πενήντα	pe-ne <b>e</b> n-da
60	penínta	de como do
00	εξήντα	ek-se <b>e</b> n-da

εβδομήντα

evdomínta

ev-tho-meen-da

70

ένας χρόνος énas chrónos Δευτέρα e-nas chro-nos a year Monday thef-te-ra Deftéra Tuesday Τρίτη tre**e**-tee Tríti Wednesday Τετάρτη te-tar-tee Tetárti Thursday Πέμπτη pemp-tee Pémpti Παρασκευή Paraskeví Σάββατο Friday pa-ras-ke-ve**e** Saturday sa-v**a**-to Sávvato Sunday Κυριακή keer-ee-a-kee Kyriakí January Ιανουάριος ee-a-noo-a-ree-os Ianouários February Φεβρουάριος fev-roo-a-ree-os Fevrouários Μάρτιος March mar-tee-os Mártios April Απρίλιος a-pree-lee-os Aprílios Μάιος May ma-ee-os Máios June Ιούνιος ee-oo-nee-os Ioúnios Ιούλιος July ee-oo-lee-os Ioúlios Αύγουστος av-goo-stos August Avgoustos September Σεπτέμβριος sep-tem-vree-os Septémyrios October Οκτώβριος ok-to-vree-os Októvrios November Νοέμβριος no-em-vree-os Noémvrios December Δεκέμβριος the-kem-vree-os Dekémvrios