Sea

The Korean Peninsula is surrounded by water on three sides, and is connected to China to the north. As South Korea is located at the gateway to the continent, it has a long history of active trading through the ocean. Korean navigation techniques involving tidal currents, ocean currents, and wind are also much more advanced than what is widely known. In terms of topography and climate, Korean seas have more complicated structures than those of any other country. Not only do they have various physical, chemical, and geological factors—such as seasonal ocean currents, tides, and complex topographical features-they have a range of marine lives with unique characteristics.

The eastern coastline of Korea is relatively simple, while the south and west coasts are complex with diverse coastal landforms. There are a total of 3,418 islands located around the Korean coastal areas, mainly concentrated in the South Sea and the Yellow Sea.

The Yellow Sea, which extends into the East China Sea, is characterized by shallow water less than 80 m deep and gently sloping submarine topography. It is named after its yellowish color, which arises from sediment-rich river water from the Yangtze and the Yellow River of the Chinese mainland. It has a low average salinity (30 -33‰) that can be attributed to the influence of freshwater from the many rivers flowing from the Korean Peninsula and China. Sea surface salinity is further reduced during the rainy season of the summer due to an increase of freshwater from the land. During the warmer conditions of spring to summer, thermocline and halocline develop at a depth of 20 - 30 m, leading to stratification with high temperatures at the surface and low temperatures at the bottom. In winter, the cooling of the surface water causes vigorous vertical mixing, thus making stratification disappear. The Yellow from strong tidal activities.

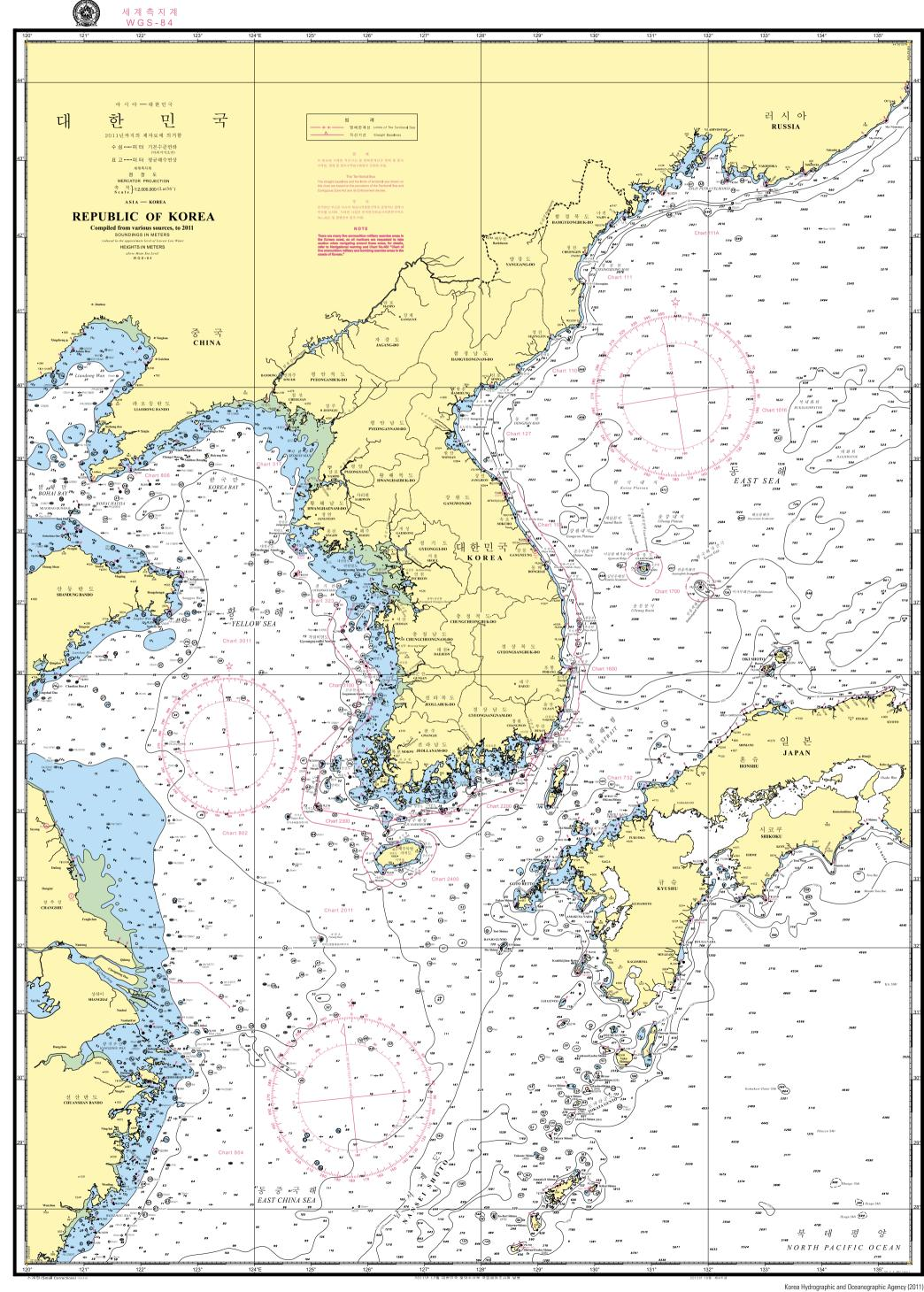
Korea Strait, which separates Korea and Japan. It is characterized by shallow water with an average depth of less than 100 m, and is a narrow waterway through which the Tsushima Current passes. Throughout the seasons, it is greatly affected by the fluctuation of the Kuroshio Current, which carries subtropical seawater characterized by high temperatures and high salinity. During the summer, seawater with low salinity from the East China Sea is distributed in the upper layer, while high-salinity seawater from the Kuroshio Current (known as Kuroshio Intermediate Water) spreads in the lower layer. Only Kuroshio Intermediate Water remains during the winter, due to the absence of low-salinity seawater from the East China Sea.

The east coast has a relatively simple coastline north) also meet at the East Sea.

Sea has a well-developed tidal current that arises with deep water that reaches depths of 2,000 – 3,000 m. It has well-developed narrow beaches, The southern coast is mainly composed of the but the steep slopes of coastal and seabed topography prevent the development of tidal flats and continental shelves. The submarine topography of the east coast is divided into three major basins. The Japanese Basin, which is over 3,000 m deep, is located to the north. In the south, the Yamato Uplift stands in the center, with the Ulleung Basin to the west and the Yamato Basin to the east. The Tsushima Current – which flows into the East Sea through the Korean Strait – spreads along the surface of the East Sea, while the East Sea Proper Water can be seen in the deep sea layer. With a salinity of 34.0 - 34.1% and a temperature of 0 - 1°C, the East Sea Proper Water displays characteristics that are only witnessed in the East Sea. The Tsushima Current (flowing from the south) and the Lehman Cold Current (flowing from the

Ocean

Ocean Map at a Scale of 1:2,000,000

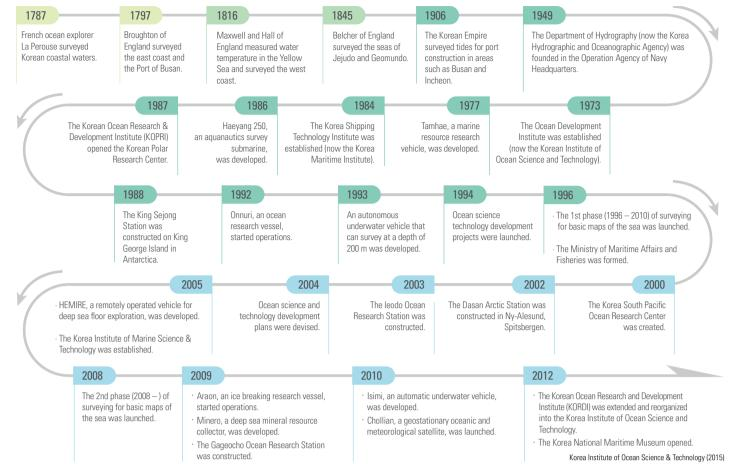




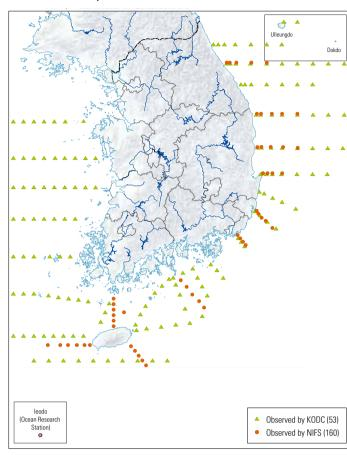
167

History and Exploration of Oceans and Seas

History of the Korean Seas and Coastline



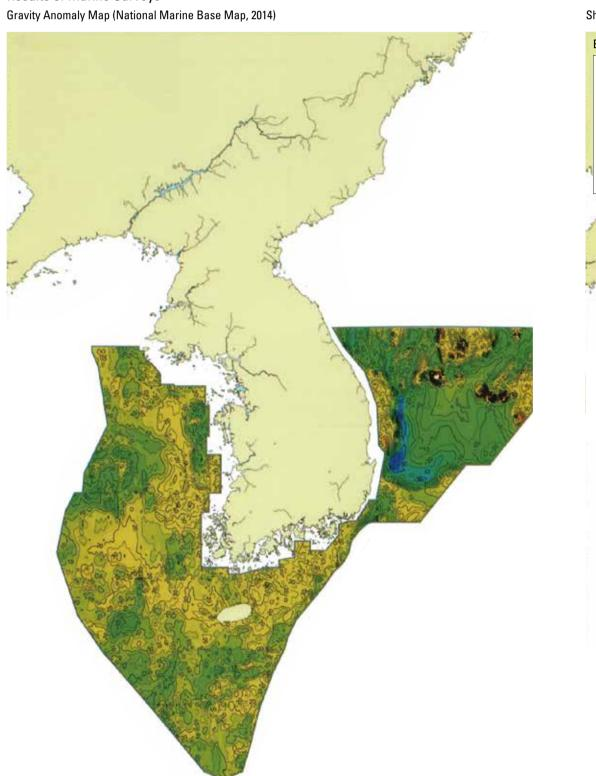
Paths of Ocean Exploration

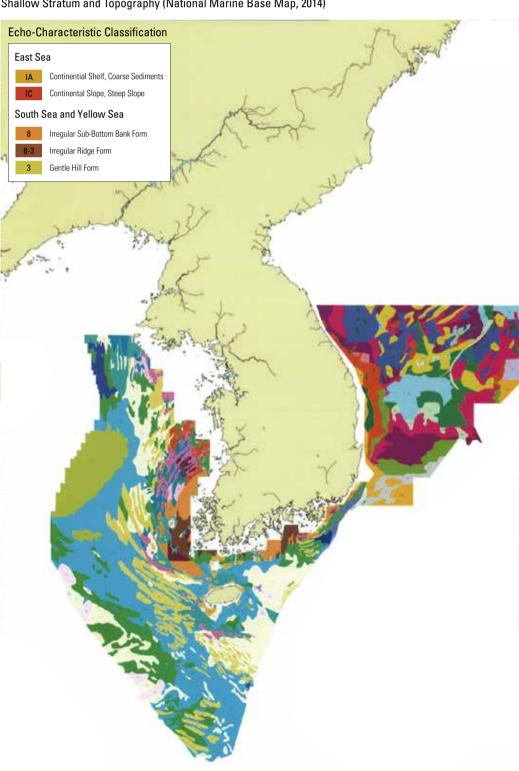


Korea Hydrographic and Oceanographic Agency (2014)

Results of Marine Surveys

Shallow Stratum and Topography (National Marine Base Map, 2014)





Korea Hydrographic and Oceanographic Agency (2014)

Modern marine surveying in Korea began in the 1700s, mainly carried out by foreign ocean explorers. Surveying by domestic explorers began in the mid-1900s with the founding of the Department of Hydrography in the Operation Agency of Navy Headquarters (currently the Korea Hydrographic and Oceanographic Agency: KHOA). The

Korea Hydrographic and Oceanographic Agency (2014)

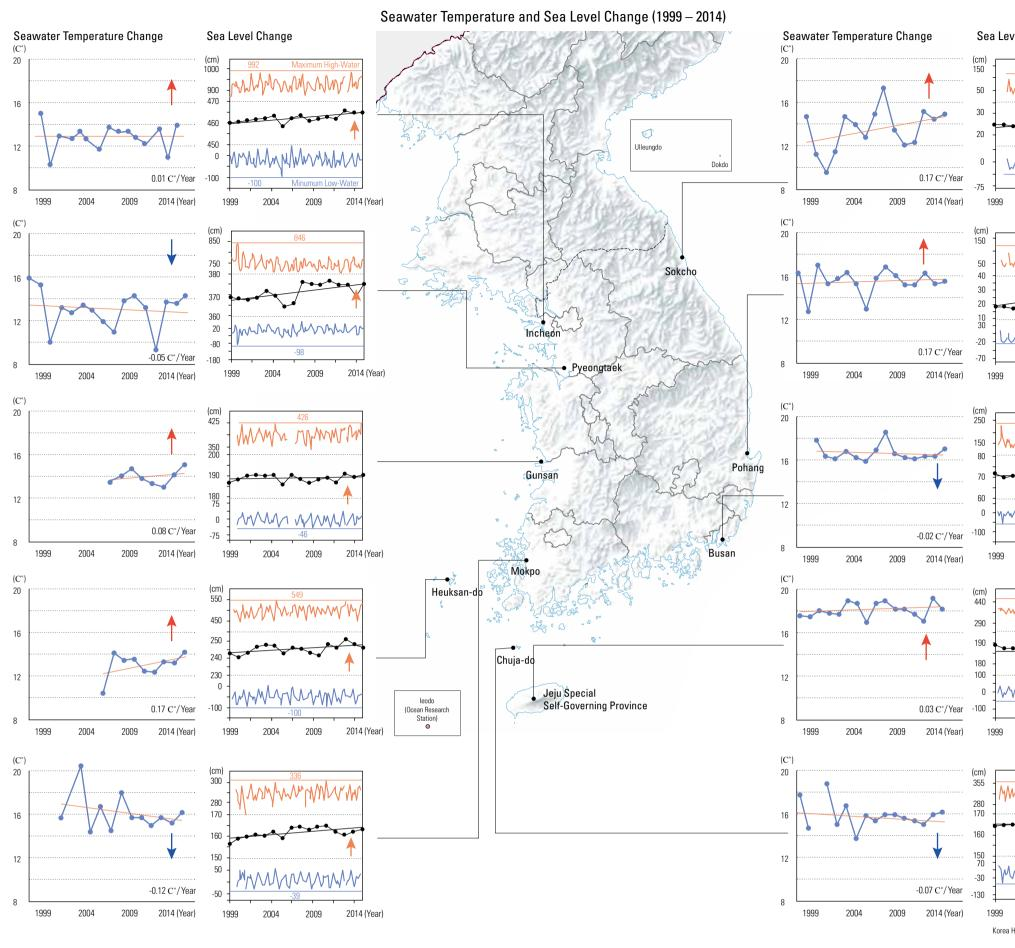
Ocean Development Institute, affiliated with the Korea Institute of Science and Technology (currently the Korea Institute of Ocean Science and Technology: KIOST), was established in 1973 and introduced active ocean exploration and research. Today, extensive exploration and research continues to be carried out along the coastal region of the Korean Peninsula, as well as in other veys, marine biological surveys, marine chemical regions such as the Arctic and Antarctic.

Marine surveying can be defined as the collection of oceanic data through various observation techniques to help develop an understanding of ocean characteristics and phenomena. It includes marine physical surveys, marine geological sur-

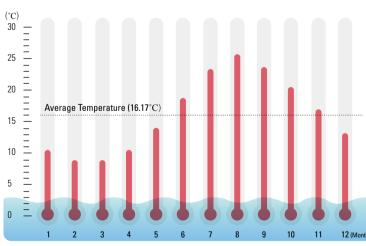
surveys, and remote sensing data. Marine surveys in Korea are usually carried out by national institutes and laboratories such as KHOA, KIOST, and the National Institute of Fishery Science (NIFS). They are either carried out regularly or specifically for particular purposes.

Sea

ATMOSPHERE AND HYDROSPHERE



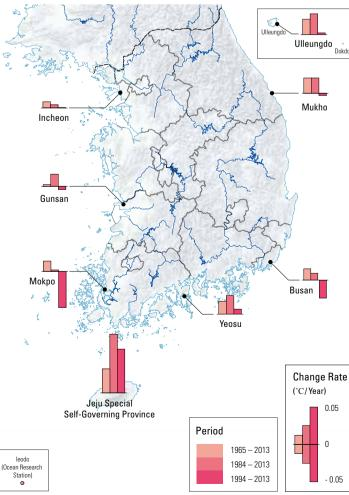
Sea Surface Temperature by Month



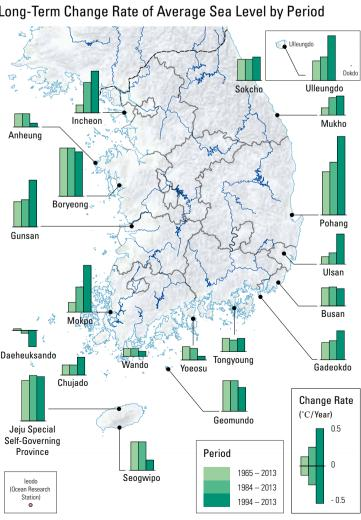
Korea Hydrographic and Oceanographic Agency (2014)

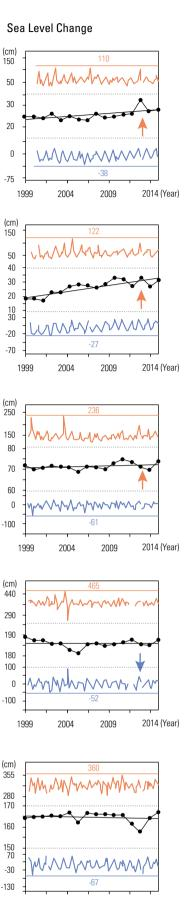
Physical surveys observe the physical properties of the ocean such as water temperature, salinity, waves, and ocean currents, while geological surveys focus on various seabed geological properties including sub-bottom profiles and bottom topography. Biological surveys collect and sort marine organisms and conduct chlorophyll analyses in order to estimate marine biota and productivity. Chemical surveys are carried out to investigate the influence of pollutants on the ocean, humans, and marine ecosystems by analyzing heavy metals, organic matter, and seawater itself. Remote sensing mainly provides data on physical, biological, geological, and chemical phenomena at the ocean surface by analyzing satellite images and aerial photographs.

Long-Term Change Rate of Sea Surface Temperature by Period Long-Term Change Rate of Average Sea Level by Period



Korea Hydrographic and Oceanographic Agency (2014)





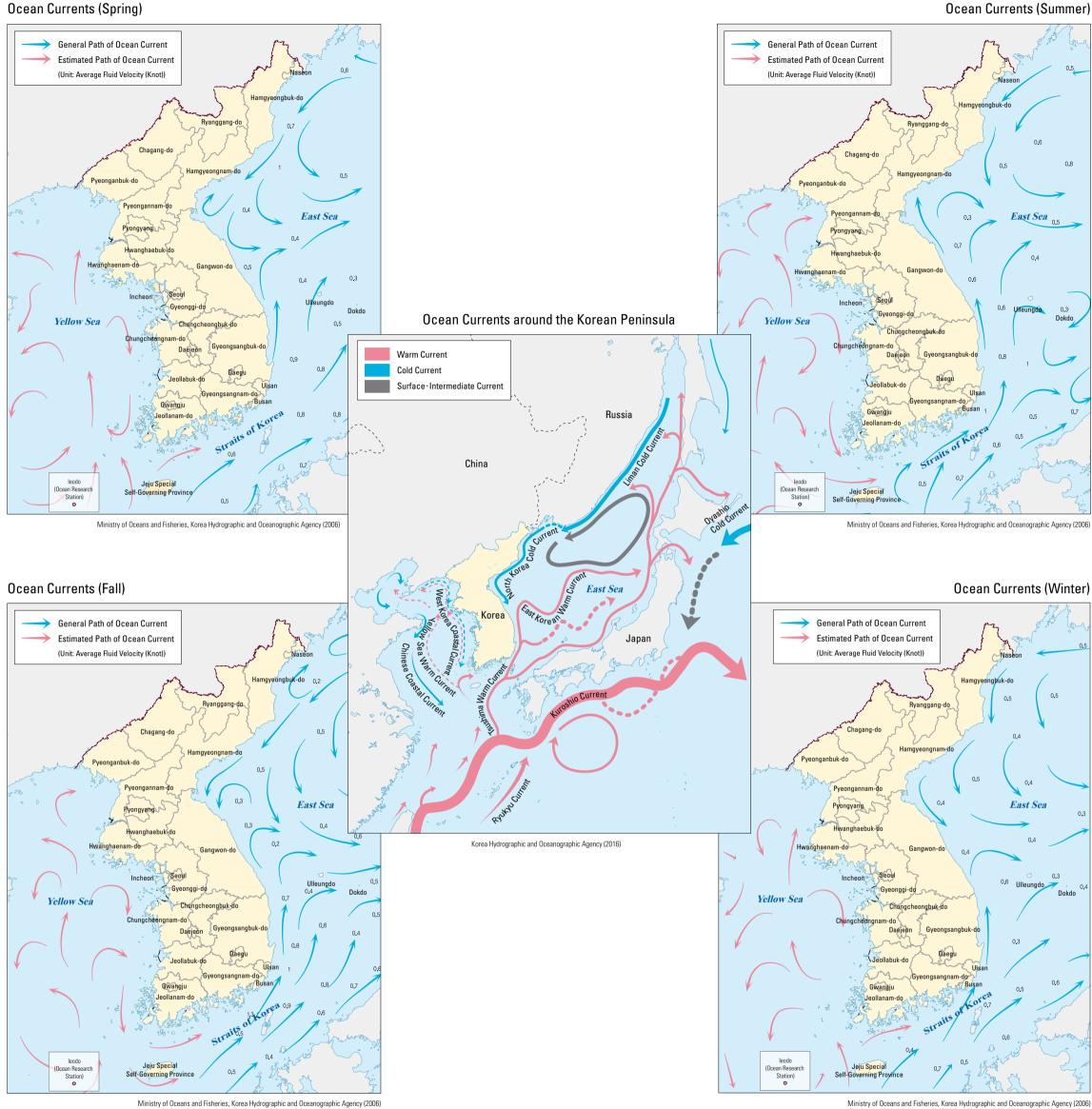
2004 2009 2014 (Year Korea Hydrographic and Oceanographic Agency (2014)

Korea Hydrographic and Oceanographic Agency (2014)

169

Physical Properties of the Ocean

Ocean Currents (Spring)



The Korean Peninsula is influenced by the Yellow Sea Warm Current, East Korean Warm Current, and Tsushima Warm Current, which are all branches of the Kuroshio Current. The Kuroshio Current is a western boundary current that is the second largest warm current after the Gulf Stream. It starts off at the eastern part of Taiwan in the western Pacific Ocean and flows to the north of Japan. It has high water temperatures of $20 - 30^{\circ}$ C and high salinity of 34 - 34.8%.

The Yellow Sea Warm Current, which branches north off the Kuroshio Current, passes through the China Liaodong Peninsula via Heuksando and Baengnyeongdo of Korea, and reaches Bohai Bay of China when it becomes stronger in the summer. It grows weaker and changes into coastal water during autumn, heads south, and finally flows east along the Jeju Strait.

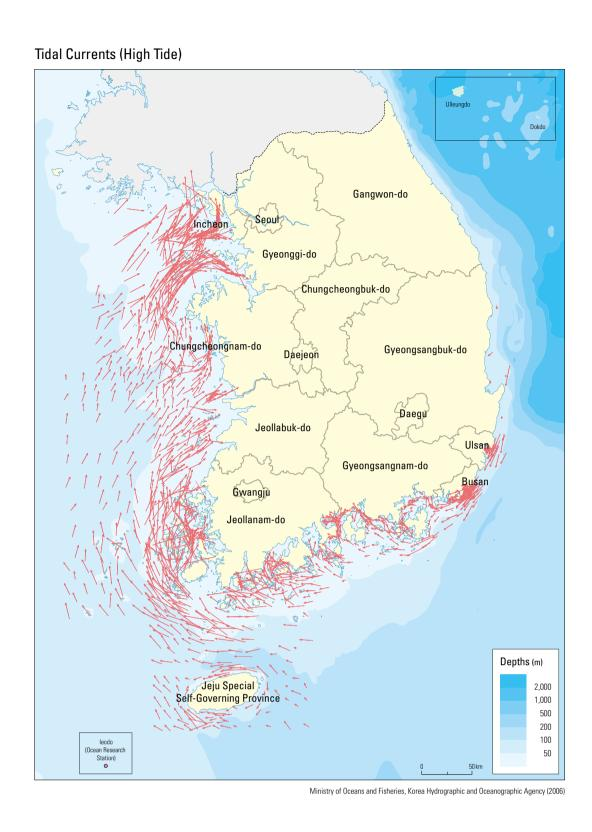
The Tsushima Current branches off the Kuroshio Current in the East China Sea and flows north along the East Sea. Characterized by high water temperature and high density, it lacks the original black color of the Kuroshio Current and is instead tinged cobalt-blue. It serves as the main factor of the snow that falls in the Yeongdong area of Korea. The East Korean Warm Current branches off the Tsushima Warm Current at the east end of the Korea Strait and flows north along the southeast coast of the Korean Peninsula. It mixes with the North Korea Cold Current at the northern latitudes of 36 -38° and changes direction toward the open sea to the southeast. The boundary between the two currents changes continuously and forms a large eddy in the East Sea. Afterwards, the current changes direction to flow northeast and finally rejoins the Tsushima Warm Current.

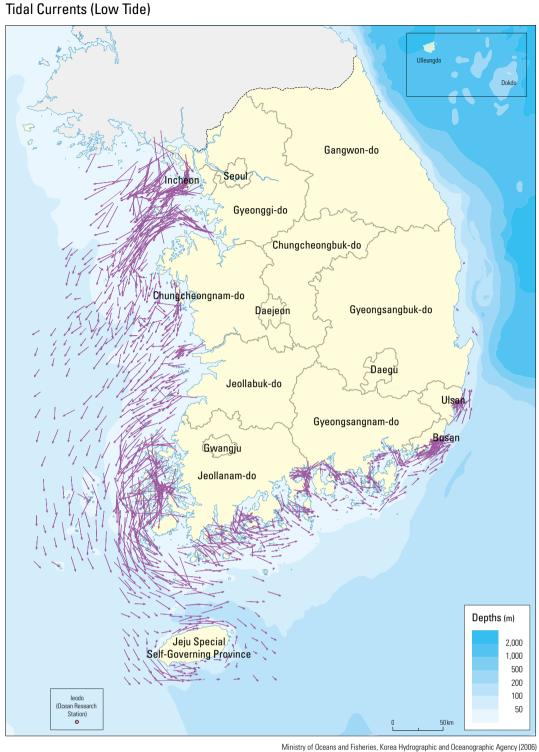
The Liman Cold Current begins in the vicinity the east coast of North Korea. During the summer, of the Russian Tatar Strait and flows south along the Eurasian continent to the East Sea. While there are several theories on its formation, it is most commonly considered that the Tsushima Current cools as it flows north through the East Sea and

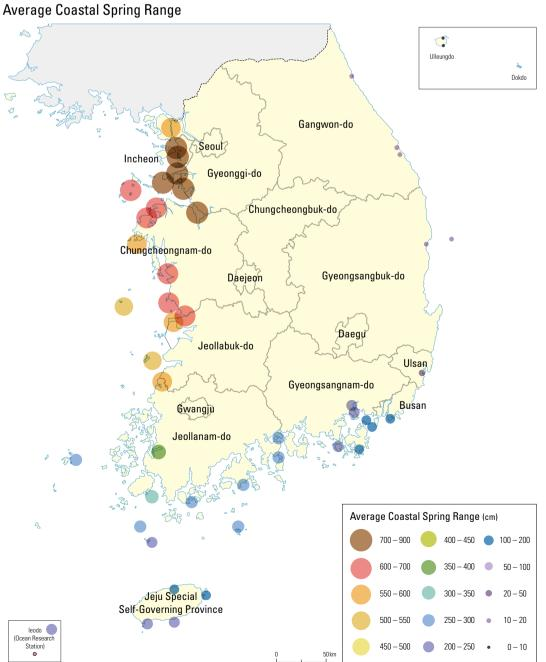
mixes with the freshwater of the Amur River as it flows south. The Liman Cold Current, which gets its name from the Russian term that refers to the mouth of a great river, has a low temperature and low salinity and is inhabited by an abundance of cold sea fish species.

The North Korea Cold Current is an extension of the Liman Cold Current that flows southwest along it reaches up to the Wonsan area of North Korea. The current is strengthened during the winter and affects as far south as Gangwon-do of South Korea.

ATMOSPHERE AND HYDROSPHERE

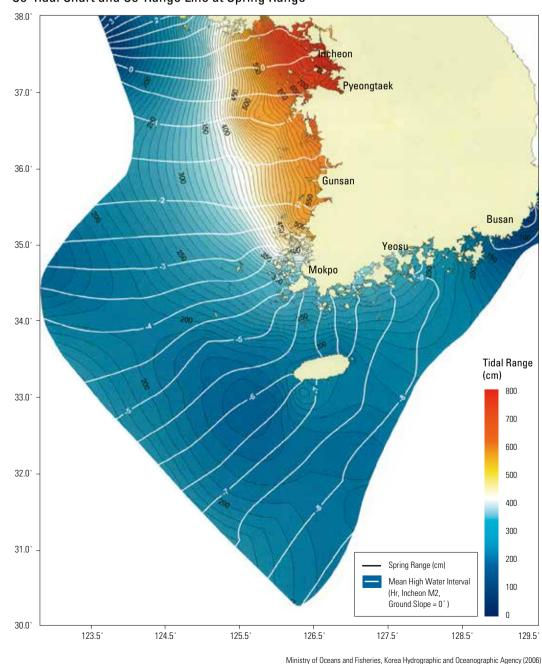






Ministry of Oceans and Fisheries, Korea Hydrographic and Oceanographic Agency (2006)


Co-Tidal Chart and Co-Range Line at Spring Range












171

Submarine Topography

Submarine Topography of the Yellow Sea

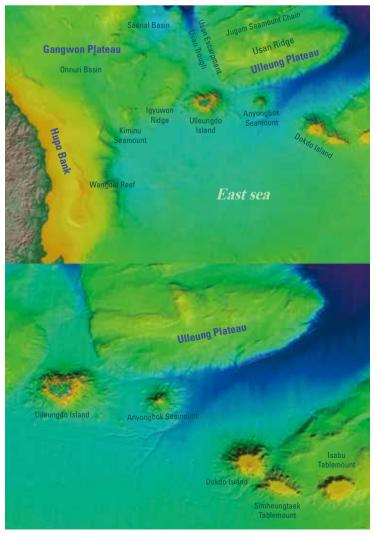


The Yellow Sea, South Sea, and East Sea of the Korean Peninsula each show different submarine topographies. The Yellow Sea, which is entirely connected to the continental shelf, is characterized by a shallow water depth (an average of 45 m and a maximum of 103 m) and a gentle slope.

The South Sea is geographically connected to the Yellow Sea. It generally displays flat topography in the southwestern region around the East China Sea, but becomes deeper from Jejudo to the southeast. It shows a maximum of 198 m and an average of 71 m of water depth. The Ieodo Ocean Research Station is established on Ieodo, which is an island surrounded by rocks located on the south end of Korea's exclusive economic zone. It observes various marine and atmospheric environments.

Unlike the Yellow Sea and the South Sea, the East Sea is characterized by very deep water and steep slopes in the coastal area. The flat terrains of the Ulleung Basin exist at a depth of 2,000 m near Ulleung Island, and the Korea Plateau is located to the north of the basin. The Usan Trough, a submarine canyon, is located to the north of Ulleung Island.

Major Submarine Features and Names in the East Sea



Submarine Topography of the South Sea



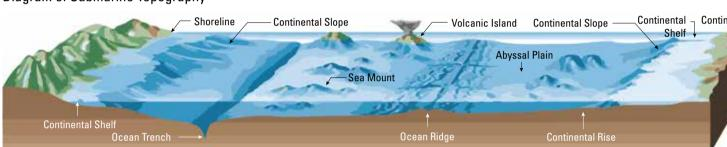
Sub-Bottom Topography around leodo Ocean Research Station



Diagram of Submarine Topography

Submarine Topography of the East Sea





Major Korean-Named Ocean Places around the Korean Peninsula

Sea	Ocean Place Name	Location (WGS-84)		
5ea		Latitude	Longitude	
	Galmaegi Reef	37° 47.0' 16" N	124° 22.0' 54" E	
	Byongpeung Escarpment	37° 20.0' 59" N	124° 33.0' 25" E	
	Saeteok Bank	37° 39.0' 28" N	124° 28.0' 17" E	
	Ongjin Basin	37° 21.7' 00" N	124° 36.6' 00" E	
Yellow Sea	Jeolla Sand Ridge Province	36° 18.0' 00" N	124° 42.0' 00" E	
reliow Sea		34° 36.0' 00" N	124° 42.0' 00" E	
		36° 18.0' 00" N	124° 42.0' 00" E	
		34° 36.0' 00" N	124° 54.0' 00" E	
		36° 18.0' 00" N	125° 54.0' 00" E	
		35° 30.0' 00" N	125° 54.0' 00" E	
South Sea	Jeju Valley	33° 38.0' 00" N	126° 57.0' 00" E	
500th Sea	Parang Reef	32° 08.0' 45" N	125° 13.0' 25" E	
	Gangneung Canyon	37° 48.2' 00" N	129° 13.7' 00" E	
	Donghae Canyon	37° 40.5' 00" N	129° 22.1' 00" E	
	Ulsan Submarine Canyon	35° 28.0' 40" N	129° 59.0' 21" E	
	Wangdol Reef	36° 43.0' 09" N	129° 43.0' 55" E	
	Hupo Bank	36° 40.0' 00" N	129° 45.0' 00" E	
	Onnuri Basin	37° 45.0' 00" N	129° 51.0' 00" E	
	Gangwon Plateau	37° 45.0' 00" N	130° 10.0' 00" E	
East Sea	Saenal Basin	38° 16.0' 00" N	130° 25.0' 00" E	
	Igyuwon Ridge	37° 33.0' 00" N	130° 27.0' 00" E	
	Usan Trough	37° 39.0' 00" N	130° 51.0' 00" E	
	Usan Ridge	37° 51.0' 53" N	130° 56.0' 44" E	
	Usan Escarpment	37° 41.0' 00" N	131° 00.0' 00" E	
	Jugam Seamount Chain	38° 10.0' 00" N	131° 11.0' 00" E	
	Anyongbok Seamount	37° 30.0' 30" N	131° 21.0' 30" E	
	Ulleung Plateau	38° 12.0' 00" N	131° 26.0' 00" E	

Marine geographical names are largely divided into sea surface names and undersea feature names. They are adopted as official types names by the announcement of the Minister of Oceans and Fisheries. Sea surface names include the titles of topographic features above the sea surface, such as oceans, straits, bays, inlets, and waterways. Undersea feature names refer to sub-bottom topographic features, such as reefs, banks, submarine canyons, basins, sea mounts, ridges, and trenches. The "Standardization of Undersea Feature Names" from the International Hydrographic Organization-Intergovernmental Oceanographic Commission (IHO-IOC) classifies undersea features into 52 types, but the "Ocean Place

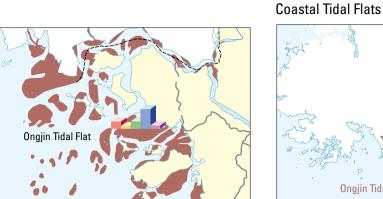
Name Standardization Manual" of Korea categorizes them into 42

The main undersea features in Korea are the Gageo Reef and Ongjin Basin in the Yellow Sea, the Jeju Sea Valley in the South Sea, and the Gangwon Plateau, Usan Trough, and Ulleung Plateau in the East Sea. There are also some Korean-named undersea features in overseas areas, such as the Boreumdal Guyot, Changpogo Seamount, and Kkotsin Knoll. These features enhance the nation's position in the marine field and serve as indicators of the development of marine survey technology in Korea.

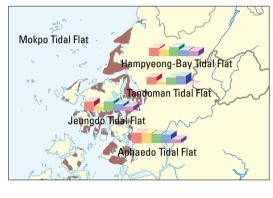
ATMOSPHERE AND HYDROSPHERE

East Sea

Tidal Flats









Gyeonggi-man Tidal Flat



Taean Tidal Flat



Vellow Sea

Saemangeum Tidal Fla

Mokpo Tidal

leodo (Ocean Research Station) ©

Gomso-man Tidal Flat

Jeju Special

Self-Governing Provinc



Soil Contamination Status in Summer

Acid Volatile Sulphide (mg/g,dry

Oxygen Demand (mg/g,dry)

Total Organic Carbon (%) Total Organic Nitrogen (%)

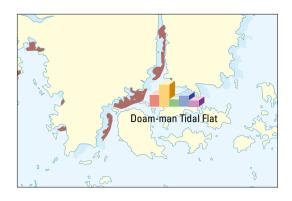
Ignition Loss (%)

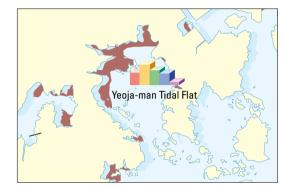
Suncheon-man Tidal Flat

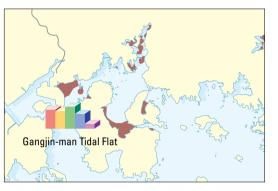
Tidal flats are classified into mud flats, sand flats, or mixed flats, depending on surface sedimentary facies. They can also be categorized according to geomorphological features as follows: open, which are strongly affected by tidal currents and waves; estuarine, located along the coast with large rivers flowing into them; and bay, which are rarely affected by waves due to their narrow mouths.

The Gyeonggi-man tidal flat and the Taean tidal flat are mixed flats, where certain areas are composed largely of mud and sand. The Suncheon-man and Yeoja-man tidal flats include vast coastal wetlands and a variety of vegetation, and the Nakdonggang tidal flat has a near-shore sand ridge due to the active inflow of sediment from the Nakdonggang River.

Estuaries are ecological transition zones where freshwater and seawater meet. Although they are









Ministry of Oceans and Fisheries (2007)

Tidal Flat

Water Level (m)

2,000

1,000


500

200

100

gang Tidal Fla

home to the highest productivity on the planet, their ecosystem is increasingly impaired due to various development ventures. In response, Korea has been carrying out surveys of the current ecosystem status of national estuaries with high biological diversity and superior ecological functions. These surveys have been effective in the designation of the estuaries as Ecosystem Conservation Areas or Wetland Protection Areas. From 2004 to 2014, the Ministry of Environment completed a detailed investigation for 28 main estuaries (such as the Hangang estuary and Tamjingang) through the 1st Intensive Survey on Estuarine Ecosystems. Currently, the National Wetland Center of Korea is in the process of conducting detailed and basic investigations for the other estuaries as well.







Nakdonggang Tidal Flat

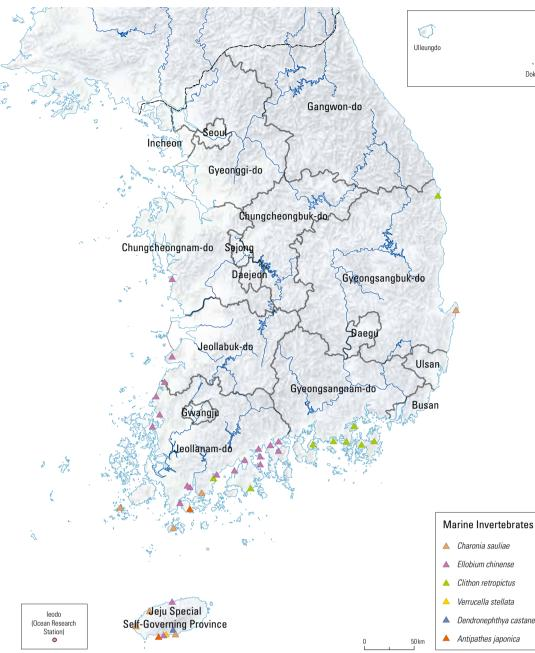


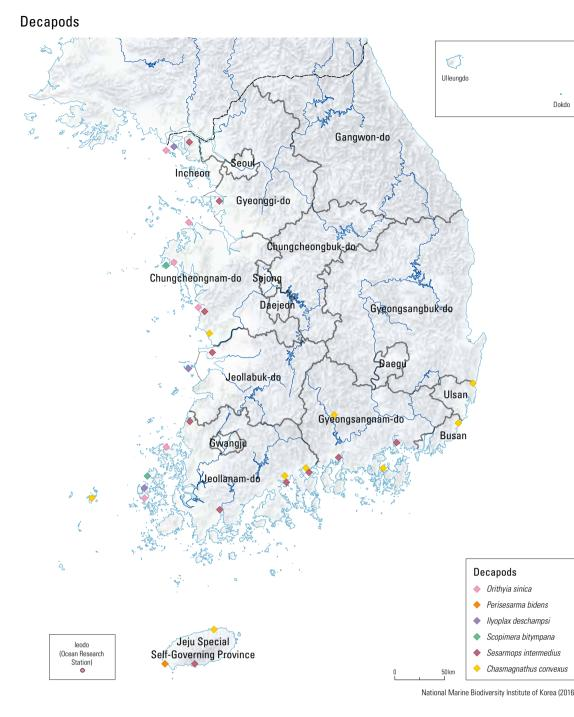
Yeoja-man Tidal Flat

Flat

Major Marine Animals

Marine Invertebrates





Protected Marine Animals

Classification	Number of Species	Remarks
Mammals	16	Indo-Pacific Bottlenose Dolphin (Tursiops aduncus), Phoca largha and so forth.
Invertebrates	31	Clithon retropictus, Antipathes japonica and so forth.
Seaweed/Seagrass	7	Coccophora langsdorfii, Phyllospadix iwatensis and so forth.
Amphibians	4	Chelonia mydas, Caretta caretta and so forth.
Fish	5	Spiny seahorse (Hippocampus histrix), Rhincodon typus and so forth.
Birds	14	Platalea minor, Uria aalge and so forth.
Total	77	(as of 2016/09/28)

9,534 marine life species inhabit the oceans of South Korea. Invertebrates constitute the highest portion with a total of 4,989 species. 77 valuable species that are threatened or need to be protected have been designated as Endangered Marine Spe- bidens and Uca lactea, 9 of these species bear high

Among the species of invertebrates, 20 have been designated as Endangered Marine Species, including 16 species of Actinozoa (Plumarella spinosa, Plumarella adhaerens, Euplexaura crassa, Verrucella stellata, Plexauroides reticulata, Plexauroides complexa, Dendronephthya suensoni, Dendronephthya castanea, Dendronephthya mollis, Dendronephthya putteri, Dendronephthya alba, Dendrophyllia cribrosa, Dendrophyllia ijimai, Tubastraea coccinea, Antipathes japonica, Dichopsammia granulosa), 2 species of mollusks (Scelidotoma vadososinuata hoonsooi, Charonia sauliae), and 2 species of enchinoderms (Ophiacantha linea, Nacospatangus alta). These species, which inhabit the subtidal zones or crawl on the ocean bottom, are extremely vulnerable to ocean development projects, trawling, marine pollution, and so on.

Among the Endangered Marine Species, 11 species of marine invertebrates (Sesarmops intermedius, Chasmagnathus convexus, Pseudohelice subquadrata, Ocypode stimpsoni, Scopimera bitympana, Perisesarma bidens, Uca lactea, Periserrula

leucophryna, Synandwakia multitentaculat dohelice subquadrata, Ellobium chinense, Clithon retropictus) inhabit intertidal regions, such as tideland or brackish water zones. Excluding Perisesarma ecological value as endemic species to the coas regions of Asia. However, their habitats are directly affected by human activity such as the reclamation of tideland, pollution, and coastal improvement, as they are located on the boundary between ocean and land. As such, they are in need of urgent protection.

Ministry of Oceans and Fisheries (2016)

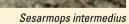
Crabs, which are a representative marine species of Korea, belong to phylum Arthropoda, class Crustacea, order Decapoda. They have a thick shell, a pair of claws, and four pairs of legs, and are the most evolved arthropods inhabiting the sea and freshwater. There are over 4,500 species of crabs across the globe and approximately 200 species inhabit Korea. Among these, about 60 species can be found in tidal flats, brackish water zones, or the foot of mountains by the seaside. The rest inhabit the subtidal zone and the deep sea. Upper and intermediate tidal flats (including brackish water and supratidal zones) are highly exposed to development processes by anthropocentric activities, and thus require management and conservation measures.

Major Marine Organisms













Antipathes japonica



National Marine Biodiversity Institute of Korea (2016)

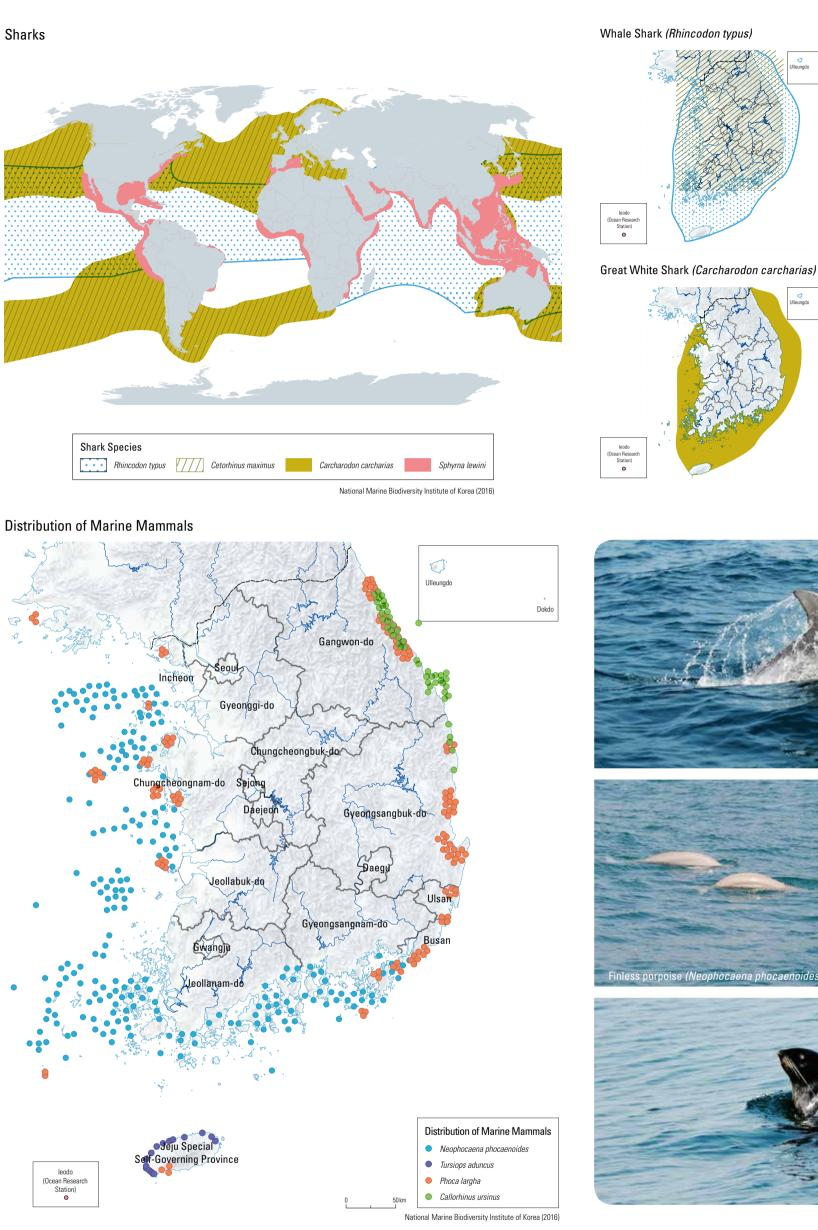
Chasmagnathus convexus

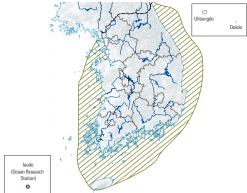


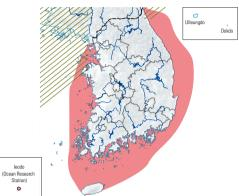


Dendronephthya castanea

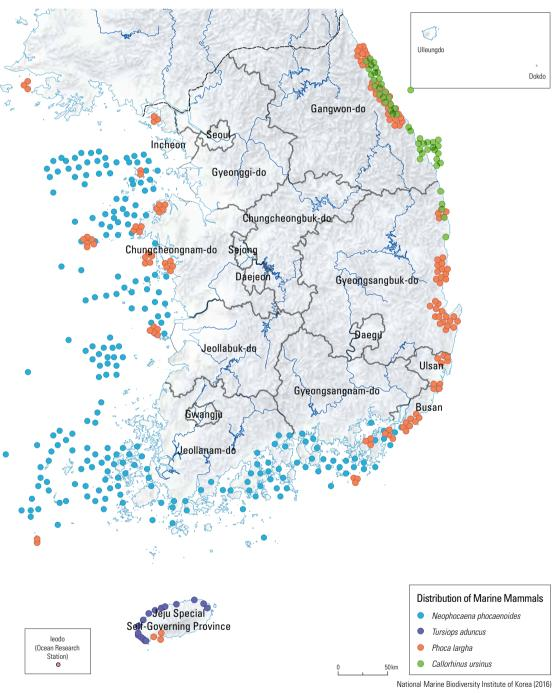
ATMOSPHERE AND HYDROSPHERE













Sharks are among the most well-adapted fish species to the marine ecosystem, and can be found in ocean depths and surfaces, continental shelves of less than 200 m deep, and also lakes that are connected to the ocean. Some species can adapt to freshwater and inhabit the upstream of brackish water zones in river estuaries.

So far, approximately 400 species of sharks have been reported worldwide. Order Carcharhiniformes sharks are the most abundant with 7 families, 47 genera, and 208 species. 42 species of 19 families have been reported to inhabit the coasts of

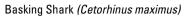
Korea, among which the family Carcharhinidae is most common with 10 species.

43 species of sharks found in domestic waters are listed on the International Union for Conservation of Nature (IUCN) Red List with 1 species under Endangered (EN), 11 as Vulnerable (VU), 10 as Near Threatened (NT), 9 as Least Concern (LC), and 12 as Data Deficient (DD). The whale shark (*Rhincodon typus*) and the scalloped hammerhead (Sphyrna lewini) have been designated as Endangered Marine Species.

Diverse marine mammals can be found all

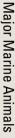
around the world, with 127 species recorded so far, including 89 cetaceans, 33 pinnipeds, 4 sirenians, 2 sea otters (Enhydra lutris), and 1 polar bear (Ursus maritimus). 30 species of cetaceans and 3 species of pinnipeds are found in Korea, and species such as the North Atlantic right whale (Eubalaena glacialis), gray whale (Eschrictius robustus), humpback whale (Megaptera novaeangliae), blue whale (Balaenoptera musculus), fin whale (Balaenoptera physalus), sei whale (Balaenoptera borealis), Bryde's whale (Balaenoptera edeni), sperm whale (Physeter microcephalus), Indo-Pacific bottlenose

dolphin (Tursiops aduncus), spotted seal (Phoca largha), northern fur seal (Callorhinus ursinus), and Steller sea lion (Eumetopias jubatus) have been designated as Endangered Marine Species. Recently, the finless porpoise (Neophocaena phocaenoides), which is experiencing a drastic decrease in its numbers, has also been added to this list. The Indo-Pacific bottlenose dolphin, spotted seal, northern fur seal, and finless porpoise are still frequently observed in domestic waters.

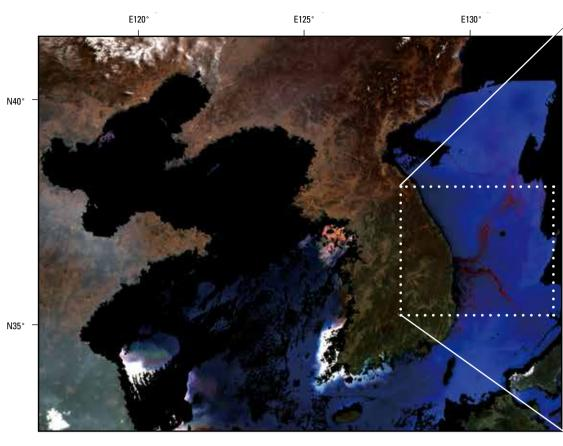


Scalloped Hammerhead (Sphyrna lewini)

National Marine Biodiversity Institute of Korea (2016)



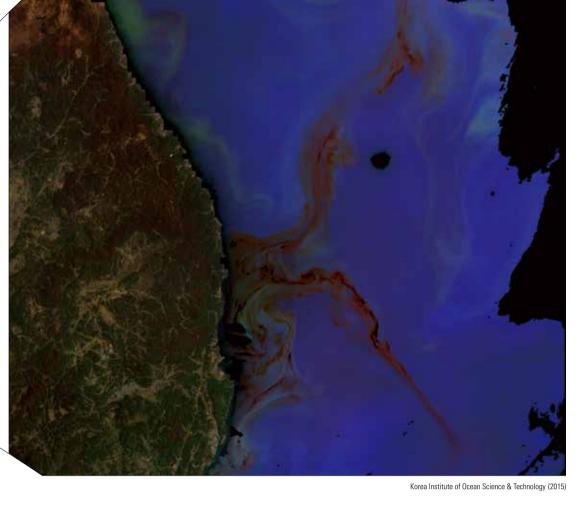
Marine Environments



Occurrence of Red Tide







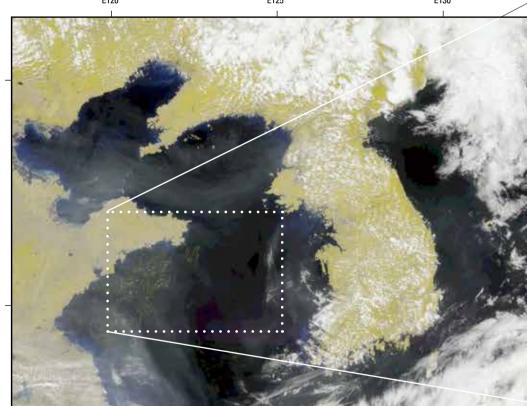
Red tide refers to when seawater is discolored red due to a mass bloom of phytoplankton mainly cyanobacteria, diatoms, and dinoflagellates – in the ocean. Depending on the species of dinoflagellates) has primarily been the cause since plankton, the color of the water can show tinges of yellowish brown, yellow, or grass green. Red tides cause great damage to marine ecosystems as they cause mass kills of coastal fish species all Sea of Korea. In some years, they spread to the across the globe.


While diatoms were widely responsible for red tides along the Korean southern coast in the early 1990s, Cochlodinium polykrikoides (a species of 1995. Red tides from Cochlodinium polykrikoides blooms occur in the clear waters between Narodo and Namhaedo and spread throughout the South west coast and the East Sea as well.

Green Tide

N40

N35°





Occurrence of Green Tide



Green tide takes place when suspended algae proliferate in slow-flowing rivers or eutrophic lakes that contain high concentrations of carbon, nitrogen, and phosphorus, and consequently turn the water green. When green tide occurs, green algal blooms cover the water surface and shut out sunlight. Although the green algae discharge oxygen by photosynthesizing during daytime, they also consume oxygen in the evening. This creates anaerobic conditions in the water column that kill off aquatic organisms.

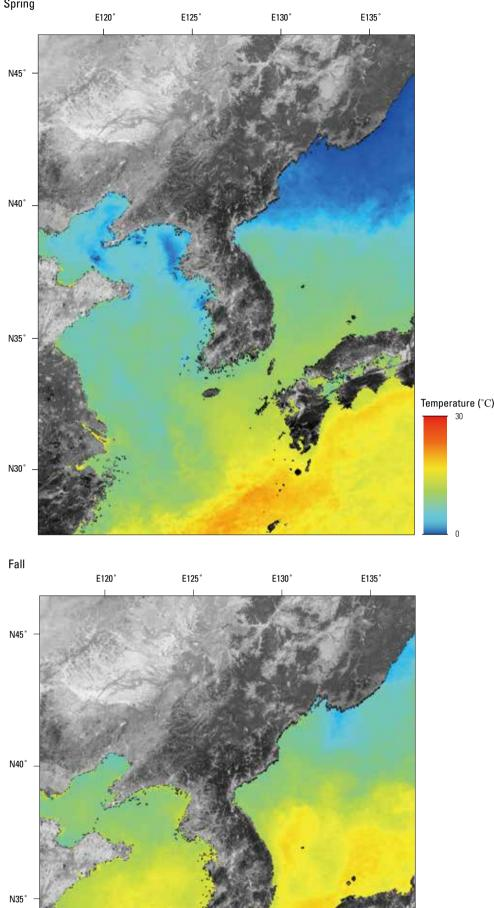
500 km

Korea Institute of Ocean Science & Technology (2015)

While green tides are found in oceans all across the world, they are generally small and constrained to coastal areas. Since 2000, green tides have been forming in the Yellow Sea and the East China Sea every year, usually appearing in coastal areas such as Qingdao and the Yangtze River estuary. Small patches of green algae have also been found in the open sea. In Korea, green algae mainly appear in rivers; those that form in the sea are not harmful to the Korean coast.

ATMOSPHERE AND HYDROSPHERE





Sea Surface Temperature by Season

The greatest seasonal variation in the marine

environment around Korea can be found in the

temperature of seawater. Closely related to atmo-

spheric temperature, seawater temperature has an

average surface temperature of 5°C in the winter

and 20°C in the summer. As seawater temperature

has a specific heat that is much greater than that

of the atmosphere, it has a smaller dynamic range.

Chlorophyll is a photosynthetic pigment in

phytoplankton that serves as an indicator of pri-

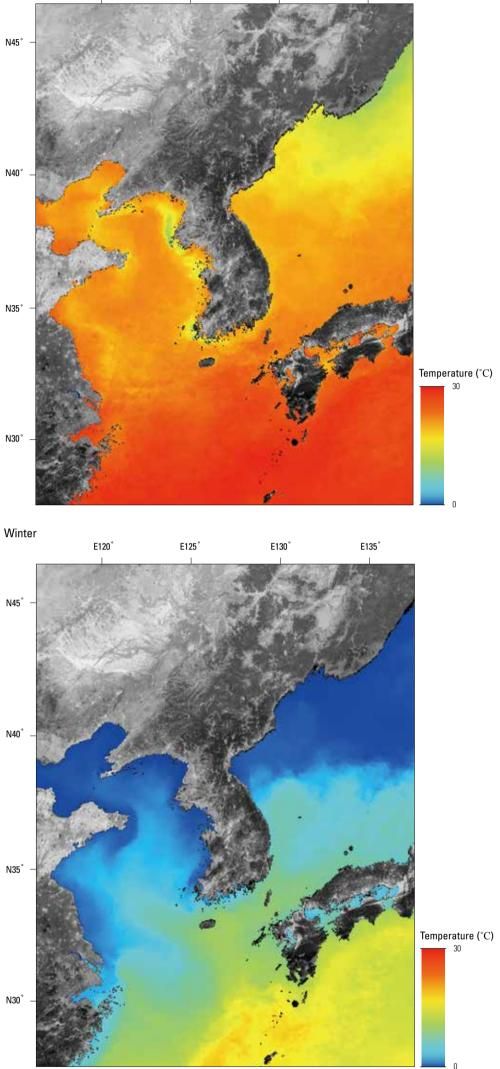
mary productivity of the ocean. For instance,

high chlorophyll concentration indicates high

primary productivity. Due to the large rivers of

China and the Korean Peninsula, the Yellow Sea

has an abundance of inorganic nutrients, which



mperature (°C)

are the food source of phytoplankton. This causes the Yellow Sea to have higher chlorophyll concentrations than the East Sea or the South Sea. In particular, blooms-the mass breeding of phytoplankton—that occur in spring and autumn can sometimes lead to red tide. During the summer, the movement of deep seawater to the surface, or upwelling, occurs in the East Sea, causing high chlorophyll concentrations along some parts of the eastern coasts.


The absorption coefficient of dissolved organic matter (aCDOM) is obtained by analyzing the absorbance of colored dissolved organic matter (CDOM) in the sea. DOM breaks down into inorganic nutrients, which serve as food for phy-


toplankton. Consequently, red tide or greed tide can occur when DOM concentration is extremely high. DOM usually flows into the ocean through rivers on land, which explains why the Yellow Sea, the South Sea, and coastal areas of the China Sea have high DOM concentrations.

is sediment runoff carried through rivers from the land to the ocean, and the other is suspended sediments pulled up from the ocean bottom due to waves or currents. As the greater portion of sediment is composed of sediment runoff, the coastal areas of the Yellow Sea, the South Sea, and China have an abundance of suspended sediments. The concentration of suspended sediments is mostly

influenced by waves and wind and is generally highest during the winter.

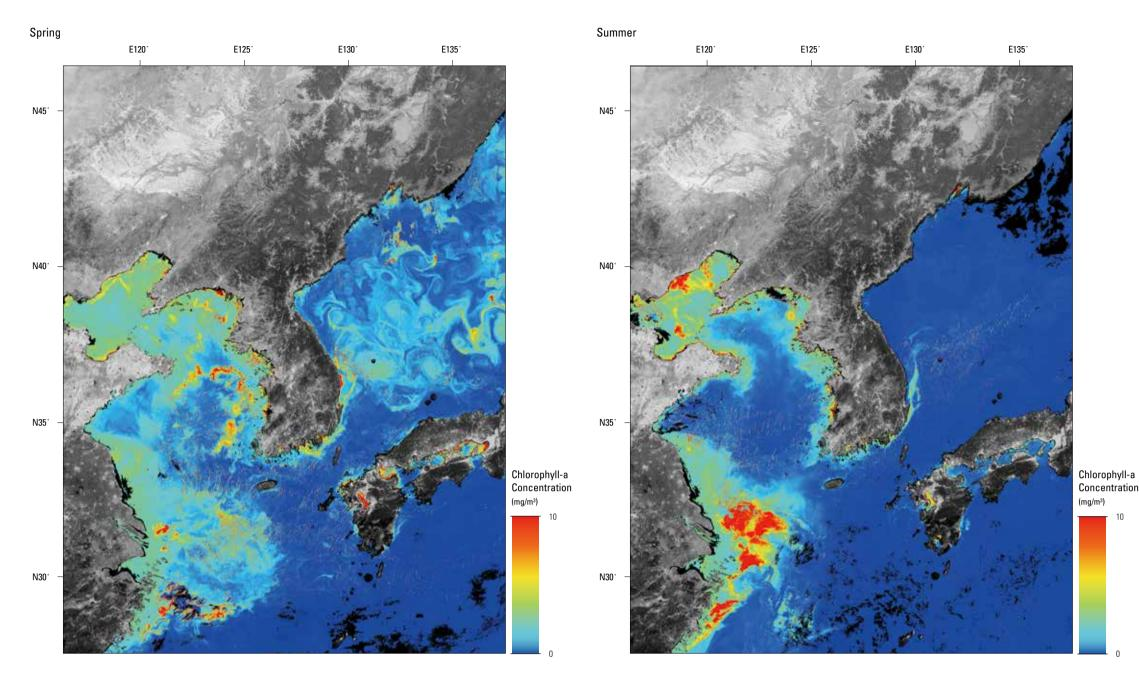
Visibility is an index for measuring how deep light can penetrate into the sea. It is an intuitive indicator of sea water turbidity and clearly displays seasonal variation. The East Sea and the Suspended sediments have two sources: one South Sea are characterized by relatively clear water with about 10 m of visibility in the summer. While the Yellow Sea has comparatively high visibility offshore in the open water, visibility in coastal regions is less than 8 m due to river discharge and the resuspension of bottom sediments. During the winter months, stronger waves and wind lower visibility in all the seas surrounding the Korean Peninsula.

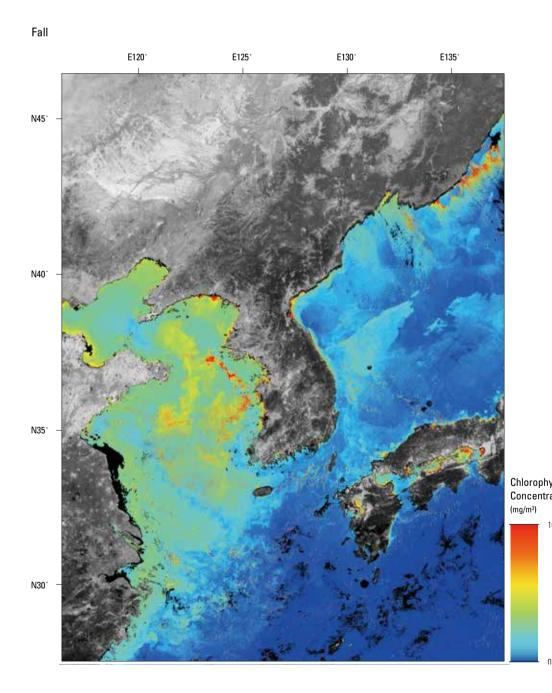


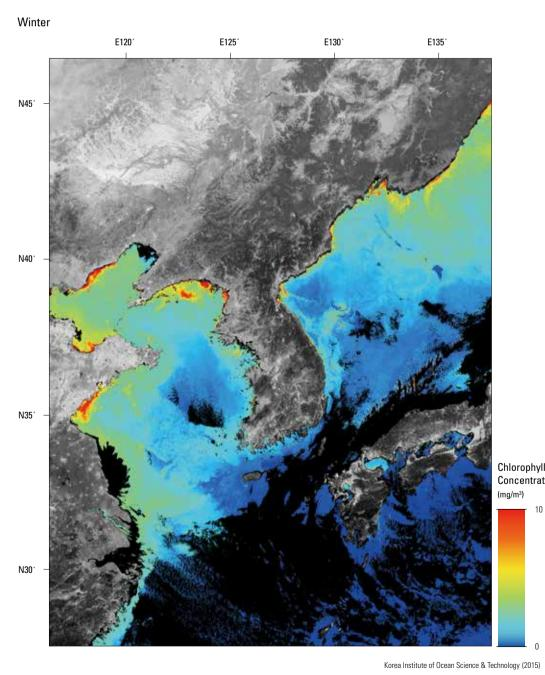


Korea Institute of Ocean Science & Technology (2015)

Chlorophyll-a Concentration by Season

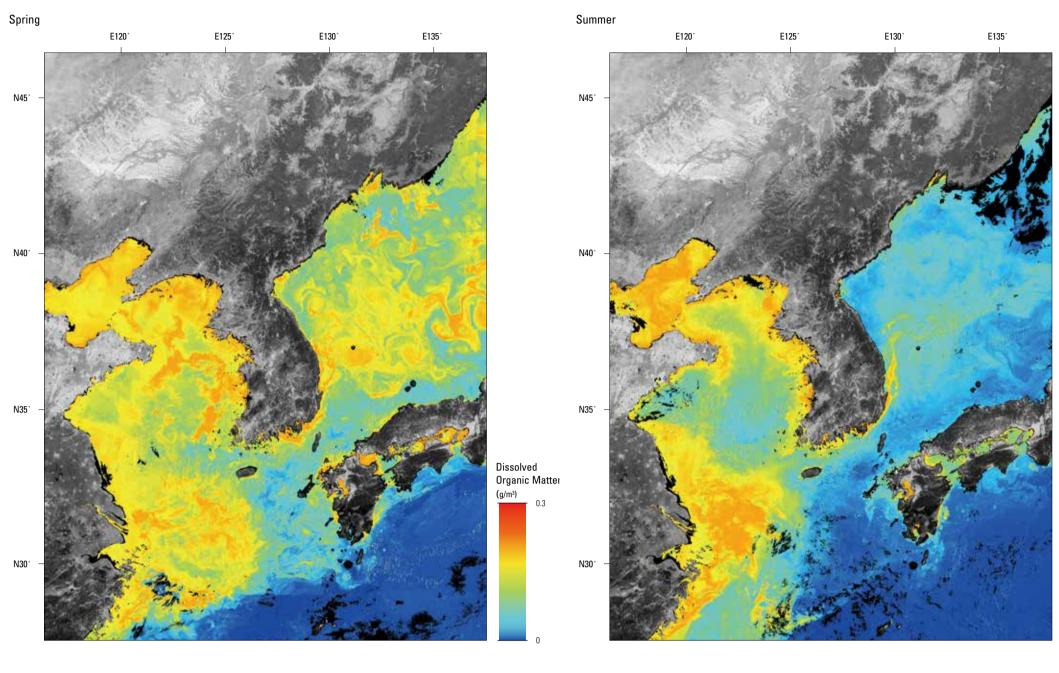


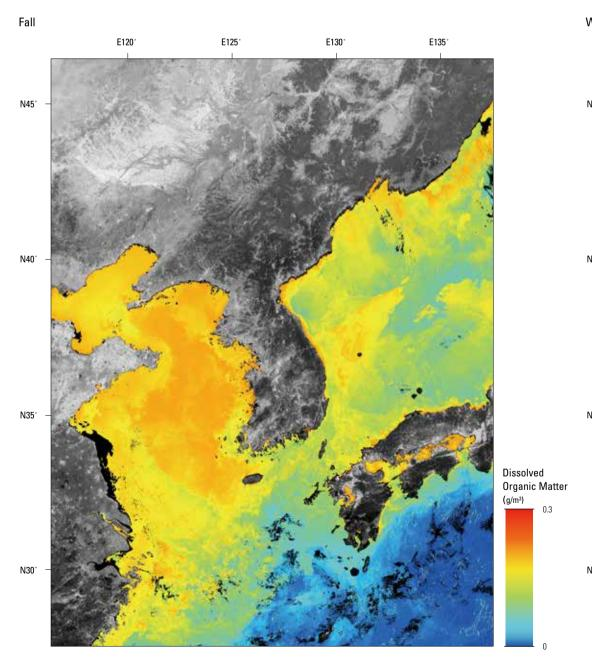




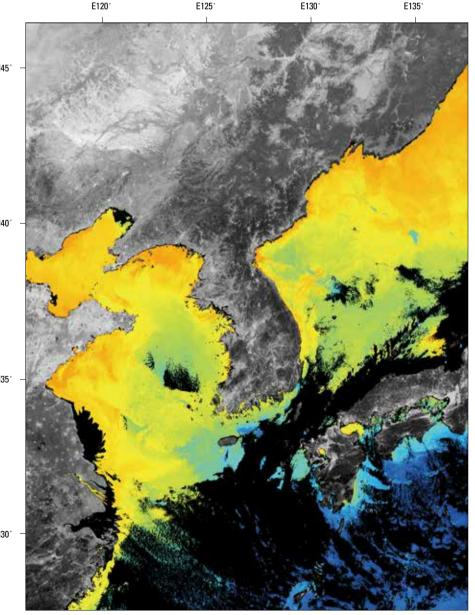
178

ATMOSPHERE AND HYDROSPHERE





Dissolved Organic Matter by Season



Organic Matter (a/m³

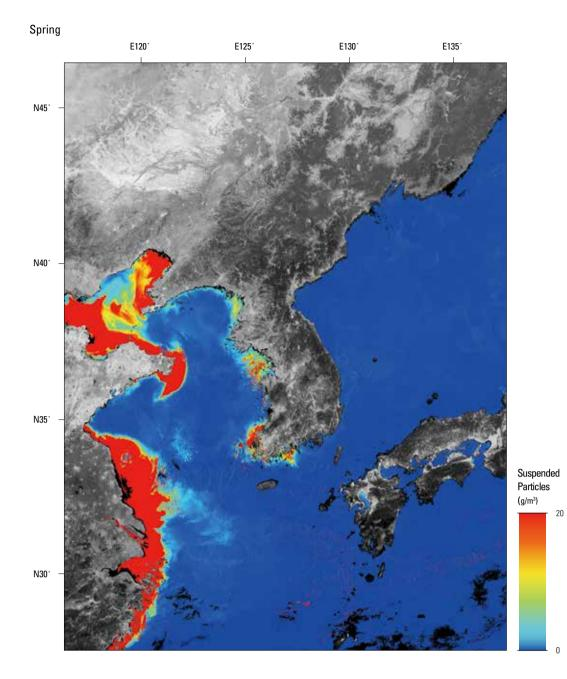


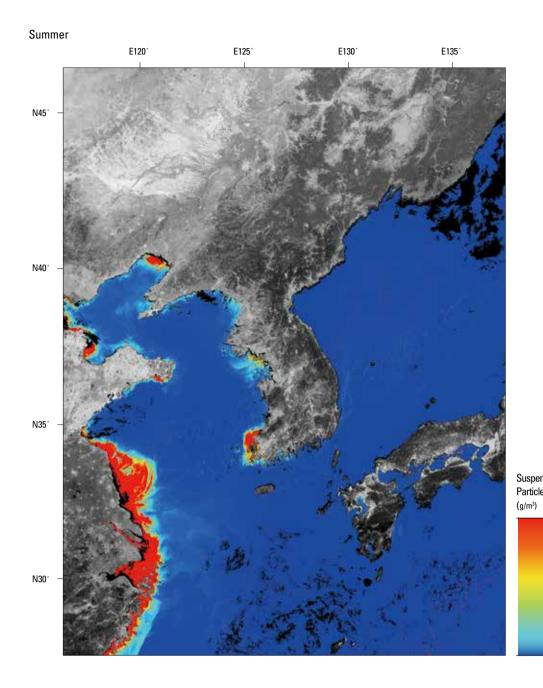
Korea Institute of Ocean Science & Technology (2015)

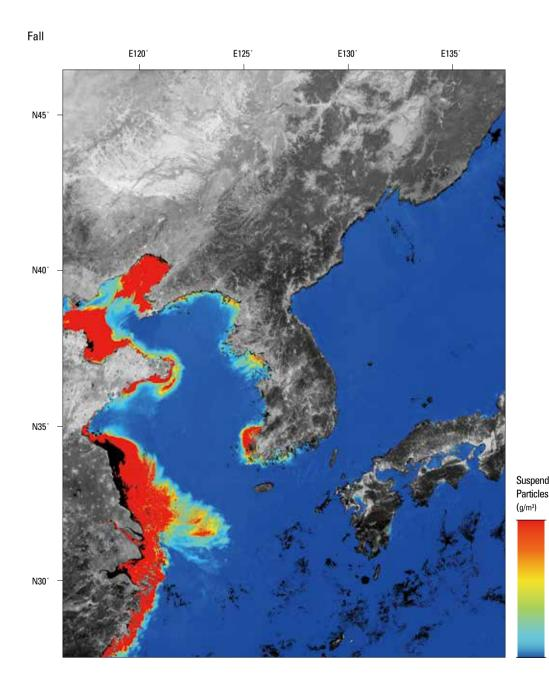


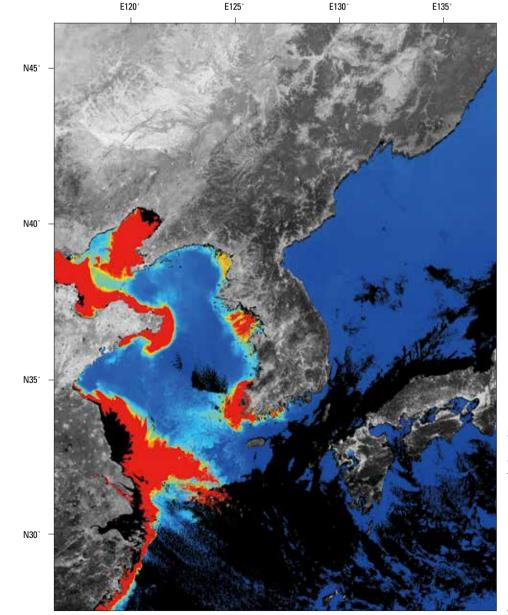


Concentration of Suspended Particles by Season



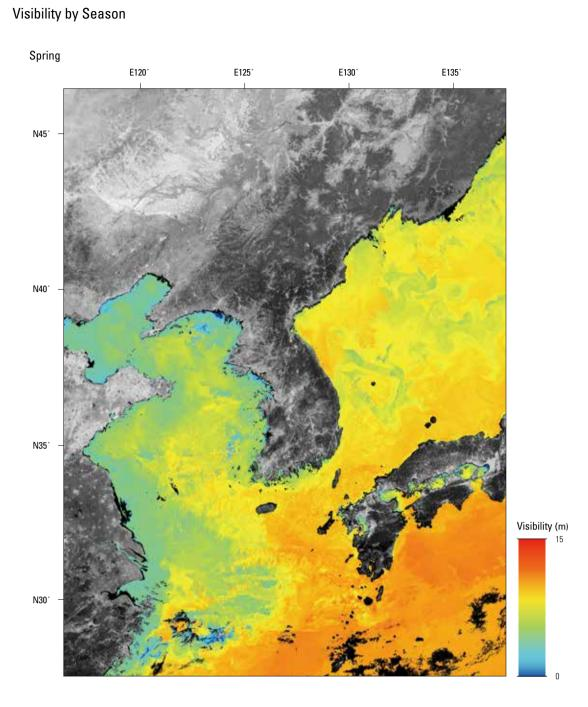


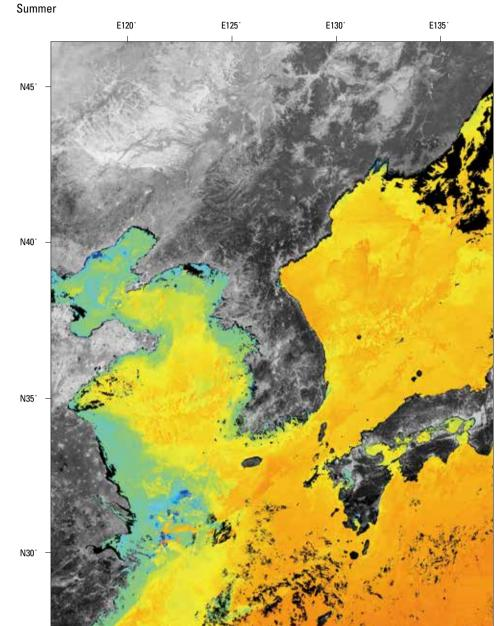


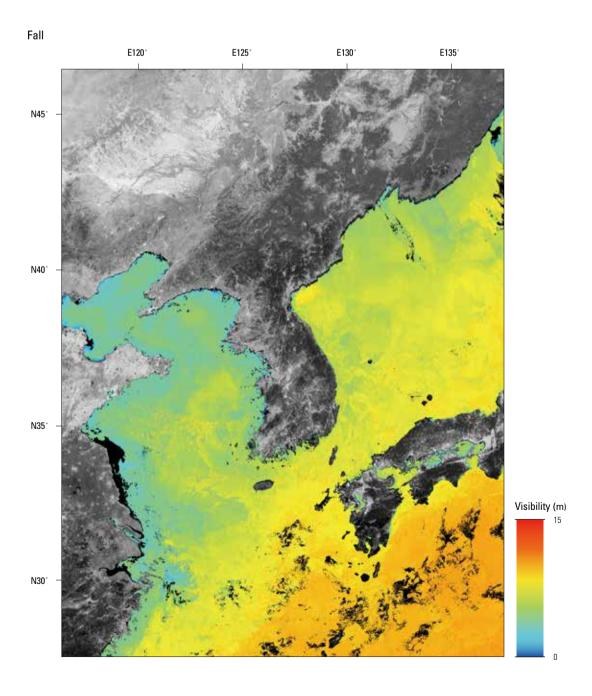


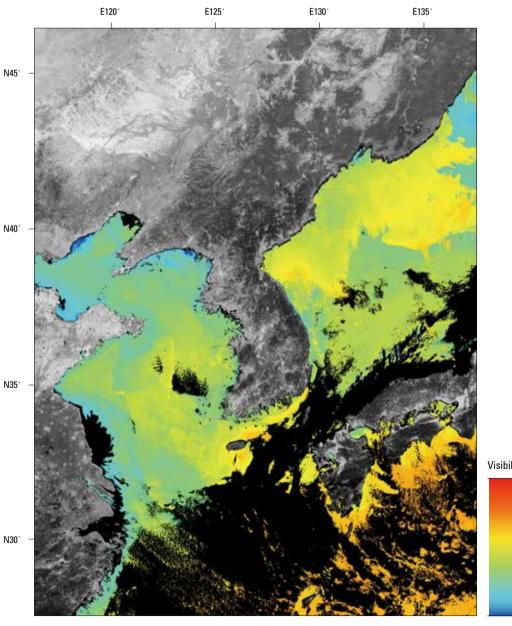
Korea Institute of Ocean Science & Technology (2015)

ATMOSPHERE AND HYDROSPHERE












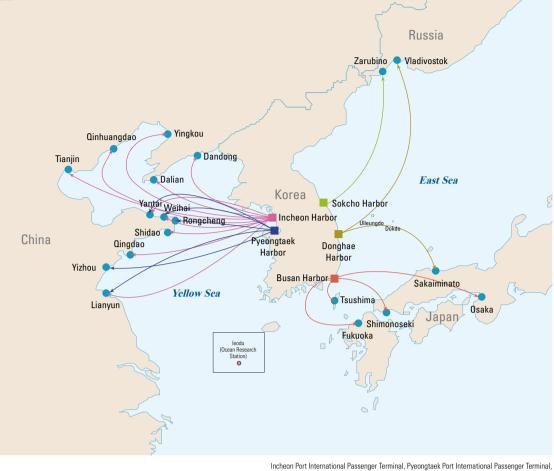


Korea Institute of Ocean Science & Technology (2015)



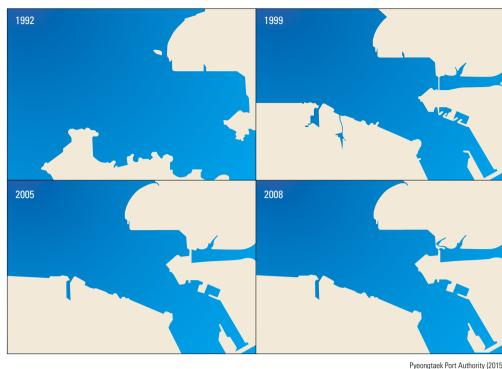
Uses of the Ocean

Regional International Sea Routes

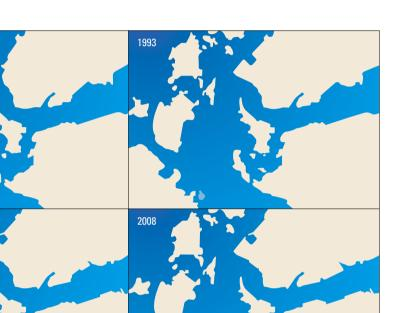


Busan Port International Passenger Terminal, DBS Cruise Ferry Co., Ltd

Pyeongtaek Harbor



Mokpo Harbor

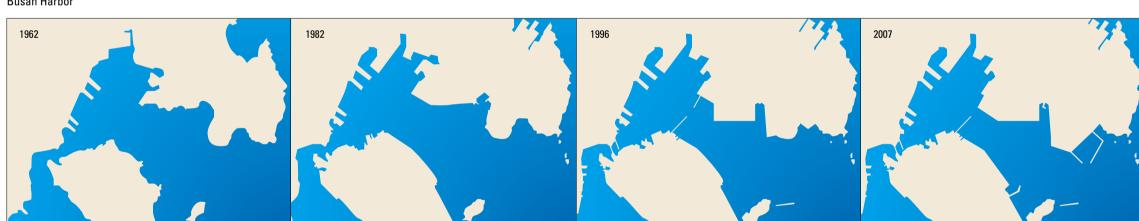


Busan Harbor

Changes in Major Harbors

Incheon Harbor

Incheon Port Authority (2015)



Busan Port Authority (2015)

Following the first stage of the Incheon Harbor development from 1973 to 1978, the second stage was held from 1981 to 1985, during which a grain terminal, silo facilities, and an 8th pier were constructed. Trade between Korea and China has since increased in accordance with China's rapid economic growth, along with the designation of the Free Economic Zone and the extension of the port logistics complex. Incheon Harbor also established ten international passenger sea routes between Korea and China and set a record of more than one million international passengers in the year of 2011. Furthermore, the harbor contributes to the maritime transport service by running twelve sea routes to coastal islands.

Pyeongtaek Harbor is a newly-constructed port

that opened 110 to 120 years later than Busan and Incheon Harbor. It initially opened in 1986 but only served as a port for processing oil shipments. Since then, it transformed into a business specific harbor to replace the growing container traffic of Incheon Harbor, and finally began to fully take on the role of a commercial trade port in the late 1990s. Pyeongtaek Harbor holds a development history that is greatly different from those of other harbors. While the others were actively promoted by the leading role of the state (the central government) and received a variety of policy support from the beginning, Pyeongtaek was developed by the local government and was able to achieve shortterm success as a fast-growing port due to external factors, such as the economic growth of China.

Currently, it has 62 port facilities and performs the role of a general trade port that can handle passengers and a wide range of cargo. It has 35 general piers, 3 car terminals, and 8 passenger terminals.

Mokpo Harbor was used as a base for the mass its facilities were insufficient to handle the rapid exploitation of textiles and grains during the Japanese Colonial Period. Traces still remain of a Japanese enclave that was located in the region around the harbor. Following the restoration of Korean independence, Mokpo Harbor was divided into the North and South Ports according to their respective to this, Busan Harbor began constructing a new functions. The North Port was developed as a fishery product-only port, while the South Port served as a passenger-only and cargo-only port to Samhakdo. Today, the Mokpo Coast Passenger Terminal and Mokpo International Passenger Terminal

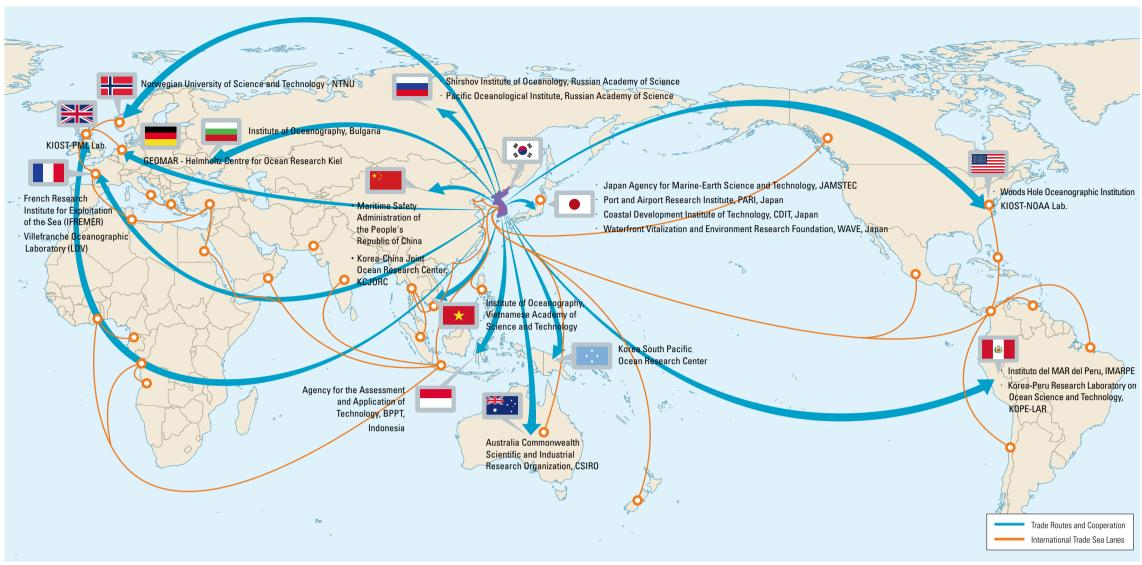
have been constructed and are in the process of developing various international sea routes, including one to Shanghai.

Busan Harbor is the oldest harbor in Korea. As increase in container traffic that accompanied the sudden economic growth, cargo had to be processed at the normal port instead of the container port. The dilapidated conditions also led big shipping agents to avoid using the harbor. To respond port on Gadeokdo specifically for handling largescale containers in October, 1997. The Busan International Passenger Terminal currently operates a ferry between Busan and Japan as well as a cruise line between Busan and Jejudo.

ATMOSPHERE AND HYDROSPHERE

International Cooperation

Trade Routes and Cooperation



Major Korean-Named Submarine Topographies

Ossen	Occor Place Name	Representative Lo	ocation (WGS-84)
Ocean	Ocean Place Name	Latitude	Longitude
	Boreumdal Guyot	16 [°] 09.2' N	126 [°] 25.8' W
	Yeon Guyot	16 [°] 21.8' N	133 [°] 37.2' W
	Haemirae Knoll	10 [°] 39.9' N	135 [°] 48.1' W
	Geupsuseon Knoll	16 [°] 31.3' N	132 [°] 57.0' W
	Jeonbok Knoll	17 [°] 00.2' N	135 [°] 49.4' W
	Olchaengi Knoll	16 [°] 59.7' N	135 [°] 59.5' W
East Pacific Ocean	Pungdengi Knoll	16 [°] 53.6' N	125 [°] 35.9' W
	Garakji Knoll	17 [°] 00.2' N	125 [°] 45.4' W
	Bongsudae Knoll	16 [°] 10.2' N	126 [°] 31.8' W
	Maetdol Knoll	10 [°] 28.2' N	135 [°] 36.6' W
	Hangari Knoll	16 [°] 07.0' N	125 [°] 59.0' W
	Paeraengi Knoll	10 [°] 51.7' N	135 [°] 36.6' W
	Gamasot Knoll	10 [°] 45.6' N	135 [°] 29.5' W
	Changpogo Seamount	15 [°] 20.0' N	158 [°] 45.0' E
	Cheonghaejin Seamount	15 [°] 04.0' N	158 [°] 53.1' E
West Pacific Ocean	Arirang Guyot	11 [°] 50.0' N	157 [°] 40.0' E
	Onnuri Guyot	15 [°] 05.0' N	159 [°] 15.0' E
	Baekdu Guyot	15 [°] 40.0' N	160 [°] 05.0' E
	Gungpa Hill	76 [°] 28.8' S	168 [°] 20.8' E
		76 [°] 27.5' S	168 [°] 22.2' E
		76 [°] 26.3' S	168 [°] 21.0' E
	Sssangdungi Hill	67 [°] 16.1' S	179 [°] 03.1' W
		67 [°] 16.1 [′] S	179 [°] 04.2' W
Antarctic Ocean	Delas 100	70 [°] 37.3' S	173 [°] 06.0' E
	Dolgorae Hill	70 [°] 38.6' S	173 [°] 05.7' E
	Kkotsin Knoll	61 [°] 36.2' S	172 [°] 29.0' W
	Maisan Hill	75 [°] 49.1' S	165 [°] 41.9' E
	Gokkal Hill	69 [°] 32.4' S	172 [°] 32.3' E
	Dalpaengi Knoll	69 [°] 32.9' S	176 [°] 43.6' W

Korean-Named Overseas Submarine Features

Boreumdal Guyot, Changpogo Seamount, and Kkotsin Knoll are just some of the many Korean-named undersea features that are located overseas. These newly found submarine features are mostly distributed in the Pacific and the Antarctic Oceans. The Korean names enhance Korea's position in the marine field and serve as indicators of the advancement of its marine surveying technology.

a leading role in handling marine environmental plays the some of the many overseas laboratories ects, and expert meetings. and institutes that hold partnerships with South The Yellow Sea Large Marine Ecosystem (YS-Korea.

the Seas of East Asia (PEMSEA) was established Facility (GEF). Its agenda pushes for the sustainas a project of the United Nations Development able use of the Yellow Sea environment, which Programme (UNDP) to promote collaborations on has been damaged by the overfishing of marine marine environment initiatives around East Asia, resources and reckless coastal development. The including marine ecosystem preservation and sus- first stage of the project was carried out from 2005 tainable use planning for coastal/marine resources. to 2009 and the second stage, which began in June Eight member countries developed the program 2014, will continue on to May 2017. The purpose as an international organization in 2009 to further of the second stage is based on the national stratemanage marine environment issues. Korea became gic plan to reduce pollution sources and preserve a member in 1994 and is currently one of eleven fisheries in the Yellow Sea. countries (including China, Japan, Singapore, and Vietnam) that are working with the organization.

Programme (UNEP) developed a series of world Yellow Sea project that Korea and China surveyed regional sea programs. As one of the programs, together. The results of the survey are projected to the Coordinating Body on the Seas of East Asia be helpful in solving marine environment disputes (COBSEA) was established in 1994 for preserving between the two countries. and developing the East Asian coastal/marine en-

vironment. A total of ten countries, including Korea (which joined in 1994), Indonesia, Cambodia, Malaysia, and China, are currently developing and implementing management guidelines for marine environment preservation, and also estimating the status of the marine environment in the East Asian

The Northwest Pacific Action Plan (NOWPAP), also one of UNEP's regional programs, was founded in 1994 by the governments of four coun-International cooperation in marine affairs plays tries near the Northwestern Pacific Ocean (Korea, China, Japan, and Russia). It was established with issues around Korea, advancing marine environ- the aims to strengthen the countries' cooperation mental management, and enabling national em- in preserving coastal/marine environments and in powerment. It also increases national influence pursuing sustainable development in the Northwithin the global society through the reinforce- western Pacific Ocean. NOWPAP has four local ment of activities in international organizations activity centers that are used for its annual interand regional communities. The figure above dis- governmental conference, secretariat, joint proj-

LME) project was established with the support of Partnerships in Environmental Management for Korea, China, and the UNDP/Global Environment

The Korea-China Yellow Sea Marine Environment Joint Survey, which was carried out over Since 1974, the United Nations Environment a 12-year period from 1997 to 2008, is the sole







Korea Institute of Ocean Science & Technology, Korea Hydrographic and Oceanographic Agency (2015)