

# Multi-method solutions to the problem of dating early trackways and associated colluvial sequences

Article

Accepted Version

Creative Commons: Attribution-Noncommercial-No Derivative Works 4.0

Bell, M., Black, S. ORCID: https://orcid.org/0000-0003-1396-4821, Maslin, S. and Toms, P. (2020) Multi-method solutions to the problem of dating early trackways and associated colluvial sequences. Journal of Archaeological Science: Reports, 32. 102359. ISSN 2352-409X doi: https://doi.org/10.1016/j.jasrep.2020.102359 Available at https://centaur.reading.ac.uk/86955/

It is advisable to refer to the publisher's version if you intend to cite from the work. See <u>Guidance on citing</u>.

To link to this article DOI: http://dx.doi.org/10.1016/j.jasrep.2020.102359

Publisher: Elsevier

All outputs in CentAUR are protected by Intellectual Property Rights law, including copyright law. Copyright and IPR is retained by the creators or other copyright holders. Terms and conditions for use of this material are defined in the <u>End User Agreement</u>.

www.reading.ac.uk/centaur



# CentAUR

# Central Archive at the University of Reading

Reading's research outputs online

- 1 File: Trackways revised 2.4.20
- Multi-method solutions to the problem of dating early trackways and associated colluvial
   sequences
- 4 M. Bell <sup>1</sup>, S. Black <sup>1</sup>, S. Maslin <sup>1</sup> and P. Toms <sup>2</sup>

5 Corresponding author: Martin Bell, <sup>1</sup> Department of Archaeology, University of Reading,

6 Reading UK, RG6 6AB <u>m.g.bell@reading.ac.uk</u>

<sup>7</sup> <sup>2</sup>P.Toms, Luminescence Laboratory, University of Gloucestershire, Cheltenham, GL504AZ,

8 UK p.toms@glos.ac.uk

#### 9 Abstract

- 10 Trackways show how sites linked together as parts of living landscapes. Prehistoric trackways,
- 11 especially hollow ways, are often regarded as undatable. Where trackways are bounded by early
- 12 fields, colluvial sediment accumulations can provide dating evidence. The case study of a trackway at
- 13 Lyminge, Kent, UK is dated using a multi-method strategy, including optically stimulated
- 14 luminescence, uranium series, molluscs and artefacts, indicating it is of late prehistoric or Romano-
- 15 British origin. This demonstrates that a combination of methods can reveal secure chronologies for
- 16 trackways, lynchets and other colluvial sediments such as valley fills in many landscapes.

#### 17 Key Words

- 18 Trackways, hollow way, lynchet, colluvium, uranium series, optically stimulated luminescence,
- 19 molluscs

#### 20 1.1 Introduction

Trackways provide evidence of patterns of connectivity in past landscapes and enable archaeologists to look beyond the dots on the map which we call sites to the ways in which those places were

- to look beyond the dots on the map which we call sites to the ways in which those places were
   networked together as parts of living landscapes. Today there is a growing interest in prehistoric
- 24 mobility as shown by case studies from Britain and Europe (Cummings and Johnson 2007; Leary
- 25 2014; Leary and Kador 2016; Preston and Schorle 2013; Bell and Leary 2020) and recognition of the
- 26 contribution of anthropological perspectives to mobility studies in middle and south America (Snead
- *et al* 2009). Interest in ancient routeways derives in part from phenomenological perspectives (Tilley
- 1994) and the realisation that routes through landscape influence perception. Ingold (2011,12)
- 29 regards movement as 'the primary condition of being or becoming'. Beyond archaeology,
- 30 Macfarlane (2012) writes about walking as a way of knowing and how our movement through
- 31 landscape shapes us. Thus routeways can be seen as formative aspects of niche construction
- 32 (Olding-Smee *et al* 2003; Laland and O'Brian 2010), whereby a range of organisms, including animals,
- contribute to the construction of their own niches and that of other organisms. For instance paths,
   originally established by animals, may be followed by people and vice versa. Routeways may be
- originally established by animals, may be followed by people and vice versa. Routeways may be
   marked by linear clearings, transplanted plants, plants propagated from faeces and by monuments
- 36 constructed by people; all contribute to the structuration of landscapes and the ways in which they
- 37 are encountered and perceived by subsequent generations (Bell 2020). There remains, however,
- something of a disconnect between a theoretical recognition of the significance of mobility and field-
- based understanding of routeways in the landscape. Trackways have often been considered
- 40 undatable (Taylor 1979; Hindle 1993) and, whilst landscape archaeological projects increasingly
- 41 highlight their social significance, there has been no corresponding development of reliable dating
- 42 methods.
- 43

# 44 **1.2 Prehistoric trackways**

45 Some notable empirically-based fieldwork on trackways was published in the first quarter of the 46 twentieth century (Curwen and Curwen 1923; Fox 1923). Bell (2020) argues that this work was 47 nipped in the bud by the publication of Alfred Watkins' (1925) Old Straight Track which promulgated 48 a wholly erroneous view of ancient routeways based on ley lines (Williamson and Bellamy 1983). 49 This served as a Upas tree, poisoning the ground for the study of ancient routeways for almost a 50 century. Instead pioneering prehistorians turned their attention from tracks to settlement 51 excavations. Not so in continental Europe where there has been a different and more productive 52 tradition of trackway research. In Denmark, Germany and the Netherlands there has been an 53 emphasis on alignments of prehistoric sites, mainly barrows as indicating prehistoric routes; many 54 are earlier Bronze Age, some clearly of Neolithic origin (Bakker 1976; 1991; Klassen 2014). In 55 Denmark there has been an emphasis on ancient routeways and a national inventory exists of some 56 2300 sites (Bang 2013). In so far as British prehistorians focused on routeways, their emphasis has 57 been on ridgeways which follow the axis of upland escarpments. Their prominence arises partly from 58 a twentieth-century role as long distance amenity paths. They were originally identified as ancient 59 because concentrations of prehistoric sites occurred on the ridges; however, it subsequently became 60 evident that prehistoric sites were often equally frequent in lowland and river valley situations 61 where they had been levelled by more intensive later cultivation (Taylor 1979). Two studies of the 62 most well-known ridgeway in Oxfordshire and Wiltshire have addressed the question of origins. At 63 Uffington, Oxfordshire the present ridgeway line cuts across a late Bronze Age linear earthwork and 64 there was no certain evidence of its prehistoric origins (Miles et al 2003). At Overton, Wiltshire the 65 present-day ridgeway overlies 'Celtic' fields and could be of post-Roman origin (Fowler 2000; 1999). 66 At Whitehorse Stones, Kent the ridgeway route, the North Downs / Pilgrims Way, appeared to be no 67 earlier than the Anglo-Saxon period (Booth et al 2011). Several other studies have also questioned 68 the prehistoric significance of the ridgeways including the Jurassic Way (Taylor 1979), the Icknield 69 Way (Harrison 2003), the North Downs Way (Turner 1980) and the South Downs Way (Bell 2020). 70 Whilst attention has been on the ridgeways there has been much less focus on multiple parallel

routeways at right angles to the ridge ways there has been much less focus on multiple parallel
 routeways at right angles to the ridges which link contrasting environmental and topographic
 zones; these we call 'cross topography routes'. Such routes have been mapped: in Kent by Everett
 (1986); beside the Lea Valley and elsewhere by Williamson (2008); crossing the Icknield Way by
 Harrison (2003); and in Sussex by Brandon (1974). These routes have generally been interpreted as

75 drove roads of the medieval period when seasonal animal movements are historically attested

76 (Everitt 1986)

77 In lowland Britain, particularly in riverine and coastal lowlands, earlier droveways of the later Bronze 78 and Iron Ages have been identified in association with extensive landscapes of co-axial fields (Yates 79 2007). These also run across the topography, often connecting the resources of higher ground, river 80 terrace and floodplain/ coastal wetland. The most extensively excavated example is Fengate where 81 one of a series of parallel droveways led to the late Bronze Age post alignment/ bridge at Flag Fen 82 (Pryor 2001). Coaxial field systems with associated trackways can be recognised in the present-day 83 landscapes of many parts of Britain; some appear to predate Roman roads and to have elements 84 that are of Roman or earlier origin (Williamson 2008; Rippon et al 2015). At Saltwood Tunnel, Kent 85 coaxial fields with a series of parallel trackways had their origins in the later Bronze Age and Iron Age 86 and here some axial trackways survived into the present-day landscape (Booth et al 2011). However, 87 the relationship between prehistoric cross topography routes, the droveways of coaxial field 88 systems, the medieval droves, surviving coaxial landscapes and the agricultural economies which 89 gave rise to these landscapes remains contentious and in need of further investigation (Oosthuzen 90 2013; Rippon et al 2015).

91

#### 92 1.3 Hollow ways

93 Hollow ways created by erosion along routeways often characterise steeper sections of the cross 94 topography routes. They have received little attention in terms of dating, partly because, as erosive 95 features, they have been considered undatable. The landscape significance and widespread 96 occurrence of hollow ways is increasingly apparent from LiDAR surveys which facilitate the mapping 97 of topographic features over large tracts of landscape (Crutchley and Crow 2010). On the South 98 Downs, Sussex a LiDAR survey in a largely wooded landscape has revealed extensive early field 99 systems with some trackways running through them north to south at right angles to the ridgeway 100 (Manley 2016). Some of the fields are clearly pre-Roman because they are cut across by the early 101 Roman road Stane Street. Other South Downs routes in the Brighton and Worthing area run up the 102 crest of spurs at right angles to the escarpment and these can be shown to be of at least Iron Age 103 origin (Bell 2020). In Sussex prominent hollow ways can be seen descending the escarpment and 104 running north of the escarpment into the Weald where they have been mapped and investigated by 105 Boardman (2013). Some are so deeply incised that they have created alternative lines of drainage 106 and sediment transport, thus highlighting the geomorphic as well as cultural significance of these 107 routes.

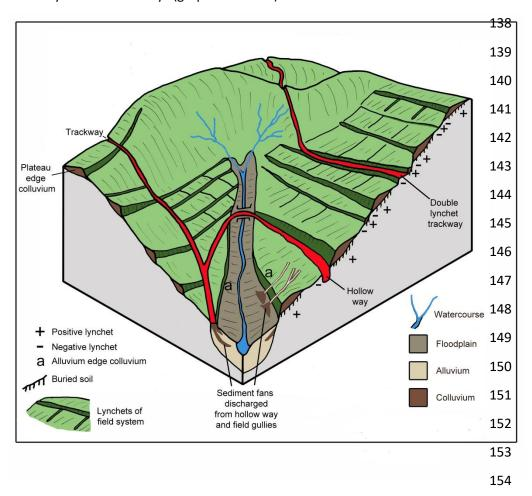
- 108 Hollow ways are also increasingly recognised in mainland Europe. In Denmark LiDAR has
- 109 documented pronounced hollow ways where routes marked by barrow alignments descend to river
- 110 crossing places, for instance at Kilen, Jutland (Bang 2013). On Zealand at Broskov multiple hollow
- 111 ways bounded by lynchetted fields converge on a stone road of the third century AD which crosses a
- river valley (Kunwald 1962; Nielsen 2010). Many hollow ways are undated and it is necessary to
- identify ways in which these key landscape features can, where they are associated with fields, be
- 114 given a more secure chronology.

#### 115 **2.1 Methods for investigating trackways in agricultural landscapes**

116 On slopes the boundaries of early fields are often marked by lynchets, the product of erosion within 117 fields (Bowen 1961; Figure 1). Processes causing soil disturbance on a slope will lead to downslope 118 movement, particularly in unvegetated arable landscapes. Sediment movement is the result of 119 gravity, the action of the plough, rainsplash and runoff during high rainfall events (Bell and 120 Boardman 1992). On the upslope edge of fields erosion occurs where, as soils thin, the plough cuts 121 into bedrock creating a more level bench, known as a negative lynchet. At the downslope edge of a 122 field soil eroded from the field accumulates to form a prominent level bench, the positive lynchet. 123 Positive lynchets are formed of colluvium, an unsorted heterogeneous sediment with scattered 124 stones and often artefacts including pottery. Trackways are often flanked by positive lynchets 125 upslope and negative lynchets downslope; these are double lynchet trackways. Bell (2020, 177-183) 126 provides a more detailed treatment of the range of relationships between fields and trackways, for 127 instance, some trackways run along earlier lynchet terraces and are clearly later. This paper is 128 concerned with a specific case, which field observation suggests is common, where a positive 129 lynchet runs for some distance (ie spanning several early fields) along the uphill side of a trackway. 130 The argument is that the trackways is likely to be contemporary with, or earlier than, the lynchet. 131 Field observation also shows that deeply incised hollow ways, whilst mainly produced by traffic and 132 runoff along their axis, are frequently composite features enhanced by colluvial lynchet 133 accumulations from fields on their uphill side (Figure 1). Such cases are readily identified in the field 134 by a more level bench interrupting the natural slope. This is often present where other traces of

135 former cultivation have been largely obliterated by later cultivation.

Figure 1. Isometric diagram showing some typical relationships between colluvial deposits, lynchets,trackways and hollow ways (graphic J. Foster).



155 Beyond individual fields colluvial deposits also accumulate in dry valleys where there is no running

156 water to remove sediment eroded from the adjacent slopes. Such deposits are particularly prevalent

157 on free-draining substrates such as chalk and limestone but stored sediment accumulations are also

158 found much more widely. They accumulate in situations where topographic factors create long term

boundaries to cultivation, such as flood plain edges (alluvium edge colluvium), and where the edge

of cultivation on a plateau adjoins steeper downslopes (plateau edge colluvium). All these contexts
 are relevant because they are equally amenable to the approach to dating proposed here.

# 162 **2.2 A multi-method approach to dating colluvium**

163 Field systems have often been dated by field walking to obtain pottery or other datable artefacts.

164 Experience shows, however, that surface collection often provides evidence only for the latest phase

- of cultivation, earlier phases being more deeply buried within colluvial sequences, and prehistoric
- sherds often surviving less well. There are well-documented cases where excavation and recording
- 167 of the position of large numbers of artefacts within a colluvial sequence, for instance within a
- 168 lynchet at Bishopstone, Sussex, has produced an apparently reliable chronology, with most pottery
- stratified in date sequence and apparently providing evidence of the period over which the
- 170 colluvium built up (Bell 1977, 1983; Allen 1992), as further demonstrated by least-squares
- mathematical analysis of artefact distributions in the Bishopstone lynchet (Allen 1982). However,
   there are uncertainties concerning the origin of the artefacts: some may also have been eroded from
- features and thus have been reworked; some sequences yield few, or no, artefacts; and some
- 174 investigators have even dismissed colluvium as a reworked deposit of little scientific interest.
- 175 Furthermore, recording sufficient artefacts to provide a reliable chronology is costly of time and

- 176 resources. We have overcome these problems by developing a more robust multi-method approach
- to dating colluvium, which, in appropriate circumstances, can also be used to date trackways
- bounded by lynchets, using optically stimulated luminescence (OSL), molluscs and uranium series
- 179 dating.
- 180 OSL dating is a well-developed methodology applied to Pleistocene and Holocene minerogenic
- 181 sediments (Duller 2008; Rhodes 2011). It relies on the exposure of mineral grains, chiefly quartz, to
- 182 light at the time of deposition. In dating colluvium the principal consideration is the compatibility of
- the datable event and timing of emplacement, since slope processes could limit exposure of
   minerals to sunlight between initial deposition and downhill reworking (Fuchs and Lang 2009). It is
- 185 possible to identify 'well-bleached' components within a sample by inter-grain analysis, but the
- presence of sand grains is a prerequisite for such measurements. There are few precedents in the UK
- 187 of dating trackways by OSL. One successful example has been at Sharpstone, Shropshire concerning
- 188 colluvial lenses interleaved with road metalling which demonstrated that the road, originally thought
- to be of Roman origin, originated at least as early as the Iron Age (Malim and Hayes 2011).
- 190 Land Mollusca are widely used to provide evidence of past environments (Evans 1972; Allen 2017).
- 191 They may also contribute evidence of dating if other studies, with robust chronologies, suggest
- dates at which certain taxa were introduced, or became extinct (Davies 2010). Inevitably there is
- 193 some risk of circular arguments here, extinctions and introductions may be local and dates are
- 194 subject to revision as more robust chronologies are developed (eg Walker 2018).
- 195 Direct uranium series dating (Ivanovich and Harmon 1992) of the mollusc shells themselves offers a 196 further approach to this problem. Uncertainties relating to reworking can be addressed to some 197 extent by factoring the condition of the shells and considering the overall molluscan sequence of 198 which they form part. More problematic is establishing whether, in the context in question, mollusc 199 shell can be considered a closed system for uranium series. In some cases researchers have 200 obtained dates which are comparable to those indicated by other sources of dating (Magnani et al 201 2007; McLaren and Rowe 1996; Hellstrom and Pickering 2015). The comparative nature of the case 202 study below is a contribution to the evaluation of this technique. Another potential dating method, 203 not applied here, is radiocarbon, although the problems of reworking mean that is only generally 204 applicable where discrete burning, or depositional contexts are stratigraphically related to colluvial 205 sediments or trackways, or when it is applied to specific mollusc taxa which have been shown not to 206 accumulate old carbon (Douka 2017). Each of the dating techniques involve uncertainties but the
- 207 multi-method approach adopted minimises these.

# 208 2.3 Theory and calculation

- 209 The overall theory is that field lynchet banks aligned on trackways as shown diagrammatically on 210 Figure 1 can be used to date them. The uncertainties inherent in the dating of reworked sediments 211 of colluvial derivation can be substantially reduced by using a range of appropriate dating methods 212 in a comparative way. Uranium series and OSL dates have been further refined by the application of 213 Bayesian statistical approach to the stratigraphic sequence of dates using BACONv2.3.3 run in R to 214 create an age depth model (Blaauw and Christen 2011). Weighted mean modelled dates are then 215 calculated for sample depth ranges and thus modelled dates established for sedimentary and 216 molluscan changes. Additionally, the comparative approach takes account of dating evidence 217 provided by artefacts, such as pottery, and biological evidence, in this case the regionally attested 218 introduction dates of molluscan taxa.
- 219

# 220 3. Case study from Lyminge, Kent

To test this approach we selected a case study of a cross-topographic hollow way, a class of early routeway which is widely represented in Britain and elsewhere. This class has particular cultural

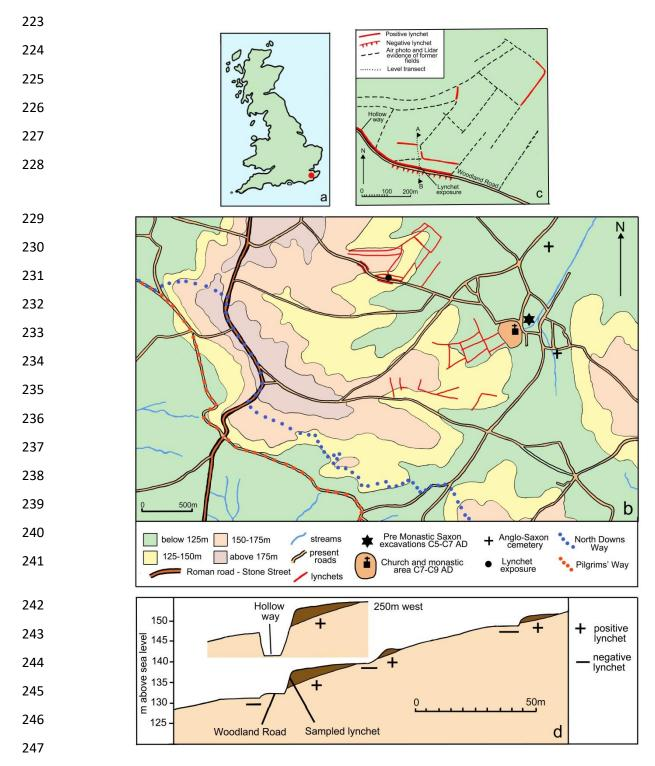


Figure 2. The Lyminge area, (a) Kent, UK showing (b and c) the relationship between routeways, early fields, the Chalk escarpment and archaeological features including (d) the lynchet sampled in section (graphic J. Foster).

251

significance because it connects contrasting environmental zones (Bell 2020) and has not previously
been reliably dated. The location was Lyminge, Kent (Figure 2), on the dip slope of the North Downs,

- a major Anglo-Saxon high status centre of the fifth to seventh centuries AD which was succeeded by
- a monastery in the seventh century AD (Thomas 2013, 2017; Thomas *et al* 2016). This site lies 3km

- east of the escarpment of the North Downs, along which runs the long distance footpath, the North
  Downs Way, for which some have claimed prehistoric origins (eg Ordnance Survey 1975). A parallel
  route, the Pilgrims Way here runs along the foot of the escarpment. Maslin (2017) has investigated
- the environmental history of the Lyminge landscape.

A routeway Woodland Road, deeply incised in places as a hollow way (Figure 3a) runs west from 260 261 Lyminge up to and crossing the Roman road Stone Street which connected Canterbury to the shore 262 fort at Lympne (Margary 1955), the continuation of the Woodland Road route then descends the 263 escarpment to the Weald. At Born Meadow, Woodland Road (UK NGR TR14854130), the collapse of 264 a retaining wall revealed a substantial flanking bank of colluvium 3m thick (Figure 3b). The hollow 265 way was incised c 1-1.5m into the chalk bedrock but at this particular spot the greater part of the 266 topographic feature was made up of a substantial lynchet bank along the routeway's uphill edge. On 267 the south edge the track was not incised at all, but the slope below was scarped away by a negative 268 lynchet. What 250m west is a deeply incised hollow way was, at this point, a double lynchet 269 trackway (Figure 1). By dating the lynchet we have a way of establishing the age of the routeway, 270 which must either be earlier than the fields which flank it, or contemporary. Subsequent to the 271 scientific dating reported here, on what turned out to be Phase 2 of the lynchet, further weathering 272 of the section revealed that the dated sequence was underlain to the east by a Phase 1 lynchet



Figure 3. (a) Woodland Road, Lyminge hollow way west of sampled section; (b) sampled lynchet
section showing position of OSL and mollusc samples, scale 30cm; (c) the Phase 1 lynchet to the right
of (b) (photos M. Bell).

293

- 294 capped by an earthworm-sorted buried soil (Figure 3c).
- 295 Field investigation showed that these lynchets were part of a more extensive field system which was
- 296 well preserved in places along the north side of Woodland Road (Figure 2b and c). A levelled profile
- 297 of the lynchets was made using a combination of dumpy level and differential GPS. This profile
- 298 shows the relationship between the lynchets and the sampled sequence, it also shows a sketch
- section where the routeway becomes a hollow way 250m west (Figure 2d). A key observation is that
- 300 the positive lynchet continues for up to 500m on the north side of Woodland Road from the double
- 301 lynchet trackway to the hollow way. From this it may be inferred that the field edge is a longstanding
- feature rather than the routeway being fitted around existing field boundaries. Elsewhere in the
- 303 surroundings traces of early fields have been largely levelled by cultivation and only survive as traces
- 304 mapped in Figure 2 b and c from air photographs and LiDAR.
- 305 The first dating method used artefacts. Five pieces of pottery were found in the Phase 1 lynchet
- 306 (Figure 3c). These have been examined by Keith Parfitt and colleagues from the Canterbury
- 307 Archaeological Trust, specialists in the pottery of the area. They identify three sherds, two from the
- 308 body of the early phase lynchet, as flint-tempered sherds of the Late Bronze Age or Iron Age, pre 50
- BC. Two of the sherds from the stone accumulation horizon on the surface of the Phase 1 lynchet are
- 310 grog-tempered sherds of late Iron Age 'Belgic' type c 50 BC to AD 80, with another Late Bronze Age
- or Iron Age sherd from the same horizon. The Phase 2 lynchet produced no datable artefacts apart
- 312 from flint flakes.
- The second dating method concerned two samples which were taken for analysis of optically stimulated luminescence (OSL). Sample 1 was from the base of the Phase 2 lynchet at 1.93m depth (Figure 3b). Sample 3 was from the middle of the Phase 2 lynchet at 1.18m depth. Dose rate (D<sub>r</sub>) values
- and an assessment of U disequilibrium were developed from *ex situ* Ge gamma spectrometry. Equiv-
- alent dose (D<sub>e</sub>) values were obtained from multi-grain aliquots of fine silt quartz. The results are out-
- 318 lined in Table 1; the achieved date is expressed in years before the date of analysis 2015. Details on
- 210 sampling laboratory proparation and mostyrements are in Appendix A. Mostyrement
- 319 sampling, laboratory preparation and measurements are in Appendix A. Measurement
- 320 Table 1 . Optically stimulated luminescence dates for Woodland Road, Lyminge

Field Code	Gloucestershire Lab Code	Depth (m)	<sup>226</sup> Ra/ <sup>238</sup> U	Mean D <sub>r</sub> (Gy.ka <sup>.1</sup> )	Mean D <sub>e</sub> (Gy)	Date (AD)	Modelled date range for depth in Bacon [incl. U- Series]
OSL 1	GL15049	1.93	1.52 ± 0.33	$1.34 \pm 0.06$	2.27 ± 0.09	320 ± 100	183-
							394AD
OSL 3	GL15050	1.18	$1.09 \pm 0.26$	$1.18 \pm 0.05$	$1.43 \pm 0.05$	810 ± 70	699-
032.3	GLISOSO						864AD

<sup>321</sup> 

- 322 diagnostics showed no significant feldspar contamination and no impact of signal sensitivity changes
- during the process of acquiring D<sub>e</sub> values. Signal analysis did not reveal any evidence of partial
- 324 bleaching, though such tests do not necessarily rule out this effect. The constancy of D<sub>r</sub> during burial
- for sample 1 may be influenced by potentially significant (>50%) Uranium disequilibrium, but the
- 326 impact on age is likely limited given the comparative contribution of U to mean D<sub>r</sub> and the relatively
- 327 short burial period.

328 The third analytical method using land molluscs is mainly concerned with the investigation of the 329 local environment, but also contributes indirectly to the question of dating. The sediments were 330 rich in land molluscs and a sequence of 12 samples was taken from 0-2.1m depth. Above this the 331 top of the colluvium was disturbed by trees and could not be sampled. It is unfortunate that no 332 mollusc samples were taken from the Phase 1 lynchet, because this was only later revealed following 333 further weathering of the section. The results of mollusc analysis are shown alongside the dating 334 evidence in Figure 4a. The detailed molluscan evidence relating to local environmental conditions is 335 outlined in Appendix B. In summary there are three Molluscan Assemblage Zones (MAZ). At the base 336 (MAZ 1) are remnants of a former woodland assemblage in the truncated palaeosol. In MAZ 2 this 337 was replaced by a more restricted fauna of open conditions, which, considering that the sediments 338 themselves indicate slope instability, suggests arable. However, the abundance of Vallonia 339 excentrica and its association with Pupilla muscorum suggests significant episodes of grassland and 340 arable. At the top in MAZ 3 these are accompanied by more shade-loving taxa which may relate in 341 part to the origins of the tree-covered bank along the trackway.

342 This mollusc sequence makes an indirect contribution to dating the sequence because three of the 343 species present represent later Holocene introductions to the British Isles, the introduction dates for 344 which are known with reasonable confidence from other sites in South East England (Davies 2010). 345 The earliest of these is *Monacha cantiana* (Figure 4c), first recorded at 1.8-1.9m, and a significant 346 presence in MAZ 2 and 3. This species has been regarded as a late Roman introduction although rare 347 until the Medieval period (Kerney 1970, 1999). The occurrence of a single example of Cornu 348 aspersum at 1.4-1.6m is also significant in terms of dating because this species was an early Roman 349 introduction to Britain (Kerney 1999). The third chronologically significant species is Candidula 350 intersecta (Figure 4b) with a single example at 1.4-1.6m and a more continuous presence in MAZ 3. 351 There are no certain examples of this species in the British Isles before the medieval period (Kerney 352 1999; Davies 2010; Walker 2018).

353

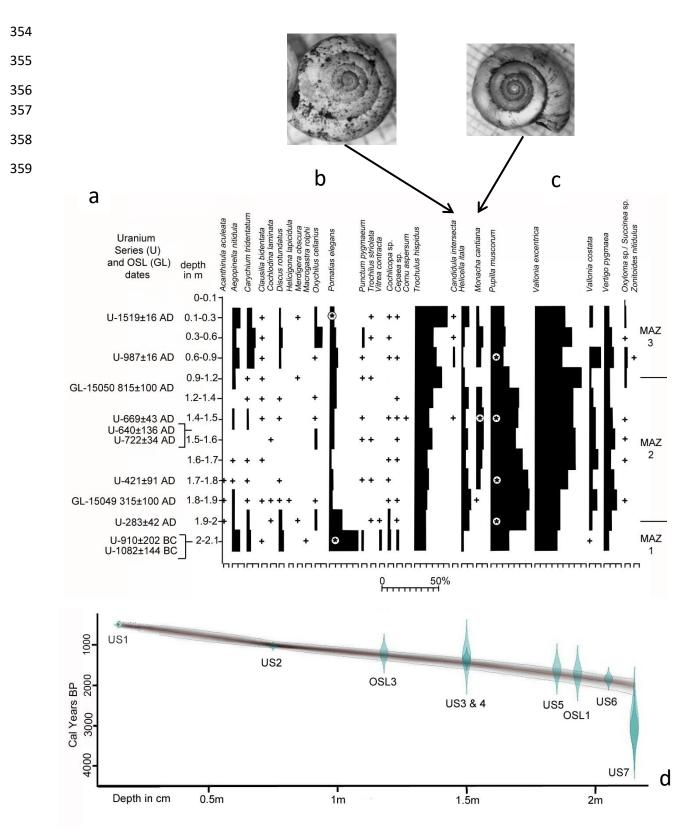


Figure 4. Lyminge, Woodland Road (a) mollusc diagram with the Uranium Series and OSL dates (before 2015) to left. Mollusca samples for U-Series are marked by circles and asterisks, (b) *Candidula intersecta* and (b) *Monacha cantiana*, (d) Graph of time / height showing the OSL and U-Series results.

364

US	Depth (m)	Mollusc species	Uncorrecte d U-Th Age (years)	U-Th isochron age (years)	MSWD	Prob- ability	Isochron initial ( <sup>234</sup> U/ <sup>238</sup> U)	Calendar Age BC/ AD	date range	Modelled weighted mean dat for depth
1	0-0.3	Pomatius elegans (6 samples)	536 ± 72 497 ± 151 556 ± 131 484 ± 105 505 ± 156 473 ± 68	496±16	0.07	1	1.347± 0.061	1519 ± 16 AD	1270 -	1389- 1519-AD
2	0.6-0.9	Pupilla muscorum (5 samples)	1027 ± 86 991 ± 73 971 ± 155 1050 ± 111 1040 ± 76	1028 ± 16	0.77	0.6	1.314 ± 0.053	987 ± 16 AD	845-1248 AD	920- 1126AD
3	1.4-1.6	Pupilla muscorum (6 samples)	$1371 \pm 46 \\ 1356 \pm 60 \\ 1259 \pm 37 \\ 1345 \pm 97 \\ 1397 \pm 36 \\ 1358 \pm 39$	1346 ± 43	1.3	0.25	1.324 ± 0.043	669 ± 43 AD	446-760 AD	551-670 AD
4	1.4-1.6	Monacha cantiana (2 samples)	1293 ± 134 1375 ± 136					722 ± 134 AD 640 ± 136 AD	446-760 AD	551- 670AD
5	1.8-1.9	Pupilla muscorum (7 samples)	$1539 \pm 49  1506 \pm 95  1661 \pm 102  1601 \pm 50  1581 \pm 65  1666 \pm 45  1494 \pm 100 $	1594±91	0.76	0.66	1.346 ± 0.056	421±91 AD		316- 396AD
6	1.9-2	Pupilla Muscorum (5 samples)	$1779 \pm 43$ $2134 \pm 83$ $1700 \pm 114$ $1844 \pm 122$ $1871 \pm 51$	1832 ± 42	2.3	0.032	1.34 ± 0.15	283 ± 42 AD	2-332AD	122- 222AD
7	2-2.1	Pomatius elegans (2 samples)	3097 ± 144 2925 ± 202					1082 ± 144 BC 910 ± 202 BC	938-1112BC	1061BC

365 Table 2. Uranium Series shell dates, Woodland Road Lynchet sequence

366

367 The fourth dating method was uranium series dating. Samples of molluscs were selected from 7 368 sample horizons (Figure 4a) as outlined in Table 2. Single taxa were used for each sample. Those selected were robust taxa providing sufficient material for dating without signs of erosion or 369 370 diagenesis. The shells were ultrasonically cleaned. A detailed description of the methodology and 371 results is presented in Appendix C. Between 2 and 7 shells of the same species were analysed from 372 each sample and, as Table 2 shows, a good level of reproducibility was achieved within a sample, 373 which is notable given the colluvial origins of the sediment in question. From the lowest horizon 374 (2.0-2.1m) Pomatius elegans was analysed and a modelled weighted mean date of 1061 BC was 375 obtained. This species tends to be residual in rendzina subsoils and this may provide some indication 376 of the date of the former woodland. There was a clear hiatus in the sequence above this basal 377 horizon which has been factored into the age depth model in Figure 4d. From the main body of the 378 lynchet the species selected was Pupilla muscorum and these provided a consistent sequence of 379 dates through the sediment sequence as Table 2 shows. The lowest of these from 1.9-2.0m provided 380 a modelled weighted mean date of 122-222 AD. The remainder of the *Pupilla* samples suggest 381 steady accumulation to the upper Pupilla sample dated with a modelled weighted mean date of 382 920-1126 AD. From the horizon between 1.4-1.6m 2 samples of Monacha cantiana produced a 383 modelled weighted mean date of 551-670 AD; the unmodelled dates are close to Pupilla dates from 384 the same sample (Table 2). The upper sample dated comprised 6 shells of *Pomatius elegans* which

- again produced consistent results with a modelled weighted mean date of 1389-1519 AD. This
- dispels previous concern that this taxa might represent residual reworked material from earlier
- 387 subsoil for which prehistoric dates had been obtained.

# 388 4. Discussion: Comparative chronologies

389 Taken individually each of the dating techniques employed in this case study could be open to 390 question. Artefacts found in colluvium may be reworked; samples dated by OSL may be from earlier 391 aggregates, or grains insufficiently exposed to light; mollusc species may have been introduced 392 earlier, or later, than the currently accepted dates; and uranium series may not represent a closed 393 system, or have involved reworked or intrusive samples. However, these techniques have not been 394 applied in isolation and together they provide a robust and consistent chronology for the colluvial 395 sequence. It is particularly notable that the OSL dates and U-series dates closely follow the same 396 time depth curve, demonstrating their consistency (Figure 4d). Even the lowest OSL sample, which 397 was noted as having potentially significant U disequilibrium, lies on a consistent line between the U-398 series dates above and below. Such a consistent set of results demonstrates the applicability of both 399 OSL and U-Series dating methods to colluvial sediment sequences.

400 This chronology suggests that an earlier woodland phase may have been cleared c 1000 BC. The 401 earliest phase of the lynchet (which has not been proved to lie on the edge of the road, but probably 402 did so) was established in the late Bronze Age or Early Iron Age following clearance and was followed 403 by a stabilisation soil of the late Iron Age. As noted there is no molluscan and other dating evidence, 404 apart from artefacts from the Phase 1 lynchet. The base of the Phase 2 lynchet is Romano-British as 405 both uranium series and OSL confirm. Also notable is that the lynchet accumulated without any 406 obvious interruption from Romano-British times into the early Saxon period and through into the 407 Medieval period. The occurrence of shade loving taxa in the molluscan sequence MAZ-3 suggests the 408 wooded bank along the trackway and lynchet was in existence from about 800 AD following the 409 upper OSL date. Given the significance of Lyminge as an early medieval administrative centre it is of 410 interest that this area, 1.5km west of the Anglo-Saxon settlement, was, from the scale and time 411 depth of slope instability, well-used arable with alternating pasture from the early Romano-British 412 period. This continued through the period of the Anglo-Saxon settlement and succeeding monastic 413 phase, and through the medieval period until at least a modelled weighted mean date of 1270-1568 414 AD. The colluvium lacked artefacts so the field may not have been manured and was perhaps 415 outfield subject to regular pastoral rotation as the molluscs seem to suggest. We should note that 416 this date is the top of the sampled sequence, not the top of the lynchet which was disturbed by trees 417 and not sampled.

# 418 **5. Conclusions**

419 Much has been written about prehistoric and early historic field systems. Less is understood about 420 the landscape-scale patterns created by trackways. The approach adopted here has been to 421 investigate trackways and fields in a connected way as equally significant parts of agricultural 422 landscapes. The working hypothesis, that the dates of routeways, such as hollow ways, can be 423 established by dating flanking lynchet banks, with which they are either contemporary or predate, 424 has been supported by the close correspondence between comparative dating techniques in the 425 case study. This trackway has been shown by a combination of Uranium Series, OSL and mollusc 426 analysis to be of at least Romano-British origin, significantly predating the major Anglo-Saxon centre 427 to which it leads founded in the fifth century AD. The pottery in the Phase 1 lynchet strongly 428 suggests earlier Late Bronze Age or Iron Age origins. It is of course possible that the route predated 429 the flanking fields. The continuity of cultivation implied by this sequence contributes to an emerging 430 picture of continuity of landscape organisation across the transition from Romano-British to 431 medieval which is apparent from research on field system organisation in other areas (Williamson 432 2008; Rippon et al 2015). Dating precision could have been refined by closer molluscan sampling and

- 433 U-Series dating and more OSL dates. Such an approach would be justified in future where key issues
- 434 of cultural continuity and change are under investigation, such as from Roman to early medieval.
- This study has indicated the early origins of a cross topographic route from downland to Weald. This
- 436 route is not straight with some bends and it is unclear to what extent this represents a major
- 437 communication axis; it may well be one of a series of routes whereby settlements in the Lyminge
- 438 area accessed Wealden resources and vice versa. The main significance of this study is in
- 439 demonstrating a means of dating past routeways.
- 440 A similar dating strategy could be applied to related contexts. Erosion of deeply incised hollow ways
- 441 will have produced significant volumes of sediment deposited, for instance in depositional fans, in
- sediment traps such as flood plain margins (Figure 1). Dating these sediments provides a potentially
- 443 more direct way of establishing when erosion of a hollow way occurred; this has yet to be tested.
- This multi-method approach is also applicable to colluvial sediments in other contexts such as field banks, unrelated to routes, and dry valley fills. Where the sediment involved is of field derivation,
- albeit in some cases transported by runoff down incised hollow ways (Boardman 2013), dating can
- 447 make a significant contribution to understanding the history of soil erosion which is central to
- 447 make a significant contribution to understanding the first448 evaluation of long-term soil sustainability.

#### 449 Acknowledgements

- 450 Steve and Jo Craig for permission to sample at Lyminge; Dr Gabor Thomas, director of the Lyminge
- 451 project; Dr Alex Knox for field assistance; Dr Chris Speed and Dr Tom Walker for laboratory
- 452 assistance. The original mollusc analysis was assisted by our Archaeological Science class of 2015.
- 453 Stimulating discussion with Dr John Boardman on soil erosion and hollow ways and advice from Dr
- 454 Duncan Garrow and Keith Parfitt are acknowledged as are helpful recommendations from reviewers455 and editors.
- 456 Funding: University of Reading, UK
- 457

# 458 References

- Allen, L. 1982 A study of the chronological development of the Bishopstone lynchet by least-squares
   analysis of the distribution of datable artefacts. *Sussex Archaeological Col.* 120, 207-209.
- Allen, M.J. 1992 Products of erosion and the prehistoric land-use of the Wessex Chalk. In: Bell, M.
- 462 and Boardman, J. (ed), *Past and Present Soil Erosion*. Oxford: Oxbow Monograph 22, 37-52.
- Allen, M.J. 2017 *Molluscs in Archaeology: Methods, approaches and applications.* Oxford: Oxbow.
   Anderson, R. 2005 An annotated list of the non-marine Mollusca of Britain and Ireland. *J. Conchology* 38(4), 341-353.
- 466 Bakker, J.A. 1976 On the possibility of reconstructing roads from the TRB period, *Berichten van de* 467 *Rijksdienst voor het Oudheidkundig Bodemonderzoek Jaargang* 26, 63-91.
- Bakker, J.A. 1991 Prehistoric long-distance roads in North-West Europe. In: Lichardus, J. (ed), *Die Kupferzeit als historische Epoche.* Bonn: R. Habelt, 502-28.
- Bang, J. 2013 The route to a history of the cultural landscape: a Danish record of prehistoric and historic roads, tracks and related structures. In: Bergerbrant, S. and Sabatini, S. (ed), *Counterpoint: Essays in archaeology and heritage studies in honour of Professor Kristian Kristiansen.*Oxford: BAR IS 2508, 703-15.
- 474 Bell, M. 1977 *Excavations at Bishopstone, Sussex Archaeological Col*, 115.
- Bell, M. 1983 Valley sediments as evidence of prehistoric land-use on the South Downs, *Proc. Pre- hist. Soc.* 49, 119-150.
- Bell, M. 2020 Making One's Way in the World: the footprints and trackways of prehistoric people.
  Oxford: Oxbow.
- 479 Bell, M. and Boardman, J. 1992 *Past and Present Soil Erosion*. Oxford: Oxbow Monograph 22.

- Bell, M. and Leary, J. 2020 Pathways to past ways: a positive approach to routeways and mobility.
   Antiquity.
- Blaauw, M. and Christen, J.A. 2011 Flexible palaeoclimatic age-depth models using an autoregressive
   gamma process. *Bayesian Anal.* 6.3, 457-474.
- Boardman, J. 2013 The hydrological role of 'sunken lanes' with respect to sediment mobilization and
   delivery to watercourses with particular reference to West Sussex, southern England, *J. Soils & Sediments* 13, 1636-1644.
- Booth, P., Champion, T., Foreman, S., Garwood, P., Glass, H., Munby, J. and Reynolds, A. 2011 On
   Track: The Archaeology of High Speed I Section I in Kent. Oxford: Oxford Wessex Archaeology.
- 489 Bowen, H.C. 1961 Ancient Fields. Wakefield: S.R. Publishers Ltd.
- 490 Brandon, P. 1974 *The Sussex Landscape*. London: Hodder and Stoughton.
- 491 Carter, S.P. 1990 The stratification and taphonomy of shells in calcareous soils: implications for land
  492 snail analysis in archaeology. *J. Archaeol. Sci.* 17, 495-507.
- 493 Crutchley, S. and Crow, P. 2010 *The Light Fantastic: using airborne LiDAR in archaeological survey.*494 Swindon: English Heritage.
- 495 Cummings, V. and Johnston, R. 2007 *Prehistoric Journeys.* Oxford: Oxbow.
- 496 Curwen, E. and Curwen, E.C. 1923 Sussex lynchets and their associated field ways, *Sussex Archaeol.* 497 *Coll.* 64, 1-65.
- Davies, P. 2010 Land and Freshwater molluscs. In: O'Connor, T. and Sykes, N. (ed), *Extinctions and Invasions: A social history of British fauna*. Oxford: Windgather Press, 175-89.
- Douka, K. 2017 Radiocarbon dating of marine and terrestrial shell. In: Allen, M.J. (ed), *Molluscs in* Archaeology: Methods, approaches and applications. Oxford: Oxbow, 381-399.
- 502 Duller, G.A.T. 2008 *Luminescence Dating*. Swindon: English Heritage.
- 503 Evans, J. 1972 Land Snails in Archaeology. London: Seminar Press.
- Everitt, A. 1986 Continuity and Colonization: the evaluation of Kentish settlement. Leicester: Leices ter University Press.
- Fowler, P.J. 1998 Moving through the landscape. In Everson, P. and Williamson, T (ed) *The Archaeol- ogy of landscape: studies presented to Christopher Taylor*. Manchester: Manchester University
   Press, 25-41.
- Fowler, P. 2000 Landscape Plotted and Pieced: landscape history and local archaeology in Fyfield and
   Overton, Wiltshire. London: The Society of Antiquaries.
- 511 Fox, C. 1923 *The Archaeology of the Cambridge Region*. Cambridge: Cambridge University Press.
- Fuchs, M. and Lang, A. 2009 Luminescence dating of hillslope deposits a review, *Geomorphology* 109, 17-26.
- 514 Harrison, S. 2003 The Icknield Way: some queries, *Archaeol. J.* 160, 1-22.
- Hellstrom, J. and Pickering, R. 2015 Recent advances and future prospects of the U-Th and U-Pb
  chronometers applicable to archaeology, *J. Archaeol. Sci.* 56, 32-40.
- 517 Hindle, B.P. 1993 *Roads, Tracks and their Interpretation*. London: Batsford.
- 518 Ingold, T. 2011 *Being Alive: essays on movement, knowledge and description.* Abingdon: Routledge.
- Ivanovich, M. and Harmon, R. S. (Eds.) (1992) Uranium Series Disequilibrium Applications to Enviro mental Problems, Oxford: Oxford University Press.
- Kerney, M.P. 1970 The British distribution of *Monacha cantiana* (Montagu) and *Monacha cartusiana* (Muller). *J. Conchology, London*, 27, 145-148.
- Kerney, M.P. 1999 Atlas of Land and Freshwater Molluscs of Britain and Ireland. Colchester: Harley
   Books.
- Klassen, L. 2014 Along the Road: Aspects of causewayed enclosures in South Scandinavia and be yond. Aarhus: Aarhus University Press.
- 527 Kunwald, G. 1962 Broskovvejene, *Nationalmuseets arbejdsmark* 149-67.
- Laland, K.N. and O'Brien, M.J. 2010 Niche construction theory and archaeology, *J Archaeol. Method & Theory* 17, 303-22.
- 530 Leary, J. 2014 Past Mobilities. Farnham: Ashgate.

- 531 Leary, J. and Kador, T. 2016 *Moving on in Neolithic Studies*. Oxford: Oxbow.
- 532 MacFarlane, R. 2012 *The Old Ways: a journey on foot.* London: Penguin.
- Magnani, G., Bartolomei, P., Cavulli, F., Esposito, M., Marino, E.C., Neri, M., Rizzo, A., Scaruffi, S. and
   Tosi, M. 2007 U-series and radiocarbon dates on mollusc shells from the uppermost layer of
   the archaeological site of KHB-1, *J. of Archaeol. Sci.* 34, 749-55.
- Malim, T. and Hayes, L. 2010 An engineered Iron Age road, associated Roman use (Margary Route
  64) and Bronze Age activity recorded at Sharpstone Hill, 2009, *Trans. Shropshire Arch. and Hist. Soc.* 85, 7-80.
- 539 Manley, J. (ed) 2016 Secrets of the High Woods: revealing hidden landscapes. Midhurst: South
  540 Downs National Park Authority.
- 541 Margary, I.D. 1955 *Roman Roads in Britain*. London: Phoenix House.
- 542 Maslin, S. 2017 The Landscape and Ecology of the Anglo-Saxon Conversion: a multiproxy
  543 environmental and geoarchaeological contextualisation of the high-status settlement at
  544 Lyminge, Kent. Unpublished PhD thesis, University of Reading.
- 545 McLaren, S.J. and Rowe, P.J. 1996 The reliability of U-series mollusc dating from the western Medi-546 terranean Basin, *Quaternary Sci. Rev.* 15, 709-17.
- 547 Miles, D., Palmer, S., Lock, G., Gosden, C. and Cromarty, A.M. 2003 Uffington White Horse and its
   548 Landscape. Oxford: Oxford Archaeology.
- 549 Nielsen, V. 2010 Oldtidsagre i Danmark: Sjælland, Møn og Lolland-Falster. Moesgård: Jysk
  550 Arkæologisk Selskab.
- Oldling-Smee, F.J., Laland, K.N. and Feldman, M.W. 2003 Niche construction, *American Naturalist* 147, 641-8.
- 553 Ordnance Survey 1975 *Map of Southern Britain in The Iron Age.* Southampton: Ordnance Survey.
- Oosthuizen, S. 2013 *Tradition and transformation in Anglo-Saxon England: archaeology, common rights and landscape*. London: Bloomsbury Academic.
- Preston, P.R. and Schorle, K. 2013 *Mobility and Change in Prehistory and Classical Antiquity*. Oxford:
   BAR IS 2534.
- Pryor, F 2001 *The Flag Fen Basin: archaeology and environment of a Fenland landscape*. Swindon:
   English Heritage.
- 560 Rhodes, E.J. 2011 Optically Stimulated Luminescence dating of sediments over the past 200,000
  561 years, Annual Rev. Earth & Planetary Sci. 39, 461-88.
- 562 Rippon, S., Smart, C. and Pears, B. 2015 *The Fields of Britannia*. Oxford: Oxford University Press.
- Snead, J.E., Erickson, C.L. and Darling, J.A. 2009 Landscapes of Movement: Trails, paths and roads in
   anthropological perspective. Philadelphia: University of Pennsylvania.
- 565 Taylor, C. 1979 *Roads and Tracks of Britain*. London: Dent.
- Thomas, G. 2013 Life before the Minster: the social dynamics of monastic foundation at Anglo-Saxon
  Lyminge, *Antiq. J.* 93, 109-45.
- 568 Thomas, G, McDonnell, G, Merkel, J, and Marshall P 2016, 'Technology, ritual and Anglo-Saxon agri-569 culture: the biography of a plough coulter from Lyminge, Kent', *Antiquity* 90 (351), 742-58.
- Thomas, G 2017, 'Monasteries and places of power in pre-Viking England: trajectories, relationships
   and interactions', in Thomas, G and Knox, A (eds) 2017, *Early Medieval Monasticism in the North Sea Zone: Recent Research & New Perspectives*, Anglo-Saxon Studies in Archaeology and
   History 20. Oxford: Oxford University School of Archaeology, 97-116.
- 574 Tilley, C. 1994 A Phenomenology of Landscape. Oxford: Berg.
- 575 Turner, D.J. 1980 The North Downs trackway, *Surrey Archaeol. Coll.* 72, 1-13.
- Walker, T. 2018 *The Gwithian Landscape: Molluscs and archaeology in Cornish sand dunes.* Oxford:
   Archaeopress.
- 578 Watkins, A. 1925 (2014 edition) *The Old Straight Track*. London: Head of Zeus.
- Williamson, T. 2008 Co-axial landscapes: time and typography. In: Rainbird, P. (ed), *Monuments in the Landscape*. Stroud: Tempus, 123-35.
- 581 Williamson, T. and Bellamy, L. 1983 *Ley Lines in Question*. Tadworth: World's Work.

- Yates, D.T. 2007 Land, Power and Prestige: Bronze Age field systems in Southern England. Oxford:
  Oxbow.
- 584

#### 585 Figures

- 586 Figure 1. Isometric diagram showing some typical relationships between colluvial deposits, lynchets, 587 trackways and hollow ways (graphic J. Foster).
- 588
- 589 Figure 2. The Lyminge area, (a) Kent, UK showing (b and c) the relationship between routeways, ear-590 ly fields, the Chalk escarpment and archaeological features including (d) the lynchet sampled in sec-591 tion (graphic J. Foster).
- 592 Figure 3. (a) Woodland Road, Lyminge hollow way west of sampled section; (b) sampled lynchet sec-593 tion showing position of OSL and mollusc samples, scale 30cm; (c) the Phase 1 lynchet to the right of 594 (b) (photos M. Bell).
- 595 Figure 4. Lyminge, Woodland Road, (a) mollusc diagram with the Uranium Series and OSL dates (be-
- 596 fore 2015) to left (modelled dates for the same horizons are in Table 2). Mollusca samples for U-
- 597 Series are marked by circles and asterisks, (b) *Candidula intersecta* and (c) *Monacha cantiana (d)*
- 598 Graph of time depth showing the OSL and U-Series results (graphic J. Foster, S. Black).
- 599 Tables
- Table 1 . Optically stimulated luminescence dates for Woodland Road, Lyminge, see Appendix A fordetails (by Philip Toms).
- Table 2 Uranium Series shell dates, Woodland Road Lynchet sequence, see Appendix C for details (byStuart Black).
- 604

# 605 Supplementary material

- 606 Appendix A. Optically Stimulated luminescence (OSL) dating by Philip Toms
- 607 Appendix B. Molluscan sequence from Woodland Road, Lyminge by Martin Bell and Simon Maslin
- 608 Appendix C. Uranium Series dating methodology by Stuart Black.
- 609
  610
  611
  612
  613
  614
  615
  616
  617
  618
- 619

#### 620 Supplementary Material

#### 621 Appendix A. Optically Stimulated Luminescence (OSL) dating by Phillip Toms

622 Owing to the optical sensitivity of the time-dependent signal, OSL samples were extracted from

623 sections using opaque tubing. To preclude optical erosion of the datable signal prior to

624 measurement, all samples were opened and prepared under controlled laboratory illumination

625 provided by Encapsulite RB-10 (red) filters.

626 Samples were flocculated and then subjected to acid and alkaline digestion (10% HCl, 15% H<sub>2</sub>O<sub>2</sub>) to

attain removal of carbonate and organic components respectively. Fine silt sized quartz, along with

628 other mineral grains of varying density and size, was extracted by sedimentation in acetone (<15  $\mu$ m

in 2 min 20 s, >5 μm in 21 mins at 20°C). Feldspars and amorphous silica were then removed from
 this fraction through acid digestion (35% H<sub>2</sub>SiF<sub>6</sub> for 2 weeks, Jackson *et al.*, 1976; Berger *et al.*, 1980).

- Following addition of 10% HCl to remove acid soluble fluorides, grains degraded to <5 µm as a result</li>
- 632 of acid treatment were removed by acetone sedimentation.
- 633 Calibration of the OSL signal to generate Equivalent Dose (D<sub>e</sub>) values drew on the Single-Aliquot

Regenerative-Dose protocol (Murray and Wintle, 2000; 2003) applied to 12 standard 10 mm, 1.5 mg

multi-grain aliquots of 5-15 μm quartz. Appropriate preheat temperatures were evaluated through

Dose Recovery tests. Sensitivity correction was monitored through replicate measurements of low

and high regenerative-doses. The significance of any feldspar contamination was quantified using

post-IR OSL tests (Duller 2003). The occurrence of partial bleaching was assessed through signal
 analysis (Bailey *et al.* 2003). The fine silt nature of the deposits precluded inter-grain D<sub>e</sub> distribution

analysis (Olley *et al.*, 2004). Mean D<sub>e</sub> values were estimated using the Central Age Model (Galbraith

- 641 et al. 1999).
- Dose rate (D<sub>r</sub>) values are based on *ex situ* Ge gamma spectrometry, Adamiec and Aitken's (1998)
- 643 conversion factors, attenuation of present moisture content (Zimmerman 1971), current overburden
- and a geomagnetic latitude of 51°N (Prescott and Hutton 1994). The degree of U-Series
- 645 disequilibrium was assessed by <sup>226</sup>Ra /<sup>238</sup>U (Olley *et al.*, 1996).
- Age estimates are defined by the quotient of D<sub>e</sub> and D<sub>r</sub> values and are expressed relative to the year
- of sampling. Uncertainties in age are quoted at 1σ confidence, are based on analytical errors and
- 648 reflect combined systematic and experimental variability.
- 649

# 650 References

- Adamiec, G. and Aitken, M.J. 1998 Dose-rate conversion factors: new data. *Ancient TL*, 16, 37-50.
- Bailey, R.M., Singarayer, J.S., Ward, S. and Stokes, S. 2003 Identification of partial resetting using D<sub>e</sub>
   as a function of illumination time. *Radiat. Meas.*, 37, 511-518.
- 654 Berger, G.W., Mulhern, P.J. and Huntley, D.J. 1980. Isolation of silt-sized quartz from sediments. *An-*655 *cient TL*, 11, 147-152.
- Duller, G.A.T 2003 Distinguishing quartz and feldspar in single grain luminescence measurements.
   *Radiat. Meas.*, 37, 161-165.
- Galbraith, R. F., Roberts, R. G., Laslett, G. M., Yoshida, H. and Olley, J. M. 1999 Optical dating of single and multiple grains of quartz from Jinmium rock shelter (northern Australia): Part I, Experimental design and statistical models. *Archaeometry*, 41, 339-364.
- Jackson, M.L., Sayin, M. and Clayton, R.N. 1976. Hexafluorosilicic acid regent modification for quartz
   isolation. *Soil Sci. Soc. of America J.*, 40, 958-960.
- 663 Murray, A.S. and Wintle, A.G. 2000 Luminescence dating of quartz using an improved single-aliquot 664 regenerative-dose protocol. *Radit. Meas.*, 32, 57-73.

- 665 Murray, A.S. and Wintle, A.G. 2003 The single aliquot regenerative dose protocol: potential for im-666 provements in reliability. *Radiat. Meas.*, 37, 377-381.
- 667 Olley, J.M., Murray, A.S. and Roberts, R.G. 1996 The effects of disequilibria in the Uranium and Tho-668 rium decay chains on burial dose rates in fluvial sediments. *Quaternary Sci. Rev.*, 15, 751-760.
- 669 Olley, J.M., Pietsch, T. and Roberts, R.G. 2004 Optical dating of Holocene sediments from a variety of 670 geomorphic settings using single grains of quartz. *Geomorphology*, 60, 337-358.
- Prescott, J.R. and Hutton, J.T. 1994 Cosmic ray contributions to dose rates for luminescence and ESR
   dating: large depths and long-term time variations. *Radiat. Meas.*, 23, 497-500.
- Zimmerman, D. W. 1971 Thermoluminescent dating using fine grains from pottery. *Archaeometry*,13, 29-52.

675

#### 676 Appendix B Molluscan sequence from Woodland Road Lyminge by Martin Bell and Simon Maslin

The mollusc samples, mostly 2kg, were processed using standard procedures (Evans 1972) and
hydrogen peroxide to disaggregate clods. The nomenclature follows Anderson (2005). The results

are shown in Figure 4a. Three molluscan assemblage zones may be identified: -

680 MAZ-1 base 2.0—2.1m *Pomatius elegans* peaks at 25% at the base and then reduces as do the less

abundant Aegopinella nitidula, Carychium tridentatum and Discus rotundatus. These are

682 accompanied by the significant presence of *Vallonia costata*, *Pupilla muscorum* and *Trochulus* 

- 683 *hispidus,* which subsequently increase upwards.
- MAZ-2 1.20-2.0m High numbers of shells but a more restricted range of species dominated by
   *Vallonia excentrica, Pupilla muscorum* and *Trochulus hispidus,* with the consistent significant
   presence of *Vertigo pygmaea, Helicella itala, Monacha cantiana, Vallonia costata* and *Pomatius elegans.*
- MAZ-3 0-1.2m Dominated by the same three predominant species as the underlying MAZ but as
   part of a more diverse assemblage in which 12 species have significant presence.
- Mollusc numbers were remarkably high for a mainly colluvial sequence, around 300 at the bottom
  (MAZ-1) and top (MAZ-3) and 400-600 for the middle part of the sequence (MAZ-2).

692 As regards the interpretation of this sequence the predominance in the basal unit of *Pomatius* 

- 693 *elegans* can be attributed to well-attested over-represention in the stone accumulation horizon at 694 the base of rendzina soils on account of the fact that the robust shell of this species is more resistant
- to erosion, so that it is often older than some of the other shells with which it is found in subsoils
- 696 (Carter 1990). Other species, however, which are less resistant to erosion such as *Aegopinella*
- 697 nitidula, Carychium tridentatum, Discus rotundatus, Oxychilus cellarius and Punctum pygmaeum are
- also present in this basal zone and are generally found in shaded woodland environments, so the
- 699 sequence clearly attests to an earlier woodland phase (Evans 1972). These taxa decline upwards
- within the basal soil and those indicative of open country increase. We may infer from this that a
- formally wooded or scrubby landscape had become open, probably grassland, by the time of the
   truncated palaeosol where the main taxa are *Vallonia excentrica*, *Pupilla muscorum* and *Trochulus*
- 703 *hispidus*. These three species characterise the central part of the sequence (MAZ-2) with its more
- restricted range of species, large numbers of molluscs and as the sediments themselves
- demonstrate, slope instability resulting in colluviation. Although the three predominant species are
- typical of colluvium, the abundance of *Vallonia excentrica*, which Evans (1993) has suggested
- 707 indicates close-grazed grassland, and the significant presence of Pupilla muscorum, Vertigo
- 708 pygmaea, Helicella itala and Monacha cantiana also point to grassland. This must be reconciled,
- however with the slope instability attested by the sediment accumulation. Two possible
- 710 explanations suggest themselves, firstly, that we are dealing with an arable environment with
- 711 frequent rotations to reasonably well established pasture. Secondly that the grassland component

- could reflect the local environment of the lynchet itself. The occurrence of *Monacha cantiana* is of
- particular note in this regard. Kerney (1999) describes its occurrence on waste ground, typical of
- roadsides which is exactly the context here. For grassland to be maintained on the lynchet it must
- have been grazed, suggesting that both explanations are to some extent involved. The latter part of
- 716 MAZ-2 may be correlated with the mid- Saxon activity during the period of monastic settlement at
- nearby Lyminge during which zooarchaeological data demonstrate a pronounced and intense
   economic shift to sheep-goat husbandry (Knapp 2017) which corresponds to the molluscan grazing
- 719 indicators. A multi-proxy palaeoenvironmental investigation of the stream sequence directly
- adjacent to the Lyminge settlement also points to an open managed landscape throughout the
- second half of the first millennium AD (Maslin 2018).
- In the upper part of the sequence the proportions of the previously predominant species declineand are accompanied by a return of species indicative of shaded woodland conditions. Three
- explanations suggest themselves. Firstly, that as soils upslope thinned a greater proportion of shells
- from the earlier subsoil with woodland taxa were eroded. This is disproved by the uranium series
- dates which showed that the *Pomatius elegans* shells had a modelled weighted mean date of 1270-
- 1568 AD. Furthermore, they were accompanied by other shade-loving species less resistant to
- rosion. Secondly, it may reflect the colonisation of woodland across the former fields, and there is
- historical evidence for the development of woodland in the wider area to the north (Maslin 2017).
- 730 Deciduous woodland is currently present in the area now known as West Wood and recorded as far
- back as a charter of AD 786 as an extensive region called Buckholt (Beech wood ) (Canterbury Christ
   Church S125: Brooks and Kelly 2013). However, the predominant species are still open country and
- 733 we must remember that this is not the top of the lynchet but the limit of sampling and colluviation
- continued after 1270-1568AD. The third and more economical explanation is that the shade-loving
- taxa in MAZ-3 represent the development of a woodland strip along the lynchet and the side of the
- 736 trackway which remains in places today.
- The occurrence of *Oxyloma / Succinea* and a single *Zonitoides nitidus* in MAZ-2 and -3 suggests wet
- patches, maybe a nearby pond or spring seep, an explanation which is strengthened by the collapse
- of the wall after heavy rain which originally revealed the section in question.

# 740 References

- Anderson, R. 2005 An annotated list of the non-marine Mollusca of Britain and Ireland. J.
   *Conchology* 38(4), 341-353.
- 743 Brooks, N. and Kelly, S.E. 2013 *Charters of Christ Church Canterbury*. Oxford: Oxford University Press.
- Carter, S. 1990 The stratification and taphonomy of shells in calcareous soils: implications for land
   snail analysis in archaeology, *J. Archaeol. Sci.* 17, 495-507.
- Davies, P. 2010 Land and Freshwater molluscs. In: O'Connor, T. and Sykes, N. (ed), *Extinctions and Invasions: A social history of British fauna*. Oxford: Windgather Press, 175-89.
- 748 Evans, J.G. 1972 Land Snails and Archaeology. London: Seminar Press.
- Evans, J.G. 1993 The influence of human communities on the English chalklands from the Mesolithic
   to the Iron Age: the molluscan evidence. In Chambers, F.M. (ed) *Climate change and human impact on the landscape.* London: Chapman and Hall, 147-56.
- Kerney, M. 1999 Atlas of the Land and Freshwater Molluscs of Britain and Ireland. Colchester: Harley
   Books.
- Knapp, Z. 2017 Changing tastes: farming, feasting and fasting at Lyminge. In Thomas, G., Knox, A.
  and Hamerow, H. (eds) *Early Medieval Monasticism in the North Sea Zone*. Anglo-Saxon
  Studies in Archaeology and History 20. Oxford: Oxbow Books, 135-148.
- Maslin, S. 2017 The Landscape and Ecology of the Anglo-Saxon Conversion: a multiproxy
   environmental and geoarchaeological contextualisation of the high-status settlement at
   Lyminge, Kent. Unpublished PhD University of Reading.

- Maslin, S. 2018 Anglo-Saxon economy and ecology by a downland stream: a waterlogged sequence
   from the Anglo-Saxon royal settlement at Lyminge, Kent. *Environ. Archaeol.* 23.2, 137-151.
- 764 Appendix C Uranium-Series dating Methodology by Stuart Black
- 765 Methodological approach: Gamma spectrometry

766 U-Series dating by gamma spectrometry has been reported previously by Yokoyama and Nguyen 767 (1981), Barton and Stringer (1997), Berzero et al. (1997), Simpson and Grun (1998) and Schwarcz et 768 al (1998). This study was carried out at The University of Reading for 230Th, 238U, 234U, 235U, 769 226Ra, 210Pb and 228Ra measured directly by g-spectrometry using the peaks identified in Table C 770 on the assumption that the short-lived daughters will be in equilibrium with their parent isotopes. 771 However, diffusion loss of the intermediate daughter 222Rn (between 226Ra and 214Pb) from fine-772 grained material can affect 214Pb activities; to overcome this all samples were sealed in airtight 773 plastic bags. Samples were counted on a Harwell Instruments, Broad Energy, BE5030 high purity 774 germanium coaxial photon detector. This detector has an ultra-low background set up (detector and 775 cryostat) with a 0.5mm thick carbon-epoxy window and remote detector chamber. Detector specifi-776 cations were FWHM @ 5.9 keV = 0.45 keV, FWHM @ 1.3 MeV = < 1.2 keV. To keep self-absorption 777 differences negligible, standard samples were used to calibrate the detectors using a carbonate rock 778 standard. A secondary standard was also made in the form of a disc (80 mm diameter) from the 779 same material to which the detector had been calibrated previously.

The (230Th/238U) activity ratio was determined from the activities at the 67.7 keV and 63.3 keV gray peaks. In addition, the activity of the (226Ra(214Pb)/230Th), using the 295, 352 and 67.7 keV g rays, and the (226Ra (214Bi)/ 238U (234mPa)) ratios using the 609 and 1764 keV g -rays for 214Bi and 1001 keV g -ray for 234mPa were also determined.

Samples were counted for approximately 2-10 days each in order to reduce the uncertainties by ac cumulating a large number of counts in each analyte peak. Most analyte peaks were > 10,000 net

- counts (i.e. < 1% uncertainty). External reproducibility was checked using international standards.
- 787 Mass Spectrometry

788 Small sub-samples (100-500 mg) were also taken from the carbonates for destructive analysis for 789 determination of the 234U/238U, 235U/238U and 230Th/232Th ratios. These were undertaken us-790 ing a Thermo-fisher iCAPQ Inductively Coupled Plasma Mass Spectrometer. The mass ratio of the 791 234/238 is low (< 1%) and 230/232 very low (<0.1%) but the counts were increased by running the 792 mass spectrometer in isotope ratio mode using 10 replicate analyses, an increased dwell time (100 793 ms) together with an average of 45 passes per replicate sample for 234/238 and increased replicates 794 for 230/232. This brought the uncertainty of the ratios to within a tolerable level (< 1.5% for 234/238 795 and <2% for 230/232). External reproducibility was checked using international standards (NIST SRM 796 3164) and by monitoring the (235/238) ratios in the samples to be within the naturally abundant 797 ratio (137.5). Uranium, thorium, barium and a range of trace elements were also determined via 798 mass spectrometry using the same instrument.

799 Quality Assurance

Accuracy of the gamma spectrometry data was assessed in several ways: i) by running several bone samples that were known to be older than 75,2000 years (Pleistocene mammoth teeth from the

Kennet Valley, U.K). These showed 230Th = 226Ra = 210Pb within uncertainty (mean +/- 0.98%); (ii)

- 803 by running several NIST (SRM) international reference materials, NIST SRM 4356, 3159, 3164, which 804 were within 0.64-0.98 % specific activities for all nuclides peaks.
- 805 Determination of 232Th by mass spectrometry is very accurate (< 0.1% uncertainty). However, de-

806 termination of the 230/232 mass ratio using a single collector instrument poses problems of detect-

- 807 ing enough of the low mass abundance 230 and long count times can lead to instrumental drift.
- 808 Samples were analysed on the mass spectrometer and on the gamma detector such that a compari-
- 809 son of the calculated 230Th concentrations could be compared. There was a clear linear correlation 810 between the two independent sets of data indicating that the mass spectrometry data was indeed
- 811 accurate and that little mass drift was occurring during analysis.
- 812 Age determination U-Th
- 813 The U-Th ages determined using the equations above for samples with 232Th (detrital) concentra-
- 814 tions lower than 25 mg/kg. Isochrons were also constructed for some samples to check the integrity
- 815 of the ages. Sub-samples of the same age from the same sample will show variations in 238U/232Th
- 816 or 234U/232Th but the 230Th/232Th will only vary as a function of time and therefore plots of
- 817 238U/232Th versus 230Th/232Th will produce linear correlations which can be used to determine
- 818 the age. ISOPLOT (v. 4.15) was used to construct 3D isochrones. Correlated errors were reduced by
- 819 calculating isochron ages in ISOPLOT v4.15 (Ludwig, 2008).
- 820 References

821 Ivanovich, M. and Harmon, R. S. (Eds.) 1992 Uranium Series Disequilibrium Applications to Environ-822 mental Problems, Oxford: Oxford University Press.

823 Ludwig, K. R. 2008 Isoplot User's Manual. Berkeley Geochronology Cen

Radionuclide	Energy	?!?	Efficiency*	Interfering	Interfering	Interfering
	(keV)	intensity (%)	(%)	?	Energy (keV)	Intensity (%
<sup>238</sup> U-Series						
<sup>234</sup> Th	63.3	3.81	45	-		-
<sup>234m</sup> Pa	1001.0	0.82	9	-		-
<sup>234</sup> U	53.2	0.119	38	<sup>214</sup> Pb	53.2	1.10
<sup>234</sup> U	120.9	0.041	22	<sup>223</sup> Ra	122.2	0.054
<sup>230</sup> Th	67.7	0.376	55	-		-
<sup>226</sup> Ra	186.1	3.28	19	<sup>235</sup> U	185.7	2.4
<sup>214</sup> Pb	53.2	1.10	38	<sup>234</sup> U	53.2	0.119
<sup>214</sup> Pb	241.9	7.46	17	<sup>234</sup> Ra	240.8	3.9
<sup>214</sup> Pb	295.1	19.2	16	-		-
<sup>214</sup> Pb	351.9	37.1	15	-		-

<sup>214</sup> Bi	609.3	46.	1	13	-			-
<sup>214</sup> Bi	1120.2	15.	0	7	-			-
<sup>214</sup> Bi	1764.5	15.	9	5	-			-
<sup>210</sup> Pb	46.5	4.0	5	31	-			-
<sup>235</sup> U-Series								
<sup>235</sup> U	163.3	0.2	1	20	-			-
<sup>235</sup> U	185.5	2.4	0	19	<sup>226</sup> Ra	1	186.1	3.28
<sup>235</sup> U	205.3	0.2	1	18	-			-
<sup>232</sup> Th-Series								
<sup>228</sup> Ac	911.1	28.	0	10	-			-
<sup>224</sup> Ra	240.8	3.9	)	17	<sup>214</sup> Pb	2	241.9	7.46
<sup>212</sup> Pb	238.6	43.	6	17	-			-
<sup>212</sup> Pb	727.3	6.6	5	11				
<sup>208</sup> TI	583	86.	0	12	-			
26 (Fisher 27 analysed	ultra-pure I bone fragr 9.8485 x 10 <sup>-1</sup>	Dination of N Ca₁₀(PO₄)₅O ments). Deca <sup>10</sup> yr <sup>-1</sup> ; <sup>230</sup> Th a <b>ble C2. U-se</b>	H₂ made in ay constant = 9.1952 x	to in a cylin s used durii 10 <sup>-6</sup> yr <sup>-1</sup> ; <sup>226</sup> l	der shape to ng this study Ra = 4.332 x	o match the y are: <sup>238</sup> U = 10 <sup>-4</sup> yr <sup>-1</sup> ; <sup>210</sup>	dimension 1.55125 x Pb = 0.0312	s of the 10 <sup>-10</sup> yr <sup>-1</sup> ;
	<sup>210</sup> Pb	<sup>226</sup> Ra	<sup>230</sup> Th	<sup>232</sup> Th	<sup>238</sup> U	<sup>234</sup> U	U	Th
	(mBq g)	(mBq/g)	(mBq/g)	(mBq/g)	(mBq/g)	(mBq/g)	(⊡g/kg)	(⊡g/kg)
Reported Value	(20)	14.5 ± 1.1	0.52 ± 0.03	0.98 ± 0.03	0.63 ± 0.02	0.64 ± 0.02	50.6± 1.6	242.6 ± 7.4
This	20.5 ±	14.4 ±	0.55 ±	1.00 ±	0.66 ±	0.67 ±	51.0 ±	244.1 ±

832

= 5)

Parentheses indicate uncertainty