DELAWARE STATE HISTORIC PRESERVATION OFFICE 15 THE GREEN, DOVER, DE 19901



CULTURAL RESOURCE SURVEY SURVEY UPDATE FORM

CRS #	N14166

1. HISTORIC NAME/FUNCTION: Dwelling, 104 Stanton Christiana Road

ADDRESS/LOCATION: 104 Stanton Christiana Road, Newark DE 19702 2.

3.	CURRENT CONDITION:	excellent 🛛	good 🗌	fair 🗌	poor 🗌	demolished	
----	--------------------	-------------	--------	--------	--------	------------	--

INTEGRITY: There does not appear to be a change in integrity since the previous survey in 2004; however, 4. access to the site was limited.

SETTING INTEGRITY: The setting of the resource appears unchanged. 5.

6. FORMS ADDED (give number of forms completed for each):

#:	Form:	List property types:
	CRS 2 Main Building Form	Dwelling
	CRS 3 Secondary Building Form	N/A
	CRS 4 Archaeological Site Form	N/A
	CRS 5 Structure (Building-Like) Form	N/A
	CRS 6 Structure (Land Feature) Form	N/A
	CRS 7 Object Form	N/A
	CRS 8 Landscape Elements Form	N/A
	CRS 9 Map Form	N/A
	CRS 14 Potential District Form	N/A

7. SURVEYOR INFORMATION:

Surveyor name:	Patti Kuhn/Sarah Groesbeck	
Principal Investigator name:	Patti Kuhn	
Principal Investigator signature:	Pattickun	
Organization:	The Louis Berger Group	Date: <u>June 2012</u>
c # 20-01-00-05-02	USE BLACK INK ONLY	crs- 10

8. OTHER NOTES OR OBSERVATIONS:

This property was previously surveyed in 2004 as part of the I-95/Delaware Turnpike Project and determined not eligible for the National Register of Historic Places.

Aerial photographs indicate that a secondary building, most likely a detached garage, stands west of the house; however, it was not visible at the time of survey.

The property is also being evaluated or reassessed for its National Register eligibility or listing status. This evaluation assessment is triggered by the federal undertaking initiated by DelDOT and the Federal Highway Administration as part of the SR 1 Roth Bridge to Interstate 95, Capacity Improvement Project (T200511001; Federal Aid NH-N067(26)). Further referenced information on this property as well as other in the vicinity, can be seen in the Architectural Evaluation entitled, "Architectural Survey Report, SR 1 Widening, New Castle County, Delaware."

9. STATE HISTORIC CONTEXT FRAMEWORK (check all appropriate boxes; refer to state management plan(s)):

a)	Time period(s)	 Pre-European Con Paleo-Indian Archaic Woodland I Woodland II 	act
		1600-1750∀ Contact Period (1630-1730∀ Exploration and 1730-1770∀ Intensified and I 1770-1830∀ Early Industrialia 1830-1880∀ Industrialization 1880-1940∀ Urbanization and 1940-1960∀ Suburbanization	Frontier Settlement Durable Occupation zation and Early Urbanization d Early Suburbanization
b)	Geographical zone	🗌 Coastal	sula sula/Cypress Swamp of Wilmington)
c)	Historic period theme	∋(s)	
		Agriculture Forestry Trapping/Hunting Mining/Quarrying Fishing/Oystering Manufacturing Retailing/Wholesaling Finance Professional Services	 Transportation and Communication Settlement Patterns and Demographic Changes Architecture, Engineering and Decorative Arts Government Religion Education Community Organizations Occupational Organizations Major Families, Individuals and Events

DELAWARE STATE HISTORIC PRESERVATION OFFICE 15 THE GREEN, DOVER, DE 19901 CULTURAL RESOURCE SURVEY CRS # N14166.001 MAIN BUILDING FORM 1. ADDRESS/LOCATION: 104 Stanton Christiana Road, Newark, Delaware, 19702 2. FUNCTION(S): historic Single Dwelling current Single Dwelling YEAR BUILT: 1957 CIRCA?: X ARCHITECT/BUILDER: Unknown 3. STYLE OR FLOOR PLAN: 4. Transitional Ranch INTEGRITY: 5. original site moved if moved, from where other location's CRS # year N/A N/A N/A N/A N/A N/A list major alterations and additions with years (if known) year a. N/A N/A b. N/A N/A 6. CURRENT CONDITION: excellent good 🖂 fair 🗌 poor 7. DESCRIPTION: (Describe the resource as completely as possible. Use N/A for not applicable; leave no blanks.) Stories: 1 **Overall shape: Rectangular** a. Additions: N/A Structural system (if known): Balloon Framing b materials: Concrete Foundation: C. basement: full partial not visible no basement Exterior walls (original if visible& any subsequent coverings): Stretcher-bond brick d. e. Roof: shape: Side Gable materials: Asphalt Shingle cornice: Wide, overhanging eaves dormers: N/A chimney: location(s): None visible **DESCRIPTION OF ELEVATIONS:** 8. Facade: Direction: W a. Bays 4 1) 3 2) Windows fenestration 2 regular windows, 1 picture window 1/1 vinyl-sash, 1-light vinyl fixed type Vinyl surrounds, rowlock sills trim shutters N/A

Facade (cont'd)

3)	Door(s)	1
	location	Inset bay porch
	type	Single-leaf
	trim	N/A
4)	Porch(es)	Inset porch on southern half of house sheltered by roof overhang

b. Side: Direction: N

1)	Bays	Not Visible
2)	Windows	Not Visible
	fenestration	Not Visible
	type	Not Visible
	trim	Not Visible
	shutters	Not Visible
3)	Door(s)	Not Visible
	location	Not Visible
	type	Not Visible
	trim	Not Visible
4)	Porch(es)	Not Visible

c. Side: Direction: E

1)	Bays	Not Visible
2)	Windows	Not Visible
-	fenestratio	on Not Visible
	type	Not Visible
	trim	Not Visible
	shutters	Not Visible
3)	Door(s)	Not Visible
	location	Not Visible
	type	Not Visible
	trim	Not Visible
4)	Porch(es)	Not Visible

d. Rear: Direction: S

Bays	Not Visible
Windows	Not Visible
fenestration	Not Visible
type	Not Visible
trim	Not Visible
shutters	Not Visible
Door(s)	Not Visible
location	Not Visible
type	Not Visible
trim	Not Visible
Porch(es)	Not visible
	Windows fenestration type trim shutters Door(s) location type trim

- 9. INTERIOR: Not Accessible
- 10. LANDSCAPING: The house is set back from road and fronted by dense woods with no visible landscaping. A gravel driveway leads to the property from Bear Road. A fence surrounds the property and a gate blocks the drive, prohibiting access.
- 11. OTHER COMMENTS: N/A

DELAWARE STATE HISTORIC PRESERVATION OFFICE 15 THE GREEN, DOVER, DE 19901

CULTURAL RESOURCE SURVEY

CRS # N14166

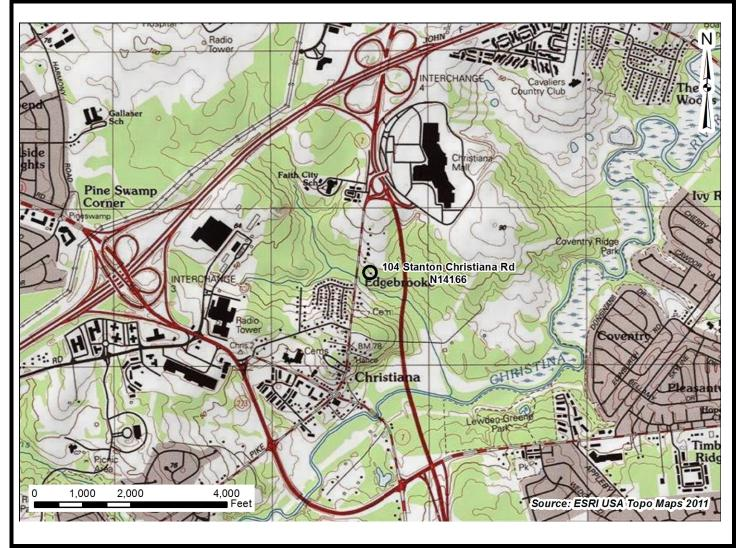
MAP FORM

- 1. ADDRESS/LOCATION: 104 Stanton Christiana Road, Newark, Delaware, 19702
- 2. NOT FOR PUBLICATION reason:
- 3. LOCATION MAP:

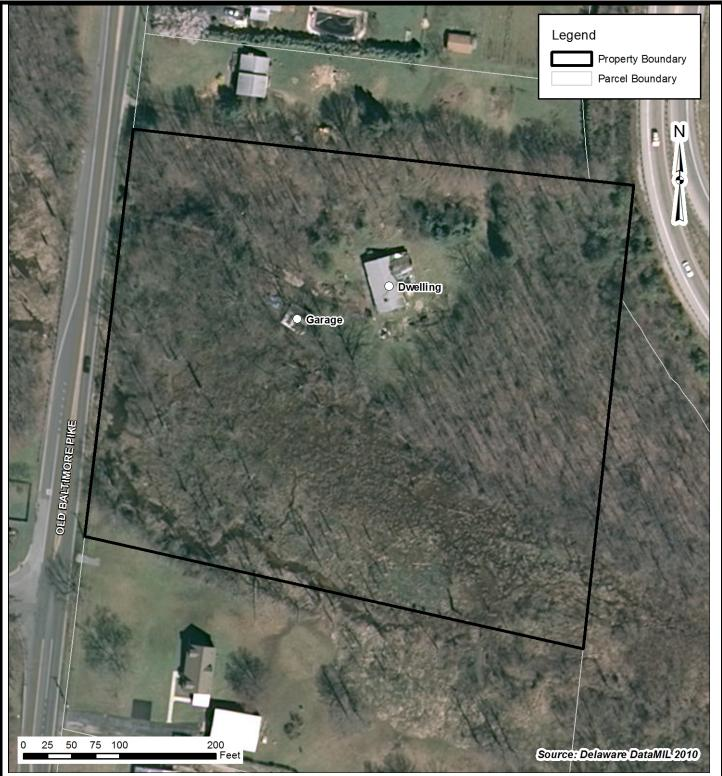
Indicate position of resource in relation to geographical landmarks such as streams and crossroads.

(attach section of USGS quad map with location marked or draw location map)

INDICATE NORTH ON SKETCH



INDICATE NORTH ON PLAN



DELAWARE STATE HISTORIC PRESERVATION OFFICE

PHOTOGRAPHIC INVENTORY

CRS #	N14166	Date	5/21/2012	Photo Roll #	N/A	Surveyor	S. Groesbeck
							P. Kuhn

Description Lane road into property, looking northeast; Main (southwest) elevation of house looking northeast

Negative location (if other than SHPO)

Attach contact print(s):



		DELAWARE STATE HISTORIC PRESERVATION O 15 THE GREEN, DOVER, DE					
	CULTURAL RESOURCE				CRS # SPO Ma Hundre Quad Other	ap 08 d W Ne	14166 -09-34 hite Clay Crk. wark East 03000071
1.	HISTORIC NAME/FUNCTION:	Dwelling, 104 S	tanton Cl	nristiana Ro	ad		
2.	ADDRESS/LOCATION: 104 Sta	anton Christiana	a Road				
3.	TOWN/NEAREST TOWN: Chris	tiana				`	vicinity?
4.	MAIN TYPE OF RESOURCE:	-	\square	structure district	□ site	e 🗌	object 🗌
5.	MAIN FUNCTION OF PROPERTY	: Dwelling					
6.	PROJECT TITLE/ REASON FOR I-95/ Newark Toll Plaza Project (S		licable):				
7.	ADDITIONAL FORMS USED:		int more				
	#: Form: 1 CRS 2 Main Building Form		welling	rty types:			
	0 CRS 3 Secondary Building		wennig				
	0 CRS 4 Archaeological Site						
	0 CRS 5 Structure (Building	-Like) Form					- • •
	0 CRS 6 Structure (Land Fe	ature) Form					
	0 CRS 7 Object Form						
	0 CRS 8 Landscape Elemen						
	1 CRS 9 Map Form		I/A				
	0 CRS 14 Potential District	Form					
8.	SURVEYOR INFORMATION:						
	Surveyor name:	Courtney Clar	rk				
	Principal Investigator name:	Douglas C. M	cvarish				
	Principal Investigator signature:				p Autra		,
	Organization:	John Milner A	Associate	s, Inc.		Date:	11/1/2003

a)

b)

c)

10. STATE HISTORIC CONTEXT FRAMEWORK (check all appropriate boxes; refer to state management plan(s)):

Time period(s)	 Pre-European Contact Paleo-Indian Archaic Woodland I Woodland II
	1600-1750∀ Contact Period (Native American) 1630-1730∀ Exploration and Frontier Settlement 1730-1770∀ Intensified and Durable Occupation 1770-1830∀ Early Industrialization 1830-1880∀ Industrialization and Early Urbanization 1880-1940∀ Urbanization and Early Suburbanization 1940-1960∀ Suburbanization and Early Ex-urbanization
Geographical zone	 Piedmont Upper Peninsula Lower Peninsula/Cypress Swamp Coastal Urban (City of Wilmington)
Historic period theme	¢(s)
	AgricultureImage: Transportation and CommunicationForestrySettlement Patterns and Demographic ChangesTrapping/HuntingArchitecture, Engineering and Decorative ArtsMining/QuarryingGovernmentFishing/OysteringReligionManufacturingEducationRetailing/WholesalingCommunity OrganizationsFinanceOccupational OrganizationsProfessional ServicesMajor Families, Individuals and Events

	DELAWARE STATE HISTORIC PRESERVATION OFFICE 15 THE GREEN, DOVER, DE 19901		
	CULTURAL RESOURCE SURVEY CRS # N-14166		
1.	ADDRESS/LOCATION: 104 Stanton Christiana Road (S.R. 7)		
2.	FUNCTION(S): historic single-family dwelling current single-family dwelling		
3.	YEAR BUILT: 1955 CIRCA?: X ARCHITECT/BUILDER: unknown		
4.	STYLE OR FLOOR PLAN: Ranch-style		
5.	INTEGRITY: original site 🖾 moved 🗌		
	if moved, from where other location's CRS # year		
	list major alterations and additions with years (if known) year a. none		
	b.		
6.	CURRENT CONDITION: excellent good fair poor		
7.	DESCRIPTION: (Describe the resource as completely as possible. Use N/A for not applicable; leave no blanks.)		
	a. Overall shape: rectangular Stories: 1 Additions: none		
	b Structural system (if known): brick		
	c. Foundation: materials: poured concrete basement: full 🛛 partial 🗌 not visible 🗌 no basement 🗌		
	d. Exterior walls (original if visible& any subsequent coverings): brick		
	e. Roof: shape: side-gable materials: asphalt cornice: open dormers: none chimney: location(s): brick; interior of S end		
8.	8. DESCRIPTION OF ELEVATIONS:		
	 a. Facade: Direction: W Bays four Windows fenestration irregular type (1) Chicago bay w/ fixed center sash and flanking double-hung 1/1 sashes; to S side of entrance; (2) double-hung 2/2 horizontal pane sashes; towards N end trim brick sills shutters non-functional; vinyl; louvered panels 		

Facade (cont'd)

3)	Door(s)	one
	location	center
	type	wood
	trim	none
4)	Porch(es)	inset, open porch from center to S end of front sid eof dwelling

b. Side: Direction: S

1)	Bays	no access
2)	Windows	no access
	fenestration	no access
	type	no access
	trim	no access
	shutters	no access
3)	Door(s)	no access
	location	no access
	type	no access
	trim	no access

- 4) Porch(es) n/a
- c. Side: Direction: N
 - 1) Bays no access

2)	Windows	no access
	fenestration	no access
	type	no access
	trim	no access
	shutters	no access
3)	Door(s)	no access
	location	no access
	type	no access
	trim	no access
4)	Porch(es)	no access

d. Rear: Direction: E

	1)	Bays	no access
1	2)	Windows	no access
		fenestration	no access
		type	no access
		trim	no access
		shutters	no access
;	3)	Door(s)	no access
		location	no access
		type	no access
		trim	no access
4	4)	Porch(es)	no access

- 9. INTERIOR: no access
- 10. LANDSCAPING: heavily overgrown lot; tall trees shade dwelling from all sides; dwelling set back from the road w/ curved dirt driveway leading to house
- 11. OTHER COMMENTS:

		DELAWARE STATE HISTORIC PRESERVATION OFFICE 15 THE GREEN, DOVER, DE 1990 ⁴			
	CULTURAL RESOURCE	SURVEY	CRS #	N-14166	
1.	ADDRESS/LOCATION: 104 Stanton	n Christiana Road (S.R. 7)			
2.	NOT FOR PUBLICATION	ison:			

3. LOCATION MAP:

Indicate position of resource in relation to geographical landmarks such as streams and crossroads.

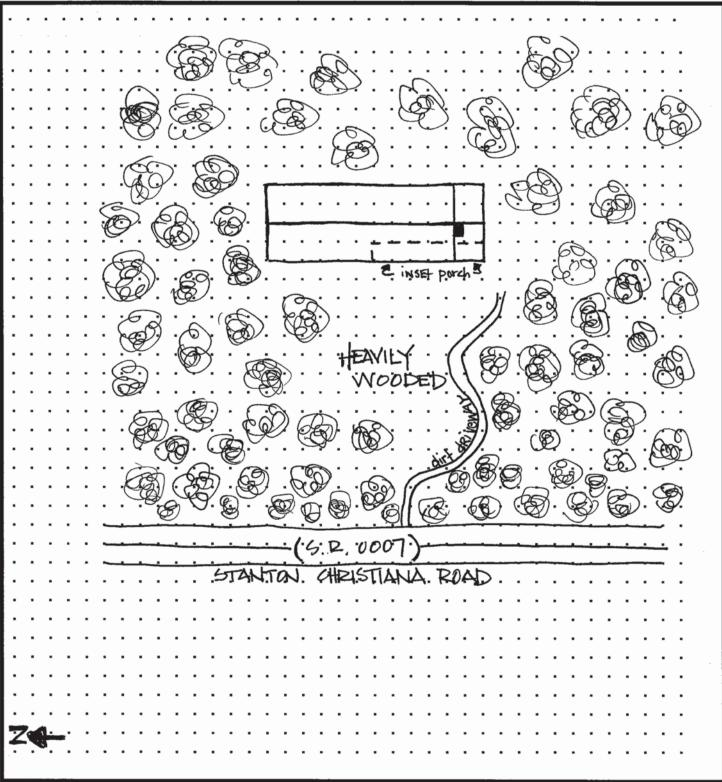
(attach section of USGS quad map with location marked or draw location map)

INDICATE NORTH ON SKETCH

CHIPISTIANA

CRS # N-14166

INDICATE NORTH ON PLAN



DELAWARE STATE HISTORIC PRESERVATION OFFICE

PHOTOGRAPHIC INVENTORY

CRS # N-14166 Date 12/01/03 Photo Roll # C-4567 Surveyor Courtney Clark

Description View of front, W side of dwelling

Negative location (if other than SHPO)

Attach contact print(s):



doc # 20-06-01-05-12

CRS-13