

Florida Circumnavigational Saltwater Paddling Trail Segment 14: Everglades/Florida Bay (Map 1 of 9)

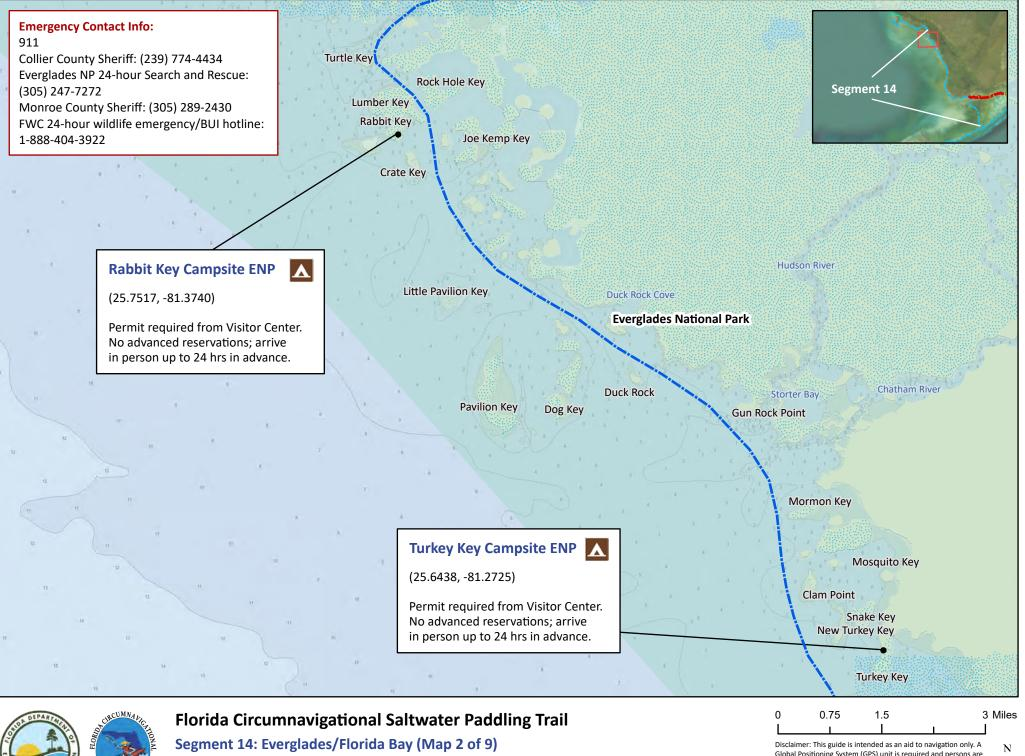
Begin: Everglades City End: Long Key State Park Distance: 99.5 miles (Gulf side); 126.5 miles (Wilderness Waterway) Duration: 9 days (Gulf side); 11 days (Wilderness Waterway) Disclaimer: This guide is intended as an aid to navigation only. A Global Positioning System (GPS) unit is required and persons are encouraged to supplement these maps with NOAA charts or other maps. Updated: 1/2023

1.5

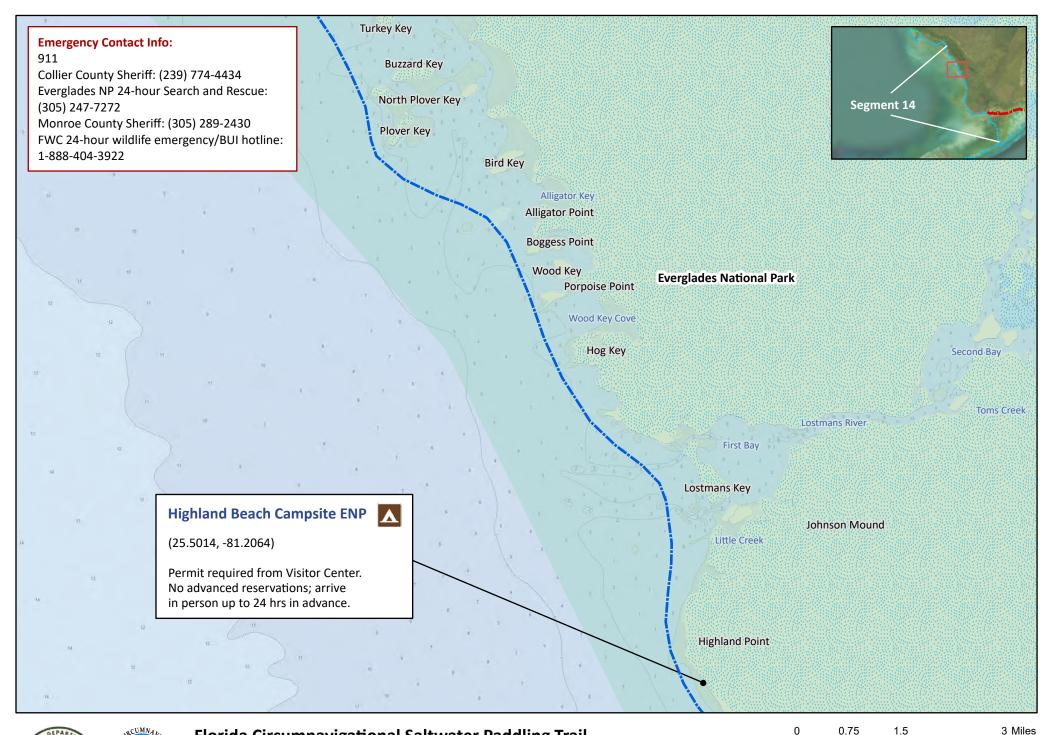
0

0.75

3 Miles



Begin: Everglades City End: Long Key State Park Distance: 99.5 miles (Gulf side); 126.5 miles (Wilderness Waterway) Duration: 9 days (Gulf side); 11 days (Wilderness Waterway)

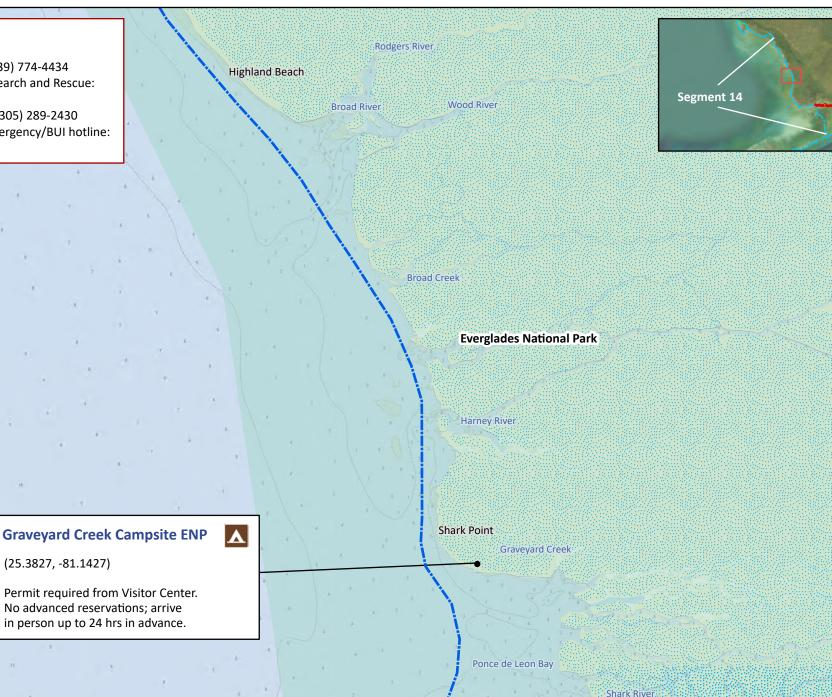


Florida Circumna Segment 14: Evergl Begin: Everglades City

Florida Circumnavigational Saltwater Paddling Trail Segment 14: Everglades/Florida Bay (Map 3 of 9)

Begin: Everglades City End: Long Key State Park Distance: 99.5 miles (Gulf side); 126.5 miles (Wilderness Waterway) Duration: 9 days (Gulf side); 11 days (Wilderness Waterway)







Florida Circumnavigational Saltwater Paddling Trail Segment 14: Everglades/Florida Bay (Map 4 of 9)

Begin: Everglades City End: Long Key State Park

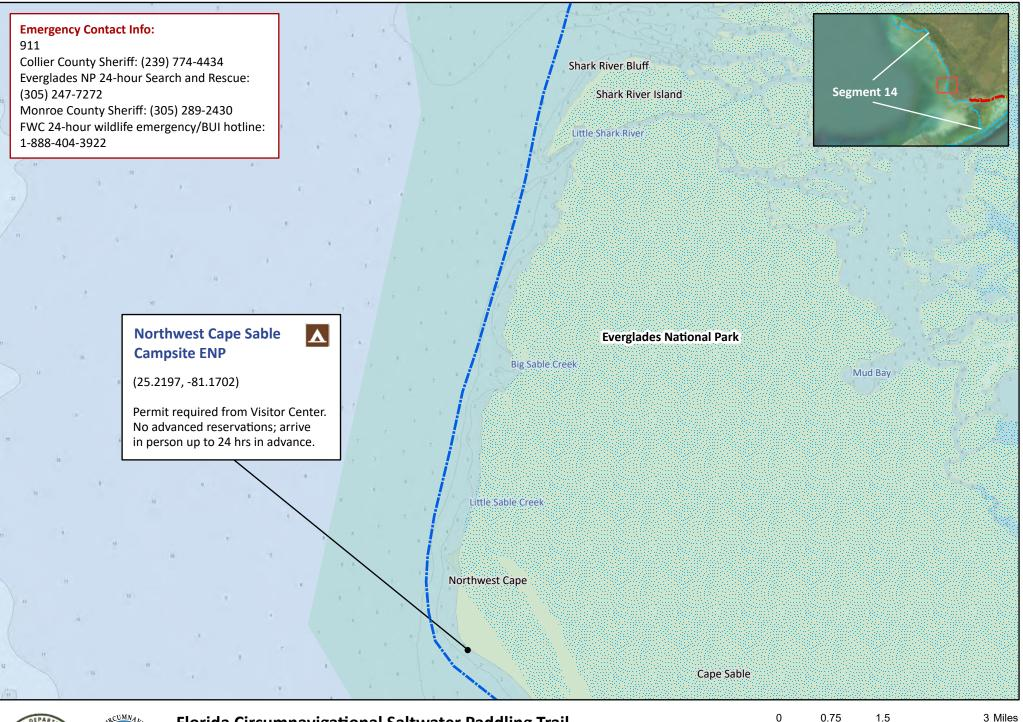
(25.3827, -81.1427)

Distance: 99.5 miles (Gulf side); 126.5 miles (Wilderness Waterway) Duration: 9 days (Gulf side); 11 days (Wilderness Waterway)

0	0.75	1.5		3 Miles
	mer: This guide is i Positioning Systen			
	PUSICIOIIII SYSLEII	i (GPS) unit is red	juirea ana per	sons are

other maps.

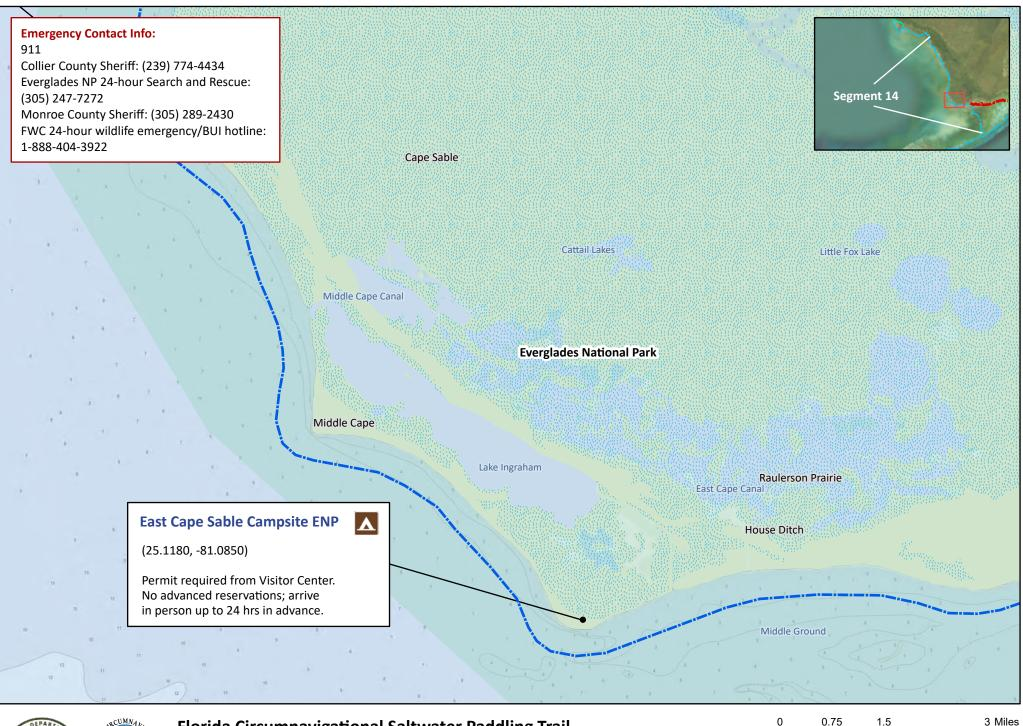
Updated: 1/2023





Florida Circumnavigational Saltwater Paddling Trail Segment 14: Everglades/Florida Bay (Map 5 of 9)

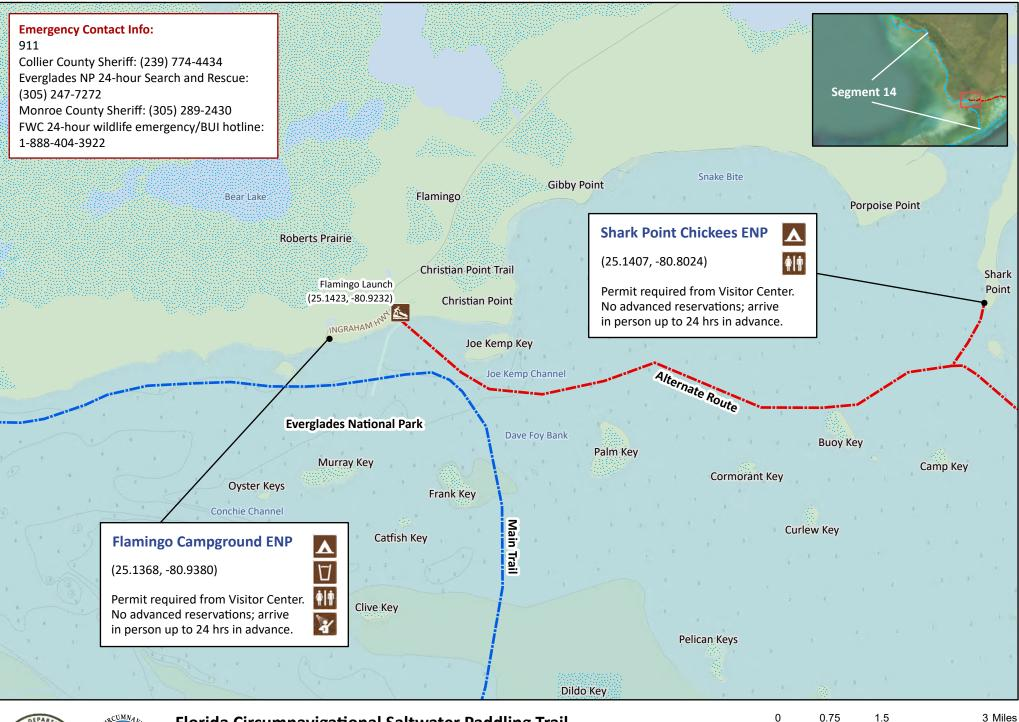
Begin: Everglades City End: Long Key State Park Distance: 99.5 miles (Gulf side); 126.5 miles (Wilderness Waterway) Duration: 9 days (Gulf side); 11 days (Wilderness Waterway)



CONTRACTOR OF THE OWNER OWNER OF THE OWNER OF THE OWNER OF THE OWNER OWNER

Florida Circumnavigational Saltwater Paddling Trail Segment 14: Everglades/Florida Bay (Map 6 of 9)

Begin: Everglades City End: Long Key State Park Distance: 99.5 miles (Gulf side); 126.5 miles (Wilderness Waterway) Duration: 9 days (Gulf side); 11 days (Wilderness Waterway)





Florida Circumnavigational Saltwater Paddling Trail Segment 14: Everglades/Florida Bay (Map 7 of 9)

Begin: Everglades City End: Long Key State Park

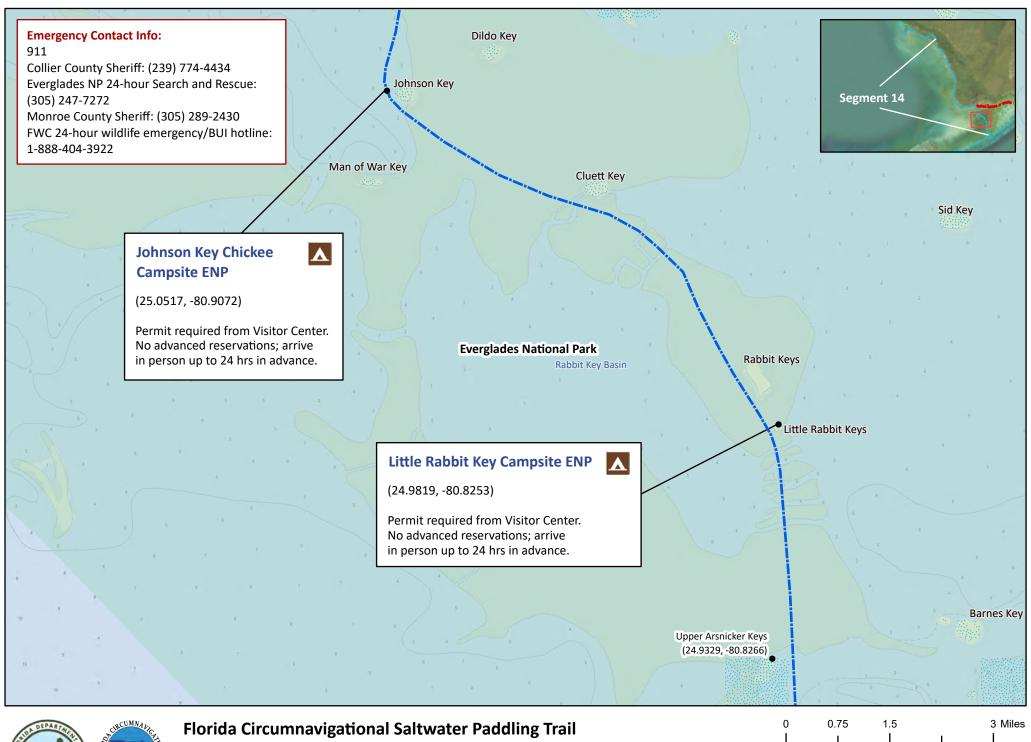
Distance: 99.5 miles (Gulf side); 126.5 miles (Wilderness Waterway) Duration: 9 days (Gulf side); 11 days (Wilderness Waterway)

Disclaimer: This guide is intended as an aid to navigation only. A Global Positioning System (GPS) unit is required and persons are encouraged to supplement these maps with NOAA charts or other maps Updated: 1/2023

1.5

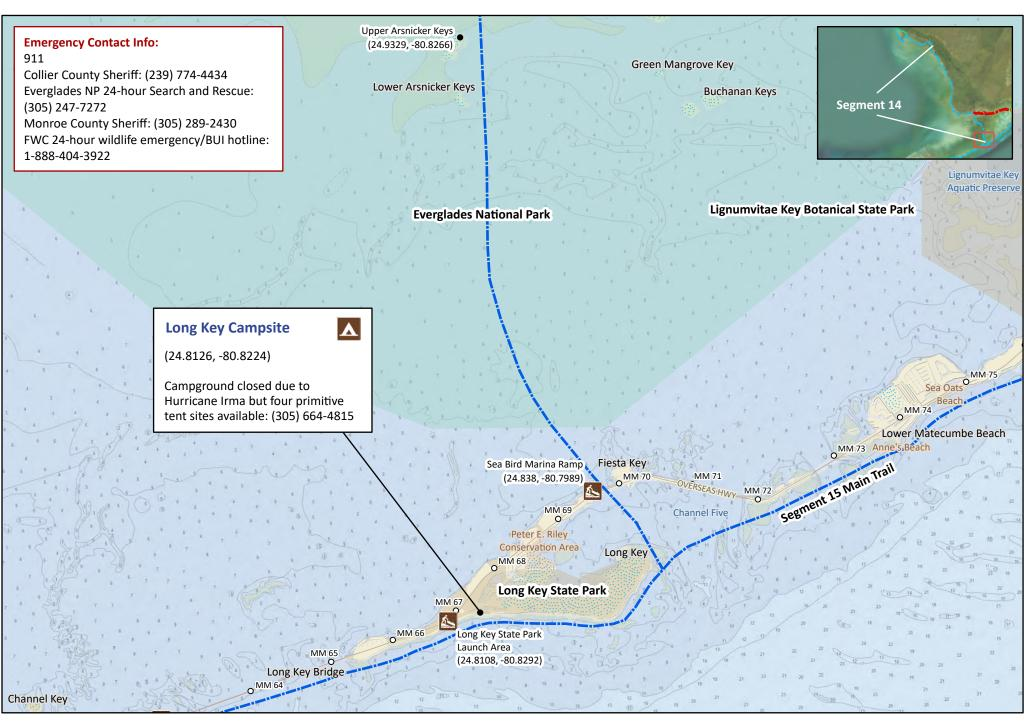
0

0.75



Segment 14: Everglades/Florida Bay (Map 8 of 9)

Begin: Everglades City End: Long Key State Park Distance: 99.5 miles (Gulf side); 126.5 miles (Wilderness Waterway) Duration: 9 days (Gulf side); 11 days (Wilderness Waterway)



CONTRACTOR OF A CONTRACTOR OF

Florida Circumnavigational Saltwater Paddling Trail Segment 14: Everglades/Florida Bay (Map 9 of 9)

Begin: Everglades City End: Long Key State Park Distance: 99.5 miles (Gulf side); 126.5 miles (Wilderness Waterway) Duration: 9 days (Gulf side); 11 days (Wilderness Waterway) Disclaimer: This guide is intended as an aid to navigation only. A Global Positioning System (GPS) unit is required and persons are encouraged to supplement these maps with NOAA charts or other maps. Updated: 1/2023

1.5

0.75

3 Miles