

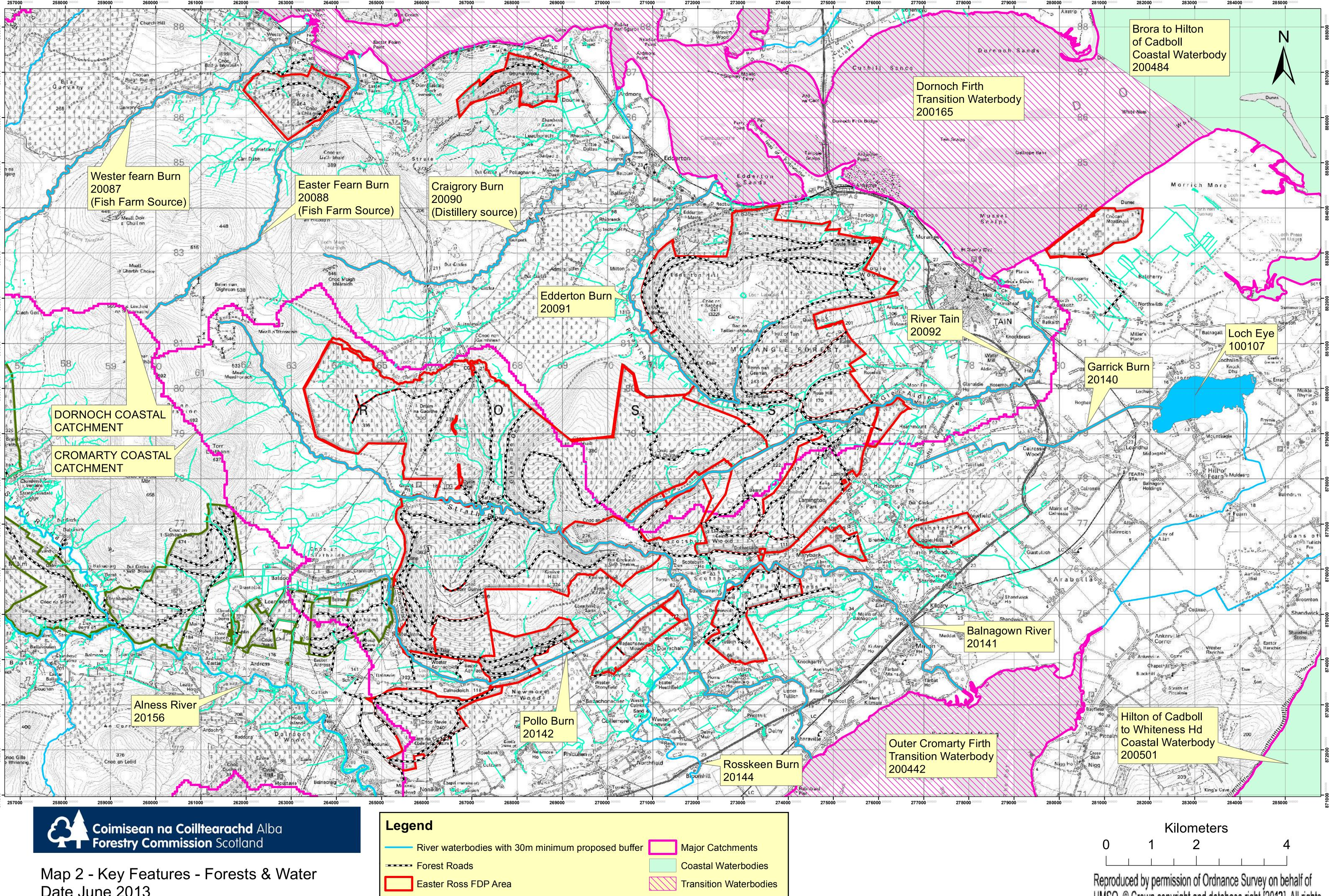


Map 1 Location & Context Date February 2013

Current Forest Roads

EXTENT

Reproduced by permission of Ordnance Survey on behalf of HMSO. © Crown copyright and database right [2013]. All rights reserved. Ordnance Survey Licence number [100021242]

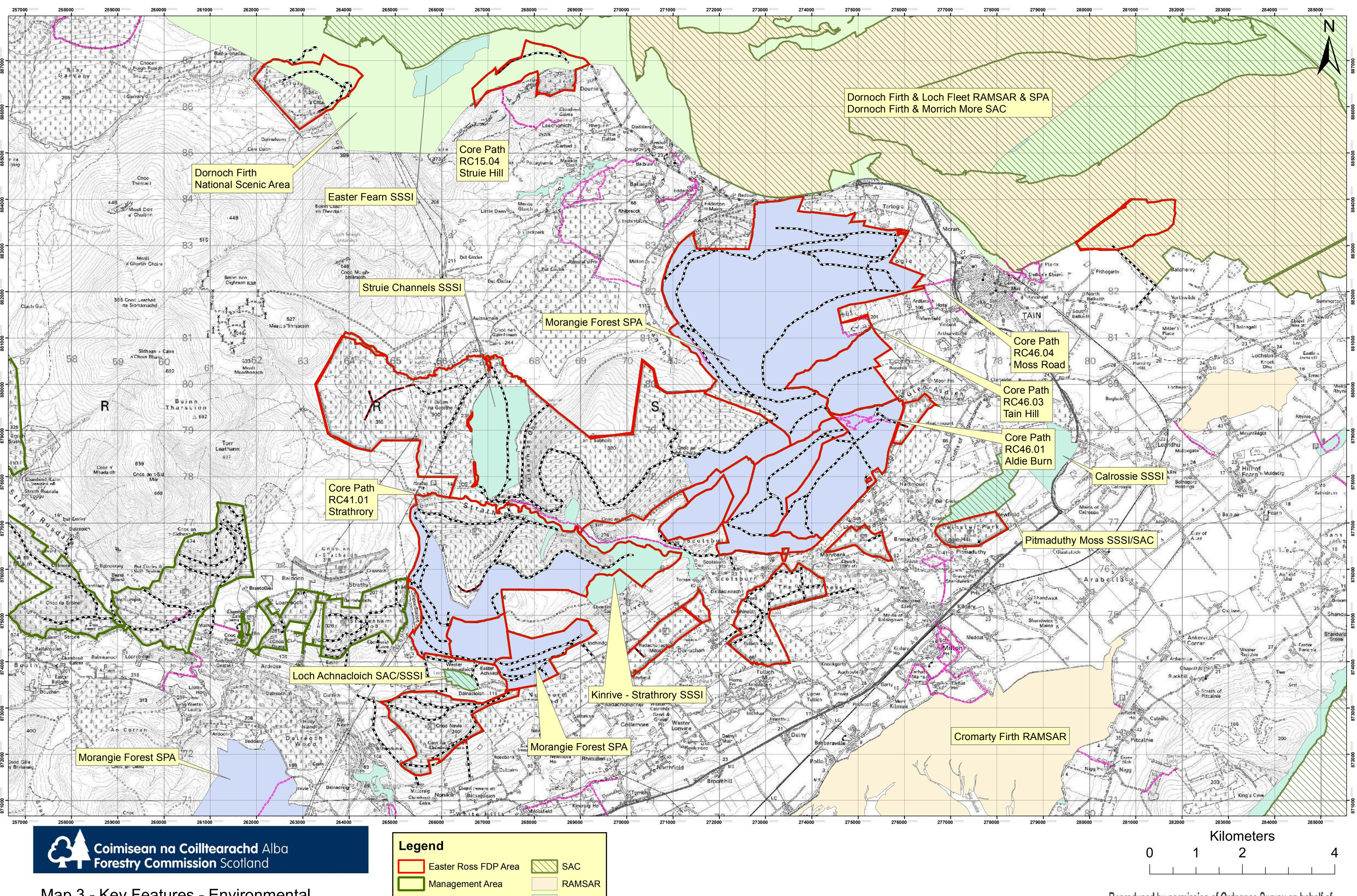


Date June 2013

Minor Watercourses with proposed 30m min buffer

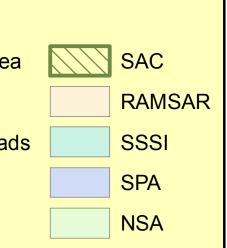
----- Current Planned Roads

Reproduced by permission of Ordnance Survey on behalf of HMSO. © Crown copyright and database right [2013]. All rights reserved. Ordnance Survey Licence number [100021242]

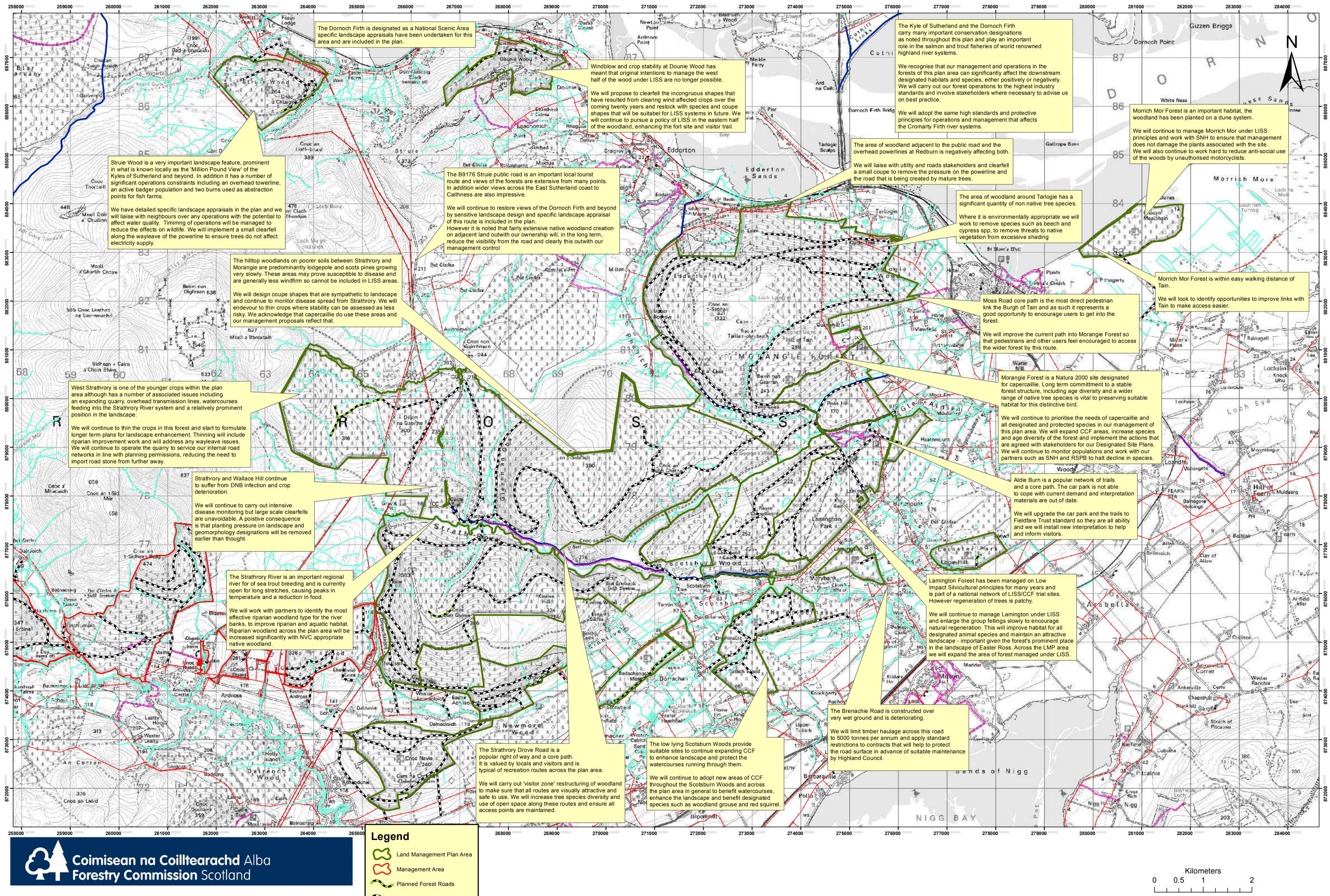


Map 3 - Key Features - Environmental Date June 2013

	Easter Ross FDP Are
	Management Area
	Current Planned Roa
	Road Segments
	Core Path Network



Reproduced by permission of Ordnance Survey on behalf of HMSO. © Crown copyright and database right [2013]. All rights reserved. Ordnance Survey Licence number [100021242]



Map 4 Analysis and Concept Date December 2013



Reproduced by permission of Ordnance Survey on behalf of HMSO. © Crown copyright and database right [2013]. All rights reserved. Ordnance Survey Licence number [100021242]

