John Peabody Harrington's Klallam and Chemakum Place Names
Pamela M. Brooks
University of North Texas

General Introduction

John P. Harrington's Klallam place names represent the largest source of Klallam place names known to exist. The microfilm edition of The Papers of John Peabody Harrington in the Smithsonian Institution 1907-1957 contains Harrington's collection of lexical information for Native American cultures in Alaska, Western Canada, Washington, and Oregon (Mills 1981). In addition to place names, Harrington collected lexical information for Klallam and Chemakum in areas such as astronomy, geography, plants, animals, natural phenomena, cardinal directions, anatomy, and relationship terms. This information appears on frames 2-104 of Reel 16 of the microfilm edition of Harrington's papers. The Klallam and Chemakum place names can be found on Reel 16 from frame 105 to frame 696. Harrington also collected information on the Quileute, Makah, Quinalt, and Snohomish languages, and that information appears on frames 697-754 of Reel 16 as well as sporadically throughout the other frames of Reel 16. The condition of the notes themselves aids the researcher because they are fairly legible. Harrington took notes quickly, yet precisely, and he would verify his transcriptions by asking his informants several times throughout a two- or three-day period about certain forms of which he was not absolutely sure. There are two pages of notes on each frame of microfilm; a page may contain only one word with or without a gloss, or it may contain text that fills the page from top to bottom and then continues around the edge of the page in the margin. When these pages that are filled with information occur, normally they appear as one of the two pages in a frame, and then in the next frame they appear alone, turned on one side so that the right or left margin can be read easily. Harrington also includes stories and cultural facts that are mentioned by the native language consultants during his interviews.

According to Mills, the editor of the guide to *The Papers of John Peabody Harrington in the Smithsonian Institution 1907-1957*, the consultants for Klallam are Louise Buttner, Joe Sly, George Sparks, Louisa Sparks, Cy Webster, and Emily Webster; his consultants for Chemakum includes those for Klallam in addition to Johnny Claplanahoo and his wife, Louis James, Henry Johnson, and Lizzie Johnson. Although each consultant gave information about place names, his main sources of Klallam and Chemakum place names were Louise Buttner, Emily Webster, and Cy Webster. Louise Adams Butler Webster Buttner was a long-time resident of the Little Boston Reservation near Port Gamble, and she spoke Chemakum, Klallam, some Makah, and Chinook jargon. She and George Adams, her brother, were probably the same consultants Boas used for his Chemakum data in 1890. Emily Webster was married to James Webster, Jr., Louise's son. Her native language is Klallam, but she did speak some Chemakum and Makah. Cy was the son of James Webster, Jr., but it is not clear if he was Emily's son. Louise raised him and is probably the main source of his knowledge of Chemakum. He also spoke Klallam and had some knowledge of Makah and Quileute.

Harrington's field notes for Klallam and Chemakum are dated from April 20, 1942, to April 30, 1942. Although this amount of time is so short, one finds more than 1,000 Klallam, Chemakum, Makah, and Quileute words, an abundant amount of information to be collected. Among those, 250

are Klallam place names. That significant number shows his interest in and preoccupation with place names in general. Harrington's Klallam place names range from locations west to east, from the Makah area on the west coast of Washington to Mount Baker which is northeast of Seattle, Washington, and north to south, from Vancouver Island to Tacoma, Washington. This area is rather large, so as the place names range farther from the speakers' location, the distinction between them being Klallam or some other neighboring language is more difficult to identify.

This project began with recording every Klallam and Chemakum word that appeared on Reel 16 of the Smithsonian Institute's microfilm of Harrington's field notes. Because the number of place names was so great, the place names were sorted from the general list of Klallam and Chemakum transcriptions and glosses. Then the narrow transcription was double-checked to ensure the accuracy of the data itself. The next necessary step was to put the narrow transcription into modern phonemic form. Many lexical forms have been attested by the field work of Timothy Montler. These forms are labeled "attested" in the word list. Modern interpretations of other Harrington transcriptions were produced based on the phonological and morphological data that Montler has collected in the field. Once an attested transcription or modern interpretation was done on the place names, they were organized and located on a map. The process of organizing Harrington's work on Klallam and Chemakum is only beginning. This paper contains a comprehensive list of Klallam place names and English glosses, a map and key, commentary on each word, and information about Harrington's unique transcription and how it differs slightly from modern phonemic transcription.

Harrington's Transcription

Transcribing Harrington's Klallam into phonemic form presents a few problems. His transcription is very detailed, and he asks for the place names several times to make sure his transcription is correct. The major problem Harrington's transcription poses concerns the use of alpha $/\alpha$ /. According Pullum and Ladusaw's Phonetic Symbol Guide (1986), Boas, whose work Harrington followed closely, recommended the use of alpha to represent the sound of the "u" in but, which would make it an upper-mid back unrounded vowel. When comparing Harrington's generous use of alpha to modern phonemic transcriptions of the language, the alpha could represent $/\alpha$ / or $/\alpha$ /. So knowing exactly what sound Harrington intended for the alpha is difficult to surmise. It is best to have a modern attested transcription to know exactly which sound alpha should be.

Harrington's field notes seem frantic and confused; he often asks for data three or four times from several different speakers. Because his transcription is so narrow, he offers variations on the pronunciations of these place names. Also, he offers contradicting linguistic information about the language itself, so anyone who studies Harrington's work should examine his work completely several times before coming to a conclusion about Harrington's assertions.

Introduction to Word List

The place name word list is divided into two sections: Chemakum and Klallam. The first section of Chemakum place names are those place names that did not have a Klallam word to accompany it. In the Klallam section, Chemakum place names are grouped with Klallam place names when Chemakum data were given. Each entry in the Chemakum section contains Harrington's narrow

transcription of Chemakum, the English gloss, a brief geographic description, reference to the enclosed map, and commentary about the word when necessary or appropriate. Many of the glosses are vague descriptions based on reference points that existed in 1942. This situation makes it sometimes impossible to locate the specific spit or creek the speakers are discussing. Also, when a place name was given without a geographic location, it was necessary to depend on the context of the notes before and after the entry. This contextual way of narrowing down the specific place caused discrepancies because the organization of the field notes on the microfilm is not perfect or in the exact order in which Harrington recorded them. A modern phonemic form is not given for the Chemakum because modern linguistic study of Chemakum is virtually nonexistent. There were only a few native Chemakum speakers 1942, so the accuracy of Harrington's work must be compared to Boas' work on Chemakum. That study requires more than looking at place names; it requires examining the lexicon of the language that exists in the works of Harrington and Boas.

Each entry in the Klallam section contains Harrington's narrow transcription of Klallam, the English gloss, an attested transcription or modern interpretation when possible, a brief geographic description, reference to the appropriate map, and commentary on the place name when needed. There is sufficient modern linguistic data on this language to produce an attested transcription or a modern interpretation of most of Harrington's words. The field notes of Timothy Montler serves as the source for this modern data. So a linguist who is studying Klallam or other Salish languages may use this paper as a reference tool without having to become completely familiar with the nuances of Harrington's transcription.

Chemakum Place	Names
----------------	-------

C1. ?att'iptá·lq'o C1. Where paper plant is

Geographic Location: Mill by Port Townsend

Map: F2 Frame: 16.417, 16.755

C2. tsάlαl-?à
C2. Peninsula in front of Holmes Harbor on Whidby Island

Geographic Location: Camano Island

Map: G2 Frame: 16.485

C3. ts'Its'\am'o\cdots C3. Hadlock

Geographic Location: East coast of Quimper Peninsula

Map: F2 Frame: 16.414

C3.1 ts'éts'um'o sq'o C3.1 Hadlock

Geographic Location: East coast of Quimper Peninsula

Map: F2 Frame: 16.414

C3.2 ts'1?ts'αm'o·s C3.2 Hadlock

Geographic Location: East coast of Quimper Peninsula

Map: F2 Frame: 16.454

C4. ts'its'\alphasso? C4. Termination Point

Geographic Location: Across Hood Canal from Port Gamble

Map: K1 Frame: 16.315, 16.569

Commentary: The gloss is the name of the general area where the ferry

landing was in 1942.

C5. tsq'way?q'o C5. Creek by t+'q'6s

Geographic Location: South of spit which is west of Port Townsend

Map: F2 Frame: 16.430

Commentary: Harrington's consultants are vague about the location of th'q'6s; this

place name's location is a bit vague, too.

C6. ts'úw'αl'uhqo C6. Small spit of Kilisut Harbor

Geographic Location: Where little creek comes in on the west side of

Kilisut Harbor going south Map: F2 Frame: 16.756

C7. tjά·q'u?q'ú 'lo C7. Chemakum Valley; Chemakum prairie

Geographic Location: On Quimper Peninsula

Map: F2 Frame: 16,398

Geographic Location: Second spit from entrance on west shore

Map: F2, K1 Frame: 16.443

C9. háqwásno? C9. Holmes Harbor; mussel

Geographic Location: Southeast on Whidby Island

Map: F2 Frame: 16.485

C10. Kwáľags C10. Double Bluff

Geographic Location: Point west of Useless Bay

Map: K1 Frame: 16.477

C11. kwi?ts'um ά´? ὰ	C11. Eglon; red berry region Geographic Location: Southwest of Whidby Island and East of Port Gamble Map: K1 Frame: 16.337	C17. stsłóqų	C17. South end of Scow Bay Geographic Location: In Kilisut Harbor Map: F2 Frame: 16.434 Commentary: What consultants refer to as Scow Bay is now called Kilisut Harbor
C12. 14'áq'ó·tsqʻo	C12. Coon Spit Geographic Location: Located off Coon Bay north of Port Gamble Map: K1 Frame: 16.755	C18. tákkuł q'úmα?α	with Scow Bay being in the southern part of it. C18. Region behind Port Ludlow; creek Geographic Location: South of Oak Bay
C12.1 t4'άq'ό·sqʻο	C12.1 Coon Spit Geographic Location: Located off Coon Bay north of Port Gamble Map: K1 Frame: 16.410		Map: K1 Frame: 16.384 Commentary: When one word is said, the other is said, always in the same order.
C13. tPq'ós	C13. Spit south of Station Geographic Location: Army station at Port Townsend Map: F2 Frame: 16.431 Commentary: Harrington's consultants are referring to a spit south of the army station that is located at Port Townsend. A specific location was not given. So the	C19. t'q'átts'à?	C19. Creek south of Seabeck Geographic Location: Just south of Seabeck which is southeast of Brinnon Map: K2 Frame: 16.307 Commentary: The Chemakum word for rivermouth is the origin of this placename. C20. Squamish Harbor
C14. nuxwqéyit	exact location of C5 is not known. C14. Sawmill site at Port Gamble; daylight; noon	C20. xá?ayqʻo	Geographic Location: South of Port Ludlow Map: K1 Frame: 16.265 Commentary: The consultants call this "Shine Bay."
Attested Transcription: nəx ^w qé?yə4	Geographic Location: East of Lofall Map: K1 Frame: 16.345 Commentary: This modern transcription is an attested Klallam word, but the consultants claim it is a Chemakum word.	C20.1. χά?α γ q 'ο	C20.1 Hood Canal; any big bay Geographic Location: Originates from Admiralty Inlet, Runs parallel and to the west of Puget Sound Map: K1 Frame: 16.265
C14.1 nuşwq'éyit Attested Transcription: nəx ^w qé?yə‡	C14.1 Little Boston; Port Gamble Geographic Location: East of Lofall Map: K1 Frame: 16.350 Commentary: This modern transcription is an attested Klallam word, but the consultants claim it is a Chemakum word.		Commentary: The consultants are also known to call this "Skomish Harbor."
C15. q'ά?tá·lq'o	C15. Cannery Site	Klallam Place Names	
	Geographic Location: Near Port Townsend Map: F2 Frame: 16.418 Commentary: Speakers do not specify where in Port Townsend this is.	K1. ?άtsαla·dì? Modern Interpretation: ?écəladi?	K1. Utsalady Geographic Location: North shore of Camano Island Map: G1 Frame: 16.217 Commentary: Probably Lushootseed word. /I/ and /d/ are not Klallam.
C15.1 q'á?tâ·luq'o	C15.1 Nordland Geographic Location: On east coast of Marrowstone Island Map: F2 Frame: 16.437	K2. ?άl'άskα	K2. Alaska Frame: 17.767 Commentary: From English
C15.2 q'á∙?ta∙luq'o	C15.2 Nordland Geographic Location: On east coast of Marrowstone Island Map: F2 Frame: 16.757 Commentary: Harrington identifies this with the name for Port Townsend, and it is similar to the Klallam word for Port Townsend /qátay/.	K3. ?άπαť łánnuky Attested Transcription: ?ənəλánəx ^w Chemakum: tł'iqq'α? ά·q'o	K3. Alcohol plant; green place Geographic Location: Near Hadlock between Hadlock and Port Townsend which is to the north. Map: F2 Frame: 16.416 Commentary: A specific plant at which wood alcohol was made for fuel.
C16. qwáy?afqwá´lu-qʻo	C16. Fort Townsend Geographic Location: South of Glen Cove on east coast of Quimper Peninsula Map: F2 Frame: 16.417 Commentary: Where the papermill is by Port Townsend	K4. ?άγγα?ίη Attested Transcription: ?áγa?iŋ	K4. Settlement at east side of butt end of ščéyił; houses Geographic Location: In Dungeness area Map: E Frame: 16.562 Commentary: Harrington was not more specific about the location of the
C16.1 q'wáyatq'wá ´loqʻo	C16.1 Old Fort Townsend site Geographic Location: South of Glen Cove on east coast of Quimper Peninsula Map: F2 Frame: 16.755		spit where this settlement is located. He was discussing Jamestown and Dungeness in his notes before and after this entry, but the organization of the notes may cause this assumption to be incorrect.
•		K5. ?á?a·sit Attested Transcription: ?á?ašīt	K5. Olympic Mountain Range Geographic Location: South of Port Crescent and Port Angeles Map: J Frame: 16.611

	150		151
K6. ?e?4xwα? Attested Transcription: ?é?4x ^w ə(?)	K6. Elwha Geographic Location: Old village on east edge of mouth of Elwha River Map: D2 Frame: 16.578	K13. ts'a·ʔứk' Modern Interpretation: daʔáq	K13. Ozette River Geographic Location: On north end of Ozette Lake which is south of Neah Bay Map: B2 Frame: 16.667
K7. ?i?i-nis Attested Transcription: ?i?inəs	K7. Port Angeles Geographic Location: East side of Port Angeles. Map: E Frame: 16.588 Commentary: Village at mouth of Ennis (from ?i?inas) creek where Rayonier Mill is today.	K14. tsé??1?4 Attested Transcription: &&e?yə4	K14. Hawk's Hole Geographic Location: East of Coon Bay Map: K1 Frame: 16.368 Commentary: Diminutive of cay'a4
K7.1 ?1?1·nis Attested Transcription: ?1?1nəs	K7.1 Ennis Creek Geographic Location: Creek east of Port Angeles Map: E Frame: 16.594 Commentary: The English name for this creek comes from the Klallam word.	K14.1 t+'ú?t+'α? tsáy'14 Attested Transcription: λ'úλ'ə? cəy'ə4 Chemakum: q'á?f'in tjú·qwαt K15. tsé?sq'a?t	K14.1 Hawk's Hole; small lake Geographic Location: East of Coon Bay Map: K1 Frame: 16.369 K15. Old Dungeness; Old Town
K7.2 7171 · nis Attested Transcription: ?i?inos	K7.2 Site of papermill Geographic Location: Where Rayonier Mill is now located		Geographic Location: West of Dungeness River Map: E Frame: 16.551
Chemakum: hάts'iptá·luq'o	Map: E Frame: 16.420	K15.1 ts'άq'ψ Attested Transcription: c'òq' ^w	K15.1 Old Dungeness; Dungeness River mouth Geographic Location: At mouth of Dungeness River which is east of Port
K7.3 ?!?i·nş Attested Transcription: ?i?ins Chemakum: háts'iptay	K7.3 Place just east of papermill at Port Townsend; a good place Geographic Location: Where Rayonier Mill is now located Map: E Frame: 16.420		Angeles Map: E Frame: 16.569
	Commentary: Klallam given as translation of Chemakum. Unstressed a is often deleted especially in western Klallam.	K15.2 ts'αq'ų Attested Transcription: c'éq' ^w	K15.2 Dungeness River; mud, dirt; bad Geographic Location: At mouth of Dungeness River which is east of Port Angeles
K8. ?ú·sé·4 Modern Interpretation: ?uséy4	K8. Ozette Geographic Location: About 20 miles south of Neah Bay Map: B2 Frame: 16.668	K16. tsí?tstý á?. yitj	Map: E Frame: 16.569 K16. Seattle
K9. ?ύwαq'a·ys	K9. North end of a beach Geographic Location: Near Point of Arches on west coast of Washington Map: B2 Frame: 16.693 Commentary: Not clear if place name or general term.	Modern Interpretation: ci?ciy'á?yəč Chemakum: tsí?tsifa-?lits	Geographic Location: On west shore of Lake Washington Map: L2 Frame: 16.235 Commentary: Consultants said that this word literally means where several go over the hill or ridge from the Puget Sound water.
K10. tsá+mát Attested Transcription: có+mət	K10. Morse River; Morse Creek; Crescent Lake Geographic Location: West of Green Point and east of Port Angeles Map: D2, E Frame: 16.495	K16.1 t;i?t;iya?yì?t; Modern Interpretation: či?čiy'áyəč	K16.1 Seattle Geographic Location: On west shore of Lake Washington Map: L2 Frame: 16.235
K11. ts'ásk'á yaqwas	K11. Rock 300 yards offshore Cape Flattery Geographic Location: South of Tatoosh Island Map: B1 Frame: 16.691	K17. tsí?ts ákytt Modern Interpretation: ci?cák ^w č Modern Interpretation: ci?cók ^w č	K17. New Dungeness Light, lighthouse on Dungeness Spit Geographic Location: On Dungeness Spit which is east of Port Angeles Map: E Frame: 16.553
K11.1 ts'αsqá·yαq'wαs	Commentary: Language not indicated in Harrington's notes. K11.1 Rock 300 yards offshore Cape Flattery Geographic Location: South of Tatoosh Island Map: B1 Frame: 16.658 Commentary: Exact location is not clear.	K18. ts'í?xù Modern Interpretation: c'íx ^w u	K18. Village six miles west of Twin River Geographic Location: On west side of Clallam Bay Map: C Frame: 16.644 Commentary: Language not indicated by Harrington. Village is probably Sekiu.
K12. tsάy?ylł Attested Transcription: cóy ał Chemakum: tsόχχwαt	K12. Leland Lake; lake Geographic Location: South of Crocker Lake which is south of Port Discovery Map: K1 Frame: 16.522 Commentary: Harrington says that this is good example of a general word being used for a place name.	K19. ts'ῖχχuŋ Attested Transcription: ৫ἵχ ^w əŋ	K19. Dungeness Spit; sand spit Geographic Location: At mouth of Dungeness River, east of Port Angeles Map: E Frame: 16.528 Commentary: Harrington says that consultants consider this a mere geographical term, but he still indicates it as a place name in later notes.

	132		
K20. tsú·yαq'ὰt	K20. Classet Creek; River 1/2 mile west of q'éyəq'dit Geographic Location: q'éyəq'dit is 300 yards west of X'ulúq'd'ibus which is 300 yards west of Halfway Pt. Map: B1 Frame: 16.654	K30. tsi·?tsi·?yútsx@y Modern Interpretation: či?či?yúcxəy	K30. Area in Clallam Bay region Geographic Location: West of Pysht, east of Neah Bay Map: C Frame: 16.629
	Map: B1 Frame: 16.654 Commentary: In Makah territory.	K30.1 tjí?yú?tsx ày Modern Interpretation: čí?yu?cxəy	K30.1 Point west of Gettysburg river Geographic Location: 2 miles west of Gettysburg
K21. ts'ú·yâ·s	K21. Suez village		Map: C Frame: 16.643 Commentary: The only river that fits Harrington's consultants' descriptions
Modern Interpretation: c'úyas	Geographic Location: In Makah region south of Neah Bay. Map: B1 Frame: 16.683		is Clallam River.
,	Commentary: Language is not indicated.	K30.2 tsi?yu´?tsxaŋ	K30.2 Point west of Gettysburg river
K21.1 ts'ú·yαs Modern Interpretation: c'úyas	K21.1 Suez village Geographic Location: In Makah region south of Neah Bay.	Modern Interpretation:čí?yu?cxəŋ	Geographic Location: 2 miles west of Gettysburg 16.643?> Map: C Frame: 16.643
motori morpromion. Cayas	Map: B1 Frame: 16.665		Commentary: The only river that fits Harrington's consultants' descriptions is Clallam River.
K22. ts'xw\(\alpha\)ws Modern Interpretation: \(c'x''\)aws	K22. Pillar Point	K31. tj'i xwa-qsan	K31. Point Wilson Light; Lighthouse by Port Townsend; inside a spit
Modern interpretation: C\$ aws	Geographic Location: North of Pysht on coast, west of Clallam Bay Map: C Frame: 16.626	Attested Transcription: čixwəqsən	Geographic Location: Just north of Port Townsend; Fort Wundon
•	Commentary: This area was Klallam fishing ground.	Chemakum: q'αm'q'αm'	Map: F2 Frame: 16.395, 16.412 Commentary: Klallam is given as a translation of Chemakum. Klallam is
K23. tj <i>á</i> ?yuq' Modern Interpretation: čá?əq ^w	K23. Region behind Port Ludlow; back in the woods Geographic Location: Port Ludlow is south of Mats Mats.		not a place name.
Chemakum: tάkkuł q'úmα?α	Map: K1 Frame: 16.384	K32. ty'í xwí · tsán	K32. Port Angeles; an interior bay
	Commentary: Looks like plural of "fire."	Attested Transcription: čix ^w ícən	Geographic Location: West of Dungeness Map: E Frame: 16.587
K24. ts' άtł'α-ssyyα?	K24. Protection Island		Commentary: From the root /Cəyəxw/, 'enter', and the suffix /icən/, 'back,
Chemakum: ις' άι 1'α-ssyyα?	Geographic Location: Off Discovery Bay mouth Map: F2 Frame: 16.501		behind'.
	Commentary: Chemakum origin from word for rocks /cek'a/.	K32.1 ts'í xwαyé?ts Attested Transcription: ε'ix ^w əyé?c	K32.1 Kilisut Harbor; Scow Bay Geographic Location: East of Quimper Peninsula
K25. tş' άt+'qs	K25. Mission Beach		Map: F2 Frame: 16.429.2
	Geographic Location: Opposite Tulalip on Tulalip Bay Map: G2 Frame: 16.223		Commentary: Same root as above with 'backside' suffix.
	•	K33. tsiy ánuxw	K33. Klallam town at west side of Beecher Bay
K26. tsáq tsáy'li Attested Transcription: čəq cáy'əli Chemakum: má·t'.ts'a tsúxwut'	K26. Marsh north of Racer's Cove; big marsh; big lake Geographic Location: Area north of Port Gamble Map: K1 Frame: 16.371	Attested Transcription: čiyánəx ^w	Geographic Location: On Vancouver Island Map: D1 Frame: 16.759
onomination and this way that	Commentary: Chemakum is not necessarily a place name; exact location is	K34. tssá?yits	K34. Butt end of Port Angeles spit; stump
	not indicated. Just north or south of Port Gamble.	Attested Transcription: čšá?yəč	Geographic Location: At Port Angeles Map: E Frame: 16.621
K27. tsássα? ts'íxwαŋ Attested Transcription: čésa? c'íx ^w əŋ	K27. Twin Spits; two spits Geographic Location: South of Foulweather Bluff	K34.1 tssá?yits	K34.1 Butt end of Dungeness Spit; stump
Accord Transcription. Cosar CIA off	Map: K1 Frame: 16.367	Attested Transcription: čšá?yəč	Geographic Location: At west end of Dungeness spit where spit meets mainland.
K28. tjak'á·wαk't	K28. Cape Aláva		Map: E Frame: 16.534
	Geographic Location: West of Ozette	K35. tsté?was	K35. Creek six miles south of Seabeck
	Map: B2 Frame: 16.672 Commentary: Language is not indicated in notes.	Modern Interpretation: čté?wəs	Geographic Location: Stavis or Boyce Creek south of Seabeck Map: K2 Frame: 16.313
K29. tsts'óq'w	K29. Marshy ground west of Dungeness; have dirt		Commentary: Where Klallams would get flounders from.
Attested Transcription: &c'éq'W	Geographic Location: West of Dungeness, east of Port Angeles	K35.1 t'tsiwas	K35.1 Creek six miles south of Seabeck
	Map: E Frame: 16.573	Modern Interpretation: tčiwes	Geographic Location: Stavis or Boyce Creek south of Seabeck
K29.1 tsts' ά q'ψ Attested Transcription: &c'áq' ^w	K29.1 Marshy ground west of Dungeness; have dirt Geographic Location: West of Dungeness, east of Port Angeles Map: E Frame: 16.573		Map: K2 Frame: 16.313
	A		

K36. tyti·lαq'um Modern Interpretation: čtíləq ^w əm	K36. Steilacoom Geographic Location: North of Fort Lewis Map: O2 Frame: 16.231 Commentary: Could be Klallam. This place is in Lushootseed territory, so one would expect /b/ instead of /m/.	K46. kwi?tţasli Chemakum: kwi?tţαsli(qʻ0)	K46. Sherman's Spit Geographic Location: Toward Port Townsend from Scow Bay Map: F2 Frame: 16.422 Commentary: This place was an airplane base in 1942. Locative information is vague at best.
K37. tyʻtʻqʻ ά·y Modern Interpretation: čtqáy	K37. Green Point Geographic Location: Halfway between Dungeness and Port Angeles Map: E Frame: 16.525	K47. lάwta-?ye?qw, μ Chemakum: lάwtα?yí ´?qʻo	K47. Little Beef Creek; little creek north of Seabeck Geographic Location: North of Seabeck Map: K2 Frame: 16.285 Commentary: It is where Klallam used to fish to lay in a winter supply.
K38. hám'a⁴ma· Chemakum: ham'a⁴umá·q'o	K38. Irondale Geographic Location: East of Four Corners on Quimper Peninsula Map: F2 Frame: 16.410 Commentary: According to speakers, this Klallam word means "all cleaned out by enemies."	K47.1 láwt'aye?qų	K47.1 Little Beef Creek; a creek north of Scabeck Geographic Location: North of Seabeck Map: K2 Frame: 16.308
K39. hátsqs Modern Interpretation: hácqs Chemakum: hátsqsiq'o	K39. Point No Point; Hansville Geographic Location: South of Foulweather Bluff Map: K1 Frame: 16.374 Commentary: Louise Buttner was born here.	K48. ‡ά?‡α?tsi?qʻo? Chemakum: tṣ' ἀme?el ts'ow' α	K48. Spencer Creek; cold water or cold place Geographic Location: Large creek north of Brinnon Map: K2 Frame: 16.277 Commentary: Chemakum is translation of Klallam-not a place name.
K40. (hó·?áy?ŋat) stó?wi? Modern Interpretation: hú?əy'ŋət stúwi? Chemakum: ‡ammátţt	K40. Main tributary of Dungeness River; main river Geographic Location: Comes is from east four miles up from mouth Map: E Frame: 16.540 Commentary: Klallam is a translation from Chemakum; Klallam word is	K49. łtyiman Modern Interpretation: łtyiman Chemakum: łtyimanq'o K50. łzáwi łtan	K49. Fort Flagler Geographic Location: Northeast corner of Marrowstone Island Map: F2 Frame: 16.429.2, 16.430.2 Commentary: No etymology.
K41. kwα? xwά·?mα? Modern Interpretation: k ^w a?x ^w á?ma?	not a place name. K41. Village between Port Angeles and Pysht Geographic Location: Fourteen miles west of Port Angeles Map: D2 Frame: 16.622	Modern Interpretation: †xáwə†tən	K50. Lofall; canoe thwart Geographic Location: Four miles southwest of Port Gamble Map: K1 Frame: 16.355 Commentary: Sounds like it might be a person's name.
K41.1 k'wά? χψά?mα? Modern Interpretation: k ^w a?x ^w á?ma?	K41.1 Gettysburg River Geographic Location: Fourteen miles west of Port Angeles Map: D2 Frame: 16.643 Commentary: Mr. Gettysburg had a store there long ago. No etymology. From speaker's description, this is more than likely Clallam River.	K51. 14'ά?αsαtχ	K51. Cape Scott Geographic Location: 300 miles from Neah Bay on west side of Vancouver Island Frame: 16.688 Commentary: Language was not indicated for this place name; it is so far from the Klallam area, one would not expect it to be Klallam.
K42. k'améynow	K42. Camano Island Geographic Location: Island directly east of Whidby Island Map: G2 Frame: 16.471	K52. t4'tsànnt Attested Transcription: X'cént	K52. Port Crescent; Agate Beach Geographic Location: West of Freshwater Bay Map: D2 Frame: 16.613
K43. kwαní•tsἄtx	K43. Neah Bay Geographic Location: West of Clallam Bay Map: B1 Frame: 16.689 Commentary: In Makah territory.	K53. tł'tsànnt tsáyyīł Attested Transcription: Xcónt cóyoł	K53. Lake Crescent Geographic Location: Southwest of Crescent Bay Map: D2 Frame: 16.613 Commentary: Means Port Crescent's Lake. The name given by consultants today is /cółmat/.
K44. kwétł'â·mæs	K44. Tribename of Hood Canal region Geographic Location: Originates from Admiralty Inlet Map: K1 Frame: 16.316	K54. 14'αt4'a·?wáyIs Attested Transcription: κ'a?κ'a?wáy(ə)s	K54. Clallam Bay; Sekiu; little eye Geographic Location: West of Pysht Map: C Frame: 16.604 Commentary: The schwa is usually deleted in western Klallam.
K44.1 kwé?tł'am'á´ş	K44.1 Hood Canal region Geographic Location: Originates from Admiralty Inlet Map: K1 Frame: 16.316	K54.1 t+'α?t+'a?w`ayys Attested Transcription: κ'a?κ'a?wáy(ə)s	K54.1 Sekiu Geographic Location: Village at west end of Clallam Bay Map: C Frame: 16.605
K45. k'1?k'1y?a∙lo∙s	K45. Skagit Bay Geographic Location: Body of water from Hope Island to northern tip of Camano Island Map: G1 Frame: 16.218	K54.2 tł'αtł'α?wá·ys Attested Transcription: κ'a?κ'a?wáys	K54.2 Clallam Bay town; Sekiu Geographic Location: Village at west end of Clallam Bay Map: C Frame: 16.602

	156		157
K55. tł'atł'akijxu·s	K55. Halfway Point; a rocky place Geographic Location: 1/2 mile west of q'ídiq'əbit which is west of Neah Bay Map: B1 Frame: 16.653	K65. nuxwtsóyí·†ikył Attested Transcription: nəx ^w cəyíi+ək ^w ł	K65. Middle Creek Geographic Location: East coast of Port Ludlow Map: K1 Frame: 16.379 Commentary: /nəx ^w / is a locative affix; /cəy'i+/ means "lake"; /ək ^w +/ means "canoc."
K56. t4'p'ty'tqq'àn' Attested Transcription: λ'piy'qən' Chemakum: t4'p'αqq'αn K57. mά'twi	K56. Diamond Point; feather Geographic Location: West side of mouth of Discovery Bay Map: F2 Frame: 16.520 Commentary: Consultants knew place as a smallpox quarentine site.	K66. nuzwtsqw <i>άy</i> Attested Transcription: nəx ^w cq ^w áy Chemakum: tsqw <i>ά</i> y'q'o	K66. Creek south of Port Townsend Geographic Location: Creek just north of Irondale on Quimper Peninsula Map: F2 Frame: 16.408 Commentary: /nəx ^w / is a locative affix; /cq ^w / means "red"; /áy/ means
K3/, mα/wi- Chemakum: mά?wəłqʻo	K57. Creek between Seabeck and red-ocher place Geographic Location: North of Seabeck Map: K2 Frame: 16.323 Commentary: Not certain of exact location because location of red-ocher place was not clear.	K66.1 núzytsqw <i>ás</i> ł Attested Transcription: nəx ^w cq ^w áy	"container." K66.1 Reddish creek south of tł'q'ós Geographic Location: Creek just north of Irondale on Quimper Peninsula Map: F2 Frame: 16.431 Commentary: /nəx ^W / is a locative affix; /cq ^W / means "red"; /áy/ means
K58. mαmukwánnuky Attested Transcription: məmək ^w ə́nək ^w	K58. Area on inside edge of Dungeness Spit where ground is rough; unlevel ground Geographic Location: Near Dungeness National Wildlife Refuge Map: E Frame: 16.564 Commentary: /məmək ^w / means 'lumpy' and /ənək ^w / means 'ground'	K66.2 núzwtsqw <i>ά</i> y' Attested Transcription: néx ^w cq' ^w əy' Chemakum: tsq'wάy',αq'o	"container." K66.2 Chemakum River; Chemakum Valley Geographic Location: Begins just north of Irondale on Quimper Peninsula and runs southeast Man: K1 Frame: 16.406, 16.407
K59. máqʻálsu	K59. Muckleshoot Geographic Location: Southeast of Auburn, North of Lake Tapps Map: P1 Frame: 16.194 Commentary: In Lushootseed territory.		Commentary: Harrington comments that a normal vokal is always present here in Louise's pronunciation after the //. /nəxw/ is a locative affix; /cqw/ means "red"; /áy/ means "container."
K59.1 maqʻalsù·tʻ	K59.1 Muckleshoot Geographic Location: Southeast of Auburn, North of Lake Tapps Map: P1 Frame: 16.194 Commentary: In Lushootseed territory.	K67. nugwtsissâq'an Attested Transcription: nəx ^w čə́sa?qən	K67. Twin River; fork of river; double-barrel shotgun Geographic Location: 6 miles west of čí'yu'cxəy, east of Clallam Bay Map: D2 Frame: 16.644 Commentary: /nəx**/ is a locative affix; /césa?/ means "two"; /qən/ means "throat."
K60. mátsmæts Modern Interpretation: mácməc Chemakum: mátsmætsq'ò	K60. Mats Mats Geographic Location: North of Port Ludlow Map: K1 Frame: 16.386 Commentary: May not be Klallam.	K68. nuxwtiq á4n4 Attested Transcription: nəx ^w čqá4n4	K68. Useless Bay; wide mouth Geographic Location: East of Double Bluff on Whidby Island Map: L1 Frame: 16.476 Commentary: /nəx*/ is a locative affix; /cq/ means "big"; /á‡n‡/ means "throat" or "neck."
K61. mé·muxyt'αn Attested Transcription: mím'x ^w tən	K61. The Foothills Geographic Location: Directly south of Port Angeles Map: E Frame: 15.605 Commentary: From the Elwha Reservation, this looks like a sleeping lady.	K69. nuxykwé?tł'αm-a·məş	K69. Snohomish River Geographic Location: South of Everett which is on Port Gardner west of Whidby Island Man: L1 Frame: 16.222
K62. muq'o?òs Attested Transcription: məq' ^w ú?əs	K62. Klallam town on east side of Beecher Bay Geographic Location: On southern shore of Vancouver Island; at Smyth Point Map: D1 Frame: 16.759	Κ70. πύχ υ ∳ύηςwα-?tαη	Commentary: This word is a Klallam word for a place in Lushootseed territory. K70. Union City
K63. nά?α•nt'αn Chemakum: nα? άnt'αnq'o	K63. Smith Island Geographic Location: West of Joseph Whidbey State Park which is on Whidby Island Map: F1 Frame: 16.504, 16.505	Chemakum: †úqwά?tαŋqʻo	Geographic Location: Eastern point of Annas Bay in The Great Bend of the Hood Canal Map: N Frame: 16.272 Commentary: /ŋ/ in Chemakum word is typical of Klallam word.
K64. nuɣy-?άtsχ Attested Transcription: nəx ^w ?όcχ	K64. Skagit Head Geographic Location: Southern point of Whidby Island west of Cultus Bay Map: L1 Frame: 16.477 Commentary: α resonance between ts and x; last not x or h; /nəx ^w / and the root looks a little like /ʔá?čx/ which means "crab."	K70.1 nuɣwyłúqwά·tαn Modern Interpretation: nəx ^w ∤úq ^w a(?)təŋ	K70.1 Union City Geographic Location: Eastern point of Annas Bay in The Great Bend of the Hood Canal Map: N Frame: 16.273

K70.2 nuxwłúqq'wa·tt'αŋ K70.2 Union City K78. nuxww'á·kw Modern Interpretation: nəx^w∮úq^wa(?)təŋ Geographic Location: Eastern point of Annas Bay in The Great Bend of K78. Mount Rainier Modern Interpretation: nəxwwókw Geographic Location 2: South of Mt Baker Snoqualmie National Forest the Hood Canal Chemakum: nuxww'ak'wg'o Map: O Map: N Frame: 15.255 Frame: 16.273 Commentary: This place name has two locations that the consultants indicate. /təqwumə/ is what Montler records as Mount Rainier. K71. núχψηύw'α··mας K71. Duwamish Modern Interpretation: nəxwnúwəməš Geographic Location: South end of Lake Washington, valley of Duwamish Κ79. ηυχψχά?αγ Waterway, and shore of Elliot Bay to the west K79. Squamish Harbor Modern Interpretation: naxwxa?av Geographic Location: South of Port Ludlow Map: L2 Frame: 16.238 Chemakum: nuxwx\alpha?\avg'o Map: K1 Commentary: Harrington observes that the suffix /məš/ is not /mš/ or Frame 16.265 /mIš/; to write it either way is a mistake. Κ80. πυχωγί γαρ K80, Lynch Cove Geographic Location: Hook on the Hood Canal where Belfair is situated K72. núxwníya?aw'a4ts K72. Jamestown; East side of Jamestown; white firs Map: O1 Attested Transcription: nexwnive?awetc Geographic Location: Southeast of Dungeness, north of Sequim Frame: 16.310 Commentary: Consultants knew this place as Belfair Bay. Frame: 16.515 Map: E Commentary: /ə+č/ refers to some kind of plant. This word means K81. nuxwyumù·s K81. Duckabush River "Dungeness" now. Geographic Location: South of Brinnon Map: K2 Frame: 16.281 K73. nuxwq'áy'átsitsin K73. Quartermaster Modern Interpretation: nəxwqáyəcɨcən Geographic Location: Point between Portage and Sherman's Spit K81.1 nuxwyu·mù·s Chemakum: k'xwtsó pa?ts' ô q'o K81.1 Duckabush River Map: P1 Frame: 16.424, 16.425 Chemakum: k'watsó·pa?-ts'ô·q'o Geographic Location: South of Brinnon Commentary: Sherman's Spit does not appear on present-day maps, so Map: K2 educated guess is that it used to be located in Quartermaster Harbor on Frame: 16.305 Vashon Island. Chemakum has various pronunciations of this word. K82. pé?ets' K82. Foulweather Bluff Modern Interpretation: pé?ač K73.1 núxwďává · ts' 4tsan K73.1 Quartermaster Geographic Location: Five miles north of Port Gamble Modern Interpretation: naxwq'ay'ac'4can Map: K1 Geographic Location: Spit between Portage and Sherman's Spit Frame: 16.375 Map: P1 Frame: 16.450 K83, pasts't' K83. Pysht; white ground Commentary: Sherman's Spit does not appear on present-day maps, so Attested Transcription: pášct Geographic Location: East of Clallam Bay educated guess is that it used to be located in Quartermaster Harbor on Map: C Vashon Island. Frame: 16.633 Commentary: According to Montler's notes, this does not mean "white K74. nuxwsts'.sn6?αn K74. Hood Head; dirty Modern Interpretation: nexwscsnú?en Geographic Location: Head of Hood Canal K84. q'wά??αnuqw K84. Spit on west side of Scow Bay going south, where a creek comes in; Chemakum: ts'snó?omq'o Frame: 16.318 Attested Transcription: qwu?ənəqw Commentary: This place name was known to the speakers as Whiskey Spit Chemakum: ts'úw áfug'o Geographic Location: On Kilisut Harbor off Indian Island or Goat Head in English. Cy says derived from ts'á-sin; Emily says it Map: F2 comes from ttó?an. Frame: 16.444 Commentary: Klallam is a translation from Chemakum; Klallam is not a K75. nuzwsná?n à4 place name. K75. Port Ludlow Modern Interpretation: nəxwsná?nə4 Geographic Location: South of Mats Mats, north of Squamish Harbor K85. ďá?ilamtji-n áwtyw Chemakum: sná?na4q'o Map: K1 Frame: 16.390 K85. Blackfish place Attested Transcription: q'a?idemcenawtxw Geographic Location: Near Green Point, east of Twin Rivers Map: E K75.1 núxwsná?ał K75.1 Port Ludlow Bay Frame: 16.291 Commentary: Speakers described it as by the beach just west of Modern Interpretation: néxwsná?eł Geographic Location: South of Mats Mats, north of Squamish Harbor the smallpox hospital. /q'a?ifəmčən/ means "killer whales" and /aw'tx"/ Chemakum: sīna?n áłg'o Map: K1 Frame: 16.389 means "house." K76. nuxwt'kxwâ·yn' K76. Freshwater Bay K86. q'ά?mαqų Geographic Location: West of Port Angeles K86. Seabeck Attested Transcription: nəxwtkwáyn' Modern Interpretation: q'a?məqw Geographic Location: On Hood Canal, northwest of Bremerton Map: D2 Frame: 16.642 Commentary: Consultants claim that place name is derived from the term Map: K2 Frame: 16.270 Commentary: Harrington says there is no etymology for this word. that means "to put something on your temple or ear and break it." /nəx"/ is a locative affix; /tkw/ means "break"; /áyn'/ means "ear." K86.1 q'ά?mα?q'u, K86.1 Seabeck Modern Interpretation: q'a?məqw Geographic Location: On Hood Canal, northwest of Bremertoon K77. nuxww\alphak'u K77. Spit north of Nordland;

Frame: 16.271

Map: K2

Map:F2

Point is located, of Kilisut Harbor.

Geographic Location: On eastern shore, could be where Marrowstone

Frame: 16.441, 16.757

Modern Interpretation: nəxwwókw

Chemakum: nuxwwákqo

	100		
K87. q'α?t' ὰy Attested Transcription: qátay Chemakum: q'ά?tá·luq'o Chemakum: tsłá·luq'wα?ts	K87. Port Townsend Geographic Location: Northeast point of Quimper Peninsula Map: F2 Frame: 16.402, 16.755 Commentary: First Chemakum word means 'where the cannery and mills are,' and the second Chemakum word means 'point of Port Townsend.'	K94. q'óxmαn Chemakum: q'óxwumànq'o K95. sts'áy'ım'	 K94. Quilcene Bay; Quilcene River; Tarboo Bay Geographic Location: Inside Dabob Bay, Tarboo is northeast of Quilcene Map: K1 Frame: 16.293, 16.296, 16.297 K95. Bank east of γάγγαγτη; bones
K87.1 q'α?t'αy	K87.1 Port Townsend	Attested Transcription: sc'áy'əm' Chemakum: píyά?αttu	Geographic Location: Close to Sequim Bay, near Dungeness and Jamestown
Attested Transcription: qátay Chemakum: słálluq'wa?t	Geographic Location: North point of Quimper Peninsula Map: F2 Frame:16.412, 16.413, 16.437, 16.755		Map: E Frame: 16.523
Chemakum: tsŧâ·luqwα?t	Commentary: Alternate pronunciations for Chemakum word.	K96. stsłáqw Modern Interpretation: scłóq ^w	K96. Channel at south end of Kilisut Harbor; high tide Geographic Location: Runs from Port Townsend to Oak Harbor Map: F2 Frame: 16.445
K88. qwátj'α?tt Attested Transcription: q ^w ə&ə?& Chemakum: fitt'a•?ts'i	K88. Point across Skagit Bay; Strawberry Point Geographic Location: Eastern point on Whidby Island, north of Camano Island Map: F1 Frame: 16.219	Word and	Commentary: What Klallams call high tide, English call low tide because Klallam uses amount of land showing instead of height of water.
K89. q'walasìn	Commentary: First gloss given by Smith, AA, 208. K89. Quilcene	K96.1 stsłóqų Modern Interpretation: scłóq ^w	K96.1 Channel at south end of Kilisut Harbor; high tide Geographic Location: Runs from Port Townsend to Oak Harbor Map: F2 Frame: 16.757
•	Geographic Location: Inside Dabob Bay west of Hood Canal, southwest of Tarboo Bay Map: K1 Frame: 16.298 Commentary: Consultants getting more confused as this topic is discussed. They do not specify location, only English name for place.	K97. s'ê?yu?ts	K97. Kilisut Harbor mouth Geographic Location: Kilisut Harbor is situated between Port Townsend and Oak Bay Map: F2 Frame: 16.308, 16.440
K89.1 q'wαlşın	K89.1 Quilcene Geographic Location: Inside Dabob Bay west of Hood Canal, southwest of Tarboo Bay Map: K1 Frame: 16.298	K98. str'áyy14 Modern Interpretation: sčáy94 Chemakum: str'áyy14 K99. s'í-yaqsan	K98. Spit west of ?əyyə'iŋ Geographic Location: Spit west of Dungeness area Map: E Frame: 16.561 K99. Dungeness Spit tip; end of any spit
K89.2 q'wαlsin	K89.2 Quilcene Geographic Location: Inside Dabob Bay west of Hood Canal, southwest of Tarboo Bay Map: K1 Frame: 16.298	Attested Transcription: s?íyəqsən Chemakum: mók'óno?t Chemakum: mukúnu?t	Geographic Location: North of Dungeness Map: E Frame: 16.529 Commentary: /s?iy/ means "good," and /qsen/ means "nose."
K90. qά·yuqwàtx	K90. Nootka Tribe Geographic Location: South of Cape Scott on Vancouver Island Frame: 16.688	K100. sehé?wama; Modern Interpretation: səhéwaməš	K100. Sahewamish tribe Geographic Location: West half of Hartstene Island, Hammerslay Inlet, Mud Bay, Oyster Bay Map: O1 Frame: 16.316
K91. q'a·?úkw	K91. Ozette Lake Geographic Location: Inland from west shore 2 miles, south of Neah Bay. Map: B2 Frame: 16.668 Commentary: Language not indicated in field notes.	K100.1 ?ehé?wamα; Modern Interpretation: səhéwaməš	K100.1 Sahewamish tribe Geographic Location: West half of Hartstene Island, Hammerslay Inlet, Mud Bay, Oyster Bay Map: O1 Frame: 16.316
K92. q'wi·t+'à·	K92. Warm Beach Geographic Location: Across Port Susan from Cavelero Beach which is on Camano Island Map: G2 Frame: 16.651	K101. ská?łá?ma; Chemakum: kwa?ła?ma;q'ò	K101. Brinnon River; Dosewallips River Geographic Location: North of Duckabush Map: K2 Frame: 16.306 Commentary: River at Brinnon is now called Dosewallips River.
	Commentary: Farthest point visible from Sly's house say speakers. Location is not really mentioned. Consultants were discussing area near Warm Beach before and after this entry, but the organization of this microfilm does not ensure the accuracy of that assumption. This could also be a place name near Neah Bay called Warm House, even though the consultants call it Warm Beach.	K102. skwá?-n â·ma; Modern Interpretation: sk ^w a?náməš	K102. Penn Cove Park area Geographic Location: Across bay from Coupeville Map: F2 Frame: 16.472 Commentary: Gloss given by Harrington says 'area across bay from Coupeville.' That area is now called Penn Cove Park.
K93. q'tyάχαπ Attested Transcription: q'əyáxən Chemakum: q'άlαχαπq'o	K93. Second spit north of Nordland; fence Geographic Location: Off Marrowstone Island which forms eastern side Map: F2 Frame: 16.437	K103, skwá?námma; Modern Interpretation: sk ^w a?náməš	K103. Swinomish; tribe at Oak Harbor Geographic Location: On Whidby Island north of Penn Cove Map: F1 Frame: 16.220

160

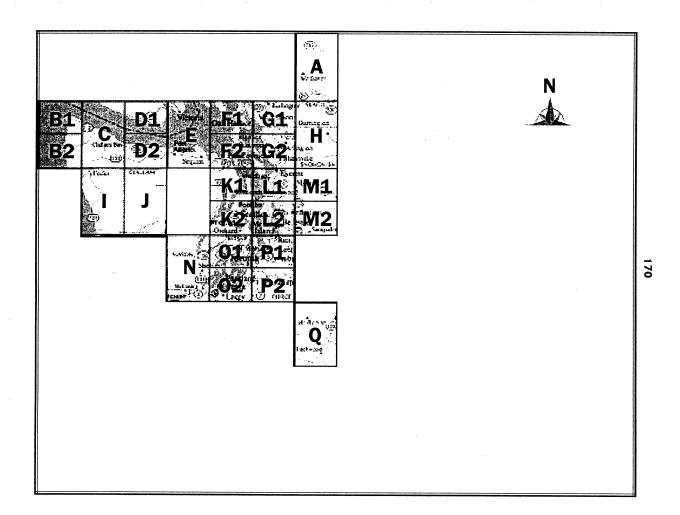
K104. sk'wáwyysan Modern Interpretation: sk ^{'w} áwx ^w sən	K104. Squaxin Island Geographic Location: Southwest of Hartstene Island Map: O2 Frame: 16.245	K111.2 spálxαn Attested Transcription: spółxon Chemakum: ttá·kưq'ú 'lo	K111.2 Sequim Prairie Geographic Location: Runs from Dungeness to Port Washington Map: E Frame: 16.523
K104.1 sk'waxysàn Modern Interpretation: sk ^w áwx ^w sən	K104.1 Squaxin Island Geographic Location: Southwest of Hartstene Island Map: O2 Frame: 16.245	K112. spú?yá·lαp Attested Transcription: spu?yáləp	K112. Puyallup Geographic Location: Southeast of Commencement Bay Map: P2 Frame: 16.226
K104.2 k'w⁄awxwsàn Modern Interpretation: sk ^w áwx ^w sən	K104.2 Squaxin Island Geographic Location: Southwest of Hartstene Island Map: O2 Frame: 16.245	K112.1 spúyαllα·pa·mα; Attested Transcription: spuyaləpáməš	K112.1 Puyallup tribe Geographic Location: Commencement Bay and Puyallup River Map: P2 Frame: 16.197
K105. skwá?ła-?ma; Modern Interpretation: sk ^w á?ła?məš	K105. Brinnon Mountain; Mount Turner Geographic Location: North of Brinnon Map: K2 Frame: 16.324 Commentary: There is no mountain called Brinnon Mountain now. The	K112.2 spúy'α αp-hámα; Attested Transcription: spúy'a apámaš	K112.2 Puyallup tribe Geographic Location: Commencement Bay and Puyallup River Map: P2 Frame: 16.197
K105.1 ská?†a?mα; Modern Interpretation: sk ^w á?‡a?məš	closest mountain to Brinnon is Mount Turner. K105.1 Brinnon Mountain; Mount Turner Geographic Location: North of Brinnon Map: K2 Frame: 16.326	K113. sq'wa?q'wiyił Attested Transcription: sq'wa?q'wéyəł Chemakum: q'wa'?q'w eyilq'o Chemakum: qwila'xwtsq'o	K113. Port Discovery Geographic Location: Southwest of Port Townsend Map: F2 Frame: 16.497, 16.498
K105.2 sk'wά?łα?məş Modern Phonemic Transcription: sk ^w á?ła?məš	K105.2 Brinnon Mountain; Mount Turner Geographic Location: North of Brinnon Map: K2 Frame: 16.326	K114. sq'wά?qo-?məş Modern Interpretation: sq ^w a?qú?məš	K114. Skykomish River Geographic Location: From Monroe to the west to Skykomish Map: M1 Frame: 16.311
K106. sksán	K106. Snoqualmie Falls Geographic Location: Off Snoqualmie River south of Skykomish Map: M2 Frame: 16.192	K115. sqwá?yì? Modern Interpretation: sq ^w á?yi?	K115. Nisqually Geographic Location: East of Olympia Map: O2 Frame: 16.242
K107. smáyytts Attested Transcription: smáyəc Chemakum: q'aye?ets	K107. Skunk Island; Elk Island; elk Geographic Location: Off Hadlock Coast Map: F2 Frame: 16.457	K115.1 sq'wά?yi? Modern Interpretation: sq ^w á?yi? Chemakum: q'wα?li?	K115.1 Nisqually tribe Geographic Location: Valler of Nisqually River, from its mouth to its falls Map: O2 Frame: 16.199
V109 and land	Commentary: In 1942, island was not there anymore; speakers just remember name of island that used to be off Hadlock coast.	K116. sq'άτιατ	K116. Coupeville tribe; Skagit Geographic Location: On Whidby Island on Penn Cove Map: F2 Frame: 16.216
K108. snúkwâ·4muşw	K108. Snoqualmu Geographic Location: Valley of Snoqualmie River Map: M2 Frame: 16.192	K117. sqámmo·? Attested Transcription: sqəmú? Chemakum: mág'αs	K117. Tatoosh Island; milk, breast Geographic Location: Off Cape Flattery west of Neah Bay Map: B1 Frame: 16.659
K109. só??oqų Attested Transcription: sú?uq ^w	K109. Sooke Geographic Location: Place on south shore of Vancouver Island Map: D1 Frame: 16.758	K118. sq'wayá·ylł Modern Interpretation: sq ^{'w} əyáyə l	K118. Mud Bay; Sahchwamish Geographic Location: On Lopez Island Map: F1 Frame: 16.228
K110. spά?yú χ un	K110. Whidby Point Geographic Location: South of Keystone on Whidby Island Map: F2 Frame: 16.475	K118.1 sq'wάγά·γι·4 Modern Interpretation: sq ^w əyáyə4	K118.1 Mud Bay Geographic Location: On Lopez Island Map: F1 Frame: 16.252
K111. spáłxan Attested Transcription: spáłxan Chemakum: tjá·qʻuqʻú To	K111. Center; prairie, valley Geographic Location: West of Mats Mats Map: K1 Frame: 16.378 Commentary: Attested as a general term only.	K118.2 sq'wáyá·yt·ł Modern Interpretation: sq ^w əyáyəł	K118.2 Mud Bay Geographic Location: On Lopez Island Map: F1 Frame: 16.252
K111.1 spά4χαπ Attested Transcription: spá4χən Chemakum: tjá ku'qu To	K111.1 Chemakum Prairie Geographic Location: Runs from Irondale south to Port Ludlow Map: K1 Frame: 16.419	K118.3 sq'wαyá·ylł-hά'lwαŋu ɣψ Modern Interpretation: sq ^w əyayəłhá'lwəŋəx ^w	K118.3 Mud Bay Geographic Location: On Lopez Island Map: F1 Frame: 16.228

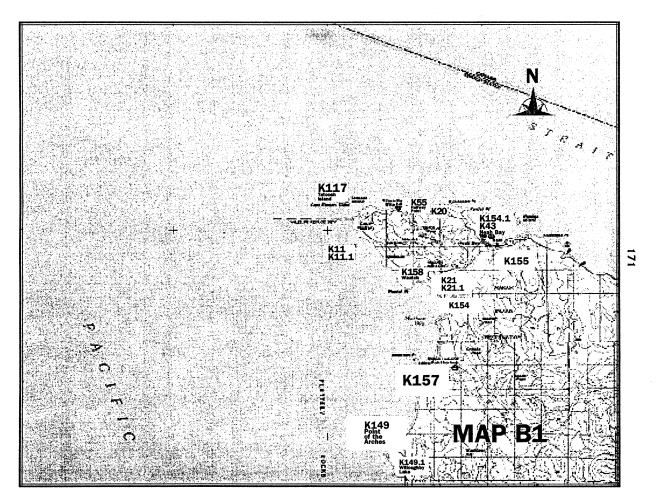
K119. sq'i 'ɣwá· mα; Modern Interpretation: sq'ix ^w áməš	K119. Skihwamish Geographic Location: Along course of Skykomish River Map: M1 Frame: 16.193	K125.1 stúľá?kwâ·mas	K125.1 Stilliquamish tribe Geographic Location: River that runs from Rowan to Tulker Map: H Frame: 16,202
K119.1 q'í∵şwâ·məş Modern Interpretation: sq'ix ^w áməš	K119.1 Skihwamish Geographic Location: Along course of Skykomish River Map: M1 Frame: 16.193	K125.2 stów táw ihá?awnu xw Modern Interpretation: stu?wta?wihá?aŋəx ^w	K125.2 Stilliquamish tribe Geographic Location: River that runs from Rowan to Tulker Map: H Frame: 16.202
K120. sq'όŋι? Attested Transcription: sq ^w úŋi? Chemakum: ჯαnút'q'o	K120. Admiralty Head Light; head Geographic Location: 1 mile west of Keystone on Whidby Island Map: F2 Frame: 16.474	K126. súq'wâ·ma; Modern Interpretation: súq' ^w aməš	K126. Suquamish Geographic Location: Bainbridge Island and mainland from Colby to Foulweather Bluff Map: K1, K2 Frame: 16.332
K121. sfáty'as Attested Transcription: sfá?čas	K121. Olympia Geographic Location: On southern tip of Budd Inlet Map: O2 Frame: 16.230, 16.250	K127. suxwtsá?tum' ά´?ι4 Modern Interpretation: sx ^w ča?təm'á?i4 Chemakum: ts'álit'q'ά´lu	K127. Portage Canal; portage Geographic Location: Point where Vashon Island and Maury Island connect
K121.1 t'áti'as Attested Transcription: st'á?čas	K121.1 Olympia Geographic Location: On southern tip of Budd Inlet Map: O2 Frame: 16.230	Chemakum: is ant q a lu	Map: P1 Frame: 16.430.1 Commentary: The Klallam word is not place name; it is merely a general term.
K121.2 st'άtţ'αs-h ά?wαŋu χy Modern Interpretation: stu?wta?wihá?awŋəx ^w	K121.2 Olympia tribe Geographic Location: On southern tip of Budd Inlet Map: O2 Frame: 16.230	K127.1 suxwijá·?tam?oy'il Modern Interpretation: sx ^w ča?təm'á?i4 Chemakum: ts'á4-?alqá´tu	K127.1 Portage Canal; portage Geographic Location: Point where Vashon Island and Maury Island connect
K122. stáqʻamas	K122. Stuckamish River; White River Geographic Location: South of Auburn Map: P1 Frame: 16.194	Chemakum: ts'άΓί·t'q'αs K128. sygyttkwiyαŋ	Map: P1 Frame: 16.432.1 Commentary: Second Chemakum word not place name. K128. Sequim Bay; Washington Harbor
K122.1 tq'â·məş	Commentary: River near Stuck is now called White River. K122.1 Stuckamish tribe	Attested Transcription: sčq ^w éyəŋ Chemakum: tʃkwiyαŋqʻo	Geographic Location: Southeast of Jamestown Map: E Frame: 16.489
-	Geographic Location: South of Auburn Map: P1 Frame: 16.194	K129. suxyy4ά?4é?ts'αm' Modern Interpretation: sx ^w ‡a?4é?c'əm'	K129. Marsh between Mats Mats and Oak Bay Geographic Location: North of Mats Mats Map: K1 Frame: 16.385
K122.2 t'q-hâ·mαţ	K122.2 Stuckamish tribe Geographic Location: South of Auburn Map: P1 Frame: 16.194	K129.1 suxwła?łé?ts'am' Modern Interpretation: sx ^w ła?łé?cəm'	K129.1 Area north of Oak Bay Geographic Location: South of Hadlock Map: F2 Frame: 16.385
K122.3 táq-hâma;	K122.3 Stuckamish tribe Geographic Location: South of Auburn Map: P1 Frame: 16.194	K130. suxwłétj'αm Modern Interpretation: sx ^w łéc'əm	K130. Marsh south of Foulweather Bluff Geographic Location: North of Port Gamble, north of Hawk's Hole
K123. statt†am Attested Transcription: stətí†əm	K123. Cemetary site near Dungeness; shovelnose canoe Geographic Location: Between Dungeness and Jamestown Map: E Frame: 16.545 Commentary: According to Montler's notes, this word now means "Jamestown."	K131. súxy4xάwye+t'αn Modern Interpretation: sx ^w 4xáwye+tən	Map: K1 Frame: 16.370 K131. Creek 3/4 miles north of Lofall; thwarts Geographic Location: Four Corners is at fork of this creek Map: K1 Frame: 16.356
K124. stí?α‡ Modern Interpretation: stí?ə‡	K124. Upper Elwha Geographic Location: Upstream on Elwha River Map: D2 Frame: 16.575 Commentary: Probably the same as titi?64, the former village on the west side of Elwha bridge.	K132. suxyı ά?mé?ηαł Attested Transcription: sx ^w ša?mé?ηэł	K132. Cape George area Geographic Location: East side of mouth of Discovery Bay Map: F2 Frame: 16.526 Commentary: According to Montler, this has the same root, šam, as the Saanich word for smallpox.
K125. stóľα?kwá·mαş	K125. Stilliquamish tribe; Skagit tribe Geographic Location: River that runs from Rowan to Tulker Map: H Frame: 16.202	K133. sųxysá?meg'i	K133. Discovery Bay Geographic Location: West of Port Townsend Map: F2 Frame: 16.517

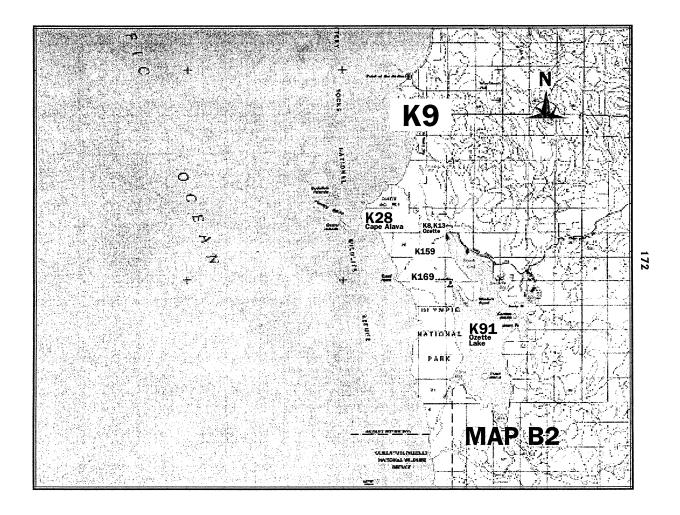
166		167		
K134. suşw̞fἀκψ̞fα-kwì? Attested Transcription: sx ^w fák ^w fək ^w i? Chemakum: ‡lóqo?olqʻo	K134. Hazel Point; for crossing Geographic Location: Southeast tip of Toandos Peninsula Map: K2 Frame: 16.283 Commentary: Consultant says this means 'where you cross over to the other side when traveling.'	K145. sxó?t+'αm' Modern Interpretation: sx ^w uk'əm' K146. sxó?o·tsαn'	K145. North Bay Geographic Location: At end of Case Inlet Map: O1 Frame: 16.199 K146. Creek just north of Brinnon River; Turner Creek	
K135. suxwłáwq'u Attested Transcription: sx ^w tówq' ^w	K135. Area near Mats Mats; diatomaceous earth Geographic Location: 1 - 1 1/2 miles north of Ludlow Map: K1 Commentary: In 1942, there was a lime deposit in this area. Montler has not recorded this, but there are cognates-see Montler 1996, p. 432.	Attested Transcription: sx ^w ú?ucən	Geographic Location: South of Jackson Cove Map: K2 Frame: 16.277 Commentary: Harrington's consultants said this cryptic statement: 'When Klallams used to lose one of their loved ones, it was never wanted to call his name anymore; they used sxό?o·lsαn', a tabooed name. /xwú?/ means "cry," and /ucən/ means "mouth."	
K136. susytácy αq'αm'ά' yα Modern Interpretation: sx ^w tay'q'əm'áyə Chemakum: t'ά?γαq'αm' áyuk'o Chemakum: tάqαtâ lq'o	K136. Longest spit in Kilisut Harbor region; duck net Geographic Location: East of Quimper Peninsula Map: F2 Frame: 16.439	K147. sχúm'â·mα;	K147. Samamish tribe Geographic Location: Lake Sammamish and eastern shore of Lake Washington Map: L2 Frame: 16.191	
K137. şuxytit; ţşe?nαŋ' Attested Transcription: sx ^w təčcé?nəŋ	K137. Beach between Jamestown and Dungeness Geographic Location: North of Jamestown Map:E Frame: 16.559 Commentary: Consultant says this means 'where you walk along the beach	K148. s'şw'út'is	K148. Long bank north of blackfish place Geographic Location: Near Green Point which is west of Port Angeles Map: E Frame: 16.526	
K138. swá·?lax Modern Interpretation: swá?ləx	by the edge of the water.' K138. Mount Baker Geographic Location: East of Bellingham Bay Map: A Frame: 16.186	K149. 5á5a∙y1·s Modern Interpretation: šəšáyəs	K149. Point of Arches Geographic Location: North of Ozette on west coast Map: B1 Frame: 16.693 Commentary: Language not indicated by Harrington in his field notes.	
K139. swán'αmα; Modern Interpretation: swán'əməš	K139. Swinomish tribe Geographic Location: Southern Padilla Bay Map: F1 Frame: 16.221	K149.1 ζάζαγὰs Modern Interpretation: šəšáyəs	K149.1 Willoughby Lake Geographic Location: East of Point of Arches Map: B1 Frame: 16.651, 16.666 Commentary: Harrington's speakers just say this is the name of a small lake near Point of Arches; the nearest small lake is Willoughby Lake.	
K140. sgwάyyi·?ht? Chemakum: tjt άttξα?t	K140. Lofall; where canoes are made Geographic Location: South of Port Gamble Map: K1 Frame: 16.357	K150. 5é?nuks	K150. Gloucester Geographic Location: In Port Townsend area Mao: F2 Frame: 16.756	
K141. sxwt+'á·yīm'á·† Attested Transcription: sx ^w X'ayəm'á†	K141. Olympic Mountains Geographic Location: 50 miles south of Port Angeles Map: J Frame: 16.617 Commentary: /kayəm/ means "for Klallam"	K150.1 sé?nukw, s Chemakum: sé?nukwá·tsq'o	Commentary: Exact location is not given for this word. K150.1 Gloucester Geographic Location: In Port Townsend area	
K142. sχψηί? <i>ἀy'α</i> Modern Interpretation: sx ^w ηί?áy'ə Chemakum: ts'ά?lisgå-l	K142. Coupeville Geographic Location: On south edge of Penn Cove on Whidby Island Map: F2 Frame: 16.471	K151. tαχγγά?	Map: F2 Frame: 16.433.2 Commentary: No etymology. K151. Tahuva	
K143. szytáy/αq'αm'αyα Attested Transcription: sz ^w táy'əqəm'áyə Chemakum: tαy'αq'αm'αyaq'o	K143. Spit opposite Gloucester Geographic Location: In Port Townsend area Map: F2 Frame: 16.423	Modern Interpretation: téx ^w yə?	Geographic Location: Across Hood Canal from Union Map: N Frame: 16.268	
Chemakum: suxwiαy'αq'αm'αyaq'o	Commentary: The location of Gloucester is not mentioned in Harrington's notes.	K151.1 tαχυγὰ? Modern Interpretation: táx ^w yə?	K151.1 Tahuya Geographic Location: Across Hood Canal from Union Map: N Frame: 16.268	
K144. sxα?q'αt Modern Interpretation: sxá?q'ət Chemakum: xα?q'α!q'o	K144. Bremerton Geographic Location: Southwest of Bainbridge Island Map: K2 Frame: 16.339	K152. tá-týis	K152. Destruction Island Geographic Location: Southwest of Hoh River Map: I Frame: 16.325 Commentary: Language not indicated.	
K144.1 χάq't Modern Interpretation: sχά?q'ət	K144.1 Bremerton Geographic Location: Southwest of Bainbridge Island Map: K2 Frame: 16.340	K153. támmał Attested Transcription: témeł	K153. Union; red-ocher place; red ocher Geographic Location: Southern shore of The Great Bend in Hood Canal. Map: N Frame: 16.268, 16.278	

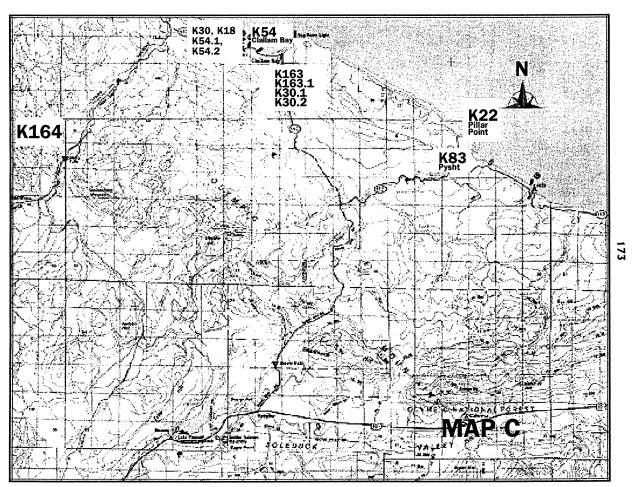
K154. t'á·q ^{rw} a·t'	K154. Point 1 mile south of Suez Geographic Location: Suez is southwest of Neah Bay Map: B1 Frame: 16.666
K154.1 t'άΚwa·t'	K154.1 Bay and home for fisherpeople in summer; Neah Bay Geographic Location: Neah Bay is in Makah region Map: B1 Frame: 16.691
K155. ťukwaqsû-s	K155. Site of logging camp in Neah Bay Region Geographic Location: Eastern part of Neah Bay Map: B1 Frame: 16.647
K156. túw'α··nuşy Modern Interpretation: tuw'ánəx ^w	K156. Twana; Twanoh Geographic Location: Southwest of Belfair Map: D1 Frame: 16.309
K156.1 tú-?a·-nuxw Modern Interpretation: tuw'ánəx ^w	K156.1 Twana; Twanoh Geographic Location: Southwest of Belfair Map: D1 Frame: 16.309 Commentary: Consultants mention that Twanoh State Park is on north shore, but it is on south shore. Belfair State Park is on north shore.
K157, t'u·wαq'a·ys Modern Interpretation: tuwəq'áys	K157. Place north of Point of Arches Geographic Location: Some distance north of Point of Arches Map: B1 Frame: 16.671 Commentary: Exact location is unknown at this point.
K158. wa?áts*	K158. Waatch; Village 2 miles south of hαt; 'άwαt' Geographic Location: Southwest of Neah Bay Map: B1 Frame: 16.664
K159. wá ·yà	K159. Village 1/2 mile south of Ozette Geographic Location: West of Ozette Lake Map: B2 Frame: 16.669
K160. χwάlla-?a-p Chemakum: χwάllα?αp-qʻo	K160. Manhattan Beach Geographic Location: Between Squamish Harbor and Thorndyke Bay Map: K1 Frame: 16.263
K161. xatł'san Modern Interpretation: xəX'sən Chemakum: tṣ'átł'uq'wá tṣit	K161. Clam bar near head of Sequim Bay; any clam bar Geographic Location: South of Jamestown Map: E Frame: 16.524 Commentary: Harrington implies that Klallam is a place name but never confirms.
K162. χαπχαπὰς' Modern Interpretation: χəmχəmáy'	K162. Hamahama River Geographic Location: Up Hood Canal, near Jamestown Map: E Frame: 16.645 Commentary: /xəmxəm/ means "top of salmon head," and /áy/ means "container."
K163. χαηί·nαt' Modern Interpretation: χəηίnət	K163. Klallam village where creeks meet on Clallam Bay Geographic Location: At east side of Clallam Bay Map: C Frame: 16.605
K163.1 χάηί·nιt Modern Interpretation: χəŋinət	K163.1 Klallam village where creeks meet on Clallam Bay Geographic Location: At east side of Clallam Bay Map: C Frame: 16.631

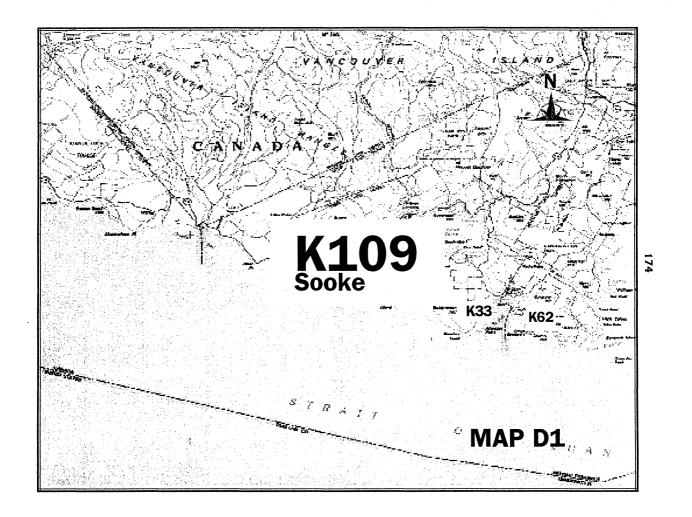
K164. Gettysburg Mountain Geographic Location: West of Brinnon Mountain; one of several mountains south of Clallam Bay	
14 A	
Map: C Frame:324	
K165. Between Port Discovery mouth and yuq'we'rec Geographic Location: At mouth of Discovery Bay	
Map: F2 Frame: 16.510	
K166. Creek south of Quilcene Bay	
Geographic Location: One of many creeks south of Quilcene Bay Map: K1 Frame: 16.297	
Commentary: /xwu?/ means "cry," and /ucən/ means "mouth."	
K167. Henderson Inlet	
Geographic Location: At southern end of Case Inlet Map: O2 Frame: 16.199	
K168. Shomamish tribe	
Geographic Location: Vashon Island	
Map: P1 Frame: 16.201	
K169. Site of former village 1/2 mile south of ways Geographic Location: 1 mile south of Ozette	
Map: B2 Frame: 16.669	
K170. Place on outside of Point Wilson Light Geographic Location: Northeast tip of Port Townsend	
Map: F2 Frame: 16.394	

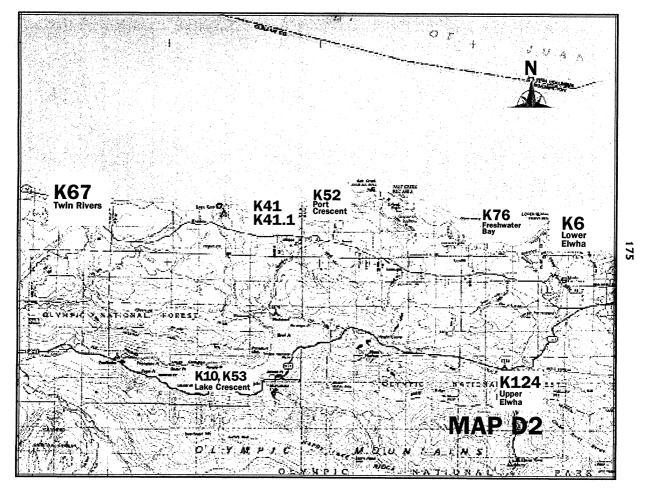


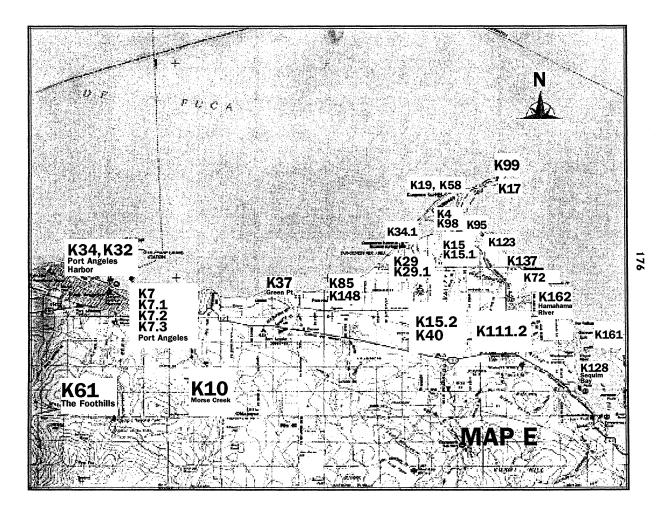


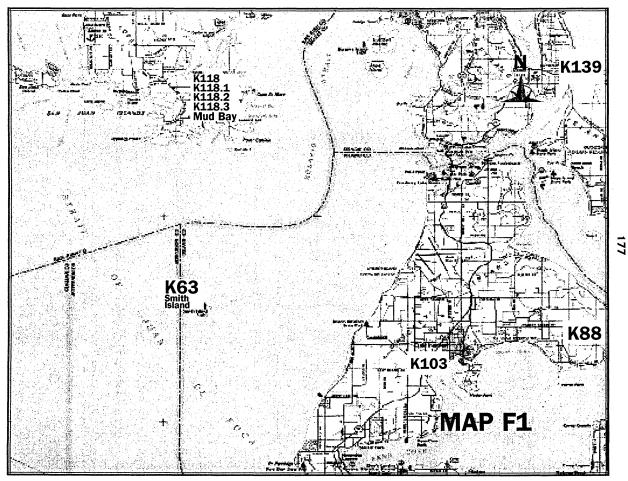


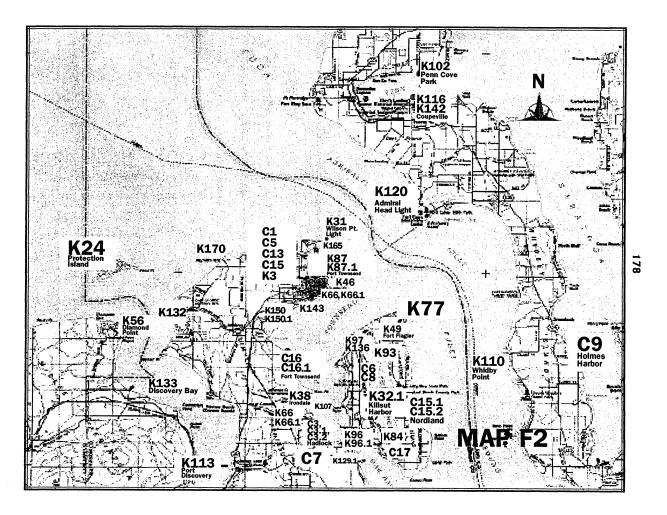


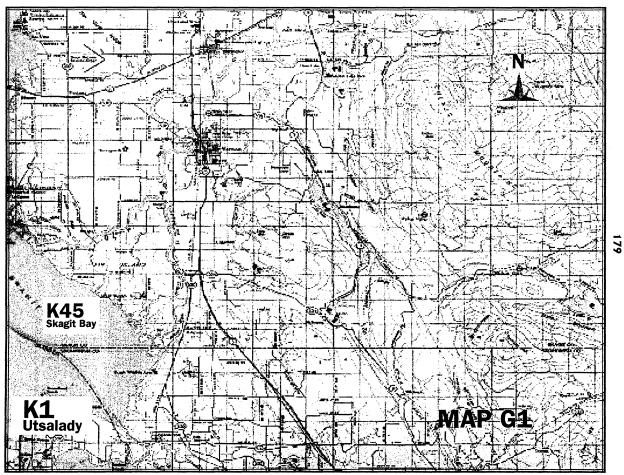


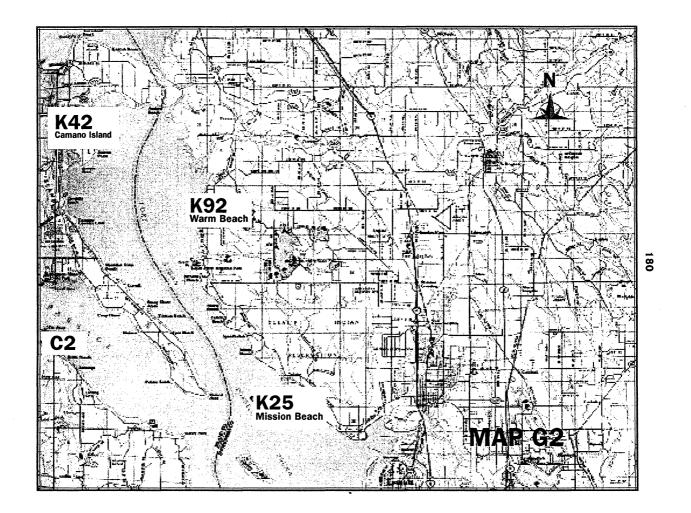


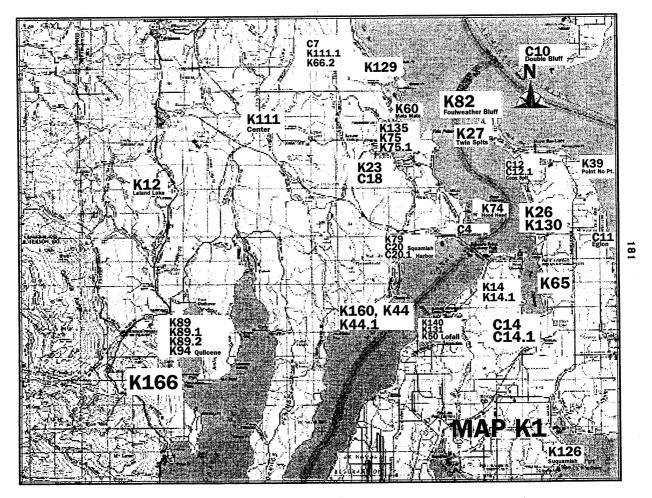


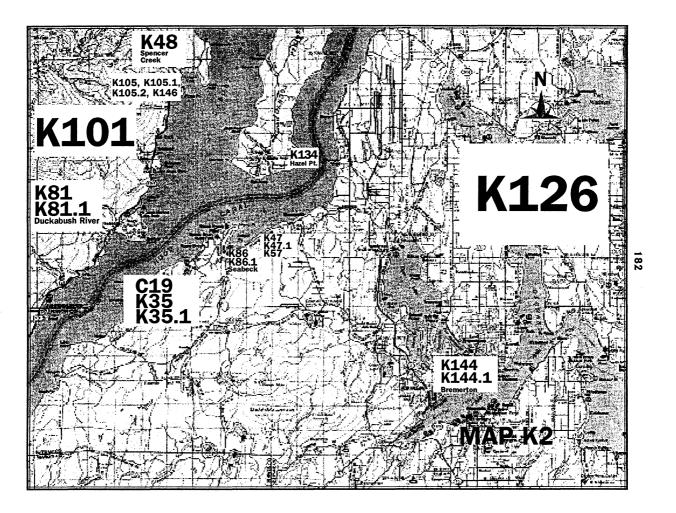


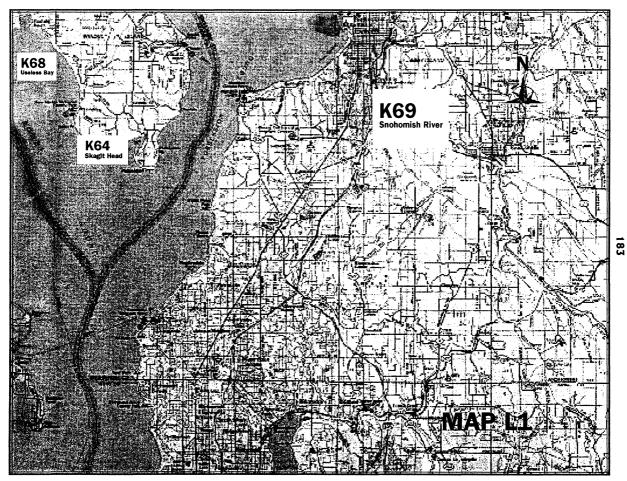












A Admiralty Head L. Ague Bach K.52 Alaska K.2 B Becher Bay K. Klulann Bernerton K.144 Brinnon River K. Creek jus Miniman Bernerton K.144 Brinnon River K. Creek jus Miniman Bernerton K.144 Brinnon River K. Creek jus Miniman Bernerton K.144 Cape Alava K.28 Cape Platery rocks 200 (acq. George K.1) Cape Scort K.51 Cape		
Admiralty Head L Agate Beach K52 Alaska K2 B Recher Bay Kallam Remotor K144 Brinnon Spener F Brinnon Mourali Brinnon River K creek jus C C C C Camano Island K Cape Alava K28 Cape Hautery rock 300 Cape George K1 Center K111 Chemakum Pavir Chemakum River Chemakum River Chemakum River Chemakum River Chemakum River Chemakum River Coon Spit C12 Coopeville K11 Crescent Lake K1 D D Destruction Island Diamond Point Discovery Bay K Dosswallips River Double Bluff C1 Duckabush River		
Admiralty Head I. Agate Beach K.5: Alaska K.2 B Beccher Ray Kiallam Rulainan Bremeton K.144 Brinnon Moural Brinnon River K creek jus C C Camano Island K Cape Alava K.28 Cape Plattery rock 300 Cape George K.1 Chemical Francisco Cape George K.1 Conjugation Francisco Cape George K.1 Conju		
Admiralty Head I. Agate Beach K.5: Alaska K.2 B Beccher Ray Kiallam Rulainan Bremeton K.144 Brinnon Moural Brinnon River K creek jus C C Camano Island K Cape Alava K.28 Cape Plattery rock 300 Cape George K.1 Chemical Francisco Cape George K.1 Conjugation Francisco Cape George K.1 Conju		
Admiralty Head I Agate Beach K.S. Alasta K.2 B Recher Bay Kalalam Bremetron K.144 Brinnon River K. creck jus C Camano Island R. Cape Alava K.28 Cape Plattery rock 300 Cape George K.I. Chemer K.111 Chemakum Parin Ch		
Admiralty Head I Agate Beach K.S. Alasta K.2 B Recher Bay Kalalam Bremetron K.144 Brinnon River K. creck jus C Camano Island R. Cape Alava K.28 Cape Plattery rock 300 Cape George K.I. Chemer K.111 Chemakum Parin Ch		
Admiralty Head I Agate Beach K.S. Alasta K.2 B Recher Bay Kalalam Bremetron K.144 Brinnon River K. creck jus C Camano Island R. Cape Alava K.28 Cape Plattery rock 300 Cape George K.I. Chemer K.111 Chemakum Parin Ch		Α
Ague Beach K5. Alaska K2 B Beccher Bay Klailam Klailam Bremetton K14 Brinnon Spencer Brinnon River K creek jus C C Camano Island K Cape Alava K28 Cape Flatery nock 300 Cape George K1 Cape K11 Chemakum Prair Chemakum Wale Claim Bay K5. Klailam Rinnon River K Cape Coort K51 Coopeville K11 Crescent Lake K1 D Destruction Island Diamond Point Discovery Bay K Double Bifff C1 Discovery Bay Chemakum River Double Biff C1 Discovery Bay Chemakum River Double Bifff C1 Discovery Bay Chemakum River Chemakum River Chemakum River Chemakum Valle Classes Creek K2 Conspired C1 C		
Again Beach K5. Alaska K2 B Beccher Bay Kialiam Brementon K144 Brinnon Spencer Brinnon Nountai Brinnon River K creek jus C C Camano Island K Cape Alava K28 Cape Flatery rock 300 Cape George K1 Cape Stort K51 Chemakum Rver Chemakum Rver Chemakum Walte Clalam Bay K5. Kialiam region K Kialiam Rinnon River K Creek L3 Coop Flatery rock 300 Cape George K1 Cape Stort K51 Chemakum Rver Chemakum Walte Classed Creek K2 Coop Filt C12 Coop		Admiralty Head L
B Beccher Bay Klallam Richard Mountain Brementon K14 Merinnon Spencer Brinnon Niere K creek jus C C Camano Island. K Cape Alava K28 Cape Flatery rock 300 Cape George K1 Cape Stott K51 Cener K111 Chemakum Prair Chemakum Walle Clallam Bay K5 Klallam Richard K28 Cape Clever Richard K28 Cape Clever Richard K38 Cape Clava K28 Cape Flatery rock 300 Cape George K1 Cape Stott K51 Cener K111 Chemakum Prair Chemakum Walle Clallam Bay K5 Klallam Richard K20 Cape George K1 Cape Cock K51 Conesive III Chemakum Walle Clallam Bay K5 Klallam Richard Richard K20 Cape George K1 Cape Flatery rock 300 Cape George K1		Agate Beach K5
Beccher Bay Klallam Bremenon K 144 Brinnon Mountai Brinnon River K creck jus TLM TSPIM TOPIM TOP		Alaska K 2
Beccher Bay Klallam Bremenon K 144 Brinnon Mountai Brinnon River K creck jus TLM TSPIM TOPIM TOP		
Beccher Bay Klallam Bremenon K 144 Brinnon Mountai Brinnon River K creck jus TLM TSPIM TOPIM TOP		В
Kiallam Bremetton K 144 Brinnon Spencer Brinnon Mountain Brinnon River K creek jus Cape Plattery rock 300 Cape George K 1 Cape Scott K 51 Center K 111 Chemakum Prair Chemakum Valet Clallam Bay K 5 Kiallam region F Cape Scott K 51 Center K 111 Chemakum Valet Clallam Bay K 5 Kiallam region F Cape Scott K 51 Conspired K 1 Crescent Lake K 1 D D Destruction Islam Diamond Point Discovery Bay K Dosewallips River Double Bluff C 1 Duckabush River Dungeness area insis beach be		_
Kiallam Bremetton K 144 Brinnon Spencer Brinnon Mountain Brinnon River K creek jus Cape Plattery rock 300 Cape George K 1 Cape Scott K 51 Center K 111 Chemakum Prair Chemakum Valet Clallam Bay K 5 Kiallam region F Cape Scott K 51 Center K 111 Chemakum Valet Clallam Bay K 5 Kiallam region F Cape Scott K 51 Conspired K 1 Crescent Lake K 1 D D Destruction Islam Diamond Point Discovery Bay K Dosewallips River Double Bluff C 1 Duckabush River Dungeness area insis beach be		Beecher Bay
Brementon K144 Brinnon Spencer Brinnon Mountain Brinnon River K creek jus C C C Camano Island K Cape Alava K28 Cape Flatery rock 300 Cape George K1 Cape Scott K51 Center K111 Chemakum Prair Chemakum Valle Clallam Bay K5 Klallam region K Classet Creek K2 Cono Spit C12, Cono Spit C12, Cono Spit C12, Coupeville K11 Crescent Lake K1 D D Destruction Island Diamond Point Discovery Bay K Dossewallips Rive Double Bluff C1 Duckabush River Dungeness area insie beach be		
Brinnon Spencer Brinnon Mountain Brinnon River K creek jus C C Camano Island K Cape Alava K 28 Cape Flattery rock 300 Cape George K1 Cape Scott K 51 Center K 111 Chemakum River Chemakum Valle Clallam By K5 Klallam region R Classet Creek K2 Coon Spit C 12 Coupeville K 11 Crescent Lake K1 D D Destruction Islan Diamond Point Discovery Bay K Dosewallips Rive Double Bluff C 1 Duckabush River Dungeness area insite		
Spencer. Brinnon Mountail Brinnon River K creek jus C C Camano Island K Cape Alava K.28 Cape Flattery rock 300 Cape George K1 Cape Scott K51 Center K111 Chemakum River Chemakum Valle Clallam Bay K5 Klallam region K Classet Creek K2 Coon Spit C12, Coupeville K11 Crescent Lake K1 D D Destruction Island Diamond Point Discovery Bay K Dosewallips Rive Double Bluff C1 Duckabush River Dungeness area insie		Bremerton K144
Brinnon River K creek jus C C Camano Island K Cape Alava K28 Cape Flattery rock 300 Cape George K1 Cape Scott K511 Chemakum Prair Chemakum Valle Clallam Bay K5 Klallalm region R Classet Creek K1 Crescent Lake K1 Crescent Lake K1 D D Destruction Island Diamond Point Discovery Bay K Dosewallips Rive Double Blaff C1 Duckabush River D Dungeness area insibeach be		
Brinnon River K creek jus C C Camano Island K Cape Alava R28 Cape Platery rock 300 Cape George K1 Cape Scott K51 Center K111 Chemakum River Chemakum Valle Clallam Bay K5 Klallam region F Classet Creek K2 Coon Spit C12 Coupeville K11 Crescent Lake K1 D Destruction Island Diamond Point Crescent Lake K1 D D Destruction Island Diamond Point Diamond Point Diamond Point Doukabush River Double Bliff C1 Doukabush River Dungeness area insis beach be		Spencer
C C Camano Island K Cape Alava K28 Cape Flattery rock 300 Cape George K1 Cape Scott K51 Cemter K111 Chemakum Prain Chemakum River Chemakum Valle Clallam Bay K5 K5 Klallam region R Casea Creek K2 Coon Spit C12, Coupeville K11 Crescent Lake K1 D Destruction Islan Diamond Point Discovery Bay K Dosewallips River Double Bluff C1 Duckabush River Dungeness area insis beach be		Brinnon Mountain
C Camano Island K Cape Alava K 28 Cape Flattery rock 300 Cape George K 1 Cape Scott K51 Center K 111 Chemakum Prair Chemakum Nate Chemakum Vate Chemakum Vate Classet Creek K2 Coon Spit C12 Coupeville K11 Crescent Lake K1 D D Destruction Island Diamond Point Discovery Bay K Dosewallips Rive Double Bliff C1 Duckabush River D Dungeness area inside beach be		Brinnon River K
Camano Island K Cape Alava K 28 Cape Hattery rock 3:00 Cape George K1 Cape Scott K51 Center K 111 Chemakum Prairi Chemakum River Chemakum Riv		creek jus
Camano Island K Cape Alava K 28 Cape Hattery rock 3:00 Cape George K1 Cape Scott K51 Center K 111 Chemakum Prairi Chemakum River Chemakum Riv		
Cape Alava K28 Cape Flattery rock 300 Cape Scott K51 Center K111 Chemakum Prain Chemakum River Chemakum Valle Clallam Bay K5 Klallam region K Classet Creek K2 Coon Spit C12 Coupeville K11 Crescent Lake K1 D D Destruction Island Diamond Point Discovery Bay K Dosewalligs River Double Bluff C1 Duckabush River Dungeness area insic beach be		С
Cape Alava K28 Cape Flattery rock 300 Cape Scott K51 Center K111 Chemakum Prain Chemakum River Chemakum Valle Clallam Bay K5 Klallam region K Classet Creek K2 Coon Spit C12 Coupeville K11 Crescent Lake K1 D D Destruction Island Diamond Point Discovery Bay K Dosewalligs River Double Bluff C1 Duckabush River Dungeness area insic beach be		
Cape Flattery rock 300 Cape George K1 Cape Scott K51 Center K111 Chemakum Prain Chemakum Valle Clallam Bay K5 Klallam region K Classet Creek K2 Coon Spit C12 Coupeville K11 Crescent Lake K1 D Destruction Island Diamond Point Discovery Bay K Dosewallips Rive Double Bluff C1 Duckabush River Dungeness area insis beach be		Camano Island K
TOUR TOUR TOUR TOUR TOUR TOUR TOUR TOUR		Cape Alava K28
Cape George K1 Cape Scott K51 Chemakum Prairi Chemakum Walle Clallam Bay K5 Klallam region K Classet Creek K2 Coon Spit C12 Coupeville K11 Crescent Lake K1 D Destruction Island Diamond Point Discovery Bay K Dosewallips Rive Double Bluff C1 Duckabush River Dungeness area insis beach be		
September 1997 September 1997		rock 300
Center K111 Chemakum Prairi Chemakum River Chemakum Valle Clallam Bay K5 Klallam region k Classet Creek K2 Coon Spit C12, Coupeville K11 Crescent Lake K1 D Destruction Island Diamond Point Discovery Bay K Dosewallips River Double Bluff C1 Duckabush River Dungeness area insideach be		Cape George K I
Chemakum Prairi Chemakum River Chemakum Nale Calaset Creek K2 Coon Spit C12, Coupeville K11 Crescent Lake K1 D Destruction Islam Diamond Point Discovery Bay K Dosewallips River Double Bluff C1 Duckabush River Dungeness area insignate the control of the contr		
Chemakum River Chemakum Valle Clallam Bay K5 Klallam region R Classet Creek K2 Coon Spit C12, Coupeville K11 Crescent Lake K1 D Destruction Islanc Diamond Point Discovery Bay K Dosewallips River Double Bluff C1 Duckabush River Dungeness area insis beach be		
Chemakum Valle Clallam Bay K5 Klallam region F Classet Creck K2 Coon Spit C12, Coupeville K11 Crescent Lake K1 D Destruction Island Diamond Point Discovery Bay K Dosewallips River Double Bluff C1 Duckabush River Dungeness area insideach be		
Clallam Bay K5 Klallam region K Classet Creek K2 Coon Spit C12, Coupeville K11 Crescent Lake K1 D Destruction Island Diamond Point Discovery Bay K Dosewallips Rive Double Bluff C1 Duckabush River Dungeness area insideach be		
Klallam region R Classet Creek K2 Coon Spit C12, Coupeville K11 Crescent Lake K1 D D Destruction Island Diamond Point Discovery Bay K Dosewallips Rive Double Bluff C1 Duckabush River D Dungeness area insidebach be		Clallam Bay K5
region is Classet Creek K2 Coon Spit C12, Coupeville K11 Crescent Lake K1 D Destruction Island Diamond Point Discovery Bay K Dosewallips River Double Bluff C1 Duckabush River Dungeness area inside beach be		Klallam
Coon Spit C12, Coupeville K11 Crescent Lake K1 D Destruction Island Diamond Point Discovery Bay K Dosewallips River Double Bluff C1 Duckabush River Dungeness area insigned beach be		region k
Coupeville K11 Crescent Lake K1 D Destruction Island Diamond Point Discovery Bay K Dosewallipsi Rve Double Bluff C1 Duckabush River Dungeness area insis		Classet Creek K2
D Destruction Islant Diamond Point Discovery Bay K Dosewallips Rive Double Bluff C1 Duckabush River Dungeness area insis		Coon Spit C12,
D Destruction Island Diamond Point Discovery Bay K Dosewallips Rive Double Bluff C1 Duckabush River Dungeness area insis		Coupeville K11
Destruction Island Diamond Point Discovery Bay K Dosewallips River Double Bluff C1 Duckabush River Dungeness area insis		Crescent Lake K
Destruction Island Diamond Point Discovery Bay K Dosewallips River Double Bluff C1 Duckabush River Dungeness area insis		
Diamond Point Discovery Bay K Dosewallips C L Double Bluff C L Duckabush River Dungeness area inside the beach be		D
Diamond Point Discovery Bay K Dosewallips C L Double Bluff C L Duckabush River Dungeness area inside the beach be	是一个一个一个一个一个一个一个一个一个一个一个一个一个一个一个一个一个一个一个	
Discovery Bay K Dosewallips Rive Double Bluff C1 Duckabush River Dungeness area insis beach be		
Dosewallips Rive Double Bluff C1 Duckabush River Dungeness area insic beach be	The state of the s	
Double Bluff C1 Duckabush River Dungeness area inside beach be		Discovery Bay K
Duckabush River Dungeness area insi beach be		Dosewallips Rive
Dungeness area inside the peach be		
area inside the control of the contr		Duckabush River
area inside beach be		Dunganoss
beach be		
butt ed		heach he
		butt end

```
ight K120
       town at west side of K33
       town at east side of K62
         K144.1
       Creek K48
        K105, K105.1, K105.2
        north of K146
       42
       yards off K11, K11.1
32
        K111.1
        K66.2
         C7, K66.2
       village where creeks meet K163
       30
       C12.1
       6, K142
       10, K53
        K152
       K56
       133
        K101
       K81, K81.1
       de spit K58
       tween Jamestown and Dungeness K137
       of K34.1
cemetary site near K123
```

```
lighthouse K17
    marshy ground west of K29, K29.1
Old Town K15, K15.1
     River K15.2
            main tributary K40
     Spit K19
     Spit tip K99
     spit west of K98
     village at butt end of
            spit K4
Duwamish K71
E
Eglon C11
Elk Island K107
Elwha K6
     Upper K124
Ennis Creek K7.1
F
Fort Flagler K49
Foulweather Bluff K82
     marsh south of K130
Freshwater Bay K76
G
Gettysburg Mountain K164
Gettysburg River K41.1
     point west of K30.1, K30.2
Gloucester K150, K150.1
Green Point K37
     blackfish place near K85
     long bank north of blackfish place K148
Н
Hadlock C3, C3.1, C3.2
     alcohol plant K3
Halfway Point K55
Hamahama River K162
Hawk's Hole K14, K14.1
Hazel Point K134
Henderson Inlet K167
Holmes Harbor C9
Hood Canal C20.1
     region K44.1
     tribename of region K44
```

Hood Head K74

I	0	R
Irondale K38	Oak Bay	Racer's Cove
creek just north of K66.1	area north of K129.1 marsh between Mats Mats and Oak Bay K129	marsh north of K26
J	south of C18 Olympia K121, K121.1, K121.2	S
Jamestown K72	Olympic Mountain Range K5, K141	Sahewamish K100, K100.1
beach between Jamestown and Dungeness K137	Ozette K8, K13 village 1/2 south of K159	Samamish tribe K147
	village one mile south of K169	Scow Bay K32.1
K	Ozette Lake K91	channel at end of K96, K96.1
		mouth K97
Kilisut Harbor K32.1	Р	south end of C17 spit on west side of K84
channel at south end of K96, K96.1	1	Seabeck K86, K86.1
longest spit in region K136	Penn Cove Park K102	creek between Seabeck and red-ocher place K57
mouth K97	Pillar Point K22	creek six miles south of K35, K35.1
small spit of C6	Point No Point K39	creek south of C19
south end of C17	Point of the Arches K149	Seattle K16, K16.1
spit of, small neck clams C8 spit on west side of K84	north end of beach K9	Sekiu K54.1, K54.2
spit on west side of Ko4	place north of K157	Sequim Bay K128
•	Port Angeles K7, K32	bank east of spit K95
L	butt end of spit K34	clam bar near head of K161
	Foothills K61	Sequim Prairie K111.2
Leland Lake K12	just east of papermill K7.3	Shomamish tribe K 168
Little Beef Creek K47, K47.1 Little Boston C14.1	papermill at K7.2 village between Port Angeles and Pysht K41	Skagit K116 Skagit Bay K45
Lofall K50	Port Crescent K52	point across K88
creek north of K131	Port Discovery K113	Skagit Head K64
Lynch Cove K80	between mouth and spit K165	Skihwamish K119, K119.1
29.00. 2070 1100	Port Gamble C14.1	Skunk Island K107
M	Coon Spit north of C12, C12.1	Skykomish River 114
M	sawmill site C14	Smith Island K63
Manhattan Beach K160	Port Ludlow K75	Snohomish River K69
Mats Mats K60, K140	region behind C18, K23	Snoqualmie Falls K 106
area near K135	Bay K75.1	Snoqualmu K107
marsh between Mats Mats and Oak Bay K129	Port Townsend K87, K87.1	Sooke K109
Middle Creek K65	cannery site C15	Squamish Harbor C20, K79
Mission Beach K25	creek south of K66	Squaxin Island K104, K104.1, K104.2
Morse River K10	creek south of spit which is west of C5 Fort Townsend C16, C16.1	Steilacoom K36 Stilliquamish K125, K125.1, K125.2
Mount Baker K138	papermill C1	Strawberry Point K88
Mount Rainier K78	Point Wilson Light K31	Shawoony rome 1800
Mount Turner K105, K105.1, K105.2	place outside of K170	Stuckamish River K122
14 11 1 WEG WEG 1	Sherman's Spit K46	tribe K122.1, K122.2, K122.3
Muckleshoot K59, K59.1	spit opposite Gloucester K143	, ,
Mud Bay K118, K118.1, K118.2, K118.3	spit south of army station at C13	Suez K21, K21.1
	Portage Canal K127, K127.1	point one mile south of K154
N	Protection Island K24	Suquamish K126
	Puyallup K112, K112.1, 112.2	
Neah Bay K43, K154.1	Pysht K83	Swinomish tribe K139
site of logging camp in region K155		at Oak Harbor K103
Nisqually K115, K115.1	Q	
Nootka tribe K90 Nordland C15.1, C15.2		T
second spit north of K93	Quartermaster K73, K73.1	
spit north of K77	Quilcene K89, K89.1, K89.2	Tahuya K151, K151.1
North Bay K145	Quilcene Bay K94	Tatoosh Island K117
•	creek south of K166	Termination Point C4

Twana K156, K156.1 Twin River K67 village six miles west of K18
Twin Spits K27

U

Union K70, K70.1, K70.2, K153 Useless Bay K68 Utsalady K1

W

Waatch K158
Warm Beach K92
Whidby Island
peninsula on C2
Whidby Point K110
Willoughby Lake K149.1

References

Mills, Elaine L. (Ed.). (1981). The Papers of John Peabody Harrington in the Smithsonian Institution 1907-1957, A Guide to the Field Notes: Native American History, Language and Culture of Alaska/Northwest Coast. (Vol. 1). Millwood, NY: Kraus International Publications.

Montler, Timothy. (1997). Klallam field notes.

Montler, Timothy. (1995). <u>Learning NəxwsXayəmúcən: Materials for Learning and Teaching the Klallam Language</u>. Unpublished manuscript.

Pullum, Geoffrey K., & Ladusaw, William A. (1986). Phonetic Symbol Guide. Chicago: University of Chicago Press.

Smithsonian Institution. (1981). The Papers of John Peabody Harrington in the Smithsonian Institution, Part One, Alaska/Northwest Coast. (Reel 16). [Microfilm]. (Available from Kraus Microform, Millwood, NY).