New World Silverside (Family Atherinopsidae) Diversity in North Carolina By the NCFishes.com Team

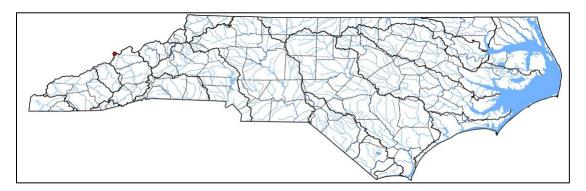
Atherinopsidae is a small family comprising six species in North Carolina (Table 1). The common name, silversides, refers to a distinct silver stripe on the side, which often reflects sunlight like a mirror when these fishes turn near the water surface (Rohde et al. 2009). Silversides are generally delicate, slender, laterally compressed, and translucent (Rohde et al. 2009). Maximum length is approximately 125 mm (5 inches) and most silversides live only one year.

Table 1. Species of silversides found in or along the coast of North Carolina.

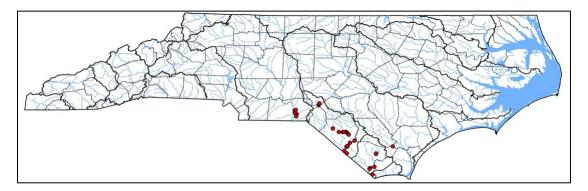
Scientific Name/	Scientific Name/
American Fisheries Society Accepted Common Name	American Fisheries Society Accepted Common Name
Labidesthes sicculus - Brook Silverside	Menidia beryllina - Inland Silverside
Labidesthes vanhyningi - Southern Brook Silverside	Menidia extensa - Waccamaw Silverside
Membras martinica - Rough Silverside	Menidia menidia - Atlantic Silverside

Waccamaw Silverside is often referred to as skipjack or glass minnow because of its translucency. But as we have learned, each species has its own scientific (Latin) name which actually means something (please refer to The Meanings of the Scientific Names of Silversides, page 10) along with an American Fisheries Society-accepted common name (Table 1; Page et al. 2013).

Silversides may be found from Hot Springs in Madison County to Hatteras Village in Dare County (Maps 1-6) occurring in fresh and salt water environments, but are most abundant inhabiting our coastal rivers, estuaries, and offshore (Tracy et al. 2020; NCFishes.com). [Please note: Tracy et al. (2020) may be downloaded for free at: https://trace.tennessee.edu/sfcproceedings/vol1/iss60/1.]



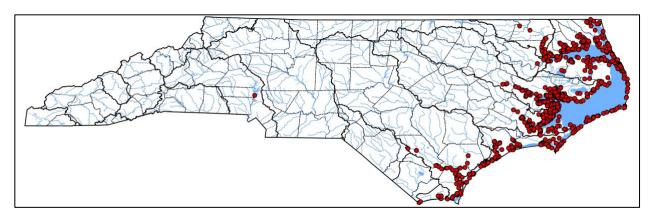
Map 1. Distribution of Brook Silverside, *Labidesthes sicculus*, in North Carolina. Map originally appeared in Tracy et al. (2020).



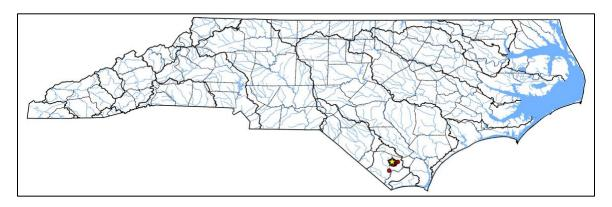
Map 2. Distribution of Southern Brook Silverside, *Labidesthes vanhyningi*, in North Carolina. Map originally appeared in Tracy et al. (2020).



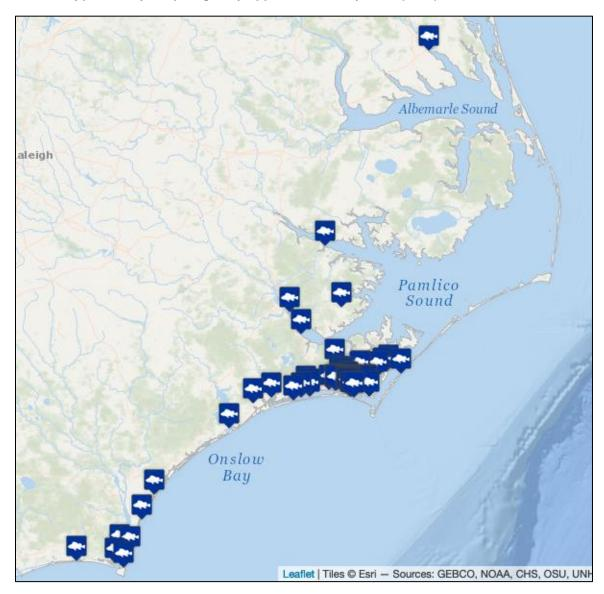
Map 3. Distribution of Rough Silverside, *Membras martinica*, in North Carolina. Map based upon vouchered specimens at the North Carolina Museum of Natural Sciences; accessed 12/11/2020.



Map 4. Distribution of Inland Silverside, *Menidia beryllina,* in North Carolina. Map originally appeared in Tracy et al. (2020).



Map 5. Distribution of Waccamaw Silverside, *Menidia extensa,* in North Carolina. Yellow star denotes the type locality. Map originally appeared in Tracy et al. (2020).



Map 6. Distribution of Atlantic Silverside, *Menidia menidia*, in North Carolina. Map based upon vouchered specimens at the North Carolina Museum of Natural Sciences; accessed 12/11/2020.

Rough Silverside, Inland Silverside, and Atlantic Silverside are found along the coast (Maps 3-6), but Inland Silverside has also been found as far upstream as near Elizabethtown (Cape Fear basin), near Greenville (Tar basin), and near Murfreesboro on the Meherrin River (Chowan basin) and was recently found in Lake Norman (Tracy et al. 2020; Map 4). [Note: see Supplemental Maps 1-3, page 11, showing North Carolina's 100 counties, 21 river basins, and 4 physiographic regions.] The Waccamaw Silverside is endemic to Lake Waccamaw, Columbus County and is found nowhere else in the world. It was described by Hubbs and Raney in 1946. Because of its limited distribution and potential anthropogenic impacts upon its habitat and water quality, Waccamaw Silverside is listed as Federally Threatened (Krabbenhoft et al. 2005; NCAC 2017; NCNHP 2020; NCWRC 2017).

Until 1995 no species of *Labidesthes* were known to occur in North Carolina. Southern Brook Silverside is a recent, natural, immigrant to North Carolina from South Carolina. It was first discovered in North Carolina in 1995 in the Waccamaw River, Waccamaw basin (Moser et al. 1998). Since then, it has naturally dispersed into Lake Waccamaw, where it now co-occurs with the Waccamaw Silverside, in the Waccamaw River, and throughout the Lumber, lower Yadkin, and lower Cape Fear basins (Map 1). In North Carolina, Southern Brook Silverside is now at the northern limit of its range along the Atlantic slope in North Carolina (Werneke and Armbruster 2015).

Similar to Southern Brook Silverside, Brook Silverside is also a recent, natural, immigrant to North Carolina after swimming upstream from Tennessee. It was first discovered in North Carolina in 2012 by North Carolina Wildlife Resources Commission staff in the mainstem of the lower French Broad River in Madison County, French Broad basin (Tracy et al. 2020). So far, this is it only known occurrence in the state (Map 2).


The identification of silversides is relatively straight-forward. Key characteristics for their proper identification include the shape of the snout; scale textures; positioning of the origin of the spinous dorsal fin in relation to the origin of the anal fin; the number of anal fin rays; and their geographical distribution (please refer to the Identification Key to the Species of Silversides (Family Atherinopsidae) in North Carolina. However, several species can co-occur within the same habitats at the same time, such as Inland Silverside and Atlantic Silverside, rendering field identifications a challenge.

If you have troubles with your identifications, just send us (https://ncfishes.com/contact/) an e-mail and include as many quality digital photographs as you can along with all the pertinent locality descriptors so that we will know from where the fish came.

Identification Key to the Species of New World Silversides (Family Atherinopsidae) in North Carolina

(Please refer to NCFishes.com for pictures and identifying characteristics for all species) (Identification key adapted from Chernoff (2002) and Rohde et al. (2009))

- 1b. Snout rounded when viewed from above, snout length shorter than or equal to width of the eye. Lateral scale series 34-50. Predorsal scales 14-23. Anal fin rays 14-24. Found in coastal, estuarine, and marine waters (except Inland Silverside which has been recently found in Lake Norman)3






Figure 1. Top – Brook Silverside; Bottom – Southern Brook Silverside. Brook Silverside photograph courtesy of the North American Native Fishes Association.

- 3a. Posterior margins of scales finely scalloped and rough to the touch. Dorsum peppered with melanophores. Rostral sensory system present with pits, pores, depressions, or tubes. Lateral axillary scale of pelvic fin well developed, greater than or equal to 1/3, usually greater than or equal to 1/2 length of fin. Origin of spinous dorsal fin anterior to anal-fin origin (Figures 2 and 3). Basal third of soft dorsal and anal fins heavily scaledRough Silverside, *Membras martinica*

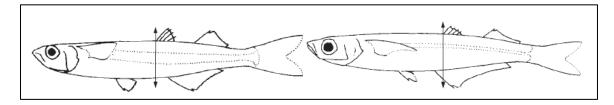


Figure 2. Left – Origin of spinous dorsal fin anterior to anal fin origin; Right – Origin of spinous dorsal fin posterior to anal fin origin. Illustration courtesy Chernoff (2002).




Figure 3. Rough Silverside with red bar showing the origin of the spinous dorsal fin anterior to anal fin origin. Photograph by Zachary Randall, Florida Museum (UF 238456), courtesy of the U.S. Geological Survey (Fuller 2020).



Figure 4. Waccamaw Silverside.

- 5b. Origin of spinous dorsal fin anterior to vertical through anus (Figure 6). Anal fin rays 15-18 (range 15-19). Scale rows on nape 14-16 (range 14-17)......Inland Silverside, *Menidia beryllina*




Figure XXX. Atlantic Silverside. Photograph courtesy of the Smithsonian Tropical Research Institute's Shorefishes of the Greater Caribbean online information system, https://biogeodb.stri.si.edu/caribbean/en/pages/random/4339, accessed 02/18/2021.




Figure 6. Inland Silverside with red bar showing the origin of the spinous dorsal fin anterior to vertical through anus. Photograph by Zachary Randall, Florida Museum (UF 237973), courtesy of the U.S. Geological Survey (Fuller et al. 2020).

Glossary

(Adapted from Rohde et al. (2009))

- Hypural plate Expanded bones that form the support for the caudal fin rays. The end of the plate usually appears as a crease across the caudal peduncle.
- Nape Anterior portion of the back immediately behind the head and before the dorsal fin
- Predorsal Scales Scales anterior to the dorsal fin
- Rostral Sensory System Sensory system atop the head near the snout, consisting of pits, pores, depressions, or tubes.

Standard Length – Distance from the anteriormost point on a fish to the hypural plate.

References

- Chernoff, B. (FAO 2002). 2002. Atherinopsidae. New World Silversides. pp 1090-1103. Carpenter, K.E. (ed.). The living marine resources of the Western Central Atlantic. Volume 2. Bony fishes part 1 (Acipenseridae to Grammatidae). Food and Agriculture Organization of the United Nations, Rome, Italy. 4099p. (Available at: FAO 2002).
- Fuller, P. 2020. *Membras martinica* (Valenciennes in Cuvier and Valenciennes, 1835): U.S. Geological Survey, Nonindigenous Aquatic Species Database, Gainesville, FL, https://nas.er.usgs.gov/queries/FactSheet.aspx?SpeciesID=320, access date: 12/11/2020.
- Fuller, P., L. Nico, and M. Neilson. 2020. *Menidia beryllina* (Cope, 1867): U.S. Geological Survey, Nonindigenous Aquatic Species Database, Gainesville, FL, https://nas.er.usgs.gov/queries/fctseet.aspx?SpeciesID=321, access date: 12/11/2020.
- Hubbs, C.L., and E.C. Raney. 1946. Endemic fish fauna of Lake Waccamaw, North Carolina. Miscellaneous Publications. Museum of Zoology, University of Michigan. No. 65. 31p.
- Krabbenhoft, T.J., F. C. Rohde, and J.M. Quattro. 2005. Threatened fishes of the world: *Menidia extens*a (Hubbs and Raney 1946) (Atherinopsidae). Environmental Biology of Fishes. 73:48.
- Menhinick, E.F. 1991. The freshwater fishes of North Carolina. North Carolina Wildlife Resources Commission, Raleigh, NC. 227p.
- Moser, M.L., F.C. Rohde, R.G. Arndt, and K.W. Ashley. 1998. Occurrence of the Brook Silverside, *Labidesthes sicculus* (Atheriniformes: Atherinidae), in North Carolina. Brimleyana 25:135-139.
- North Carolina Administrative Code (NCAC). 2017. Subchapter 10I Endangered and threatened species. Amended effective October 01, 2017. North Carolina Administrative Code. Raleigh, NC.
- North Carolina Natural Heritage Program (NCNHP). 2020. Natural Heritage Program list of rare animal species of North Carolina 2018. North Carolina Natural Heritage Program. North Carolina Department of Natural and Cultural Resources. Raleigh, NC. 167p.
- North Carolina Wildlife Resources Commission (NCWRC). 2017. Protected wildlife species of North Carolina. North Carolina Wildlife Resources Commission. Raleigh, NC. 9p.

- Page, L.M., H. Espinosa-Pérez, L.T. Findley, C.R. Gilbert, R.N. Lea, N.E. Mandrak, R.L. Mayden, and J.S. Nelson. 2013. Common and scientific names of fishes from the United States, Canada, and Mexico. 7th edition. American Fisheries Society, Special Publication 34, Bethesda, MD. 384p.
- Rohde, F.C., R.G. Arndt, J.W. Foltz, and J.M. Quattro. 2009. Freshwater fishes of South Carolina. University of South Carolina Press, Columbia, SC. 430p.
- Scharpf, C. 2014. Cope headscratcher #6: *Labidesthes sicculus*, August 27, 2014 (https://etyfish.org/name-of-the-week2014/).
- Tracy, B. H., F.C. Rohde, and G.M. Hogue. 2020. An annotated atlas of the freshwater fishes of North Carolina. Southeastern Fishes Council Proceedings No. 60. 198p. (Available at: https://trace.tennessee.edu/sfcproceedings/vol1/iss60/1).
- Werneke, D.C., and J.W. Armbruster. 2015. Silversides of the genus *Labidesthes* (Atheriniformes: Atherinopsidae). Zootaxa 4032:535-550.

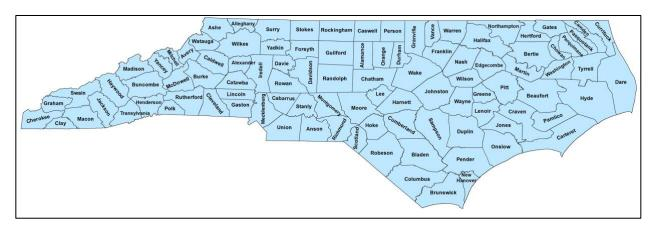
The Meanings of the Scientific Names of Silversides

Adopted from the ETYFish Project by Christopher Scharpf and Kenneth J. Lazara, accessed December 08, 2020, https://etyfish.org/atheriniformes1/

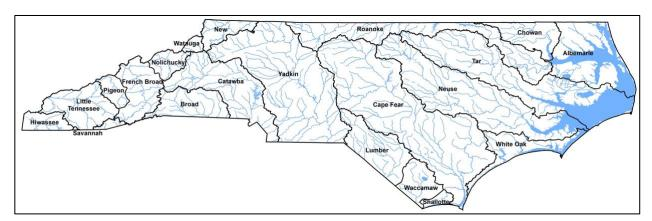
Family ATHERINOPSIDAE Fitzinger 1873, New World Silversides

- i. **Labidesthes Cope 1870 -** *labidos*, forceps; *esthio*, eat, referring to prolonged jaws, which form a short, depressed beak
 - a. Labidesthes sicculus (Cope 1865) etymology not explained, perhaps an adjectival form of sicula, dagger, referring to its sharp snout and dagger-like shape; Jordan & Evermann (1896) posit that the name derives from siccus, dry or desiccated, referring to Cope having found his specimens in dried ponds, but these specimens were collected in 1869 from Tennessee, whereas the type specimen came from Michigan ca. 1864. See also Scharpf (2014). Cope headscratcher #6: Labidesthes sicculus, August 27, 2014 (https://etyfish.org/name-of-the-week2014/).
 - b. *Labidesthes vanhyningi* Bean & Reid 1930 in honor of herpetologist Oather C. Van Hyning (1901-1973), who collected type (and not his father Thompson H. Van Hyning, first director of the Florida Museum of Natural History, as is sometimes reported)
- ii. **Membras Bonaparte 1836 -** Greek word for a kind of herring or anchovy (i.e., a small silvery fish that lives in the sea), dating to at least Aristotle
 - a. *Membras martinica* (Valenciennes 1835) -*ica*, belonging to: Martinique Island, West Indies, type locality (although record of it occurring there is doubtful, per Chernoff 1986)
- iii. *Menidia* Bonaparte 1836 presumably tautonymous with *Atherina menidia* (no species mentioned), diminutive of *mene*, moon, ancient name of some small silvery fish, referring to silver-metallic white of its scales
 - a. *Menidia beryllina* (Cope 1867) like the mineral beryl (e.g., emerald), presumably referring to "Bright pale olive" body color
 - b. **Menidia extensa Hubbs & Raney 1946 -** stretched out, referring to its more slender body compared to congeners
 - c. *Menidia menidia* (Linnaeus 1766) diminutive of *mene*, moon, ancient name of some small silvery fish, referring to silver-metallic white of its scales

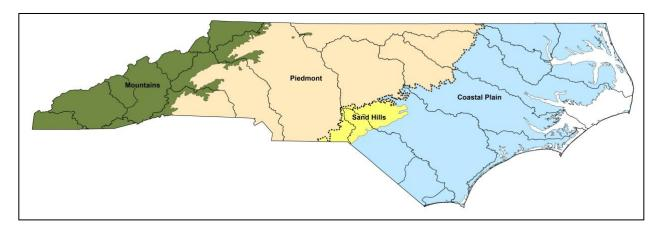
Supplemental Maps



Map No. 1. North Carolina's 100 counties. Map originally appeared in Tracy et al. (2020).



Map No. 2. North Carolina's 21 river basins. Map originally appeared in Tracy et al. (2020).



Map No. 3. North Carolina's four physiographic regions. Map originally appeared in Tracy et al. (2020).