SHORT NOTE



Pole to pole: the deep-sea king crab *Lithodes couesi* (Decapoda: Lithodidae) in the Burdwood Bank, Southwestern Atlantic Ocean

Patricia Pérez-Barros^{1,2} · Mariano Albano³ · Mariano J. Diez³ · Gustavo A. Lovrich³

Received: 11 June 2019 / Revised: 16 November 2019 / Accepted: 20 November 2019 © Springer-Verlag GmbH Germany, part of Springer Nature 2019

Abstract

In recent years, remote exploration around the Scotia Arc and waters off the Antarctic Peninsula yielded new records of Lithodidae suggesting our knowledge on their distribution is biased by our ability to sample areas with difficult access. In the present study, we used molecular methods to identify and report the occurrence of the deep-sea king crab *Lithodes couesi*, so far reported as a North Pacific lithodid, in the marine protected area (MPA) Namuncurá/Burdwood Bank II, Southwestern Atlantic Ocean; more than 10,000 km away from its known distribution. Our finding suggests that the distributions of deepwater lithodid species are more extensive than they have been previously thought. We emphasize the need for a worldwide key to identify lithodid species, and prompt to barcoding specimens, at least those from poorly known species or remote locations, in order to corroborate their specific status. Finally, our study stresses the importance of MPAs in the conservation of biodiversity, as well as the processes involved in its evolution.

Keywords MPA Namuncurá · Marine biogeography · Antipodal distribution · Lithodid

Introduction

Around the southern tip of South America (south of -40°), Scotia Arc and waters off the Antarctic Peninsula, lithodid species are represented by 3 genera (*Lithodes*, *Neolithodes* and *Paralomis*) and 13 species (Stevens and Lovrich 2014; Anosov et al. 2015). During recent years, remote exploration in this area has yielded new records of Lithodidae (e.g., García Raso et al. 2005; Thatje et al. 2008; Smith et al. 2012; Anosov et al. 2015), suggesting our knowledge on their distribution is biased by our ability to sample areas with difficult access (García Raso et al. 2005).

 □ Patricia Pérez-Barros perezbarros.patricia@maimonides.edu

Published online: 02 December 2019

- Consejo Nacional de Investigaciones Científicas y Técnicas (CONICET), Ciudad Autónoma de Buenos Aires, Argentina
- Centro de Estudios Biomédicos, Básicos, Aplicados y Desarrollo (CEBBAD), Universidad Maimónides, Hidalgo 775, 6º piso, 1405 Ciudad Autónoma de Buenos Aires, Argentina
- Centro Austral de Investigaciones Científicas (CADIC)
 CONICET, Bernardo Houssay 200, V9410CAB Ushuaia,
 Tierra del Fuego, Argentina

In 2013, Argentina created its first oceanic MPA, named "Namuncurá," which is located over the plateau of the Burdwood Bank (National Law No 26,875 https://www.argentina. gob.ar/areamarinanamuncura, Fig. 1). The Burdwood Bank is a Subantarctic submerged plateau located in the northwestern Scotia Arc, 200 km south of Islas Malvinas/Falkland Islands and 50 km east of Isla de los Estados (Tierra del Fuego, Argentina). It comprises nearly 34,000 km², circumscribed to a plateau above the 200 m isobath (Law 26,875) surrounded by steep slopes that reach down to 3,500 m. The Burdwood Bank is featured by a high vulnerability due to its high biomass of sessile species, very sensitive to bottom trawling (Schejter et al. 2016). The aim of this MPA is to conserve an area with high environmental sensitivity, to promote the sustainable management of marine benthic ecosystems, and to facilitate scientific investigations oriented to the application of the ecosystem approach to fisheries, and the mitigation of the effects of global change (Law 26,875).

In this context, several research expeditions were conducted in the area, the results of which evidenced a benthic specific richness higher than in other productive areas of the Mar Argentino (e.g., Schejter et al. 2016). The intensive surveying of this area yielded the description of new species of several phyla, and new occurrences of known species. Studies also revealed that the benthic community changes



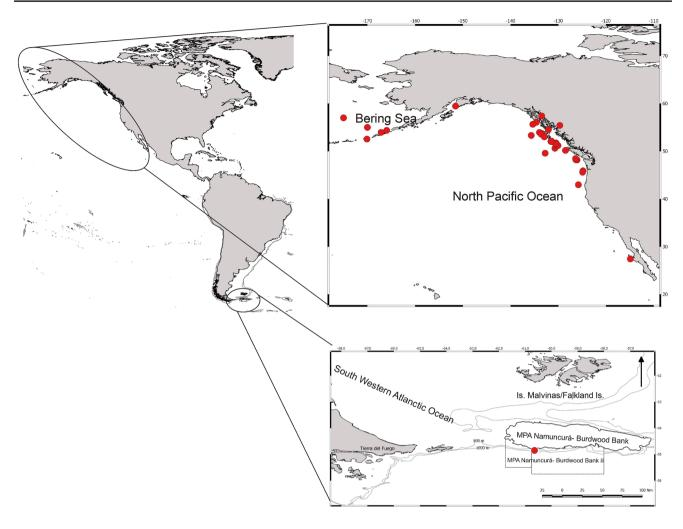


Fig. 1 Distribution of Lithodes couesi based on GBIF records and capture location in the MPA Namuncurá/Burdwood Bank II

in the slopes of the Burdwood Bank, which are dominated by cold water corals (Schejter et al. in prep.). Therefore, the MPA was recently enlarged to include its slope through the enactment of National Law No. 27,490, which created "Namuncurá-Burdwood Bank II" (https://servicios.infoleg.gob.ar/infolegInternet/anexos/315000-319999/317651/norma.htm) (Fig. 1).

In this study, we report the occurrence of the deep-sea king crab *Lithodes couesi*, so far reported as a North Pacific lithodid (Stevens and Lovrich 2014), in the Southwestern Atlantic ocean, more than 10,000 km away from its known distribution.

Materials and methods

Sampling

An individual of an unidentified lithodid species was collected on board the RV Puerto Deseado during April 2016

using a bottom otter trawl of 9.1 m mouth opening and 4 cm mesh size within the recently created MPA Namuncurá/Burdwood Bank II. The specimen was sorted from the benthic catch and fixed in ethanol 96°.

Molecular identification

DNA extraction, amplification, and sequencing

DNA was extracted from muscle of the ethanol preserved specimen using a salting-out protocol (Reiss et al. 1995). The COI gene was amplified using primers LCO1490/ HCO2198 (Folmer et al. 1994). Polymerase chain reaction (PCR) was performed using a MJ Research thermal cycler in a 10 μ l reaction consisting of 20 ng of DNA, 0.2 mM of each dNTP, 2 mM MgCl₂, 0.15 μ M of each primer, 0.25 U of Taq, the corresponding buffer, and ddH₂O. Thermal cycling conditions consisted of an initial denaturation step of 94 °C for 3 min followed by 35 cycles at 94 °C for 30 s, 40 °C for 50 s, 72 °C for 1 min, and a final extension at



72 °C for 7 min. The amplification product was sequenced in Macrogen. The COI sequence obtained was deposited in GenBank (GB, accession no. MN047311).

Data analysis

The COI sequence was compared against GB (https://blast.ncbi.nlm.nih.gov/Blast.cgi?PAGE_TYPE=BlastSearch") and the Barcode of Life database (BOLD) (http://v3.bolds ystems.org/index.php/IDS_OpenIdEngine). Furthermore,

the sequence was aligned with sequences of all the species of *Neolithodes* and *Lithodes* available in GB (Table 1) and all the sequences of *L. couesi* available in the BOLD database (Table 2) using BioEdit v7.1.3 with default gap-opening and gap-extension penalties (Hall 1999). A phylogenetic reconstruction was conducted using Bayesian inference. A COI sequence of *Paralomis granulosa* obtained from GenBank (Table 1) was used as outgroup in the phylogenetic analysis. The bayesian analysis was performed using Mr. Bayes v3.1.2 (Ronquist and Huelsenbeck 2003). Model selection

Table 1 GenBank accession numbers of lithodid sequences used in the phylogenetic reconstruction

Species	GenBank accession numbers				
Neolithodes grimaldii	JQ305971–JQ305973				
Neolithodes duhameli	HM020892, HM020896				
Neolithodes brodiei	HM020893-HM020894				
Neolithodes sp.	HM020895				
Neolithodes asperrimus	HM020890-HM020891				
Neolithodes diomedeae	KC196528				
Lithodes turkayi	KC196529, KC196531, KC196539, KC196540				
Lithodes formosae	GU289678				
Lithodes paulayi	GU289677				
Lithodes aequispinus	KC196523-KC196524				
Lithodes maja	FJ581740-FJ581746, MG934982, MG935272, KT209132, KT209176, KT209197, KT209315, KT209524, KT209429, KT209538, KT209480				
Lithodes longispina	AB476813-AB476817				
Lithodes nintokuae	AB375149-AB375158				
Lithodes santolla/confundens ^a	HM020897-HM020898, HM020900-HM020901, KM887460, KM887467, KM887469-KM887471, KM887487, KM887489-KM887492, KM887494-KM887497, KY426275				
Lithodes ferox	HM020903, KY426276				
Lithodes murrayi	HM020899				
Lithodes aotearoa	HQ944653-HQ944655, HQ944658-HQ944661, HQ944668, HQ944671-HQ944672				
Lithodes couesi	Same as Table 2				
Paralomis granulosa	HM020926				

^aSpecies complex

Table 2 Results of the sequence comparison made by the BOLD identification engine

BOLD record	Collection location	% similarity	Latitude	Longitude	Depth (m)	GenBank accession number
DSALA010-06	Aleutian Islands, USA	99.83	52.33	- 170.47		
DSALA011-06	Aleutian Islands, USA	99.83	52.33	-170.47		
FCDPA055-04	British Columbia, Canada	99.82	53.56	-133.56	1075	DQ882085
DSALA013-06	Aleutian Islands, USA	99.66	52.33	-170.48		
DSCRA073-06	British Columbia, Canada	99.66	52.03	-131.36		
DSCRA074-06	British Columbia, Canada	99.66	52.03	-131.36		
DSALA012-06	Aleutian Islands, USA	99.33	52.33	-170.47		
FCDPA054-04	British Columbia, Canada	99.32	53.56	-133.56	1075	DQ882086
DSALA009-06	Aleutian Islands, USA	99.16	52.33	-170.47		



was made using jModelTest (Guindon and Gascuel 2003; Posada 2008) which suggested a HKY+I+G model. The analysis was run for 5,000,000 generations. Trees were sampled every 100 generations. To determine convergence, we examined the average standard deviation of split frequencies, and 12,500 trees were discarded as burn in. Genealogical relationships among specimens of *L. couesi* (Table 2) were reconstructed as median-joining networks using Network v4.6.1.1 (Bandelt et al. 1999).

Results

Specimen collected

The individual was collected on the southwest slope of the Burdwood Bank at 605 m depth, at -54.82° , -60.69° (Fig. 1). Bottom temperature and salinity were 4.54 °C and 34.19, respectively. The individual was a non-ovigerous female of 40.3 mm of carapace length and 26 g wet mass approximately (after ethanol fixation) (Fig. 2).


Fig. 2 a Dorsal, b posterior, c ventral, and d lateral views of the *Lithodes couesi* collected specimen. e Dorsal and f ventral views of the third walking leg. Scale bar: 25 mm

Molecular identification

The sequence obtained in this study was assigned to the species *L. couesi* by the identification engine of BOLD systems (>99% similarity, Table 2), and formed a monophyletic group in the phylogenetic reconstruction performed with all *L. couesi* sequences downloaded (posterior probability = 1). Regarding its genealogical relationships, the specimen captured in the present study was more closely related to individuals from Alaska and British Columbia, than some specimens from Alaska and British Columbia between themselves (Fig. 3).

Morphology

The collected specimen fits the diagnosis of *L. couesi* (Benedict 1895), except for the fact that the carapace has rounded granules rather than "short, sharp, conical spines." However, it also conforms with the description of *Lithodes turkayi* or *Lithodes murrayi* given by Macpherson (1988) and could be easily confounded with them.





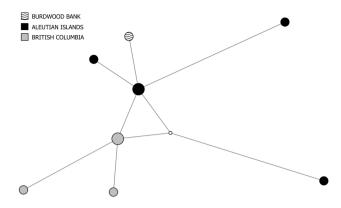


Fig. 3 Median-joining network of mitochondrial COI haplotypes of *Lithodes couesi*. Each circle represents a distinct haplotype; circle area and line length are proportional to haplotype frequency and number of mutational steps, respectively. The area of the smallest full circle corresponds to a frequency of one. The small empty circle is a median vector. The length of the shortest line corresponds to one mutational step. GenBank or BOLD accession numbers same as in Table 2

Discussion

This finding greatly puzzled us since the southernmost record of L. couesi before this study was off Bahía Tortugas, Baja California at 25.40°, -113.27°, and 1344 m depth (GBIF 2019). The specimen of L. couesi found in the Burdwood Bank slope represents the first case in the genus Lithodes of a species that inhabits the center of origin of the superfamily, i.e., the North Pacific Ocean (Zaklan 2002), and emerges in the Subantarctic (Hall and Thatje 2009). So far, species occurring in the Subantarctic were different to those of the subarctic/boreal region (Zaklan 2002). The only lithodid species with such ample distributional range, i.e., from 36.70° to -54.81° off South Georgia, always at depths > 700 m, is *Neolithodes diomedeae* which is sporadically reported along the East Pacific (Stevens and Lovrich 2014; GBIF 2019; Spivak et al. 2019). Furthermore, the specimen of L. couesi found in the Burdwood Bank is more closely related to some specimens of the North Pacific than some specimens of the North Pacific between themselves.

Regarding antipodal records of other marine organisms, Arkhipkin et al. (2010) reported the occurrence of three endemic North Pacific deep-water species, i.e., the zoarcid fish *Lycodapus endemoscotus*, the gonate squid *Gonatopsis octopedatus*, and the grenadier *Albatrossia pectoralis*, for the first time in the Southwestern Atlantic (i.e., on the northern side of Burdwood Bank, south of Islas Malvinas/ Falkland Islands, and on the eastern side of Burdwood Bank, respectively). The authors suggest that these deep-water species might have dispersed from their common species ranges with Pacific Deep Water along the western slope of America and through the Drake Passage. More recently, the North

Pacific grenadier *Coryphaenoides acrolepis* was found on the northeast slope of the Burdwood Bank (Laptikhovsky et al. 2013). *Lithodes couesi* is a deep-water species, with larvae probably associated with the bottom [Somerton 1981; c.f. *Lithodes aequispinus* (Jewett et al. 1985) and *Lithodes santolla* (Lovrich 1999; Tapella et al. 2012)], making it unlikely that this species could have been introduced via ship ballast waters, since ship water intakes are made close to the surface. We hypothesize that this species arrived at the Burdwood Bank via deep-sea circulation as in the case of those reported by Arkhipkin et al. (2010).

Morphologically, the specimen found in the slope of the Burdwood Bank could have been confounded for *L. turkayi*, especially since *L. turkayi* is known to inhabit this area (Stevens and Lovrich 2014; Anosov et al. 2015; Spivak et al. 2019). So far, lithodid species distributions have been thought to be more restricted than they actually are (García Raso et al. 2005; Olguín et al. 2015; this study). Therefore, we emphasize the need for a worldwide key to identify lithodid species (rather than locally restricted ones); and we prompt to barcoding specimens, at least those from poorly known species or remote locations, in order to corroborate their specific status.

Lithodes couesi lives at depths that are infrequently sampled and in rocky habitats that are hostile to sampling by trawls (Stevens and Lovrich 2014), it is probable that new records will be made in intermediate locations, i.e., between its previously known distribution and the Burdwood Bank, as sampling in these difficult to sample areas increases. Our finding highlights the need to intensify the sampling effort in the area, and to use molecular genetic methods to identify individuals. Furthermore, it stresses the importance of MPAs in the conservation of biodiversity as well as the processes involved in its evolution.

Acknowledgements We greatly appreciate the help of the crew and captain of the April 2016 Expedition of RV Puerto Deseado to the Burdwood Bank, and Enrique Macpherson for his comments on a preliminary version of this manuscript. Samples were obtained through funds of the National Law N° 26875 and this work is the contribution N° 27 of the Marine Protected Area Namuncurá/Burdwood Bank. This study was funded by CONICET, FONCyT (PICT 16-0142), Universidad Maimónides and Fundación de Historia Natural Félix de Azara.

Compliance with ethical standards

Conflict of interest The authors declare that they have no conflict of interest.

References

Anosov SE, Spiridonov VA, Neretina TV, Uryupova EF, Schepetov D (2015) King crabs of the western Atlantic sector of Antarctic and adjacent areas: new records, molecular barcode data



- and distribution (Crustacea: Decapoda: Lithodidae). Polar Biol 38:231–249
- Arkhipkin AI, Laptikhovsky VV, Brickle P (2010) An antipodal link between the North Pacific and South Atlantic Oceans? Deep-Sea Res Part I 57:1009–1011
- Bandelt H-J, Forster P, Röhl A (1999) Median-joining networks for inferring intraspecific phylogenies. Mol Biol Evol 16:37–48
- Benedict JE (1895) Descriptions of new genera and species of crabs of the family Lithodidae, with notes on the young of *Lithodes camtschaticus* and *Lithodes brevipes*. Proc of the US Natl Mus XVII:479–488
- Folmer M, Black M, Hoeh W, Lutz R, Vrijenhoek R (1994) DNA primers for amplification of mitochondrial Cytochrome c oxidase subunit I from diverse metazoan invertebrates. Mol Mar Biol Biotechnol 3:294–299
- García Raso JE, Manjón-Cabeza ME, Ramos A, Olaso I (2005) New record of Lithodidae (Crustacea: Decapoda: Anomura) from the Antarctic (Bellingshausen Sea). Polar Biol 28:642–646
- Guindon S, Gascuel O (2003) A simple, fast, and accurate algorithm to estimate large phylogenies by maximum likelihood. Syst Biol 52:696–704
- Hall TA (1999) BioEdit: a user-friendly biological sequence alignment editor and analysis program for Windows 95/98/NT. Nucl Acids Symp Ser 41:95–98
- Hall S, Thatje S (2009) Global bottlenecks in the distribution of marine Crustacea: temperature constraints in the family Lithodidae. J Biogeogr 36:2125–2135
- Jewett SC, Sloan NA, Somerton DA (1985) Size at sexual maturity and fecundity of the fjord-dwelling golden king crab *Lithodes aequispina* Benedict from northern British Columbia. J Crust Biol 5:377–385
- Laptikhovsky V, Gaither MR, Black A (2013) A Pacific grenadier *Coryphaenoides acrolepis* in the south-west Atlantic and environmental changes in the Falkland deep seas. Mar Biodivers Rec 6:1–5
- Lovrich GA (1999) Seasonality of larvae of Brachyura and Anomura (Crustacea Decapoda) in the Beagle Channel, Argentina. Sci Mar 63:347–354
- Macpherson E (1988) Revision of the family Lithodidae Samouelle,
 1819 (Crustacea, Decapoda, Anomura) in the Atlantic Ocean.
 Monografías de Zoología Marina 2:9–153
- Olguín N, Ocampo EH, Farías NE (2015) New record of *Paralomis spinosissima* Birstein & Vinogradov (Decapoda: Anomura: Lithodidae) from Mar del Plata, Argentina. Zootaxa 3957:239–242
- Posada D (2008) jModelTest: phylogenetic model averaging. Mol Biol Evol 25:1253–1256

- Reiss RA, Schwert DP, Ashworth AC (1995) Field preservation of Coleoptera for molecular genetics analyses. Environ Entomol 24:716–719
- Ronquist F, Huelsenbeck JP (2003) MRBAYES 3: Bayesian phylogenetic inference under mixed models. Bioinform 19:1572–1574
- Schejter L, Rimondino CM, Chiesa IL, Díaz de Astarloa JM, Doti BL et al (2016) Namuncurá Marine Protected Area: an oceanic hot spot of benthic biodiversity at Burdwood Bank, Argentina. Polar Biol 39:2373–2386
- Smith CR, Grange LJ, Honig DL, Naudts L, Huber B, Guidi L, Domack E (2012) A large population of king crabs in Palmer Deep on the west Antarctic Peninsula shelf and potential invasive impacts. Proc R Soc B 279:1017–1026
- Somerton DA (1981) Contribution to the life history of the deepsea king crab, *Lithodes couesi*, in the Gulf of Alaska. Fish Bull 79:259–269
- Spivak ED, Farías NE, Ocampo EH, Lovrich GA, Luppi TA (2019) Annotated catalogue and bibliography of marine and estuarine shrimps, lobsters, crabs and their allies (Crustacea: Decapoda) of Argentina and Uruguay (Southwestern Atlantic Ocean). Frente Marítimo 26:1–178
- Stevens B, Lovrich GA (2014) King crabs of the world: species and distributions. In: Stevens B (ed) King crabs of the world: biology and fisheries management. CRC Press, Boca Raton, pp 1–29
- Tapella F, Sotelano MP, Romero MC, Lovrich GA (2012) Experimental natural substrate preference of southern king crab *Lithodes santolla* larvae. J Exp Mar Biol Ecol 411:70–77
- Thatje S, Hall S, Hauton C, Held C, Tyler P (2008) Encounter of lithodid crab *Paralomis birsteini* on the continental slope off Antarctica, sampled by ROV. Polar Biol 31:1143–1148
- Zaklan SD (2002) Review of the family Lithodidae (Crustacea: Anomura: Paguroidea): distribution, biology, and fisheries. In: Paul AJ, Dawe G, Elner RW, Jamieson G, Kruse GH, Otto RS, Sainte-Marie B, Shirley TC, Woodby D (eds) Crabs in cold water regions: biology, management, and economics. University of Alaska Sea Grant College Program, Fairbanks, pp 751–845

Publisher's Note Springer Nature remains neutral with regard to jurisdictional claims in published maps and institutional affiliations.

