Biodiversity of Isopoda and Cumacea (Peracarida, Crustacea) from the Marine Protected Area Namuncurá-Burdwood Bank, South-West Atlantic

Brenda L. Doti, Ignacio L. Chiesa & Daniel Roccatagliata

Polar Biology

ISSN 0722-4060

Polar Biol DOI 10.1007/s00300-020-02725-z





Your article is protected by copyright and all rights are held exclusively by Springer-Verlag GmbH Germany, part of Springer Nature. This e-offprint is for personal use only and shall not be self-archived in electronic repositories. If you wish to self-archive your article, please use the accepted manuscript version for posting on your own website. You may further deposit the accepted manuscript version in any repository, provided it is only made publicly available 12 months after official publication or later and provided acknowledgement is given to the original source of publication and a link is inserted to the published article on Springer's website. The link must be accompanied by the following text: "The final publication is available at link.springer.com".



Polar Biology https://doi.org/10.1007/s00300-020-02725-z

ORIGINAL PAPER



Biodiversity of Isopoda and Cumacea (Peracarida, Crustacea) from the Marine Protected Area Namuncurá-Burdwood Bank, South-West Atlantic

Brenda L. Doti^{1,2} · Ignacio L. Chiesa³ · Daniel Roccatagliata^{1,2}

Received: 20 March 2019 / Revised: 21 July 2020 / Accepted: 3 August 2020 © Springer-Verlag GmbH Germany, part of Springer Nature 2020

Abstract

Burdwood Bank is a shallow seamount located south of the Malvinas (Falkland) Islands and east of Tierra del Fuego. In 2013, the area down to 200 m depth of this bank was declared the first open-sea (non-coastal) Marine Protected Area (MPA) in Argentina, and named "Namuncurá" (MPAN-BB). The present study aimed to evaluate the biodiversity of the isopods and cumaceans from the MPAN-BB. The studied material was collected on board the Argentine RV *Puerto Deseado* during the *Campaña Antártica de Verano* 2013. Three stations from the MPAN-BB, respectively, located in the core, buffer, and transition sectors, were sampled. A total of 17,076 specimens were sorted and 70 taxa distributed in 22 families were identified. Thirty-five new records of distribution and eight species most probably new to science are herein reported. Paramunnidae and Diastylidae were the most abundant and diverse families among isopods and cumaceans, respectively. Our records, together with those obtained from the literature, make a total of 55 nominal species so far known from Burdwood Bank. Except for one nominal species, which had been reported from the Puerto Rico Trench and the Argentine Basin, all the remaining species had also been recorded from other localities within the Magellan Region. In contrast, only nine out of the 55 nominal species had also been reported from the Antarctic Peninsula and/or Scotia Arc. This indicates that the isopods and cumaceans from Burdwood Bank are typically Magellanic, and there is little correspondence between this fauna and that from the Antarctic Peninsula and Scotia Arc.

Keywords MPA Namuncurá-Burdwood Bank · Isopods · Cumaceans · Species richness · Faunal affinities

Electronic supplementary material The online version of this article (https://doi.org/10.1007/s00300-020-02725-z) contains supplementary material, which is available to authorized users.

☑ Brenda L. Doti bdoti@bg.fcen.uba.ar

Published online: 24 August 2020

- Facultad de Ciencias Exactas y Naturales, Departamento de Biodiversidad y Biología Experimental, Universidad de Buenos Aires, Buenos Aires, Argentina
- Universidad de Buenos Aires, Instituto de Biodiversidad y Biología Experimental y Aplicada (IBBEA, UBA-CONICET), Buenos Aires, Argentina
- ³ Centro Austral de Investigaciones Científicas (CADIC-CONICET), Ushuaia, Tierra del Fuego, Argentina

Introduction

Burdwood Bank (55°S, 59°W) is a shallow seamount, 300 km long and 60 km wide, located about 200 km south of the Malvinas (Falkland) Islands and 150 km east of Isla de los Estados (Staten Island). This bank is part of the North Scotia Ridge, and along with the Davis and Aurora Banks, the Shag Rocks and the South Georgia Island form the northern boundary of the Scotia Sea (Pandey et al. 2010; Cavallotto et al. 2011; Torres Carbonell et al. 2014).

To the north, Burdwood Bank is surrounded by the Malvinas (Falkland) Channel, which extends in a west–east direction (Fig. 1). The depth of this channel increases from 400 to 3000 m toward the east. The bank is separated from the Patagonian shelf by a relatively narrow and shallow channel—80 km wide and 400 m deep—which connects the Scotia Basin with the Malvinas Channel. On its east margin, it is surrounded by another channel—130 km wide and as deep as 1800 m—which also connects the Scotia Basin with



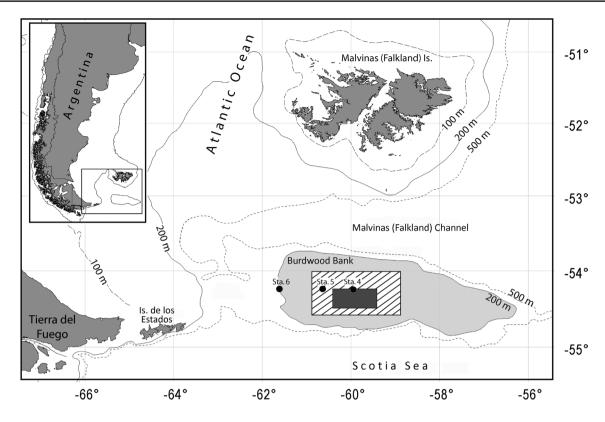


Fig. 1 Stations sampled in the core (dark gray), buffer (dashed) and transition (light gray) sectors of the Marine Protected Area Namuncurá-Burdwood Bank (MPAN-BB)

the Malvinas Channel (Guerrero et al. 1999). To the south, the bank extends along a complex and steep slope incised by a system of canyons (Harris and Whiteway 2011; Bozzano et al. 2017).

Regarding the impact of Burdwood Bank on the oceanic circulation, Piola and Gordon (1989) reported that, upon encountering this bank, the Antarctic Circumpolar Current (ACC) splits into two branches, which flow around its margins. Matano et al. (2019) presented a suite of numerical simulations to characterize the circulation over Burdwood Bank, which showed energetic and persistent uplifting of deep waters in the area. These waters are potentially rich in micronutrients and might contribute to the fertilization of the upper layers of the southwestern Atlantic region, which is one of the most fertile areas of the Southern Ocean. However, Matano et al. (op. cit) stated that although the results of the model are robust, there is insufficient observational evidence to corroborate them.

Burdwood Bank is a hotspot of benthic diversity, including long-lived species with a very slow recovery time after perturbation events (Schejter et al. 2016, 2017b, 2020). To preserve this fragile ecosystem, in 2013, the Argentine government created the Marine Protected Area Namuncurá-Burdwood Bank (MPAN-BB). In addition, in 2018, the Argentine government established two other MPAs: the

"Namuncurá-Burdwood Bank II" (MPAN-BB II), which extends the MPAN-BB southwards and to deeper waters, and the MPA "Yaganes", which is located just off the southern tip of Tierra del Fuego, extending southwards into the Drake Passage.

Since 2013, an intensive sampling program of the benthic community at Burdwood Bank has been carried out on board the Argentine RV Puerto Deseado (surveys CAV 2013, BBB 2016, PD-BB-ABR 2017, among others). As a preliminary result of these surveys, Schejter et al. (2016) presented a checklist of benthic organisms (mainly mega and macrofauna). Later on, Schejter et al. (2017b) provided the first submarine images of the MPAN-BB, which revealed highly heterogeneous substrata in the area, and briefly described the faunas of two rocky environments and an area dominated by coarse biogenic sediments. More recently, Schejter et al. (2020) studied the megabenthic communities on the slope of Burdwood Bank and neighboring areas (> 200 m depth), reporting "coral gardens" mainly composed of alcyonaceans, as well as pennatulacean aggregations and communities dominated by sponges.

In addition, exhaustive species inventories, descriptions of new species, new records of distribution, and studies on reproductive biology and biogeography have been recently published on the fauna from Burdwood Bank (Güller and Zelaya



2017; Penchaszadeh et al. 2017, 2019; Schejter et al. 2017a; Fraysse et al. 2018, 2020; García Alonso et al. 2018; López Gappa et al. 2018; Taverna et al. 2018; Urcola and Zelaya 2018; Bremec et al. 2019; Di Luca and Zelaya 2019; Gordillo et al. 2019; Teso et al. 2019; Teso and Penchaszadeh 2019; Pérez-Barros et al. 2020; Roccatagliata 2020; among others).

Regarding the isopods and cumaceans, only a few species, mostly collected by foreign surveys (Swedish Antarctic Expedition 1901–1903, HMS *William Scoresby* 1926–1932, Soviet Antarctic Expedition 1955–1958, RV *Vema* 1961, RV *Eltanin* 1962, ANTARKTIS XIX/5 (LAMPOS) 2002), have been recorded from Burdwood Bank. Most recently, a few additional records also came from the Argentine expeditions CAV 2013 and BBB 2016. As a result of all these surveys, a total of 13 isopods and 8 cumaceans have been reported from the area (see Discussion section for citations). It should be noted that neither isopods nor cumaceans were reported by the Scottish National Antarctic Expedition 1902–1904, despite the exceptional abundant sample ("*The largest and richest catch of the Expedition, totalling about half a ton.*") taken at Burdwood Bank during that survey (Wilton et al. 1908).

So far, no comprehensive study on the Peracarida from Burdwood Bank has been performed. The large amount of peracarids, including thousands of amphipods, isopods, cumaceans and tanaidaceans, recently collected by the RV *Puerto Deseado* in the MPAN-BB gives us the opportunity to achieve better knowledge about this fauna. As the first step in this direction, the isopods and cumaceans are herein investigated. In particular, the aims of this paper were: (1) to analyze the species composition of Isopoda and Cumacea in the MPAN-BB, (2) to report new species and new records of distribution, and (3) to discuss the faunal similarities between Burdwood Bank and its neighboring areas.

Study area

The MPAN-BB has a minimum depth of about 50 m and is circumscribed by the 200 m isobath. Three sectors were defined for managing purposes (see Falabella 2017): (1) the core sector, which is the central portion of the MPAN-BB and is under strict protection; (2) the buffer sector, which surrounds the core, and where extracting activities are allowed only for scientific research; and (3) the transition sector, which is the most external area of the MPAN-BB, and where productive and extractive activities contemplated in the Management Plan are allowed (Fig. 1).

Material and methods

The studied specimens were collected on board the RV *Puerto Deseado* during the *Campaña Antártica de Verano* (CAV) 2013. Three stations, one in each sector of

the MPAN-BB (core, buffer and transition; Fig. 1, Table 1), were sampled using a Rauschert sledge (see Lörz et al. 1999) equipped with a net of 1 mm mesh size. On each station, the sledge was hauled on the ocean floor for about 10 min with the vessel moving at 1–2 knots. On deck, the specimens were sieved with a 250-µm mesh, and then fixed in 10% sea-water buffered formalin. Additionally, some specimens were preserved directly in 96% ethanol for later molecular studies. Once in the laboratory, the samples fixed in formalin were transferred to 70% ethanol and all the isopods and cumaceans were sorted by species under a stereoscopic microscope Leica MZ8.

Species were identified to the lowest taxonomic level possible. The species that are most probably new to science were provisionally designated with letters (e.g., "n. sp. A") and will remain in open nomenclature until the formal description is published. Species identified with the abbreviation "cf." (Latin *confer*, "compare") means that most diagnostic characters correspond to the given species but some characters are unclear and, thus, that the identification is provisional. *Chaetarcturus* sp. A and B are two distinct species with unresolved taxonomic status. Finally, taxa identified to the genus or family levels (denoted with "sp." and "indet.", respectively) include only single species.

The Jaccard similarity index (JSI) was used to compare how similar a pair of stations was: the closer the value to 1, the greater the similarity between the stations analyzed.

All previous records of isopods and cumaceans from Burdwood Bank were compiled from the literature. Besides, the Ocean Biogeographic Information System (OBIS) was checked, and only species identified by a taxonomist with expertise in isopods or cumaceans were considered.

Although MPAN-BB is defined as the submerged plateau limited by the 200 m isobath, the specimens obtained up to 500 m depth by previous expeditions were taken into account in the Discussion section and are listed in Table 3.

For the zoogeographic analysis, we investigated the occurrence in the neighboring localities of the isopods and cumaceans reported from Burdwood Bank. A group-averaged cluster analysis and a non-metric multidimensional scaling analysis (MDS), both based on a species presence/absence matrix, were performed with the PRIMER v5.2.2 program (Clarke and Warwick 2001). The Bray-Curtis similarity index was used. The localities considered were

Table 1 Stations sampled in the MPAN-BB on board the RV *Puerto Deseado*, March 21st, 2013

| | Latitude (S) | Longitude (W) | Depth (m) |
|---------------------|--------------|---------------|-----------|
| Sta. 4 (Core) | 54° 15.80′ | 59° 59.04′ | 103 |
| Sta. 5 (Buffer) | 54° 14.89′ | 60° 37.71′ | 117 |
| Sta. 6 (Transition) | 54° 15.04′ | 61° 35.47′ | 202 |



the following: Burdwood Bank, the Pacific Sector of the Magellan Region (from Drake Passage to Chiloé Island), the Magellan Strait, the Beagle Channel, the Atlantic Sector of the Magellan Region (from Drake Passage to Península Valdés, and, from there, extending north up to ~35°S at a distance of 100–150 km from the coast, see Doti et al. 2014, Fig. 4), the Malvinas (Falkland) Islands, the Scotia Arc and the Antarctic Peninsula (including the South Shetland Islands).

Results

Species richness and abundance were lowest in the buffer sector for both isopods and cumaceans, highest in the core sector for isopods, and highest in the transition sector for cumaceans (Table 2).

The Jaccard similarity index (JSI) for the comparison between the core and buffer sectors was 0.50, whereas that for the comparison between the transition and core sectors and that for the comparison between the transition and buffer sectors were lower (0.35 and 0.33, respectively).

A total of 70 taxa (57 isopods and 13 cumaceans) distributed in 22 families (18 of isopods and 4 of cumaceans) were identified (Table 2, Online Resource 1). Of the 70 taxa identified, 50 correspond to nominal species, eight are most probably new species to science (designated by code letters), two are species provisionally identified (with the abbreviation "cf." preceding the specific epithet), and 10 were identified to genus or family level. As many as 35 (70%) nominal species are recorded from the MPAN-BB for the first time (Table 2).

At the family level, for Paramunnidae, Janiridae, Diastylidae, Munnidae, Leuconidae, Joeropsididae and Nanastacidae three or more species were recorded. These seven families were found in the three sectors and all together accounted for 88.4% of the total specimens collected. Antarcturidae was the exception because although four species were recorded, this family was found only in two sectors and was represented by a few specimens. In contrast, Santiidae, Lampropidae, Stenetriidae, Anthuroidea, Chaetiliidae, Aegidae and Pseudidotheidae were represented by one species each, and all together accounted for only 0.15% of the total specimens collected. The remaining families were represented by one or two species with a moderate number of specimens (Fig. 2).

The 35 new records herein reported, plus the previous records from the literature, make a total of 55 nominal species currently known from Burdwood Bank (Table 3). None of these species is endemic to Burdwood Bank. Moreover, all of them, except *Abyssianira dentifrons*, were recorded from the Magellan Region (Table 3). Furthermore, the eight most probably new species (herein designated as "n. sp. A, B

or C") were also found in the Atlantic Sector of the Magellan Region (Table 2).

According to their depth distribution, the species from Burdwood Bank are divided in three major groups: 13 are known only from shallow waters (< 200 m), 32 reach intermediate depths (as deep as 1000 m), and 10 extend beyond 1000 m depth. The bathymetric range of 21 species is herein extended (Table 3).

Regarding the faunal similarities between Burdwood Bank and its neighboring areas, both multivariate analyses were congruent. The cluster analysis showed that Burdwood Bank and the Atlantic Sector of the Magellan Region (AS) presented the highest similarity (Fig. 3a), whereas the MDS analysis showed that Burdwood Bank was grouped more closely together with the AS (Fig. 3b). In particular, 42 out of the 55 nominal species from Burdwood Bank are also known from the AS. In contrast, only nine out of the 55 nominal species are known from the Antarctic Peninsula or the Scotia Arc (Table 3).

Discussion

Biodiversity remarks

The large number of new records and new species of Isopoda and Cumacea herein reported can be ascribed to the fact that, for the samplings, we used an epibenthic sledge equipped with a net of 1-mm mesh size, which allowed us to collect a very large number of specimens (as many as 17,076 specimens in only three samples). It should be noted that the gears so far used in the MPAN-BB were not appropriate to collect small crustaceans. For instance, by using a bottom otter trawl, Schejter et al. (2016) reported only five species of isopods and no cumaceans.

Isopods have a remarkably high biodiversity in Burdwood Bank, with the following 13 species previously recorded from this area: Acanthoserolis schythei, Aega semicarinata, Ianthopsis laevis, Joeropsis curvicornis, J. intermedius, Munnogonium falklandicum, Neoserolis exigua, Paramunna integra, Pleurosigunum magnum, Natatolana pastorei, Serolis kempi, Iathrippa longicauda, and Cymodopsis cf. baegeli (Nordenstam 1933; Sheppard 1933; Kussakin 1967; De Broyer et al. 2003; Schejter et al. 2016; OBIS 2019).

Except for the last four, the remaining species listed above were also recorded in the current study (Table 2). Concerning the species not found in the current study, some clarifications are needed. *Natatolana pastorei* and *Serolis kempi* are distributed along the Patagonian coast (see Table 3) and although they were not present in any of the three samples herein analyzed, they have been found at other samples recently sorted from the MPAN-BB (unpublished data). *Iathrippa longicauda* was originally described from New



Table 2 List of isopods and cumaceans and their abundance, in the core, buffer and transition sectors from the MPAN-BB.

(*) Species previously recorded from Burdwood Bank

| ISOPODA ASELLOTA Acanthaspidiidae Ianthopsis laevis Menzies, 1962* Desmosomatidae Desmosoma sp. Janiridae | 113 | 99 | |
|---|----------|-----|-----|
| ASELLOTA Acanthaspidiidae Ianthopsis laevis Menzies, 1962* Desmosomatidae Desmosoma sp. Janiridae | 113 | 99 | |
| Acanthaspidiidae Ianthopsis laevis Menzies, 1962* Desmosomatidae Desmosoma sp. Janiridae | 113 | 99 | |
| Ianthopsis laevis Menzies, 1962* Desmosomatidae Desmosoma sp. Janiridae | 113 | 99 | |
| Desmosoma sp. Janiridae | 113 | | 41 |
| <i>Desmosoma</i> sp. Janiridae | | | 71 |
| Janiridae | | | 109 |
| | | | 10) |
| Austrofilius furcatus Hodgson, 1910 | 6 | | |
| Austrofilius n. sp. A ^b | 7 | | |
| Caecianiropsis cf. ectiformis (Vanhöffen, 1914) | 4 | | |
| | 3 | | |
| Ianiropsis sp. | | | |
| Iathrippa menziesi Sivertsen and Holthuis, 1980 | 51 | 77 | 22 |
| Iathrippa multidens Menzies, 1962 | | 77 | 22 |
| Iathrippa n. sp. A ^b | ••• | | 5 |
| Neojaera antarctica (Pfeffer, 1887) | 204 | 32 | 3 |
| Joeropsididae | | | |
| Joeropsis curvicornis (Nicolet, 1849)* | 250 | 94 | 16 |
| Joeropsis intermedius Nordenstam, 1933* | 299 | 137 | 1 |
| Joeropsis n. sp. A ^c | 117 | 43 | 32 |
| Munnidae | | | |
| Munna gallardoi Winkler, 1992 | 69 | 39 | |
| Munna longipoda Teodorczyk and Wägele 1994 | 171 | | |
| Munna pallida Beddard, 1886 | 43 | | 19 |
| Uromunna nana (Nordenstam, 1933) | 947 | | 4 |
| Uromunna sp. | 121 | 496 | |
| Munnopsidae | | | |
| Coperonus comptus Wilson, 1989 | | | 54 |
| Echinozone n. sp. A ^b | | | 246 |
| Paramunnidae | | | |
| Abyssianira argentenensis Menzies, 1962 | 294 | 6 | 306 |
| Abyssianira dentifrons Menzies, 1956 | 881 | 5 | 2 |
| Abyssianira n. sp. A ^a | 1 | | 129 |
| Abyssianira n. sp. B ^a | | | 2 |
| Abyssianira n. sp. C ^b | 60 | 22 | |
| Advenogonium fuegiae (Doti and Roccatagliata, 2005) | 322 | | |
| Allorostrata ovalis Winkler, 1994 | 587 | 65 | |
| Allorostrata scutifrons Just and Wilson, 2004 | 1 | | |
| Austronanus dentatus (Nordenstam, 1933) | 193 | 18 | |
| Cryosignum sp. | 1 | 3 | |
| Meridiosignum menziesi (Winkler, 1994) | 130 | 1 | |
| Meridiosignum undulatum Doti and Roccatagliata, 2009 | | | 3 |
| Munnogonium diplonychia Doti and Roccatagliata, 2013 | 32 | | J |
| Munnogonium falklandicum (Nordenstam, 1933)* | 32 | | 1 |
| Neasellus argentinensis Doti, 2017 | 7 | | 6 |
| Neasellus bicarinatus Doti, 2017 Neasellus bicarinatus Doti, 2017 | , | | 2 |
| | 191 | 26 | 5 |
| Paramunna integra Nordenstam, 1933* | 46 | 59 | 3 |
| Pleurosignum chilense Menzies, 1962 | | | 226 |
| Pleurosignum magnum Vanhöffen, 1914* | 9 | 44 | 226 |
| Quetzogonium dentatum (Winkler 1994) Sporonana sp. | 11 10 | 7 | 1 |



Table 2 (continued) Core Buffer Transition (117 m)(103 m)(202 m)Santiidae 5 3 Santia compacta Sivertsen and Holthuis, 1980 Stenetriidae Tenupedunculus cf. dentimanum (Kussakin, 1967)^d 5 SPHAEROMATIDEA Serolidae Acanthoserolis schythei (Lutken 1858)* 17 361 237 Neoserolis exigua (Nordenstam, 1933)* Sphaeromatidae Moruloidea darwini (Cunningham, 1871) 110 96 VALVIFERA Antarcturidae Chaetarcturus sp. A 1 Chaetarcturus sp. B Fissarcturus patagonicus (Ohlin, 1901) Litarcturus americanus (Beddard, 1886) 2 Chaetiliidae Macrochiridothea stebbingi Ohlin, 1901 Pseudidotheidae Pseudidothea miersi (Studer, 1884) 1 Rectarcturidae Rectarcturus kophameli (Ohlin, 1901) 93 28 Rectarcturus tuberculatus Schultz, 1981 **CYMOTHOIDA** Aegidae Aega semicarinata Miers, 1875* Gnathiidae Gnathia sp. 218 69 39 Anthuroidea indet TOTAL OF SPECIMENS 5976 1352 1674 TOTAL OF SPECIES 39 25 35 **CUMACEA** Diastylidae Diastylis granulata Zimmer, 1921 594 10 Diastylis hammoniae Zimmer, 1902* 32 3610 Diastylis planifrons Calman, 1912* 91 Ekleptostylis heardi McLelland and Meyer, 1998* 746 138 346 Ekleptostylis vemae (Băcescu-Meșter, 1967)* 136 25 Holostylis uniramosa Roccatagliata and Alberico, 2016* Lampropidae Hemilamprops chilensis Gerken and Haye, 2018 5 Leuconidae 363 Eudorella n. sp. Ab Eudorella sp. 36 69 66 Leucon septemdentatus Zimmer, 1902 1383 Nannastacidae Campylaspis bacescui Muradian, 1976 19 Campylaspis frigida Hansen, 1908 8 277 Cumella argentinae Jones, 1984* 23 5 90

942

277

6855

TOTAL OF SPECIMENS



Table 2 (continued)

| | Core (103 m) | Buffer (117 m) | Transition (202 m) |
|------------------|--------------|----------------|--------------------|
| TOTAL OF SPECIES | 6 | 5 | 12 |

^aSpecies previously recorded and labeled with the same letter in Doti et al. (2014)

^dTenupedunculus dentimanum (Kussakin 1967)="Stenetriidae incertis sedis" after Song et al. (2018)

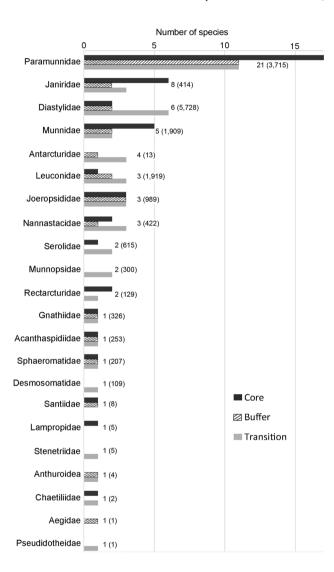


Fig. 2 Isopods and cumaceans collected in the core, buffer and transition sectors of the MPAN-BB. Families are sorted in decreasing order of number of species, and then of abundance. On the right of each bar, the number of species and abundance (between parentheses) are shown

Zealand, and afterwards reported from numerous subantarctic islands as well as from South America. In particular, Nordenstam (1933) recorded this species from the Malvinas (Falkland) Islands and from Burdwood Bank. Based on the broad geographic distribution and the variety of habitats reported for this species, Wilson and Wägele (1994) suggested that *I. longicauda* is a complex of species. It is noteworthy that none of the 155 specimens of *Iathrippa* herein examined belong to the *I. longicauda* complex.

The family Paramunnidae has a global distribution but its diversity in the temperate-cold waters of the southern hemisphere is remarkably high (Wilson 1980). In the current study, Paramunnidae was the most speciose and abundant family, which is in line with the results previously obtained for the Atlantic Sector of the Magellan Region (Doti et al. 2005, 2014).

Regarding Desmosomatidae, only one species, Eugerdella falklandica, is known from the Magellan Region (Malvinas/Falkland Islands, Nordenstam 1933). Among the material examined, 109 specimens were provisionally identified as Desmosoma sp. (Table 2). Among the Munnopsidae, Echinozone n. sp. A represents the first record of this genus for the South-West Atlantic, Regarding Stenetriidae and Antarcturidae, five and three species, respectively, have been reported from localities in the vicinity of Burdwood Bank (Schultz 1982; Kussakin and Vasina 1984, 1998). In the current study, only five specimens of Stenetriidae and 13 specimens of Antarcturidae were collected (Table 2). The Stenetriidae and Antarcturidae recorded from the South-West Atlantic were found from 400 to 4696 m depth. This may explain why, in our samples, these two families were represented by only a few specimens.

Very little information is available on the cumaceans from Burdwood Bank. Only eight species have been previously reported (Table 3). Six of them have been obtained from only two samples, viz., *Cumella argentinae* and *Leucon assimilis* were collected by the RV *Vema* 17, Sta. 59, 54°53.5′S, 60°26.5′W, 426–432 m, whereas *Diastylis hammoniae*, *D. planifrons*, *Ekleptostylis heardi*, and *E. vemae* were collected by the RV *Eltanin* Cr. 6, Sta. 344, 54°04′S, 58°46′W, 119 m (Petrescu 1994, 1995; McLelland and Meyer 1998; Roccatagliata and Mühlenhardt-Siegel 2000; Błazewicz-Paszkowycz and Heard 2005). More recently, Roccatagliata and Alberico (2016) recorded *Holostylis uniramosa*, based on specimens collected by the Argentine survey CAV 2013 at Sta. 4, 103 m (this is one of the stations herein studied) and Roccatagliata (2020)



^bSpecies not previously recorded but found in other samples recently collected by the RV *Puerto Deseado* in the Argentine Continental Shelf

^cMentioned as *Joeropsis* sp. by Doti et al. (2014)

Table 3 List of the nominal species of isopods and cumaceans recorded from Burdwood Bank, their distribution in neighboring areas and their bathymetry

| | Magellan Region | an Re | gion | | Scotia Arc | AP | | Other Depth ranges | References |
|--|-----------------|-------|------|----|---------------|----|---|--------------------|---|
| | BC N | MS MI | I AS | PS | SG SO | | | | |
| ISOPODA | | | | | | | | | |
| ASELLOTA | | | | | | | | | |
| Acanthaspidiidae | | | | | | | | | |
| Ianthopsis laevis Menzies, 1962 | X | | × | × | | | | 3–272 | Doti et al. (2014) |
| Janiridae | | | | | | | | | |
| Austrofilius furcatus Hodgson, 1910 | X | × | × | | × | × | | 15–190 | Doti et al. (2014); Castelló (2004) |
| Iathrippa longicauda (Chilton, 1884)* | | × | × | | | | | 13-310 | Doti et al. (2014) |
| Iathrippa menziesi Sivertsen and Holthuis, 1980 | X | | × | | | | | 1–300 | Doti et al. (2014) |
| Iathrippa multidens Menzies, 1962 | × | | | | | | | 1-202 | Doti et al. (2014) |
| Neojaera antarctica (Pfeffer 1887) | X | × | × | | | × | | 1–700 | Doti et al. (2014); Castelló (2004) |
| Joeropsidiidae | | | | | | | | | |
| Joeropsis curvicornis (Nicolet 1849) | X | | × | | | | × | 0-641 | Doti et al. (2014); Kensley (1975) |
| Joeropsis intermedius Nordenstam, 1933 | X | × | × | × | | × | | 3–641 | Doti et al. (2014); Castelló (2004) |
| Munnidae | | | | | | | | | |
| Munna gallardoi Winkler, 1992 | X | | × | | | | | 9–117 | Doti et al. (2014) |
| Munna longipoda Teodorczyk and Wägele, 1994 | × | × | | | | × | | 15–285 | Doti et al. (2014) |
| Munna pallida Beddard, 1886 | | × | | | | | | 3–173 | Doti et al. (2014) |
| Uromunna nana (Nordenstam 1933) | X | × | | | | | × | 1-103 | Doti et al. (2014); Sivertsen and Holthuis (1980) |
| Munnopsidae | | | | | | | | | |
| Coperonus comptus Wilson, 1989 | | | × | | | | | 202 –2707 | Doti et al. (2014) |
| Paramunnidae | | | | | | | | | |
| Abyssianira argentenensis Menzies, 1962 | × | | × | | | | | 70-2681 | Doti et al. (2014) |
| Abyssianira dentifrons Menzies, 1956 | | | | | | | × | 103 –5293 | Doti and Roccatagliata (2006) |
| Advenogonium fuegiae (Doti and Roccatagliata, 2005) | × | | × | | | | | 5–103 | Doti et al. (2014) |
| Allorostrata ovalis Winkler, 1994 | X | | × | | | | | 2-117 | Doti et al. (2014) |
| Allorostrata scutifrons Just and Wilson, 2004 | × | | | | | | | 9–103 | Doti et al. (2014) |
| Austronanus dentatus (Nordenstam 1933) | × | × | | | | | | 5-117 | Doti et al. (2014) |
| Meridiosignum menziesi (Winkler 1994) | X | | × | | | | | 9–117 | Doti et al. (2014) |
| Meridiosignum undulatum Doti and Roccatagliata, 2009 | | | × | | | | | 129-202 | Doti et al. (2014) |
| Munnogonium diplonychia Doti and Roccatagliata, 2013 | | | × | | | | | 9–103 | Doti and Roccatagliata (2013) |
| Munnogonium falklandicum (Nordenstam 1933) | | × | | | | | | 22-150 | Doti et al. (2014) |
| Neasellus argentinensis Doti, 2017 | | | × | | | | | 103 –1140 | Doti (2017) |
| Neasellus bicarinatus Doti, 2017 | | | × | | | | | 110-284 | Doti (2017) |
| Paramunna integra Nordenstam, 1933 | × | × | × | | | | | 40-202 | Doti et al. (2014) |
| | | | | | | | | | |



| \sim |
|---------------|
| $\overline{}$ |
| \sim |
| \mathbf{v} |
| \neg |
| _ |
| _ |
| _ |
| |
| = |
| _ |
| con |
| $^{\circ}$ |
| 0 |
| · • |
| $\overline{}$ |
| |
| |
| m |
| |
| |
| |
| ė. |
| |
| |
| |
| |
| |

| | Mag | Magellan Region | egion | | Scotia Arc | AP | Other | Depth ranges | References |
|--|---------------------------|-----------------|-------|-------|---------------|----|-------|-----------------|---|
| | BC | MS | MI A | AS PS | SG | SO | | | |
| Pleurosignum chilense Menzies, 1962 | X | × | | | | | | 0–117 | Doti et al. (2014) |
| Pleurosignum magnum Vanhöffen, 1914 | × | | X | | | | | 22–385 | Doti et al. (2014) |
| Quetzogonium dentatum (Winkler, 1994) | × | × | × | | | | | 12-202 | Doti et al. (2014) |
| Santiidae | | | | | | | | | |
| Santia compacta Sivertsen and Holthuis, 1980 | × | × | × | | | | | 5–117 | Doti et al. (2014) |
| SPHAEROMATIDEA | | | | | | | | | |
| Serolidae | | | | | | | | | |
| Acanthoserolis schythei (Lutken, 1858) | × | × | X | × | × | × | | 0-300 | Bastida and Torti (1973) |
| Neoserolis exigua (Nordenstam, 1933) | | | X | | | | × | 25-545 | Bastida and Torti (1973); Wägele (1994) |
| Serolis kempi Sheppard, 1933* | | | X | | | | | 121–304 | Bastida and Torti (1973) |
| Sphaeromatidae | | | | | | | | | |
| Moruloidea darwini (Cunningham, 1871) | × | × | X | | | | × | 40-217 | Brandt (1998) |
| VALVIFERA | | | | | | | | | |
| Antarcturidae | | | | | | | | | |
| Fissarcturus patagonicus (Ohlin, 1901) | | | × | | | | | 95-202 | Park and Wägele (1995) |
| Litarcturus americanus (Beddard, 1886) | | × | X | | | × | | 75–680 | Nordenstam (1933); Kussakin (1967); Castelló (2004) |
| Chaetiliidae | | | | | | | | | |
| Macrochiridothea stebbingi Ohlin, 1901 | × | × | X | × | | | | 0-309 | Sheppard (1957); Lorenti and Mariani (1997); Ríos et al. (2003) |
| Pseudidotheidae | | | | | | | | | |
| Pseudidothea miersi (Studer, 1884) | | | X | | | | | 102-800 | Doti et al. (2008) |
| Rectarcturidae | | | | | | | | | |
| Rectarcturus kophameli (Ohlin, 1901) | \mathbf{X}^{a} | × | × | | | | | 10-208 | Park and Wägele (1995) |
| Rectarcturus tuberculatus Schultz, 1981 | | × | | | | | | 26-3590 | Park and Wägele (1995) |
| CYMOTHOIDA | | | | | | | | | |
| Aegidae | | | | | | | | | |
| Aega semicarinata Miers, 1875 | | × | × | × | | | × | 11–1076 | Bruce (2009) |
| Cirolanidae | | | | | | | | | |
| Natatolana pastorei (Giambiagi, 1925)* | × | × | | | × | | | 30-920 | Keable (2006) |
| CUMACEA | | | | | | | | | |
| Diastylidae | | | | | | | | | |
| Diastylis granulata Zimmer, 1921 | × | | × | | | | | 61-202 | Moretti and Roccatagliata (2007) |
| Diastylis hammoniae Zimmer, 1902 | × | × | × | | | | | 82–335 | Alberico and Roccatagliata (2011) |
| Diastylis planifrons Calman, 1912 | × | × | × | × | | | | 12-202 | Alberico and Roccatagliata (2008) |
| Ekleptostvlis heardi McLelland and Mever. 1998 | × | × | × | | | | | 33-202 | Roccataoliata and Mihlenhardt-Siegel (2000) |



Table 3 (continued)

| | Mag | Magellan Region | Regio | uc | Scotia Arc | | P Oth | AP Other Depth ranges | References |
|---|-----|-----------------|-------|----------------|---------------|----|-------|--------------------------|--|
| | BC | MS | MI | BC MS MI AS PS | PS SG SO | SO | | | |
| Ekleptostylis vemae (Băcescu-Meșter, 1967) | × | × | | × | | | × | 35–665 | Roccatagliata and Mühlenhardt-Siegel (2000) |
| Holostylis uniramosa Roccatagliata and Alberico, 2016 | | | | × | | | | 127-530 | Roccatagliata and Alberico (2016) |
| Lampropidae | | | | | | | | | |
| Hemilamprops chilensis Gerken and Haye, 2018 | × | × | | | × | | | 19–347 | Mühlenhardt-Siegel (2003); Gerken and Haye (2018) |
| Platytyphlops sarahae Roccatagliata, 2020* | | | | X | | | | 271–1398 | Roccatagliata (2020) |
| Leuconidae | | | | | | | | | |
| Leucon septemdentatus Zimmer, 1902 | × | × | × | × | × | | | 1 - 1240 | Petrescu (1994) |
| Leucon assimilis Sars, 1887* | × | × | × | × | × | × | × | 75–820 | Brandt et al. (1999); Mühlenhardt-Siegel (1999), (2011); Corbera (2000); Corbera et al. (2009) |
| Nannastacidae | | | | | | | | | |
| Campylaspis bacescui Muradian, 1976 | × | × | × | × | | | | 82–1679 | Jones (1984); Brandt et al. (1999); Mühlenhardt-Siegel (1999) |
| Campylaspis frigida Hansen, 1908 | × | × | × | × | × | × | × | 17–3845 | Jones (1984); Ledoyer (1993); Corbera (2000); Petrescu and Heard (2000); Rehm et al. (2007) |
| Cumella argentinae Jones, 1984 | | × | | × | × | | | 99-09 | Jones (1984); Petrescu (1995) |

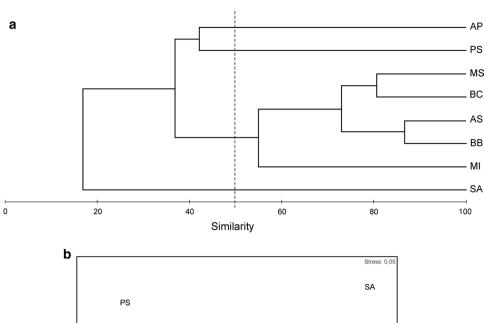
BC Beagle Channel, MS Magellan Strait, MI Malvinas (Falkland) Is., AS Atlantic Sector of the Magellan Region, PS Pacific Sector of the Magellan Region, SG South Georgia Is., SO South Orkney Is., AP Antarctic Peninsula (including the South Shetland Is.). In bold, species recorded for the first time from Burdwood Bank and extensions in the bathymetric ranges *Species previously recorded from Burdwood Bank but not found in the samples herein studied

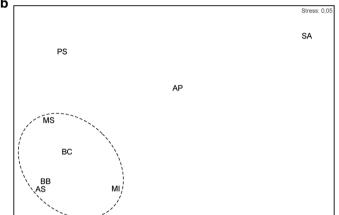
^aSpecies recorded from Isla de los Estados

^bSpecies recorded from the Mar del Plata submarine canyon, 540–1398 m



Fig. 3 Similarity between Burdwood Bank and its neighboring areas based on the isopods and cumaceans listed in Table 3. a Hierarchical agglomerative clustering using group-average linking (dashed line, similarity threshold 50%). b Non-metric multidimensional scaling plot (MDS). AP Antarctic Peninsula (including South Shetland Is.). PS Pacific Sector of the Magellan Region, MS Magellan Strait, BC Beagle Channel, AS Atlantic Sector of the Magellan Region, BB Burdwood Bank, MI Malvinas/Falkland Is., SA Scotia Arc (includes South Georgia Is. and South Orkney Is., no records from Sandwich Is.)





recorded *Platytyphlops sarahae*, based on specimens collected by the German survey ANTARKTIS XIX/5 (LAMPOS) at 271 m and by the Argentine survey BBB 2016 at 410–1000 m. The other five species found in the current contribution bring to 13 the total number of nominal species reported for Burdwood Bank (Table 3).

Concerning the family Leuconidae, the genera *Eudorella* and *Leucon* are herein reported from Burdwood Bank for the first time. Petrescu (1991) recorded *E. gracilior* Zimmer, 1907, *E. sordida* Zimmer, 1907, *E. similis* Calman, 1907 and *E. fallax* Zimmer, 1909 from the Magellan Region. Although the descriptions of these four species are incomplete, a fact that renders their identification problematic, none of them are conspecific with the two *Eudorella* species herein reported in Table 2. With regard to *Leucon assimilis*, this species has a wide range of distribution in the Southern Ocean and may indeed be a complex of cryptic species (see Mühlenhardt-Siegel 2011).

The Bodotriidae is a family of temperate latitudes, "negatively amphipolar" after Zimmer (1941) (see also Day 1975, 1978). Only one species, *Leptocuma patagonicum* Roccatagliata, 1993, is currently known from the

Magellan Region and so far no species of this family have been recorded from Burdwood Bank.

Biogeography, endemism, and mechanisms of species dispersion

The isopods and cumaceans from Burdwood Bank have shown to be typically Magellanic (Fig. 3). In fact, all the species (except *Abyssianira dentifrons*) reported from Burdwood Bank are also present in the Magellan Region (see Table 3). It is worth noticing that high faunal affinities between Burdwood Bank and the Magellan Region have also been reported for other taxa, such as mollusks, bryozoans, polychaetes, decapods, and amphipods (Linse et al. 2003; Romero et al. 2003; Lovrich et al. 2005; Moyano 2005; De Broyer and Jażdżewska 2014; Bremec et al. 2019). These results suggest that the West and North channels that separate Burdwood Bank from the Argentine Continental Shelf do not form an effective barrier to species dispersion and gene flow.

No endemic isopods or cumaceans are known from Burdwood Bank (Table 3). *Abyssianira dentifrons* has not been



reported from the Magellan Region but is known from the Puerto Rico Trench and the Argentine Basin (Doti and Roccatagliata 2006, and references therein). In addition, all the species most probably new to science herein reported had also been found in samples recently collected by the RV *Puerto Deseado* in other localities from the Argentine Continental Shelf (unpublished data).

Most of the Argentine Continental Shelf, which is one of the most extensive submarine platforms in the world, has been repeatedly uncovered during glacial times and flooded again during glacial terminations. During the Last Glacial Maximum (ca. 24,000 years BP), the sea level became established between -120 and -140 m below the present sea level and Burdwood Bank emerged. This paleo-island would have also emerged during older glacial cycles as well, and may have even been connected to the continent in the distant past (see Ponce et al. 2011; and references therein).

Few studies have described the biogeographic responses of marine species to the Last Glacial Maximum in the Magellan Region (see González-Wevar 2016; and citations therein). Leese et al. (2008) studied Serolis paradoxa (Fabricius 1775), a shallow-water isopod widely distributed in the Magellan Region. According to these authors, there is currently no effective gene flow for S. paradoxa between the Magellan Strait and the Malvinas (Falkland) Islands, and it has been absent for time exceeding the Last Glacial Maximum. Even more, they concluded that the specimens from these two localities very likely represent two cryptic species. Leese et al. (op. cit.) study deals with the connectivity between Patagonia and Malvinas (Falkland) Islands. Investigations over the effects of the glacial Quaternary cycles on the connectivity between Patagonia and Burdwood Bank are required.

Floating seaweed rafts, which are very abundant in the Magellan Region, could play an important role in maintaining the genetic connectivity between the populations from Patagonia and Burdwood Bank. Crustaceans are commonly reported from macrophyte rafts and peracarids, in particular, often dominate the rafting communities (see Rothäusler et al. 2012; Thiel and Fraser 2016). Helmut et al. (1994a, b) underlined the importance of the West Wind Drift (= ACC) in transporting floating macroalgae and their associated fauna, from the vicinity of Cape Horn towards South Georgia Island. Also, Nikula et al. (2010) reported that the macroalgal rafting is an important long-distance dispersal mechanism for intertidal kelp epifauna in the Subantarctic Region.

Among peracarids, several species of isopods and amphipods (but no cumaceans) have been reported on macrophyte rafts in the Magellan Region (Thiel and Gutow 2005; Hinojosa et al. 2007; Wichmann et al. 2012). Furthermore, Leese et al. (2010) studied the isopod *Septemserolis septemcarinata* (Miers 1881) from three remote and isolated Antarctic/Subantarctic islands (South Georgia, Bouvet, and Marion

Islands), and concluded that, after the initial colonization of these islands, long-distance dispersal events occurred repeatedly in the life history of this species and maybe continue to occur today. As this is a strictly benthic species and lacks (like all peracarids) pelagic larvae, Leese et al. (op. cit.) suggested that this species disperses from west to east by passive rafting on floating substrata in the ACC.

Since Burdwood Bank is a submarine plateau with a minimum depth of 50 m, its environmental conditions are quite different from those of the coastal habitats, and not necessarily favorable for the settlement, expansion and persistence of the species coming via rafting. Nevertheless, it should be noted that four asellote species, i.e., Inathopsis laevis, Neojaera antarctica, Meridiosignum menziesi (= Paramunna menziesi) and Uromunna nana, recorded on rafting substrata from southern Chile by Wichmann et al. (2012) were also recorded in the benthic community from Burdwood Bank (Table 3). In contrast, Sphaeromatidae and the valviferans Idoteidae, which are common on macrophyte rafts from southern Chile, seem to be very scarce or even absent on the Burdwood Bank benthos (Thiel and Gutow 2005; Wichmann et al. 2012; and Table 3). To the best of our knowledge, there are no studies on kelp rafting in the MPAN-BB. This matter needs to be further investigated.

Finally, very little is known about the isopods and cumaceans that inhabit deeper waters around Burdwood Bank. In the current study, we report four isopod species belonging to the deep-sea families Desmosomatidae, Munnopsidae and Stenetriidae (only *Tenopedunculus*) (Table 2). These four species (414 specimens in total) were found exclusively in the transition sector (202 m depth). Schejter et al. (2016) analyzed the faunal composition of three stations from Burdwood Bank (core: 101 m, buffer: 113 m, shelf break: 232 m) and found that the core and buffer stations were more related to each other than to the shelf break station. Our results also show that the species composition of the transition station (the deepest one) differs from those of the core and buffer stations, which are more alike. Moreover, Fraysse et al. (2018) studied the sea stars (Asteroidea) from the southern tip of South America and stated that the shelf break stations (203-785 m depth) from Burdwood Bank form a cluster on its own. More recently, Teso et al. (2019) found that the chitons and gastropods from Burdwood Bank (80-200 m depth) and two localities on the Argentine Continental Shelf clustered together, whereas those of the slope of Burdwood Bank (200–1000 m depth) grouped with those of the Mar del Plata submarine canyon. Based on these previous results and the fact that the transition station of the MPAN-BB included some deep-sea isopods and cumaceans, it seems likely that the recently established MPAN-BB II (depth > 200 m) contains a distinct assemblage of species.

Only 16.4% of the nominal species reported from Burdwood Bank are also known from the Antarctic Peninsula or



Scotia Arc (Table 3). This result agrees with the little correspondence previously observed at species level between the Magellanic and the Antarctic faunas, both for isopods and cumaceans (see Winkler 1994; Mühlenhardt-Siegel 1999; Castelló 2004; Choudhury and Brandt 2009).

Conclusions

The current research provides additional evidence to support the protection of the MPAN-BB. For the two taxonomic groups studied (isopods and cumaceans), we found not only a remarkably high diversity in the MPAN-BB but also a close affinity at species level between the MPAN-BB and the Magellan Region, particularly with the Argentine Sector of this region. These results prove that although the MPAN-BB is separated from the Argentine Continental Shelf by the West Channel (400 m depth) and the Malvinas Channel (400 to 3000 m depth), it definitely forms part of the Magellan Region.

The MPAN-BB II was recently created to protect the large biomass of vulnerable and fragile species (mainly corals and sponges) living on the southern slope of the bank. Very little is known about the peracarids from the slopes of the bank; however, its faunal composition is expected to differ from that reported from shallower waters (< 200 m depth). An indication of this change in the faunal composition is already present in the sample taken at the transition sector (202 m depth), which includes some deep-sea species that were absent in the core and buffer sectors (103 and 117 m depths, respectively).

This is the first comprehensive contribution on the isopods and cumaceans from the MPAN-BB. However, further studies on the peracarids from the MPAN-BB and its southern slope are necessary. These studies, together with those published and in progress on other taxonomic groups, are essential for the development of adequate conservation and management plans in the two marine protected areas mentioned above.

Acknowledgements We thank the officers and crew of the RV *Puerto Deseado* for their assistance during the CAV 2013 survey. We are also grateful to Alejandro Martínez (IBBEA, CONICET-UBA) for technical assistance at the laboratory, and Gustavo Lovrich (CADIC, CONICET), Juan López Gappa (MACN, CONICET) and Emanuel Pereira (IBEEA, CONICET-UBA) for their suggestions and help. We also thank Saskia Brix (DZMB, Germany), Martin Thiel (UCN, Chile) and an anonymous reviewer for their valuable comments, which helped to improve the quality of the manuscript. Finally, we thank María Victoria González Eusevi for revising the English. This study was supported by grants from the University of Buenos Aires (UBA-CyT 2018-2020 20020170100328BA) and CONICET (PIP 2014-2016 11220130100434CO), Argentina.

Compliance with ethical standards

Conflict of interest The authors declare that they have no conflict of interest.

Ethical approval All applicable international, national and/or institutional guidelines for the care and use of animals were followed.

References

- Alberico NA, Roccatagliata D (2008) *Diastylis fabrizioi*, a new species and a brief redescription of *D. planifrons* Calman, 1912 (Crustacea: Cumacea: Diastylidae) from South America. J Nat Hist 42:1039–1063
- Alberico NA, Roccatagliata D (2011) On two species of *Diastylis* (Cumacea) from the southwestern Atlantic: *D. sexpectinata* n. sp. and *D. hammoniae* Zimmer, 1902. J Crust Biol 31:192–208
- Bastida R, Torti MR (1973) Los isópodos Serolidae de la Argentina. Clave para su reconocimiento. Physis Sec A 32:19–46
- Błazewicz-Paszkowycz M, Heard RW (2005) Observations on Cumacea (Malacostraca: Peracarida) from Antarctic and subantarctic waters. II. The rediscovery and redescriptions of *Diastylis hammoniae* Zimmer, 1902 and *Diastylis planifrons* Calman, 1912. Proc Biol Soc Wash 118:649–659
- Bozzano G, Martín J, Spoltore DV, Violante RA (2017) Los Cañones Submarinos del Margen Continental Argentino: una síntesis sobre sus génesis y dinámica sedimentaria. Lat Am J Sedimentol Basin Anal 24:85–101
- Brandt A (1998) Sphaeromatidae (Crustacea, Isopoda) of the Beagle Channel and description of *Cymodopsis beageli* n. sp. Beaufortia 48:137–162
- Brandt A, Mühlenhardt-Siegel U, Schmidt A (1999) Density, diversity, and community patterns of selected peracarid taxa (Malacostraca) in the Beagle Channel, South America. In: Schram FR, von Vaupel Klein JC (eds) Crustaceans and the biodiversity crisis: Proceedings of the Fourth International Crustacean Congress. Koninklijke Brill NV, Leiden, pp 541–558
- Bremec C, Elías R, Calla S, Genzano G, Puente Tapia A, Schejter L (2019) Polychaetes from Burdwood bank: "Namuncurá I" Marine Protected Area and slope, SW Atlantic Ocean. Rev Biol Trop 67:119–135
- Bruce NL (2009) The marine fauna of New Zealand: Isopoda, Aegidae (Crustacea). NIWA Biodiv Mem 122:1–252
- Castelló J (2004) Isopods (Crustacea, Isopoda) from the Spanish "Bentart-94/95" expeditions to the South Shetland Islands (sub-Antarctic). Polar Biol 28:1–14
- Cavallotto JL, Violante RA, Hernández-Molina FJ (2011) Geological aspects and evolution of the Patagonian Continental Margin. Biol J Linn Soc 103:346–362
- Choudhury M, Brandt A (2009) Benthic isopods (Crustacea, Malacostraca) from the Ross Sea, Antarctica: species checklist and their zoogeography in the Southern Ocean. Polar Biol 32:599–610
- Clarke KR, Warwick RM (2001) Change in marine communities: an approach to statistical analysis and interpretation, 2nd edn. PRIMER-E, Plymouth
- Corbera J (2000) Systematics and distribution of cumaceans collected during BENTART-95 cruise around South Shetland Islands (Antarctica). Sci Mar 64:9–28
- Corbera J, San Vicente C, Sorbe JC (2009) Cumaceans (Crustacea) from the Bellingshausen Sea and off the western Antarctic Peninsula: a deep-water link with fauna of the surrounding oceans. Polar Biol 32:611–622



- Day J (1975) South African Cumacea. Part 1. Family Bodotriidae, subfamily Vaunthompsoniinae. Ann S Afr Mus 66:177–220
- Day J (1978) Southern African Cumacea. Part 2. Family Bodotriidae, subfamily Bodotriinae. Ann S Afr Mus 75:159–290
- De Broyer C, Jażdżewska A (2014) Chapter 5.17. Biogeographic patterns of Southern Ocean benthic amphipods. In: De Broyer C, Koubbi P, Griffiths HJ, Raymond B, Udekemd'Acoz CD, et al. (eds) Biogeographic Atlas of the Southern Ocean. Scientific Committee on Antarctic Research, Cambridge, pp 155–165
- De Broyer C, Lörz A-N, Nyssen F, Rauschert M, Cariceo Y, Ríos C (2003) Biodiversity, biogeography, phylogeny and trophodynamics of amphipod and isopod crustaceans. In: Arntz W, Brey T (eds) Expedition ANTARKTIS XIX/5(LAMPOS) of RV "Polarstern" in 2002. Ber Polarforsch Meeresforsch 462, pp 34–44
- Di Luca J, Zelaya DG (2019) Gastropods from the Burdwood Bank (southwestern Atlantic): an overview of species diversity. Zootaxa 4544:41-78
- Doti BL (2017) Three new paramunnids (Isopoda: Asellota: Paramunnidae) from the Argentine Sea, South-west Atlantic. J Mar Biol Assoc UK 97:1695–1709
- Doti BL, Roccatagliata D (2006) On the Atlantic species of the genus *Abyssianira* Menzies, 1956 (Isopoda: Asellota: Paramunnidae). Zootaxa 1252:1–35
- Doti BL, Roccatagliata D (2013) Two new species of the genus *Munnogonium* (Isopoda: Asellota: Paramunnidae) from Argentina. Zootaxa 3717:301–319
- Doti BL, Roccatagliata D, López Gappa J (2014) An inverse latitudinal biodiversity pattern in asellote isopods (Crustacea, Peracarida) from the Southwest Atlantic between 35° and 56°S. Mar Biodiv 44:115–125
- Doti BL, Roccatagliata D, Scarabino F (2008) Range extension of Pseudidothea miersii (Studer, 1884) (Isopoda, Valvifera) and new evidence of its likely commensal relationship with a sea urchin. Crustaceana 81:883–888
- Doti BL, Roccatagliata D, Zelaya DG (2005) The shallow-water Asellota (Crustacea: Isopoda) from the Beagle Channel: preliminary taxonomic and zoogeographical results. Sci Mar 69:159–166
- Falabella V (2017) Área Marina Protegida Namuncurá—Banco Burdwood. Contribuciones para la línea de base y el plan de manejo. Jefatura de Gabinete de Ministros, Buenos Aires
- Fraysse C, Calcagno J, Pérez AF (2018) Asteroidea of the southern tip of South America, including Namuncurá Marine Protected Area at Burdwood Bank and Tierra del Fuego Province, Argentina. Polar Biol 41:2423–2433
- Fraysse CP, Pérez AF, Calcagno JA, Boy CC (2020) Energetics and development modes of Asteroidea (Echinodermata) from the Southwestern Atlantic Ocean including Burdwood Bank/MPA Namuncurá. Polar Biol 43:175–186
- García Alonso VA, Brown D, Martín J, Pájaro M, Capitanio FL (2018) Seasonal patterns of Patagonian sprat *Sprattus fuegensis* early life stages in an open sea Sub-Antarctic Marine Protected Area. Polar Biol 41:2167–2179
- Gerken S, Haye PA (2018) *Hemilamprops chilensis* sp. nov. (Crustacea: Cumacea: Lampropidae) from the coast of Chile, with a key to the Chilean Lampropidae and remarks on the status of *H. ultimaespei* Zimmer, 1921 and *H. lotusae* Băcescu, 1969. Zootaxa 4399:351–360
- González-Wevar CA, Rosenfeld S, Segovia NI, Hüne M, Gérard K, Ojeda J, Mansilla A, Brickle P, Díaz A, Poulin E (2016) Genetics, Gene Flow, and Glaciation: The Case of the South American Limpet Nacella mytilina. PLoS ONE 11:e0161963. https://doi. org/10.1371/journal.pone.0161963
- Gordillo S, Bayer MS, de Aranzamendi MC, Taverna A, Morán GA (2019) The ecological role of brachiopods in the Namuncurá

- MPA/Burdwood Bank, off southern South America. Mar Biodiv 49:1667–1681
- Guerrero RA, Baldoni A, Benavides H (1999) Oceanographic conditions at the southern end of the Argentine continental slope. INIDEP Doc Cient 5:7–22
- Güller M, Zelaya DG (2017) New insights into the diversity of rissoids from sub-antarctic and antarctic waters (Gastropoda: Rissooidea). Polar Biol 40:1923–1937
- Harris PT, Whiteway T (2011) Global distribution of large submarine canyons: geomorphic differences between active and passive continental margins. Mar Geol 285:69–86
- Helmut B, Veit RR, Holberton R (1994a) Dispersal of benthic invertebrates in the Scotia Arc by kelp rafting. Antarct J US 29:145-147
- Helmut B, Veit RR, Holberton R (1994b) Long-distance dispersal of a subantarctic brooding bivalve (*Gaimardia trapesina*) by kelprafting. Mar Biol 120:421–426
- Hinojosa I, González E, Ugalde P, Valdivia N, Macaya E, Thiel M (2007) Distribución y abundancia de macroalgas flotando a la deriva y su fauna peracarida asociada en los canales de la XI Región, Chile. Cienc Tecnol Mar 30:37–50
- Jones NS (1984) The family Nannastacidae (Crustacea: Cumacea) from the deep Atlantic. Bull Br Mus (Nat Hist). Zool Ser 46:207–289
- Keable SJ (2006) Taxonomic revision of Natatolana (Crustacea: isopoda: Cirolanidae). Rec Aust Mus 58:133–244
- Kensley B (1975) Five species of *Jaeropsis* from the southern Indian Ocean (Crustacea, Isopoda, Asellota). Ann S Afr Mus 67:367–380
- Kussakin OG (1967) Fauna of Isopoda and Tanaidacea in the coastal zones of the Antarctic and Subantarctic waters. Biol Rep Soviet Antarct Exped 1955–1958(3):220–389
- Kussakin OG, Vasina GS (1984) Deep-sea lower asellotes from the Scotia Sea and South Sandwich Trench. Biol Morya (Vladivostok) 6:9–17 (in Russian)
- Kussakin OG, Vasina GS (1998) New bathyal and abyssal arcturids from the western Antarctic and Subantarctic (Crustacea: Isopoda: Arcturidae). Zoosyst Ross 7:55–75
- Ledoyer M (1993) Cumacea (Crustacea) de la campagne EPOS 3 du R.V. Polarstern en mer de Weddell. Antarctique J Nat Hist 27:1041–1096
- Leese F, Agrawal S, Held C (2010) Long-distance island hopping without dispersal stages: transportation across major zoogeographic barriers in a Southern Ocean isopod. Naturwissenschaften 97:583–594
- Leese F, Kop A, Wägele JW, Held C (2008) Cryptic speciation in a benthic isopod from Patagonian and Falkland Island waters and the impact of glaciations on its population structure. Front Zool 5:19
- Linse K, Schrödl M, Zelaya D (2003) Biodiversity, Biogeography and Evolution of Mollusca. In: Arntz W, Brey T (eds) Expedition ANTARKTIS XIX/5(LAMPOS) of RV "Polarstern" in 2002. Ber Polarforsch Meeresforsch 462, pp 19–28
- López Gappa J, Liuzzi MG, Zelaya DG (2018) A new genus and species of cheilostome bryozoan associated with hermit crabs in the subantarctic Southwest Atlantic. Polar Biol 41:733–741
- Lorenti M, Mariani S (1997) Isopod assemblages in the Straits of Magellan: structural and functional aspects. Polar Biol 18:254–259
- Lörz AN, di Renzo A, Nickel J (1999) Comparative analysis of three sampling gear types for marine macrobenthos. Ber Polarforsch 330:134–151
- Lovrich GA, Romero MC, Tapella F, Thatje S (2005) Distribution, reproductive and energetic conditions of decapod crustaceans along the Scotia Arc (Southern Ocean). Sci Mar 69:183–193
- Matano RP, Palma ED, Combes V (2019) The Burdwood Bank circulation. JGR. Oceans 124:6904–6926



- McLelland JA, Meyer GH (1998) Ekleptostylis heardi (Diastylidae), a new cumacean species from South Atlantic waters. Proc Biol Soc Wash 111:278–287
- Moretti AN, Roccatagliata D (2007) On two allied species of the genus *Diastylis* from southern South America: *D. granulata* Zimmer, 1921 and *D. argentata* Calman, 1912 (Crustacea: Cumacea: Diastylidae). J Nat Hist 41:2621–2639
- Moyano HI (2005) Scotia Arc bryozoan from the LAMPOS expedition: a narrow bridge between two different faunas. Sci Mar 69:103–112
- Mühlenhardt-Siegel U (1999) On the biogeography of Cumacea (Crustacea, Malacostraca). A comparison between South America, the Subantarctic Islands and Antarctica: present state of the art. Sci Mar 63:295–302
- Mühlenhardt-Siegel U (2003) Redescription of *Hemilamprops ulti-maespei* Zimmer, 1921 (Crustacea: Cumacea: Lampropidae) from the Beagle Channel, South America. Mitt Hamb Zool Mus Inst 100:119–126
- Mühlenhardt-Siegel U (2011) New and known species of the family Leuconidae (Cumacea, Peracarida) from Antarctic deep-sea basins. Zootaxa 3117:1–68
- Nikula R, Fraser CI, Spencer HG, Waters JM (2010) Circumpolar dispersal by rafting in two subantarctic kelp-dwelling crustaceans. Mar Ecol Prog Ser 405:221–230
- Nordenstam A (1933) Marine Isopoda of the families Serolidae, Idotheidae, Pseudidotheidae, Arcturidae, Parasellidae and Stenetriidae mainly from South Atlantic. Further Zool Res Swed Antarct Exped 1901–1903(3):1–284
- OBIS (2019) Ocean Biogeographic Information System. Intergovernmental Oceanographic Commission of UNESCO. Available at http://www.iobis.org. Accessed 2019
- Pandey A, Parson L, Milton A (2010) Geochemistry of the Davis and Aurora Banks: possible implications on evolution of the North Scotia Ridge. Mar Geol 268:106–114
- Park JY, Wägele JW (1995) On a small collection of Valvifera (Crustacea Isopoda) from the Magellan Strait, with description of *Platidotea magellanica* n.gen. n.sp. Bull Zoöl Mus Univ Amsterdam 14:57–99
- Penchaszadeh PE, Pastorino G, Martinez MI, Miloslavich P (2019) Spawn and development of the gastropod *Americominella longisetosa* (Castellanos and Fernández, 1972) (Mollusca: Buccinidae) from the Southwestern Atlantic deep sea. Deep Sea Res I 143:43–49
- Penchaszadeh PE, Teso V, Pastorino G (2017) Spawn in two deep-sea volute gastropods (Neogastropoda: Volutidae) from southwest-ern Atlantic waters. Deep Sea Res I 130:55–62
- Pérez-Barros P, Albano M, Diez MJ, Lovrich GA (2020) Pole to pole: the deep-sea king crab *Lithodes couesi* (Decapoda: Lithodidae) in the Burdwood Bank, Southwestern Atlantic Ocean. Polar Biol 43:81–86
- Petrescu I (1991) Contribution to the knowledge of genus Eudorella Norman, 1867 (Crustacea, Cumacea, Leuconidae) with description of two new species: Eudorella bacescui n.sp. and Eudorella menziesi n.sp. Trav Mus Hist Natl Gr Antipa 31:375–385
- Petrescu I (1994) Contributions to the knowledge of *Leucon* genus (Crustacea: Cumacea) from the waters of South America. Trav Mus Hist Natl Gr Antipa 34:325–345
- Petrescu I (1995) Cumaceans (Crustacea: Peracarida) from the South American coasts collected by the R/V "Vema". Trav Mus Hist Natl Gr Antipa 35:49–86
- Petrescu I, Heard RW (2000) The status of the genus *Campylaspis* Sars, 1865 (Crustacea: Cumacea) from the Antarctic Ocean. Trav Mus Hist Natl Gr Antipa 42:75–97
- Piola AR, Gordon AL (1989) Intermediate waters in the southwest South Atlantic. Deep Sea Res Part A 36:1–16

- Ponce JF, Rabassa J, Coronato A, Borromei AM (2011) Palaeogeographical evolution of the Atlantic coast of Pampa and Patagonia from the last glacial maximum to the Middle Holocene. Biol J Linn Soc 103:363–379
- Rehm P, Thatje S, Mühlenhardt-Siegel U, Brandt A (2007) Composition and distribution of the peracarid crustacean fauna along a latitudinal transect off Victoria Land (Ross Sea, Antarctica) with special emphasis on the Cumacea. Polar Biol 30:871–881
- Ríos C, Mutschke E, Morrison E (2003) Biodiversidad bentónica sublitoral en el estrecho de Magallanes, Chile. Rev Biol Mar Oceanogr 38:1-12
- Roccatagliata D (2020) On the deep-sea lampropid *Platytyphlops* sarahae n. sp. from Argentina, with remarks on some morphological characters of Cumacea. Zool Anz 286:135–145
- Roccatagliata D, Alberico NA (2016) Two new cumaceans (Crustacea: Peracarida) from the South-West Atlantic with remarks on the problematic genus *Holostylis* Stebbing, 1912. Mar Biodiv 46:163–181
- Roccatagliata D, Mühlenhardt-Siegel U (2000) Remarks on the taxonomy of the genus *Ekleptostylis* Stebbing, 1912 (Crustacea: Cumacea: Diastylidae). Proc Biol Soc Wash 113:696–709
- Romero MC, Tapella F, Lovrich GA, Thatje S (2003) Decapod Reproduction and Distribution. In: Arntz W, Brey T (eds) Expedition ANTARKTIS XIX/5(LAMPOS) of RV "Polarstern" in 2002. Ber Polarforsch Meeresforsch 462, pp 67–72
- Rothäusler E, Gutow L, Thiel M (2012) Floating Seaweeds and Their Communities. In: Wiencke C, Bischof K (eds) Seaweed biology. Ecological studies (analysis and synthesis), vol 219. Springer, Berlin, pp 359–380
- Schejter L, Bertolino M, Calcinai B (2017a) Description of *Antho* (*Plocamia*) *bremecae* sp. nov. and checklist of Microcionidae (Demospongiae: Poecilosclerida) from Burdwood Bank and neighboring areas, SW Atlantic Ocean. Zootaxa 4312:580–594
- Schejter L, Genzano G, Gaitán E, Perez CD, Bremec CS (2020) Benthic communities in the Southwest Atlantic Ocean: Conservation value of animal forests at the Burdwood Bank slope. Aquatic Conserv: Mar Freshw Ecosyst 30:426–439
- Schejter L, Martin J, Lovrich G (2017b) Unveiling the submarine landscape of the Namuncurá Marine Protected Area, Burdwood Bank, SW Atlantic Ocean. Pan-Am J Aquat Sci 12:248–253
- Schejter L, Rimondino C, Chiesa I, Díaz de Astarloa JM, Doti B, Elías R, Escolar M, Genzano G, López-Gappa J, Tatián M, Zelaya DG, Cristobo J, Perez CD, Cordeiro RT, Bremec CS (2016) Namuncurá Marine Protected Area: an oceanic hot spot of benthic biodiversity at Burdwood Bank, Argentina. Polar Biol 39:2373–2386
- Schultz GA (1982) Species of Protallocoxoidea and Stenetrioidea (Isopoda, Asellota) from the Antarctic and southern seas. Antarct Res Ser 10:17–20
- Sivertsen E, Holthuis LB (1980) The marine isopod Crustacea of the Tristan da Cunha Archipelago. Gunneria 35:1–128
- Sheppard EM (1933) Isopod Crustacea, Part I. The family Serolidae. Discover Rep 7:253–362
- Sheppard EM (1957) Isopod Crustacea, Part II. The sub-order Valvifera. Families: Idoteidae, Pseudidotheidae and Xenarcturidae fam. n. with a supplement to Isopod Crustacea, Part 1. The family Serolidae. Discover Rep 29:141–198
- Song JH, Bruce NL, Min GS (2018) The first records of Stenobermuda Schultz, 1982 and Tenupedunculus Schultz, 1979 from Australia, with description of two new species from the Great Barrier Reef (Isopoda, Asellota, Stenetriidae). ZooKeys 733:1–24
- Taverna A, Lagger C, Maggioni T, Reyna P, Lovrich G, Tatián M (2018) Ascidian distribution provides new insights to help define the biogeographic provinces in the South American Region. Polar Biol 41:1123–1131



- Teso V, Penchaszadeh PE (2019) Development of the gastropod *Tro-chita pileus* (Calyptraeidae) in the sub-Antarctic Southwestern Atlantic. Polar Biol 42:171–178
- Teso V, Urteaga D, Pastorino G (2019) Assemblages of certain benthic molluscs along the southwestern Atlantic: from subtidal to deep sea. BMC Ecol 19:49
- Thiel M, Fraser C (2016) The role of floating plants in dispersal of biota across habitats and ecosystems. In: Ólafsson E (ed) Marine macrophytes as foundation species. CRC Press, Boca Raton, pp 76–99
- Thiel M, Gutow L (2005) The ecology of rafting in the marine environment. II. The rafting organisms and community. Oceanogr Mar Biol 43:279–418
- Torres Carbonell PJ, Dimieri LV, Olivero EB, Bohoyo F, Galindo-Zaldívar J (2014) Structure and tectonic evolution of the Fuegian Andes (southernmost South America) in the framework of the Scotia Arc development. Global Planet Change 123:174–188
- Urcola MR, Zelaya DG (2018) The genus Cyamiocardium Soot-Ryen, 1951 (Bivalvia: Cyamiidae) in sub-Antarctic and Antarctic waters. Polar Biol 41:1157–1174
- Wägele JW (1994) Notes on Antarctic and South American Serolidae (Crustacea, Isopoda) with remarks on the phylogenetic

- biogeography and a description of new genera. Zool Jahrb Abt Syst Oekol Geogr Tiere 121:3–69
- Wichmann C, Hinojosa IA, Thiel M (2012) Floating kelps in Patagonian Fjords: an important vehicle for rafting invertebrates and its relevance for biogeography. Mar Biol 159:2035–2049
- Wilson GD (1980) New insights into the colonization of the deep sea: Systematics and zoogeography of the Munnidae and the Pleurogoniidae comb. nov. (Isopoda; Janiroidea). J Nat Hist 14:215–236
- Wilson GDF, Wägele J-W (1994) Review of the family Janiridae (Crustacea: Isopoda: Asellota). Invertebr Taxon 8:683–747
- Wilton DW, Pirie JHH, Brown RNR (1908) Zoological log. Rep Sci Results Scot Natl Antarct Exped 4 (Zool), Part 1:1–105
- Winkler H (1994) Characterization of the Scotia Arc isopod fauna (Crustacea, Malacostraca) from a biogeographical point of view: a multivariate approach. Ber Polarforsch Meeresforsch 139:1–196 (in German)
- Zimmer C (1941) Cumacea. Bronn's Klassen des Tierreichs.V. I. Crustacea, 4th edn. Buch. Becker & Erler Akademische Verlagsgesellschaft, Leipzig, pp 1–222

Publisher's Note Springer Nature remains neutral with regard to jurisdictional claims in published maps and institutional affiliations.

