

Collie Water

Wellington Myalup Water for Food Feasibility Study Flora and Fauna Survey

February 2017

Executive summary

Background

Collie Water has initiated a Feasibility Phase for the Wellington Myalup Water for Food Project. The aim of the project is to reduce the salinity in the Wellington Dam by extracting saline river flows and provide suitable raw water to the Water Corporation to supplement dwindling potable water supplies in the area. The Project has identified, and is assessing, options for a river extraction site, a river water storage site and a location for the delivery of suitable raw water to the Water Corporation.

Seven storage options and three river extraction locations were examined in terms of relative whole of life cost and risk. In addition, two locations were examined for the delivery of water to the Water Corporation. The preferred configuration is:

- River extraction at Buckingham
- Water storage at "Z system" mining void (previously called MUJA South)
- Delivery of suitable treated (filtered or desalinated) water to the Water Corporation's Harris Dam.

Scope of service

GHD was commissioned to undertake a biological assessment of the potential pipeline alignments required to implement the preferred configuration option. The survey area was approximately 37 km long and 16 to 60 m wide. A total of 166.2 ha was surveyed. The assessment included a desktop review and a Level 1 (reconnaissance) field survey to identify and record the environmental values of the survey area. The field survey was undertaken in November 2016 and included a detailed flora and fauna assessment.

Summary of findings

The potential pipeline route crosses a number of water courses, including the Collie River and a number of its tributaries and the Hanson Brook. A dampland flat is present within the southern part of the survey area, along Centaur Road.

Vegetation and flora

The majority of the intact vegetation and regrowth vegetation present within the survey area is dominated by Jarrah/Marri forest species, and is well represented in the local and regional areas. None of the vegetation types are representative of TECs or PECs or has less than 30 % of its pre-European extent remaining.

Two vegetation types support dampland and wetland species and some parts of these types are considered to be riparian vegetation. These vegetation types are considered, significant as defined by the EPA (2004a).

Of the 166.2 ha of the survey area, approximately 61.4 ha (37 %) was rated as Excellent to Very Good condition, 23.91 ha (14 %) as Good and 80.88 ha (49 %) as Degraded or Completely Degraded.

Over 228 flora species were recorded during the survey. Of these, one, *Grevillea rara*, is listed as Endangered under the *Environment and Protection Biodiversity Conservation Act 1999* (EPBC Act) and *Wildlife Conservation Act 1950* (WC Act). Over 250 of these plants were recorded along Harris River Dam Road, under and adjacent to the existing powerline. There is also an existing record of a Critically Endangered orchid species, *Caladenia leucochila*

occurring immediately adjacent to the survey area, on Centaur Road. This species would not have been visible at the time of survey.

Four other conservation significant flora species have been recorded in disturbed areas within and adjacent to the corridor. These are:

- Leucopogon extremus (P2) previously recorded in a rehabilitation area east of Centaur Road
- Synaphea hians (P3) over 100 plants recorded along the Coalfields Highway
- Synaphea petiolaris subsp. simplex (P3)– previously recorded in the same location as Leucopogon extremus
- Grevillea ripicola (P4) one plant recorded adjacent to the survey area on an old section of Griggs Road

A further 15 conservation significant species were considered to possibly occur within the survey area, based on their habitat preferences and relative visibility at the time of survey.

Fauna

Six conservation significant fauna species were recorded during the field survey:

- Carnaby's Black Cockatoo (Calyptorhynchus latirostris), Endangered WC Act, Endangered – EPBC Act
- Forest Red-tailed Black Cockatoo (Calyptorhynchus banksii naso), Vulnerable WC Act,
 Vulnerable EPBC Act
- Baudin's Black Cockatoo (Calyptorhynchus baudinii), Endangered WC Act, Vulnerable EPBC Act
- Chuditch (Dasyurus geoffroii), Vulnerable WC Act, Vulnerable EPBC Act
- Western Brush Wallaby (Macropus irma), Priority 4 DPaW listing
- Quenda (Isoodon obesulus subsp. fusciventer), Priority 4 DPaW

An additional six species are considered likely to occur in the survey area based on previous records and suitability of habitat:

- Western Ringtail Possum (Pseudocheirus occidentalis), Threatened WC Act, Endangered
 EPBC Act
- Southern Brush-tailed Phascogale (*Phascogale tapoatafa subsp. wambenger*), Schedule 6
 WC Act
- Peregrine Falcon (Falco peregrinus), Schedule 7 WC Act
- Western False Pipistrelle (Falsistrellus mackenziei) Priority 4 DPaW
- Dell's Ctenotus (Ctenotus Delli) Priority 4 DPaW
- Water rat (*Hydromys chrysogaster*) Priority 4 DPaW

Seventeen eucalypt trees, which are potentially suitable for Black Cockatoo breeding were recorded within the survey area, as well as feeding at a number of trees, but no breeding events were recorded.

The Eucalyptus woodlands, which make up much of the habitat of the survey area, are well represented in the surrounding State Forest and would be utilised by all the conservation significant species known or likely to occur in the area. With the exclusion of the Collie River and Hanson Brook, there is no habitat within the survey area that would be considered specific

to or solely relied upon by any of the conservation significant species known or likely to occur within the area, except for the Water Rat, which may rely on the water bodies of the Collie River and Hanson Brook.

This report is subject to, and must be read in conjunction with, the limitations set out in section 1.6 and the assumptions and qualifications contained throughout the report.

Table of contents

1.	Intro	Introduction1				
	1.1	Background	1			
	1.2	Purpose of report	1			
	1.3	Project location	1			
	1.4	Scope of works	1			
	1.5	Relevant legislation, conservation codes and background information	2			
	1.6	Report limitations and assumptions	2			
2.	Meth	nodology	4			
	2.1	Desktop assessment	4			
	2.2	Field survey	4			
	2.3	Limitations	7			
1.4 Scope of works 1.5 Relevant legislation, conservation codes and background information 1.6 Report limitations and assumptions 2. Methodology 2.1 Desktop assessment 2.2 Field survey. 2.3 Limitations 3. Desktop assessment 3.1 Regional biogeography 3.2 Landform and soils. 3.3 Hydrology. 3.4 Vegetation and flora. 3.5 Fauna 3.6 DPaW managed lands 3.7 Environmentally sensitive areas. 4. Field survey results 4.1 Watercourses and wetlands 4.2 Vegetation and flora. 4.3 Fauna 5. Conclusion. 5.1 Key findings 6. References.	11					
	3.1	Regional biogeography	11			
	3.2					
	3.3	Hydrology	11			
	3.4	Vegetation and flora	12			
	3.5	Fauna	15			
	3.6	DPaW managed lands	15			
	3.7	Environmentally sensitive areas	15			
4.	Field	l survey results	16			
	4.1	Watercourses and wetlands	16			
	4.2	Vegetation and flora	16			
	4.3	Fauna	25			
5.	Cond	clusion	36			
	5.1	Key findings	36			
6	Refe	rences	38			
ıbl	e i	ndex				
Tab	le 1	Data collected during the flora and vegetation field survey	5			
Tab	le 2	Field survey limitations	8			
Tab	le 3	Department of Water geographic atlas queries for the survey area	12			
Tab	le 4	Extents of vegetation associations mapped within the survey area				
Tab	le 5	Extents of vegetation complexes mapped within the survey area for the Jarrah Forest IBRA bioregion				
Tab	le 6	Vegetation types mapped within the survey area	17			
Tab	le 7	Extent of vegetation condition ratings within the survey area	22			

Table 8	Fauna habitats within the survey area	26
Table 9	Black Cockatoo Evidence recorded within and adjacent to the survey area	32
Table 10	Summary of fauna likelihood of occurrence – species considered likely to occur	
	or utilise the survey area	34

Appendices

Appendix A – Figures

Appendix B – Relevant legislation, conservation codes and background information

Appendix C – Desktop searches

Appendix D – Flora data

Appendix E – Fauna data

1. Introduction

1.1 Background

Collie Water has initiated a Feasibility Phase for the Wellington Myalup Water for Food Project. The aim of the project is to reduce the salinity in the Wellington Dam by extracting saline river flows and to provide suitable raw water to the Water Corporation to supplement dwindling potable water supplies in the area. The Project has identified, and is assessing, options for a river extraction site, a river water storage site and a location for the delivery of suitable raw water to the Water Corporation.

Seven storage options and three river extraction locations were examined in terms of relative whole of life cost and risk. In addition, two locations were examined for the delivery of water to the Water Corporation. The preferred configuration is as follows:

- River extraction at Buckingham
- Water storage at "Z system" mining void (previously called MUJA South)
- Delivery of suitable treated (filtered or desalinated) water to the Water Corporation's Harris
 Dam

GHD Pty Ltd (GHD) was commissioned to undertake a biological assessment of the potential pipeline alignments required to implement this preferred option.

1.2 Purpose of report

The purpose of the assessment was to delineate key flora, vegetation, fauna and surface water values within the survey area. The outcomes of the assessment will be used to select the final alignment of the pipeline to minimise environmental impact and to assist with the approvals process.

1.3 Project location

The survey area includes potential pipeline alignments from near Harris Dam, south to the 'Z system' mining void near Centaur Road, south of Collie (approximately 37 kilometres (km) long. The majority of the alignment is within or alongside existing powerlines, roads or tracks. The survey area is shown in Figure 1, Appendix A. A larger area, the study area, using a buffer of 20 km around the survey area, was used to identify the local and regional context of the survey findings.

The survey area is divided into four Priority areas, which are relevant to the potential, final alignment.

1.4 Scope of works

The scope of works was to undertake a Level 1 biological survey, as defined in relevant State Government guidelines (EPA 2004a, 2004b).

The following actions were completed to fulfil the scope:

- A desktop assessment of the study area was completed prior to the field survey work to identify all biological features and constraints, which may be in, or near the survey area
- Significant flora, fauna, vegetation /ecological communities, and their potential sensitivity to impact were identified

- Broad pre-European vegetation type(s) using Smith (1974) and Mattiske and Havel (1998) mapping were identified
- A field survey, including a targeted conservation significant flora and fauna survey, was conducted to verify / ground truth the desktop assessment findings
- Vegetation condition mapping was undertaken using the Environmental Protection Agency (EPA) and DPaW (2015) condition ratings
- Ecological community mapping was undertaken to a scale appropriate for the Bioregion
- Relevant environmental constraints mapping was undertaken using Geographic Information Systems (GIS) mapping software
- The survey area was broadly assessed for plant species diversity, density, composition, structure and weed cover
- Biological aspects likely to require referral of the project to the EPA were assessed
- Matters of National Environmental Significance (MNES) recorded during the assessment were considered and potential impacts on MNES as protected under the *Environment Protection and Biodiversity Conservation Act 1999* (EPBC Act) likely to require referral of the project to the Commonwealth Department of the Environment and Energy (DotEE) were noted
- A concise report on the findings of the biological survey was provided

1.5 Relevant legislation, conservation codes and background information

In Western Australia (WA) significant ecological communities, and specific flora and fauna are protected under both Federal and State Government legislation. In addition, regulatory bodies also provide a range of guidance and information on expected standards and protocols for environmental surveys.

An overview of key legislation and guidelines, conservation codes and background information relevant to this biological survey are provided in Appendix B.

1.6 Report limitations and assumptions

This report has been prepared by GHD for Collie Water and may only be used and relied on by Collie Water for the purpose agreed between GHD and the Collie Water as set out in section 1.2 of this report.

GHD otherwise disclaims responsibility to any person other than Collie Water arising in connection with this report. GHD also excludes implied warranties and conditions, to the extent legally permissible.

The services undertaken by GHD in connection with preparing this report were limited to those specifically detailed in the report and are subject to the scope limitations set out in the report.

The opinions, conclusions and any recommendations in this report are based on conditions encountered and information reviewed at the date of preparation of the report. GHD has no responsibility or obligation to update this report to account for events or changes occurring subsequent to the date that the report was prepared.

The opinions, conclusions and any recommendations in this report are based on assumptions made by GHD described in this report. GHD disclaims liability arising from any of the assumptions being incorrect.

GHD has prepared this report on the basis of information provided by Collie Water and others who provided information to GHD (including Government authorities), which GHD has not independently verified or checked beyond the agreed scope of work. GHD does not accept liability in connection with such unverified information, including errors and omissions in the report which were caused by errors or omissions in that information.

The opinions, conclusions and any recommendations in this report are based on information obtained from, and testing undertaken at or in connection with, specific sample points. Site conditions at other parts of the site may be different from the site conditions found at the specific sample points.

Investigations undertaken in respect of this report are constrained by the particular site conditions, such as the location of infrastructure, access and vegetation. As a result, not all relevant site features and conditions may have been identified in this report.

Site conditions may change after the date of this Report. GHD does not accept responsibility arising from, or in connection with, any change to the site conditions. GHD is also not responsible for updating this report if the site conditions change.

This report has assessed the flora and fauna within the survey area (Figure 1, Appendix A). Should the survey area change or be refined, further assessment may be required.

2. Methodology

2.1 Desktop assessment

Prior to the commencement of the field survey, a desktop assessment was undertaken to identify relevant environmental information pertaining to the study area and to assist in survey design. This included a review of:

- The Department of the Environment and Energy(DotEE) Protected Matters Search Tool (PMST) to identify communities and species listed under the EPBC Act potentially occurring within the study area (DotEE 2016) (Appendix C)
- The Department of Parks and Wildlife (DPaW) Threatened Ecological Communities (TECs) and Priority Ecological Communities (PECs) database to determine the potential for TECs or PECs to be present within the study area
- The DPaW NatureMap database for flora and fauna species previously recorded within the study area (DPaW 2007–) (Appendix C)
- The DPaW Threatened (Declared Rare) and Priority Flora (TPFL) database and the
 Western Australia Herbarium database (WAHERB) for Threatened flora species listed
 under the Wildlife Conservation Act 1950 (WC Act) and listed as Priority by the DPaW,
 previously recorded within the study area
- Existing datasets including previous pre-European vegetation mapping of the survey area (Smith 1974, Mattiske and Havel 1998), aerial photography, geology/soils and hydrology information to provide background information on the variability of the environment, likely vegetation units and to identify areas with potential to contain TECs, PECs, and Threatened and Priority listed flora and fauna species

2.2 Field survey

2.2.1 Vegetation and flora

The field survey was undertaken on the 23rd to 25th of November 2016. The survey was a Level 1 (reconnaissance) survey and was undertaken to describe the dominant vegetation units, assess vegetation condition and identify and record vascular flora taxa present at the time of survey. Opportunistic searches for conservation significant flora identified in the desktop assessment was also undertaken.

The survey methodology employed by GHD was consistent with the EPA Guidance Statement No. 51 Terrestrial Flora and Vegetation Surveys for Environmental Impact Assessment in Western Australia (EPA 2004a), and Technical Guide – Flora and Vegetation Surveys for Environmental Impact Assessment (EPA and DPaW 2015).

Data collection

Field survey methods involved traversing the survey area by foot and vehicle. Vegetated areas were assessed using transects and Rapid Assessment points, whereby dominant species and vegetation structure were identified. Field data at each assessment point were recorded on a pro-forma data sheet and included the parameters listed in Table 1.

Table 1 Data collected during the flora and vegetation field survey

Aspect	Measurement
Collection attributes	Personnel/recorder; date, photographs of vegetation types and condition.
Physical features	Aspect, soil attributes, ground surface features.
Location	Coordinates recorded in GDA94 datum using a hand-held Global Positioning System (GPS) tool to accuracy approximately ± 5 m.
Vegetation condition	Vegetation condition was assessed using the condition rating scale devised by EPA and DPaW 2015
Disturbance	Level and nature of disturbances (e.g. weed presence, fire and time since last fire, impacts from grazing, exploration activities).
Flora	List of dominant flora from each structural layer as well as opportunistic records of all flora species observed.

A flora inventory was compiled from the taxa recorded at the assessment points and from opportunistic floristic records throughout the survey area.

Vegetation units

Vegetation units were identified and boundaries delineated using a combination of aerial photography, topographical features and field data/observations. The units were described based on structure, dominant taxa and cover characteristics as defined in field observations.

Vegetation condition

The vegetation condition of the survey area was assessed and mapped in accordance with the vegetation condition rating scale for the South West and Interzone Botanical Provinces (EPA and DPaW 2015). This scale recognises the intactness of vegetation, which is defined by the following:

- Completeness of structural levels
- Extent of weed invasion
- Historical disturbance from tracks and other clearing or dumping
- The potential for natural or assisted regeneration

The scale consists of six rating levels as outlined in Appendix B.

Flora identification

Species that were well known to the survey botanist were identified in the field; all other species were collected and assigned a unique collection number to facilitate tracking. All plant specimens collected during the field assessment were dried and processed in accordance with the requirements of the WA Herbarium. Plant species were identified by the use of taxonomic literature, electronic keys and online electronic databases.

The conservation status of all recorded flora was compared against the current lists available on *FloraBase* (WA Herbarium 1998–) and the EPBC Act Threatened species database provided by DotEE (2017).

Nomenclature used in this report follows that used by the WA Herbarium as reported on *FloraBase* (WA Herbarium 1998–).

Surveys for conservation significant flora

Prior to the field survey, information obtained from the desktop assessments (e.g. aerial photography, geology, soils and topography data, EPBC Act PMST, *Naturemap*) was reviewed to determine conservation significant flora taxa potentially present within the survey area and

locations. Additionally, ecological information (e.g. habitat, associated flora taxa and phenology) was sourced from *FloraBase* (WA Herbarium 1998–) and other relevant publications where available, to provide further details.

Potential habitats were searched by opportunistic sampling. Locations within the survey area with differing hydrology, fire or disturbance history to the surrounding areas were also searched where identified.

The following data was recorded when any known or potential threatened, priority or significant flora was located: GPS location, height (centimetre (cm)), number of plants and corresponding area of population, reproductive state and plant condition.

2.2.2 Fauna

A Level 1 fauna assessment (reconnaissance survey) of the survey area was undertaken on the 23rd – 25th November 2016. The fauna survey was undertaken in conjunction with the vegetation and flora assessment and with reference to *Guidance Statement No. 56* Terrestrial Fauna Survey for Environmental Impact Assessment in Western Australia (EPA 2004b). The purpose of the reconnaissance survey was to verify the accuracy of the desktop study, and to characterise the fauna and faunal assemblages present in the survey area.

The majority of the survey area was traversed on foot and by vehicle over the course of one day to identify and describe the dominant fauna habitat types present and their condition, assess habitat connectivity, identify and record fauna species within the survey area. An assessment of the likelihood of conservation significant fauna and their habitats occurring within the survey area was also undertaken.

Habitat assessment

A fauna habitat assessment was undertaken to document the type, condition and extent of habitats within the survey area. The following information was recorded:

- Habitat structure (e.g. vegetation type, presence/absence of structural layers such as ground cover and mid storey
- Presence/absence of refuge including: density of ground covers, fallen timber (coarse woody debris), hollow-bearing trees and stags and rocks/boulder piles, and the type and extent of each refuge
- Presence/absence of waterways including type, extent and habitat quality within waterway
- Location of the habitat within the survey area in comparison to the habitat within the surrounding landscape
- Habitat connectivity and identification of wildlife corridors within and immediately adjacent to the survey area
- Current land use and disturbance history
- Evaluation of key habitat features and types identified during the desktop assessment relevant to fauna of conservation significance
- Evaluation of the likelihood of occurrence of conservation significant fauna within the habitat (based on presence of suitable habitat)

Opportunistic fauna searches

Opportunistic fauna searches were also conducted across the survey area, which involved:

 Searching the survey area for tracks, scats, bones, diggings and feeding areas for both native and feral species

- Searching through microhabitats including turning over leaf litter and examining tree hollows and hollow logs
- Visual and aural surveys for species potentially utilising the survey area

Targeted habitat assessment for Black Cockatoo species

A habitat assessment for Black Cockatoo species was conducted in accordance with the EPBC Act referral guidelines (Department of Sustainability, Environment, Water, Populations, and Communities (DSEWPaC 2012). The assessment included the identification, description and recording of:

- Potential and actual breeding habitat (relevant tree species with a DBH of >500 mm for Jarrah, Marri and Flooded Gum (*Eucalyptus rudis*) or DBH of >300 mm for Wandoo or Salmon Gum
- Existing tree hollows and any evidence of use by Black Cockatoos
- The diameter at breast height (DBH) of trees with existing hollows
- Potential night roosting and foraging habitat

Fauna nomenclature

Nomenclature used in this report follows that used by the WA Museum and the DPaW NatureMap database (DPaW 2007–) with the exception of birds, where by Christidis and Boles (2008) was used.

2.3 Limitations

2.3.1 Desktop limitations

Desktop investigations use a variety of online resources such as the WA Museum and DPaW *NatureMap* database (DPaW 2007–), and the EPBC Act PMST. The responsibility for the accuracy of such data remains with the issuing authority, not with GHD.

The EPBC Act PMST is based on bioclimatic modelling for the potential presence of species. As such, this does not represent actual records of the species within the area. The records from the DPaW searches of threatened flora and fauna provide more accurate information for the general area. However, some records of collections, sightings or trappings cannot be dated and often misrepresent the current range of threatened species.

New Wildlife Conservation (Rare Flora) and Wildlife Conservation (Specially Protected Fauna) Notices were gazetted on 3 November 2015. The format of these Notices has been changed to align with the EPBC Act threatened species lists. To date information contained in publically available databases such as NatureMap does not reflect these newly gazetted Notices. This report has been updated to reflect the conservation status of flora and fauna listed in these Notices. However, the outputs of database searches contained in this report such as NatureMap, does not reflect the conservation status of flora and fauna listed in these Notices.

2.3.2 Field survey limitations

The EPA and DPaW (2015) Technical Guide states that flora and fauna survey reports for environmental impact assessment in Western Australia should contain a section describing the limitations of the survey methods used. The limitations and constraints associated with this field survey are discussed in Table 2.

 Table 2
 Field survey limitations

Aspect	Constraint	Comment
Sources of information and availability of contextual information.	Minor	 Adequate information is available for the survey area; this includes: Broad scale (1:250,000) mapping by Mattiske and Havel (1998), Smith (1974) and digitised by Shepherd et al. (2002) Regional biogeography (Hearn et al. 2002, Williams and Mitchell 2001)
Scope (what life forms were sampled etc.)	Nil	Vascular flora and terrestrial vertebrate fauna were sampled during the survey. Non-vascular flora, invertebrate and aquatic fauna were not surveyed.
Proportion of flora collected and identified (based on sampling, timing and intensity) Proportion of fauna	Minor (fauna)	The vegetation and flora survey was undertaken in November (late Spring) 2016. The flora recorded from the field survey is detailed in Section 4.2.4 and a full flora species list is provided in Appendix D. The portion of flora collected and identified was considered good; but it is possible that the survey underrecorded some grass species (Poaceae) and herbs due to a late spring field assessment. Not all pasture and weed species were recorded.
identified, recorded and/or collected		The fauna survey was undertaken in November 2016 and was a reconnaissance survey only. The fauna assessment sampled those species that can be easily seen, heard or have distinctive signs, such as tracks, scats, diggings, etc. Many cryptic species would not have been identified during a reconnaissance survey. Seasonal variation within species often requires targeted surveys at specific times of the year. Of the fauna species recorded during the survey, all species were identified to species level.
		The fauna assessment was aimed at identifying habitat types and terrestrial vertebrate fauna utilising the survey area. No sampling for invertebrates or aquatic species occurred. The information available on the identification, distribution and conservation status of invertebrates is generally less extensive than that of vertebrate species.
Flora determination	Minor	Flora determination was undertaken by the GHD botanist in the field and from online and published references for collected specimens.
		Twelve collections could only be identified to genus level, with a number of these tentative species identifications due to lack of flowering or fruiting material required for identification. None are considered likely to be conservation significant species. A number of introduced species were not identified to species level.
		The taxonomy and conservation status of WA flora is dynamic. This report was prepared with reliance on taxonomy and conservation status current at the time report development, but it should be noted this may change in response to ongoing research and review of International Union for Conservation Nature criteria.

Aspect	Constraint	Comment
Completeness and further work which might be needed (e.g. was the relevant area fully surveyed)	Minor	The majority of the survey area which supported native vegetation was accessed on foot or traversed by vehicle. The access tracks created as a result of infrastructure development (road and power services) allowed access to the majority of the survey area. Information gained from the survey was extrapolated across those sections of the survey area not accessed on foot during the field survey to assist with determining the vegetation and habitat types for the entire survey area. Extrapolation was based on high quality aerial photography of the area, as well as ground-level visual assessment.
Mapping reliability	Minor	The vegetation was mapped using high resolution Environmental Systems Research Institute aerial imagery obtained from Landgate, topographical features, previous broad scale mapping (Smith 1974) and field data. Data was recorded in the field using hand-held GPS tools (e.g. Samsung Galaxy tablet, with Collector application). Certain atmospheric factors and other sources of error can affect the accuracy of GPS receivers. The GPS units used for this survey are accurate to within ±5 metres on average. Therefore the data points consisting of coordinates recorded from the GPS may contain inaccuracies.
Timing/weather/ season/cycle	Nil	The field survey was conducted during spring (23 to 25 November 2016). In the three months prior to the survey (August-October), Collie weather station (No. 009628, BoM 2017) recorded a total of 365 mm of rainfall. This total is approximately 16% higher than the long-term average (314 mm) for the same period (BoM 2017). The weather conditions recorded during the field survey were: Average daily maximum temperature of 31.2 °C (Collie East weather station No. 009994). Average daily minimum temperature of 11.3 °C (Collie East weather station No. 009994) Daily rainfall 0.0 mm. The weather conditions at the time of survey did not adversely affect the survey outcome.
Disturbances (e.g. fire, flood, accidental human intervention)	Minor	Much of the survey area has been subject to historical disturbance events (e.g. clearing, agricultural activities); however, these disturbances did not impact the efficacy of the survey. Some patches of burnt vegetation were recorded in regrowth Jarrah forest in the north of the survey area, but most species were identifiable.
Intensity (in retrospect, was the intensity adequate)	Nil	The vascular flora of the survey area was sampled in accordance with EPA (2004a) and EPA and DPaW (2015) and terrestrial fauna sampled in accordance to EPA (2004b). The survey area was sufficiently covered during the survey.
Resources	Nil	Adequate resources were employed during the field survey. Six person days were spent undertaking the survey.

Aspect	Constraint	Comment
Access restrictions	Minor	Minor access problems were encountered during the survey. Some areas on private property and the immediate area surrounding the Muja power station were unable to be accessed, however, these areas were primarily cleared farmlands, with a very small area of river vegetation.
Experience levels	Nil	The GHD staff who executed the survey are practitioners suitably qualified and experienced in their respective fields. Anna Napier (Principal Botanist) has over 32 years' experience undertaking surveys within WA. Glen Gaikhorst (Senior Zoologist) has over 22 years' experience undertaking fauna surveys in WA.

3. Desktop assessment

3.1 Regional biogeography

The survey area is situated in the South West Botanical Province of Western Australia (Beard 1990) within the Jarrah Forest Bioregion and the Northern and Southern Jarrah Forest sub-regions as described by the Interim Biogeographic Regionalisation of Australia (IBRA).

The Northern Jarrah Forest sub-region incorporates the area east of the Darling Scarp, overlying Archaean granite and metamorphic rocks of an average elevation of 300 m, capped by an extensive lateritic duricrust, dissected by later drainage and broken by occasional granite hills. Vegetation comprises Jarrah - Marri forest in the west with Bullich and Blackbutt in the valleys grading to Wandoo and Marri woodlands in the east with Powder bark on breakaways. There are extensive but localised sand sheets with *Banksia* low woodlands. Heath is found on granite rocks and as a common understorey of forests and woodlands in the north and east (Williams and Mitchell 2001).

The Southern Jarrah Forest is described as duricrusted plateau of Yilgarn Craton characterised by Jarrah-Marri forest on laterite gravels and, in the eastern part by Wandoo – Marri woodlands on clayey soils. Elluvial and alluvial deposits support *Agonis* shrublands. In areas of Mesozoic sediments, Jarrah forests occur in a mosaic with a variety of species-rich shrublands. The climate is Warm Mediterranean (Hearn et al. 2002).

3.2 Landform and soils

Landform and soil mapping by Heddle et al. (1980) indicates the survey area traverses a range of types, including uplands and valleys. These are:

- D (Dwellingup): Gently undulating landscape with duricrust on ridges; sands and gravels in shallow depressions
- Yg (Yarragil): Valleys of the western part of the plateau; sandy gravels on the slopes; orange earths in swampy floors
- Mu (Murray): Deeply incised valleys with red and yellow earths on slopes; narrow alluvial terraces
- Co (Collie): Gently undulating landscape dominated by duricrust, gravels and grey sands
- CR (Cardiff): Broad, shallow swampy depressions dominated by grey sands
- Mu (Muja): Minor valleys with gravelly slopes and sandy swampy valley floors

3.3 Hydrology

A summary of the Department of Water (DoW) Geographic Data Atlas (DoW 2016) queries for the survey area is provided in Table 3.

Table 3 Department of Water geographic atlas queries for the survey

Aspect	Details	Result
Groundwater areas	Groundwater areas proclaimed under the Rights in Water and Irrigation Act 1914 (RIWI Act)	Collie Groundwater Area
Surface water areas	Surface water areas proclaimed under the RIWI Act.	None present
Irrigation district	Irrigation Districts proclaimed under the RIWI Act.	Collie River Irrigation District
Rivers	Rivers proclaimed under the RIWI Act.	None present
Public Drinking Water Source Areas (PDWSA)	PDWSAs is a collective term used for the description of Water Reserves, Catchment Areas and Underground Pollution Control Areas declared (gazetted) under the provisions of the Metropolitan Water Supply, Sewage and Drainage Act 1909 or the Country Area Water Supply Act 1947.	None present
Waterway Management Areas	Areas proclaimed under the <i>Waterway</i> Conservation Act 1976.	None present

3.4 Vegetation and flora

3.4.1 Broad vegetation mapping and extents

Broad scale (1:250,000) pre-European vegetation mapping of the Collie area was completed by Smith (1974) at an association level. The mapping indicates that two vegetation associations are present within the survey area:

- Vegetation association 3: Medium forest; jarrah-marri
- Vegetation association 1114: Shrublands tree-heath; paperbark over teatree thickets

As part of the Regional Forest Agreement, Mattiske and Havel (1998) mapped vegetation complexes of the forest regions of south west WA at a scale of 1:50,000. Mattiske and Havel (1998) mapping indicates that six vegetation complexes are present within the survey area:

- CF (Cardiff): Open woodland of Allocasuarina fraseriana-Banksia spp. –Xylomelum occidentale-Nuytsia floribunda on sandy soils on valley slopes in the subhumid zone
- CI: Open forest of *Eucalypt marginata* subsp. *marginata-Corymbia calophylla- Allocasuarina fraseriana* on gravelly sandy upland soils in the subhumid zone
- MJ (Muja): Open woodland of Melaleuca preissiana-Banksia littoralis-Banksia
 ilicifolia with some Eucalytpus patens on moister sites, Banksia spp. On drier sites of
 valley floors in the subhumid zone
- Yg1 (Yarragil 1): Open forest of Eucalyptus marginata subsp. marginata-Corymbia calophylla on slopes with mixtures of Eucalyptus patens and Eucalyptus megacarpa on the valley floors in humid and subhumid zone
- D1 (Dwellingup 1): Open forest of *Eucalyptus marginata* subsp. *marginata-Corymbia* calophylla on lateritic uplands in mainly humid and subhumid zones
- MY1 (Murray 1): Open forest of Eucalyptus marginata subsp. marginata-Corymbia calophylla-Eucalyptus patens on valley slopes to a fringing woodland of Eucalyptus rudis –Melaleuca rhaphiophylla on the valley floors in the subhumid zone

The pre-European mapping by Smith (1974) has been adapted and digitised by Shepherd et al. (2002). The extent of the vegetation associations has been determined by the State-wide vegetation remaining extent calculations maintained by the DPaW (latest update June 2015–Government of Western Australia (GoWA) 2015). Table 4 presents the current extents remaining of both vegetation associations are greater than 42 % of their pre-European extents at all scales (e.g. State, IBRA bioregion, IBRA subregion and Local Government Area (LGA)), and are therefore above the 30 % threshold level referenced by the EPA (2000)¹.

Table 4 Extents of vegetation associations mapped within the survey area

Vegetation association	Scale	Pre- European extent (ha)	Current extent (ha)	Remaining (%)	% Current extent in all DPaW managed lands
Jarrah Fores	t IBRA bioregion	4,506,660.26	2,422,782.9	53.76	69.01
Southern Jar sub-region	rah Forest IBRA	2,607,879.53	1,312,477.9	50.33	68.87
Northern Jarr sub-region	rah Forest IBRA	1,898,780.73	1,110,305.8	58.47	69.17
3	State: Western Australia	2,661,405.06	1,810,489.41	68.03	81.09
	IBRA bioregion: Jarrah Forest	2,390,591.42	1,611,061.04	67.39	80.56
	IBRA sub-region: Southern Jarrah Forest	908,099.68	723,434.99	79.66	83.85
	IBRA sub-region: Northern Jarrah Forest	1,482,491.74	887,626.05	59.87	77.89
	LGA: Collie	158,906.05	131,852.99	82.98	89.06
1114	State: Western Australia	19,836.15	12,083.66	60.92	78.88
	IBRA bioregion: Jarrah Forest	19,836.15	12,083.66	60.92	78.88
	IBRA sub-region: Southern Jarrah Forest	9,835.04	7,784.10	79.15	90.76
	IBRA sub-region: Northern Jarrah Forest	10,001.10	4,299.56	42.99	57.36
	LGA: Collie	8,686.92	7,047.21	81.12	92.43

(Smith 1974, GoWA 2015)

¹ The 30 per cent threshold is the level below which species loss appears to accelerate exponentially at an ecosystem level (EPA 2000).

The Local Biodiversity Program (2013) has assessed vegetation complexes described and mapped by Mattiske and Havel (1998) against presumed Pre-European extents within the Jarrah Forest IBRA region. The current extents of the vegetation complexes within the Jarrah Forest IBRA bioregion are greater than 60 % of their calculated pre-European extents and are therefore above the 30 % threshold level, Table 5.

Table 5 Extents of vegetation complexes mapped within the survey area for the Jarrah Forest IBRA bioregion

Vegetation complex	Pre-European extent (ha)	2013 native vegetation extent (ha)	% of pre- European extent remaining	% of pre-European extent with some level of formal protection
CF	6,237	3,754.16	60.20	0
CI	11,005	7,650.21	69.52	6.28
MJ	10,201	6,130.85	60.10	2.30
Yg1	80,202	65,804.19	82.05	10.18
D1	20,8516	184,314.73	88.39	8.48
MY1	68,695	531,16.53	77.32	26.95

(Mattiske and Havel 1998, Local Biodiversity Program 2013)

3.4.1 Conservation significant ecological communities

The EPBC Act PMST did not identify any federally listed TECs potentially occurring within the study area (DotEE 2016). Similarly, a search of the State listed TEC and PEC database did not indicate the presence of any communities within the study area (DPaW 2016).

3.4.2 Flora diversity

A search of the *Naturemap* database identified 716 flora taxa previously recorded within the study area. Dominant families included

- Fabaceae (89 taxa)
- Myrtaceae (61 taxa)
- Proteaceae (57 taxa)

3.4.3 Conservation significant flora

Desktop searches of the EPBC Act PMST and *NatureMap* databases identified the presence/potential presence of 36 conservation significant flora taxa within the study area. The desktop searches recorded:

- Eight species listed as Threatened under the EPBC Act and/or as Declared Rare Flora under the WC Act
- One Priority 1 species
- Six Priority 2 species
- Thirteen Priority 3 species
- Eight Priority 4 species

3.5 Fauna

3.5.1 Fauna diversity

NatureMap identified 195 native, vertebrate, fauna taxa previously recorded within the study area. This total included ten amphibians, 113 birds, 37 mammals and 30 reptiles. Non-vertebrate taxa and five fish were excluded from this assessment.

3.5.2 Conservation significant fauna

Searches of the EPBC Act PMST and *NatureMap* database identified the presence/ potential presence of 29 conservation significant fauna species. Species identified by the EPBC Act PMST as marine, migratory marine or migratory wetland were excluded from this assessment as no marine or wetland habitat was present within or nearby the survey area. However, species identified by the PMST as migratory terrestrial were considered as part of this assessment.

3.6 **DPaW** managed lands

Three DPaW-managed conservation areas are located within the survey area, these are:

- Collie State Forest (Class A), located within the southern portion of the survey area
- Unnamed Estate, located within a small portion in the northern portion of the survey area
- Harris River State Forest (Class A), located within the northern portion of the survey area

DPaW managed reserves are shown in Figure 2, Appendix A.

3.7 Environmentally sensitive areas

No Environmentally Sensitive Areas (ESAs) are located within, or adjacent to, the survey area.

4. Field survey results

4.1 Watercourses and wetlands

The survey corridor crosses a number of minor and larger watercourses. The most significant crossings/intercepts are of the Collie River in Priority Area 2, at which there are permanent pools, and in Priority Area 3, where the survey corridor runs parallel to a southern tributary of the Collie River, which supports a range of dampland vegetation.

The area, where the alignment crosses the Collie River (Figure 2), appears to have permanent water present, based on aerial photography, but could not be accessed during the field survey due to its location on private property.

4.2 Vegetation and flora

4.2.1 Vegetation types

The field survey recorded seven vegetation types, as well as completely disturbed land. One of the vegetation types consists of non-native planted trees in a plantation. The vegetation types are described in Table 6 and mapped at Figure 3, Appendix A

The predominant vegetation within the survey area is Jarrah/Marri forest regrowth (VT1), which occurs within much of the existing powerline corridors in the northern part of the survey area, on upland, heavy lateritic soils. This vegetation was cleared for powerline construction and maintenance and regrowth is in varying stages and conditions, with eucalypt trees largely removed. Occasional mature eucalypt trees remain at the outer edges of the survey corridor. The regrowth shr1.94ubs and herb species have variable dominance in different areas, depending on the soil type and availability of moisture.

Some areas of intact Jarrah/Marri forest remain within the survey area (VT2), primarily within the southern part, from Quinns Road south along the Coalfields Highway and including sections along Centaur Road. This vegetation is generally in a lower lying landform, with a sandy, gravelly soil type, and grades into dampland vegetation types at the lowest points in the landscape.

Two dampland vegetation types are present at a number of locations, including small drainage lines and low points (VT3), as well as on a broader flat, along Centaur Road in the southern part of the survey area (VT4). The dampland vegetation contains Myrtaceous shrubs and trees such as *Melaleuca, Kunzea* and *Taxandria*, as well as *Eucalyptus rudis*.

The remaining vegetation types are indicative of previous disturbance along the powerline corridors and include Kunzea/mixed shrubland regrowth on deep sand (VT5) and scattered native plants over introduced grasses and herbs (VT6).

The vegetation types are representative of the broad vegetation associations across the area described by Smith (1974) and of some vegetation complexes described by Mattiske and Havel (1998).

 Table 6
 Vegetation types mapped within the survey area

Vegetation Type	Description	Landform and extent (ha)	Representative photograph
Eucalyptus marginata/ Corymbia calophylla forest regrowth (VT1)	Occasional Banksia grandis, Persoonia longifolia, Hakea prostrata and Kunzea glabrescens over medium shrubland of a range of species including Hakea prostrata, Acacia pulchella, Taxandria linearifolia, Billardiera fusiformis, Bossiaea linophylla, Xanthorrhoea preissii, Macrozamia riedlei and Pteridium esculentum over low shrubs of Hypocalymma angustifolium, Hibbertia spp., Hemigenia pritzelii, Bossiaea ornata, Tetraria sp. Jarrah Forest, Phyllanthus calycinus and Desmocladus fasciculatus. There are occasional mature or regrowth Eucalyptus marginata (Jarrah) and/or Corymbia calophylla (Marri) trees along the edges of the powerline corridors or roads. Where these areas have not been previously slashed for powerline access and protection the understorey has a scattered taller shrub layer and a denser low shrubland/groundcover layer, with a higher percentage cover of sedges. Small, low lying patches in this vegetation type sometime contain dampland species similar to those described in VT3 but somewhat artificial due to the additional collection of water along the cleared corridors.	Gravelly, lateritic slopes and hilltops with occasional shallow gullies. 55.78 ha	

Vegetation Type	Description	Landform and extent (ha)	Representative photograph
Eucalyptus marginata open forest (VT2)	Open Forest of Eucalyptus marginata and scattered Corymbia calophylla over very open woodland of Persoonia longifolia ± Allocasuarina fraseriana over open heathland of Hibbertia hypericoides, Bossiaea obovatus, H. commutata, Babingtonia camphorosmae and Xanthorrhoea preissii over Tetraria sp. Jarrah Forest and Desmocladus fasciculatus sedgeland over mixed herbs. The understorey species of this vegetation type vary depending on its location in the landscape, with some areas on more gravelly soils and others on lower lying, sandy gravelly flats.	Sandy, loamy gentle slopes and flats. 11.77 ha	

Vegetation Type	Description	Landform and extent (ha)	Representative photograph
Eucalyptus rudis/ Melaleuca low forest/ shrubland (VT3)	Minor gullies: Scattered to open forest of Eucalyptus rudis over woodland of Melaleuca preissiana or Melaleuca rhaphiophylla over shrubland of Pericalymma elliptica, Astartea scoparia, Taxandria linearifolia, over low shrubland of Hypocalymma angustifolium over herbs. Damp flats: Open forest of Eucalyptus rudis over occasional/ patches Melaleuca preissiana over open mixed shrubland of Pericalymma elliptica, Astartea scoparia, Acacia extensa and / or Melaleuca pauciflora over low shrubland / sedgeland of Phlebocarya ciliata, Mesomelaena tetragona, Leptocarpus ?laxus and Hibbertia vaginata.	Sandy, loamy flats or minor gullies with sandy clay base. 12.09 ha	
Mixed shrubland on damp flats (VT4)	Scattered Melaleuca preissiana over mixed shrubland of Acacia pulchella, Hypocalymma angustifolia, Astartea scoparia, Melaleuca pauciflora and Jacksonia furcellata over sparse heathland of Patersonia occidentalis, Leptocarpus? laxus and Lepidosperma sp.	Low lying, seasonally damp flat. 2.72 ha	

Vegetation Type	Description	Landform and extent (ha)	Representative photograph
Kunzea tall shrubland (VT5)	Tall open shrubland of Kunzea glabrescens with scattered Banksia attenuata over low shrubland of Hibbertia hypericoides, Phlebocarya ciliata, Hypocalymma angustifolia and Dasypogon bromeliifolius over mixed sedges and herbs.	Low white sand dune / deep sand on gentle slope. 7.68 ha	
Scattered natives (VT6)	Very occasional plants or clumps of a range of native species over introduced grasses and herbs. The native species are representative of the adjacent Jarrah/Marri forest understorey. Occasional trees of <i>Eucalyptus marginata</i> or <i>Corymbia calophylla</i> over mid and low shrubs are present on some of the outer edges of the survey corridor and the vegetation is representative of VT2.	Gravelly, loamy gentle slope. 10.40 ha	10
Plantation (VT7)	Non-local Eucalyptus trees in a plantation over pasture.	Gravelly, loamy gentle slope. 1.94 ha	

Vegetation Type	Description	Landform and extent (ha)	Representative photograph
Highly Disturbed (HD)	Agricultural or other cleared land with no native species.	63.91 ha	

4.2.1 Conservation significant ecological communities

No TECs or PECs were recorded during the survey.

4.2.2 Other significant vegetation

All the vegetation types within the survey area are well represented within the local and regional area and are not representative of restricted associations.

However, the survey area supports a number of areas of dampland and riparian (creek edge) vegetation (VT3, VT4). These are defined by the presence of wetland dependent species such as *Melaleuca preissiana*, *M. rhaphiophylla*, *M. viminea*, *Eucalyptus rudis* and *Taxandria linearifolia*. These vegetation types are considered, significant as defined by EPA (2004a) as they represent vegetation that grows in association with watercourses and/or wetlands.

4.2.3 Vegetation condition

The vegetation condition across the survey area varies from Excellent to Completely Degraded, depending on the previous level of clearing or disturbance. Some Jarrah/ Marri forest (VT2) and dampland shrubland (VT4) in the lower lying areas remains in Excellent condition, as it has not been impacted by powerlines, tracks or agriculture. Parts of the survey corridor, particularly those including roads but adjacent to intact forest, contain highly degraded areas, Jarrah/marri forest regrowth and forest in Excellent condition within the same strip. The majority of the survey area is in Highly Degraded (7) condition due to the considerable stretches across farmland and contained within cleared road areas.

 Table 7
 Extent of vegetation condition ratings within the survey area

Condition rating	Extent (ha)
Excellent	15.24
Excellent to Very Good	3.88
Very Good	42.28
Good to Very Good	3.95
Good	13.60
Good to Completely Degraded	6.36
Degraded	13.04
Degraded to Completely Degraded	1.16
Completely Degraded	66.68
Total	166.20 ha

4.2.4 Flora diversity

Two hundred and twenty-eight flora species were recorded during the survey. This total comprised 209 native and 19 introduced and/or naturalised flora. Dominant families recorded from the survey area included:

- Fabaceae (41 species, 4 introduced)
- Proteaceae (25 species, none introduced)
- Myrtaceae (23 species, 1 introduced)
- Dilleniaceae (11 species, none introduced)

Dominant genera recorded from the survey area included:

Acacia (17 species, 2 introduced)

- Hibbertia (11 species)
- Hakea (9 species)
- Gompholobium (6 species)

A list of the flora identified within the survey area is provided in Appendix D.

4.2.5 Conservation significant flora

Three species of conservation significant flora were recorded within, or immediately adjacent to, the survey area during the survey. One, *Grevillea rara*, is listed as Endangered under the EPBC Act and WC Act.

Grevillea rara (Endangered)

Grevillea rara grows within the Jarrah/Marri forest in the vicinity of Harris River Dam near Collie. It is a shrub to 2 m high, and appears to be a disturbance opportunist, growing in dense stands after clearing or ground disturbance. It has previously been recorded at a number of locations along Harris River Dam Road (WA Herbarium 1998–).

This species was recorded in the same locations along a section of Harris River Dam Road during the survey (see Figure 3, Appendix A, Plate 1). Approximately 250 plants were recorded, spread along disturbed areas under the existing powerline or near the road edge. Many of the plants were already marked with flagging tape.



Plate 1 Grevillea rara on Harris River Road

Synaphea hians (Priority 3)

Synaphea hians is a low growing, spreading shrub (up to 1 m) with yellow flowers in September to November. It grows in a range of soils on rises in woodland or upslope of damp areas.

Over 100 plants were recorded adjacent to Coalfields Highway above an embankment in sandy/gravelly soil (Figure 3, Appendix A and Plate 2).



Plate 2 Synaphea hians

Grevillea ripicola (Priority 4)

Grevillea ripicola is a spreading shrub to 2 m high with distinctive foliage. It grows on a range of soils on swampy flats, granite outcrops, or along watercourses within the Jarrah Forest Bioregion (WA Herbarium 1998–).

One plant of this species was recorded along an old section of Griggs road, in the southern part of the survey area. It is approximately 13 m from the edge of the survey corridor.

Other Priority flora

A further three conservation significant species have been previously recorded within or immediately adjacent to the survey area. These are discussed below.

Caladenia leucochila (Critically Endangered)

This orchid species has previously been recorded immediately adjacent to the survey area, on the western side of Centaur Road. It is a small, white orchid, growing on grey sandy soil in Jarrah – Marri forest. It flowers between September and October (DPaW 2015) and would therefore not have been visible or identifiable at the time of the survey.

Leucopogon extremus (Priority 2)

This species is a low shrub to 0.5 m high with greenish-white flowers. It grows in wet, sandy clay to sandy loam and flowers between September and October. It has previously been recorded within a rehabilitation area in proximity to the artificial wetland adjacent to Centaur Road to the east (DPaW 2007–) but was not observed during the current survey.

Synaphea petiolaris subsp. simplex (Priority 3)

This low shrub species grows to 0.6 m high, and has yellow flowers from September to October. It grows on sandy soils on flats in winter-wet areas. The species was not seen during the field survey although *Synaphea* species were targeted, collected and identified at the WA Herbarium.

Likelihood of occurrence

A likelihood of occurrence assessment (based on the range, habitat requirements and previous records of the species) was conducted for all conservation significant taxa identified in the desktop assessment (Appendix D). The likelihood of assessment concluded that four species were present (*Grevillea rara* Endangered, *Synaphea hians* P3) with *Leucopogon extremus* P2 and *Synaphea petiolaris* subsp. simplex P3 having been previously recorded within the survey area. One species is likely to occur (*Caladenia leucochila* Critically Endangered) and *Grevillea ripicola* P4 was recorded adjacent to survey area. In addition, it was considered that 15 species could possibly occur and 15 species were unlikely or highly unlikely to occur.

4.2.6 Introduced flora

A range of introduced species are present within the survey area, primarily consisting of introduced grasses and herbs, generally in lower lying areas and areas with sandy or sandy gravelly soils. Few introduced species are present on heavy lateritic soils on uplands. Few introduced shrub or tree species were recorded, except for non-endemic eucalypt trees in a plantation area and a small patch of Victoria Teatree (*Leptospermum laevigatum) and *Acacia pycnantha in a roadside drain on Centaur Road.

No species listed as a Declared Pest under the *Biosecurity and Agriculture Management Act* 2007 were recorded nor were there any Weeds of National Significance (WONS).

4.3 Fauna

4.3.1 Fauna habitats

Five fauna habitat types were identified and described within the survey area (Table 8) and include *Eucalyptus* (Jarrah/Marri) Forest, Jarrah/Marri/*Allocasuarina* Forest on sandy soils, Shrublands in ephemeral damplands, Collie River, Minor drainage lines and *Eucalyptus* Forest regrowth. Most of the survey area is existing cleared areas/plantation or of *Eucalyptus* regrowth.

The *Eucalyptus* Woodland habitat type is well represented in the immediate vicinity of the survey area and in the broader Collie district. The Shrubland and Damplands appear to be less common in the local and broader area.

The values of each habitat type are discussed below in Table 8.

Table 8 Fauna habitats within the survey area

Habitat description

Eucalyptus (Jarrah/Marri) Forest

This habitat is comprised of Eucalyptus marginata open forest (VT2)

These vegetation types all had a shrub layer understorey with thick leaf litter and woody debris. Large logs scattered the forest floor and the vegetation was mostly long unburnt.

The above *Eucalyptus* species are recognised as valuable habitat for Black Cockatoo for breeding, feeding and roosting. Hollows suitable for breeding for a variety of fauna taxa were recorded in the Eucalypts within the Survey area.

Conservation Significant Species


Carnaby's Black Cockatoo (*Calyptorhynchus latirostris*), Forest Red-tailed Black Cockatoo (*Calyptorhynchus banksii naso*), Baudin's Black Cockatoo (*Calyptorhynchus baudinii*), Western Brush Wallaby (*Macropus irma*) and Chuditch (*Dasyurus geoffroii*) (via scats) were al recorded in this habitat type. The Black cockatoos were recorded feeding, loafing and roosting in the survey area with numerous potential breeding trees recorded.

This habitat would also provide resources for threatened mammals such as Western Ringtail Possum (*Pseudocheirus occidentalis*), Southern Brush-tailed Phascogale (*Phascogale tapoatafa wambenger*), Western False Pipistrelle (*Falsistrellus mackenziei*), Southern Brown Bandicoot (*Isoodon obesulus fusciventer*) and Dell's Skink (*Ctenotus delli*).

The Peregrine Falcon (Falco peregrinus) may utilise the area opportunistically.

This fauna habitat type covers approximately 10.87 ha and is of high value to fauna.

Indicative images







Habitat description

Kunzea tall shrubland on sandy soils

This habitat is comprised of: Kunzea tall shrubland (VT5)

This vegetation type is very dense with a fine leaf and woody debris layer. The area was long unburnt and was mostly present on the outer edges of the survey area.

Tall Shrubland of *Kunzea glabrescens* regrowth was dominant in areas where previous clearing had occurred. This habitat provides excellent cover for small bush birds and species that require typically dense areas such as Southern Brown Bandicoots.

Conservation Significant Species

Black Cockatoo feeding evidence was recorded in this habitat type from Forest Red-tailed Black Cockatoo or Baudin's Black Cockatoo. A Western Brush Wallaby was recorded in this area and several digs of Southern Brown Bandicoot. The dense understorey provides habitat for Chuditch. Additional habitat is present for Western Ringtail Possum, Southern Brush-tailed Phascogale, Western False Pipistrelle, Peregrine Falcon and Dell's Skink.

This fauna habitat type covers approximately 7.68 ha and is of high value to fauna.

Shrublands in ephemeral damplands

This habitat type is comprised of the vegetation type: Mixed Shrubland (VT4).

This vegetation type is very dense with a fine leaf and woody debris layer to 3 meters. This habitat is low lying in the environment and dry at the time of the survey. Dried cracking clays were present in low areas where water had been sitting. Digs were present in the softer areas of Rosenberg's Monitors (sighted), rabbits and Southern Brown Bandicoots. The area was dense and long unburnt.

Conservation Significant Fauna

Southern Brown Bandicoot were recorded in this habitat type via numerous digs. The dense understorey provides habitat for Western Brush Wallaby and Chuditch.

Peregrine Falcon may utilise the area for foraging.

This fauna habitat type covers approximately 2.72 ha and is of high value to fauna.

Collie River No Image







Habitat description

The Collie River is positioned in the northern portion of the survey area on private property. The actual crossing location could not be accessed during the survey, however vegetation present appeared to be Flooded Gum (*Eucalyptus rudis*), Melaleuca sp. and sedges surrounded by cleared lands.

Aerial photography identifies numerous large pools of water in the area indicating permanent water bodies.

Conservation Significant Fauna

The Collie River is known to have Water Rats (*Hydromys chrysogaster*) present and may persist in the water bodies.

The water resource may also be used by Black Cockatoo, Western Brush Wallaby, Peregrine Falcon and Chuditch.

This fauna habitat type covers approximately 0.77 ha and is of high value to fauna.

Minor Drainage lines

This habitat type is comprised of Eucalyptus rudis/Melaleuca low forest/shrubland (VT3)

This vegetation type is very dense with a fine leaf and woody debris layer. This habitat is low lying in the environment and dry at the time of the survey. Some areas were regrowth and comprised of dense sedges and shrubs and young Flooded Gum. Undisturbed portions contained large Flooded Gum, Melaleuca and sedges. The area was dense and long unburnt.

Conservation Significant Fauna

No conservation significant species were recorded in this habitat however Southern Brown Bandicoot, Western Brush Wallaby, Chuditch, Western Ringtail Possum, Southern Brush-tailed Phascogale and Western False Pipistrelle may all utilise this habitat, both regrowth and remnant.

Peregrine Falcon may utilise the area for foraging.

This fauna habitat type covers approximately 11.31 ha and is of high value to fauna.

Indicative images



Habitat description

Eucalyptus Forest Regrowth

This habitat type is comprised of Eucalyptus marginata/ Corymbia calophylla forest regrowth (VT1)

This vegetation type supports some dense patches with sedges and shrubs but with limited leaf litter and woody debris layers. Historically the remnant vegetation was Jarrah/Marri forest however the regrowth primarily consists of shrubs and ground covers and the dominant species present is partially dependent on soil type and location in the environment. The area is mostly long unburnt although emergent Eucalypts appear to be poisoned or slashed and other areas driven over and disturbed by off road vehicles.

Conservation Significant Fauna

The small areas of dense habitat provides cover to Western Brush Wallaby (scats found in this habitat). A number of other species may utilise this habitat opportunistically but it would not be considered significant for them. This habitat would provide diverse resources for a range of species.

This fauna habitat type covers approximately 55.18 ha and is of medium value to fauna.

Cleared areas and Plantation (VT6, VT7, VT8)

This habitat type is comprised of previously cleared areas for power corridors, roads, tracks, pipelines and agriculture.

The habitat provides very little resources for fauna however in the regrowth of some areas showed evidence of feeding by Western Grey Kangaroo (*Macropus fuliginosus*).

This fauna habitat type covers approximately 65.91 ha and is of low value to fauna.

Indicative images







4.3.2 Regional linkages and habitat corridors

There are areas of highly disturbed lands in and immediately adjacent to the survey area including paddocks, mines, power stations and agricultural lands. However, the survey area intersects areas of state forest. These include large tracts of remnant vegetation in the Harris River State Forest in the north, Collie State Forest in the central and southern portions of the survey area and small portions of Muja State Forest. Other small patches of scattered remnant vegetation are scattered throughout and adjacent to other portions of the survey area that is mostly continuous habitat in the region. The survey area is mostly cleared land within existing power easement corridors and only includes fauna habitat outside of these areas.

4.3.3 Fauna diversity

The list of fauna species encountered during the field survey is presented in Appendix E. Fauna recorded include 44 birds, nine mammals (three of which are introduced taxa), 10 reptiles and one amphibians.

4.3.4 Conservation significant fauna

The conservation of fauna species and their significance status is currently assessed under both Federal (EPBC Act) and State Acts (WC Act). Conservation significant fauna include those fauna listed under the EPBC Act, WC Act and the Priority list of fauna produced by DPaW.

Six conservation significant species were recorded during the field survey. These were:

- Carnaby's Black Cockatoo, Schedule 2, Endangered WC Act and Endangered EPBC Act
- Forest Red-tailed Black Cockatoo, Schedule 3, Vulnerable WC Act, Vulnerable EPBC Act
- Baudin's Black Cockatoo, Schedule 2, Endangered WC Act, Vulnerable EPBC Act
- Chuditch, Schedule 3, Vulnerable WC Act, Vulnerable EPBC Act
- Southern Brown bandicoot, Priority 4 DPaW listing
- Western Brush Wallaby, Priority 4 DPaW listing

Black Cockatoos

Three species of Black Cockatoo were recorded in the survey area and include Forest Red-tailed Black Cockatoo (*Calyptorhynchus banksii naso*), Carnaby's Black Cockatoo (*Calyptorhynchus latirostris*), and Baudin's Black Cockatoo (*Calyptorhynchus baudinii*) via sightings (loafing, feeding or flyover) or calls, feeding and foraging evidence adjacent to the survey area. Plate 3 shows some evidence of feeding by Forest Red-tailed Black Cockatoo on Marri and Jarrah nuts.

Carnaby's Black Cockatoo is endemic to the south-west of Western Australia with a wide-spread distribution. Carnaby's Black Cockatoo nest in hollows of live or dead eucalypts, primarily smooth-barked Salmon Gum (*Eucalyptus salmonophloia*) and Wandoo (*E. wandoo*) (Saunders 1979b, 1982) though breeding has been reported in other wheatbelt tree species and some tree species on the Coastal Plain and Jarrah forest (Saunders 1979, 1982; Storr 1991; Johnstone and Storr 1998). Success in breeding is dependent on the quality and proximity of feeding habitat within 12 km of nesting sites (Saunders 1977, 1986; Saunders and Ingram 1987). Along with the trees that provide nest hollows, the

protection, management and increase of this feeding habitat that supports the breeding of Carnaby's Black Cockatoo is a critical requirement for the conservation of the species.

Baudin's Cockatoo is endemic to a 2,000 km² area (Garnett and Crowley 2000) of the humid and sub-humid zones of south-west Western Australia (Johnstone and Storr 1998). The current distribution of Baudin's Cockatoo is from Albany extending north to Gidgegannup, east to Mount Helena, Wandering, Quindanning, Kojonup, Frankland and King River and to the eastern margin of the Swan Coastal Plain. Baudin's Cockatoo mainly feeds on the seeds of Marri (*Corymbia calophylla*), in the forested regions of south-west Western Australia (Saunders 1974a). In addition to Marri, Baudin's Cockatoo feeds on the seeds of Bull Banksia (*Banksia grandis*), Swamp Banksia (*B. littoralis*), Holly-leaved Banksia (*B. ilicifolia*, Wavy-leaved Hakea (*Hakea undulata*), Harsh Hakea (*H. prostrata*), Two-leaf Hakea (*H. trifurcata*), Long Storksbill (*Erodium botrys*) (Saunders 1979) and Jarrah (*E. marginata*) (Sedgwick 1964). Baudin's Cockatoo nests in mature trees such as Marri, Karri (*E. diversicolor*), Jarrah and Wandoo in the lower south-west of WA (Department of Environment and Conservation 2012).

The Forest Red-tailed Black Cockatoo is endemic to the south-west humid and subhumid zones of Western Australia (Mawson and Johnstone 1997). It inhabits the dense Jarrah, Karri and Marri forests receiving more than 600 mm of annual average rainfall. The current distribution is north of Perth and east to Mount Helena, Christmas Tree Well, North Banister, Mt Saddleback, Rocky Gully and the upper King River (Johnstone and Storr 1998). Habitats in which the Forest Red-tailed Black Cockatoo occurs at Bungendore Park and Jarrahdale have an understorey of Bull Banksia, Snottygobble (*Persoonia longifolia*), Sheoak (*Allocasuarina fraseriana*) and *Hakea* spp., with scattered Blackbutt (*E. patens*) and Wandoo (Johnstone and Kirkby 1999). The Forest Red-tailed Black Cockatoo roosts in Jarrah-Marri-Blackbutt habitat on roadsides, paddocks or forest blocks. While the Forest Red-tailed Black Cockatoo feeds on the seeds of other species, around 90 % of its diet is made up of the seeds from Marri and Jarrah fruits (Department of Environment and Conservation 2012).

The survey area contains approximately 10.87 ha of suitable foraging habitat, which corresponds to the *Eucalypt* woodlands. Additionally, a tree survey was conducted and the survey area contains 17 potential breeding trees (>300 mm DBH for Wandoo and >500 mm DBH for Jarrah, Marri and Flooded Gum (*E. rudis*)) for Black Cockatoos (four of the trees contain suitable hollows). Two of the potential breeding trees with hollows had signs of black cockatoo use.

Note: Most of the trees identified were from two main areas of remnant vegetation, a section along Coalfields Highway and on, and adjacent to, Centaur Road.

One location along Coalfields Highway appeared to have roosting activity (numerous droppings, branch clippings and shredded bark), however no observations of roosting were recorded. This data is further detailed below in Table 9.



Plate 3 Marri and Jarrah nuts showing evidence of Black Cockatoo feeding

Table 9 Black Cockatoo Evidence recorded within and adjacent to the survey area

Habitat type	Presence within the survey area	Evidence
Foraging habitat	Yes, Marri, Jarrah and Banksia	15 records of forest Red-tailed Black feeding evidence on Jarrah and Marri. 4 records of Carnaby's Black Cockatoo feeding evidence on Jarrah and Marri. 2 records of Baudin's Black Cockatoo feeding evidence on Marri.
Actual Breeding Habitat	No	No actual breeding events were record.
Potential breeding habitat	Yes	17 potential breeding trees >300 or 500 mm DBH of either Jarrah, Marri, Wandoo or Flooded Gum in the survey area. 4 large Jarrah with large hollows (>200 mm) suitable for breeding. Two of these had chews present however no actual breeding events were recorded.
Roosting habitat	Yes	One location along Coalfield highway had evidence of roosting.

Western Brush Wallaby (Macropus irma), Priority 4 - DPaW listing

The Western Brush Wallaby is a grazer found primarily in open forest or woodland, particularly favouring open, seasonally wet flats with low grasses and open scrubby thickets. It is also found in some areas of mallee and heathland, and is uncommon in karri forest. This species was once very common in the south-west of Western Australia but has undergone a reduction in range and a significant decline in abundance (Van Dyke and Strahan 2008).

This species was observed twice during the field survey and was also identified via droppings. Two sets of droppings were collected from the regrowth area and were identified as Western Brush Wallaby. This species is known to be in the region and would utilise all habitats within the Survey area.

Chuditch (*Dasyurus geoffroii*), Schedule 3, Vulnerable – WC Act, Vulnerable – EPBC Act

The Chuditch inhabits eucalypt forest (especially Jarrah), dry woodland and mallee shrublands. In Jarrah forest, Chuditch populations occur in both moist, densely vegetated, steeply sloping forest and drier, open, gently sloping forest. Most diurnal resting sites in sclerophyll forest consist of hollow logs or earth burrows (Van Dyke and Strahan 2008). The species can travel large distances, has a large home range and is sparsely populated through a large portion of its range.

The Chuditch was potentially recorded during the field assessment via scats. Three sets of scats were recorded on logs and were the same shape and size to that of the Chuditch. The Chuditch is known from the region and inhabits forest in the Collie region. The closest record of Chuditch is approximately 2.5 km away. Numerous records are present within 20 km of the survey area (DPaW 2007–). Further survey would be required to verify if the species is present.

Quenda (Isoodon obesulus subsp. fusciventer), Priority 5 DPaW listing

The Quenda prefers dense scrubby, often swampy, vegetation with dense cover up to one metre high. However, it also occurs in woodlands, and may use less ideal habitat where this habitat occurs adjacent to the thicker, more desirable vegetation. The species often feeds in adjacent forest and woodland that is burnt on a regular basis and in areas of pasture and cropland lying close to dense cover (Van Dyck and Strahan 2008).

The Quenda was recorded during the field survey via small diggings (Plate 4). The species is likely to utilise all habitats present within the survey area, however most diggings were recorded in the dampland areas.



Plate 4 Southern Brown Bandicoot diggings recorded in Jarrah/Marri Forest and Damplands

Likelihood of occurrence assessment

An assessment on the likelihood of conservation significant fauna species occurring in the survey area was conducted (Appendix E). This assessment was based on species biology, habitat requirements, the quality and availability of suitable habitat and records of the species in the area.

An additional six species (to those observed during the field survey) are considered likely to occur in the survey area. A summary of this assessment is presented in Table 10, with additional information provided below.

The *Eucalyptus* Woodlands are well represented in the surrounding State Forest and would be utilised by six of the seven conservation significant species known or likely to occur in the survey area. The Water Rat is the only species that realise on a specific

habitat (Collie River and Hanson Brook water bodies) to persist and would be considered specific to or solely relied upon by the conservation significant species.

Table 10 Summary of fauna likelihood of occurrence – species considered likely to occur or utilise the survey area

Species name	Common name	Status		Database search		Outcome of assessment	
		WC Act	EPBC Act	DPaW	Nature Map	EPBC	
Birds							
Falco peregrinus	Peregrine Falcon	os			Х		Likely, Foraging habitat is available for this species.
Mammals							
Pseudocheirus occidentalis	Western Ringtail Possum	Cr	Vu		Х	X	Likely, Habitat is present for the species and known to occur in the region.
Phascogale tapoatafa subsp. wambenger	South-western Brush-tailed Phascogale	CD			X		Likely, Habitat is present for the species and known to occur in the region.
Falsistrellus mackenziei	Western False Pipistrelle			P4	X		Likely, Habitat is present for the species and known to occur in the region.
Hydromys chrysogaster	Water Rat			P4	X		Likely, This species would be restricted to the Collie River.
Reptiles							
Ctenotus delli	Dell's Ctenotus			P4	X		Likely, Habitat is present for the species and known to occur in the region.

Peregrine Falcon (Falco peregrinus), Schedule 7 - WC Act

The Peregrine Falcon is seen occasionally anywhere in the south-west of Western Australia. It is found in a range of habitats from woodlands to open grasslands and coastal cliffs - though less frequently in desert regions. The species nests primarily on ledges of cliffs, in shallow tree hollows, and on ledges of building in cities. (Morcombe 2004).

This species was not recorded during the field assessment, however is likely to utilise all habitats within the survey area as a foraging resource. The *Eucalyptus* Woodland may also provide nesting refugia sites for breeding.

Western Ringtail Possum (*Pseudocheirus occidentalis*), Critically Endangered – WC Act, Vulnerable – EPBC Act

The Western Ringtail Possum occurs in and near coastal Peppermint Tree (*Agonis flexuosa*) forest and Tuart (*Eucalyptus gomphocephala*) dominated forest with a

Peppermint Tree understorey from Bunbury to Albany. It also occurs in Jarrah forest and Jarrah-Marri forest sometimes associated with Peppermint Trees (Van Dyck and Strahan 2008).

No Western Ringtail Possums or evidence of the species were recorded during the field survey, however, the species is known from the region. Searches for dreys through all habitat types were undertaken but no dreys were located within the survey area. No nocturnal surveys were undertaken for this species.

There is 10.87 ha of potential Western Ringtail Possum habitat.

Western Southern Brush-tailed Phascogale (*Phascogale tapoatafa subsp. wambenger*), Schedule 6 – WC Act

Southern Brush-tailed Phascogale prefers dry sclerophyll forests and open woodlands with a generally sparse ground-storey, which contain suitable nesting resources such as tree hollows, rotted stumps and tree cavities (Van Dyck and Strahan 2008). The species is widespread in the south west, ranging from Perth and the hills to the Albany region.

Phascogales are known from the region, and within the Survey area would primarily utilise the Forest areas as habitat. The Tall Shrubland may be utilised opportunistically as a foraging/hunting resource. No nocturnal surveys were undertaken for this species.

There is 10.87 ha of potential phascogale habitat.

Western False Pipistrelle (Falsistrellus mackenziei), Priority 4 - DPaW

The Western False Pipistrelle is listed as Priority 4 by DPaW and is confined to the southwest of WA. The species occurs in wet sclerophyll forest dominated by Karri, and in the high rainfall zones of the Jarrah and Tuart forests. The species is restricted to areas in or adjacent to stands of old growth forest. It has also been recorded in mixed Tuart-Jarrah tall woodlands on the adjacent coastal plain. Marri, Sheoak and Peppermint trees are often co-dominant at its collection localities (Churchill 2008; McKenzie & Start 1999). This species was not recorded during the field survey, however is known to be in the region.

There is 10.87 ha of potential Western False Pipistrelle habitat.

Water rat (Hydromys chrysogaster), Priority 4 - DPaW

Water-rats live primarily in a wide variety of freshwater habitats, from sub-alpine streams and other inland waterways to lakes, swamps, farm dams and irrigation channels and are thought to be one of the few native species to have at least partially benefited from human encroachment (Van Dyke & Strahan 2008). Within the survey area the only habitat available to this species is the Collie River and Harris River.

This species was not recorded during the field survey, however is known from the region.

There is approximately 1 ha of potential Water Rat habitat at the Collie and Harris Rivers.

Dell's Ctenotus (Ctenotus Delli), Priority 4 - DPaW

Dell's Ctenotus is known to occur in Jarrah-Marri woodland (Forest) that has a shrub-dominated understorey, on laterite, sandy or clay soils. It is occasionally found on granite outcrops, and is absent from the Swan Coastal Plain (Wilson and Swan, 2013).

Within the survey area, the forest habitat would be available to this species. This species was not recorded during the field survey, however is known from the region.

There is 10.87 ha of potential Dell's Ctenotus habitat in the survey area.

5. Conclusion

5.1 Key findings

5.1.1 Vegetation and flora

Vegetation

The majority of the intact vegetation and regrowth vegetation present within the survey area is dominated by Jarrah/Marri forest species, and is well represented in the local and regional areas. None of the vegetation types is representative of TECs or PECs or has less than 30 % of its pre-European extent remaining.

Vegetation types VT3 and VT4 support dampland and wetland species and some parts of these types are considered to be riparian vegetation. These vegetation types are considered, significant as defined by the EPA (2004a).

Of the 166.2 ha of the survey area, approximately 61.4 ha (37 %) was rated as Excellent to Very Good condition, 23.91 ha (14 %) as Good and 80.88 ha (49 %) as Degraded or Completely Degraded.

Flora

Over 228 flora species were recorded during the survey. Of these, one, *Grevillea rara*, is listed as Endangered under the EPBC Act and WC Act. Over 250 of these plants were recorded along Harris River Dam Road, under and adjacent to the existing powerline. A further record of a Critically Endangered orchid species, *Caladenia leucochila* occurs immediately adjacent to the survey area, on Centaur Road. This species would not have been visible at the time of survey.

Four other conservation significant flora species have been recorded in disturbed areas within and adjacent to the corridor. These are:

- Leucopogon extremus (P2) previously recorded in a rehabilitation area east of Centaur Road
- Synaphea hians (P3) over 100 plants recorded along the Coalfields Highway
- Synaphea petiolaris subsp. simplex (P3)— previously recorded in the same location as Leucopogon extremus.
- Grevillea ripicola (P4) one plant recorded adjacent to the survey area on an old section of Griggs Road.

A further 15 conservation significant species were considered to possibly occur within the survey area, based on their habitat preferences and relative visibility at the time of survey.

5.1.2 Fauna

Six conservation significant fauna species were recorded during the field survey:

- Carnaby's Black Cockatoo (Calyptorhynchus latirostris), Endangered WC Act, Endangered – EPBC Act
- Forest Red-tailed Black Cockatoo (Calyptorhynchus banksii naso), Vulnerable WC Act, Vulnerable – EPBC Act
- Baudin's Black Cockatoo (Calyptorhynchus baudinii), Endangered WC Act,
 Vulnerable EPBC Act

- Chuditch (Dasyurus geoffroii), Vulnerable WC Act, Vulnerable EPBC Act
- Western Brush Wallaby (Macropus irma), Priority 4 DPaW listing
- Quenda (Isoodon obesulus subsp. fusciventer), Priority 4 DPaW

An additional six species are considered likely to occur in the survey area based on previous records and suitability of habitat:

- Western Ringtail Possum (*Pseudocheirus occidentalis*), Threatened WC Act, Endangered – EPBC Act
- Southern Brush-tailed Phascogale (Phascogale tapoatafa subsp. wambenger),
 Schedule 6 WC Act
- Peregrine Falcon (Falco peregrinus), Schedule 7 WC Act
- Western False Pipistrelle (Falsistrellus mackenziei) Priority 4 DPaW
- Dell's Ctenotus (Ctenotus Delli) Priority 4 DPaW
- Water rat (*Hydromys chrysogaster*) Priority 4 DPaW

Seventeen eucalypt trees which are potentially suitable for Black Cockatoo breeding were recorded within the survey area, as well as feeding at a number of trees, but no breeding events were recorded.

The Eucalyptus woodlands, which make up much of the habitat of the survey area are well represented in the surrounding State Forest and would be utilised by all the conservation significant species known or likely to occur in the area. Furthermore, (with the exclusion of the Collie River and Hanson Brook) there is no habitat within the survey area that would be considered specific to or solely relied upon by any of the conservation significant species known or likely to occur within the area. The Water Rat is the only exclusion to this statement as the water bodies of the Collie River and Hanson Brook would be core to its survival in the local area. However, the likely small, temporary impact areas for this project would be unlikely to affect the survival of the species locally or regionally.

6. References

Beard, JS 1990, Plant Life of Western Australia, Perth, Kangaroo Press.

BoM 2017, *Climatic statistics for Australian locations*, retrieved January 2017, from http://www.bom.gov.au/climate/averages/tables/cw_012320.shtml.

DAFWA 2017, Western Australian Organism List, Retrieved January 2017, from https://www.agric.wa.gov.au/pests-weeds-diseases/weeds/declared-plants

DPaW 2007–, *NatureMap: Mapping Western Australia's Biodiversity*, retrieved November 2016, from http://naturemap.dpaw.wa.gov.au/default.aspx/.

DPaW 2015. Nuytsia, Vol. 25: pp 45-123. Published online.

DPaW 2016, *Priority ecological communities for Western Australia*, version 26, November 2016.

Department of Sustainability, Environment, Water, Population and Communities (DSEWPaC) 2012, *Environment Protection and Biodiversity Act 1999* referral guidelines for three threatened black cockatoo species: Carnaby's Black Cockatoo (endangered) *Calyptorhynchus latirostris*, Baudin's Black Cockatoo (vulnerable) *Calyptorhynchus banksia naso*, Australian Government Canberra.

DotEE 2016 Environment Protection and Biodiversity Act 1999 Protected Matters Report, retrieved November 2016, from http://www.environment.gov.au/epbc/pmst/.

<u>DotEE 2017</u>, <u>Environment Protection and Biodiversity Act 1999 List of Threatened</u>
<u>Species and Communities</u>, retrieved January 2017, from

http://www.environment.gov.au/cgi-bin/sprat/public/publicthreatenedlist.pl?wanted=flora.

DoW 2016, *Geographic Data Atlas*, retrieved January 2017, from http://www.water.wa.gov.au/idelve/dowdataext/index.jsp.

EPA 2000, Environmental Protection of Native Vegetation in Western Australia, Clearing of native vegetation, with particular reference to the agricultural area, Position Statement No. 2, Perth, EPA

EPA 2004a, Guidance Statement No. 51: Vegetation and Flora Surveys for Environmental Impact Assessment in Western Australia, Perth, EPA.

EPA 2004b, Guidance Statement No. 56: Terrestrial Fauna Surveys for Environmental Impact Assessment in Western Australia, Guidance Statement No. 56, Perth, Environmental Protection Authority.

EPA and DPaW 2015, *Technical Guide – Terrestrial Flora and Vegetation Surveys for Environmental Impact Assessment*, (eds. K Freeman, G Stack, S Thomas and N Woolfrey), Perth, Western Australia.

Garnett, ST and Crowley, GM 2000), *The Action Plan for Australian Birds 2000*. Environment Australia, Canberra. Department of Conservation and Environment (1983). Conservation Reserves for Western Australia: The Darling System: System Six (Red Book). Perth, Western Australia.

GoWA 2015, Statewide Vegetation Statistics incorporating the CAR Reserve Analysis (Full report), Current as of June 2015, Perth Western Australia, Department of Environment and Conservation, retrieved January 2017, from https://www2.landgate.wa.gov.au/web/guest/downloader.

Heddle, EM, Loneragan. OW and Havel JJ 1980, *Landform and Soils of the Darling System, Western Australia*, in Atlas of Natural Resources, Darling System Western Australia, Department of Conservation and Environment.

Johnstone, RE and Storr, GM 1998, Handbook of Western Australian Birds, vol 1: Non-passerines (Emu to Dollarbird), Perth, West Australian Museum.

Johnstone, RE and Kirkby T 1999, Food of the Forest Red-tailed Black Cockatoo (Calyptorhynchus banksii naso) in Western Australia.

Local Biodiversity Program 2013, 2013 Native vegetation by vegetation complex dataset for the South West of Western Australia, retrieved February 2016, from http://pbp.walga.asn.au/Publications.aspx.

Mattiske, EM and Havel, JJ 1998, *Vegetation Mapping in the South West of Western Australia*, Department of Conservation and Land Management, Perth.

Mawson, PR, Johnstone, RE 1997, Conservation status of parrots and cockatoos in Western Australia. *Eclectus* 2, 4-9.

Saunders, DA 1974a, Sub-speciation in the white-tailed black cockatoo, Calyptorhynchus baudinii, in Western Australia. *Australian Wildlife Research* 1, 55-69.

Saunders, DA 1979, Distribution and taxonomy of the White-tailed and Yellow-tailed Black Cockatoo Calyptorhynchus spp. *Emu* 79, 215-227.

Saunders, DA 1977, Effect of Agricultural Clearing on the Breeding Success of the White-tailed Black Cockatoo. *Emu.* 77 (4). pp. 180-184.

Saunders, DA 1982. The breeding behaviour of the short-billed form of the White-tailed Black Cockatoo Calyptorhynchus funereus. *Ibis*. 124:422--455.

Saunders, DA 1986, Breeding season, nestling success and nestling growth in Carnaby's Black-Cockatoo, Calyptorhynchus funereus latirostris, over 16 years at Coomallo Creek, and a method for assessing the viability of populations in other areas. *Australian Wildlife Research* 13, pp. 261-273.

Saunders, DA and Ingram, JA 1987, Factors affecting survival of breeding populations of Carnaby's Cockatoo, Calyptorhynchus latirostris in remnants of native vegetation. IN: Saunders, D.A., Arnold, G.W., Burbidge, A.A. and Hopkins, A.J.M, Nature Conservation: the Role of Remnants of Native Vegetation. Surrey Beatty and Sons, Chipping Norton, pp 249-58.


Sedgwick, LE 1964, Birds of the Stirling Ranges. Emu 64, 7-19.

Shepherd, DP, Beeston, GR and Hopkins, AJM 2002, *Native Vegetation in Western Australia – Extent, Type and Status*, Resource Management Technical Report 249, Perth, Department of Agriculture, Western Australia.

Smith, FG 1974, *Vegetation Survey of Western Australia: Collie, Western Australia,* 1:250,000 series, Perth, Department of Agriculture.

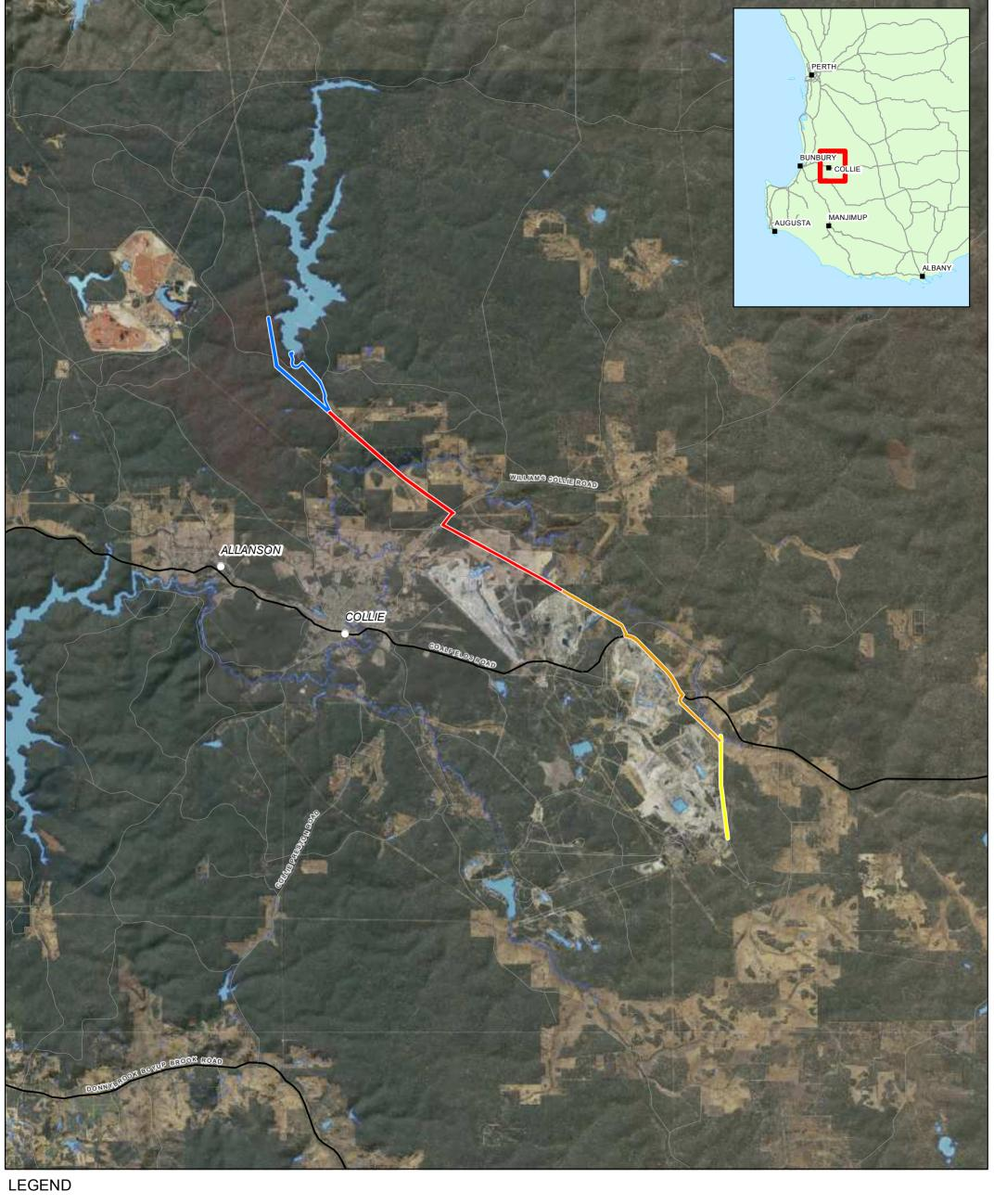
Storr, GM 1991, Birds of the South-west Division of Western Australia. Suppl. 35.

WA Herbarium 1998–, *FloraBase—the Western Australian Flora*, Department of Parks and Wildlife, retrieved January 2017, from http://florabase.dpaw.wa.gov.au/.




Appendix A – Figures

Figure 1	Project location
Figure 2	Biological constraints
Figure 3	Vegetation associations and conservation significant flora
Figure 4	Vegetation condition
Figure 5	Fauna habitat



Major Road Survey area Priority 3 Priority 1 Priority 4 Minor Road Priority 2 Waterbody





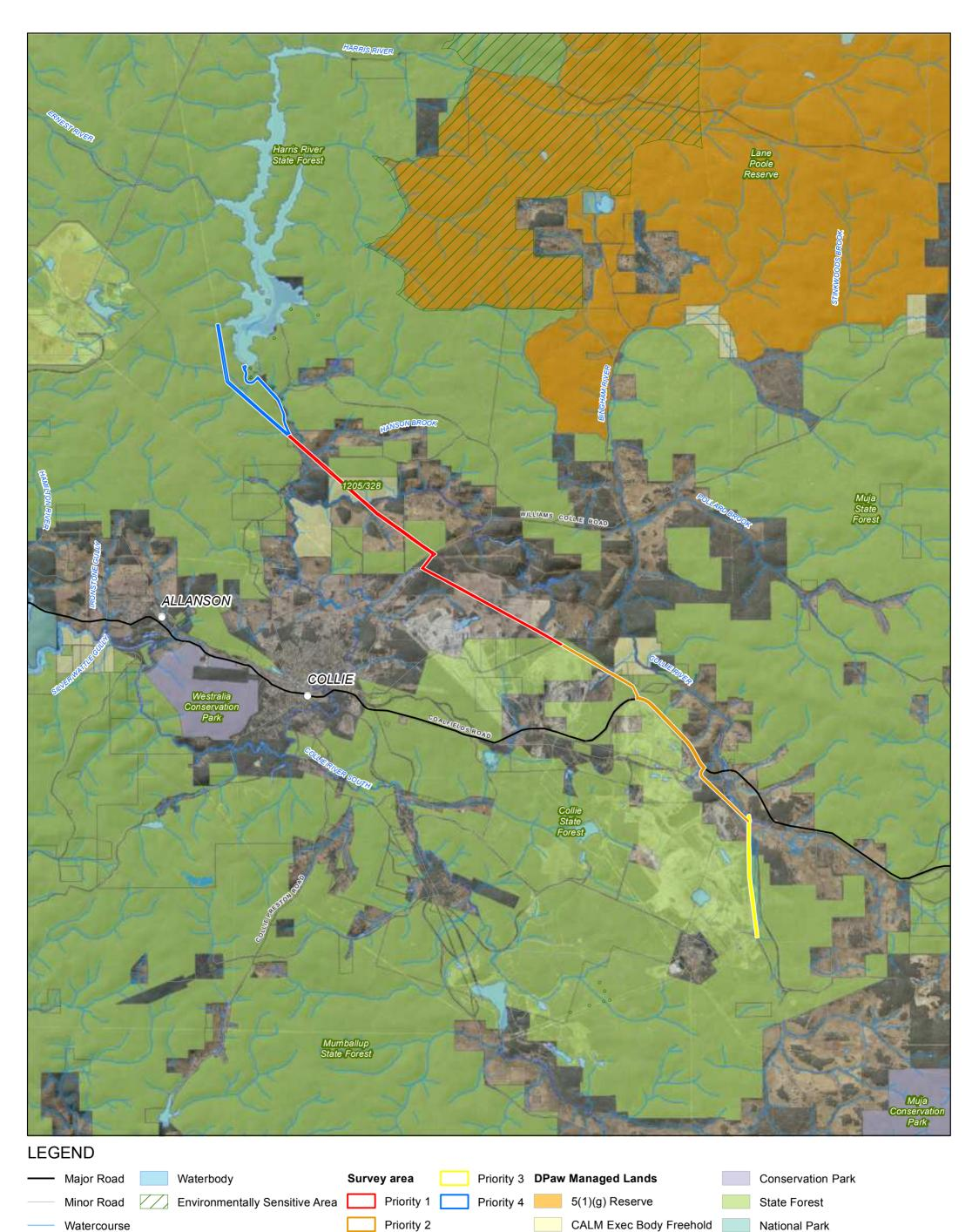





Collie Water Wellington Myalup Water for Food Feasibilty Study Job Number Revision

61-35152 Date | 10 Feb 2017

Locality





Kilometres

Map Projection: Transverse Mercator
Horizontal Datum: GDA 1994

Grid: GDA 1994 MGA Zone 50

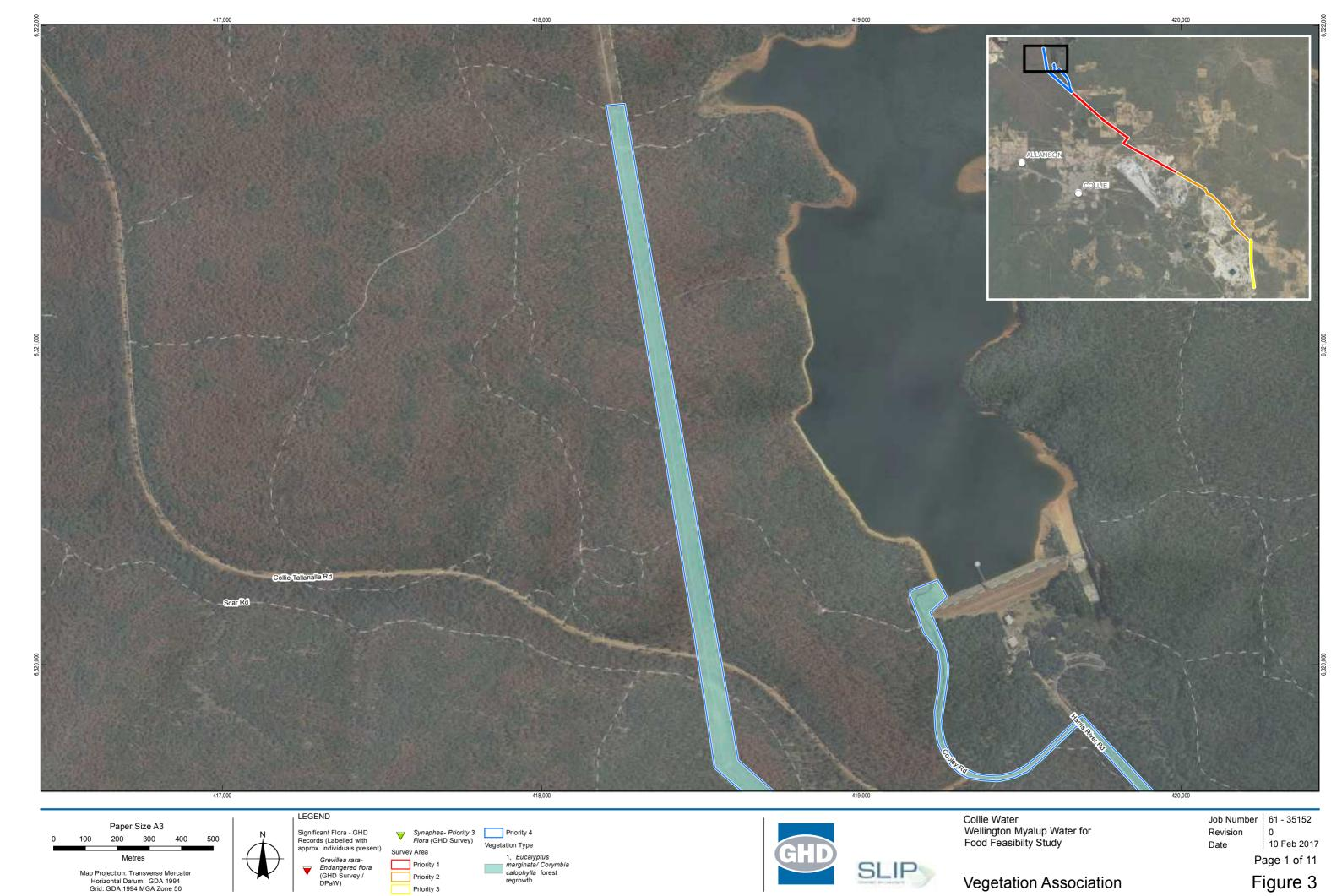
N N

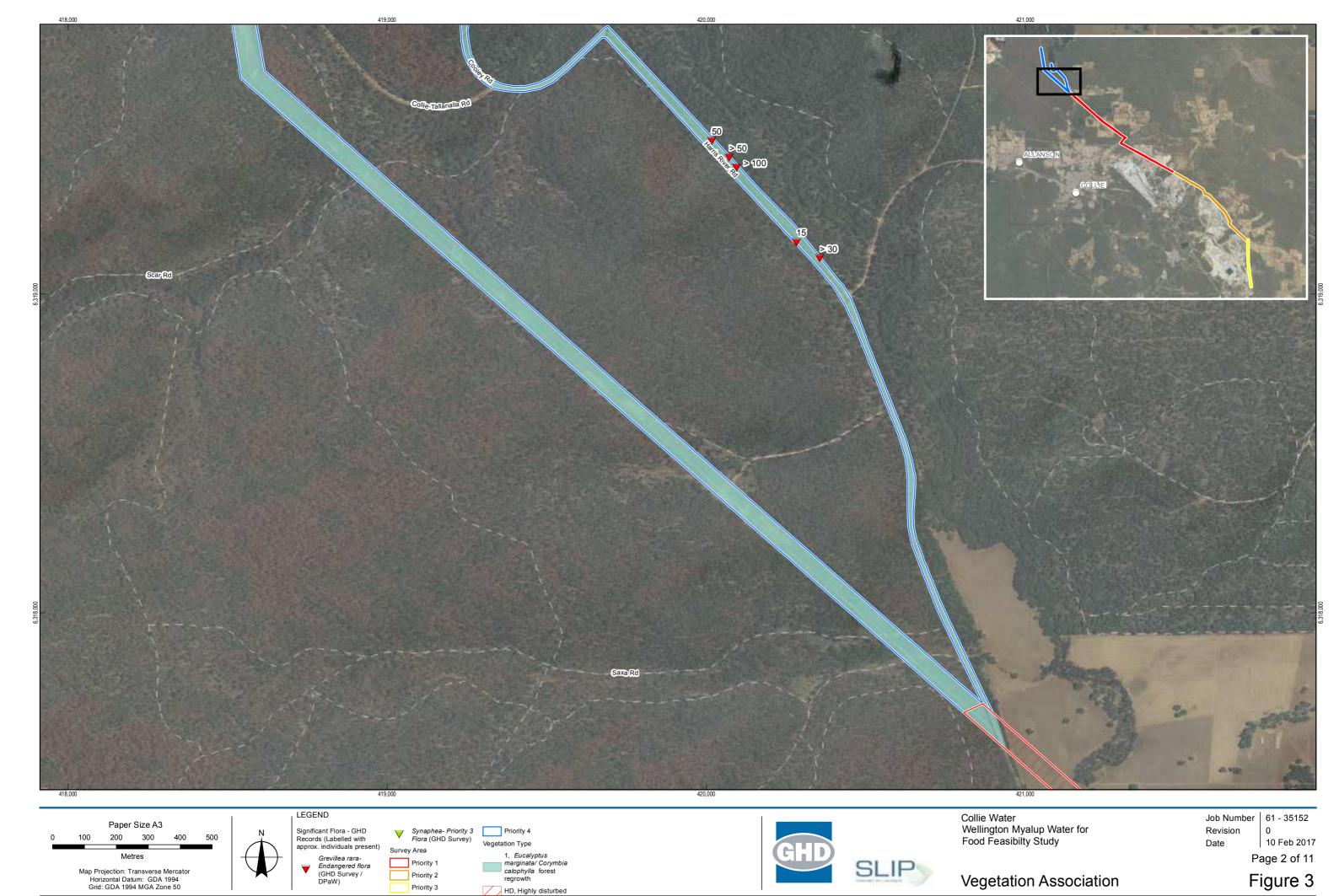


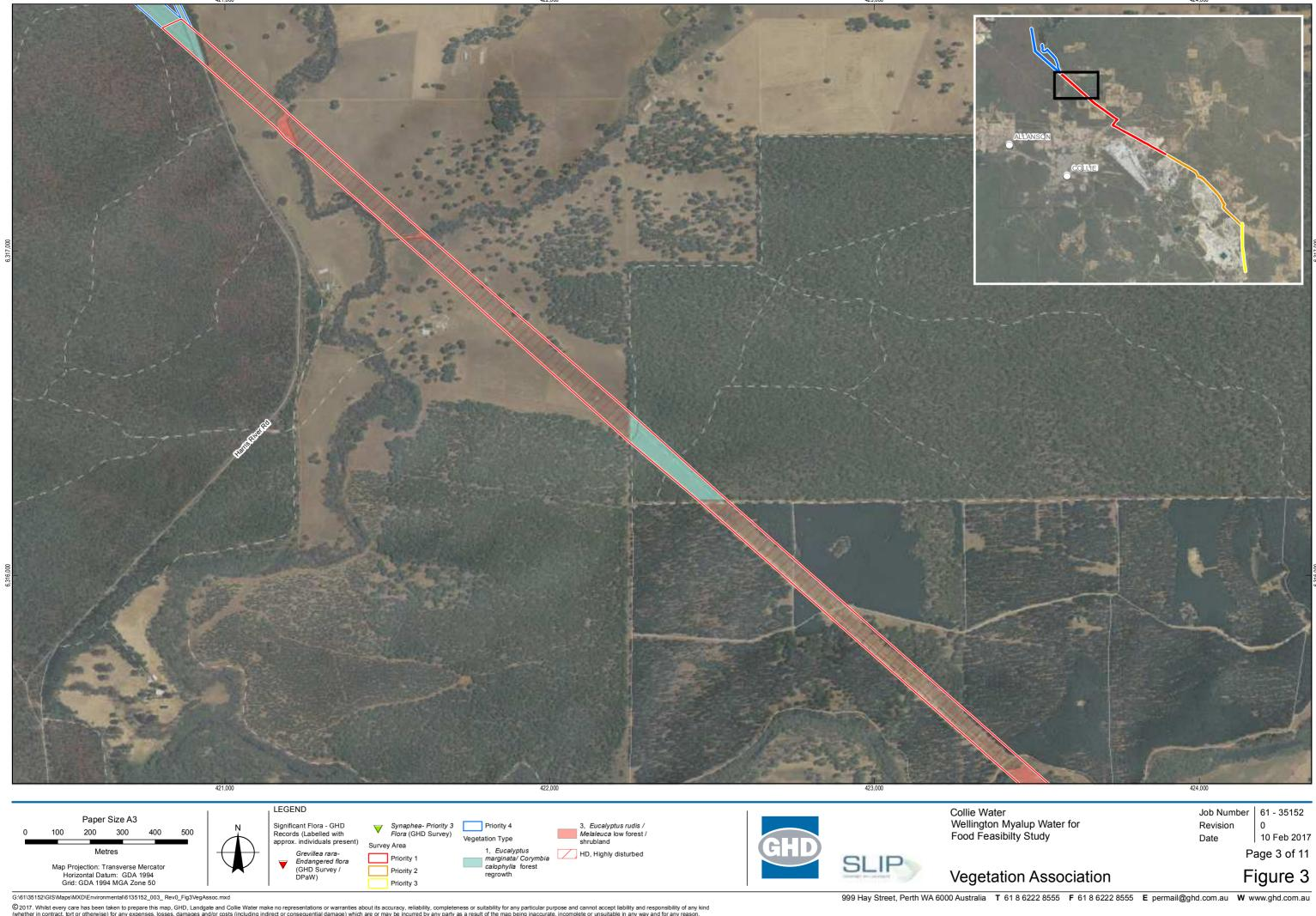


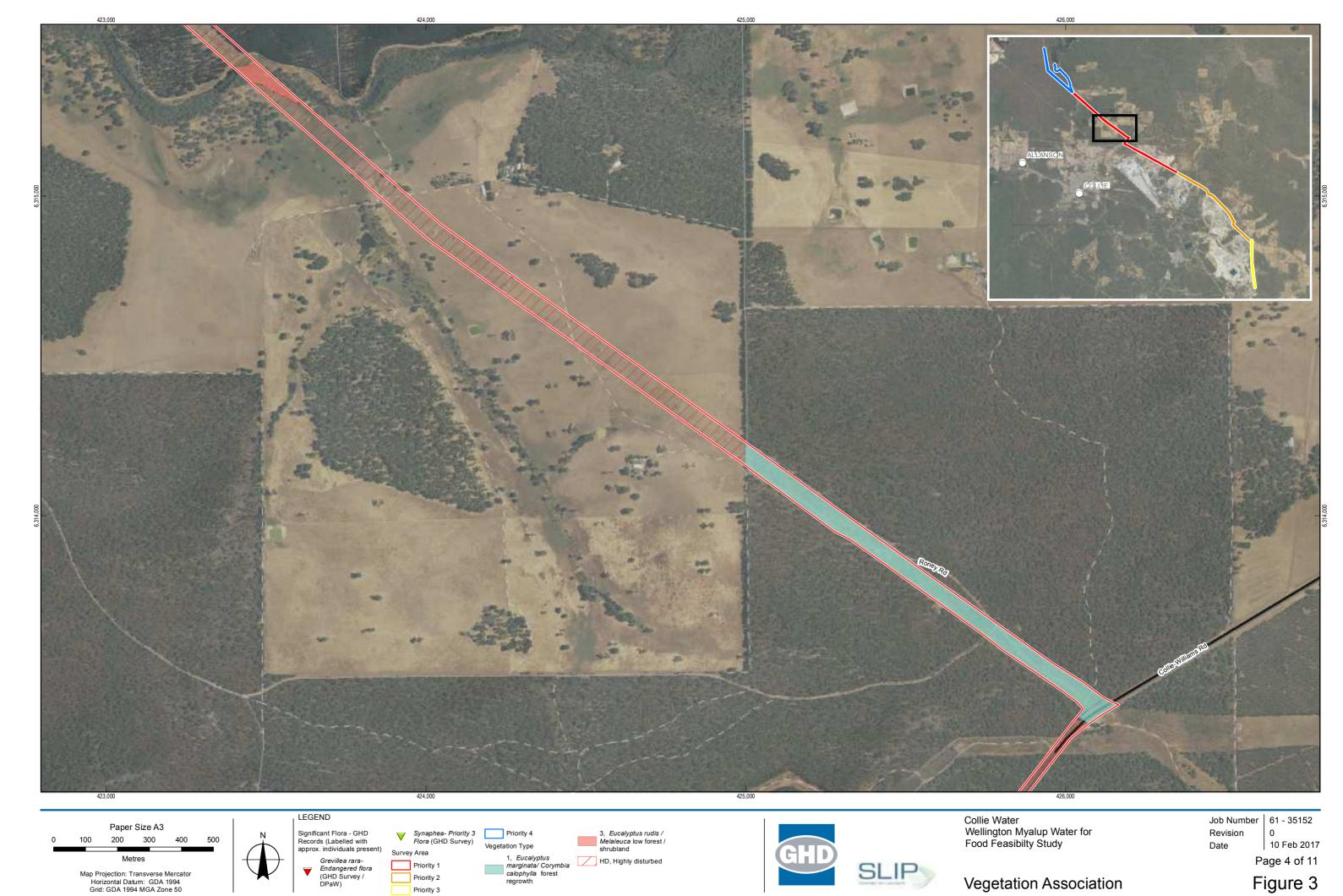
Collie Water Wellington Myalup Water for Food Feasibilty Study Job Number | 61-35152 Revision | 0 Date | 10 Feb 2017

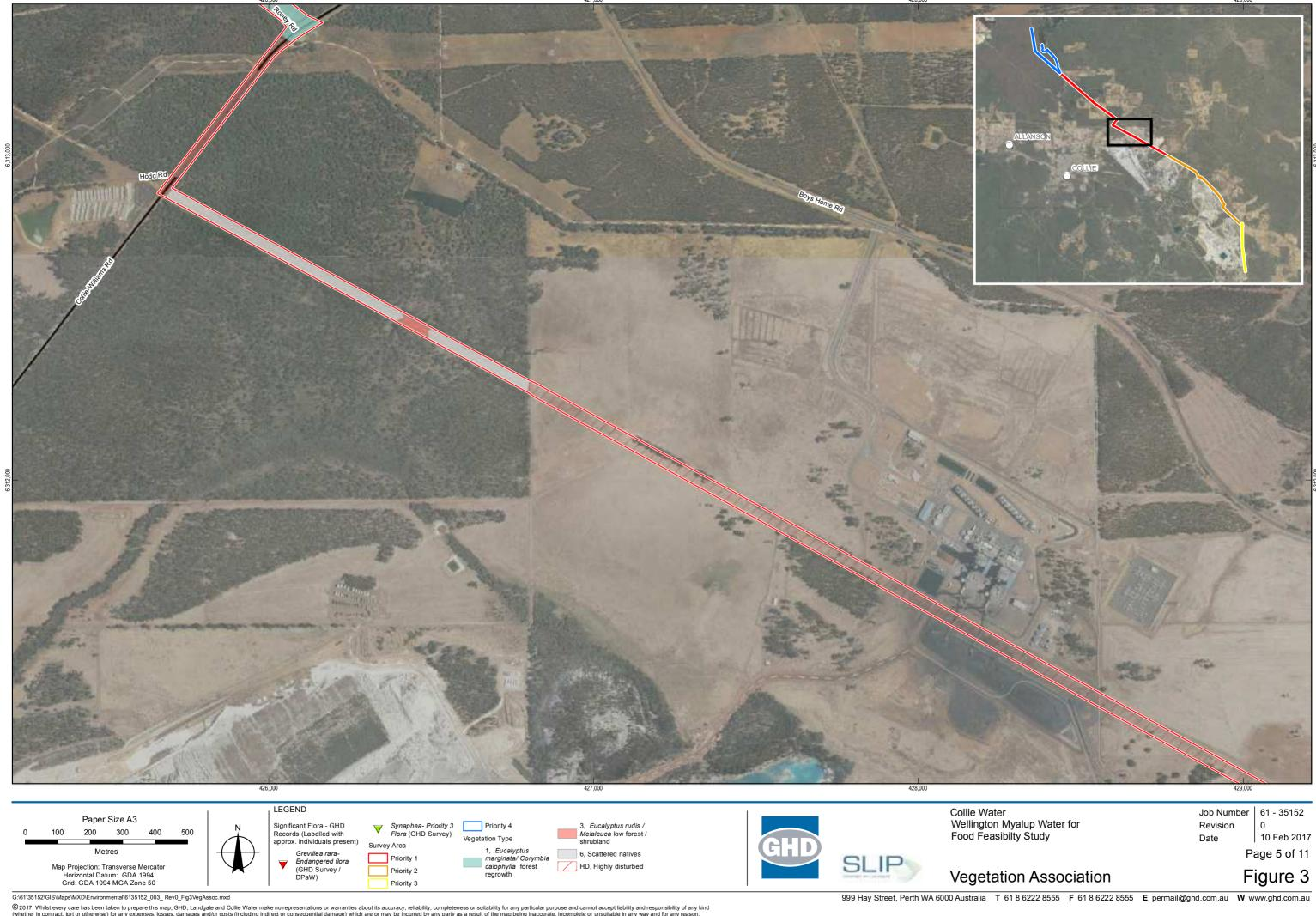
Environmental Constraints

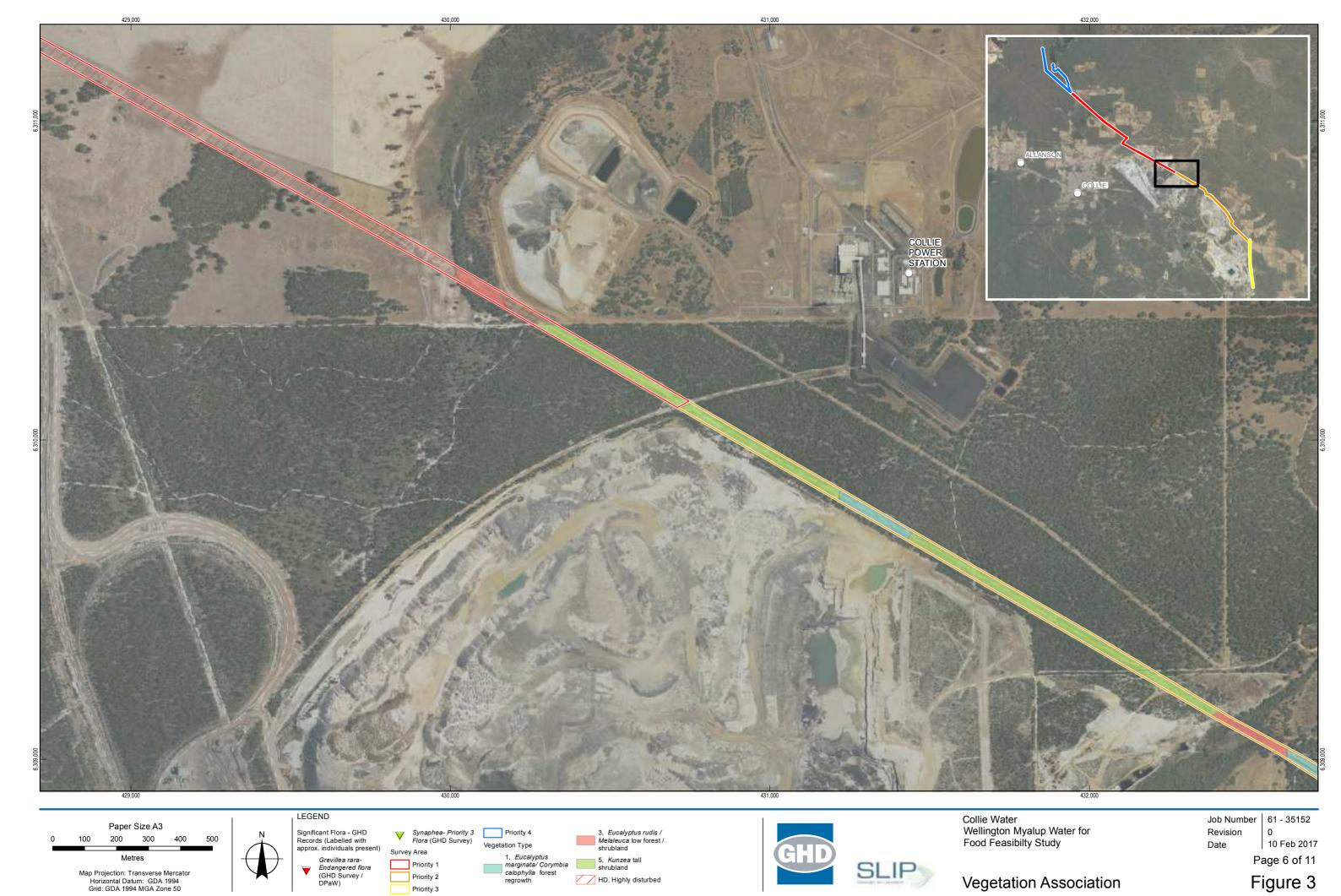


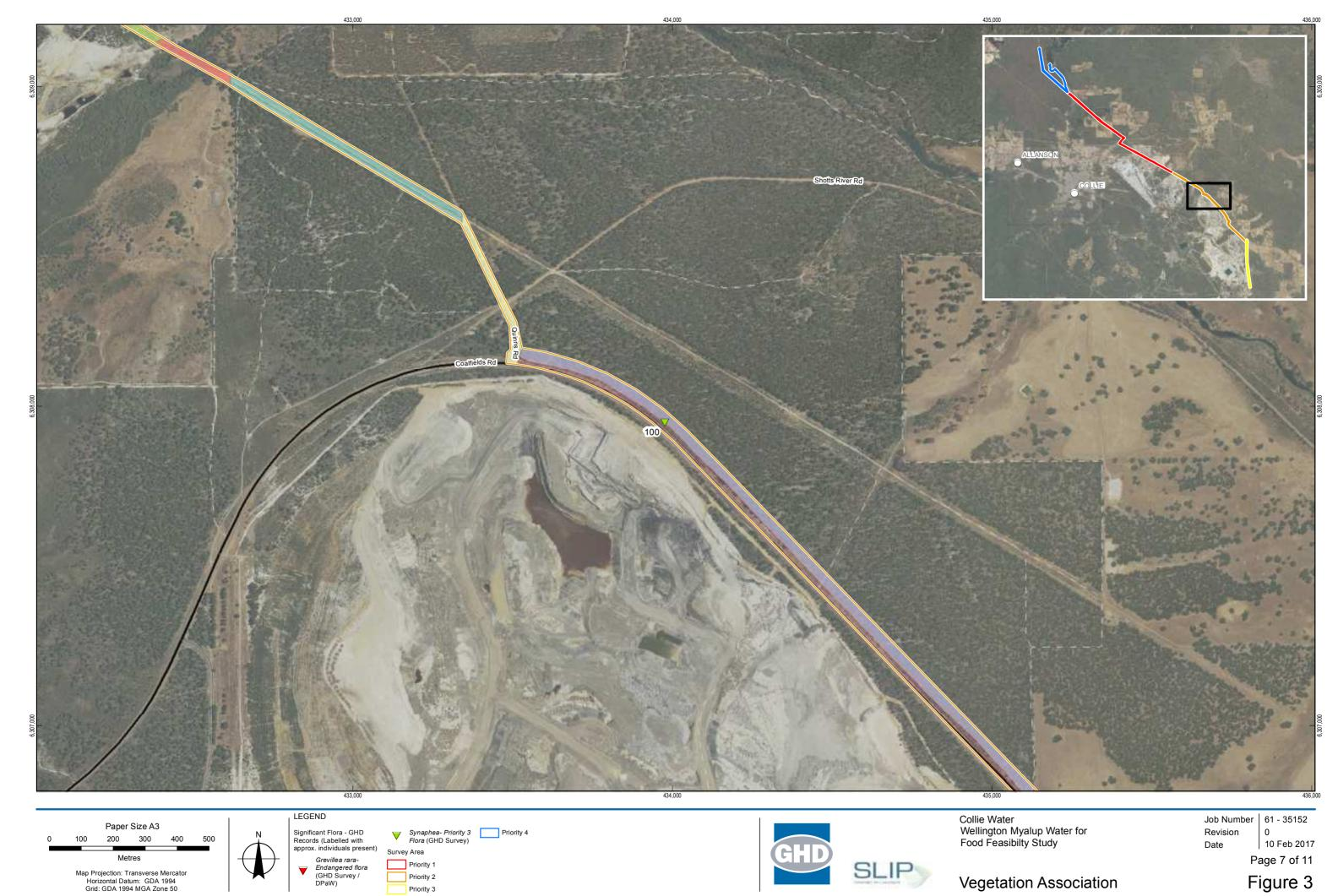


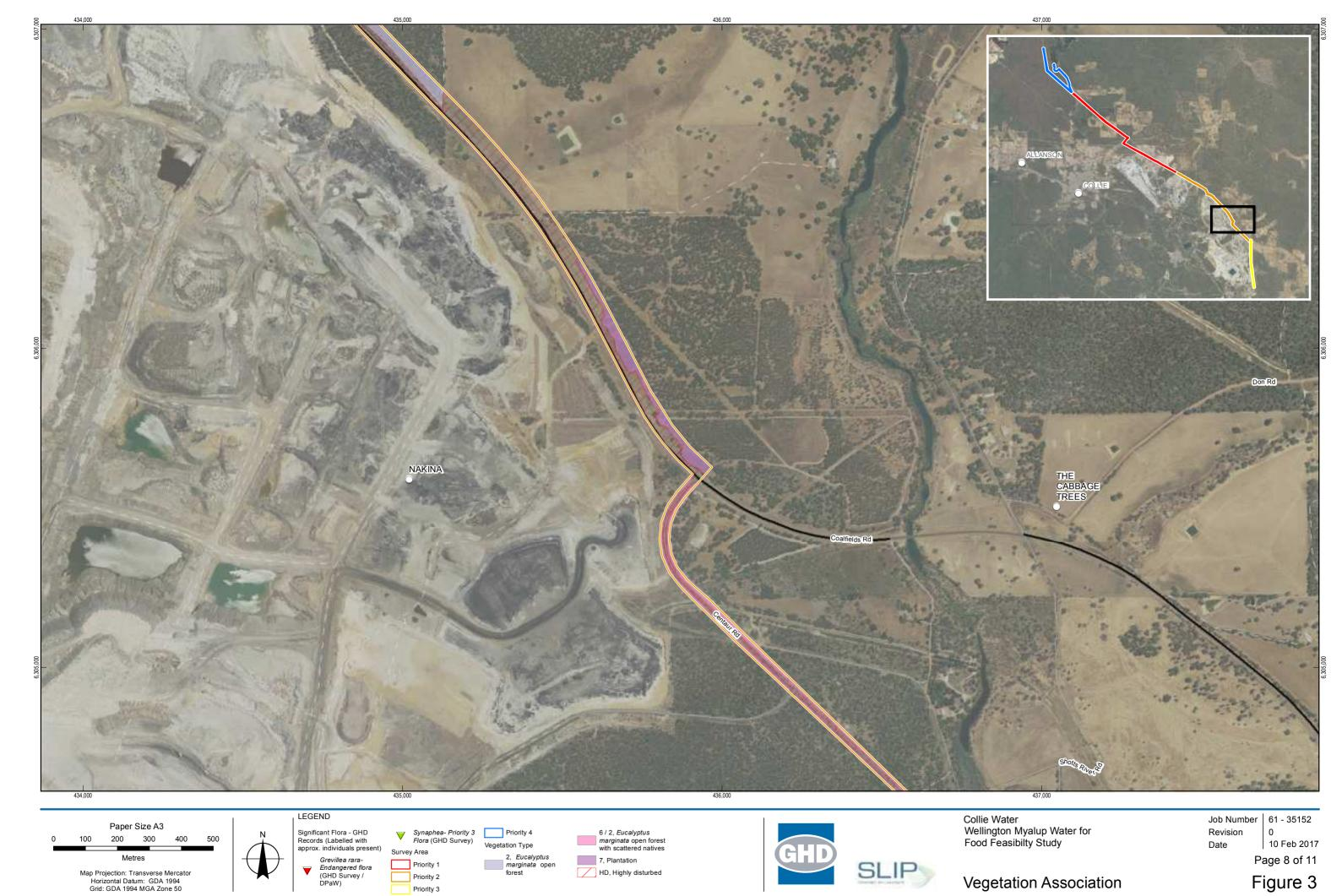


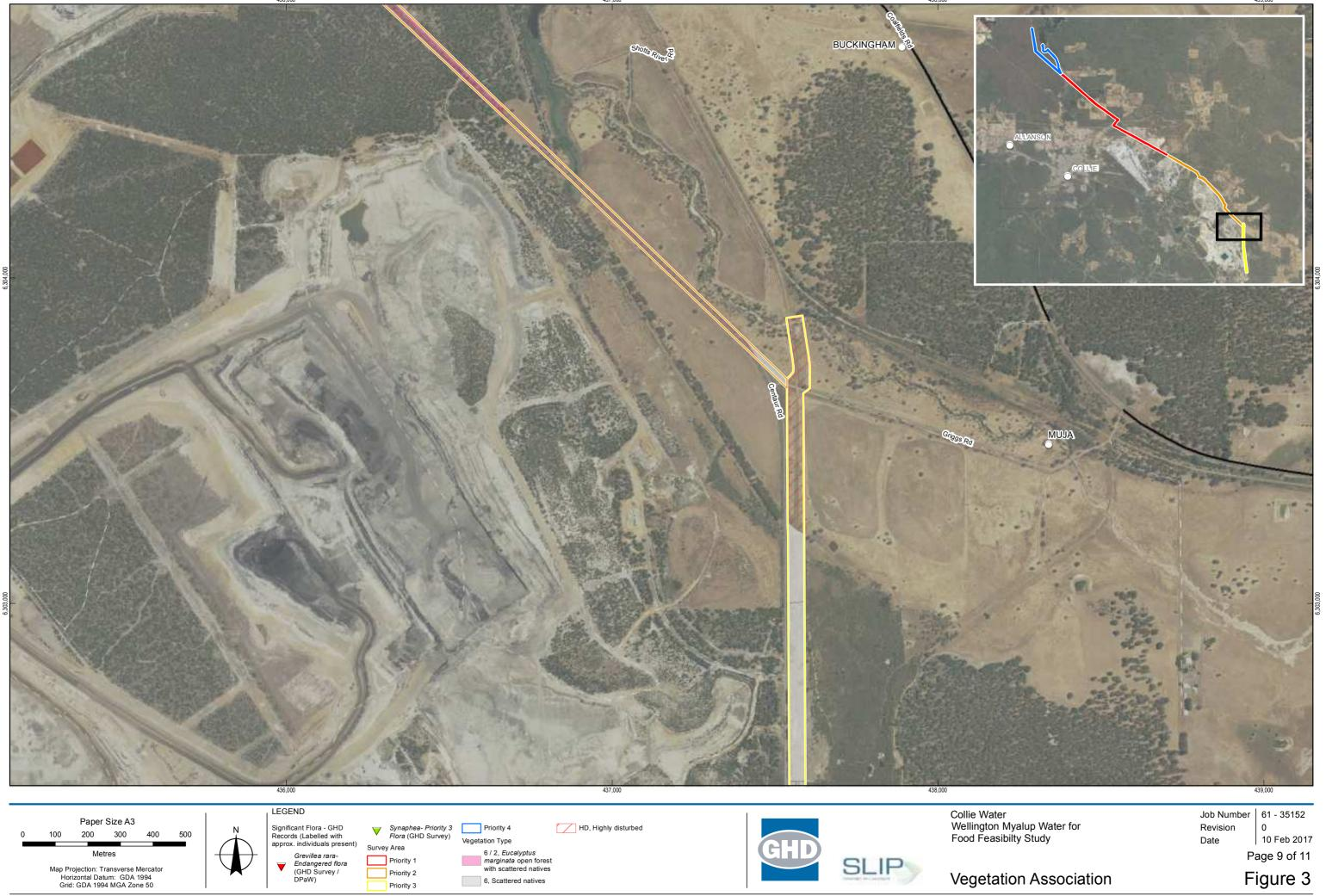


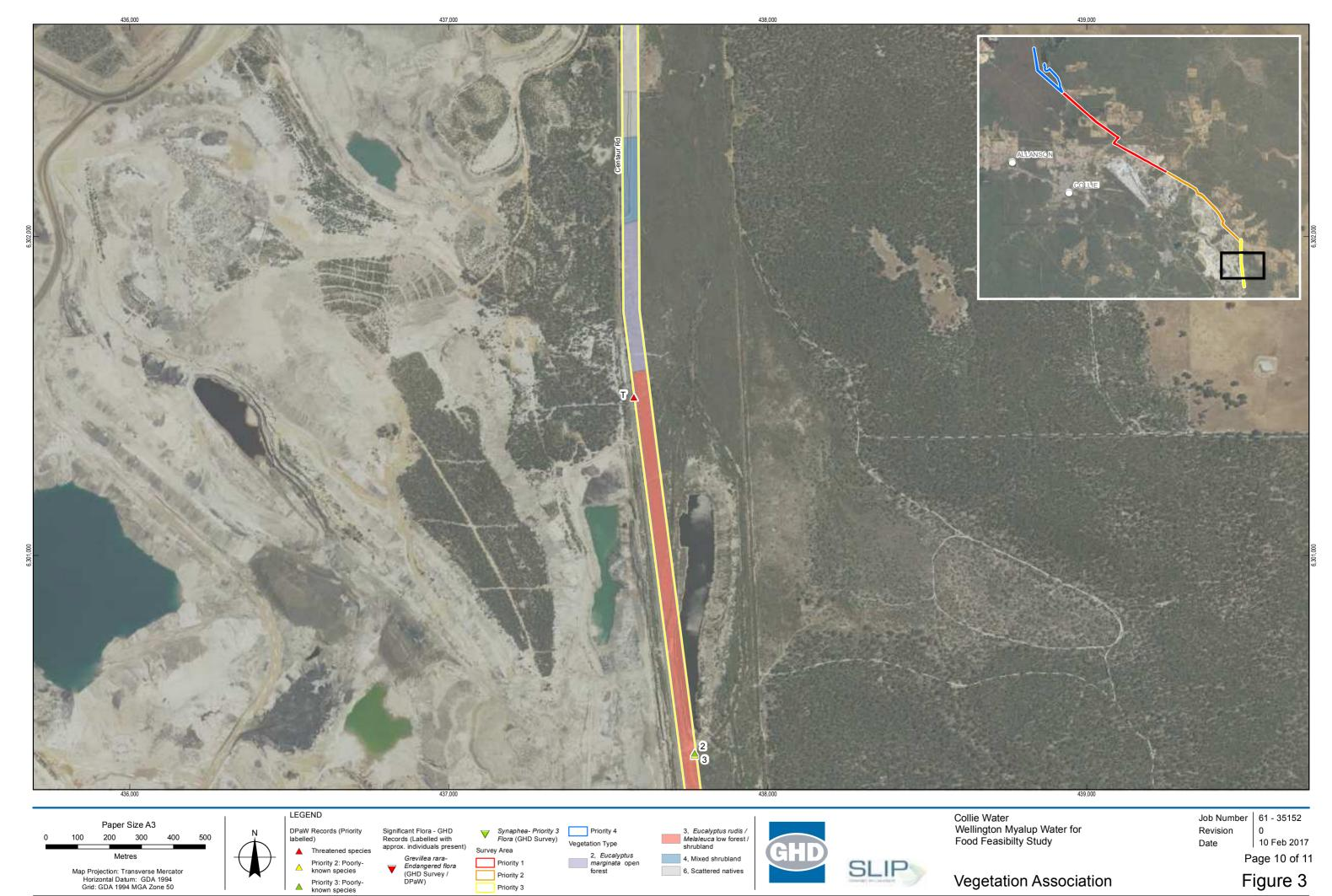


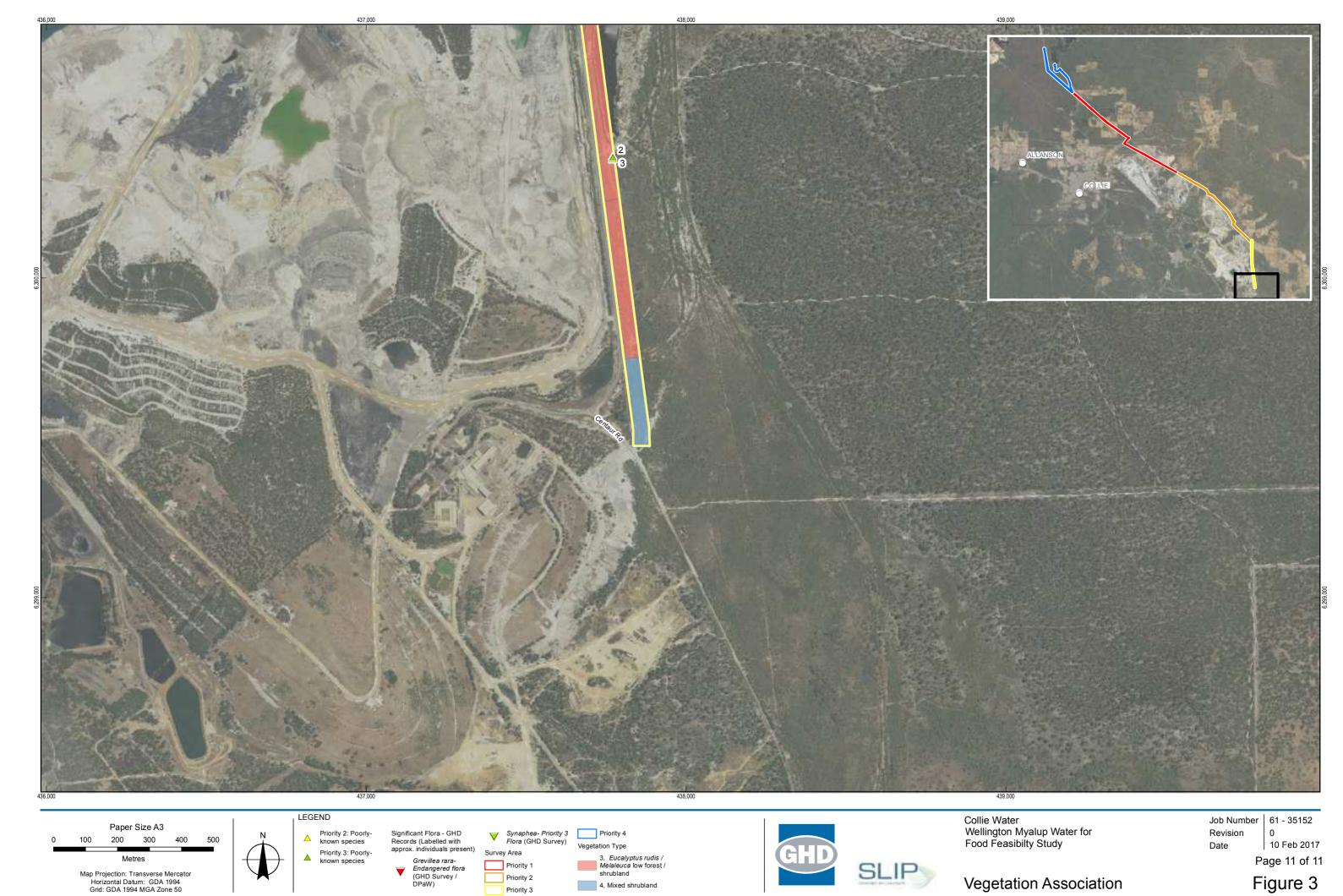




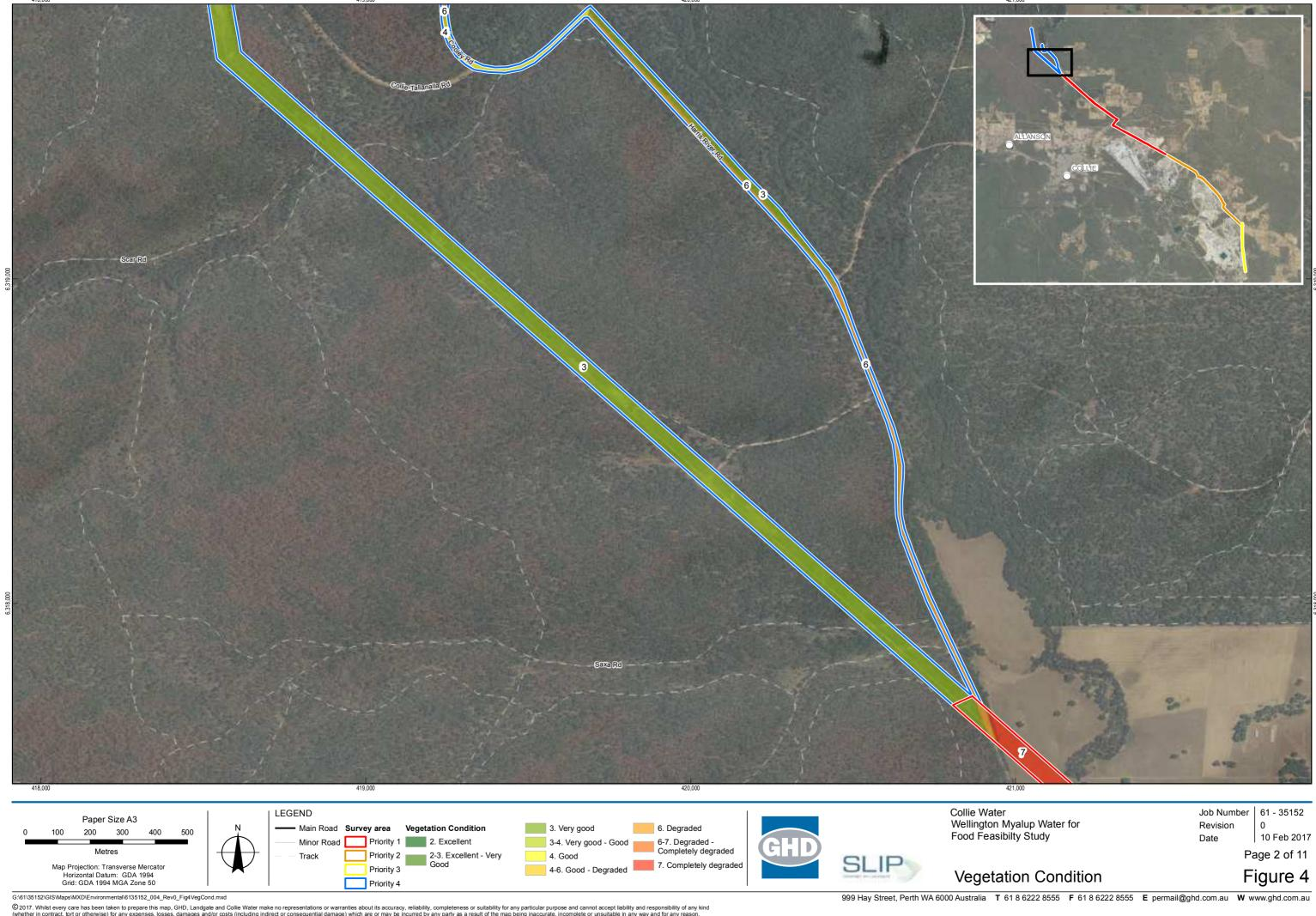


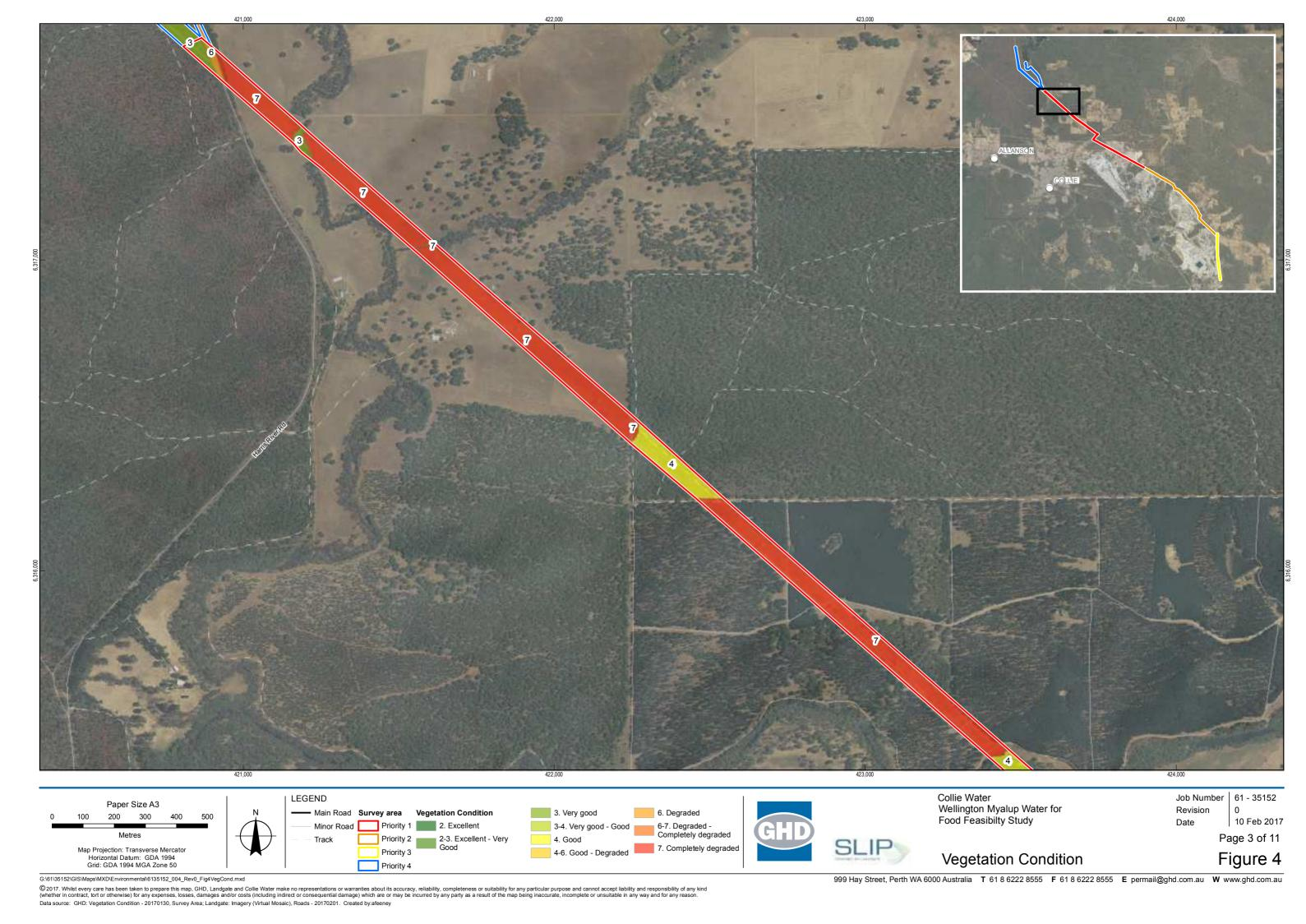


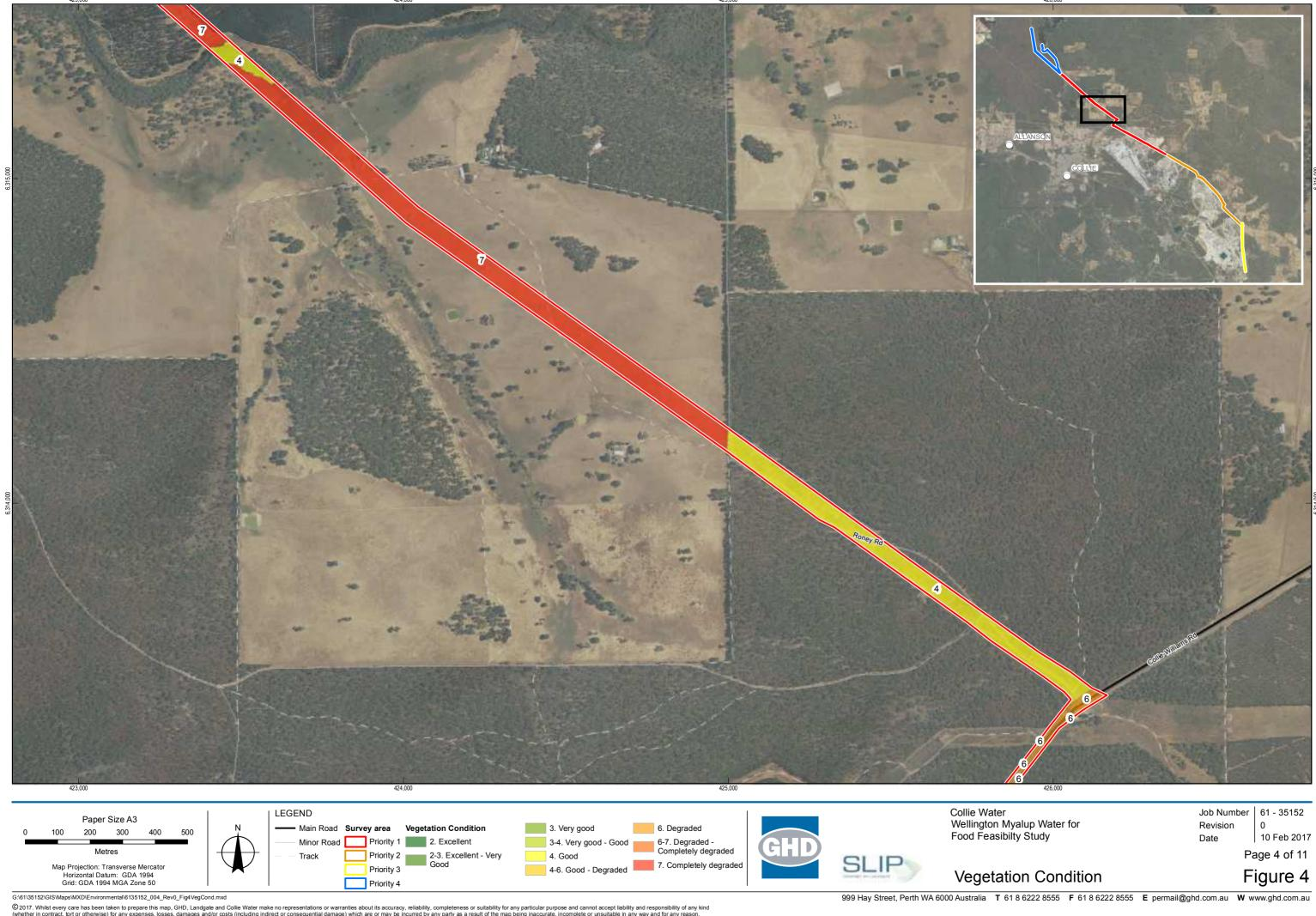


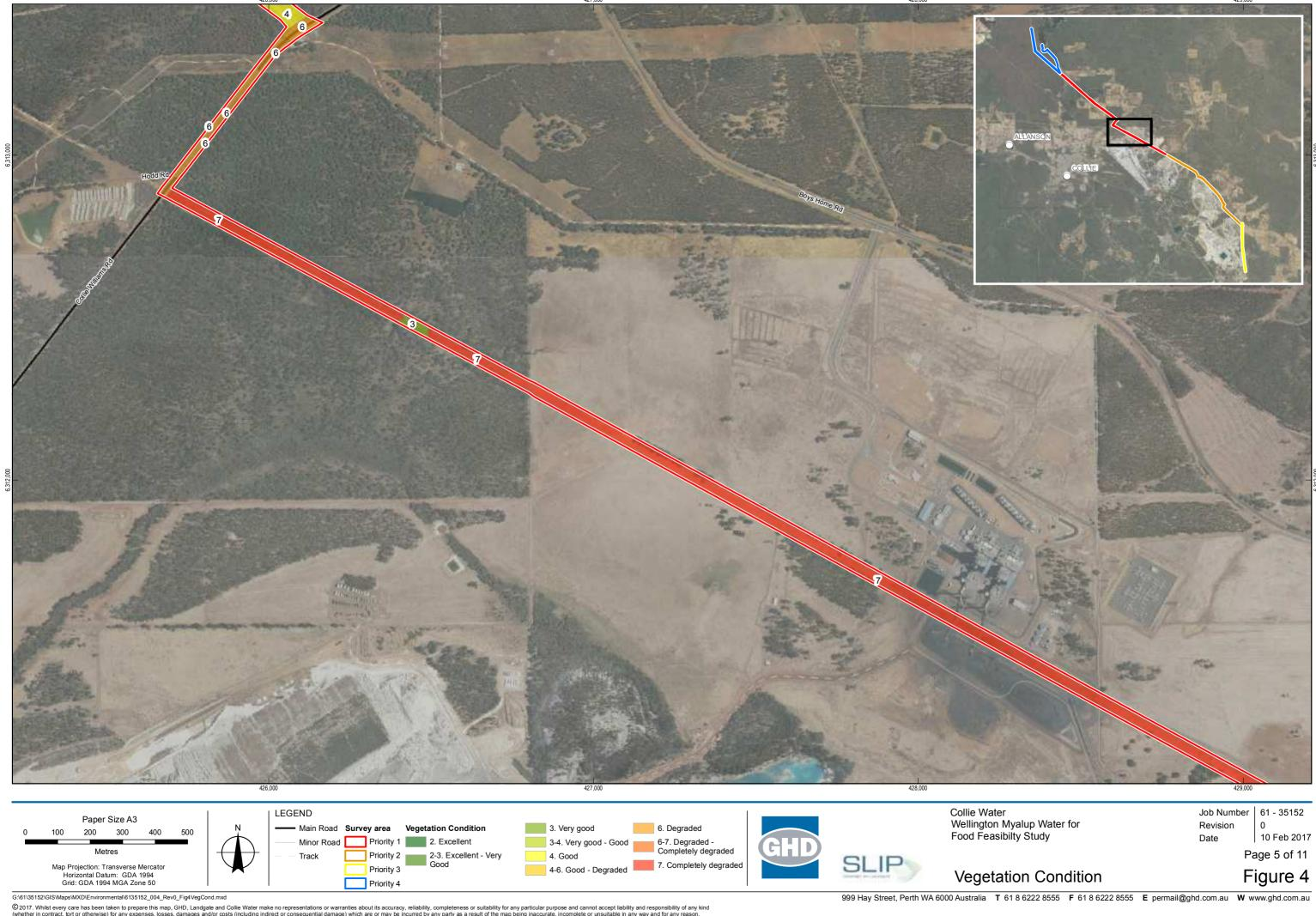


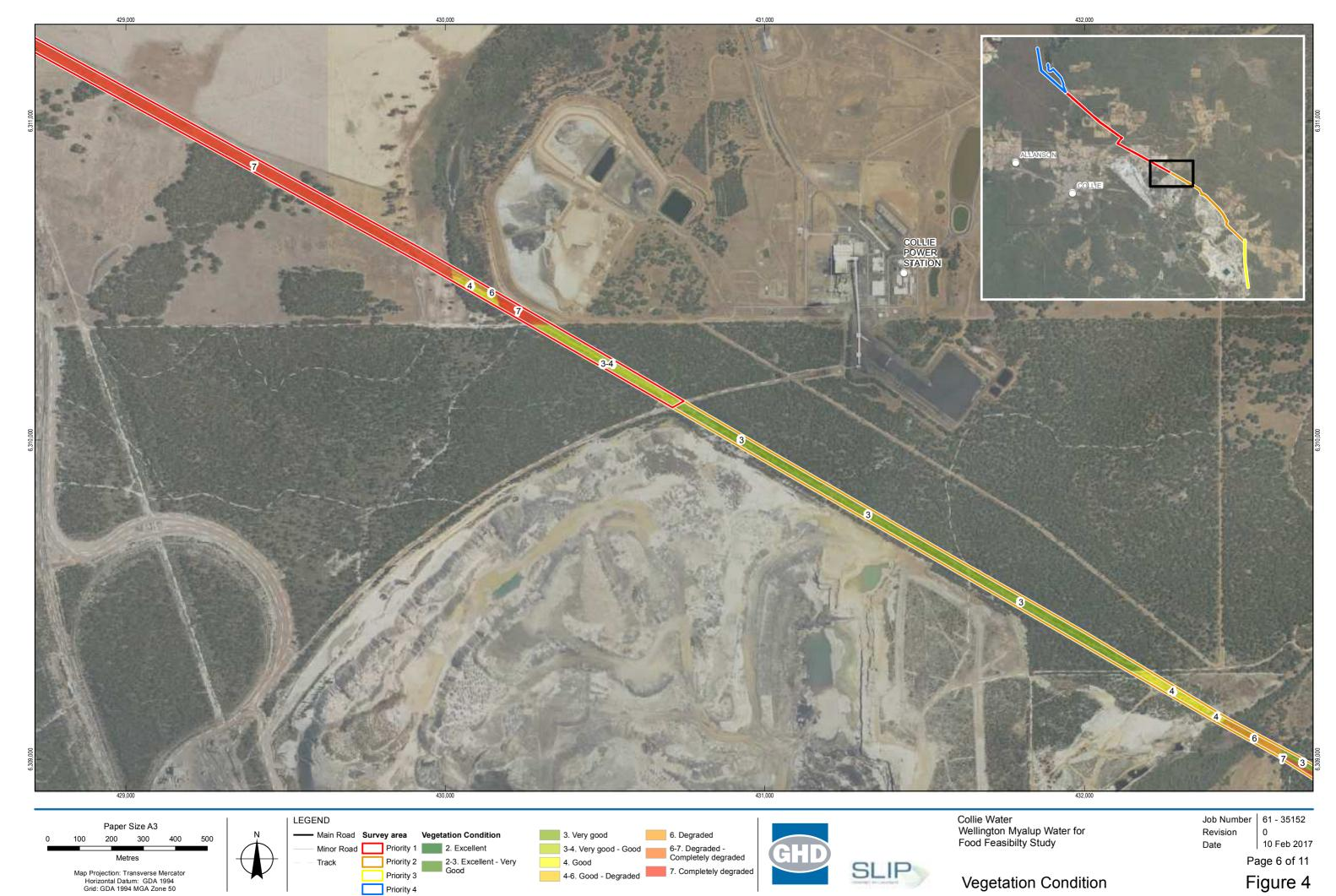


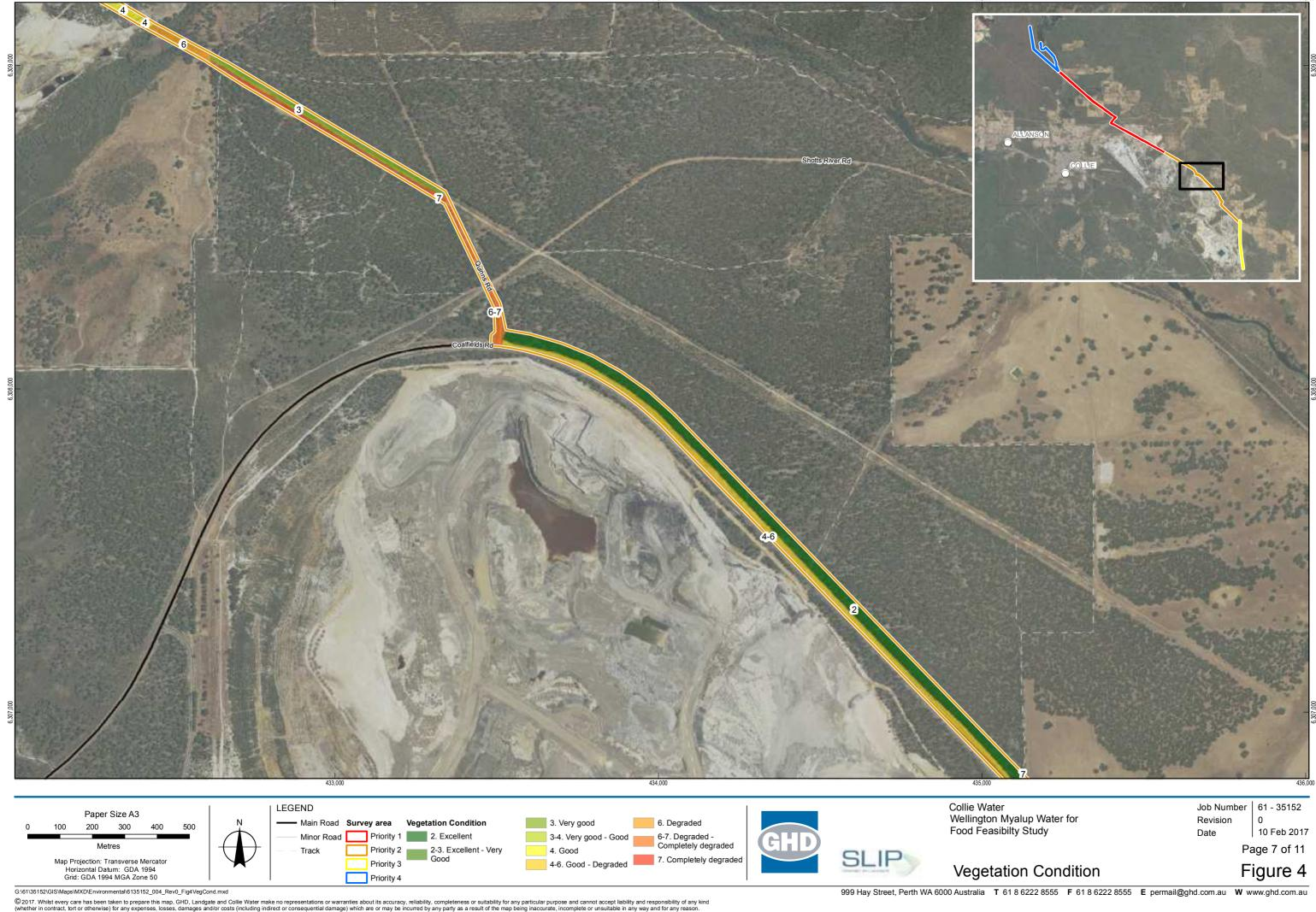


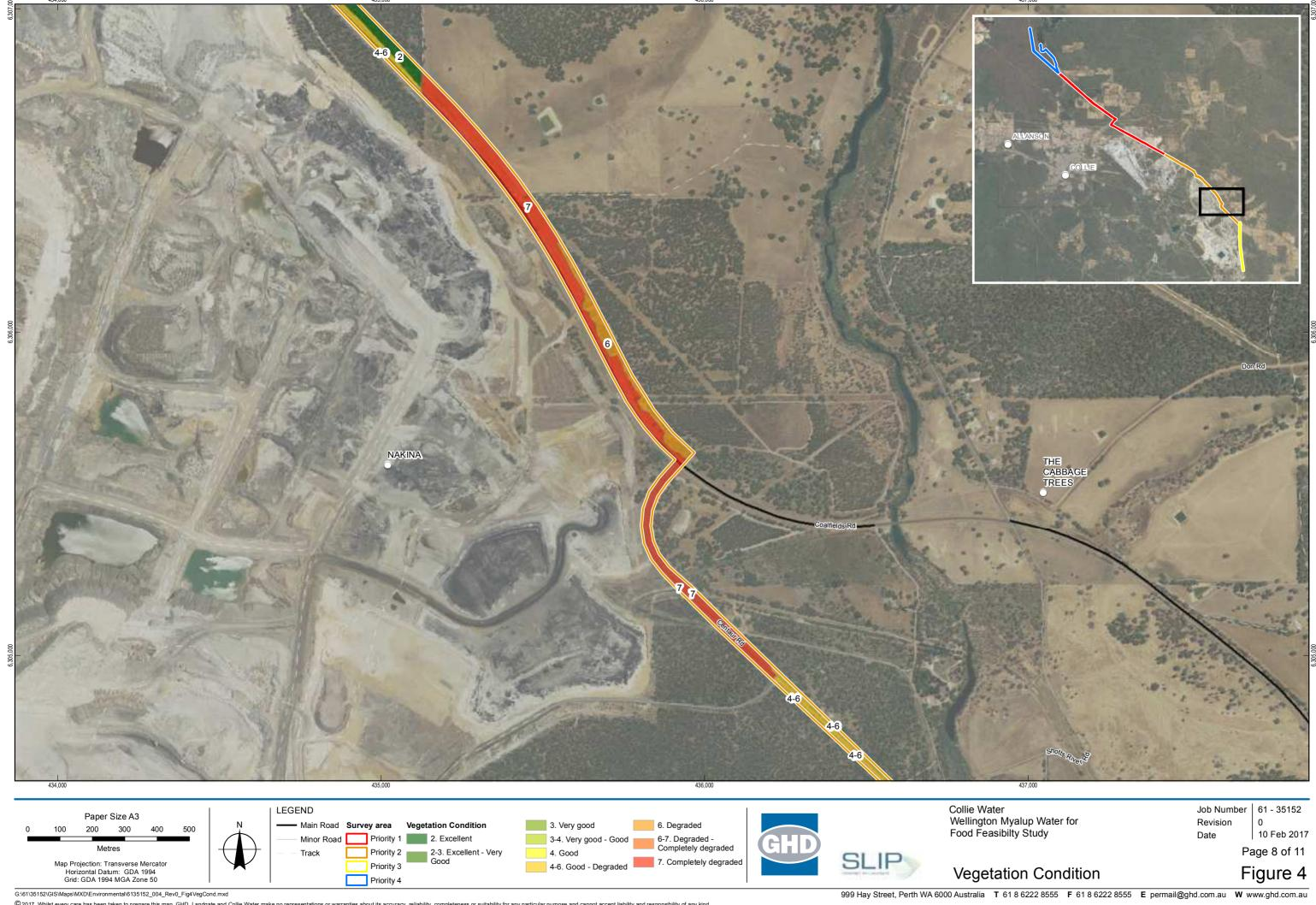




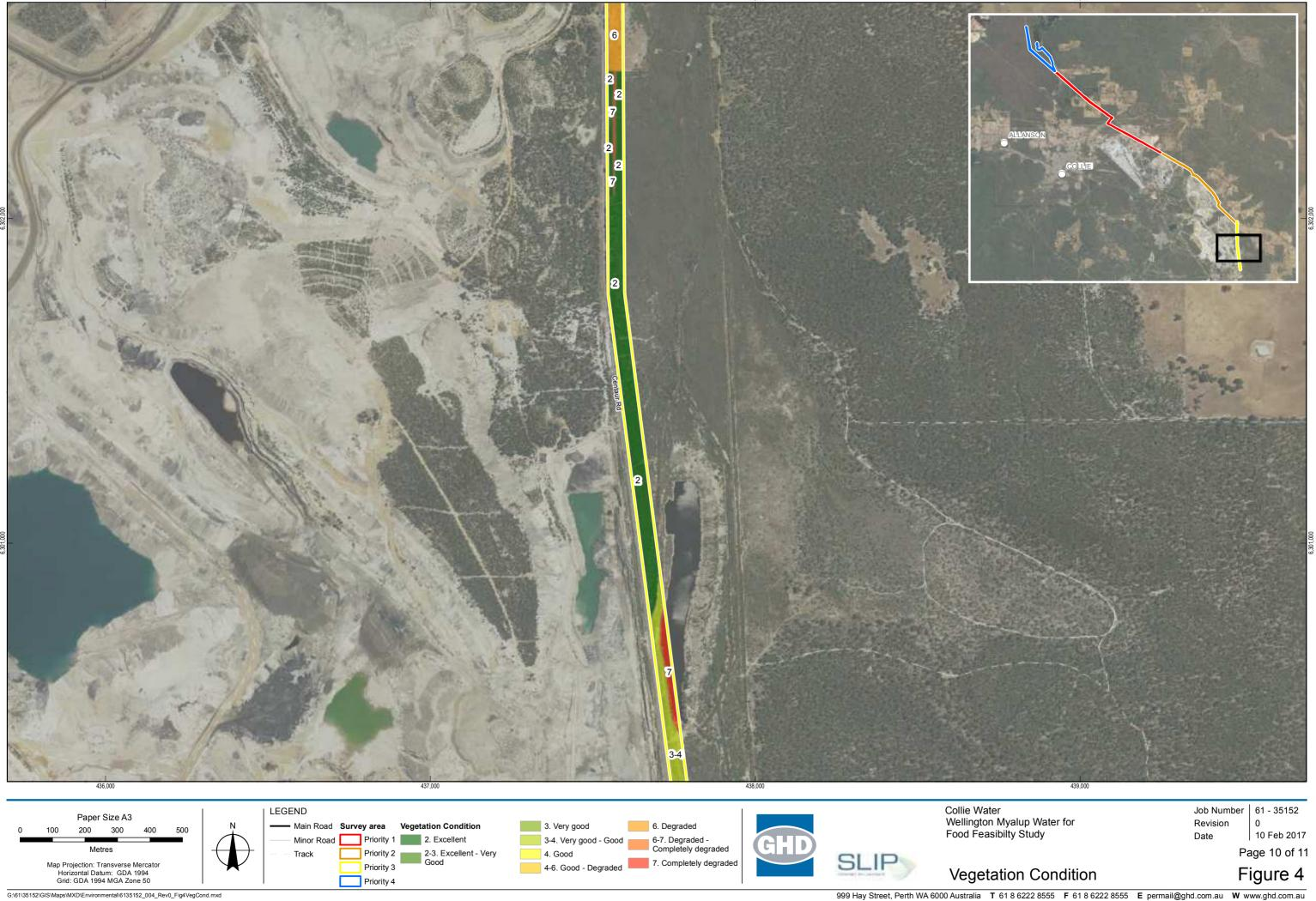


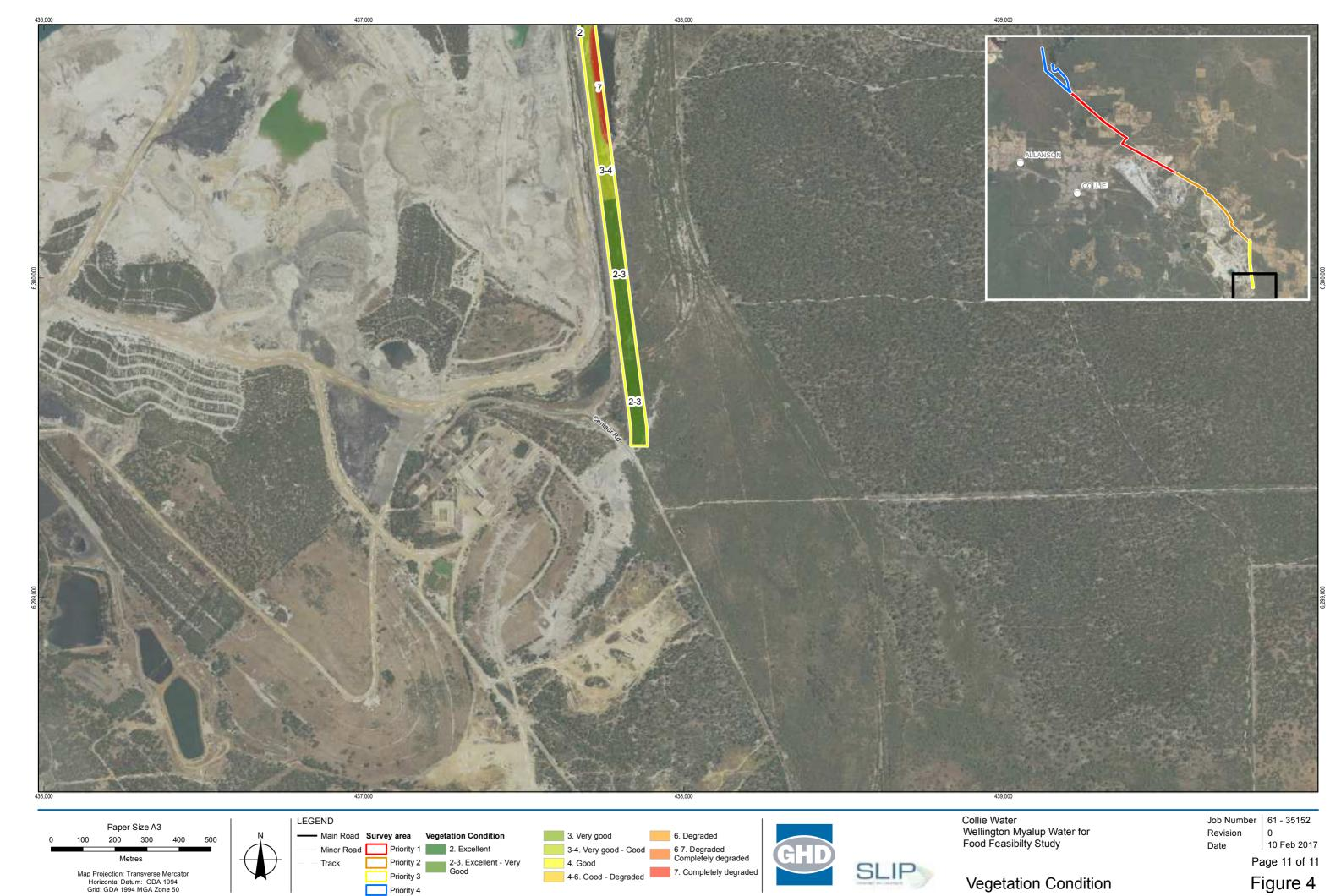




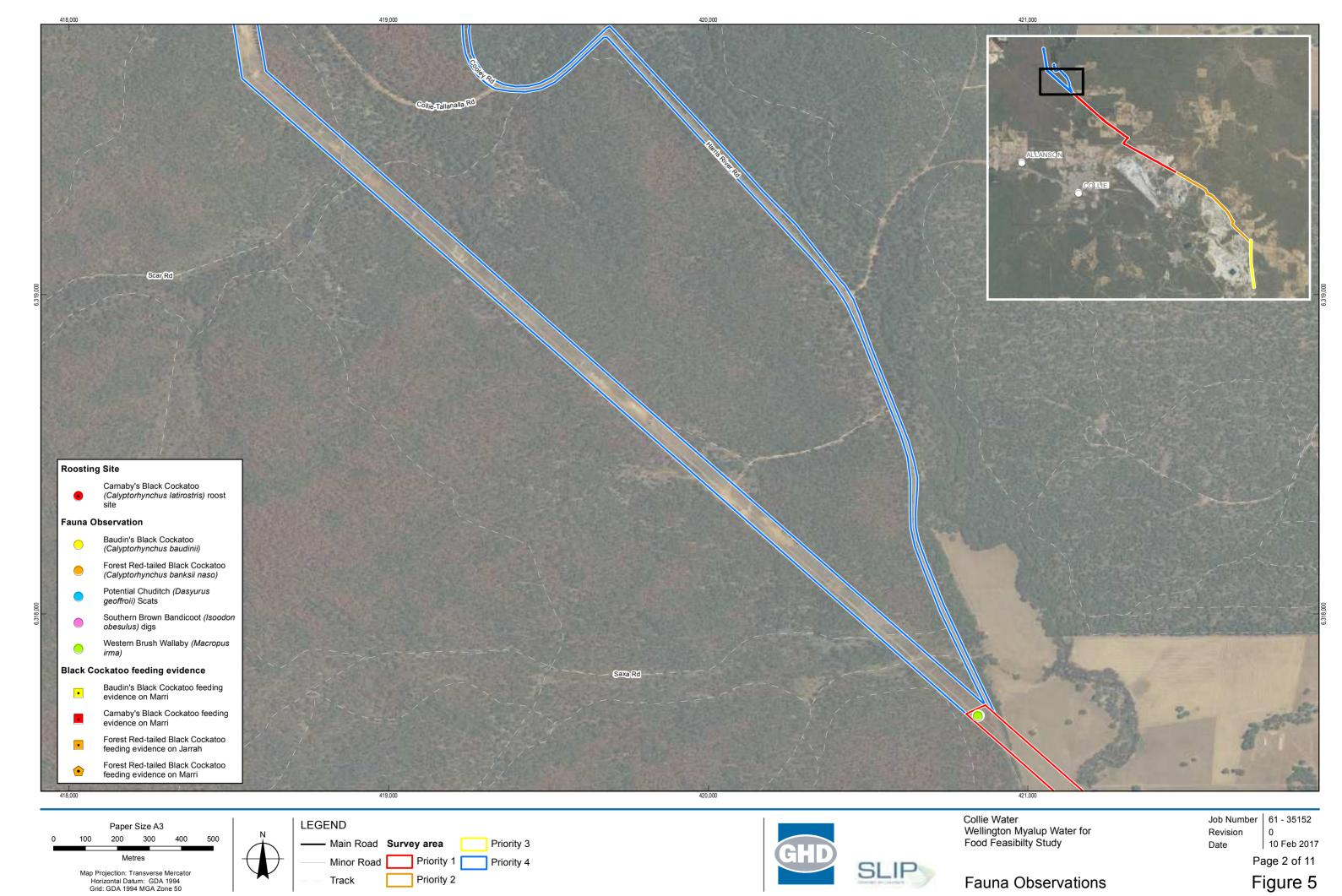


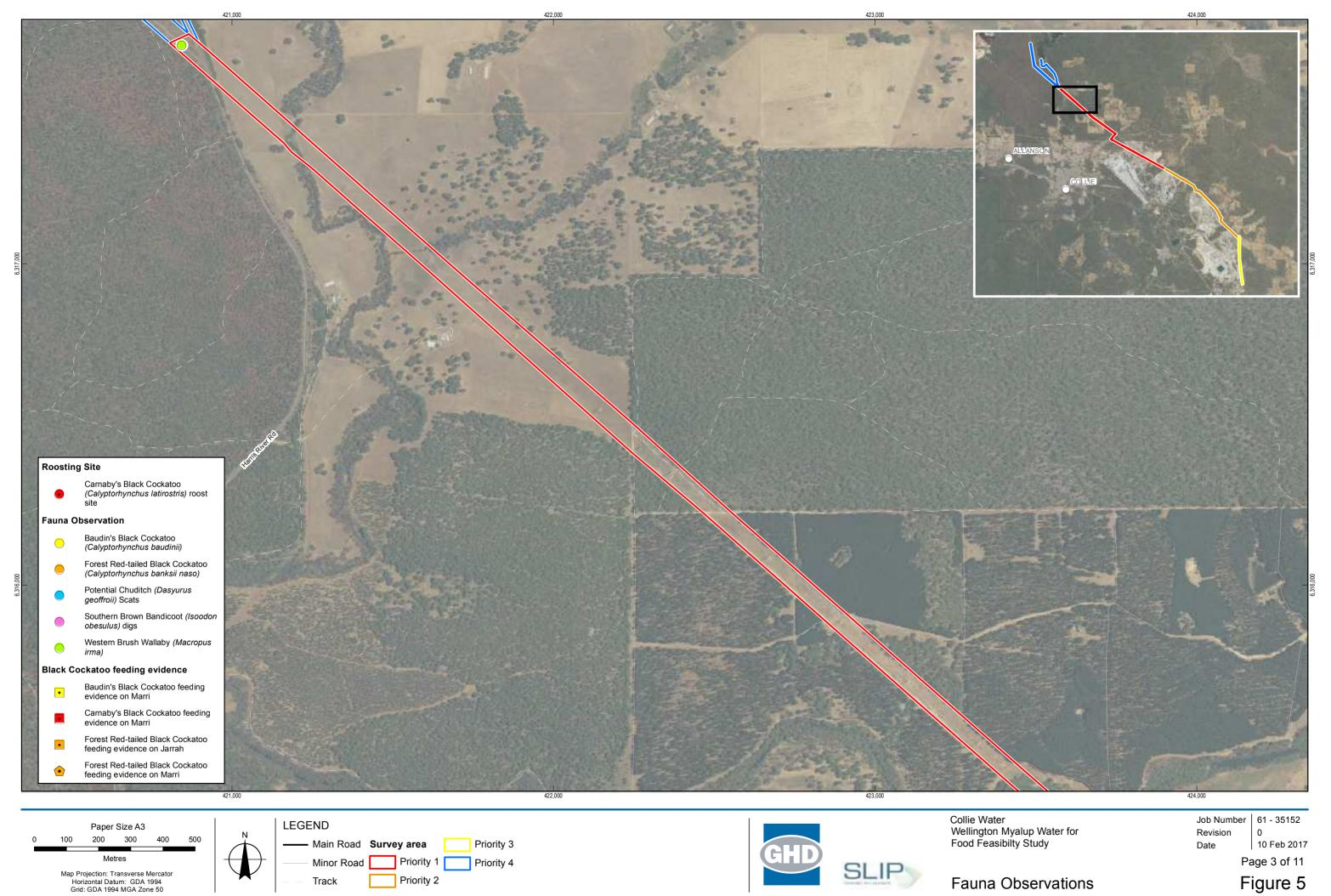




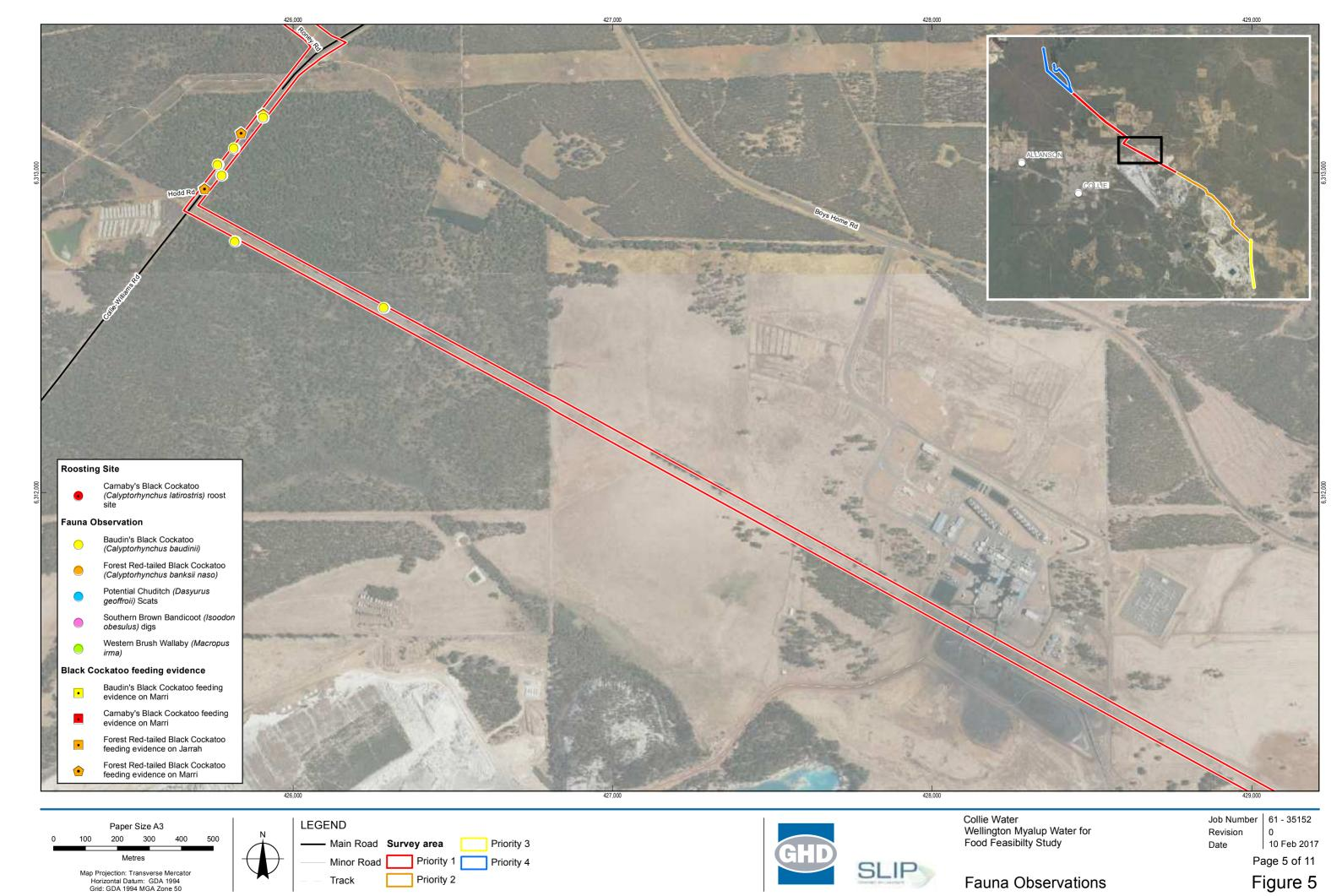


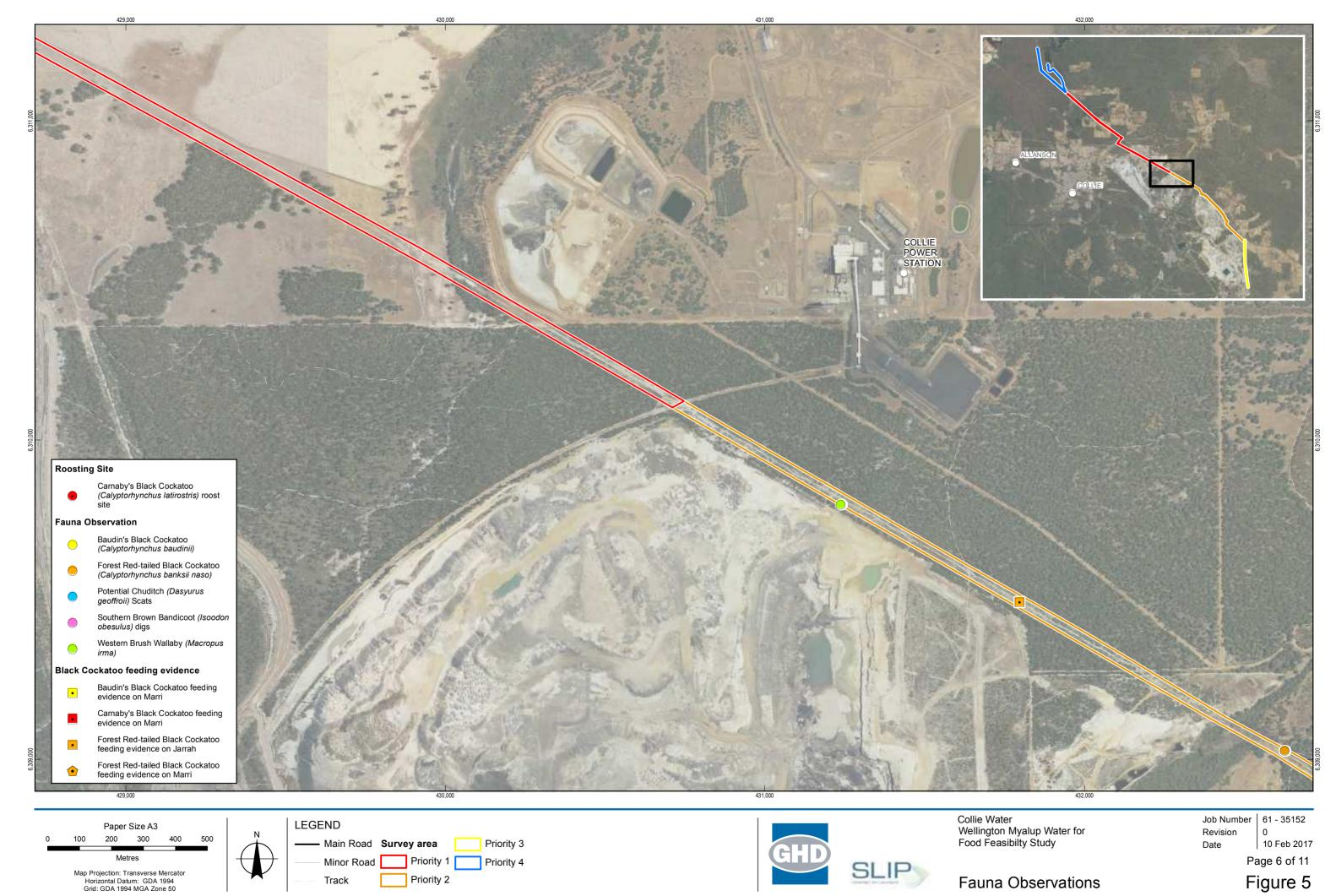


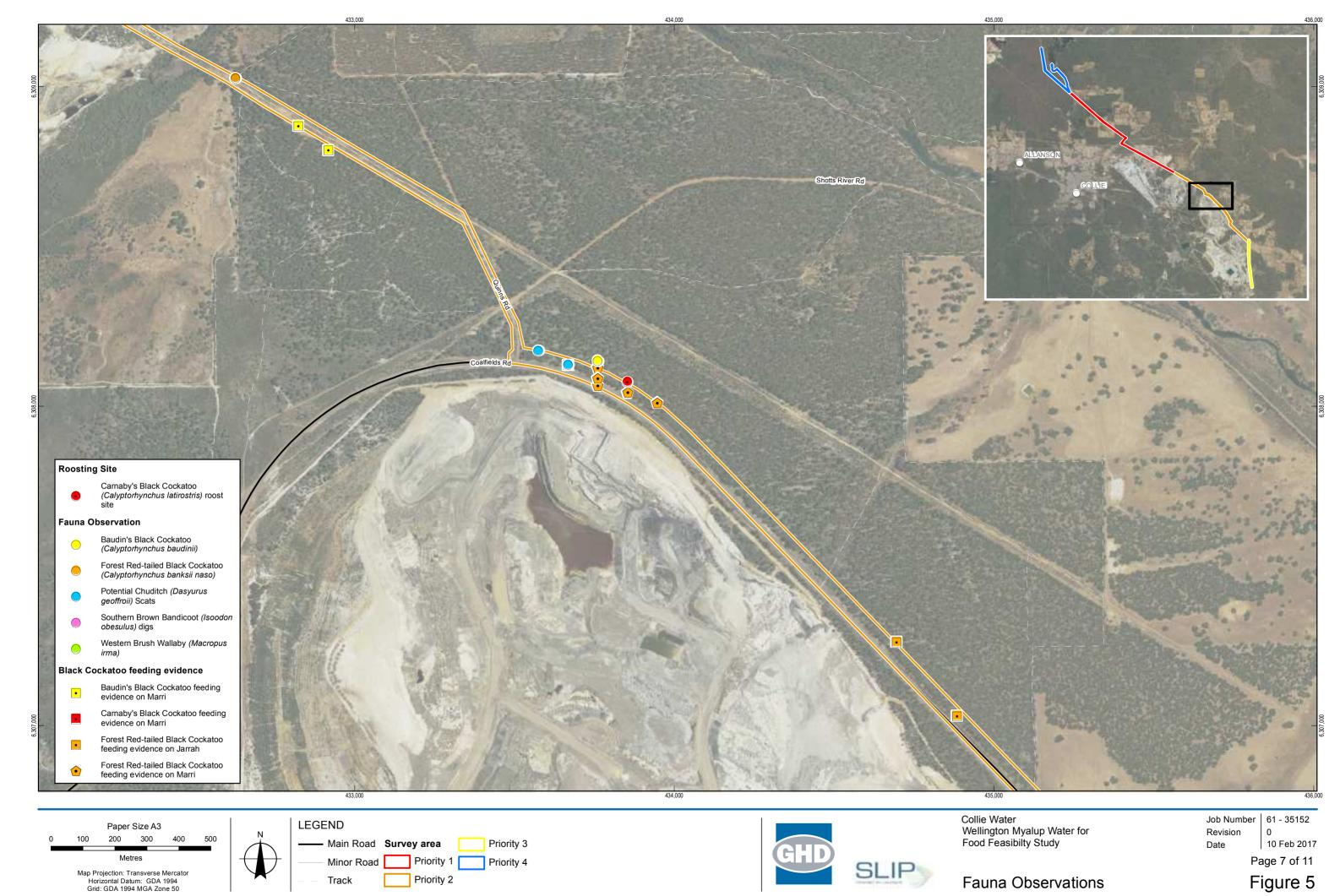


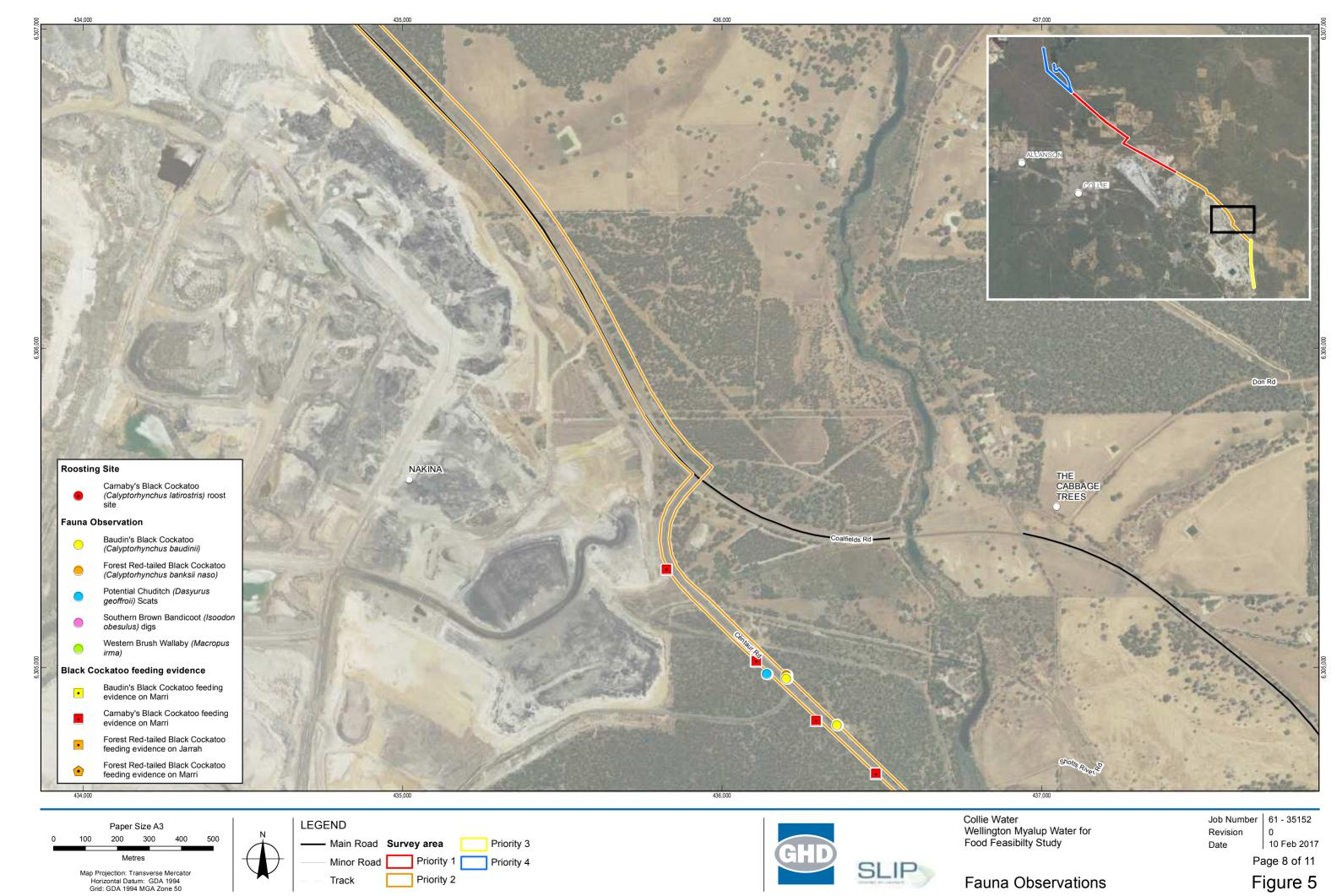




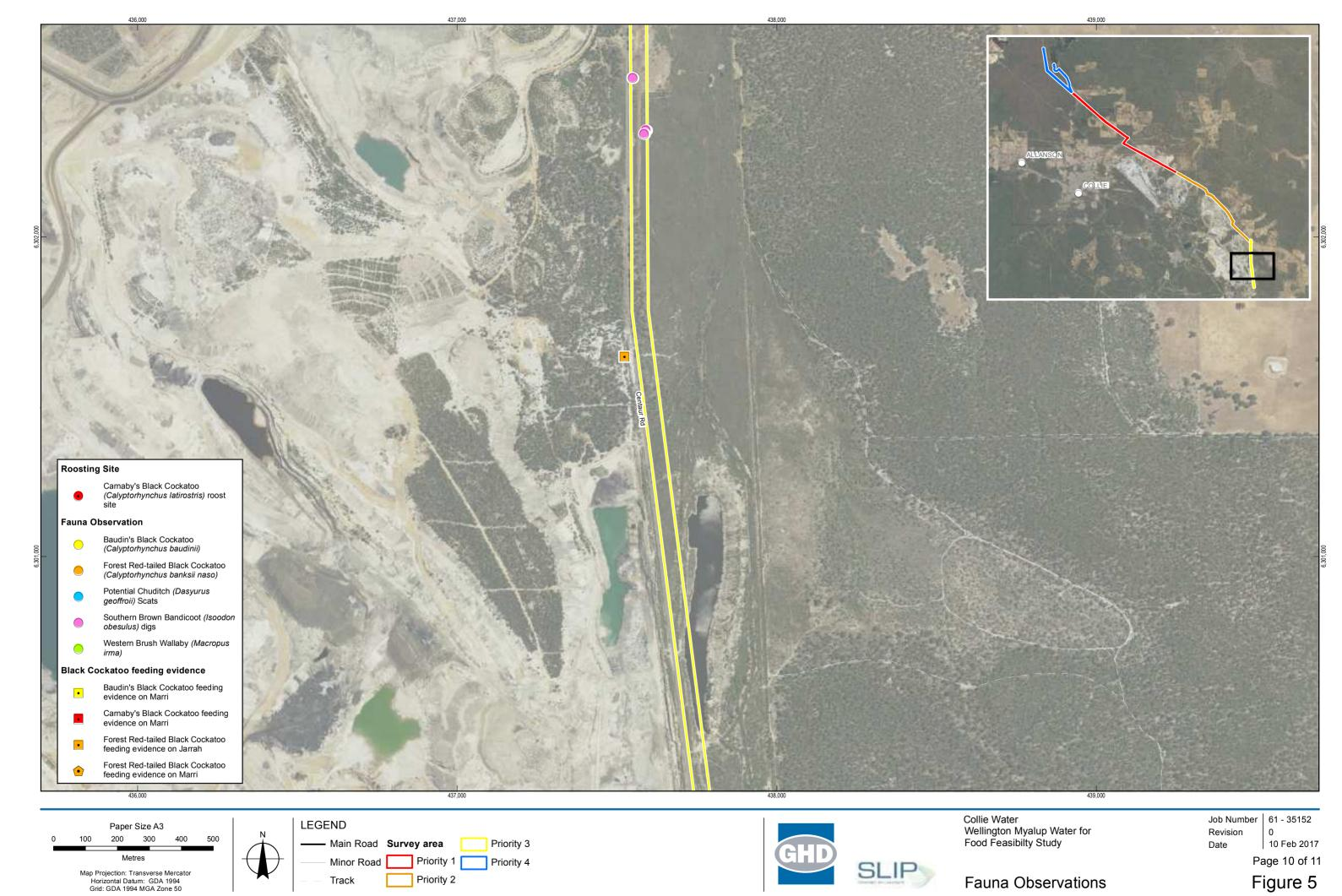














Appendix B – Relevant legislation, conservation codes and background information

Relevant legislation

Federal Environment Protection and Biodiversity Conservation Act 1999

The Environment Protection and Biodiversity Conservation Act 1999 (EPBC Act) is the Federal Government's central piece of environmental legislation. It provides a legal framework to protect and manage nationally and internationally important flora, fauna, ecological communities and heritage places, which are defined in the EPBC Act as Matters of National Environmental Significance (MNES).

The biological aspects listed as MNES include:

- Nationally threatened flora and fauna species and ecological communities
- Migratory species

A person must not undertake an action that has, will have, or is likely to have a significant impact (direct or indirect) on MNES, without approval from the Federal Minister for the Environment.

The EPBC Act is administered by the Department of the Environment and Energy (DotEE).

State Environmental Protection Act 1986

The *Environmental Protection Act 1986* (EP Act) is the primary legislative Act dealing with the protection of the environment in Western Australia. The Act allows the Environmental Protection Authority (EPA), to prevent, control and abate pollution and environmental harm, for the conservation, preservation, protection, enhancement and management of the environment and for matters incidental to or connected with the foregoing. Part IV of the EP Act is administered by the EPA and makes provisions for the EPA to undertake environmental impact assessment of significant proposals, strategic proposals and land use planning schemes.

The Department of Environment Regulation (DER) is responsible for administering the clearing provisions of the EP Act (Part V). Clearing of native vegetation in Western Australia requires a permit from the DER, unless exemptions apply. Applications for clearing permits are assessed by the Department and decisions are made to grant or refuse the application in accordance with the Act. When making a decision the assessment considers clearing against the ten clearing principles as specified in Schedule 5 of the EP Act:

- a) Native vegetation should not be cleared if it comprises a high level of biodiversity.
- b) Native vegetation should not be cleared if it comprises the whole or a part of, or is necessary for the maintenance of a significance habitat for fauna indigenous to Western Australia.
- c) Native vegetation should not be cleared if it includes, or is necessary, for the continued existence of rare flora.
- d) Native vegetation should not be cleared if it comprises the whole or part of native vegetation in an area that has been extensively cleared.
- e) Native vegetation should not be cleared if it is significant as a remnant of native vegetation in an area that has been extensively cleared.
- f) Native vegetation should not be cleared if it is growing in, or in association with, an environment associated with a watercourse or wetland.
- g) Native vegetation should not be cleared if the clearing of the vegetation is likely to have an impact on the environmental values of any adjacent or nearby conservation area.
- h) Native vegetation should not be cleared if the clearing of the vegetation is likely to cause appreciable land degradation.

- Native vegetation should not be cleared if the clearing of the vegetation is likely to cause deterioration in the quality of surface or underground water.
- j) Native vegetation should not be cleared if clearing the vegetation is likely to cause, or exacerbate, the incidence of flooding.

Exemptions for clearing include clearing that is a requirement of a written law or authorised under certain statutory processes (listed in Schedule 6 of the EP Act) and exemptions for prescribed low impact day-to-day activities (prescribed in the Environmental Protection (Clearing of Native Vegetation) Regulations 2004); these exemptions do not apply in environmentally sensitive areas (ESAs).

State Biodiversity and Conservation Act 2016

The Biodiversity Conservation Bill 2015 was introduced to State Parliament in November 2015, and passed in September 2016. The Bill became the *Biodiversity Conservation Act 2016* (BC Act) upon receiving Assent on 21 September 2016. The BC Act will eventually fully replace both the *Wildlife Conservation Act 1950* (WC Act) and the *Sandalwood Act 1929* (Sandalwood Act).

Several parts of the BC Act were proclaimed by the State Governor in the Government Gazette and came into effect on 3 December 2016. However, provisions that replace those existing under the WC Act and Sandalwood Act (including threatened species listings and controls over the taking and keeping of native species) and their associated Regulations cannot be brought into effect until the necessary Biodiversity Conservation Regulations have been made. It is hoped the new Regulations will be completed and ready to commence by late 2017.

State Wildlife Conservation Act 1950

The WC Act provides for the conservation and protection of wildlife. It is administered by the Department of Parks and Wildlife (DPaW) and applies to both flora and fauna. Any person wanting to capture, collect, disturb or study fauna requires a permit to do so. A permit is required under the WC Act if removal of threatened species is required.

State Biosecurity and Agriculture Management Act 2007

The *Biosecurity and Agriculture Management Act 2007* (BAM Act) and associated regulations are administered by the Department of Agriculture and Food Western Australia (DAFWA) and replace the repealed *Agriculture and Related Resources Protection Act 1976*. The main purposes of the BAM Act and its regulations are to:

- Prevent new animal and plant pests (vermin and weeds) and diseases from entering WA
- Manage the impact and spread of those pests already present in the state
- Safely manage the use of agricultural and veterinary chemicals
- Increased control over the sale of agricultural products that contain violative chemical residues

The Western Australian Organism List (WAOL) provides the status of organisms which have been categorised under the BAM Act. A Declared Pest is a prohibited organism or an organism for which a declaration under Section 22(2) of the Act is in force. Declared Pests may be assigned a control category including: C1 (exclusion), C2 (eradication) and C3 (management). The category may apply to the whole of the State, LGAs, districts, individual properties or even paddocks, and all landholders are obliged to comply with the specific category of control. Categories of control are defined below.

DAFWA Categories for Declared Pests under the BAM Act

Control class code	Description
C1 (Exclusion)	Pests will be assigned to this category if they are not established in Western Australia and control measures are to be taken, including border checks, in order to prevent them entering and establishing in the State.
C2 (Eradication)	Pests will be assigned to this category if they are present in Western Australia in low enough numbers or in sufficiently limited areas that their eradication is still a possibility.
C3 (Management)	Pests will be assigned to this category if they are established in Western Australia but it is feasible, or desirable, to manage them in order to limit their damage. Control measures can prevent a C3 pest from increasing in population size or density or moving from an area in which it is established into an area which currently is free of that pest.

Background information

Environmentally Sensitive Areas

Environmentally Sensitive Areas (ESAs) are declared by the Minister for Environment under Section 51B of the EP Act. The Table below outlines the aspects of areas declared as ESA in the Environmental Protection (Environmentally Sensitive Areas) Notice 2005.

Aspects of ESAs

Aspects of Environmentally Sensitive Areas

A declared World Heritage property as defined in Section 13 of the EPBC Act.

An area that is included on the Register of the National Estate (RNE), because of its natural values, under the *Australian Heritage Commission Act 1975* of the Commonwealth (the RNE was closed in 2007 and is no longer a statutory list – all references to the RNE were removed from the EPBC Act on 19 February 2012).

A defined wetland and the area within 50 m of the wetland. Defined wetlands include Ramsar wetlands, conservation category wetlands and nationally important wetlands.

The area covered by vegetation within 50 m of rare flora, to the extent to which the vegetation is continuous with the vegetation in which the rare flora is located.

The area covered by a Threatened Ecological Community.

A Bush Forever Site listed in "Bush Forever" Volumes 1 and 2 (2000), published by the Western Australia Planning Commission, except to the extent to which the site is approved to be developed by the Western Australia Planning Commission.

The areas covered by the Environmental Protection (Gnangara Mound Crown Land) Policy 1992.

The areas covered by the *Environmental Protection (Western Swamp Tortoise Habitat) Policy* 2002.

The areas covered by the lakes to which the *Environmental Protection (Swan Coastal Plain Lakes) Policy 1992* (EPP Lakes) applies.

Protected wetlands as defined in the *Environmental Protection* (South West Agricultural Zone Wetlands) Policy 1998.

Reserves and conservation areas

Bush Forever

Bush Forever, which was released in December 2000 and proclaimed in 2010, is a Government initiate aimed to retain and protect regionally significant bushland on the Swan Coastal Plain within the Perth Metropolitan Region. Bush Forever aims to protect more than 51,000 hectares of regionally significant bushland within 287 sites across the metropolitan portion of the Swan Coastal Plain (Government of Western Australia (GoWA) 2000). Bush Forever sites constitute ESAs as declared by a notice under Section 51B of the EP Act.

Department of Parks and Wildlife managed lands and waters

DPaW manages lands and waters throughout Western Australia to conserve ecosystems and species, and to provide for recreation and appreciation of the natural environment. DPaW managed lands and waters include national parks, conservation parks and reserves, marine parks and reserves, regional parks, nature reserves, State forest and timber reserves. DPaW managed conservation estate, is

vested with the Conservation Commission of Western Australia. Access to, or through, some areas of DPaW managed lands may require a permit or could be restricted due to management activities. Proposed land use changes and development proposals that abut DPaW managed lands will generally be referred to DPaW throughout the assessment process.

Wetlands

Wetlands include not only lakes with open water, but areas of seasonally, intermittently or permanently waterlogged soil. Approximately 25 percent of the Swan Coastal Plain between Moore River and Mandurah is classified as wetland (Hill et al. 1996).

Though extensive in area, not all wetlands retain significant ecological values due to the concentration of urban and agricultural development in the region. Most wetlands have been cleared, filled or developed over, leaving only 20 percent of all the wetlands that were present on the Swan Coastal Plain prior to European settlement. Of these, an estimated 15 percent of the wetland area has retained high ecological values (Hill et al. 1996).

Ramsar Listed Wetlands

The Convention of Wetlands of International Importance was signed in 1971 at the Iranian town of Ramsar. The Convention has since been referred to as the Ramsar Convention. Ramsar Listed wetlands are "sites containing representative, rare or unique wetlands, or wetlands that are important for conserving biological diversity ... because of their ecological, botanical, zoological, limnological or hydrological importance" (DotEE 2017b). Once a Ramsar Listed Wetland is designated, the country agrees to manage its conservation and ensure its wise use. Under the Convention, wise use is broadly defined as "maintaining the ecological character of a wetland" (DotEE 2017b).

Nationally important wetlands

Wetlands of national significance are listed under the Directory of Important Wetlands in Australia. Nationally important wetlands are wetlands which meet at least one of the following criteria (DotEE 2017a):

- It is a good example of a wetland type occurring within a biogeographic region in Australia
- It is a wetland which plays an important ecological or hydrological role in the natural functioning of a major wetland system/complex
- It is a wetland which is important as the habitat for animal taxa at a vulnerable stage in their life cycles, or provides a refuge when adverse conditions such as drought prevail
- The wetland supports one percent or more of the national populations of any native plant or animal taxa
- The wetland supports native plant or animal taxa or communities which are considered endangered or vulnerable at the national level
- The wetland is of outstanding historical or cultural significance

Lakes covered under the Environmental Protection (Swan Coastal Plain Lakes) Policy 1992

The *Environmental Protection (Swan Coastal Plain Lakes) Policy 1992* (EPP Lakes) protects the environmental values of selected lakes/wetlands on the Swan Coastal Plain.

Geomorphic wetlands

Categorisation of wetlands has been conducted by Hill et al. (1996), delineating Swan Coastal Plain wetlands into levels of protection and management categories. Conservation Category Wetlands are wetlands that support high levels of attributes and functions. Resource Enhancement Wetlands are those that have been partly modified but still support substantial functions and attributes. Multiple Use

Wetlands are classified as those wetlands with few attributes that still provide important wetland functions. Multiple Use wetlands have few important ecological attributes and functions remaining.

The Geomorphic Wetlands Swan Coastal Plain dataset displays the location, boundary, geomorphic classification (wetland type) and management category of wetlands on the Swan Coastal Plain.

Vegetation extent and status

The National Objectives and Targets for Biodiversity Conservation 2001–2005 (Commonwealth of Australia 2001) recognise that the retention of 30 percent or more of the pre-clearing extent of each ecological community is necessary if Australia's biological diversity is to be protected. This is the threshold level below which species loss appears to accelerate exponentially and loss below this level should not be permitted. This level of recognition is in keeping with the targets recommended in the review of the National Strategy for the Conservation of Australia's Biological Diversity (ANZECC 2000).

The extent of remnant native vegetation in WA has been assessed by Shepherd et al. (2002) and the GoWA (2015), based on broadscale vegetation association mapping by Beard (various publications). The GoWA produces Statewide Vegetation Statistics Reports that are used for a number of purposes including conservation planning, land use planning and when assessing development applications. The reports are updated at least every two years.

Within the Swan Coastal Plain, EPA Position Statement No. 9 (EPA 2006) identifies vegetation complexes with 30 percent or less or their pre-clearing extent remaining in a bioregion, or 10 percent or less of their pre-clearing extent remaining in constrained areas (i.e. areas of urban development in cities and major town) on the Swan Coastal Plain, to be critical assets.

Vegetation condition

The vegetation condition can be assessed in accordance with the vegetation condition rating scale for the South West and Interzone Botanical Provinces (EPA and DPaW 2015). The scale recognises the intactness of vegetation and consists of six rating levels as outlined below.

Vegetation condition rating scale for the South West and Interzone Botanical Provinces

Condition	South West and Interzone Botanical Provinces description	
Pristine	Pristine or nearly so, no obvious signs of damage caused by human activities since European settlement.	
Excellent	Vegetation structure intact, disturbance affecting individual species and weeds are non-aggressive species. Damage to trees caused by fire, the presence of non-aggressive weeds and occasional vehicle tracks.	
Very Good	Vegetation structure altered, obvious signs of disturbance. Disturbance to vegetation structure caused by repeated fires, the presence of some more aggressive weeds, dieback, logging and grazing.	
Good	Vegetation structure significantly altered by very obvious signs of multiple disturbances. Retains basic vegetation structure or ability to regenerate it. Disturbance to vegetation structure caused by very frequent fires, the presence of very aggressive weeds, partial clearing, dieback and grazing.	

Condition	South West and Interzone Botanical Provinces description
Degraded	Basic vegetation structure severely impacted by disturbance. Scope for regeneration but not to a state approaching good condition without intensive management. Disturbance to vegetation structure caused by very frequent fires, the presence of very aggressive weeds at high density, partial clearing, dieback and grazing.
Completely Degraded	The structure of vegetation is no longer intact and the area is completely or almost completely without native species. These areas are often described as 'parkland cleared' with the flora comprising weed or crop species with isolated native trees or shrubs.

Vegetation condition rating scale for the Eremaean and Northern Botanical Provinces

Condition	Eremaean and Northern Botanical Provinces description
Excellent	Pristine or nearly so, no obvious signs of damage caused by human activities since European settlement.
Very Good	Some relatively slight signs of damage caused by human activities since European settlement. For example, some signs of damage to tree trunks caused by repeated fire, the presence of some relatively non-aggressive weeds, or occasional vehicle tracks.
Good	More obvious signs of damage caused by human activity since European settlement, including some obvious impact on the vegetation structure such as that caused by low levels of grazing or slightly aggressive weeds
Poor	Still retains basic vegetation structure or ability to regenerate it after very obvious impacts of human activities since European settlement, such as grazing, partial clearing, frequent fires or aggressive weeds
Degraded	Severely impacted by grazing, very frequent fires, clearing or a combination of these activities. Scope for some regeneration but not to a state approaching good condition without intensive management. Usually with a number of weed species present including very aggressive species.
Completely Degraded	Areas that are completely or almost completely without native species in the structure of their vegetation; i.e. areas that are cleared or 'parkland cleared' with their flora comprising weed or crop species with isolated native trees or shrubs.

Conservation codes

Species of significant flora, fauna and communities are protected under both Federal and State Acts. The Federal EPBC Act provides a legal framework to protect and manage nationally important flora and communities. The State WC Act is the primary wildlife conservation legislation in Western Australia. Information on the conservation codes is summarised in the following sections.

Ecological communities

Conservation significant communities

Ecological communities are defined as naturally occurring biological assemblages that occur in a particular type of habitat (English and Blyth 1997). Federally listed Threatened Ecological Communities (TECs) are protected under the EPBC Act. The DPaW also maintains a list of TECs for Western Australia; some of which are also protected under the EPBC Act. TECs are ecological communities that have been assessed and assigned to one of four categories related to the status of the threat to the community, i.e. Presumed Totally Destroyed, Critically Endangered, Endangered and Vulnerable.

Possible TECs that do not meet survey criteria are added to the DPaW Priority Ecological Community (PEC) List under Priorities 1, 2 and 3. These are ecological communities that are adequately known; are rare but not threatened, or meet criteria for Near Threatened. PECs that have been recently removed from the threatened list are placed in Priority 4. These ecological communities require regular monitoring. Conservation dependent ecological communities are placed in Priority 5. PECs are not listed under any formal Federal or State legislation, however, may be listed as TECs under the EPBC Act.

Conservation codes and definitions for TECs listed under the EPBC Act or endorsed by the WA Minister for the Environment

Categories	Definition
Federal Governmen	t Conservation Categories (EPBC Act)
Critically Endangered (CR)	An ecological community if, at that time, is facing an extremely high risk of extinction in the wild in the immediate future, as determined in accordance with the prescribed criteria (as outlined in Environment Protection and Biodiversity Conservation Regulations 2000)
Endangered (EN)	An ecological community if, at that time:
	 A) is not critically endangered; and B) is facing a very high risk of extinction in the wild in the near future, as determined in accordance with the prescribed criteria (as outlined in Environment Protection and Biodiversity Conservation Regulations 2000)
Vulnerable (VU)	An ecological community if, at that time:
	 A) is not critically endangered or endangered; and B) is facing a high risk of extinction in the wild in the medium-term future, as determined in accordance with the prescribed criteria (as outlined in Environment Protection and Biodiversity Conservation Regulations 2000)
Western Australia Conservation Categories	
Presumed Totally Destroyed (PD)	An ecological community that has been adequately searched for but for which no representative occurrences have been located. The community has been found to be totally destroyed or so extensively modified throughout its range that no occurrence of it is likely to recover its species composition and/or structure in the foreseeable future.

Categories	Definition
Critically Endangered (CR)	An ecological community that has been adequately surveyed and found to have been subject to a major contraction in area and/or that was originally of limited distribution and is facing severe modification or destruction throughout its range in the immediate future, or is already severely degraded throughout its range but capable of being substantially restored or rehabilitated.
Endangered (EN)	An ecological community that has been adequately surveyed and found to have been subject to a major contraction in area and/or was originally of limited distribution and is in danger of significant modification throughout its range or severe modification or destruction over most of its range in the near future.
Vulnerable (VU)	An ecological community that has been adequately surveyed and is found to be declining and/or has declined in distribution and/or condition and whose ultimate security has not yet been assured and/or a community that is still widespread but is believed likely to move into a category of higher threat in the near future if threatening processes continue or begin operating throughout its range.

Conservation categories and definitions for PECS as listed by the DPaW

Category	Description
Priority 1	Poorly known ecological communities.
	Ecological communities that are known from very few occurrences with a very restricted distribution (generally ≤5 occurrences or a total area of ≤100 ha). Occurrences are believed to be under threat either due to limited extent, or being on lands under immediate threat (e.g. within agricultural or pastoral lands, urban areas, active mineral leases) or for which current threats exist. May include communities with occurrences on protected lands. Communities may be included if they are comparatively well-known from one or more localities but do not meet adequacy of survey requirements, and/or are not well defined, and appear to be under immediate threat from known threatening processes across their range.
Priority 2	Poorly known ecological communities.
	Communities that are known from few occurrences with a restricted distribution (generally ≤10 occurrences or a total area of ≤200 ha). At least some occurrences are not believed to be under immediate threat of destruction or degradation. Communities may be included if they are comparatively well known from one or more localities but do not meet adequacy of survey requirements, and/or are not well defined, and appear to be under threat from known threatening processes.
Priority 3	Poorly known ecological communities.
	 (i) Communities that are known from several to many occurrences, a significant number or area of which are not under threat of habitat destruction or degradation or: (ii) communities known from a few widespread occurrences, which are either large or with significant remaining areas of habitat in which other occurrences may occur, much of it not under imminent threat, or; (iii) communities made up of large, and/or widespread occurrences, that may or may not be represented in the reserve system, but are under threat of modification across much of their range from processes such as grazing by domestic and/or feral stock, and inappropriate fire regimes. Communities may be included if they are comparatively well known from several leadition but do not most adequacy of survey requirements and/or are not well.
	localities but do not meet adequacy of survey requirements and/or are not well defined, and known threatening processes exist that could affect them.

Category	Description	
Priority 4	Ecological communities that are adequately known, rare but not threatened or meet criteria for Near Threatened, or that have been recently removed from the threatened list. These communities require regular monitoring.	
	 (i) Rare. Ecological communities known from few occurrences that are considered to have been adequately surveyed, or for which sufficient knowledge is available, and that are considered not currently threatened or in need of special protection, but could be if present circumstances change. These communities are usually represented on conservation lands. (ii) Near Threatened. Ecological communities that are considered to have been adequately surveyed and that do not qualify for Conservation Dependent, but that are close to qualifying for Vulnerable. (iii) Ecological communities that have been removed from the list of threatened communities during the past five years. 	
Priority 5	Conservation Dependent ecological communities. Ecological communities that are not threatened but are subject to a specific conservation program, the cessation of which would result in the community becoming threatened within five years.	

Other significant vegetation

Vegetation may be significant for a range of reasons other than a statutory listing. The EPA and DPaW (2015) states that significant vegetation may include vegetation that includes the following:

- Restricted distribution
- Degree of historical impact from threatening processes
- Local endemism in restricted habitats
- Novel combinations of taxa
- A role as a refuge
- A role as a key habitat for Threatened species or large population representing a significant proportion of the local to regional total population of a species
- Being representative of a vegetation unit in 'pristine' condition in a highly cleared landscape, recently discovered range extensions, or isolated outliers of the main range)
- Being poorly reserved

This may apply at a number of levels, so the unit may be significant when considered at the fine-scale (intra-locality), intermediate-scale (locality or inter-locality) or broad-scale (local to region).

Flora and fauna

Conservation significant flora and fauna

Species of significant flora are protected under both Federal and State legislation. Any activities that are deemed to have a significant impact on species that are recognised by the EPBC Act, and/or the WC Act can warrant referral to the DotEE and/or the EPA.

The Federal conservation level of flora and fauna species and their significance status is assessed under the EPBC Act. The significance levels for fauna used in the EPBC Act are those recommended by the International Union for Conservation of Nature (IUCN).

The EPBC Act also protects land and migratory species that are listed under International Agreements. The list of migratory species established under section 209 of the EPBC Act comprises:

- Migratory species which are native to Australia and are included in the appendices to the Bonn Convention (Convention on the Conservation of Migratory Species of Wild Animals Appendices I and II)
- Migratory species included in annexes established under the Japan-Australia Migratory Bird Agreement (JAMBA) and the China–Australia Migratory Bird Agreement (CAMBA)
- Native, migratory species identified in a list established under, or an instrument made under, an
 international agreement approved by the Minister, such as the republic of Korea

 –Australia
 Migratory Bird Agreement (ROKAMBA)

The State conservation level of Threatened flora and fauna has been published as Specially Protected under the WC Act, and listed under Schedules 1 to 7 of the Wildlife Conservation (Specially Protected Fauna) Notice 2015 for Threatened Fauna and under Schedules 1 to 4 of the Wildlife Conservation (Rare Flora) Notice 2015 for Threatened (Declared Rare) Flora. The schedules align with the categories of the EPBC Act Threatened Fauna and Threatened Flora Lists. Threatened species are those are species which have been adequately searched for and are deemed to be, in the wild, either rare, under identifiable threat of extinction, or otherwise in need of special protection, and have been gazetted as such.

Possibly threatened species that do not meet survey criteria, or are otherwise data deficient, are added to the Priority Fauna or Priority Flora Lists under Priorities 1, 2 or 3. These three categories are ranked in order of priority for survey and evaluation of conservation status so that consideration can be given to their declaration as threatened flora or fauna.

Species that are adequately known, are rare but not threatened, or meet criteria for near threatened, or that have been recently removed from the threatened species or other specially protected fauna lists for other than taxonomic reasons, are placed in Priority 4. These species require regular monitoring.

For the purposes of this assessment, all species listed under the EPBC Act, WC Act and DPaW Priority species are considered conservation significant.

Conservation categories and definitions for EPBC Act listed flora and fauna species

Conservation category	Definition
Extinct	There is no reasonable doubt that the last member of the species has died.
Extinct in the Wild	 A) A species known only to survive in cultivation, in captivity or as a naturalised population well outside its past range; or B) A species that has not been recorded in its known and/or expected habitat, at appropriate seasons, anywhere in its past range, despite exhaustive surveys over a time frame appropriate to its life cycle and form.
Critically Endangered	A species facing an extremely high risk of extinction in the wild in the immediate future, as determined in accordance with the prescribed criteria (as outlined in Environment Protection and Biodiversity Conservation Regulations 2000).
Endangered	 A) A species not critically endangered; and B) A species facing a very high risk of extinction in the wild in the near future, as determined in accordance with the prescribed criteria.

Conservation category	Definition
Vulnerable	 A) A species not critically endangered or endangered; and B) A species facing a high risk of extinction in the wild in the medium-term, as determined in accordance with the prescribed criteria.
Conservation Dependent	 A) The species is the focus of a specific conservation program the cessation of which would result in the species becoming vulnerable, endangered or critically endangered; or B) The following subparagraphs are satisfied: (i) the species is a species of fish; (ii) the species is the focus of a plan of management that Section 180 provides for management actions necessary to stop the decline of, and support the recovery of, the species so that its chances of long term survival in nature are maximised; (iii) the plan of management is in force under a law of the Commonwealth or of a State or Territory; (iv) cessation of the plan of management would adversely affect the conservation status of the species.

Conservation codes and descriptions for WC Act listed flora and fauna species

Conservation category	Schedule and definition
Threatened species (T)	Published as Specially Protected under the WC Act, and listed under Schedules 1 to 4 of the Wildlife Conservation (Specially Protected Fauna) Notice for Threatened Fauna and Wildlife Conservation (Rare Flora) Notice for Threatened Flora.
	Threatened fauna is that subset of 'Specially Protected Fauna' declared to be 'likely to become extinct' pursuant to section 14(4) of the WC Act.
	Threatened flora is flora that has been declared to be 'likely to become extinct or is rare, or otherwise in need of special protection', pursuant to section 23F(2) of the WC Act.
Critically Endangered (CR)	Schedule 1: Threatened species considered to be facing an extremely high risk of extinction in the wild.
Endangered (EN)	Schedule 2: Threatened species considered to be facing a very high risk of extinction in the wild.
Vulnerable (VU)	Schedule 3: Threatened species considered to be facing a high risk of extinction in the wild.
Presumed Extinct (EX)	Schedule 4: Species which have been adequately searched for and there is no reasonable doubt that the last individual has died.
International Agreement (IA)	Schedule 5: Migratory birds protected under an international agreement
Conservation Dependent (CD)	Schedule 6: Fauna of special conservation need being species dependent on ongoing conservation intervention to prevent it becoming eligible for listing as threatened.
Other Specially Protected (OS)	Schedule 7: Fauna otherwise in need of special protection to ensure their conservation.

Conservation codes for DPaW listed Priority flora and fauna

Priority category	Definition
Priority 1	Poorly-known taxa
	Species that are known from one or a few locations (generally five or less) which are potentially at risk. All occurrences are either: very small; or on lands not managed for conservation, e.g. agricultural or pastoral lands, urban areas, road and rail reserves, gravel reserves and active mineral leases; or otherwise under threat of habitat destruction or degradation. Species may be included if they are comparatively well known from one or more locations but do not meet adequacy of survey requirements and appear to be under immediate threat from known threatening processes. Such species are in urgent need of further survey.
Priority 2	Poorly-known taxa
	Species that are known from one or a few locations (generally five or less), some of which are on lands managed primarily for nature conservation, e.g. national parks, conservation parks, nature reserves and other lands with secure tenure being managed for conservation. Species may be included if they are comparatively well known from one or more locations but do not meet adequacy of survey requirements and appear to be under threat from known threatening processes. Such species are in urgent need of further survey.
Priority 3	Poorly-known taxa
	Species that are known from several locations, and the species does not appear to be under imminent threat, or from few but widespread locations with either large population size or significant remaining areas of apparently suitable habitat, much of it not under imminent threat. Species may be included if they are comparatively well known from several locations but do not meet adequacy of survey requirements and known threatening processes exist that could affect them. Such species are in need of further survey.
Priority 4	Rare, Near Threatened and other taxa in need of monitoring
	 A. Rare: Taxa that are considered to have been adequately surveyed, or for which sufficient knowledge is available, and that are considered not currently threatened or in need of special protection, but could be if present circumstances change. These taxa are usually represented on conservation lands. B. Near Threatened. Taxa that are considered to have been adequately surveyed and that do not qualify for Conservation Dependent, but that are close to qualifying for Vulnerable. C. Taxa that have been removed from the list of threatened taxa during the past five years for reasons other than taxonomy.

Other significant flora

Flora species, subspecies, varieties, hybrids and ecotypes may be significant for a range of reasons, other than a statutory listing. The EPA and DPaW (2015) states that significant flora may include taxa that have:

- A keystone role in a particular habitat for threatened or Priority flora or fauna species, or large populations representing a considerable proportion of the local or regional total population of a species
- Relictual status, being representation of taxonomic or physiognomic groups that no longer occur widely in the broader landscape
- Anomalous features that indicate a potential new discovery

- Being representative of the range of a species (particularly, at the extremes of range, recently discovered range extensions, or isolated outliers of the main range)
- The presence of restricted subspecies, varieties, or naturally occurring hybrids
- Local endemism (a restricted distribution) or association with a restricted habitat type (e.g. surface water or groundwater dependent ecosystems)
- Being poorly reserved

Other significant fauna

Fauna species may be significant for a range of reasons other than those protected by international agreement or treaty, Specially Protected or Priority Fauna. Significant fauna may include short-range endemic species, species that have declining populations or declining distributions, species at the extremes of their range, or isolated outlying populations, or species which may be undescribed (EPA 2016).

Introduced plants (weeds)

Declared Pests

Information on species considered to be Declared Pests is provided under *State Biosecurity and Agriculture Management Act 2007.*

Weeds of National Significance

The spread of weeds across a range of land uses or ecosystems is important in the context of socioeconomic and environmental values. The assessment of Weeds of National Significance (WoNS) is based on four major criteria:

- Invasiveness
- Impacts
- Potential for spread
- Socio-economic and environmental values

Australian state and territory governments have identified thirty-two Weeds of National Significance (WoNS); a list of 20 WoNS was endorsed in 1999 and a further 12 were added in 2012.

References

- ANZECC 2000, Core Environmental Indicators for Reporting on the State of Environment, ANZECC State of the Environment Reporting Task Force.
- Commonwealth of Australia 2001, *National Targets and Objectives for Biodiversity Conservation* 2001–2005, Canberra, AGPS.
- DotEE 2017a, *Criteria for determining nationally important wetlands*, retrieved 2017, from http://www.environment.gov.au/topics/water/water-our-environment/wetlands/australian-wetlands-database/directory-important.
- DotEE 2017b, *The Ramsar Convention on Wetlands*, retrieved 2017, from http://www.environment.gov.au/topics/water/water-our-environment/wetlands/ramsar-convention-wetlands.
- English, V and Blyth, J 1997, *Identifying and Conserving Threatened Ecological Communities in the South West Botanical Province*, Perth, Department of Conservation and Land Management.
- EPA 2006, *Position Statement No. 9: Environmental Offsets*, Perth, Environmental Protection Authority.
- EPA 2016, Technical Guide Terrestrial Fauna Surveys, Perth, WA.
- EPA and DPaW 2015, *Technical Guide Flora and Vegetation Surveys for Environmental Impact Assessment*, (ed. K Freeman, G Stack, S Thomas and N Woolfrey), Perth, WA.
- GoWA 2000, Bush Forever Keeping the Bush in the City. Volumes 1 (Policies, Principals and Processes) & 2 (Directory of Bush Forever Sites), Perth, Government of Western Australia.
- GoWA 2015, Statewide Vegetation Statistics incorporating the CAR Reserve Analysis (Full report), Current as of June 2015, Perth Western Australia, Department of Environment and Conservation, retrieved 2017, from https://www2.landgate.wa.gov.au/web/guest/downloader.
- Hill, AL, Semeniuk, CA, Semeniuk, V and del Marco, A 1996, *Wetlands of the Swan Coastal Plain. Volume 2: Wetland Mapping, Classification and Evaluation Wetland Atlas*, Prepared for the Water and Rivers Commission and the Department of Environmental Protection, Perth, Western Australia.
- Shepherd, DP, Beeston, GR & Hopkins, AJM 2002, *Native Vegetation in Western Australia Extent, Type and Status, Resource Management Technical Report 249*, Perth, Department of Agriculture.

Appendix C – Desktop searches

EPBC Act PMST Report (20 km buffer)

NatureMap Flora Report (20 km buffer)

NatureMap Fauna Report (20 km buffer)



EPBC Act Protected Matters Report

This report provides general guidance on matters of national environmental significance and other matters protected by the EPBC Act in the area you have selected.

Information on the coverage of this report and qualifications on data supporting this report are contained in the caveat at the end of the report.

Information is available about <u>Environment Assessments</u> and the EPBC Act including significance guidelines, forms and application process details.

Report created: 23/01/17 15:05:04

Summary

Details

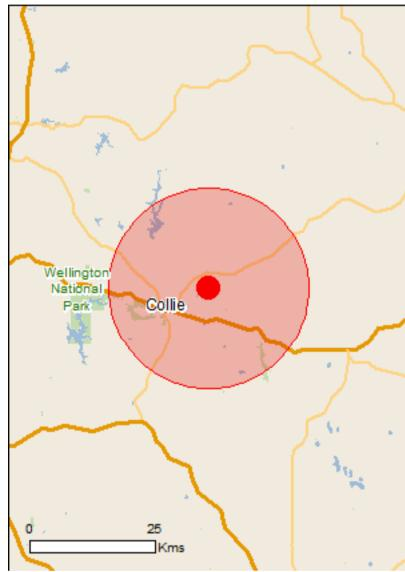
Matters of NES

Other Matters Protected by the EPBC Act

Extra Information

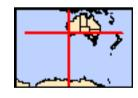
Caveat

<u>Acknowledgements</u>



This map may contain data which are ©Commonwealth of Australia (Geoscience Australia), ©PSMA 2010

Coordinates
Buffer: 20.0Km



Summary

Matters of National Environmental Significance

This part of the report summarises the matters of national environmental significance that may occur in, or may relate to, the area you nominated. Further information is available in the detail part of the report, which can be accessed by scrolling or following the links below. If you are proposing to undertake an activity that may have a significant impact on one or more matters of national environmental significance then you should consider the <u>Administrative Guidelines on Significance</u>.

World Heritage Properties:	None
National Heritage Places:	None
Wetlands of International Importance:	None
Great Barrier Reef Marine Park:	None
Commonwealth Marine Area:	None
Listed Threatened Ecological Communities:	None
Listed Threatened Species:	19
Listed Migratory Species:	5

Other Matters Protected by the EPBC Act

This part of the report summarises other matters protected under the Act that may relate to the area you nominated. Approval may be required for a proposed activity that significantly affects the environment on Commonwealth land, when the action is outside the Commonwealth land, or the environment anywhere when the action is taken on Commonwealth land. Approval may also be required for the Commonwealth or Commonwealth agencies proposing to take an action that is likely to have a significant impact on the environment anywhere.

The EPBC Act protects the environment on Commonwealth land, the environment from the actions taken on Commonwealth land, and the environment from actions taken by Commonwealth agencies. As heritage values of a place are part of the 'environment', these aspects of the EPBC Act protect the Commonwealth Heritage values of a Commonwealth Heritage place. Information on the new heritage laws can be found at http://www.environment.gov.au/heritage

A <u>permit</u> may be required for activities in or on a Commonwealth area that may affect a member of a listed threatened species or ecological community, a member of a listed migratory species, whales and other cetaceans, or a member of a listed marine species.

Commonwealth Land:	1
Commonwealth Heritage Places:	None
Listed Marine Species:	10
Whales and Other Cetaceans:	None
Critical Habitats:	None
Commonwealth Reserves Terrestrial:	None
Commonwealth Reserves Marine:	None

Extra Information

This part of the report provides information that may also be relevant to the area you have nominated.

State and Territory Reserves:	6
Regional Forest Agreements:	1
Invasive Species:	19
Nationally Important Wetlands:	None
Key Ecological Features (Marine)	None

Details

Matters of National Environmental Significance

Listed Threatened Species		[Resource Information]
Name	Status	Type of Presence
Birds		
Botaurus poiciloptilus Australasian Bittern [1001]	Endangered	Species or species habitat may occur within area
Calidris ferruginea		
Curlew Sandpiper [856]	Critically Endangered	Species or species habitat may occur within area
Calyptorhynchus banksii naso		
Forest Red-tailed Black-Cockatoo, Karrak [67034]	Vulnerable	Species or species habitat known to occur within area
Calyptorhynchus baudinii		
Baudin's Cockatoo, Baudin's Black-Cockatoo, Long-billed Black-Cockatoo [769] Calyptorhynchus latirostris	Vulnerable	Breeding known to occur within area
Carnaby's Cockatoo, Carnaby's Black-Cockatoo,	Endangered	Species or species habitat
Short-billed Black-Cockatoo [59523]		known to occur within area
Leipoa ocellata		
Malleefowl [934]	Vulnerable	Species or species habitat may occur within area
Numenius madagascariensis		
Eastern Curlew, Far Eastern Curlew [847]	Critically Endangered	Species or species habitat may occur within area
Fish		
Nannatherina balstoni		
Balston's Pygmy Perch [66698]	Vulnerable	Species or species habitat may occur within area
Mammals		
Bettongia penicillata		
Brush-tailed Bettong, Woylie [213]	Endangered	Species or species habitat known to occur within area
Dasyurus geoffroii		
Chuditch, Western Quoll [330]	Vulnerable	Species or species habitat known to occur within area
Myrmecobius fasciatus		
Numbat [294]	Vulnerable	Translocated population known to occur within area
Phascogale calura		
Red-tailed Phascogale, Red-tailed Wambenger, Kenngoor [316]	Vulnerable	Species or species habitat likely to occur within area

Name	Status	Type of Presence
Pseudocheirus occidentalis		
Western Ringtail Possum, Ngwayir, Womp, Woder, Ngoor, Ngoolangit [25911]	Vulnerable	Species or species habitat may occur within area
Setonix brachyurus		
Quokka [229]	Vulnerable	Species or species habitat known to occur within area
Plants		
Caladenia lodgeana		
Lodge's Spider-orchid [68664]	Critically Endangered	Species or species habitat known to occur within area
Commersonia erythrogyna		
Trigwell's Rulingia [86397]	Endangered	Species or species habitat likely to occur within area
<u>Diuris micrantha</u>		
Dwarf Bee-orchid [55082]	Vulnerable	Species or species habitat known to occur within area
<u>Grevillea rara</u>		
Rare Grevillea [64911]	Endangered	Species or species habitat likely to occur within area
Jacksonia velveta		
Collie Jacksonia [82671]	Endangered	Species or species habitat likely to occur within area
Listed Migratory Species		[Resource Information]
* Species is listed under a different scientific name on	the FPBC Act - Threatened	
Name	Threatened	Type of Presence
Migratory Marine Birds		, , , , , , , , , , , , , , , , , , , ,
Apus pacificus		
Fork-tailed Swift [678]		Species or species habitat likely to occur within area
Migratory Terrestrial Species		
Motacilla cinerea		
Grey Wagtail [642]		Species or species habitat may occur within area
Migratory Wetlands Species		
Calidris ferruginea		
Curlew Sandpiper [856]	Critically Endangered	Species or species habitat may occur within area
Numenius madagascariensis		
Eastern Curlew, Far Eastern Curlew [847]	Critically Endangered	Species or species habitat may occur within area
Pandion haliaetus		
Osprey [952]		Species or species habitat likely to occur within area

Other Matters Protected by the EPBC Act

Commonwealth Land [Resource Information]

The Commonwealth area listed below may indicate the presence of Commonwealth land in this vicinity. Due to the unreliability of the data source, all proposals should be checked as to whether it impacts on a Commonwealth area, before making a definitive decision. Contact the State or Territory government land department for further information.

Name

Commonwealth Land -

Listed Marine Species [Resource Information]

* Species is listed under a different scientific name on the EPBC Act - Threatened Species list.

Name Threatened Type of Presence

Birds

Apus pacificus

Fork-tailed Swift [678] Species or species habitat

likely to occur within area

Ardea alba

Great Egret, White Egret [59541] Breeding known to occur

within area

Ardea ibis

Cattle Egret [59542] Species or species habitat

may occur within area

Calidris ferruginea

Curlew Sandpiper [856] Critically Endangered Species or species habitat

may occur within area

Haliaeetus leucogaster

White-bellied Sea-Eagle [943] Species or species habitat

may occur within area

Merops ornatus

Rainbow Bee-eater [670] Species or species habitat

may occur within area

Motacilla cinerea

Grey Wagtail [642] Species or species habitat

may occur within area

Numenius madagascariensis

Eastern Curlew, Far Eastern Curlew [847] Critically Endangered Species or species habitat

may occur within area

Pandion haliaetus

Osprey [952] Species or species habitat

likely to occur within area

Thinornis rubricollis

Hooded Plover [59510] Species or species habitat

may occur within area

Extra Information

Sus scrofa

Pig [6]

State and Territory Reserves	[Resource Information]
Name	State
Lane Poole Reserve	WA
Unnamed WA47688	WA
Wellington	WA
Westralia	WA
Wyvern Road	WA
Yallatup	WA

Regional Forest Agreements [Resource Information]

Note that all areas with completed RFAs have been included.

Name
South West WA RFA
Western Australia

Invasive Species [Resource Information]

Weeds reported here are the 20 species of national significance (WoNS), along with other introduced plants that are considered by the States and Territories to pose a particularly significant threat to biodiversity. The following feral animals are reported: Goat, Red Fox, Cat, Rabbit, Pig, Water Buffalo and Cane Toad. Maps from Landscape Health Project, National Land and Water Resouces Audit, 2001.

Name Birds	Status	Type of Presence
Anas platyrhynchos		
Mallard [974]		Species or species habitat likely to occur within area
Columba livia		
Rock Pigeon, Rock Dove, Domestic Pigeon [803]		Species or species habitat likely to occur within area
Passer domesticus		
House Sparrow [405]		Species or species habitat likely to occur within area
Passer montanus		
Eurasian Tree Sparrow [406]		Species or species habitat likely to occur within area
Streptopelia senegalensis		
Laughing Turtle-dove, Laughing Dove [781]		Species or species habitat likely to occur within area
Sturnus vulgaris		
Common Starling [389]		Species or species habitat likely to occur within area
Mammals		
Felis catus		
Cat, House Cat, Domestic Cat [19]		Species or species habitat likely to occur within area
Feral deer		
Feral deer species in Australia [85733]		Species or species habitat likely to occur within area
Mus musculus		
House Mouse [120]		Species or species habitat likely to occur within area
Oryctolagus cuniculus		
Rabbit, European Rabbit [128]		Species or species habitat likely to occur within area
Rattus rattus		
Black Rat, Ship Rat [84]		Species or species habitat likely to occur within area

Species or species

Name	Status	Type of Presence
Vulpas vulpas		habitat likely to occur within area
Vulpes vulpes Red Fox, Fox [18]		Species or species habitat
		likely to occur within area
Plants		
Asparagus asparagoides		
Bridal Creeper, Bridal Veil Creeper, Smilax, Florist's Smilax, Smilax Asparagus [22473]		Species or species habitat likely to occur within area
Chrysanthemoides monilifera		
Bitou Bush, Boneseed [18983]		Species or species habitat may occur within area
Cytisus scoparius		
Broom, English Broom, Scotch Broom, Common		Species or species habitat
Broom, Scottish Broom, Spanish Broom [5934]		likely to occur within area
Genista sp. X Genista monspessulana		
Broom [67538]		Species or species habitat may occur within area
Pinus radiata		
Radiata Pine Monterey Pine, Insignis Pine, Wilding Pine [20780]		Species or species habitat may occur within area
Rubus fruticosus aggregate		
Blackberry, European Blackberry [68406]		Species or species habitat
		likely to occur within area

Caveat

The information presented in this report has been provided by a range of data sources as acknowledged at the end of the report.

This report is designed to assist in identifying the locations of places which may be relevant in determining obligations under the Environment Protection and Biodiversity Conservation Act 1999. It holds mapped locations of World and National Heritage properties, Wetlands of International and National Importance, Commonwealth and State/Territory reserves, listed threatened, migratory and marine species and listed threatened ecological communities. Mapping of Commonwealth land is not complete at this stage. Maps have been collated from a range of sources at various resolutions.

Not all species listed under the EPBC Act have been mapped (see below) and therefore a report is a general guide only. Where available data supports mapping, the type of presence that can be determined from the data is indicated in general terms. People using this information in making a referral may need to consider the gualifications below and may need to seek and consider other information sources.

For threatened ecological communities where the distribution is well known, maps are derived from recovery plans, State vegetation maps, remote sensing imagery and other sources. Where threatened ecological community distributions are less well known, existing vegetation maps and point location data are used to produce indicative distribution maps.

Threatened, migratory and marine species distributions have been derived through a variety of methods. Where distributions are well known and if time permits, maps are derived using either thematic spatial data (i.e. vegetation, soils, geology, elevation, aspect, terrain, etc) together with point locations and described habitat; or environmental modelling (MAXENT or BIOCLIM habitat modelling) using point locations and environmental data layers.

Where very little information is available for species or large number of maps are required in a short time-frame, maps are derived either from 0.04 or 0.02 decimal degree cells; by an automated process using polygon capture techniques (static two kilometre grid cells, alpha-hull and convex hull); or captured manually or by using topographic features (national park boundaries, islands, etc). In the early stages of the distribution mapping process (1999-early 2000s) distributions were defined by degree blocks, 100K or 250K map sheets to rapidly create distribution maps. More reliable distribution mapping methods are used to update these distributions as time permits.

Only selected species covered by the following provisions of the EPBC Act have been mapped:

- migratory and
- marine

The following species and ecological communities have not been mapped and do not appear in reports produced from this database:

- threatened species listed as extinct or considered as vagrants
- some species and ecological communities that have only recently been listed
- some terrestrial species that overfly the Commonwealth marine area
- migratory species that are very widespread, vagrant, or only occur in small numbers

The following groups have been mapped, but may not cover the complete distribution of the species:

- non-threatened seabirds which have only been mapped for recorded breeding sites
- seals which have only been mapped for breeding sites near the Australian continent

Such breeding sites may be important for the protection of the Commonwealth Marine environment.

Coordinates

-33.32726 116.23447

Acknowledgements

This database has been compiled from a range of data sources. The department acknowledges the following custodians who have contributed valuable data and advice:

- -Office of Environment and Heritage, New South Wales
- -Department of Environment and Primary Industries, Victoria
- -Department of Primary Industries, Parks, Water and Environment, Tasmania
- -Department of Environment, Water and Natural Resources, South Australia
- -Department of Land and Resource Management, Northern Territory
- -Department of Environmental and Heritage Protection, Queensland
- -Department of Parks and Wildlife, Western Australia
- -Environment and Planning Directorate, ACT
- -Birdlife Australia
- -Australian Bird and Bat Banding Scheme
- -Australian National Wildlife Collection
- -Natural history museums of Australia
- -Museum Victoria
- -Australian Museum
- -South Australian Museum
- -Queensland Museum
- -Online Zoological Collections of Australian Museums
- -Queensland Herbarium
- -National Herbarium of NSW
- -Royal Botanic Gardens and National Herbarium of Victoria
- -Tasmanian Herbarium
- -State Herbarium of South Australia
- -Northern Territory Herbarium
- -Western Australian Herbarium
- -Australian National Herbarium, Canberra
- -University of New England
- -Ocean Biogeographic Information System
- -Australian Government, Department of Defence
- Forestry Corporation, NSW
- -Geoscience Australia
- -CSIRO
- -Australian Tropical Herbarium, Cairns
- -eBird Australia
- -Australian Government Australian Antarctic Data Centre
- -Museum and Art Gallery of the Northern Territory
- -Australian Government National Environmental Science Program
- -Australian Institute of Marine Science
- -Reef Life Survey Australia
- -American Museum of Natural History
- -Queen Victoria Museum and Art Gallery, Inveresk, Tasmania
- -Tasmanian Museum and Art Gallery, Hobart, Tasmania
- -Other groups and individuals

The Department is extremely grateful to the many organisations and individuals who provided expert advice and information on numerous draft distributions.

Please feel free to provide feedback via the Contact Us page.



NatureMap Species Report

Created By Guest user on 16/01/2017

Kingdom Plantae

Current Names Only Yes

Core Datasets Only Yes

Species Group Vascular Plants

Method 'By Circle'

Centre 116° 14' 14" E,33° 21' 25" S

Buffer 20km

Group By Family

Family	Species	Records
Amaranthaceae	4	;
Anarthriaceae	1	
Apiaceae	11	34
Apocynaceae	1	
Araliaceae	3	12
Asparagaceae	32	7:
Asteraceae	42	9:
Campanulaceae	9	12
Caprifoliaceae Casuarinaceae	3 4	
Casuarriaceae Celastraceae	3	-
Centrolepidaceae	4	-
Colchicaceae	2	
Crassulaceae	2	
Cupressaceae	1	
Cyperaceae	23	50
Dasypogonaceae	2	:
Dennstaedtiaceae	1	;
Dilleniaceae	21	90
Droseraceae	12	2
Elaeocarpaceae	5	24
Ericaceae	25	9:
Euphorbiaceae	5	10
Fabaceae	89	329
Gentianaceae	1	
Geraniaceae	3	;
Goodeniaceae	18	59
Haemodoraceae	16	48
Haloragaceae	10	19
Hemerocallidaceae	9	19
Hydrocharitaceae	1	
Hypericaceae Iridaceae	1 8	10
Juncaceae	8	
Juncaginaceae	2	14
Lamiaceae	7	20
Lauraceae	3	2.
Lentibulariaceae	1	
Loganiaceae	4	1.
Loranthaceae	1	
Lythraceae	1	
Malvaceae	6	20
Marsileaceae	1	
Menyanthaceae	2	4
Myrtaceae	61	160
Olacaceae	1	;
Onagraceae	3	;
Orchidaceae	52	123
Orobanchaceae	3	;
Oxalidaceae	1	
Phyllanthaceae	3	1:
Phytolaccaceae	1	
Pittosporaceae	4	1:
Plantaginaceae	2	;
Poaceae	25	3
Polygalaceae	4	
Polygonaceae	3	
Portulacaceae	_1	
Proteaceae	57	22
Pteridaceae	1	
Ranunculaceae	1	2
Restionaceae	15	3
Rhamnaceae Rosaceae	5 3	1
Rosaceae Rubiaceae	5 5	1
Rutaceae	16	4
Ruiaceae Santalaceae	10	4.
Saninalaceae Sapindaceae	1	
Stylidiaceae	27	5
Thymelaeaceae	5	1
Typhaceae	1	
Violaceae	2	:
Xanthorrhoeaceae	3	1





TOTAL 716 1955







Name ID Species Name Naturalised Conservation Code ¹Endemic To Query Amaranthaceae 2648 Alternanthera denticulata (Lesser Joyweed) 1. 2. 2652 Alternanthera nodiflora (Common Joyweed) 3. 41506 Ptilotus gaudichaudii subsp. gaudichaudii 2742 Ptilotus manglesii (Pom Poms, Mulamula) Anarthriaceae 18049 Lyginia imberbis 5. **Apiaceae** 6. 6203 Actinotus glomeratus 12040 Apium prostratum var. prostratum (Sea Celery) 7. 8. 6218 Daucus glochidiatus (Australian Carrot) 9. 41803 Eryngium sp. Ferox (G.J. Keighery 16034) 10. 6222 Homalosciadium homalocarpum 11. 6246 Pentapeltis silvatica (Southern Pentapeltis) 6283 Xanthosia atkinsoniana 12. 6284 Xanthosia candida 13. 6285 Xanthosia ciliata 14. 15. 6289 Xanthosia huegelii 16. 6293 Xanthosia singuliflora **Apocynaceae** 6587 Gomphocarpus fruticosus (Narrowleaf Cottonbush) 17. **Araliaceae** 18. 6223 Hydrocotyle alata 6226 Hydrocotyle callicarpa (Small Pennywort) 19. 6280 Trachymene pilosa (Native Parsnip) 20 Asparagaceae 1280 Chamaescilla corymbosa (Blue Squill) 21. 22. 11299 Chamaescilla corymbosa var. corymbosa 1304 Laxmannia minor 23. 24. 11911 Laxmannia ramosa subsp. ramosa 25. 1308 Laxmannia sessiliflora (Nodding Lily) 11464 Laxmannia sessiliflora subsp. australis 26. 27. 1309 Laxmannia squarrosa 28. 1223 Lomandra caespitosa (Tufted Mat Rush) 29. 1225 Lomandra drummondii 30 1229 Lomandra integra 31. 1232 Lomandra micrantha (Small-flower Mat-rush) 32 14542 Lomandra micrantha subsp. micrantha 33. 1234 Lomandra nigricans 34. 1236 Lomandra odora (Tiered Matrush) 35. 1239 Lomandra preissii 1240 Lomandra purpurea (Purple Mat Rush) 37 1243 Lomandra sericea (Silky Mat Rush) 1244 Lomandra sonderi 39. Lomandra sp. 1245 Lomandra spartea 40. 41. 1246 Lomandra suaveolens 33298 Lomandra whicherensis РЗ 42. 43. 1312 Sowerbaea laxiflora (Purple Tassels) 1328 Thysanotus dichotomus (Branching Fringe Lily) 44. 45. 1338 Thysanotus manglesianus (Fringed Lily) 46 1339 Thysanotus multiflorus (Many-flowered Fringe Lily) 47. 1343 Thysanotus patersonii 48 Thysanotus sp 1351 Thysanotus sparteus 49. 50. 1354 Thysanotus tenellus 51. 1357 Thysanotus thyrsoideus 52. 35519 Thysanotus unicupensis РЗ Asteraceae 53. 8616 Angianthus platycephalus 7838 Arctotheca calendula (Cape Weed, African Marigold) 54 ٧ 55. 7856 Blennospora drummondii 56 7878 Brachyscome iberidifolia 57. 7918 Centipeda cunninghamii (Common Sneezewood, Gukwonderuk, Old Man Weed)







	Name ID	Species Name	Naturalised	Conservation Code	¹ Endemic To Quer Area
58.	7939	Conyza bonariensis (Flaxleaf Fleabane)	Υ		
59.	7945	Cotula coronopifolia (Waterbuttons)	Υ		
60.		Cotula cotuloides (Smooth Cotula)			
61.		Craspedia variabilis			
62.		Dittrichia graveolens (Stinkwort)	Υ		
63.	20247	Gamochaeta calviceps	Υ		
64.	29594	Helichrysum luteoalbum (Jersey Cudweed)			
65.	12741	Hyalosperma cotula			
66.	12742	Hyalosperma demissum			
67.	8086	Hypochaeris glabra (Smooth Catsear)	Υ		
68.	18585	Lagenophora huegelii			
69.	8099	Leontodon saxatilis (Hairy Hawkbit)	Υ		
70.	8106	Millotia tenuifolia (Soft Millotia)			
71.	14344	Millotia tenuifolia var. tenuifolia (Soft Millotia)			
72.	8127	Olearia axillaris (Coastal Daisybush)			
73.	8131	Olearia ciliata (Fringed Daisy Bush)			
74.	8143	Olearia paucidentata (Autumn Scrub Daisy)			
75.	42260	Pithocarpa ramosa			
76.	8175	Podolepis gracilis (Slender Podolepis)			
77.	8182	Podotheca angustifolia (Sticky Longheads)			
78.	8195	Quinetia urvillei			
79.	13300	Rhodanthe citrina			
80.	13312	Rhodanthe pyrethrum			
81.	8203	Senecio diaschides			
82.	8212	Senecio leucoglossus		P4	
83.	20663	Senecio multicaulis subsp. multicaulis			
84.	8224	Siloxerus filifolius			
85.	8225	Siloxerus humifusus (Procumbent Siloxerus)			
86.		Soliva sessilis (Jo-jo, Onehunga Weed)	Υ		
87.		Sonchus asper (Rough Sowthistle)	Y		
88.		Sonchus oleraceus (Common Sowthistle)	Y		
89.		Tolpis barbata (Yellow Hawkweed)	Y		
90.		Trichocline spathulata (Native Gerbera)			
91.		Ursinia anthemoides subsp. anthemoides	Υ		
92.		Vellereophyton dealbatum (White Cudweed)	Y		
93.		Waitzia suaveolens var. suaveolens	·		
94.		Xerochrysum macranthum			
94.	44001	Actocity sum macranulum			
Campanula	ceae				
95.	37500	Grammatotheca bergiana var. bergiana	Υ		
96.	7396	Isotoma hypocrateriformis (Woodbridge Poison)			
97.	9289	Lobelia anceps (Angled Lobelia)			
98.	7402	Lobelia gibbosa (Tall Lobelia)			
99.	7406	Lobelia rhombifolia (Tufted Lobelia)			
100.	37440	Monopsis debilis var. depressa	Υ		
101.	7388	Wahlenbergia multicaulis			
102.	7389	Wahlenbergia preissii			
103.		Wahlenbergia sp.			
Considering					
Caprifoliace		Contractive manager in hom			
104.		Centranthus macrosiphon	Y		
105.		Centranthus ruber subsp. ruber	Y		
106.	7365	Lonicera japonica (Japanese Honeysuckle)	Υ		
Casuarinac	eae				
107.		Allocasuarina fraseriana (Sheoak, Kondil)			
108.		Allocasuarina humilis (Dwarf Sheoak)			
109.		Allocasuarina thuyoides (Horned Sheoak)			
110.		Casuarina equisetifolia	Υ		
		·			
Celastracea					
111.		Stackhousia huegelii			
112.		Stackhousia pubescens (Downy Stackhousia)			
113.	4737	Tripterococcus brunonis (Winged Stackhousia)			
Centrolepid	daceae				
114.		Aphelia cyperoides			
115.		Aphelia sp. Albany (B.G. Briggs 596)			
116.		Centrolepis aristata (Pointed Centrolepis)			
117.		Centrolepis pilosa			
Colchicace	ae				
118.	12770	Burchardia congesta			

Department of Parks and Wildlife





	Name ID	Species Name	Naturalised	Conservation Code	¹ Endemic To Query
119.	1402	Wurmbea sinora			
Crassulace	ae				
120.	3138	Crassula decumbens (Rufous Stonecrop)			
121.	3142	Crassula natans	Υ		
Cupressace	eae				
122.		Hesperocyparis Iusitanica	Υ		
Cyperaceae	۵.				
123.		Carex appressa (Tall Sedge)			
124.		Cyathochaeta avenacea			
125.	771	Cyperus alterniflorus			
126.	783	Cyperus congestus (Dense Flat-sedge)	Υ		
127.	900	Gahnia aristata			
128.		Gahnia decomposita			
129.		Isolepis cernua var. setiformis			
130.		Isolepis cyperoides	V		
131. 132.		Isolepis hystrix Isolepis marginata (Coarse Club-rush)	Υ		
133.		Lepidosperma leptostachyum			
134.		Lepidosperma persecans			
135.	555	Lepidosperma sp.			
136.	29150	Lepidosperma sp. Margaret River (B.J. Lepschi 1841)			
137.		Lepidosperma squamatum			
138.	948	Lepidosperma tetraquetrum			
139.		Mesomelaena graciliceps			
140.		Mesomelaena tetragona (Semaphore Sedge)			
141.		Schoenus curvifolius			
142.		Schoenus natans (Floating Bog-rush)		P4	
143. 144.		Schoenus subbulbosus Tetraria octandra			
145.		Tetraria sp. Jarrah Forest (R. Davis 7391)			
_		Totalia opi danam rotod (ni zano 1861)			
Dasypogon					
146. 147.		Calectasia demarzii (Demarz's Tinsel Lily)			
147.	1210	Dasypogon bromeliifolius (Pineapple Bush)			
Dennstaedt 148.		Pteridium esculentum subsp. esculentum			
Dilleniacea	е				
149.		Hibbertia amplexicaulis			
150.		Hibbertia commutata			
151.		Hibbertia cunninghamii			
152. 153.		Hibbertia diamesogenos Hibbertia ferruginea			
154.		Hibbertia glomerata subsp. glomerata			
155.		Hibbertia hemignosta			
156.		Hibbertia hypericoides subsp. hypericoides			
157.		Hibbertia lasiopus (Large Hibbertia)			
158.		Hibbertia lineata			
159.	5150	Hibbertia nymphaea			
160.	5154	Hibbertia perfoliata			
161.		Hibbertia pulchra var. pulchra			
162.		Hibbertia quadricolor			
163.		Hibbertia racemosa (Stalked Guinea Flower)			
164.	5170	Hibbertia silvestris			
		Hibbertia en			
165.	18420	Hibbertia sp. Hibbertia sp. Kojopup (C.M. Lewis 288)			
165. 166.		Hibbertia sp. Kojonup (C.M. Lewis 288)			
165.	5172	•			
165. 166. 167.	5172 5173	Hibbertia sp. Kojonup (C.M. Lewis 288) Hibbertia stellaris (Orange Stars)			
165. 166. 167. 168. 169.	5172 5173 5176	Hibbertia sp. Kojonup (C.M. Lewis 288) Hibbertia stellaris (Orange Stars) Hibbertia subvaginata			
165. 166. 167. 168. 169. Droseracea	5172 5173 5176	Hibbertia sp. Kojonup (C.M. Lewis 288) Hibbertia stellaris (Orange Stars) Hibbertia subvaginata Hibbertia vaginata			
165. 166. 167. 168. 169. Droseracea 170.	5172 5173 5176 18	Hibbertia sp. Kojonup (C.M. Lewis 288) Hibbertia stellaris (Orange Stars) Hibbertia subvaginata Hibbertia vaginata Drosera erythrorhiza subsp. collina			
165. 166. 167. 168. 169. Droseracea	5172 5173 5176 18 13211 15453	Hibbertia sp. Kojonup (C.M. Lewis 288) Hibbertia stellaris (Orange Stars) Hibbertia subvaginata Hibbertia vaginata			
165. 166. 167. 168. 169. Droseracea 170. 171.	5172 5173 5176 1e 13211 15453 3098	Hibbertia sp. Kojonup (C.M. Lewis 288) Hibbertia stellaris (Orange Stars) Hibbertia subvaginata Hibbertia vaginata Drosera erythrorhiza subsp. collina Drosera gigantea subsp. gigantea			
165. 166. 167. 168. 169. Droseracea 170. 171. 172.	5172 5173 5176 1e 13211 15453 3098 3102	Hibbertia sp. Kojonup (C.M. Lewis 288) Hibbertia stellaris (Orange Stars) Hibbertia subvaginata Hibbertia vaginata Drosera erythrorhiza subsp. collina Drosera gigantea subsp. gigantea Drosera glanduligera (Pimpernel Sundew)			
165. 166. 167. 168. 169. Droseracea 170. 171. 172. 173.	5172 5173 5176 1e 13211 15453 3098 3102 3106	Hibbertia sp. Kojonup (C.M. Lewis 288) Hibbertia stellaris (Orange Stars) Hibbertia subvaginata Hibbertia vaginata Drosera erythrorhiza subsp. collina Drosera gigantea subsp. gigantea Drosera glanduligera (Pimpernel Sundew) Drosera huegelii (Bold Sundew)			
165. 166. 167. 168. 169. Droseracea 170. 171. 172. 173. 174.	5172 5173 5176 18 13211 15453 3098 3102 3106 13209	Hibbertia sp. Kojonup (C.M. Lewis 288) Hibbertia stellaris (Orange Stars) Hibbertia subvaginata Hibbertia vaginata Drosera erythrorhiza subsp. collina Drosera gigantea subsp. gigantea Drosera glanduligera (Pimpernel Sundew) Drosera huegelii (Bold Sundew) Drosera macrantha (Bridal Rainbow)			
165. 166. 167. 168. 169. Droseracea 170. 171. 172. 173. 174. 175.	5172 5173 5176 18211 15453 3098 3102 3106 13209 3109 11853	Hibbertia sp. Kojonup (C.M. Lewis 288) Hibbertia stellaris (Orange Stars) Hibbertia subvaginata Hibbertia vaginata Drosera erythrorhiza subsp. collina Drosera gigantea subsp. gigantea Drosera glanduligera (Pimpernel Sundew) Drosera huegelii (Bold Sundew) Drosera macrantha (Bridal Rainbow) Drosera marchantii subsp. marchantii			







	Name ID	Species Name	Naturalised	Conservation Code	¹ Endemic To Query Area
179.	3118	Drosera pallida (Pale Rainbow)			
180.	3124	Drosera pulchella (Pretty Sundew)			
181.	8911	Drosera rosulata			
Elaeocarpa	aceae				
182.	4524	Platytheca galioides			
183.		Tetratheca hirsuta (Black Eyed Susan)			
184.		Tetratheca parvifolia		P3	
185.		Tetratheca virgata			
186.	4548	Tremandra stelligera			
Ericaceae					
187.		Andersonia caerulea (Foxtails)			
188.		Andersonia involucrata			
189.		Astroloma ciliatum (Candle Cranberry)			
190. 191.		Astroloma drummondii Astroloma pollidum (Kiek Rush)			
191.		Astroloma pallidum (Kick Bush) Conostephium minus (Pink-tipped Pearl flower)			
193.		Conostephium pendulum (Pearl Flower)			
194.		Leucopogon australis (Spiked Beard-heath)			
195.		Leucopogon capitellatus			
196.		Leucopogon conostephioides			
197.	41160	Leucopogon extremus		P2	
198.	6396	Leucopogon glabellus			
199.	6416	Leucopogon nutans (Drooping Leucopogon)			
200.	6425	Leucopogon oxycedrus			
201.		Leucopogon pendulus			
202.		Leucopogon propinquus			
203.		Leucopogon pulchellus (Beard-heath)			
204. 205.		Leucopogon reflexus (Heart-leaf Beard-heath)			
205.		Leucopogon strictus			
207.		Leucopogon verticillatus (Tassel Flower)			
208.		Lysinema pentapetalum			
209.		Sphenotoma capitata			
210.		Sphenotoma gracilis (Swamp Paper-heath)			
211.	6476	Styphelia tenuiflora (Common Pinheath)			
Euphorbia	cese				
212.		Amperea simulans			
213.		Calycopeplus oligandrus			
214.		Euphorbia dendroides	Υ		
215.	4666	Monotaxis occidentalis			
216.	4716	Stachystemon vermicularis			
Fabaceae					
217.	15466	Acacia applanata			
218.		Acacia browniana var. endlicheri			
219.	3254	Acacia celastrifolia (Glowing Wattle)			
220.	3307	Acacia divergens			
221.	11303	Acacia drummondii subsp. candolleana			
222.	18287	Acacia elata	Υ		
223.	3331	Acacia extensa (Wiry Wattle)			
224.		Acacia huegelii			
225.		Acacia incurva			
226.		Acacia insolita subsp. insolita			
227.		Acacia lateriticola			
228. 229.		Acacia luteola Acacia nervosa (Rib Wattle)			
230.		Acacia obovata			
231.		Acacia obovala Acacia podalyriifolia	Υ		
232.		Acacia preissiana	•		
233.		Acacia pulchella (Prickly Moses)			
234.		Acacia pulchella var. glaberrima			
235.	15483	Acacia pulchella var. pulchella			
236.	3527	Acacia saligna (Orange Wattle, Kudjong)			
237.		Acacia saligna subsp. pruinescens			
238.		Acacia semitrullata		P4	
239.		Acacia squamata			
240.		Acacia stenoptera (Narrow Winged Wattle)			
241.		Acacia tetragonocarpa			
242.	3591	Acacia urophylla			
				-	







	Name ID	Species Name	Naturalised	Conservation Code	¹ Endemic To Query Area
243.	3593	Acacia varia			
244.		Acacia willdenowiana (Grass Wattle)			
245. 246.		Aotus cordifolia Aotus gracillima			
240.		Aotus gracillima Aotus sp. Diffusa (W.E. Blackall & C.A. Gardner 1739)			
248.		Bossiaea aquifolium subsp. aquifolium			
249.		Bossiaea eriocarpa (Common Brown Pea)			
250.	3713	Bossiaea linophylla			
251.		Bossiaea ornata (Broad Leaved Brown Pea)			
252.		Bossiaea praetermissa			
253. 254.		Bossiaea rufa Chamacautinua palmanaia (Tagacasta)	V		
255.		Chamaecytisus palmensis (Tagasaste) Chorizema aciculare subsp. laxum	Y		
256.		Chorizema cordatum			
257.	3753	Chorizema dicksonii (Yellow-eyed Flame Pea)			
258.	3761	Chorizema rhombeum			
259.	3799	Daviesia cordata (Bookleaf)			
260.		Daviesia costata			
261. 262.		Daviesia decurrens (Prickly Bitter-pea) Daviesia decurrens subsp. Hamata (M.D. Crisp 6610)			
263.		Daviesia uecunens subsp. namata (w.b. Crisp 6610) Daviesia horrida (Prickly Bitter-pea)			
264.		Daviesia incrassata			
265.		Daviesia incrassata subsp. incrassata			
266.	3819	Daviesia longifolia			
267.		Daviesia preissii			
268.		Euchilopsis linearis (Swamp Pea)			
269.		Eutaxia virgata Controllabi um conitat um			
270. 271.		Gastrolobium capitatum Gastrolobium ebracteolatum			
272.		Gompholobium burtonioides			
273.		Gompholobium capitatum			
274.	3950	Gompholobium knightianum			
275.	3951	Gompholobium marginatum			
276.		Gompholobium ovatum			
277. 278.		Gompholobium polymorphum Gompholobium preissii			
279.		Gompholobium scabrum			
280.		Gompholobium tomentosum (Hairy Yellow Pea)			
281.	3964	Hovea chorizemifolia (Holly-leaved Hovea)			
282.	3968	Hovea trisperma (Common Hovea)			
283.		Isotropis cuneifolia subsp. cuneifolia			
284.		Jacksonia capitata			
285. 286.		Jacksonia condensata Jacksonia furcellata (Grey Stinkwood)			
287.		Jacksonia horrida			
288.		Jacksonia velveta		Т	
289.	4036	Kennedia carinata			
290.	4037	Kennedia coccinea (Coral Vine)			
291.		Kennedia prostrata (Scarlet Runner)			
292.		Labichea punctata (Lance-leaved Cassia)			
293. 294.		Lotus angustissimus (Narrowleaf Trefoil) Lotus subbiflorus	Y Y		
294. 295.		Mirbelia dilatata (Holly-leaved Mirbelia)	ī		
296.		Phyllota gracilis			
297.		Pultenaea ochreata			
298.		Pultenaea skinneri (Skinner's Pea)		P4	
299.		Pultenaea verruculosa			
300.		Sphaerolobium benetectum Sphaerolobium drummondii		P2	
301. 302.		Sphaerolobium drummondii Sphaerolobium medium			
303.		Trifolium dubium (Suckling Clover)	Υ		
304.		Trifolium striatum (Knotted Clover)	Y		
305.	4313	Trifolium subterraneum (Subterranean Clover)	Υ		
Gentianacea	е				
306.	6539	Centaurium erythraea (Common Centaury)	Υ		
Geraniaceae					
307.	4332	Erodium botrys (Long Storksbill)	Υ		
308.		Geranium retrorsum			
309.	4346	Pelargonium littorale			
				60 A 600 A	







Conservation Code ¹Endemic To Query Area Name ID Species Name Naturalised Goodeniaceae 7420 Dampiera alata (Winged-stem Dampiera) 310. 311. 7444 Dampiera hederacea (Karri Dampiera) 312. 7454 Dampiera linearis (Common Dampiera) 313. 7462 Dampiera pedunculata 314. 7484 Dampiera trigona (Angled-stem Dampiera) 315. 29362 Goodenia coerulea 316. 7505 Goodenia eatoniana 317. 7538 Goodenia pulchella 318. 19286 Goodenia pulchella subsp. Coastal Plain A (M. Hislop 634) 319. 13165 Goodenia pusilla 320 7568 Lechenaultia biloba (Blue Leschenaultia) 7572 Lechenaultia expansa 321. 322 7574 Lechenaultia floribunda (Free-flowering Leschenaultia) 323. 7602 Scaevola calliptera 7613 Scaevola glandulifera (Viscid Hand-flower) 324 7619 Scaevola lanceolata (Long-leaved Scaevola) 325 7646 Scaevola striata (Royal Robe) 326 327. 7665 Velleia trinervis Haemodoraceae 1406 Anigozanthos bicolor (Little Kangaroo Paw) 328 329. 11931 Anigozanthos bicolor subsp. decrescens 330 1407 Anigozanthos flavidus (Tall Kangaroo Paw) 331. 11261 Anigozanthos manglesii subsp. manglesii 332. 1418 Conostylis aculeata (Prickly Conostylis) 11826 Conostylis aculeata subsp. aculeata 333. 334. 1438 Conostylis laxiflora 1447 Conostylis pusilla 335. 336 1453 Conostylis serrulata 11597 Conostylis setigera subsp. setigera 337. 338. 1468 Haemodorum laxum 339. 1472 Haemodorum simplex 340. 1475 Haemodorum spicatum (Mardia) 341. 1478 Phlebocarya ciliata 342. 1483 Tribonanthes longipetala 343. 1485 Tribonanthes violacea Haloragaceae 344. 33620 Glischrocaryon angustifolium 345. 6143 Glischrocaryon aureum (Common Popflower) 346 6149 Gonocarpus cordiger 347. 6150 Gonocarpus diffusus РЗ 348. 33638 Meionectes tenuifolia 349. 6189 Myriophyllum crispatum 350. 6195 Myriophyllum limnophilum 351. 6199 Myriophyllum tillaeoides 352. 34964 Trihaloragis hexandra subsp. hexandra 353. 35016 Trihaloragis hexandra subsp. integrifolia Hemerocallidaceae 354. 23474 Agrostocrinum hirsutum 355. 1276 Caesia micrantha (Pale Grass Lily) 356 1277 Caesia occidentalis 357. 1259 Dianella revoluta (Blueberry Lily) 358. 11636 Dianella revoluta var. divaricata 359. 1295 Johnsonia acaulis 360. 1297 Johnsonia lupulina (Hooded Lily) 361. 1361 Tricoryne elatior (Yellow Autumn Lily) 362. 1362 Tricoryne humilis Hydrocharitaceae 168 Ottelia ovalifolia (Swamp Lily) 363. Hypericaceae 364. 5182 Hypericum perforatum (St John's Wort) Iridaceae 365. 1534 Ixia polystachya (Variable Ixia) 366 1542 Patersonia babianoides 367. 1549 Patersonia maxwellii 368 1550 Patersonia occidentalis (Purple Flag, Koma) 369. 30472 Patersonia occidentalis var. occidentalis

NatureMap is a collaborative project of the Department of Parks and Wildlife and the Western Australian Museum.







	Name ID	Species Name	Naturalised	Conservation Code	¹ Endemic To Query Area
370.	1551	Patersonia pygmaea (Pygmy Patersonia)			
371.		Patersonia umbrosa (Yellow Flags)			
372.	11550	Patersonia umbrosa var. xanthina (Yellow Flags)			
Juncaceae					
373.	1178	Juncus bufonius (Toad Rush)	Υ		
374.	1180	Juncus capitatus (Capitate Rush)	Υ		
375.	14631	Juncus meianthus		P2	
376.	1186	Juncus microcephalus	Υ		
377.	1188	Juncus pallidus (Pale Rush)			
378.	1190	Juncus planifolius (Broadleaf Rush)			
379.		Juncus usitatus (Common Rush)	Υ		
380.	1198	Luzula meridionalis (Field Woodrush)			
Juncaginace	ae				
381.		Cycnogeton lineare			
382.	147	Triglochin mucronata			
Lamiaceae					
383.	6020	Hamiandra nungana (Snakahuah)			
		Hemiandra pungens (Snakebush)			
384. 385.		Hemigenia incana (Silky Hemigenia) Hemigenia pritzelii			
385. 386.		Hemigenia rigida		P1	
387.		Lachnostachys albicans		PI	
388.		Lachnostachys verbascifolia var. verbascifolia			
389.		Mentha pulegium (Pennyroyal)	Υ		
000.	0000	Monard paragram (Formyroyar)			
Lauraceae					
390.	2952	Cassytha glabella (Tangled Dodder Laurel)			
391.		Cassytha racemosa (Dodder Laurel)			
392.	11799	Cassytha racemosa forma racemosa			
Lentibulariac	eae				
393.		Utricularia inaequalis			
Lamaniaaaaa					
Loganiaceae		Lamania and deada		D 0	
394.		Logania sylvicola Orienthere corpulifelia cuben, anguetifelia		P2	
395. 396.		Orienthera serpyllifolia subsp. angustifolia			
397.		Orianthera serpyllifolia subsp. serpyllifolia Phyllangium paradoxum			
391.	10177	r nyilangium paradoxum			
Loranthaceae	9				
398.	2401	Nuytsia floribunda (Christmas Tree, Mudja)			
Lythraceae					
399.	5281	Lythrum hyssopifolia (Lesser Loosestrife)	Υ		
M-1					
Maivaceae					
400.		Lasiopetalum cardiophyllum		P4	
401.		Thomasia grandiflora (Large Flowered Thomasia)			
402.		Thomasia macrocalyx Thomasia nausiflara (Fau Flauera d Thomasia)			
403.		Thomasia pauciflora (Few Flowered Thomasia)			
404.		Thomasia rhynchocarpa Thomasia sp. Rig Brook (M. Koch 2272)			
405.	17391	Thomasia sp. Big Brook (M. Koch 2373)			
Marsileaceae	•				
406.	77	Marsilea mutica			
Menyanthace	26				
407.		Liparophyllum capitatum			
408.		Ornduffia albiflora			
-100.	50177	omatina dismora			
Myrtaceae					
409.		Astartea scoparia			
410.		Babingtonia camphorosmae (Camphor Myrtle)			
411.		Callistemon glaucus			
412.		Callistemon phoeniceus (Lesser Bottlebrush, Dubarda)			
413.		Calothamnus graniticus subsp. leptophyllus		P4	
414.		Calothamnus lateralis			
415.		Calothamnus lehmannii			
416.		Calothamnus planifolius var. pallidifolius			
417.		Calothamnus rupestris (Mouse Ears)			
418.		Calytrix flavescens (Summer Starflower)			
419.		Calytrix leschenaultii		D 0	
420. 421.		Calytrix pulchella Calytrix pp. Wheathelt (R. Davis 4544)		P3	
4 ∠1.	19690	Calytrix sp. Wheatbelt (R. Davis 4544)		_	
				E SAN	







ı	Name ID	Species Name Natura	alised C	Conservation Code	¹ Endemic To Query Area
422.	5482	Calytrix tenuiramea			
423.		Calytrix tetragona (Common Fringe-myrtle)			
424.	17104	Corymbia calophylla (Marri)			
425.	5508	Darwinia citriodora (Lemon-scented Darwinia)			
426.	5519	Darwinia oederoides			
427.	14104	Eremaea pauciflora var. pauciflora			
428.	45243	Ericomyrtus parviflora			
429.	13534	Eucalyptus aspersa			
430.	5628	Eucalyptus drummondii (Drummond's Gum)			
431.	13547	Eucalyptus marginata subsp. marginata (Jarrah)			
432.	5709	Eucalyptus megacarpa (Bullich, Pulidj)			
433.		Eucalyptus patens (Swan River Blackbutt, Dwuda)			
434.		Eucalyptus rudis (Flooded Gum, Kulurda)			
435.		Eucalyptus rudis subsp. cratyantha		P4	
436.		Eucalyptus rudis subsp. rudis			
437.		Homalospermum firmum			
438.		Hypocalymma angustifolium (White Myrtle, Kudjid)			
439.		Hypocalymma cordifolium Kurzes existelia (Seconded Pandil)			
440. 441.		Kunzea ericifolia (Spearwood, Pondil) Kunzea glabrescens (Spearwood)			
442.		Kunzea micrantha			
443.		Kunzea recurva			
444.		Leptospermum erubescens (Roadside Teatree)			
445.		Melaleuca acutifolia			
446.		Melaleuca cuticularis (Saltwater Paperbark)			
447.		Melaleuca incana (Grey Honeymyrtle)			
448.		Melaleuca incana subsp. incana			
449.		Melaleuca lateritia (Robin Redbreast Bush)			
450.		Melaleuca pauciflora			
451.		Melaleuca preissiana (Moonah)			
452.		Melaleuca rhaphiophylla (Swamp Paperbark)			
453.		Melaleuca spathulata			
454.	5975	Melaleuca subtrigona			
455.	5983	Melaleuca trichophylla			
456.	5987	Melaleuca viminea (Mohan)			
457.	13280	Melaleuca viminea subsp. viminea			
458.	16477	Pericalymma ellipticum var. ellipticum			
459.	16478	Pericalymma ellipticum var. floridum			
460.	15501	Pericalymma spongiocaule			
461.	6022	Rinzia fumana			
462.	20135	Taxandria linearifolia			
463.	29720	Tetrapora glomerata			
464.		Verticordia attenuata		P3	
465.	12411	Verticordia densiflora var. cespitosa			
466.	15432	Verticordia densiflora var. densiflora			
467.		Verticordia lindleyi subsp. purpurea			
468.		Verticordia multiflora subsp. multiflora			
469.	12449	Verticordia plumosa var. brachyphylla			
Olacaceae					
470.	2365	Olax benthamiana			
Oncaracca					
Onagraceae	11750	Epilobium billardiereanum subsp. cinereum (Variable Willow Herb)			
471. 472.		· · · · · · · · · · · · · · · · · · ·			
472. 473.		Epilobium hirtigerum (Hairy Willow Herb) Oenothera stricta subsp. stricta Y	,		
475.	14232	Obriotitora stituta subsp. stituta			
Orchidaceae					
474.	15332	Caladenia attingens subsp. attingens			
475.	15336	Caladenia bryceana subsp. bryceana		T	
476.	1580	Caladenia cairnsiana (Zebra Orchid)			
477.		Caladenia discoidea (Dancing Orchid)			
478.		Caladenia flava subsp. flava			
479.		Caladenia flava subsp. sylvestris			
480.		Caladenia leucochila		Т	
481.		Caladenia longiclavata (Clubbed Spider Orchid)			
482.		Caladenia macrostylis (Leaping Spider Orchid)			
483.		Caladenia marginata (White Fairy Orchid)			
484.		Caladenia nana subsp. nana			
485.		Caladenia pectinata (King Spider Orchid)			
486.		Caladenia reptans (Little Pink Fairy Orchid)			
487.	10377	Caladenia reptans subsp. reptans			
		NatureMap is a collaborative project of the Department of Parks and Wildlife and the Western Austra	alian Museum	Department Parks and V	OT Vildlife
					- Contraction



481. Carabono sg.		Name ID	Species Name	Naturalised	Conservation Code	¹ Endemic To Query
491. 44.00 Carbotion survivorship 491. 1916 Option/syll hauppell 492. 1916 Option/syll hauppell 493. 1986 Option/syll hauppell 494. 1986 Option Statement 495. 1946 Option Statement 496. 1971 Option carriers (filed Ortho) 497. 1955 Option Statement 498. 1971 Option carriers (filed Ortho) 498. 1971 Option carriers (filed Ortho) 499. 1971 Option carriers (filed Ortho) 490. 1971 Option carriers (filed Ortho) 490. 1971 Option carriers (filed Ortho) 491. 1955 Option carriers (filed Ortho) 491. 1955 Option carriers (filed Ortho) 491. 1965 Option carriers (filed Ortho) 492. 1967 Option carriers (filed Ortho) 493. 1967 Option carriers (filed Ortho) 494. 1967 Option carriers (filed Ortho) 495. 1967 Option carriers (filed Ortho) 495. 1967 Option carriers (filed Ortho) 496. 1967 Option carriers (filed Ortho) 497. 1968 Option carriers (filed Ortho) 598. 1967 Option carriers (filed Ortho) 599. 1967 Option carriers (filed Ortho) 591. 1967 Option carriers (filed Ortho) 591. 1967 Option carriers (filed Ortho) 591. 1968 Option carriers (filed Ortho) 591. 1969 Option carriers (filed Ortho) 591. 1969 Option carriers (filed Ortho) 591. 1969 Option carriers (filed Ortho) 592. 1970 Option carriers (filed Ortho) 593. 1967 Option carriers (filed Ortho) 594. 1967 Option carriers (filed Ortho) 595. 1970 Option carriers (filed Ortho) 597. 1969 Option carriers (filed Ortho) 598. 1969 Option carriers (filed Ortho) 599. 1960 Option carriers (filed Ortho) 590. 1960 Option carriers (filed Ortho) 590. 1960 Option carriers (filed Ortho) 591. 1960 Option carriers (filed Ortho) 591. 1960 Option carriers (filed Ortho) 591. 1960 Option carriers (filed Ortho)	488.		Caladenia sp.			
491		15380	·			
491. 15104 Oyarcinic language 492. 10304 Oyarcinic Pulsage 493. 10304 Oyarcinic Pulsage 493. 10304 Oyarcinic Pulsage 493. 10305 Oyarcinic Pulsage 493. 1243 Olutic Contentes (Per Orchit) 497. 1555 Olutic Contentes (Per Orchit) 498. 11015 Olutic Contentes (Per Orchit) 498. 11015 Olutic Contentes (Per Orchit) 499. 11015 Olutic Contentes (Per Orchit) 590. 1511 Olutic Contentes (Per Orchit) 590. 1512 Olutic Contentes (Per Orchit) 590. 1512 Olutic Contentes (Per Orchit) 590. 1515 Olutic Contentes anders (Per Orchit) 590. 1516 Olutic Contentes anders (Per Orchit) 590. 1517 Olutic Contentes anders (Per Orchit)	490.	44899	Caladenia straminichila			
4403. 10916 Cymoropic hrugosile						
441.4. 1946.1 Dash Increasion						
446. 1954 Dies Dermits Australian Y						
496. 1934 Duris carriera (Eleo Ported)				~		
446. 10791 Dutin carrows (Rep Orthod)				T		
449.						
488. 1151 Disabase displaced Forument Forum Forum			·			
499.						
1950. 1943 Elymanthina brunonia (Purplic Framed Orichal) 1951. 1941 Elymanthina marginale (Pinke Inamed Orichal) 1952. 1941 Elechollus deliante audio, multifloria 1953. 1944 Elechollus deliante audio, multifloria 1955. 1944 Elechollus deliante audio, multifloria 1955. 1945 Elechollus deliante audio, multifloria 1955.						
	500.	1643	Elythranthera brunonis (Purple Enamel Orchid)			
591.	501.	1644	Elythranthera emarginata (Pink Enamel Orchid)			
	502.	15412	Eriochilus dilatatus subsp. multiflorus			
505. 15-11 Encohalar acaber subays, acaber 15-12 Encohalar (Paire Ortchio) 15-12 Explorement menural (Paire Ortchio) 15-13 Explorement menural (Paire Beak Orthio) 15-13 Explorement menural (Paire Beak Englandment Menur	503.	15413	Eriochilus dilatatus subsp. undulatus			
1905 1905 1905 1909	504.	1647	Eriochilus scaber (Pink Bunny Orchid)			
	505.	15415	Eriochilus scaber subsp. scaber			
			·			
1508. 1508. 1509						
511						
			·			
513. 18875 Parcestylis concaive 514. 1883 Parcestylis concaive 515. 1870 Parcestylis sp. Initiate River (G. Brockman GBB 340) 516. 18855 Parcestylis sp. Initiate Intel (G. J. Kegiper) 13426) 517. 18885 Parcestylis sp. Initiate Intel (G. J. Kegiper) 13426) 518. 1688 Parcestylis utrious (Bildro Chrid) 518. 1688 Parcestylis utrious (Blanded Greenhood) 518. 1688 Parcestylis utrious (Blanded Greenhood) 519. 1687 Parcestylis utrious (Blanded Greenhood) 520. 1701 Thelymitra amerinifera (Vanilia Orchid) 521. 1705 Thelymitra chrilia (Blou Lady Orchid) 522. 1708 Thelymitra utrious (Blou Lady Orchid) 523. 11143 Thelymitra utrious (Blou Lady Orchid) 524. 1718 Thelymitra vullagaris 525. 2073 Thelymitra vullagaris 526. 2073 Thelymitra vullagaris 527. 7089 Parentucellis visiosa (Sisky Bartsia) Y 528. 7090 Parentucellis visiosa (Sisky Bartsia) Y 529. 30375 Oxalis exilis 520. 4051 Poranthera nuicophyla (Small Poranthera) 520. 4051 Poranthera finationa (Subray Hairyass) Y 521. 4051 Amphiproma nuicophyla (Cup Speedwell) 522. 4051 Amphiproma nuicophyla (Cup Speedwell) 523. 4051 Amphiproma nuicophyla (Cup Speedwell) 524. 4051 Amphiproma nuicophyla (Cup Speedwell) 525. 4051 4051 4051 4051 4051 4051 4051 4051 4051 4						
516. 1805 Percosylis suriose (Bird Orchio)	514.	1693	Pterostylis recurva (Jug Orchid)			
	515.	19709	Pterostylis sp. Helena River (G. Brockman GBB 340)			
1818	516.	18655	Pterostylis sp. crinkled leaf (G.J. Keighery 13426)			
519. 16367 Pyrothis nigricans (Red beaks, Elephants ears)	517.	10998	Pterostylis turfosa (Bird Orchid)			
520. 170 Thelymitra antennifora (Vanilla Orchid) 521. 170 Thelymitra disclate Lady Orchid) 522. 1713 Thelymitra disclate Lady Orchid) 523. 11143 Thelymitra valicate (Custard Orchid) 525. 2073 Thelymitra valicate (Custard Orchid) 525. 2073 Thelymitra valicate (Custard Orchid) 526. 712 Orbancha minor (Lesser Broomrape) Y 527. 7089 Parentucellia Istifolia (Common Bartsia) Y 528. 7090 Parentucellia Istifolia (Common Bartsia) Y 529. 3037 Orabincha minor (Lesser Broomrape) Y 529. 3037 Orabincha eminor (Lesser Broomrape) Y 529. 3038 Parentucellia viscosa (Sticky Bartsia) Y 7000 Parent	518.	1698	Pterostylis vittata (Banded Greenhood)			
	519.	16367	Pyrorchis nigricans (Red beaks, Elephants ears)			
\$21.	520.	1701	Thelymitra antennifera (Vanilla Orchid)			
522						
523. 11143 Thelymitra qriminee 524. 1718 Thelymitra villasia (Custard Orchid) 525. 20731 Theymitra villasia (Custard Orchid) 526. 7122 Orobancha eminor (Lesser Broomrape) Y 527. 7089 Parentucella viscosa (Sticky Bartsia) Y 528. 7090 Parentucella viscosa (Sticky Bartsia) Y Coxalidaceae 529. 30375 Oxalis exilis ** Phyllanthaceae 530. 4675 Phyllanthus calycinus (False Boronia) ** 531. 4691 Poranthera microphylle (Small Poranthera) ** Phytolaccaceae 532. 4691 Poranthera microphylle (Small Poranthera) ** Phytolaccaceae 533. 2738 Billardiera fundomia (Red Ink Plant) ** 534. 3157 Billardiera fundomia (Red Ink Plant) ** 535. 25788 Billardiera fundomia (Australian Bluebell) ** 537. 3165 Billardiera (Marchia)						
1718 1718 1719						
525. 2073 1 Polymitra vulgaris Orobanchaceae 526. 7122 Orobanche minor (Lesset Broomrape) Y 527. 7089 Parentucellia latifolia (Common Bartsia) Y 528. 7090 Parentucellia viscosa (Sticky Bartsia) Y Oxallidaceae 529. 3037 Oxalis exilis ************************************			•			
Orobanchaceae 526. 7122 Orobanche minor (Lesser Broomrape) Y 527. 7089 Parentucellia latifolia (Common Bartsia) Y 528. 7079 Parentucellia viscosa (Sticky Bartsia) Y Coxalidaceae 529. 30375 Svalis exilis *** Phyllanthaceae 530. 4679 Phyllanthus calycinus (False Boronia) *** 531. 4690 Poranthera huegelii *** 532. 4691 Phyllanthaceae *** Phylolaccaecaeae *** *** Phylolaccaecaeae 533. 2793 Phylolacca cotandra (Red Ink Plant) Y Phylolaccaecaeaeaeaeaeaeaeaeaeaeaeaeaeaeaeaea						
526. 7122 Orobanche minor (Lesser Broomrape) Y 527. 7089 Parentucellia laifolia (Common Bartsia) Y 528. 7090 Parentucellia viscosa (Sticky Bartsia) Y Oxalidaceae 529. 30375 Oxalidia exilia *** Phyllanthaceae 530. 4675 Phyllanthus calycinus (False Boronia) *** 531. 4690 Poranthera huegelii *** 532. 4681 Poranthera huegelii *** 533. 2793 Phylolaccaceae *** *** Phytolaccaceae 533. 2793 Phylolacca octandra (Red Ink Plant) Y Phytolaccaceae 534. 3157 Billardiera fioribunda (White-flowered Billardiera) *** 535. 2578 Billardiera fuseri (Elegant Pronaya) *** 536. 2579 Billardiera fuseri (Elegant Pronaya) *** 537. 3165 Billardiera varifolia ***						







N	ame ID	Species Name	Naturalised	Conservation Code	¹ Endemic To Query Area
			Υ		
548.		Cortaderia selloana (Pampas Grass)	Υ		
549.		Holcus lanatus (Yorkshire Fog)	Υ		
550.		Hordeum leporinum (Barley Grass)	Υ		
551.		Lachnagrostis filiformis	.,		
552.		Lolium perenne (Perennial Ryegrass)	Y		
553.		Lolium rigidum (Wimmera Ryegrass)	Υ		
554.		Neurachne alopecuroidea (Foxtail Mulga Grass)			
555. 556.		Pentameris airoides subsp. airoides Phalaris minor (Lesser Canary Grass)	Y Y		
557.		Polypogon monspeliensis (Annual Beardgrass)	Y		
558.		Rostraria cristata	Y		
559.		Rytidosperma acerosum	'		
560.		Rytidosperma setaceum			
561.		Tetrarrhena laevis (Forrest Ricegrass)			
562.		Vulpia muralis	Υ		
563.	12052	Vulpia myuros forma megalura	Υ		
564.	33101	Vulpia myuros forma myuros	Υ		
Polygalacoao					
Polygalaceae	AFFO	Comesnarma calymena (Riua-spilo Millayort)			
565. 566.		Comesperma calymega (Blue-spike Milkwort) Comesperma ciliatum			
567.		Comesperma virgatum (Milkwort)			
568.		Comesperma volubile (Love Creeper)			
Polygonaceae					
569.		Persicaria prostrata			
570.		Rumex brownii (Swamp Dock)	Υ		
571.	2433	Rumex crispus (Curled Dock)	Υ		
Portulacaceae 572.		Calandrinia sp. Kenwick (G.J. Keighery 10905)			
Proteaceae					
573.	11336	Adenanthos cygnorum subsp. chamaephyton		P3	
574.		Adenanthos obovatus (Basket Flower)		10	
575.		Banksia attenuata (Slender Banksia, Piara)			
576.		Banksia bipinnatifida subsp. bipinnatifida			
577.	32616	Banksia dallanneyi subsp. sylvestris			
578.	32577	Banksia dallanneyi var. mellicula			
579.	1819	Banksia grandis (Bull Banksia, Pulgarla)			
580.	1822	Banksia ilicifolia (Holly-leaved Banksia)			
581.	1830	Banksia littoralis (Swamp Banksia, Pungura)			
582.	17108	Banksia meisneri subsp. meisneri			
583.	1848	Banksia seminuda (River Banksia)			
584.		Banksia sessilis var. sessilis			
585.		Banksia sphaerocarpa var. sphaerocarpa (Fox Banksia)			
586.		Banksia squarrosa subsp. squarrosa			
587.		Conospermum caeruleum subsp. spathulatum			
588.		Conospermum capitatum subsp. capitatum			
589. 500		Conospermum capitatum subsp. glabratum			
590.	16050				
501		Conospermum flexuosum subsp. laevigatum Gravillea hininnatifida subsp. hininnatifida			
591. 592	19628	Grevillea bipinnatifida subsp. bipinnatifida			
592.	19628 13085	Grevillea bipinnatifida subsp. bipinnatifida Grevillea centristigma			
592. 593.	19628 13085 2029	Grevillea bipinnatifida subsp. bipinnatifida Grevillea centristigma Grevillea leptobotrys			
592. 593. 594.	19628 13085 2029 13427	Grevillea bipinnatifida subsp. bipinnatifida Grevillea centristigma Grevillea leptobotrys Grevillea manglesioides subsp. manglesioides		P3	
592. 593.	19628 13085 2029 13427 14417	Grevillea bipinnatifida subsp. bipinnatifida Grevillea centristigma Grevillea leptobotrys		P3	
592. 593. 594. 595.	19628 13085 2029 13427 14417 2080	Grevillea bipinnatifida subsp. bipinnatifida Grevillea centristigma Grevillea leptobotrys Grevillea manglesioides subsp. manglesioides Grevillea prominens		P3 T	Y
592. 593. 594. 595. 596.	19628 13085 2029 13427 14417 2080 14418	Grevillea bipinnatifida subsp. bipinnatifida Grevillea centristigma Grevillea leptobotrys Grevillea manglesioides subsp. manglesioides Grevillea prominens Grevillea quercifolia (Oak-leaf Grevillea)			Y
592. 593. 594. 595. 596.	19628 13085 2029 13427 14417 2080 14418 2082	Grevillea bipinnatifida subsp. bipinnatifida Grevillea centristigma Grevillea leptobotrys Grevillea manglesioides subsp. manglesioides Grevillea prominens Grevillea quercifolia (Oak-leaf Grevillea) Grevillea rara		Т	Y
592. 593. 594. 595. 596. 597.	19628 13085 2029 13427 14417 2080 14418 2082 12824	Grevillea bipinnatifida subsp. bipinnatifida Grevillea centristigma Grevillea leptobotrys Grevillea manglesioides subsp. manglesioides Grevillea prominens Grevillea quercifolia (Oak-leaf Grevillea) Grevillea rara Grevillea ripicola (Collie Grevillea)		Т	Y
592. 593. 594. 595. 596. 597. 598.	19628 13085 2029 13427 14417 2080 14418 2082 12824 2137	Grevillea bipinnatifida subsp. bipinnatifida Grevillea centristigma Grevillea leptobotrys Grevillea manglesioides subsp. manglesioides Grevillea prominens Grevillea quercifolia (Oak-leaf Grevillea) Grevillea rara Grevillea ripicola (Collie Grevillea) Grevillea vestita subsp. vestita		Т	Y
592. 593. 594. 595. 596. 597. 598. 599.	19628 13085 2029 13427 14417 2080 14418 2082 12824 2137 2175	Grevillea bipinnatifida subsp. bipinnatifida Grevillea centristigma Grevillea leptobotrys Grevillea manglesioides subsp. manglesioides Grevillea prominens Grevillea quercifolia (Oak-leaf Grevillea) Grevillea rara Grevillea ripicola (Collie Grevillea) Grevillea vestita subsp. vestita Hakea ceratophylla (Horned Leaf Hakea)		Т	Y
592. 593. 594. 595. 596. 597. 598. 599. 600.	19628 13085 2029 13427 14417 2080 14418 2082 12824 2137 2175 2179	Grevillea bipinnatifida subsp. bipinnatifida Grevillea centristigma Grevillea leptobotrys Grevillea manglesioides subsp. manglesioides Grevillea prominens Grevillea quercifolia (Oak-leaf Grevillea) Grevillea rara Grevillea ripicola (Collie Grevillea) Grevillea vestita subsp. vestita Hakea ceratophylla (Horned Leaf Hakea) Hakea lissocarpha (Honey Bush)		Т	Y
592. 593. 594. 595. 596. 597. 598. 599. 600. 601.	19628 13085 2029 13427 14417 2080 14418 2082 12824 2137 2175 2179 2203	Grevillea bipinnatifida subsp. bipinnatifida Grevillea centristigma Grevillea leptobotrys Grevillea manglesioides subsp. manglesioides Grevillea prominens Grevillea quercifolia (Oak-leaf Grevillea) Grevillea rara Grevillea ripicola (Collie Grevillea) Grevillea vestita subsp. vestita Hakea ceratophylla (Horned Leaf Hakea) Hakea marginata		Т	Y
592. 593. 594. 595. 596. 597. 598. 599. 600. 601. 602. 603.	19628 13085 2029 13427 14417 2080 14418 2082 12824 2137 2175 2179 2203 2212	Grevillea bipinnatifida subsp. bipinnatifida Grevillea centristigma Grevillea leptobotrys Grevillea manglesioides subsp. manglesioides Grevillea prominens Grevillea quercifolia (Oak-leaf Grevillea) Grevillea rara Grevillea ripicola (Collie Grevillea) Grevillea vestita subsp. vestita Hakea ceratophylla (Horned Leaf Hakea) Hakea marginata Hakea ruscifolia (Candle Hakea)		Т	Y
592. 593. 594. 595. 596. 597. 598. 599. 600. 601. 602. 603. 604.	19628 13085 2029 13427 14417 2080 14418 2082 12824 2137 2175 2179 2203 2212 2214	Grevillea bipinnatifida subsp. bipinnatifida Grevillea centristigma Grevillea leptobotrys Grevillea manglesioides subsp. manglesioides Grevillea prominens Grevillea quercifolia (Oak-leaf Grevillea) Grevillea rara Grevillea ripicola (Collie Grevillea) Grevillea vestita subsp. vestita Hakea ceratophylla (Horned Leaf Hakea) Hakea marginata Hakea ruscifolia (Candle Hakea) Hakea sulcata (Furrowed Hakea)		Т	Y
592. 593. 594. 595. 596. 597. 598. 599. 600. 601. 602. 603. 604. 605.	19628 13085 2029 13427 14417 2080 14418 2082 12824 2137 2175 2179 2203 2212 2214 2215	Grevillea bipinnatifida subsp. bipinnatifida Grevillea centristigma Grevillea leptobotrys Grevillea manglesioides subsp. manglesioides Grevillea prominens Grevillea quercifolia (Oak-leaf Grevillea) Grevillea rara Grevillea ripicola (Collie Grevillea) Grevillea vestita subsp. vestita Hakea ceratophylla (Horned Leaf Hakea) Hakea marginata Hakea ruscifolia (Candle Hakea) Hakea sulcata (Furrowed Hakea) Hakea trifurcata (Two-leaf Hakea)		Т	Y
592. 593. 594. 595. 596. 597. 598. 599. 600. 601. 602. 603. 604. 605. 606. 607. 608.	19628 13085 2029 13427 14417 2080 14418 2082 12824 2137 2175 2203 2212 2214 2215 2216 8844	Grevillea bipinnatifida subsp. bipinnatifida Grevillea centristigma Grevillea leptobotrys Grevillea manglesioides subsp. manglesioides Grevillea prominens Grevillea quercifolia (Oak-leaf Grevillea) Grevillea rara Grevillea ripicola (Collie Grevillea) Grevillea ripicola (Collie Grevillea) Grevillea vestita subsp. vestita Hakea ceratophylla (Horned Leaf Hakea) Hakea lissocarpha (Honey Bush) Hakea marginata Hakea ruscifolia (Candle Hakea) Hakea sulcata (Furrowed Hakea) Hakea trifurcata (Two-leaf Hakea) Hakea undulata (Wavy-leaved Hakea) Hakea varia (Variable-leaved Hakea)		Т	Y
592. 593. 594. 595. 596. 597. 598. 599. 600. 601. 602. 603. 604. 605. 606.	19628 13085 2029 13427 14417 2080 14418 2082 12824 2137 2175 2203 2212 2214 2215 2216 8844 45553	Grevillea bipinnatifida subsp. bipinnatifida Grevillea centristigma Grevillea leptobotrys Grevillea manglesioides subsp. manglesioides Grevillea prominens Grevillea quercifolia (Oak-leaf Grevillea) Grevillea rara Grevillea ripicola (Collie Grevillea) Grevillea ripicola (Collie Grevillea) Grevillea vestita subsp. vestita Hakea ceratophylla (Horned Leaf Hakea) Hakea lissocarpha (Honey Bush) Hakea marginata Hakea ruscifolia (Candle Hakea) Hakea sulcata (Furrowed Hakea) Hakea trifurcata (Two-leaf Hakea) Hakea undulata (Wavy-leaved Hakea) Hakea varia (Variable-leaved Hakea)		Т	Y







	Name ID	Species Name	Naturalised	Conservation Code	¹ Endemic To Query Area
611.	2262	Persoonia elliptica (Spreading Snottygobble)			7.1.04
612.	2267	Persoonia longifolia (Snottygobble)			
613.	2299	Petrophile linearis (Pixie Mops)			
614.		Petrophile serruriae			
615.		Petrophile striata			
616.		Stirlingia latifolia (Blueboy)			
617.		Stirlingia seselifolia			
618. 619.		Stirlingia simplex Synaphea cuneata			
620.		Synaphea damopsis			
621.		Synaphea decorticans			
622.		Synaphea decumbens		P3	
623.	15529	Synaphea floribunda			
624.	2323	Synaphea gracillima			
625.	16769	Synaphea hians		P3	
626.		Synaphea obtusata			
627.		Synaphea petiolaris (Synaphea)			
628.		Synaphea petiolaris subsp. simplex		P3	
629.	2331	Xylomelum occidentale (Woody Pear, Djandin)			
Pteridaceae 630.		Adiantum aethiopicum (Common Maidenhair)			
Ranunculace		Clamatic nuls accord (Common Clamatic)			
631.		Clematis pubescens (Common Clematis)			
Restionacea					
632.		Apodasmia ceramophila			
633.		Chaetanthus aristatus			
634. 635.		Cytogonidium leptocarpoides Desmocladus fasciculatus			
636.		Desmocladus flexuosus			
637.		Hypolaena exsulca			
638.		Hypolaena robusta		P4	
639.		Leptocarpus laxus			
640.	46382	Leptocarpus roycei			
641.	46379	Leptocarpus thysananthus			
642.	1088	Lepyrodia macra (Large Scale Rush)			
643.	1090	Lepyrodia muirii			
644.		Lepyrodia riparia			
645.		Tremulina tremula			
646.	17680	Tyrbastes glaucescens			
Rhamnaceae	•				
647.	13470	Cryptandra arbutiflora var. arbutiflora			
648.		Cryptandra arbutiflora var. tubulosa			
649.		Trymalium ledifolium			
650.		Trymalium ledifolium var. rosmarinifolium Trymalium adaraticaimum autos trifidum			
651.	33438	Trymalium odoratissimum subsp. trifidum			
Rosaceae					
652.		Acaena echinata (Sheep's Burr)			
653.		Rosa rubiginosa (Sweet Briar)	Y		
654.	20506	Rubus anglocandicans	Υ		
Rubiaceae					
655.		Opercularia apiciflora			
656.		Opercularia echinocephala (Bristly Headed Stink Weed)			
657.		Opercularia hispidula (Hispid Stinkweed)			
658.		Opercularia vaginata (Dog Weed)	V		
659.	7362	Sherardia arvensis (Field Madder)	Υ		
Rutaceae					
660.		Boronia crenulata (Aniseed Boronia)			
661.		Boronia crenulata subsp. pubescens			
662.		Boronia crenulata var. crenulata			
663. 664		Boronia dichotoma Perenia factigiata (Rushy Romaia)			
664. 665.		Boronia fastigiata (Bushy Boronia) Boronia megastigma (Scented Boronia)			
666.		Boronia melgastigria (Scenieu Boronia) Boronia molloyae (Tall Boronia)			
667.		Boronia nematophylla			
668.		Boronia ramosa subsp. anethifolia			
669.		Boronia spathulata (Boronia)			
670.		Diplolaena dampieri (Southern Diplolaena)			
				Departmen	tof







	Name ID	Species Name	Naturalised	Conservation Code	¹ Endemic To Query Area
671.	9027	Diplolaena drummondii			
672.	15268	Diplolaena graniticola			
673.	4457	Diplolaena microcephala (Lesser Diplolaena)			
674.	18532	Philotheca nodiflora subsp. lasiocalyx			
675.	18529	Philotheca spicata (Pepper and Salt)			
Santalaceae					
676.		Leptomeria cunninghamii			
070.	2042	Lopiomona danningnami			
Sapindaceae	е				
677.	4775	Dodonaea pinifolia			
Stylidiaceae	1				
678.		Levenhookia dubia (Hairy Stylewort)			
679.		Levenhookia pusilla (Midget Stylewort)			
680.		Levenhookia stipitata (Common Stylewort)			
681.		Stylidium acuminatum subsp. acuminatum		P2	
682.		Stylidium affine (Queen Triggerplant)		F2	
683.		Stylidium amoenum (Lovely Triggerplant)			
684.		Stylidium amoenum var. amoenum			
685.		Stylidium androsaceum			
686.		Stylidium araeophyllum (Stilt Walker)			
687.		Stylidium brunonianum (Pink Fountain Triggerplant)			
688.		Stylidium ciliatum (Golden Triggerplant)			
689.		Stylidium dichotomum (Pins-and-needles)			
690.		Stylidium guttatum (Dotted Triggerplant)			
691.	7745	Stylidium junceum (Reed Triggerplant)			
692.	7747	Stylidium lepidum (Redcaps)		P3	
693.	7774	Stylidium piliferum (Common Butterfly Triggerplant)			
694.	7776	Stylidium plantagineum (Plantagenet Triggerplant)			
695.	7782	Stylidium pulchellum (Thumbelina Triggerplant)			
696.	7785	Stylidium repens (Matted Triggerplant)			
697.	7786	Stylidium rhipidium (Fan Triggerplant)		P3	
698.	7787	Stylidium rhynchocarpum (Black-beaked Triggerplant)			
699.	7798	Stylidium schoenoides (Cow Kicks)			
700.		Stylidium sp.			
701.	7799	Stylidium spathulatum (Creamy Triggerplant)			
702.	45593	Stylidium tenue subsp. tenue (Little Fountain Triggerplant)			
703.	45393	Stylidium uniflorum subsp. uniflorum (Pincushion Triggerplant)			
704.	7808	Stylidium violaceum (Violet Triggerplant)			
Thumalassa					
Thymelaeac		Pimalaa angustifalia (Narraw Jasuad Pimalaa)			
705.		Pimelea angustifolia (Narrow-leaved Pimelea)			
706.		Pimelea ciliata subsp. ciliata			
707.		Pimelea imbricata			
708.		Pimelea imbricata var. piligera			
709.	11182	Pimelea lehmanniana subsp. nervosa			
Typhaceae					
710.	99	Typha orientalis (Bulrush, Cumbungi)			
Violence.					
Violaceae	F040	Hybanthua dabilisaimua			
711.		Hybanthus debilissimus			
712.	12007	Hybanthus floribundus subsp. floribundus			
Xanthorrhoe	eaceae				
713.	1253	Xanthorrhoea gracilis (Graceful Grass Tree, Mimidi)			
714.	1254	Xanthorrhoea nana (Dwarf Grasstree)			
715.	1256	Xanthorrhoea preissii (Grass tree, Palga)			
7amis s s s s					
Zamiaceae	25	Magazzania riadiai /Zamia Distritti			
716.	85	Macrozamia riedlei (Zamia. Diiridii)			

716. 85 Macrozamia riedlei (Zamia, Djiridji)

Conservation Codes

1 - Rare or likely to become extinct

X - Presumed extinct

IA - Protected under international agreement

5 - Other specially protected fauna

1 - Priority 1

2 - Priority 2

3 - Priority 3

4 - Priority 4

5 - Priority 5

¹ For NatureMap's purposes, species flagged as endemic are those whose records are wholely contained within the search area. Note that only those records complying with the search criterion are included in the calculation. For example, if you limit records to those from a specific datasource, only records from that datasource are used to determine if a species is restricted to the query area.







NatureMap Fauna Species Report

Created By Guest user on 23/01/2017

Kingdom Animalia

Current Names Only Yes

Core Datasets Only Yes

Method 'By Circle'

Centre 116° 12' 25" E,33° 20' 13" S

Buffer 20km

Group By Species Group

Species Group	Species	Records
Amphibian	10	98
Bird	113	1408
Fish	5	46
Invertebrate	418	1302
Mammal	37	328
Reptile	30	171
TOTAL	613	3353

Name ID Species Name

Naturalised Conservation Code ¹Endemic To Query Area

Amphibian				
1.	25398	Crinia georgiana (Quacking Frog)		
2.	25399	Crinia glauerti (Clicking Frog)		
3.	25401	Crinia pseudinsignifera (Bleating Froglet)		
4.	25404	Geocrinia leai (Ticking Frog)		
5.	25410	Heleioporus eyrei (Moaning Frog)		
6.	25411	Heleioporus inornatus (Whooping Frog)		
7.	25415	Limnodynastes dorsalis (Western Banjo Frog)		
8.	25378	Litoria adelaidensis (Slender Tree Frog)		
9.	25388	Litoria moorei (Motorbike Frog)		
10.	25426	Neobatrachus pelobatoides (Humming Frog)		
Bird				
11.	24559	Acanthagenys rufogularis (Spiny-cheeked Honeyeater)		
12.	24260	Acanthiza apicalis (Broad-tailed Thornbill, Inland Thornbill)		
13.	24261	Acanthiza chrysorrhoa (Yellow-rumped Thornbill)		
14.	24262	Acanthiza inornata (Western Thornbill)		
15.	24560	Acanthorhynchus superciliosus (Western Spinebill)		
16.	25535	Accipiter cirrocephalus (Collared Sparrowhawk)		
17.	24312	Anas gracilis (Grey Teal)		
18.	24316	Anas superciliosa (Pacific Black Duck)		
19.		Anhinga novaehollandiae		
20.	24561	Anthochaera carunculata (Red Wattlebird)		
21.	24562	Anthochaera lunulata (Western Little Wattlebird)		
22.	25670	Anthus australis (Australian Pipit)		
23.	24285	Aquila audax (Wedge-tailed Eagle)		
24.	25566	Artamus cinereus (Black-faced Woodswallow)		
25.	24353	Artamus cyanopterus (Dusky Woodswallow)		
26.		Barnardius zonarius		
27.	24319	Biziura lobata (Musk Duck)		
28.	24359	Burhinus grallarius (Bush Stone-curlew)		
29.	25715	Cacatua roseicapilla (Galah)		
30.	25598	Cacomantis flabelliformis (Fan-tailed Cuckoo)		
31.		Cacomantis pallidus (Pallid Cuckoo)		
32.		Calyptorhynchus banksii (Red-tailed Black-Cockatoo)		
33.		Calyptorhynchus banksii subsp. naso (Forest Red-tailed Black-Cockatoo)	Т	
34.	24733	Calyptorhynchus baudinii (Baudin's Cockatoo (long-billed black-cockatoo), Baudin's Cockatoo)	Т	
35.	24734	Calyptorhynchus latirostris (Carnaby's Cockatoo (short-billed black-cockatoo), Carnaby's Cockatoo)	T	
36.	24321	Chenonetta jubata (Australian Wood Duck, Wood Duck)		
37.	25601	Chrysococcyx lucidus (Shining Bronze Cuckoo)		
			(117.16)	DATE AND A SERVICE

NatureMap is a collaborative project of the Department of Parks and Wildlife and the Western Australian Museum.







	Name ID	Species Name	Naturalised	Conservation Code	¹ Endemic To Query Area
38.	24432	Chrysococcyx lucidus subsp. plagosus (Shining Bronze Cuckoo)			
39.	24834	Cincloramphus mathewsi (Rufous Songlark)			
40.		Climacteris rufa (Rufous Treecreeper)			
41.		Colluricincla harmonica (Grey Shrike-thrush)			
42.		Coracina novaehollandiae (Black-faced Cuckoo-shrike)			
43.		Corvus coronoides (Australian Raven)			
44. 45.		Cracticus tibicen (Australian Magpie) Cracticus torquatus (Grey Butcherbird)			
46.		Cygnus atratus (Black Swan)			
47.		Dacelo novaeguineae (Laughing Kookaburra)	Υ		
48.		Daphoenositta chrysoptera (Varied Sittella)			
49.		Dicaeum hirundinaceum (Mistletoebird)			
50.		Dromaius novaehollandiae (Emu)			
51.		Egretta novaehollandiae			
52.		Elanus axillaris			
53.	24290	Elanus caeruleus subsp. axillaris (Australian Black-shouldered Kite)			
54.		Elseyornis melanops			
55.		Eolophus roseicapillus			
56.		Eopsaltria australis (Yellow Robin)			
57.		Eopsaltria australis subsp. griseogularis (Western Yellow Robin)			
58.		Eopsaltria georgiana (White-breasted Robin)			
59. 60.		Falco berigora (Brown Falcon) Falco cenchroides (Australian Kestrel)			
61.		Falco peregrinus (Peregrine Falcon)		S	
62.		Fulica atra (Eurasian Coot)		3	
63.		Gallinula tenebrosa (Dusky Moorhen)			
64.		Gerygone fusca (Western Gerygone)			
65.		Glossopsitta porphyrocephala (Purple-crowned Lorikeet)			
66.	24443	Grallina cyanoleuca (Magpie-lark)			
67.	24295	Haliastur sphenurus (Whistling Kite)			
68.	24491	Hirundo neoxena (Welcome Swallow)			
69.	25629	Hirundo nigricans (Tree Martin)			
70.	24347	Ixobrychus flavicollis subsp. australis (Australian Black Bittern)		P1	
71.		Lalage tricolor (White-winged Triller)			
72.		Lichmera indistincta (Brown Honeyeater)			
73.		Malurus elegans (Red-winged Fairy-wren)			
74. 75.		Malurus splendens (Splendid Fairy-wren) Melithreptus brevirostris (Brown-headed Honeyeater)			
75. 76.		Melithreptus chloropsis (Western White-naped Honeyeater)			
77.		Merops ornatus (Rainbow Bee-eater)		IA	
78.	2.000	Microcarbo melanoleucos		D.C.	
79.	25610	Myiagra inquieta (Restless Flycatcher)			
80.	24738	Neophema elegans (Elegant Parrot)			
81.	24820	Ninox novaeseelandiae subsp. boobook (Boobook Owl)			
82.	24407	Ocyphaps lophotes (Crested Pigeon)			
83.	25679	Pachycephala pectoralis (Golden Whistler)			
84.		Pachycephala rufiventris (Rufous Whistler)			
85.		Pachyptila belcheri (Slender-billed Prion)			
86.		Pardalotus punctatus (Spotted Pardalote)			
87. 88.		Pardalotus punctatus subsp. xanthopyge (Yellow-rumped Pardalote) Pardalotus striatus (Striated Pardalote)			
89.		Petroica goodenovii (Red-capped Robin)			
90.		Petroica multicolor (Scarlet Robin)			
91.		Phalacrocorax carbo (Great Cormorant)			
92.		Phalacrocorax sulcirostris (Little Black Cormorant)			
93.		Phaps chalcoptera (Common Bronzewing)			
94.	25587	Phaps elegans (Brush Bronzewing)			
95.	24594	Phylidonyris melanops (Tawny-crowned Honeyeater)			
96.	24596	Phylidonyris novaehollandiae (New Holland Honeyeater)			
97.	24841	Platalea flavipes (Yellow-billed Spoonbill)			
98.		Platycercus icterotis (Western Rosella)			
99.		Platycercus icterotis subsp. icterotis (Western Rosella)			
100.		Platycercus spurius (Red-capped Parrot)			
101.		Platycercus zonarius (Australian Ringneck, Ring-necked Parrot)			
102. 103.		Podargus strigoides (Tawny Frogmouth) Podiceps cristatus (Great Crested Grebe)			
103.		Poliocephalus poliocephalus (Hoary-headed Grebe)			
104.		Porphyrio porphyrio (Purple Swamphen)			
106.		Purpureicephalus spurius			
107.	25613	Rhipidura fuliginosa (Grey Fantail)			







	Name ID	Species Name	Naturalised	Conservation Code	¹ Endemic To Query Area
108.	25614	Rhipidura leucophrys (Willie Wagtail)			
109.	25616	Rhipidura rufiventris (Northern Fantail)			
110.	25534	Sericornis frontalis (White-browed Scrubwren)			
111.	30948	Smicrornis brevirostris (Weebill)			
112.	24645	Stagonopleura oculata (Red-eared Firetail)			
113.	25597	Strepera versicolor (Grey Currawong)			
114.	25590	Streptopelia senegalensis (Laughing Turtle-Dove)	Υ		
115.	25705	Tachybaptus novaehollandiae (Australasian Grebe, Black-throated Grebe)			
116.	24331	Tadorna tadornoides (Australian Shelduck, Mountain Duck)			
117.	24844	Threskiornis molucca (Australian White Ibis)			
118.	24845	Threskiornis spinicollis (Straw-necked Ibis)			
119.	25549	Todiramphus sanctus (Sacred Kingfisher)			
120.		Tribonyx ventralis			
121.	25761	Turnix varia (Painted Button-quail)			
122.	24849	Turnix varia subsp. varia (Painted Button-quail)			
123.	25765	Zosterops lateralis (Grey-breasted White-eye, Silvereye)			
Fish					
124.		Edelia vittata			
125.	34028				
125.		Galaxias occidentalis (Western Minnow) Geotria australis (Pouched Lamprey)		P1	
120.	34030	Leiopotherapon unicolor		۲۱	
127.		Nannoperca vittata			
120.		real moporod vittata			
Invertebrate					
129.		Abantiades hydrographis			
130.		Abantiades ocellatus			
131.		Acantholophus sp. fc496			
132.		Acantholophus sp. fc869			
133.		Acariformes sp.			
134.		Adreppus sp. fc1323			
135.		Adreppus sp. fc868			
136.		Aeshnidae sp.			
137.		Agrotis munda			
138.		Amblyomma fimbriatum			
139.		Amorbus bispinus			
140.		Amphisopodidae sp.			
141.		Aname mainae			
142.		Aname tepperi			
143.		Ancylidae sp.			
144.		Anthela canescens			
145.		Anthela ferruginosa			
146.		Antichiropus variabilis			
147.		Apis mellifera			
148.		Apterogryllus sp. fc811			
149.		Arcina fulgorigera			
150.		Arhodia sp. fc2			
151.		Arhodia sp. fc320			
152.		Artoriopsis expolita			
153.	33972	Austromerope poultoni (scorpionfly)		P2	
154.		Baetidae sp.			
155.		Baiami tegenarioides			
156.		Baiami volucripes			
157.		Caenidae sp.			
158.		Calliphora sp. fc53			
159.		Calolampra sp. fc147			
160.		Camponotus sp. fc423			
161.		Carabidae sp.			
162.		Carthaea saturnioides			
163.		Cedarinia sp. fc3014			Υ
164.		Cedarinia sp. fc576			
165.		Cedarinia sp. fc722			Υ
166.		Ceinidae sp.			
167.		Cenogmus sp. fc264			
168.		Ceratopogonidae sp.			
169.		Cercophonius sulcatus			
170.		Chenistonia sp. fc721			
171.	33939	Cherax cainii (Marron)			
172.		Cherax destructor			
173.		Cherax plebejus			
174.		Cherax preissii			
					2007/2







	Name ID	Species Name	Naturalised	Conservation Code	¹ Endemic To Query Area
175.		Cherax quinquecarinatus			
176.		Chironominae sp.			
177.		Chlorocoma dicloraria			
178. 179.		Chlorocoma sp. fc22 Chrysopa sp. fc822			
180.		Coenagrionidae sp.			
181.		Colpochila sp. fc1866			
182.		Conchostraca (unident.)			
183.		Conoderus sp. fc1109			
184.		Conoderus sp. fc135			
185.		Conoderus sp. fc1816			
186. 187.		Conoderus sp. fc909 Corduliidae sp.			
188.		Corixidae sp.			
189.		Cormocephalus aurantiipes			
190.		Coryphistes sp. fc231			
191.		Crypsiphona ocultaria			
192.		Culicidae sp.			
193.		Curculionidae sp.			
194. 195.		Destolmia sp. fc4 Dichromodes personalis			
196.		Dingosa serrata			
197.		Discophlebia lucasii			
198.		Doratifera sp. fc1625			
199.		Dugesiidae sp.			
200.		Dytiscidae sp.			
201.		Ecnomidae sp.			
202. 203.		Ectropis sp. fc23 Eleale sp. fc695			
204.		Empididae sp.			
205.		Entometa fervens			
206.		Entometa sp. fc426			
207.		Epicoma melanostica			
208.		Eriophora biapicata			
209. 210.		Ethmostigmus sp. fc223 Eucyclodes buprestaria			
210.		Gasteracantha minax			
212.		Genus fc1022 sp. fc1022			
213.		Genus fc1029 sp. fc1029			
214.		Genus fc1031 sp. fc1031			
215.		Genus fc1051 sp. fc1051			
216.		Genus fc106 sp. fc106			
217. 218.		Genus fc1098 sp. fc1098 Genus fc1118 sp. fc1118			
219.		Genus fc1134 sp. fc1134			
220.		Genus fc1169 sp. fc1169			
221.		Genus fc12 sp. fc12			
222.		Genus fc132 sp. fc132			
223.		Genus fc14 sp. fc14			
224.		Genus fc140 sp. fc1404			
225. 226.		Genus fc1401 sp. fc1401 Genus fc1421 sp. fc1421			
227.		Genus fc144 sp. fc144			
228.		Genus fc145 sp. fc145			
229.		Genus fc146 sp. fc146			
230.		Genus fc1491 sp. fc1491			
231.		Genus fc1497 sp. fc1497			
232.		Genus fc1557 sp. fc1557			
233. 234.		Genus fc156 sp. fc156 Genus fc1580 sp. fc1580			
235.		Genus fc16 sp. fc16			
236.		Genus fc1626 sp. fc1626			
237.		Genus fc163 sp. fc163			
238.		Genus fc1631 sp. fc1631			
239.		Genus fc174 sp. fc174			
240.		Genus fc1751 sp. fc1751			
241. 242.		Genus fc176 sp. fc176 Genus fc180 sp. fc180			
242.		Genus fc1832 sp. fc1832			
244.		Genus fc1833 sp. fc1833			
		·			







	Name ID S	Species Name	Naturalised	Conservation Code	¹ Endemic To Query Area
245.	(Genus fc1840 sp. fc1840			
246.		Genus fc1847 sp. fc1847			
247. 248.		Genus fc1882 sp. fc1882 Genus fc1906 sp. fc1906			
249.		Genus fc1938 sp. fc1938			
250.		Genus fc1964 sp. fc1964			
251.	(Genus fc1966 sp. fc1966			
252.	(Genus fc203 sp. fc203			
253.		Genus fc2041 sp. fc2041			
254. 255.		Genus fc2054 sp. fc2054 Genus fc2059 sp. fc2059			Υ
256.		Genus fc2003 sp. fc2003			,
257.		Genus fc2089 sp. fc2089			
258.	(Genus fc217 sp. fc217			
259.		Genus fc225 sp. fc225			
260.		Genus fc226 sp. fc226			
261. 262.		Genus fc227 sp. fc227 Genus fc228 sp. fc228			
263.		Genus fc24 sp. fc24			
264.	(Genus fc25 sp. fc25			
265.	(Genus fc251 sp. fc251			
266.		Genus fc257 sp. fc257			
267. 268.		Genus fc258 sp. fc258 Genus fc259 sp. fc259			
269.		Genus fc267 sp. fc267			
270.		Genus fc2734 sp. fc2734			Υ
271.	(Genus fc2885 sp. fc2885			
272.		Genus fc2888 sp. fc2888			
273. 274.		Genus fc2890 sp. fc2890			
274.		Genus fc2901 sp. fc2901 Genus fc2902 sp. fc2902			Υ
276.		Genus fc2903 sp. fc2903			
277.	(Genus fc2904 sp. fc2904			
278.		Genus fc2907 sp. fc2907			
279.		Genus fc2909 sp. fc2909			
280. 281.		Genus fc2910 sp. fc2910 Genus fc2911 sp. fc2911			Υ
282.		Genus fc3012 sp. fc3012			•
283.		Genus fc3013 sp. fc3013			Υ
284.	(Genus fc3015 sp. fc3015			
285.		Genus fc3016 sp. fc3016			
286. 287.		Genus fc3018 sp. fc3018 Genus fc3027 sp. fc3027			Υ
288.		Genus (c3027 sp. fc3028			ī
289.		Genus fc3113 sp. fc3113			
290.	(Genus fc3117 sp. fc3117			
291.		Genus fc3118 sp. fc3118			
292. 293.		Genus fc3119 sp. fc3119 Genus fc312 sp. fc312			Υ
293. 294.		Genus fc312 sp. fc312 Genus fc3126 sp. fc3126			
295.		Genus fc3127 sp. fc3127			Υ
296.		Genus fc3128 sp. fc3128			
297.		Genus fc3129 sp. fc3129			Υ
298.		Genus fc313 sp. fc313			V
299. 300.		Genus fc3130 sp. fc3130 Genus fc3131 sp. fc3131			Y
301.		Genus fc3132 sp. fc3132			Y
302.		Genus fc3154 sp. fc3154			
303.		Genus fc316 sp. fc316			
304.		Genus fc3166 sp. fc3166			Y
305. 306.		Genus fc3167 sp. fc3167 Genus fc317 sp. fc317			Υ
306.		Genus 1c317 sp. 1c317 Genus fc318 sp. fc318			
308.		Genus fc323 sp. fc323			
309.		Genus fc324 sp. fc324			
310.		Genus fc326 sp. fc326			
311.		Genus fc333 sp. fc333			
312. 313.		Genus fc342 sp. fc342 Genus fc345 sp. fc345			
314.		Genus fc360 sp. fc360			
				December 1	







N	ame ID Species Name	Naturalised	Conservation Code	¹ Endemic To Query Area
315.	Genus fc374 sp. fc374			
316.	Genus fc375 sp. fc375			
317.	Genus fc376 sp. fc376			
318.	Genus fc38 sp. fc38			
319.	Genus fc383 sp. fc383			
320.	Genus fc391 sp. fc391			
321.	Genus fc399 sp. fc399			
322.	Genus fc400 sp. fc400			
323.	Genus fc407 sp. fc407			
324.	Genus fc411 sp. fc411			
325.	Genus fc417 sp. fc417			
326.	Genus fc421 sp. fc421			
327.	Genus fc422 sp. fc422			
328.	Genus fc424 sp. fc424			
329.	Genus fc425 sp. fc425			
330.	Genus fc430 sp. fc430			
331.	Genus fc436 sp. fc436			
332.	Genus fc439 sp. fc439			
333.	Genus fc441 sp. fc441			
334.	Genus fc449 sp. fc449			
335.	Genus fc460 sp. fc460			
336.	Genus fc469 sp. fc469			
337.	Genus fc473 sp. fc473			
338.	Genus fc48 sp. fc48			
339.	Genus fc484 sp. fc484			
340.	Genus fc489 sp. fc489			
341.	Genus fc498 sp. fc498			
342.	Genus fc521 sp. fc521			
343.	Genus fc523 sp. fc523			
344.	Genus fc544 sp. fc544			
345.	Genus fc554 sp. fc554			
346.	Genus fc564 sp. fc564			
347.	Genus fc568 sp. fc568			
348.	Genus fc573 sp. fc573			Υ
349.	Genus fc577 sp. fc577			
350.	Genus fc579 sp. fc579			
351.	Genus fc585 sp. fc585			
352.	Genus fc6 sp. fc6			
353.	Genus fc603 sp. fc603			
354.	Genus fc608 sp. fc608			
355.	Genus fc611 sp. fc611			
356.	Genus fc612 sp. fc612			
357.	Genus fc618 sp. fc618			
358.	Genus fc62 sp. fc62			
359.	Genus fc63 sp. fc63			
360.	Genus fc641 sp. fc641			
361.	Genus fc642 sp. fc642			
362.	Genus fc646 sp. fc646			
363.	Genus fc649 sp. fc649			
364.	Genus fc652 sp. fc652			
365.	Genus fc657 sp. fc657			
366.	Genus fc658 sp. fc658			
367.	Genus fc66 sp. fc66			
368.	Genus fc661 sp. fc661			
369.	Genus fc662 sp. fc662			
370.	Genus fc67 sp. fc67			
371.	Genus fc692 sp. fc692			
372.	Genus fc693 sp. fc693			
373.	Genus fc696 sp. fc696			
374.	Genus fc697 sp. fc697			
375.	Genus fc698 sp. fc698			Υ
376.	Genus fc699 sp. fc699			
377.	Genus fc703 sp. fc703			
378.	Genus fc719 sp. fc719			
379.	Genus fc72 sp. fc72			
380.	Genus fc720 sp. fc720			Υ
381.	Genus fc723 sp. fc723			
382.	Genus fc724 sp. fc724			Υ
383.	Genus fc73 sp. fc73			
384.	Genus fc753 sp. fc753			
			Departmen	
			[≈ [€]] Denartmen	TOT STREET





Security Control Con		Name ID Species Name	Naturalised Conservation Code	¹ Endemic To Query Area
397, Centus (578) pt. 1578 386. Centus (570) pt. 1570 381. Centus (570) pt. 1570 391. Centus (570) pt. 1570 391. Centus (570) pt. 1570 391. Centus (570) pt. 1570 392. Centus (570) pt. 1570 393. Centus (570) pt. 1570 393. Centus (570) pt. 1570 396. Centus (570) pt. 1577 396. Centus (570) pt. 1577 396. Centus (570) pt. 1577 396. Centus (570) pt. 1570 397. Centus (570) pt. 1570 398. Centus (570) pt. 1570 398. Centus (570) pt. 1570 398. Centus (570) pt. 1570 400. Centus (570) pt. 1570 400. Centus (570) pt. 1570 401. Centus (570) pt. 1570 402. Centus (570) pt. 1570 403. Centus (570) pt. 1570 404. Centus (570) pt. 1570 405. Centus (570) pt. 1570 406. Centus (570) pt. 1570 407. Centus (570) pt. 1570 407. Centus (570) pt. 1570 407. Centus (570) pt. 1570 408. Centus (570) pt. 1570 409. Centus (570) pt. 1570	385.	Genus fc755 sp. fc755		7.1102
388. Genum Entiting in Entiting 1988	386.	Genus fc757 sp. fc757		
Section Common				
990. Genus for 792 au. 6795 au. 6795 au. 6795 au. 6795 au. 6795 au. 6796 au. 6797 au. 677 au. 677 au. 677 au. 677 au. 677 au. 677 au. 6777				
391		,		
Sec. Const. 1778 do 1.6705 Y Sec.				
984. Genus 1677 pp. 1677 986. Genus 1677 pp. 1677 987. Genus 1677 pp. 1677 988. Genus 1678 pp. 1677 988. Genus 1678 pp. 1678 988. Genus 1678 pp. 1678 989. Genus 1678 pp. 1678 989. Genus 1678 pp. 1678 401. Genus 1678 pp. 1678 402. Genus 1678 pp. 1678 403. Genus 1678 pp. 1679 404. Genus 1678 pp. 1679 404. Genus 1678 pp. 1679 404. Genus 1678 pp. 1679 405. Genus 1678 pp. 1679 406. Genus 1678 pp. 1679 407. Genus 1678 pp. 1679 408. Genus 1689 pp. 1679 409. Genus 1689 pp. 1679 401. Genus 1689 pp. 1679 402. Genus 1689 pp. 1679 403. Genus 1689 pp. 1679 404. Genus 1689 pp. 1679 405. Genus 1689 pp. 1679 407 408. Genus 1689 pp. 1689 410. Genus 1689 pp. 1689 411. Genus 1689 pp. 1689 412. Genus 1689 pp. 1689 413. Genus 1689 pp. 1689 414. Genus 1689 pp. 1689 415. Genus 1689 pp. 1689 416. Genus 1689 pp. 1689 417. Genus 1689 pp. 1689 418. Genus 1689 pp. 1689 419. Genus 1689 pp. 1689 410. Genus 1689 pp. 1689 411. Genus 1689 pp. 1689 412. Genus 1689 pp. 1689 413. Genus 1689 pp. 1689 414. Genus 1689 pp. 1689 415. Genus 1689 pp. 1689 426. Genus 1689 pp. 1689 427. Genus 1689 pp. 1689 428. Genus 1689 pp. 1689 429. Genus 1689 pp. 1689 439. Genus 1689 pp. 1689 441. Genus 1689 pp. 1689 442. Genus 1689 pp. 1689 443. Genus 1689 pp. 1689 444. Genus 1689 pp. 1689 445. Genus 1689 pp. 1689 446. Hydronosian pp. 1687 447. Hydrophitics pp. 1689 448. Hydrophitics pp. 1689 449. Hydrophitics pp. 1689 441. Hydrophitics pp. 1689 441. Hydrophitics pp. 1689 442. Lamport browns				Υ
395. Genus 16779 pg 16770 397. Genus 16773 pg 16772 398. Genus 16772 pg 16772 398. Genus 16784 pg 16784 399. Genus 16784 pg 16784 400. Cenus 16784 pg 16784 401. Genus 16789 pg 16789 402. Genus 16789 pg 16789 403. Genus 16789 pg 16789 404. Genus 16789 pg 16789 405. Genus 16789 pg 16789 406. Genus 16789 pg 16789 407. Genus 16789 pg 16789 407. Genus 16789 pg 16789 408. Genus 16784 pg 16789 409. Genus 16789 pg 16789 409. Genus 16789 pg 16789 409. Genus 16789 pg 16789 409. Genus 16809 pg 16809 401. Genus 16809 pg 16809 401. Genus 16809 pg 16809 401. Genus 16809 pg 16809 402. Genus 16809 pg 16809 403. Genus 16809 pg 16809 404. Genus 16809 pg 16809 405. Genus 16809 pg 16809 406. Genus 16809 pg 16809 407. Genus 16809 pg 16809 408. Genus 16809 pg 16809 409. Genus 16809 pg 16809 409. Genus 16809 pg 16809 409. Genus 16809 pg 16809 401. Genus 16809 pg 16809 402. Genus 16809 pg 16809 403. Genus 16809 pg 16809 4041. Genus 16809 pg 16809 405. Genus 16809 pg 16809 406. Genus 16809 pg 16809 407. Genus 16809 pg 16809 408. Genus 16809 pg 16809 409. Hallongrain sp 16809 409. Hallongrai	393.	Genus fc769 sp. fc769		Υ
Genes (1773 pt. 1777) 398. Genes (1772 pt. 1777) 398. Genes (1772 pt. 1772) 398. Genes (1772 pt. 1772) 399. Genes (1772 pt. 1772) 399. Genes (1772 pt. 1772) 401. Genes (1772 pt. 1772) 402. Genes (1772 pt. 1772) 403. Genes (1772 pt. 1772) 404. Genes (1772 pt. 1772) 405. Genes (1772 pt. 1772) 406. Genes (1772 pt. 1772) 407. Genes (1772 pt. 1772) 408. Genes (1772 pt. 1772) 409. Genes (1772 pt. 1772) 411. Genes (1782 pt. 1782) 412. Genes (1882 pt. 1782) 413. Genes (1882 pt. 1782) 414. Genes (1882 pt. 1782) 415. Genes (1882 pt. 1782) 416. Genes (1772 pt. 1782) 417. Genes (1772 pt. 1782) 418. Genes (1772 pt. 1782) 419. Genes (1772 pt. 1782) 419. Genes (1772 pt. 1782) 420. Genes (1772 pt. 1782) 421. Genes (1772 pt. 1782) 422. Genes (1772 pt. 1782) 423. Genes (1772 pt. 1782) 424. Genes (1772 pt. 1782) 425. Genes (1772 pt. 1782) 426. Genes (1772 pt. 1782) 427. Genes (1772 pt. 1782) 428. Genes (1772 pt. 1782) 429. Genes (1772 pt. 1782) 431. Genes (1772 pt. 1782) 432. Genes (1772 pt. 1782) 433. Genes (1772 pt. 1782) 434. Helenote (1772 pt. 1782) 435. Helenote (1772 pt. 1782) 436. Helenote (1772 pt. 1782) 437. Helenote (1772 pt. 1782) 438. Helenote (1772 pt. 1782) 439. Helenote (1772 pt. 1782) 440. Helenote (1772 pt. 1782) 441. Helenote (1772 pt. 1782) 442. Helenote (1772 pt. 1782) 443. Helenote (1772 pt. 1782) 444. Helenote (1772 pt. 1782) 445. Helenote (1772 pt. 1782) 446. Helenote (1772 pt. 1782) 447. Helenote (1772 pt. 1782) 448. Helenote (1772 pt. 1782) 449. Helenote (1772 pt. 1782) 441. Helenote (1772 pt. 1782) 442. Helenote (1772 pt. 1782) 443. Helenote (1772 pt. 1782) 444. Hel				
387. Genus 1672 ap. 16772				
Sella				
General Erilled spt. Firelia		,		
401. Gorous 6:709 pp. 1:709 402. Gorous 6:709 pp. 1:701 403. Gorous 6:709 pp. 1:701 404. Gorous 6:709 pp. 1:701 405. Gorous 6:709 pp. 1:701 406. Gorous 6:709 pp. 1:701 407. Gorous 6:709 pp. 1:701 407. Gorous 6:709 pp. 1:701 408. Gorous 6:709 pp. 1:701 409. Gorous 6:709 pp. 1:701 409. Gorous 6:709 pp. 1:701 400. Gorous 6:709 pp. 1:701 401. Gorous 6:709 pp. 1:701 401. Gorous 6:709 pp. 1:701 402. Gorous 6:709 pp. 1:701 403. Gorous 6:709 pp. 1:701 404. Gorous 6:709 pp. 1:701 405. Gorous 6:709 pp. 1:701 410. Gorous 6:709 pp. 1:701 411. Gorous 6:709 pp. 1:701 412. Gorous 6:709 pp. 1:701 413. Gorous 6:709 pp. 1:701 414. Gorous 6:709 pp. 1:701 415. Gorous 6:709 pp. 1:701 416. Gorous 6:709 pp. 1:701 417. Gorous 6:709 pp. 1:701 418. Gorous 6:709 pp. 1:701 419. Gorous 6:709 pp. 1:701 419. Gorous 6:709 pp. 1:701 420. Gorous 6:709 pp. 1:701 421. Gorous 6:709 pp. 1:701 422. Gorous 6:709 pp. 1:701 423. Gorous pp. 1:701 424. Gorous pp. 1:701 425. Gorous pp. 1:701 426. Gorous 6:709 pp. 1:701 427. Gorous 6:709 pp. 1:701 428. Gorous pp. 1:701 429. Gorous pp. 1:701 431. Gorous pp. 1:701 432. Gorous pp. 1:701 433. Gorous pp. 1:701 434. Gorous pp. 1:701 435. Halipicton pp. 1:701 436. Halipicton pp. 1:701 437. Halpototosus pp. 1:701 438. Halipicton pp. 1:701 439. Halipicton pp. 1:701 439. Halipicton pp. 1:701 430. Halipicton pp. 1:701 431. Halipicton pp. 1:701 432. Halipicton pp. 1:701 433. Gorous pp. 1:701 434. Halipicton pp. 1:701 435. Halipicton pp. 1:701 436. Halipicton pp. 1:701 437. Halpototonicus pp. 1:701 438. Halipicton pp. 1:701 449. Halipicton pp. 1:701 440. Halipicton pp. 1:707	399.			
402. Genes 6700 pa. 6700 403. Genes 6700 pa. 6700 404. Genes 6700 pa. 6700 406. Genes 6700 pa. 6700 406. Genes 6700 pa. 6700 406. Genes 6700 pa. 6700 407. Genes 6800 pa. 6800 408. Genes 6700 pa. 6801 408. Genes 6800 pa. 6800 410. Genes 6800 pa. 6800 411. Genes 6800 pa. 6800 412. Genes 6800 pa. 6800 413. Genes 6800 pa. 6800 414. Genes 6800 pa. 6800 415. Genes 6800 pa. 6800 416. Genes 6800 pa. 6800 417. Genes 6800 pa. 6800 418. Genes 6800 pa. 6800 418. Genes 6800 pa. 6800 418. Genes 6800 pa. 6800 420. Genes 6800 pa. 6800 421. Genes 6800 pa. 6800 422. Genes 6800 pa. 6800 423. Genes 6800 pa. 6800 424. Genes pa. 6800 425. Genes 6800 pa. 6800 426. Genes pa. 6800 427. Genes pa. 6800 428. Genes 6800 pa. 6800 429. Genes pa. 6800 4300 pa. 6800	400.	Genus fc788 sp. fc788		
400. Genes (679) sp. (6792 406. Genes (6793) sp. (6793 407. Genes (6793) sp. (6793 407. Genes (6703) sp. (6704 409. Genes (6703) sp. (6007 409. Genes (6703) sp. (6007 409. Genes (6703) sp. (6007 410. Genes (6703) sp. (6007 411. Genes (6703) sp. (6707 412. Genes (6703) sp. (6707 413. Genes (6703) sp. (6707 414. Genes (6703) sp. (6707 415. Genes (6703) sp. (6707 416. Genes (6703) sp. (6707 417. Genes (6703) sp. (6707 418. Genes (6703) sp. (6707 419. Genes (6703) sp. (6707 419. Genes (6703) sp. (6707 410. Genes (6703) sp. (6707) sp. (6707 410. Genes (6703) sp. (6707) sp.				
406. Genus (6792 ap. 16792 406. Genus (6794 ap. 16794 407. Genus (6304 ap. 1660) 408. Genus (6304 ap. 1660) 408. Genus (6301 ap. 1660) 409. Genus (6301 ap. 1660) 410. Genus (6301 ap. 1660) 411. Genus (6301 ap. 1660) 412. Genus (6301 ap. 1660) 413. Genus (6301 ap. 1660) 414. Genus (6301 ap. 1660) 416. Genus (6301 ap. 1660) 416. Genus (6301 ap. 1660) 417. Genus (6301 ap. 1660) 418. Genus (6301 ap. 1660) 419. Genus (6301 ap. 1660) 421. Genus (6301 ap. 1660) 422. Genus (6301 ap. 1660) 423. Genus (6301 ap. 1660) 424. Genus (6301 ap. 1660) 425. Genus (6301 ap. 1660) 426. Genus (6301 ap. 1660) 427. Genus (6301 ap. 1660) 428. Genus (6301 ap. 1660) 429. Genus (6301 ap. 1660) 429. Genus (6301 ap. 1660) 430. Genus (6301 ap. 1660) 431. Genus (6301 ap. 1660) 432. Genus (6301 ap. 1660) 433. Genus (6301 ap. 1660) 4340. Genus (6301 ap. 1660) 4351. Genus (6301 ap. 1660) 4362. Genus (6301 ap. 1660) 437. Helprobleman procedus (6301 ap. 1660) 4383. Helprobleman procedus (6401 ap. 1660) 4394. Helprobleman procedus (6401 ap. 1660) 440. Helprophilate ap. Helprobleman procedus (6401 ap. 1660) 441. Helprophilate ap. Helprobleman procedus (6401 ap. 1660) 442. Helprophilate ap. Helprobleman procedus (6401 ap. 1660) 443. Helprobleman procedus (6401 ap. 1660) 444. Helprophilate ap. Helprobleman procedus (6401 ap. 1660) 445. Helprobleman procedus (6401 ap. 1660) 446. Helprophilate ap. Helprophilate ap. Helprobleman procedus (6401 ap. 1660) 447. Helprobleman procedus (6401 ap. 1660) 448. Helprophilate ap. Helprophilate a				Υ
406. Genus (6702 sp. 16733 407. Genus (6802 sp. 1680 408. Genus (6813 sp. 1681 409. Genus (6813 sp. 1681 410. Genus (6813 sp. 1681 411. Genus (6813 sp. 1683 411. Genus (6813 sp. 1683 412. Genus (6813 sp. 1683 413. Genus (6813 sp. 1686) 414. Genus (6813 sp. 1686) 415. Genus (6813 sp. 1686) 416. Genus (6813 sp. 1686) 417. Genus (6813 sp. 1688) 418. Genus (6813 sp. 1688) 419. Genus (6813 sp. 1688) 419. Genus (6813 sp. 1688) 420. Genus (6813 sp. 1688) 421. Genus (6813 sp. 1688) 422. Genus (6813 sp. 1688) 423. Genus (6813 sp. 1688) 424. Genus (6813 sp. 1688) 425. Genus (6813 sp. 1688) 426. Genus (6813 sp. 1688) 427. Genus (6813 sp. 1688) 428. Genus (6813 sp. 1688) 429. Genus (6813 sp. 1688) 429. Genus (6813 sp. 1688) 421. Genus (6813 sp. 1688) 422. Genus (6813 sp. 1688) 423. Genus (6813 sp. 1688) 424. Genus (6813 sp. 1688) 425. Genus (6813 sp. 1688) 426. Genus (6813 sp. 1688) 427. Genus (6813 sp. 1688) 428. Genus (6813 sp. 1688) 429. Genus (6813 sp. 1688) 430. Genus (6813 sp. 1688) 431. Genus (6813 sp. 1688) 432. Genus (6813 sp. 1688) 433. Hencompaignes (6813 sp. 1688) 434. Hencompaignes (6813 sp. 1688) 435. Hencompaignes (6813 sp. 1688) 446. Hencompaignes (6813 sp. 1688) 447. Hencompaignes (6813 sp. 1688) 448. Hencompaignes (6813 sp. 1688) 449. Hencompaignes (6813 sp. 1689)				
406. Genate (SVP4 sp. 16794 407. Genate (SVP4 sp. 1690) 408. Genate (SVP1 sp. 1600) 409. Genate (SVP1 sp. 1600) 410. Genate (SVP4 sp. 1640) 411. Genate (SVP4 sp. 1640) 412. Genate (SVP4 sp. 1640) 413. Genate (SVP4 sp. 1640) 414. Genate (SVP4 sp. 1640) 415. Genate (SVP4 sp. 1640) 416. Genate (SVP4 sp. 1640) 417. Genate (SVP4 sp. 1640) 418. Genate (SVP4 sp. 1640) 419. Genate (SVP4 sp. 1640) 419. Genate (SVP4 sp. 1640) 419. Genate (SVP4 sp. 1640) 410. Genate (SVP4 sp. 1642) 420. Genate (SVP4 sp. 1642) 421. Genate (SVP4 sp. 1642) 422. Genate (SVP4 sp. 1642) 423. Genate (SVP4 sp. 1642) 424. Genate (SVP4 sp. 1642) 425. Genate (SVP4 sp. 1642) 426. Genate (SVP4 sp. 1642) 427. Genate (SVP4 sp. 1642) 428. Genate (SVP4 sp. 1642) 429. Genate sp. 1647) 420. Genate sp. 1647 431. Genate sp. 1647 430. Genate sp. 1647 431. Genate sp. 1647 432. Genate sp. 1647 433. Heterote sp. 1647 444. Heterotype sp. 16433 445. Heterote sp. 1644 446. Heterothiste sp. 1649 447. Heterotype sp. 16433 448. Heterothiste sp. 1649 449. Heterothiste sp. 1649 449. Heterothiste sp. 1649 441. Heterothiste sp. 1649 446. Heterothiste sp. 1649 447. Heterothiste sp. 1649 448. Hydromethiste sp. 1649 449. Hydromethiste sp. 1649 449. Hydromethiste sp. 1649 440. Heterothiste sp. 1647 441. Least sp. 1627		·		Υ
407. Garus felt as, felt file as felt file a		,		
409. Genus (ed.18 ap. 163 l 411. Genus (ed.37 ap. 163 l 411. Genus (ed.37 ap. 163 l 411. Genus (ed.37 ap. 163 l 412. Genus (ed.37 ap. 163 l 413. Genus (ed.39 ap. 168 l 414. Genus (ed.39 ap. 168 l 415. Genus (ed.39 ap. 168 l 416. Genus (ed.39 ap. 168 l 416. Genus (ed.39 ap. 168 l 417. Genus (ed.39 ap. 168 l 418. Genus (ed.39 ap. 169 l 419. Genus (ed.39 ap. 169 l 419. Genus (ed.39 ap. 169 l 420. Genus (ed.39 ap. 169 l 421. Genus (ed.39 ap. 169 l 422. Genus (ed.39 ap. 169 l 422. Genus (ed.39 ap. 169 l 423. Genus (ed.39 ap. 169 l 424. Genus (ed.39 ap. 169 l 425. Genus (ed.39 ap. 169 l 426. Genus (ed.39 ap. 169 l 427. Genus (ed.39 ap. 169 l 428. Genus (ed.39 ap. 169 l 429. Genus (ed.39 ap. 169 l 439. Genus (ed.39 ap. 169 l 439. Genus (ed.39 ap. 169 l 430. Genus (ed.39 ap. 169 l 431. Genus (ed.39 ap. 169 l 432. Genus (ed.39 ap. 169 l 433. Genus (ed.39 ap. 169 l 434. Genus (ed.39 ap. 169 l 435. Halpitote ap. 169 l 436. Halpitote ap. 169 l 437. Halpitote ap. 169 l 438. Halpitote ap. 169 l 439. Halpitote ap. 169 l 441. Helentruy s. p. 169 l 441. Helentruy s. p. 169 l 442. Helentruy s. p. 169 l 443. Helentrus semilis Helentrus (ed. 14 l 444. Helentrus semilis helentrus (ed. 14 l 445. Hydrometica ep. 149 l 446. Hydrometica ep. 149 l 447. Hydrometica ep. 149 l 448. Hydrometica ep. 149 l 449. Hydrometica ep. 149 l 449. Hydrometica ep. 149 l 440. Hydrometica ep. 149 l 441. Helentrus ep. 169 l 442. Helentrus ep. 169 l 443. Hydrometica ep. 149 l 444. Hydrometica ep. 149 l 445. Hydrometica ep. 149 l 446. Hydrometica ep. 149 l 447. Hydrometica ep. 149 l 448. Hydrometica ep. 149 l 449. Hydrometica ep. 149 l 440. Hydrometica ep. 149 l 441. Helentrus ep. 149 l 442. Hydrometica ep. 149 l 443. Hydrometica ep. 149 l 444. Hydrometica ep. 149 l 445. Hydrometica ep. 149 l 446. Hydrometica ep. 149 l 447. Hydrometica ep. 149 l 448. Hydrometica ep. 149 l 449. Hydrometica ep. 149 l 449. Hydrometica ep. 149 l 440. Hydrometica ep. 149 l 441. Hydrometica ep. 149 l 442. Hydrometica ep. 149 l 443. Lanceta ep. 140 l 444. Lanceta ep. 140 l 445. Lan				
410. Genus fc83 sp. fc83 r . fc847 sp. fc847 s				
411. Genus (6937 sp. 1680 r.) 1412. Genus (6930 sp. 1686 sp. 1688		· ·		
412. Genus (6940 gp. 1690 gp.		·		
413. Genus (6955 sp. 1695 p. 1695 p. 1696 f. Genus (695 sp. 1696 f. Genus (695 sp. 1696 f. Genus (697 sp. 1697 f. Genus (695 sp. 1690 f. Genus (697 sp. 1690 f. Genus (698 sp. 1698 f. Genus sp. 1698				
414. Genus 1689 pp. 1689 4 415. Genus 1689 pp. 1689 4 416. Genus 1689 pp. 1690 4 417. Genus 1691 pp. 1691 6 419. Genus 1693 pp. 1691 6 419. Genus 1692 pp. 1692 4 420. Genus 1698 pp. 1698 6 421. Genus 1698 pp. 1698 6 422. Genus 1698 pp. 1698 6 423. Genus 1698 pp. 1698 6 424. Genus 1698 pp. 1698 6 425. Genus 1698 pp. 1698 6 426. Genus 1698 pp. 1698 7 427. Genus 1698 pp. 1698 7 428. Genus 1698 pp. 1627 7 428. Genus 1698 pp. 1627 7 429. Genus 1698 pp. 1627 7 430. Genus 1698 pp. 1627 7 431. Genus 1698 pp. 1627 8 431. Genus 1698 pp. 1627 8 432. Genus 1698 pp. 1627 8 433. Genus 1698 pp. 1627 8 434. Genus 1698 pp. 1627 8 435. Halpilides pp. 1698 pp. 1				
416. Genus (607 sp. fe90 417. Genus (600 sp. fe90 418. Genus (601 sp. fe90 419. Genus (621 sp. fe90 420. Genus (628 sp. fe92 sp. fe92 sp. fe92 sp. fe92 sp. fe92 sp. fe93 sp.	414.			
417. Gerus fc90 sp. fc90 418. Gerus fc91 sp. fc920 419. Gerus fc92 sp. fc920 420. Gerus fc92 sp. fc920 421. Gerus fc95 sp. fc95 422. Gerus fc95 sp. fc95 422. Gerus fc95 sp. fc966 423. Gomphide sp. 424. Gorilees sp. fc338 425. Gorilees sp. fc1470 425. Gorilees sp. fc133 426. Gorilees sp. fc127 428. Gorilees sp. fc127 428. Gorilees sp. fc377 429. Gorilees sp. fc971 430. Gorilees sp. fc972 431. Gorilees sp. fc187 432. Gorilees sp. fc187 433. Gorilees sp. fc187 434. Gorilees sp. fc187 435. Holpitides sp. 437. Halpitides sp. 438. Halpitides sp. 439. Heliomystis sp. fc663 440. Herincordilities sp. 439. Heliomystis sp. fc663 440. Herincordilities sp. 441. Helieromys sp. fc337 442. Helieromys sp. fc367 443. Heliorides sp. 444. Helieromys sp. fc363 440. Herincordilities sp. 447. Helioromys sp. fc363 448. Hydramides sp. 447. Hydrophildes sp. 448. Hydramides sp. 447. Hydrophildes sp. 448. Hydrophildes sp. 447. Hydrophildes sp. 448. Hydrophildes sp. 449. Hydrophildes sp. 449. Hydrophildes sp. 441. Hydrophildes sp. 442. Helioromys sp. fc363 443. Hydrophildes sp. 444. Hydrophildes sp. 445. Hydrophildes sp. 446. Hydromides sp. 447. Hydrophildes sp. 448. Hydrophildes sp. 449. Lanyona browjess 450. Lanyona browjess 451. Lanyona browjess	415.	Genus fc86 sp. fc86		
418. Genus (c916 sp. fc916 419. Genus (c927 sp. fc927) 420. Genus (c928 sp. fc928) 421. Genus (c95 sp. fc956) 422. Genus (c95 sp. fc956) 423. Gomphidee sp. 424. Goriese sp. fc7470 425. Goriese sp. fc233 426. Goriese sp. fc233 427. Goriese sp. fc237 428. Goriese sp. fc237 429. Goriese sp. fc3017 429. Goriese sp. fc3017 429. Goriese sp. fc3017 431. Goriese sp. fc371 432. Goriese sp. fc372 433. Gripopterygides sp. fc314 434. Gyrinides sp. fc367 435. Halipitian sp. fc77 431. Halipitian sp. fc77 431. Goriese vocars 432. Goriesice sp. fc361 433. Girpopterygides sp. 434. Gyrinides sp. fc361 435. Halipitian sp. fc676 436. Halipotitianus similis 447. Halipotitianus similis 448. Herrordus sp. fc683 440. Herrordus sp. fc837 441. Heteronyx sp. fc347 442. Herroryx sp. fc363 444. Herrordus sp. fc767 445. Hydroreitides sp. 446. Hydrometride sp. 447. Hydrophildos sp. 448. Hydrophildos sp. 449. Hydrophildos sp. 449. Hydrophildos sp. 441. Heteronyx sp. fc363 444. Hydrophildos sp. 445. Lapona brevipes 446. Hydrometrides sp. 457. Lapona brevipes 458. Lancetes lancedelus 459. Lancetes lancedelus 450. Lancetes lancedelus 451. Laxtes sp. fc27				
419. Genus Fc87 ap. fc821 420. Genus Fc828 p. fc928 421. Genus Fc868 p. fc986 422. Genus Fc868 p. fc986 423. Genybidae sp. 424. Geniea sp. fc1470 425. Geniea sp. fc1470 425. Geniea sp. fc235 427. Geniea sp. fc235 427. Geniea sp. fc27 428. Geniea sp. fc3017 49. Geniea sp. fc3017 49. Geniea sp. fc3017 49. Geniea sp. fc3017 49. Geniea sp. fc871 490. Geniea sp. fc872 431. Geniea sp. fc1861 432. Geniea sp. fc1861 433. Gripcper ygidae sp. 435. Helipfidae sp. 436. Harpobiltacus pheessclus 437. Harpobiltacus pheessclus 438. Helionystis sp. fc663 440. Hemicorduliidae sp. 441. Heteronyx sp. fc347 442. Heteronyx sp. fc347 443. Herodus sp. fc47 444. Heteronyx sp. fc347 445. Hydrophilidae sp. 446. Hydrophilidae sp. 447. Hydrophilidae sp. 448. Hydrophilidae sp. 449. Hydrophilidae sp. 441. Heteronyx sp. fc347 442. Heteronyx sp. fc347 443. Herodus sp. fc767 444. Hydrophilidae sp. 447. Hydrophilidae sp. 448. Hydrophilidae sp. 449. Hydrophilidae sp. 441. Hydrophilidae sp. 442. Laxta sp. fc27				
420. Genus (c928 sp. fc958 421. Genus (c938 sp. fc968 422. Genus (c969 sp. fc968 423. Gomphidae sp. 424. Goniaea sp. fc170 425. Goniaea sp. fc233 426. Goniaea sp. fc233 427. Goniaea sp. fc235 427. Goniaea sp. fc236 427. Goniaea sp. fc272 428. Goniaea sp. fc27 429. Goniaea sp. fc871 430. Goniaea sp. fc872 431. Goniaea sp. fc872 431. Goniaea vocans 432. Goniaea vocans 433. Gripopterygidae sp. 434. Gyrinidae sp. 435. Halipidae sp. 436. Halipidae sp. 437. Harpobitacus similis 438. Hebridae sp. fc663 440. Hemcortuliidae sp. 441. Heteronyx sp. fc647 442. Heteronyx sp. fc647 444. Heteronyx sp. fc347 444. Heteronyx sp. fc347 444. Heteronyx sp. fc347 445. Hydraeidae sp. 446. Hydrometridae sp. 447. Hydrophidae sp. 448. Hydrophidae sp. 449. Hydrophidae sp. 441. Heteronyx sp. fc347 442. Heteronyx sp. fc347 443. Hydrophidae sp. 444. Hydrophidae sp. 445. Hydrometridae sp. 446. Hydrometridae sp. 447. Hydrophidae sp. 448. Hydrophidae sp. 449. Hydrophidae sp. 449. Hydrophidae sp. 440. Hydrometridae sp. 441. Hydrophidae sp. 442. Lampona browpos 443. Lancies lancie				
421. Genus fc96 sp. fc96 422. Genus fc966 sp. fc966 423. Genphidae sp. 424. Goniaea sp. fc1470 425. Goniaea sp. fc233 426. Goniaea sp. fc235 427. Goniaea sp. fc272 428. Goniaea sp. fc277 429. Goniaea sp. fc871 430. Goniaea sp. fc871 431. Goniaea v. fc872 433. Goniaea v. fc872 434. Goniaea v. fc872 435. Halipildae sp. 436. Harpobitacus pheeoscius 437. Harpobitacus similis 438. Habridae sp. 438. Habridae sp. 439. Heliomystis sp. fc663 440. Hemicorduliidae sp. 441. Haterany: sp. fc347 442. Heterany: sp. fc347 443. Hierodula sp. fc767 444. Heterony: sp. fc363 444. Heyorehidae sp. 445. Hydraenidae sp. 446. Hydronetridae sp. 447. Hydraenidae sp. 448. Hejordula sp. fc767 449. Heterony: sp. fc363 440. Hydraenidae sp. 441. Hierodula sp. fc767 442. Heterony: sp. fc363 443. Hierodula sp. fc767 444. Hydraenidae sp. 446. Hydronetridae sp. 447. Hydraenidae sp. 448. Hydraenidae sp. 449. Hycrophilidae sp. 441. Hydraenidae sp. 442. Laxta sp. fc27				
423. Gomphidae sp. 12470 424. Goniaea sp. 1c4370 425. Goniaea sp. 1c233 426. Goniaea sp. 1c233 427. Goniaea sp. 1c235 427. Goniaea sp. 1c236 427. Goniaea sp. 1c272 428. Goniaea sp. 1c8017 429. Goniaea sp. 1c871 430. Goniaea sp. 1c872 431. Goniaea sp. 1c872 432. Goniaoide sp. 1c786 432. Goniaoide sp. 1c786 433. Gripopergidae sp. 434. Gyrinidae sp. 435. Halipilidae sp. 436. Harpobittacus similis 437. Hapobittacus similis 438. Hebridae sp. 449. Heliomystis sp. 1c633 440. Hemicorduliidae sp. 441. Heteronyx sp. 1c336 442. Heteronyx sp. 1c337 443. Heurodes turnitus 444. Heteronyx sp. 1c363 443. Heurodes turnitus 444. Heyorphilidae sp. 445. Hydraenidae sp. 446. Hydrometridae sp. 447. Hydraphilidae sp. 448. Hydrophilidae sp. 448. Hydrophilidae sp. 449. Hydraenidae sp. 441. Hydraenidae sp. 445. Hydraenidae sp. 446. Hydrometridae sp. 447. Hydraenidae sp. 448. Hydrophilidae sp. 449. Hydraenidae sp. 441. Higher sp. 442. Heteronyx sp. 1c363 443. Huncoes turnitus 444. Hydraenidae sp. 445. Hydraenidae sp. 446. Hydraenidae sp. 447. Hydraenidae sp. 448. Hydraenidae sp.	421.			
424. Goniaea sp. fc233 426. Goniaea sp. fc235 427. Goniaea sp. fc235 427. Goniaea sp. fc272 428. Goniaea sp. fc3017 429. Goniaea sp. fc3017 430. Goniaea sp. fc872 431. Goniaea sp. fc872 431. Goniaea sp. fc872 432. Goniaeidea sp. fc1861 433. Gripopterygidea sp. 434. Gyrinidae sp. 435. Halipidae sp. 436. Harpobittacus similis 437. Harpobittacus similis 438. Hebridae sp. 439. Heliomydis sp. fc63 440. Hemicordulidae sp. 441. Heteronyx sp. fc363 440. Hemicordulidae sp. 441. Heteronyx sp. fc363 442. Heteronyx sp. fc367 445. Hydraenidae sp. 446. Hydraenidae sp. 447. Hydrophilidae sp. 448. Hydrophilidae sp. 448. Hydrophilidae sp. 449. Hyocephalus auprupuus 450. Hynidae sp. 451. Isopeda leishmanni 452. Lampena brevipes 453. Lancetes lanceolutus 454. Laxta sp. fc27	422.	Genus fc986 sp. fc986		
425. Goniaea sp. fc233 426. Goniaea sp. fc235 427. Goniaea sp. fc272 428. Goniaea sp. fc3017 429. Goniaea sp. fc871 430. Goniaea sp. fc872 431. Goniaea vocans 432. Goniaeia vocans 433. Gripoptenygidea sp. 434. Gymnidea sp. 435. Haliplidae sp. 436. Harpobittacus similis 437. Harpobittacus similis 438. Hebridae sp. 439. Helionystis sp. fc663 440. Hemiconfulliidae sp. 441. Heteronyx sp. fc3347 442. Heteronyx sp. fc337 443. Heurodes turitus 444. Hierodula sp. fc767 445. Hydraenidae sp. 446. Hydrometidae sp. 447. Hydraphilidae sp. 448. Hydrometidae sp. 449. Hydrophilidae sp. 441. Hierodula sp. fc767 445. Hydraenidae sp. 446. Hydrometidae sp. 447. Hydrophilidae sp. 448. Hydrophilidae sp. 449. Hyocophalus auprugnus 450. Hyridae sp. 451. Isopeda leishmanni 452. Lampena brevipes 453. Lancetes lancoolatus 454. Laxta sp. fc27				
426. Goniaea sp. fc272 427. Goniaea sp. fc272 428. Goniaea sp. fc3017 429. Goniaea sp. fc871 430. Goniaea sp. fc872 431. Goniaea vocans 432. Goniaea vocans 432. Goniaeiae vocans 433. Gripopterygidae sp. 435. Haliplidae sp. 436. Harpobittacus similis 437. Harpobitacus similis 438. Hebridae sp. 439. Helicomystis sp. fc663 440. Hemicorduliidae sp. 441. Heteronyx sp. fc347 442. Heteronyx sp. fc347 442. Heteronyx sp. fc363 443. Heurodes turritus 444. Hierodula sp. fc767 445. Hydraenidae sp. 446. Hydroeniidae sp. 447. Hydraenidae sp. 448. Hydrophilidae sp. 449. Hyocophalus auprugnus 450. Hydroeniidae sp. 451. Isopeda leishmanni 452. Lampona brevipes 453. Lancetes lanceolatus 454. Laxte sp. fc27		·		
427. Goniaea sp. fc272 428. Goniaea sp. fc3017 429. Goniaea sp. fc871 430. Goniaea sp. fc872 431. Goniaea sp. fc872 432. Goniaeid sp. fc1261 433. Gripopterygidae sp. 434. Gyrinidae sp. 435. Haliplidae sp. 436. Harpobitacus phaeoscius 437. Harpobitacus similis 438. Hebridae sp. 439. Heliomystis sp. fc663 440. Hemicorduliidae sp. 441. Heteronyx sp. fc347 442. Heteronyx sp. fc363 443. Heivodes turritus 444. Hierodus sp. fc767 445. Hydraeniidae sp. 446. Hydrometridae sp. 447. Hydrophilidae sp. 448. Hydrophilidae sp. 449. Hydrophilidae sp. 441. Isspeda leishmanni 450. Hydrophilidae sp. 441. Larta sp. fc767				
428. Goniaea sp. fc3017 429. Goniaea sp. fc871 430. Goniaea sp. fc872 431. Goniaea vocans 432. Goniaea vocans 433. Gripopterpyidae sp. 434. Gyrinidae sp. 435. Halipildae sp. 436. Harpohittacus simalus 437. Harpohittacus simalus 438. Hebridae sp. 439. Heliomystis sp. fc663 440. Hemicordulidae sp. 441. Helteronyx sp. fc347 442. Heteronyx sp. fc363 443. Heurodes turritus 444. Hierodula sp. fc767 445. Hydraenidae sp. 446. Hydrometridae sp. 447. Hydrophilidae sp. 448. Hydrophilidae sp. 449. Hydrophilidae sp. 449. Hydrophilidae sp. 441. Hydrophilidae sp. 445. Laxta sp. fc27				
430. Goniaea sp. fc872 431. Goniaea vocans 432. Goniaeidea sp. fc1261 433. Gripoptergidae sp. 434. Gyrinidae sp. 435. Halipidae sp. 436. Harpobittacus phaeoscius 437. Hapobittacus similis 438. Hebridae sp. 439. Heliomysis sp. fc663 440. Hemicordulidae sp. 441. Heteronyx sp. fc347 442. Heteronyx sp. fc363 443. Heurodes turrius 444. Hierodula sp. fc767 445. Hydraenidae sp. 446. Hydropfilidae sp. 448. Hydropfilidae sp. 449. Hyocephalus auprugnus 450. Hyridae sp. 451. Isopeda leishmanni 452. Lampona brevipes 453. Lancetes lanceolatus 454. Laxta sp. fc27		·		Υ
431. Goniaea vocans 432. Goniaeidea sp. fc1261 433. Gripopterygidea sp. 434. Gyrinidea sp. 435. Haliplidea sp. 436. Harpobittacus similis 437. Hapobittacus similis 438. Hebridea sp. 439. Heliomysiis sp. fc663 440. Hemicorduliidae sp. 441. Heteronyx sp. fc347 442. Heteronyx sp. fc363 443. Heurodes turrius 444. Hierodula sp. fc767 445. Hydraenidae sp. 446. Hydrometridae sp. 447. Hydrophilidae sp. 448. Hydrophilidae sp. 449. Hyocephalus auprugnus 450. Hyridae sp. 451. Isopeda leishmanni 452. Lampona brevipes 453. Lancetes lanceolatus 454. Laxta sp. fc27	429.	Goniaea sp. fc871		
432. Goniaoidea sp. fc1261 433. Gripopterygidae sp. 434. Gyrinidae sp. 435. Halipidae sp. 436. Harpobitacus similis 437. Harpobitacus similis 438. Hebridae sp. 440. Hemicordullidae sp. 441. Heteronyx sp. fc363 443. Heurodes turritus 444. Hierodula sp. fc767 445. Hydraenidae sp. 446. Hydrophilidae sp. 447. Hydrophilidae sp. 448. Hydrophilidae sp. 449. Hyocephalus auprugnus 450. Hynridae sp. 451. Isopeda leishmanni 452. Lampona brevipes 453. Lancetes lanceolatus 454. Laxta sp. fc27				
433. Gripopterygidae sp. 434. Gyrinidae sp. 435. Halipildae sp. 436. Harpobittacus phaeoscius 437. Harpobittacus similis 438. Hebridae sp. 439. Heliomystis sp. fc663 440. Hemicordulidae sp. 441. Heteronyx sp. fc367 442. Heteronyx sp. fc363 443. Heurodes turritus 444. Hierodula sp. fc767 445. Hydraenidae sp. 446. Hydrometridae sp. 447. Hydroptilidae sp. 448. Hydroptilidae sp. 449. Hyocephalus auprugnus 450. Hyriidae sp. 451. Isopeda leishmanni 452. Lampona brevipes 453. Lancetes lanceolatus 454. Laxta sp. fc27				
434. Gyrinidae sp. 435. Haliplidae sp. 436. Harpobitacus similis 437. Harpobitacus similis 438. Hebridae sp. 439. Heliomystis sp. fc663 440. Hemicorduliidae sp. 441. Heteronyx sp. fc347 442. Heteronyx sp. fc363 443. Heurodes turritus 444. Hierodula sp. fc767 445. Hydraenidae sp. 446. Hydroentridae sp. 447. Hydrophilidae sp. 448. Hydroptilidae sp. 449. Hyocephalus auprugnus 450. Hyriidae sp. 451. Isopeda leishmanni 452. Lampona brevipes 453. Lancetes lanceolatus 454. Laxta sp. fc27				
435. Haliplidae sp. 436. Harpobittacus phaeoscius 437. Harpobittacus similis 438. Hebridae sp. 439. Heliomystis sp. fc663 440. Hemicorduliidae sp. 441. Heteronyx sp. fc347 442. Heleronyx sp. fc363 443. Heurodes turritus 444. Hierodal surritus 444. Hierodal sp. fc767 445. Hydraenidae sp. 446. Hydrometridae sp. 447. Hydrophilidae sp. 448. Hydrophilidae sp. 449. Hyocephalus auprugnus 450. Hyriidae sp. 451. Isopeda leishmanni 452. Lampona brevipes 453. Lancetes lanceolatus 454. Laxta sp. fc27				
436. Harpobittacus phaeoscius 437. Harpobittacus similis 438. Hebridae sp. 439. Heliomystis sp. fc663 440. Hemicorduliidae sp. 441. Heteronyx sp. fc347 442. Heteronyx sp. fc363 443. Heurodes turritus 444. Hierodula sp. fc767 445. Hydraenidae sp. 446. Hydrometridae sp. 447. Hydrophilidae sp. 448. Hydrophilidae sp. 449. Hyocephalus auprugnus 450. Hyriidae sp. 451. Isopeda leishmanni 452. Lampona brevipes 453. Lancetes lanceolatus 454. Laxta sp. fc27				
438. Hebridae sp. 439. Heliomystis sp. fc663 440. Hemicorduliidae sp. 441. Heteronyx sp. fc347 442. Heteronyx sp. fc363 443. Heurodes turritus 444. Hierodula sp. fc767 445. Hydraenidae sp. 446. Hydrometridae sp. 447. Hydroptiliidae sp. 448. Hydroptilidae sp. 449. Hyocephalus auprugnus 450. Hyriidae sp. 451. Isopeda leishmanni 452. Lampona brevipes 453. Lancetes lanceolatus 454. Laxta sp. fc27	436.			
439. Heliomystis sp. fc663 440. Hemicorduliidae sp. 441. Heteronyx sp. fc347 442. Heteronyx sp. fc363 443. Heurodes turritus 444. Hierodula sp. fc767 445. Hydraenidae sp. 446. Hydrophilidae sp. 447. Hydrophilidae sp. 448. Hydroptilidae sp. 449. Hyocephalus auprugnus 450. Hyriidae sp. 451. Isopeda leishmanni 452. Lampona brevipes 453. Lancetes lanceolatus 454. Laxta sp. fc27		· ·		
440. Hemicorduliidae sp. 441. Heteronyx sp. fc347 442. Heteronyx sp. fc363 443. Heurodes turritus 444. Hierodula sp. fc767 445. Hydraenidae sp. 446. Hydrometridae sp. 447. Hydrophilidae sp. 448. Hydrophilidae sp. 449. Hycephalus auprugnus 450. Hyriidae sp. 451. Isopeda leishmanni 452. Lampona brevipes 453. Lancetes lanceolatus 454. Laxta sp. fc27				
441. Heteronyx sp. fc347 442. Heteronyx sp. fc363 443. Heurodes turritus 444. Hierodula sp. fc767 445. Hydraenidae sp. 446. Hydrometridae sp. 447. Hydrophilidae sp. 448. Hydroptilidae sp. 449. Hyocephalus auprugnus 450. Hyriidae sp. 451. Isopeda leishmanni 452. Lampona brevipes 453. Lancetes lanceolatus 454. Laxta sp. fc27		• •		
442. Heteronyx sp. fc363 443. Heurodes turritus 444. Hierodula sp. fc767 445. Hydraenidae sp. 446. Hydrophilidae sp. 447. Hydrophilidae sp. 448. Hydroptilidae sp. 449. Hyocephalus auprugnus 450. Hyriidae sp. 451. Isopeda leishmanni 452. Lampona brevipes 453. Lancetes lanceolatus 454. Laxta sp. fc27				
443. Heurodes turritus 444. Hierodula sp. fc767 445. Hydraenidae sp. 446. Hydrometridae sp. 447. Hydrophilidae sp. 448. Hydroptilidae sp. 449. Hyocephalus auprugnus 450. Hyriidae sp. 451. Isopeda leishmanni 452. Lampona brevipes 453. Lancetes lanceolatus 454. Laxta sp. fc27				
445. Hydraenidae sp. 446. Hydrometridae sp. 447. Hydrophilidae sp. 448. Hydroptilidae sp. 449. Hyocephalus auprugnus 450. Hyriidae sp. 451. Isopeda leishmanni 452. Lampona brevipes 453. Lancetes lanceolatus 454. Laxta sp. fc27				
446. Hydrometridae sp. 447. Hydrophilidae sp. 448. Hydroptilidae sp. 449. Hyocephalus auprugnus 450. Hyriidae sp. 451. Isopeda leishmanni 452. Lampona brevipes 453. Lancetes lanceolatus 454. Laxta sp. fc27				
447. Hydrophilidae sp. 448. Hydroptilidae sp. 449. Hyocephalus auprugnus 450. Hyriidae sp. 451. Isopeda leishmanni 452. Lampona brevipes 453. Lancetes lanceolatus 454. Laxta sp. fc27				
448. Hydroptilidae sp. 449. Hyocephalus auprugnus 450. Hyriidae sp. 451. Isopeda leishmanni 452. Lampona brevipes 453. Lancetes lanceolatus 454. Laxta sp. fc27				
449. Hyocephalus auprugnus 450. Hyriidae sp. 451. Isopeda leishmanni 452. Lampona brevipes 453. Lancetes lanceolatus 454. Laxta sp. fc27				
450. Hyriidae sp. 451. Isopeda leishmanni 452. Lampona brevipes 453. Lancetes lanceolatus 454. Laxta sp. fc27				
452. Lampona brevipes 453. Lancetes lanceolatus 454. Laxta sp. fc27				
453. Lancetes lanceolatus 454. Laxta sp. fc27				
454. Laxta sp. fc27				
	404.	Lαλία δβ. IC27		Name and Advanced







	Name ID	Species Name	Naturalised C	onservation Code	¹ Endemic To Query Area
455.		Leptoceridae sp.			
456.		Leptophlebiidae sp.			
457.		Lestidae sp.			
458.		Libellulidae sp.			
459.		Longepi woodman			
460. 461.		Lyncestis melanoschista Moganodagrippidae sp			
461.		Megapodagrionidae sp. Melobasis sp. fc701			
463.		Mesoveliidae sp.			
464.		Metriorrhynchus sp. fc99			
465.		Missulena hoggi			
466.		Mituliodon tarantulinus			
467.		Moerarchis clathrella			
468.		Myrmecia analis			
469.		Myrmecia sp. fc252			
470.		Myrmecia sp. fc408			
471.		Myrmecia vindex			.,
472. 473.		Neohyborrhynchus sp. fc814 Nerthra sp. fc1567			Y
473. 474.		Notonectidae sp.			
474.		Ochrogaster sp. fc10			
476.		Ochrogaster sp. fc2655			
477.		Ochrogaster sp. fc7			
478.		Oenochroma cerasiplaga			
479.		Oenochroma sp. fc31			
480.		Oenosandra boisduvalii			
481.		Oligochaeta sp.			
482.		Olios diana			
483.		Olios sp. fc939			
484. 485.		Onosandrus sp. fc526 Onychohydrus scutellaris			
486.		Ophion sp. fc87			
487.		Opodiphthera helena			
488.		Orthocladiinae sp.			
489.		Oxyops fasciata			
490.		Oxyops pictipennis			
491.	33988	Pachysaga munggai (cricket)		P3	
492.		Palaemonidae sp.			
493.		Pantydia sp. fc329			
494. 495.		Pantydia sp. fc388			
495. 496.		Pantydia sp. fc5 Parastacidae sp.			
497.		Paropsis sp. fc667			
498.		Paropsisterna sp. fc175			
499.		Persectania ewingii			
500.		Perthiidae sp.			
501.		Phallaria ophiusaria			
502.		Phaulacridium sp. fc293			
503.		Philopotamidae sp.			
504.		Photocephta cominunate			V
505. 506.		Phoracantha semipuncta Phyllotocus ustulatus			Y
506.		Planorbidae sp.			ī
508.		Platyzosteria sp. fc219			
509.		Platyzosteria sp. fc507			
510.		Platyzosteria sp. fc899			
511.		Podykipus leptoiuloides			
512.		Poecilasthena sp. fc2630			
513.		Pollanisus cupreus			
514.		Pollanisus sp. fc78			
515.		Polyphrades aesalon			
516. 517.		Polyzosteria sp. fc592 Prasinocyma sp. fc393			
517.		Proteuxoa pissonephra			
519.		Proteuxoa sp. fc2752			
520.		Ptomaphila lacrymosa			
521.		Rhantus suturalis			
522.		Richardsonianidae sp.			
523.		Sandava scitisigna			
524.		Scirtidae sp.			
				CONTROL OF THE PARTY OF THE PAR	







	Name ID	Species Name	Naturalised	Conservation Code	¹ Endemic To Query Area
525.		Semanopterus sp. fc1021			700
526.		Simuliidae sp.			
527.		Sorama bicolor			
528.		Sphaeriidae sp.			
529.		Spilosoma sp. fc445			
530.		Tabanidae sp.			
531.		Tanypodinae sp.			
532.		Tasmanicosa leuckartii			
533.		Telephlebiidae sp.			
534.		Thalamarchella alveola			
535.		Theridion mortuale			Υ
536.		Thiaridae sp.			
537.		Tipulidae sp.			
538.		Uresiphita ornithopteralis			
539.		Urodacus novaehollandiae			
540.		Venitae sp. Venator immansueta			
541. 542.		Venatrix pullastra			
542.		Xanthorhoe sp. fc42			
544.		Xanthorhoe sp. fc455			
545.		the dart sp. fc322			
546.		unidentifiable unidentifiable			
Mammal					
547.		Antechinus flavipes (Yellow-footed Antechinus)			
548.		Antechinus flavipes subsp. leucogaster (Yellow-footed Antechinus, Mardo)			
549.		Bettongia penicillata subsp. ogilbyi (Woylie, Brush-tailed Bettong)		Т	
550.		Canis lupus subsp. familiaris (Dog)	Y		
551.		Cercartetus concinnus (Western Pygmy-possum, Mundarda)			
552.		Chalinolobus gouldii (Gould's Wattled Bat)			
553. 554.		Chalinolobus morio (Chocolate Wattled Bat)		Т	
555.		Dasyurus geoffroii (Chuditch, Western Quoll) Falsistrellus mackenziei (Western False Pipistrelle)		Р4	
556.		Felis catus (Cat)	Y	P4	
557.		Hydromys chrysogaster (Water-rat)	T .	P4	
558.		Isoodon obesulus subsp. fusciventer (Quenda, Southern Brown Bandicoot)		P5	
559.		Macropus eugenii subsp. derbianus (Tammar Wallaby (WA subsp))		P5	
560.		Macropus fuliginosus (Western Grey Kangaroo)		10	
561.		Macropus irma (Western Brush Wallaby)		P4	
562.		Macrotis lagotis (Bilby, Dalgyte)		Т	
563.		Mormopterus planiceps (Southern Freetail-bat)			
564.		Mus musculus (House Mouse)	Υ		
565.	24042	Mustela putorius (European Polecat, Ferret)	Υ		
566.	24146	Myrmecobius fasciatus (Numbat, Walpurti)		Т	
567.	24194	Nyctophilus geoffroyi (Lesser Long-eared Bat)			
568.	24195	Nyctophilus gouldi (Gould's Long-eared Bat)			
569.	24085	Oryctolagus cuniculus (Rabbit)	Υ		
570.	34016	Ovis aries (Sheep)			
571.	25508	Phascogale tapoatafa (Brush-tailed Phascogale)			
572.	24099	Phascogale tapoatafa subsp. tapoatafa (Southern Brush-tailed Phascogale,		Т	
		Wambenger)			
573.		Pseudocheirus occidentalis (Western Ringtail Possum)		Т	
574.		Rattus rattus (Black Rat)	Υ		
575.		Setonix brachyurus (Quokka)		Т	
576.		Sminthopsis gilberti (Gilbert's Dunnart)			
577.		Sminthopsis griseoventer (Grey-bellied Dunnart)			
578. 570		Sus scrofa (Pig) Technology of a guide true (Short healted Eshidae)	Y		
579. 580		Tachyglossus aculeatus (Short-beaked Echidna) Tadarida australis (White-stringd Freetail-hat)			
580. 581		Tadarida australis (White-striped Freetail-bat) Trichosurus vulnecula subsp. vulnecula (Common Brushtail Possum)			
581. 582.		Trichosurus vulpecula subsp. vulpecula (Common Brushtail Possum) Vespadelus regulus (Southern Forest Bat)			
582.		Vulpes vulpes (Red Fox)	Y		
	27040	· super · super (roa r ox)			
Reptile					
584.		Acritoscincus trilineatus (Western Three-lined Skink)			
585.		Aprasia pulchella (Granite Worm-lizard)			
586.		Aprasia repens (Sand-plain Worm-lizard)			
587.		Christinus marmoratus (Marbled Gecko)			
588.		Cryptoblepharus buchananii			
589.		Ctenotus delli (Dell's Ctenotus, Darling Range Heath Ctenotus)		P4	
590.	25047	Ctenotus impar			
				Department	of Control







	Name ID	Species Name	Naturalised	Conservation Code	¹ Endemic To Query Area
591.	25049	Ctenotus labillardieri			
592.	41403	Diplodactylus calcicolus (South Coast Gecko)			
593.	44654	Diplodactylus lateroides (Speckled Stone Gecko)			
594.	24939	Diplodactylus polyophthalmus			
595.	25100	Egernia napoleonis			
596.	30919	Hemiergis gracilipes			
597.	25115	Hemiergis initialis subsp. initialis			
598.	25118	Hemiergis peronii subsp. tridactyla			
599.	25131	Lerista distinguenda			
600.	25154	Lerista microtis subsp. microtis			
601.	25184	Menetia greyii			
602.	25240	Morelia spilota subsp. imbricata (Carpet Python)		S	
603.	25192	Morethia obscura			
604.	25252	Notechis scutatus (Tiger Snake)			
605.	25253	Parasuta gouldii			
606.	25255	Parasuta nigriceps			
607.	24907	Pogona minor subsp. minor (Dwarf Bearded Dragon)			
608.	25259	Pseudonaja affinis subsp. affinis (Dugite)			
609.	25266	Simoselaps bertholdi (Jan's Banded Snake)			
610.	25519	Tiliqua rugosa			
611.	25207	Tiliqua rugosa subsp. rugosa			
612.	25218	Varanus gouldii (Bungarra or Sand Monitor)			
613.	25225	Varanus rosenbergi (Heath Monitor)			

- Conservation Codes
 T Rare or likely to become extinct
 X Presumed extinct
 IA Protected under international agreement
 S Other specially protected fauna
 1 Priority 1
 2 Priority 2
 3 Priority 3
 4 Priority 4
 5 Priority 5



¹ For NatureMap's purposes, species flagged as endemic are those whose records are wholely contained within the search area. Note that only those records complying with the search criterion are included in the calculation. For example, if you limit records to those from a specific datasource, only records from that datasource are used to determine if a species is restricted to the query area.

Appendix D – Flora data

Flora species list

Likelihood of occurrence assessment

Flora species recorded during the field survey

Family	Genus	Species	Status
Amaranthaceae	Ptilotus	drummondii subsp. drummondii	
Amaranthaceae	Ptilotus	manglesii	
Apiaceae	Xanthosia	atkinsoniana	
Apiaceae	Xanthosia	huegelii	
Asparagaceae	Chamaescilla	corymbsa	
Asparagaceae	Laxmannia	squarrosa	
Asparagaceae	Lomandra	?preissii	
Asparagaceae	Lomandra	caespitosa	
Asparagaceae	Thysanotus	dichotomus	
Asparagaceae	Thysanotus	multiflorus	
Asparagaceae	Thysanotus	patersonii	
Asteraceae	Brachyscome	iberidifolia	
Asteraceae	Cotula	turbinata	*
Asteraceae	Craspedia	variabilis	
Asteraceae	Helichrysum	luteoalbum	
Asteraceae	Hyalosperma	cotula	
Asteraceae	Hypochaeris	glabra	*
Asteraceae	Lagenophora	huegelii	
Asteraceae	Podolepis	gracilis	
Asteraceae	Ursinia	anthemoides	*
Asteraceae	Xerochrysum	bracteatum	
Campanulaceae	Isotoma	hypocrateriformis	
Campanulaceae	Wahlenbergia	sp.	
Casuarinaceae	Allocasuarina	fraseriana	
Casuarinaceae	Allocasuarina	humilis	
Centrolepidaceae	Centrolepis	aristata	
Cupressaceae	Callitris	pyramidalis	
Cyperaceae	Cyanthochaeta	avenacea	
Cyperaceae	Lepidosperma	leptostachyum	
Cyperaceae	Lepidosperma	pubisquameum	
Cyperaceae	Lepidosperma	sp.	

Family	Genus	Species	Status
Cyperaceae	Mesomelaena	tetragona	
Cyperaceae	Tetraria	octandra	
Cyperaceae	Tetraria	sp. Jarrah forest	
Dasypogonaceae	Dasypogon	bromeliifolius	
Dennstaedtiaceae	Pteridium	esculentum	
Dilleniaceae	Hibbertia	?spicata	
Dilleniaceae	Hibbertia	amplexicaulis	
Dilleniaceae	Hibbertia	commutata	
Dilleniaceae	Hibbertia	diamesogenos	
Dilleniaceae	Hibbertia	hypericoides subsp. hypericoides	
Dilleniaceae	Hibbertia	perfoliata	
Dilleniaceae	Hibbertia	pilosa	
Dilleniaceae	Hibbertia	racemosa	
Dilleniaceae	Hibbertia	silvestris	
Dilleniaceae	Hibbertia	vaginata	
Elaeocarpaceae	Tetratheca	sp.	
Ericaceae	Astroloma	ciliatum	
Ericaceae	Astroloma	pallidum	
Ericaceae	Conostephium	peundulum	
Ericaceae	Leucopogon	propinquus	
Ericaceae	Leucopogon	verticillatus	
Ericaceae	Styphelia	tenuiflora	
Euphorbiaceae	Monotaxis	grandiflora	
Fabaceae	Acacia	applanata	
Fabaceae	Acacia	browniana var endlicheri	
Fabaceae	Acacia	browniana var obscura	
Fabaceae	Acacia	celastrifolia	
Fabaceae	Acacia	drummondii subsp. candolleana	
Fabaceae	Acacia	drummondii subsp. drummondii	
Fabaceae	Acacia	extensa	

Family	Genus	Species	Status
Fabaceae	Acacia	insolita subsp. insolita	
Fabaceae	Acacia	latericola	
Fabaceae	Acacia	podalyrifolia	*
Fabaceae	Acacia	preissiana	
Fabaceae	Acacia	pulchella var. pulchella	
Fabaceae	Acacia	saligna	
Fabaceae	Acacia	sp.	
Fabaceae	Acacia	stenoptera	
Fabaceae	Acacia	pycnantha	*
Fabaceae	Bossiaea	aquifolium	
Fabaceae	Bossiaea	eriocarpa	
Fabaceae	Bossiaea	linophylla	
Fabaceae	Bossiaea	ornata	
Fabaceae	Callistachys	lanceolata	
Fabaceae	Chamaecytisus	palmensis	*
Fabaceae	Daviesia	costata	
Fabaceae	Daviesia	incrassata subsp. incrassata	
Fabaceae	Daviesia	longifolia	
Fabaceae	Daviesia	preissii	
Fabaceae	Gastrolobium	?bilobum	
Fabaceae	Gastrolobium	ebracteolatum	
Fabaceae	Gompholobium	capitatum	
Fabaceae	Gompholobium	knightianum	
Fabaceae	Gompholobium	marginatum	
Fabaceae	Gompholobium	ovatum	
Fabaceae	Gompholobium	polymorphum	
Fabaceae	Gompholobium	tomentosum	
Fabaceae	Hovea	chorizemifolia	
Fabaceae	Jacksonia	alata	
Fabaceae	Jacksonia	furcellata	
Fabaceae	Kennedia	coccinea	
Fabaceae	Kennedia	prostrata	

Family	Genus	Species	Status
Fabaceae	Labichea	punctata	
Fabaceae	Lotus	angustissimus	*
Fabaceae	Mirbelia	dilatata	
Fabaceae	Sphaeolobium	medium	
Fabaceae	Viminea	juncea	
Genianaceae	Centaurium	tenuiflorum	
Gonocarpaceae	Gonocarpus	cordiger	
Goodeniaceae	Dampiera	alata	
Goodeniaceae	Dampiera	linearis	
Goodeniaceae	Goodenia	sp.	
Goodeniaceae	Lechenaultia	biloba	
Goodeniaceae	Scaevola	calliptera	
Haemodoraceae	Anigozanthos	bicolor	
Haemodoraceae	Anigozanthos	manglesii	
Haemodoraceae	Conostylis	aculeata	
Haemodoraceae	Conostylis	pusilla	
Haemodoraceae	Conostylis	setigera	
Haemodoraceae	Haemodorum	laxum	
Haemodoraceae	Haemodorum	sp.	
Haemodoraceae	Haemodorum	spicatum	
Haemodoraceae	Phlebocarya	ciliata	
Haemodoraceae	Ptilotus	polystachyus	
Haloragaceae	Glischrocaryon	aureum	
Hemerocallidaceae	Agrostocrinum	hirsutum	
Hemerocallidaceae	Dianella	revoluta	
Iridaceae	Patersonia	babianoides	
Iridaceae	Patersonia	occidentalis var. occidentalis	
Iridaceae	Patersonia	pygmaea	
Iridaceae	Watsonia	sp.	*
Juncaceae	Juncus	pallidus	
Lamiaceae	Hemiandra	pungens	
Lamiaceae	Lachnostachys	albicans	

Family	Genus	Species	Status
Lamiaceae	Lavender	stoechas	*
Lauraceae	Cassytha	sp.	
Loranthaceae	Nuytsia	floribunda	
Myrtaceae	Astartea	scoparia	
Myrtaceae	Babingtonia	camphorosmae	
Myrtaceae	Callistemon	phoenicius	Planted/naturalised
Myrtaceae	Calothamnus	quadrifidus	
Myrtaceae	Calothamnus	rupestris	Planted/naturalised
Myrtaceae	Corymbia	callophylla	
Myrtaceae	Darwinia	oederoides	
Myrtaceae	Eucalyptus	marginata	
Myrtaceae	Eucalyptus	rudis subsp. rudis	
Myrtaceae	Eucalyptus	wandoo	
Myrtaceae	Hypocalymma	angustifolia	
Myrtaceae	Kunzea	ericifolia	
Myrtaceae	Kunzea	micrantha	
Myrtaceae	Kunzea	recurva	
Myrtaceae	Leptospermum	erubescens	
Myrtaceae	Leptospermum	laevigatum	*
Myrtaceae	Melaleuca	?trichophylla	
Myrtaceae	Melaleuca	incana	
Myrtaceae	Melaleuca	pauciflora	
Myrtaceae	Melaleuca	preissiana	
Myrtaceae	Melaleuca	rhapiophylla	
Myrtaceae	Melaleuca	viminea	
Myrtaceae	Pericalymma	elliptica	
Myrtaceae	Rinzia	sp.	
Myrtaceae	Taxandria	linearifolia	
Orchidaceae	Caladenia	sp.	
Orchidaceae	Disa	bracteata	*
Orchidaceae	Thelymitra	crinita	
Orobanchaceae	Bartsia	trixago	*

Family	Genus	Species	Status
Pittosporaceae	Billardiera	fraseri	
Pittosporaceae	Billardiera	fusiformis	
Poaceae	Aira	cupaniana	*
Poaceae	Amphipogon	laguroides	
Poaceae	Austrostipa	mollis	
Poaceae	Avena	barbata	*
Poaceae	Briza	maxima	*
Poaceae	Briza	minor	*
Poaceae	Eragrostis	?brownii	
Poaceae	Eragrostis	curvula	*
Poaceae	Neurachne	alopecuroidea	
Poaceae	Rytidosperma	sp.	
Poaceae	Tetrarrhena	laevis	
Polygalaceae	Comesperma	calymega	
Polygalaceae	Comesperma	virgatum	
Porantheraceae	Poranthera	huegelii	
Primulaceae	Lysimachia	arvensis	*
Primulaceae	Oenothera	sp.	
Proteaceae	Adenanthos	obovatus	
Proteaceae	Banksia	attenuata	
Proteaceae	Banksia	dallanneyi subsp. sylvestris	
Proteaceae	Banksia	grandis	
Proteaceae	Banksia	littoralis	
Proteaceae	Banksia	sessilis	
Proteaceae	Banksia	sphaerocarpa var. sphaerocarpa	
Proteaceae	Grevillea	bipinnatifida	
Proteaceae	Grevillea	quercifolia	
Proteaceae	Grevillea	ripicola	
Proteaceae	Hakea	amplexicaulis	
Proteaceae	Hakea	ceratophylla	
Proteaceae	Hakea	lissocarpha	

Family	Genus	Species	Status
Proteaceae	Hakea	marginata	
Proteaceae	Hakea	prostrata	
Proteaceae	Hakea	ruscifolia	
Proteaceae	Hakea	sulcata	
Proteaceae	Hakea	undulata	
Proteaceae	Hakea	varia	
Proteaceae	Persoonia	longifolia	
Proteaceae	Petrophile	linearis	
Proteaceae	Stirlingia	simplex	
Proteaceae	Synaphea	?gracillima	
Proteaceae	Synaphea	floribunda	
Proteaceae	Synaphea	hians	
Proteaceae	Synaphea	petiolaris ?subsp. petiolaris	
Proteaceae	Xylomelum	occidentale	
Ranunculaceae	Clematis	pubescens	
Restionaceae	Desmocladus	fasciculatus	
Restionaceae	Hypolaena	exsulca	
Restionaceae	Leptocarpus	?laxus	
Restionaceae	Lyginia	imberbis	
Restionaceae	Tremulina	tremula	
Rhamnaceae	Cryptandra	sp.	
Rhamnaceae	Trymalium	odoratissimum	
Rubiaceae	Opercularia	apiciflora	
Rutaceae	Boronia	crenulata subsp. crenulata	
Rutaceae	Phyllanthus	calycinus	
Stackhousiaceae	Stackhousia	huegelii	
Stackhousiaceae	Tripterococcus	brunonis	
Sterculiaceae	Thomasia	grandiflora	
Stylidiaceae	Stylidium	amoenum	
Stylidiaceae	Stylidium	brunonianum	
Stylidiaceae	Stylidium	calcaratum	
Stylidiaceae	Stylidium	piliferum	

Family	Genus	Species	Status
Thymeleaceae	Pimelea	ciliata subsp. ciliata	
Thymeleaceae	Pimelea	imbricata var piligera	
Thymeleaceae	Pimelea	rosea	
Xanthorrhoaceae	Xanthorrhoea	gracilis	
Xanthorrhoaceae	Xanthorrhoea	preissii	
Zamiaceae	Macrozamia	reidlei	

^{*} Denotes introduced or naturalised species

Flora Likelihood of Occurrence assessment guidelines

Likelihood of Occurrence	Guideline
Known	Species recorded within survey area from field survey results.
Likely	Species previously recorded within 5 km and large areas of suitable habitat occur in the survey area.
Possible	Species previously recorded within 5 km and areas of suitable habitat occur/may occur in the survey area.
Unlikely	Species previously recorded within 5 km, but suitable habitat does not occur in the survey area.
Highly unlikely	Species not previously recorded within 5 km, suitable habitat does not occur in the study area and/or the survey area is outside the natural distribution of the species.
Other considerations	Intensity of survey, availability of access, growth form type, recorded flowering times, cryptic nature of species

Source information - desktop searches

PMST – DotE Protected Matters Search Tool (PMST) to identify flora listed under the EPBC Act potentially occurring within the study area (accessed November 2016)

DPaW – DPaW (2016) records of threatened flora, database search within the study area (accessed October 2016)

NM – DPaW NatureMap (accessed November 2016)

Survey – recorded within the survey area during the 2016 assessment

Flora Likelihood of Occurrence Assessment

Family	Taxon	EPBC Act	WC Act /DPaW	Description	Habitat	Likelihood of Occurrence	Source
Orchidaceae	Caladenia leucochila	Cr	Cr	Tuberous perennial herb. Flowers September.	Mid slopes with damp lowlands. Sand over laterite.	Likely – Species previously recorded immediately adjacent to survey area and suitable habitat present.	NM, DPaW
Orchidaceae	Caladenia lodgeana	Cr	Cr	Tuberous perennial herb. White flowers, October.	Black loam.	Highly Unlikely – Previous records have this species occurring between Cape Leeuwin and Cape Naturaliste.	PMST
Orchidaceae	Caladenia bryceana subsp. bryceana	En	En	Tuberous perennial herb, 0.05-0.1 m high. Green- yellow flowers, August to October.	Sand, loam. Adjacent to watercourses, winter-wet sites.	Unlikely – Species not previously recorded within 5 km of survey area and limited suitable habitat present.	PMST, NM
Malvaceae	Commersonia erythrogyna	En	En	A small shrub/under shrub to 1.5 m height and up to 1 m width. Leaves entire. Terminal inflorescence of cymes. Flowers usually white. Flowers September.	Outcropping laterite.	Unlikely - Limited suitable habitat and not recorded during survey.	PMST
Proteaceae	Grevillea rara	En	En	Dense, prickly shrub to 2 m high. White-pink/white flowers, October.	Lateritic loam. Creeklines.	Known – Species recorded within survey area.	PMST, NM
Fabaceae	Jacksonia velveta	En	En	Open, upright, sometimes sprawling shrub to 1.9 m high. Yellow-orange flowers, December.	Brown gravelly loam, dry grey sand, ironstone. Slight hill slopes, ridges.	Possible – Species previously recorded within 5 km of survey area and suitable habitat present.	PMST, NM
Orchidaceae	Diuris drummondii	Vu	Vu	Tuberous perennial herb, 0.5-1.05 m high. Yellow flowers, November to December or January.	Low-lying depressions, swamps.	Unlikely – Species not recorded within 40 km of survey area.	PMST

Family	Taxon	EPBC Act	WC Act /DPaW	Description	Habitat	Likelihood of Occurrence	Source
Orchidaceae	Diuris micrantha	Vu	Vu	Tuberous perennial herb, 0.3-0.6 m high. Yellow and brown flowers, September to October.	Brown loamy clay. Winter-wet swamps in shallow water.	Unlikely - suitable habitat not present.	PMST, NM
Lamiaceae	Hemigenia rigida		P1	Upright or spreading shrub, 0.1-0.6(-1) m high. Fl. blue-purple/violet, Aug to Dec or Jan.	Sandy soils, lateritic gravelly soils. Hillslopes, granite outcrops, flats, ironstone ridges.	Possible – Suitable habitat present and species is similar to common <i>Hemigenia</i> species.	NM
Ericaceae	Leucopogon extremus		P2	Low shrub to 0.5 m high. Flowers greenish white. September to October.	Wet sandy clay to sandy loam.	Known - species previously recorded from survey area and suitable habitat present.	NM
Elaeocarpaceae	Tetratheca parvifolia		P2	Small shrub, 0.2-0.3 m high. Flowers mauve pink. October	Dry, brown, gravelly loam over laterite	Possible – Suitable habitat present and plant is small.	NM
Fabaceae	Sphaerolobium benetectum		P2	Slender, caespitose shrub, 0.2-1 m high, to 0.45 m wide. Fl. pink & red & yellow, Oct to Nov.	White gravelly sandy clay, sandy loam, granite, laterite. Ridges, swamps, undulating rises.	Possible - suitable habitat present and plant is not distinctive when not in flower.	NM
Juncaceae	Juncus meianthus		P2	Tufted perennial herb, 0.05- 0.2 m high. Brown flowers, November to January.	Black sand, sandy clay. Creeks, seepage areas.	Possible - suitable habitat present and plant is not distinctive when not in flower.	NM
Loganiaceae	Logania sylvicola		P2	Erect, compact shrub 30 cm high x 20 cm wide. Fl. White. Aug to Sept.	Sandy, gravelly, loamy. Dry or winter wet.	Possible - suitable habitat present and plant is not distinctive when not in flower.	NM
Stylidiaceae	Stylidium acuminatum		P2	Basally tufted perennial herb to 10-35 cm high. Flowers	Sand, gravelly clay loam. Lateritic ridges.	Possible – Suitable habitat present and plant is small.	NM

Family	Taxon	EPBC Act	WC Act /DPaW	Description	Habitat	Likelihood of Occurrence	Source
	subsp. acuminatum			pale yellow. October to November.			
Proteaceae	Adenanthos cygnorum subsp. chamaephyton		P3	Prostrate, mat-forming, non-lignotuberous shrub to 0.3 m high. White-cream-pink-green flowers, July or September or December to January.	Grey sand, lateritic gravel.	Unlikely – Suitable habitat present but not recorded during survey.	NM
Myrtaceae	Calytrix pulchella		P3	Shrub, 0.3-0.7 m high. Pink flowers from August to November.	Grey or white sand over laterite. Ridges, flats.	Unlikely - suitable habitat present but not seen during survey.	NM
Apiaceae	Eringium sp. ferox (G. J. Keighery 16034)		P3	Tuberous perennial herb. Herb, 30 cm high, 7 cm wide. Long jointed leaves. Perennial, erect, open. Blue flowers. Summer.	Winter wet flats with depressions. Grey clay. Moist brown clay. Granite derived soil over limestone.	Unlikely - suitable habitat not present.	NM
Proteaceae	Grevillea prominens		P3	Spreading shrub, 0.5-1.7 m high, 0.3-1 m wide. Creamwhite flowers, September to October.	Gravelly loam. Along creeklines.	Unlikely – Suitable habitat present but not recorded during survey.	NM
Asparagaceae	Lomandra whicherensis		P3	Tufted rhizomatous herb. 20 to 40 cm high x 30 cm wide. Flowers cream/purple/yellow. November to December.	High broad ridge of Darling Plateau. Gravelly brown sandy loam. Laterite.	Possible - suitable habitat present and plant is not distinctive when not in flower.	NM
Haloragaceae	Meionectes tenuiflora		P3	Perennial, prostrate erect, annaual herb. Height: 10-20 cm and width: 10-20 cm. Red stems.	Brown/black clayey sand. Winter wet areas,	Unlikely - suitable habitat not present.	NM

Family	Taxon	EPBC Act	WC Act /DPaW	Description	Habitat	Likelihood of Occurrence	Source
				Cream/green/orange flowers. Oct to Dec.	depressions. Granites		
Stylidiaceae	Stylidium lepidum		P3	Spreading, rosette perennial herb to 0.05 m high, forming densely packed colonies. Pink-orange flowers, October to November.	Gravelly sand or loam, clay. Winter-wet depressions.	Possible – Species previously recorded within 5 km of survey area and is very small.	NM
Proteaceae	Synaphea decumbens		P3	Decumbent shrub. Yellow flowers, September to October.	Sand over laterite.	Unlikely - not recorded during survey and Synaphea species targeted and collected.	NM
Proteaceae	Synaphea hians		P3	Prostrate or Decumbent shrub, 0.15-0.6 m high, to 1 m wide. Yellow flowers, July or September to November.	Sandy soils. Rises.	Known – Species previously recorded within survey area.	Ngh 2011b
Proteaceae	Synaphea petiolaris subsp. simplex		P3	Tufted shrub, 0.1-0.6 m high. Fl. yellow, Sep to Oct.	Sandy soils. Flats, winter-wet areas.	Known – Species previously recorded within survey area and very similar to other Synaphea species.	NM
Asparagaceae	Thysanotus unicupensis		P3	Erect herb, 24 cm high. Flower: inflorescence compact. Leaves circular. Purple flowers, October to December.	Grey sandy loam over laterite; gravel; clayey sand	Possible – Suitable habitat is present and species is small.	NM
Myrtaceae	Verticordia attenuata		P3	Shrub, 0.4-1 m high. Fl. pink, Dec or Jan to May.	White or grey sand. Winter-wet depressions.	Possible – Species previously recorded within 5 km of survey area	NM
Stylidiaceae	Stylidium rhipidium		P3	Slender annual, herb, ca 0.05 m high. Fl. white, Oct to Nov.	Sandy soils. Wet creek flats, swamps, granite outcrops.	Unlikley – Species not previously recorded within 5 km of survey area and limited suitable habitat present.	NM

Family	Taxon	EPBC Act	WC Act /DPaW	Description	Habitat	Likelihood of Occurrence	Source
Fabaceae	Acacia semitrullata		P4	Slender, erect, pungent shrub, 0.2 -0.7 m high. Cream-white flowers, May to October.	White/grey sand, sometimes over laterite, clay. Sandplains, swampy areas.	Likely – Species previously recorded within 5 km of survey area and some habitat present.	NM, DPaW
Myrtaceae	Calothamnus graniticus subsp. leptophyllus		P4	Erect, multi-stemmed shrub, 1-2 m high. Fl. red, Jun to Aug.	Clay over granite, lateritic soils. Hillsides	Unlikely - suitable habitat present but not seen during survey.	NM
Myrtaceae	Eucalyptus rudis subsp. cratyantha		P4	Tree, 5-20 m high, bark rough, box-type. Cream-white flowers, July to Sept.	Loam. Flats, hillsides	Possible – Species not previously recorded within 5 km of survey area but suitable habitat present.	NM
Proteaceae	Grevillea ripicola		P4	Spreading, much-branched, non-lignotuberous shrub, 0.6-2(-3) m high, to 4 m wide. Fl. red/red-orange, Jan or Mar to Apr or Nov to Dec.	Sandy clay, clay or gravelly loam. Swampy flats, granite outcrops, along watercourses.	Known – Species recorded immediately adjacent to the survey area during survey.	NM
Restionaceae	Hypolaena robusta		P4	Dioecious rhizomatous, perennial, herb, ca 0.5 m high. Brown flowers, Sep to Oct.	White sand. Sandplains.	Possible – Species previously recorded within 5 km of survey area and some suitable habitat present.	NM
Malvaceae	Lasiopetalum cardiophyllum		P4	Erect, multi-stemmed shrub, 0.2-0.5 m high. Fl. pink, Aug to Dec or Jan.	Lateritic gravelly soils, sandy clay. Flats, hillslopes	Possible – Species previously recorded within 20 km of survey area and suitable habitat present.	NM
Fabaceae	Pultenaea skinneri		P4	Slender shrub, 1-2 m high. Yellow/orange and red flowers, July to September.	Sandy or clayey soils. Winter-wet depressions.	Unlikely – Some suitable habitat present but not recorded during survey.	NM
Cyperaceae	Schoenus natans		P4	Aquatic annual, grass-like or herb (sedge), 0.3 m high. Flowers brown, Oct.	Winter wet depressions.	Unlikely – Species not previously recorded within 5 km of survey area and limited habitat present.	NM

Appendix E – Fauna data

Fauna species recorded during the field survey

Family	Scientific Name	Common Name	Species listing	Numbers
Birds				
Acanthizidae	Gerygone fusca	Western Gerygone		1
Acanthizidae	Smicrornis brevirostris	Weebill		4
Acanthizidae	Sericornis frontalis	White-browed Scrubwren		1
Accipitridae	Accipiter fasciatus	Brown Goshawk		1
Accipitridae	Aquila audax	Wedge-tailed Eagle		1
Artamidae	Artamus cinereus	Black-faced Woodswallow		2
Artamidae	Cracticus tibicen	Australian Magpie		1
Artamidae	Strepera versicolor	Grey Currawong		1
Climacteridae	Climacteris rufa	Rufous Treecreeper		1
Cacatuidae	Calyptorhynchus banksii naso	Forest Red-tailed Black Cockatoo	Vu, Vu, S3	3
Cacatuidae	Calyptorhynchus baudinii	Baudin's Black Cockatoo	Vu, En, S3	2
Cacatuidae	Calyptorhynchus latirostris	Carnaby's Black Cockatoo	En, En, S2	6
Cacatuidae	Eolophus roseicapillus	Galah		2
Casuariidae	Dromaius novaehollandiae	Emu		1
Corvidae	Corvus coronoides	Australian Raven		6
Columbidae	Phaps chalcoptera	Common Bronzewing		1
Cuculidae	Chalcites basalis	Horsfield's Bronze-Cuckoo		1
Halcyonidae	Dacelo novaeguineae	Laughing Kookaburra		1

Family	Scientific Name	Common Name	Species listing	Numbers
Hirundinidae	Petrochelidon nigricans	Tree Martin		4
Maluridae	Malurus splendens	Splendid Fairy-wren		2
Megaluridae	Cincloramphus mathewsi	Rufous Songlark		2
Meliphagidae	Acanthorhynchus superciliosus	Western Spinebill		1
Meliphagidae	Anthochaera carunculata	Red Wattlebird		2
Meliphagidae	Anthochaera chrysoptera	Little Wattlebird		1
Meliphagidae	Lichenostomus virescens	Singing Honeyeater		1
Meliphagidae	Lichmera indistincta	Brown Honeyeater		2
Meliphagidae	Phylidonyris niger	White-cheeked Honeyeater		2
Meliphagidae	Phylidonyris novaehollandiae	New Holland Honeyeater		1
Meropidae	Merops ornatus	Rainbow Bee-eater		1
Monarchidae	Grallina cyanoleuca	Mudlark		2
Motacillidae	Anthus novaeseelandiae	Australasian Pipit		2
Pachycephalidae	Colluricincla harmonica	Grey Shrike-thrush		1
Pachycephalidae	Pachycephala rufiventris	Rufous Whistler		1
Pardalotidae	Pardalotus striatus	Striated Pardalote		2
Petroicidae	Petroica boodang	Scarlet Robin		1
Petroicidae	Microeca fascinans	Jacky Winter		2
Phasianidae	Coturnix ypsilophora	Brown Quail		1
Psittacidae	Barnardius zonarius	Australian Ringneck		4

Family	Scientific Name	Common Name	Species listing	Numbers
Psittacidae	Platycercus icterotis	Western Rosella		1
Psittacidae	Purpureicephalus spurius	Red-capped Parrot		2
Rhipiduridae	Rhipidura albiscapa	Grey Fantail		1
Rhipiduridae	Rhipidura leucophrys	Willie Wagtail		1
Threskiornithidae	Threskiornis spinicollis	Straw-necked Ibis		4
Zosteropidae	Zosterops lateralis	Silvereye		4
Reptiles				
Elapidae	Notechis scutatus	Tiger Snake		1
Elapidae	Pseudonaja affinis	Dugite		1
Scincidae	Acritoscincus trilineatus	Western Three-lined Skink		1
Scincidae	Cryptoblepharus buchananii	Buchanan's Snake-eyed Skink		1
Scincidae	Egernia napoleonis	South-western Crevice-skink		1
Scincidae	Menetia greyii	Common Dwarf Skink		1
Scincidae	Morethia obscura	Shrubland Morethia Skink		1
Scincidae	Tiliqua rugosa	Bobtail		1
Varanidae	Varanus gouldii	Sand Goanna		1
Varanidae	Varanus rosenbergi	Heath Monitor		1
Amphibia				
Myobatrachidae	Crinia glauerti	Clicking Frog		1
Mammals				

Family	Scientific Name	Common Name	Species listing	Numbers
Canidae	Vulpes vulpes	Fox	int	1
Dasyuridae	Dasyurus geoffroii	Chuditch	Vu, Vu, S3	possible scats
Leporidae	Oryctolagus cuniculus	Rabbit	int	1
Macropodidae	Macropus fuliginosus	Western Grey Kangaroo		2
Macropodidae	Macropus irma	Western Brush Wallaby	P4	2
Suidae	Sus scrofa	Pig	int	1
Tachyglossidae	Tachyglossus aculeatus	Short-beaked Echidna		1
Phalangeridae	Trichosurus vulpecula	Common Brushtail Possum		scats
Peramelidae	Isoodon obesulus	Southern Brown Bandicoot	P4	Digs

• Parameters of fauna likelihood of occurrence assessment

Assessment outcome	Description
Present	Species recorded during the field survey or from recent, reliable records from within or close proximity to the survey area.
Likely	Species are likely to occur in the survey area where there is suitable habitat within the survey area and there are recent records of occurrence of the species in close proximity to the survey area. OR Species known distribution overlaps with the survey area and there is suitable habitat within the survey area.
Unlikely	 Species assessed as unlikely include those species previously recorded within 5 km of the survey area however: There is limited (i.e. the type, quality and quantity of the habitat is generally poor or restricted) habitat in the survey area. The suitable habitat within the survey area is isolated from other areas of suitable habitat and the species has no capacity to migrate into the survey area. OR Those species that have a known distribution overlapping with the survey area however: There is limited habitat in the survey area (i.e. the type, quality and quantity of the habitat is generally poor or restricted). The suitable habitat within the survey area is isolated from other areas of suitable habitat and the species has no capacity to migrate into the survey area.
Highly unlikely	 Species that are considered highly unlikely to occur in the survey area include: Those species that have no suitable habitat within the survey area. Those species that have become locally extinct, or are not known to have ever been present in the region of the survey area.

Definitions:

Survey area = a 5 km buffer around the survey area

Source information - desktop searches

PMST – DotE Protected Matters Search Tool (PMST) to identify fauna listed under the EPBC Act potentially occurring within the survey area

DPaW – DPaW (2007 -) records of threatened fauna, database search within the survey area (accessed April 2016)

NM – DPaW NatureMap (accessed April 2016)

Add – DPaW 2015. WA Government, Department of Parks and Wildlife Threatened and Priority fauna rankings (current as of 20 November 2015) - Wildlife Conservation Act 1950

Fauna likelihood of occurrence assessment

Common name (species name)	Status (W Act/DPAV Act)		Sour	ce		Description & habitat requirements	Habitat with survey areas / Records (NatureMap)	Likelihood of Occurrence
	WC Act	EPBC Act	NM	EPBC PMST	South west			
Birds		•						
Calyptorhynchus latirostris (Carnaby's Black Cockatoo)	EN	EN	X	X	X	Carnaby's Black Cockatoo mainly occurs in uncleared or remnant native eucalypt woodlands and in shrubland or kwongan heathland dominated by Hakea, Banksia and Grevillea species. The species also occurs in forests containing Marri (Corymbia calophylla), Jarrah (Eucalyptus marginata) or Karri (E. diversicolor). Breeding usually occurs in the Wheatbelt region of WA in large Wandoo (E. wandoo), with flocks moving to the higher rainfall coastal areas to forage after the breeding season. Feeds on the seeds of a variety of native plants, including Allocasuarina, Banksia, Eucalyptus, Grevillea and Hakea, and some introduced plants (DSEWPaC 2012).	Habitat Feeding and potential Breeding Habitat present Records Numerous records in the region	Known
Calyptorhynchus banksii naso (Forest Red-tailed Black Cockatoo)	VU	VU	X	X	X	Forest Red-tailed Black Cockatoo typically occurs in dense Jarrah (<i>Eucalyptus marginata</i>), Karri (<i>E. diversicolor</i>) and Marri (<i>Corymbia calophylla</i>) forests, however the species also occurs in a range of other forest and woodland types, including Blackbutt (<i>E. patens</i>), Wandoo (<i>E. wandoo</i>), Tuart (<i>E. gomphocephala</i>), Albany Blackbutt, Yate (<i>E. cornuta</i>), and Flooded Gum (<i>E. rudis</i>) (DSEWPaC, 2012). Habitats also tend to have an understorey of <i>Banksia spp.</i> , <i>Persoonia spp.</i> , <i>Allocasuarina spp.</i> The Forest red-tailed Black Cockatoo generally nests in hollows in live or dead trees of Marri, Karri, Wandoo, Bullich, Blackbutt, Tuart and Jarrah (DSEWPaC 2012).	Habitat Feeding and potential Breeding Habitat present Records Numerous records in the region	Known

Common name (species name)	Status (W Act/DPAV Act)		Sour	ce		Description & habitat requirements	Habitat with survey areas / Records (NatureMap)	Likelihood of Occurrence
	WC Act	EPBC Act	NM	EPBC PMST	South west			
Calyptorhynchus baudinii (Baudin's Cockatoo)	EN	VU	X	X	X	Baudin's Black Cockatoo occurs in high-rainfall areas, usually at sites that are heavily forested and dominated by Marri (<i>Corymbia calophylla</i>) and Eucalyptus species, especially Karri (<i>E. diversicolor</i>) and Jarrah (<i>E. marginata</i>). The species also occurs in woodlands of Wandoo (<i>E. wandoo</i>), Blackbutt (<i>E. patens</i>), Flooded Gum (<i>E. rudis</i>), and Yate (<i>E. cornuta</i>), Baudin's Black Cockatoo breeds in the Jarrah, Marri and Karri forests of the deep south-west in areas averaging more than 750 mm of rainfall annually. The range of the species extends from Albany northward to Gidgegannup and Mundaring (east of Perth), and inland to the Stirling Ranges and near Boyup Brook. Preferred roosts are in areas with a dense canopy close to permanent sources of water, that provide the birds with protection from weather conditions (DSEWPaC, 2012).	Habitat Feeding and potential Breeding Habitat present Records Numerous records in the region	Known

Common name (species name)	Status (W Act/DPAV Act)		Sour	ce		Description & habitat requirements	Habitat with survey areas / Records (NatureMap)	Likelihood of Occurrence
	WC Act	EPBC Act	NM	EPBC PMST	South west			
Botaurus poiciloptilus (Australasian Bittern)	EN	EN		X	X	The Australasian Bittern occurs mainly in densely vegetated freshwater wetlands and, rarely, in estuaries or tidal wetlands. The species favours foraging in tall, dense vegetation in shallow permanent or seasonal fresh water. In the southwest of Western Australia the Bittern is now largely confined to coastal areas especially along the south coast where it is found in beds of tall rush mixed with or near short fine sedge or open pools (Burbridge 2004). It also occurs around swamps, lakes, pools, rivers and channels fringed with <i>lignum Muehlenbeckia</i> , canegrass <i>Eragrostis</i> or other dense vegetation (Marchant & Higgins 1990). It occasionally ventures into areas of open water or onto banks.	Habitat No habitat present Records No records in the survey area	Unlikely
Calidris ferruginea (Curlew Sandpiper)	VU	CR		X		Curlew Sandpipers mainly occur on intertidal mudflats in sheltered coastal areas, such as estuaries, bays, inlets and lagoons, and also around non-tidal swamps, lakes and lagoons near the coast, and ponds in saltworks and sewage farms. They are also recorded inland, though less often, including around ephemeral and permanent lakes, dams, waterholes and bore drains, usually with bare edges of mud or sand. They occur in both fresh and brackish waters. Occasionally they are recorded around floodwaters (DSEWPaC 2013).	Habitat No habitat present Records No records in the survey area	Unlikely

Common name (species name)	Status (W Act/DPAV Act)		Sour	ce		Description & habitat requirements	Habitat with survey areas / Records (NatureMap)	Likelihood of Occurrence
	WC Act	EPBC Act	NM	EPBC PMST	South west			Unlikely
Charadrius rubricollis (Hooded Plover)	P4	M		X	X	The Hooded Plover is a wader that is endemic to Australia with most of the remaining birds occurring in southern Western Australia. Hooded Plovers primarily inhabit sandy, ocean beaches, with the highest densities on beaches with large amounts of beach-washed seaweed, that are backed by extensive open dunes. In Western Australia the species also inhabits inland and coastal salt lakes. This species is known to occur on coastal areas and inland lakes in the Esperance region. They are mainly found on the coast during the dry season, but some birds move inland during the wet season (Morcombe, 2004).	Habitat No habitat present Records No records in the survey area	Unlikely
Falco peregrinus (Peregrine Falcon)	OS		X		X	The Peregrine Falcon is seen occasionally anywhere in the south-west of WA. It is found everywhere from woodlands to open grasslands and coastal cliffs - though less frequently in desert regions. The species is known to have a very large home range and nests primarily on ledges of cliffs, shallow tree hollows, and ledges of building in cities (Morcombe 2004).	Habitat Forest habitat is present in the area Records Records are present in the region and have been recorded within 5 km of the survey area.	Likely

Common name (species name)	Status (WC Act/DPAW, EPBC Act)		Source			Description & habitat requirements	Habitat with survey areas / Records (NatureMap)	Likelihood of Occurrence
	WC Act	EPBC Act	NM	EPBC PMST	South west			
Apus pacificus (Fork-tailed Swift)	S5	Ma, Mi		X	X	There are widespread records of the Fork-tailed Swift from Wyndham through north and east Kimberley to the south-west Pilbara, but they are scarce in the south west. They are common in coastal and sub coastal areas between Carnarvon and Augusta including near and offshore islands. There are scattered records along south coast from Denmark east to Cocklebiddy on the Great Australian Bight, and sparsely scattered records inland. They are found across a range of habitats, from inland open plains to wooded areas. They are most often observed over inland plains in Australia, but sometimes recorded over coastal cliffs and beaches as well as urban areas. They have been recorded well out to sea as well as from offshore islands especially when on passage from Indonesia. This species is almost exclusively aerial (DotE 2015).	Habitat No habitat present Records This species is solely areal and no records are present in the survey area	Unlikely
Leipoa ocellata (Malleefowl)	VU	VU	X	X	X	The Malleefowl generally occurs in semi-arid areas of Western Australia, from Carnarvon to south east of the Eyre Bird Observatory (south-east WA). It occupies shrublands and low woodlands that are dominated by mallee vegetation, as well as native pine Callitris woodlands, Acacia shrublands, Broombush (<i>Melaleuca uncinata</i>) vegetation or coastal heathlands. The nest is a large mound of sand or soil and organic matter (Jones and Goth 2008; Morcombe 2004).	Habitat Some habitat is present for this species however it is considered extinct in the region Records No records in the survey area	Unlikely

Common name (species name)	Status (WC Act/DPAW, EPBC Act)		Source			Description & habitat requirements	Habitat with survey areas / Records (NatureMap)	Likelihood of Occurrence
	WC Act	EPBC Act	NM	EPBC PMST	South west			
Numenius madagascariensis (Eastern Curlew)	VU	CR		X		The Eastern Curlew is most commonly associated with sheltered coasts, especially estuaries, bays, harbours, inlets and coastal lagoons, with large intertidal mudflats or sandflats, often with beds of seagrass (Marchant & Higgins 1993).	Habitat No habitat present Records No records in the survey area	Unlikely
Ixobrychus flavicollis subsp. australis (Australian Black Bittern)	P1		X		X	The Black Bittern tends to be found on smaller bodies of water, particularly along creek lines with shadowy, leafy waterside trees (callistemon, casuarina, paperbark, eucalypt, mangrove, and willows), in sheltered mudflats, and oyster-slats. In the south west they are found on the quieter river systems, often where there are large paperbarks. They can be found in the coastal south west from Perth, through Margaret River, to Northcliffe (Nevill 2013; Pizzey and Knight 2012).	Habitat No habitat present Records No records in the survey area	Unlikely
Tyto novaehollandiae novaehollandiae (Masked Owl)	P3				X	The Masked Owl is found across a range of habitats from wet sclerophyll forest, dry sclerophyll forest, non eucalypt dominated forest, scrub and cleared land with remnant old growth trees. There are however several aspects of habitat preference which appear to be common: the Masked Owl requires large hollows in old growth eucalypts for nesting; it often favours areas with dense understorey or ecotones comprising dense and sparse ground cover, they are often recorded foraging within 100-300m of the boundary of two vegetation types (Bell & Mooney, 2002).	Habitat Habitat is present for this species. Records No records are present in the region	Unlikely

Common name (species name)	Status (WC Act/DPAW, EPBC Act)		Source			Description & habitat requirements	Habitat with survey areas / Records (NatureMap)	Likelihood of Occurrence
	WC Act	EPBC Act	NM	EPBC PMST	South west			
Grey Wagtail (Motacilla cinerea)		IA		X		A migratory species that regularly visits northern Australia particularly the area from Broome to Darwin (Morcombe 2004). The species prefers coastal habitat near to water where it prefers to forage. However the species has been recorded further inland feeding on plains (Morcombe 2004).	Habitat No habitat present Records No records in the survey area	Unlikely
Reptiles								
Ctenotus delli (Dell's Ctenotus)	P4		X		X	Associated with Jarrah-Marri woodland that has a shrub-dominated understorey, on laterite, sandy or clay soils. It is occasionally found on granite outcrops, and is absent from the Swan Coastal Plain (Wilson and Swan, 2013).	Habitat Habitat is present in the survey area Records Records are present in the region and have been recorded within 5 km of the survey area.	Likely
Fishes								
Geotria australis (Pouched Lamprey)	P1		X		X	This species utilises freshwater streams in the south west (Perth to Albany) to breed and grow before migrating to the ocean to mature (Allen et al. 2002). Dams and weirs are the main obstacles for the species. Sporadic records exist throughout the South West Coast Drainage Division between Perth and Albany including the Swan, Canning, Serpentine, Margaret, Donnelly, Warren and Goodga rivers.	Habitat Habitat is present in the Collie River and several small seasonal creeks. Records Two historical records are known from the Collie area in the Collie River dated 1912 and 1915.	Unlikely no recent records in the region.

Common name (species name)	Status (WC Act/DPAW, EPBC Act)		Source			Description & habitat requirements	Habitat with survey areas / Records (NatureMap)	Likelihood of Occurrence
	WC Act	EPBC Act	NM	EPBC PMST	South west			
Nannatherina balstoni (Balston's Pygmy Perch)	VU	VU		X	X	Balston's Pygmy Perch inhabits acidic, tannin- stained freshwater pools, streams and lakes in peat flats within 30 km of the coast of south-west Western Australia, preferring shallow water, and commonly associated with tall sedge thickets and inundated riparian vegetation (Allen et al. 2002).	Habitat Habitat is present in the Collie River and several small seasonal creeks. Records No records in the survey area or region species is present along the south coast.	Unlikely
Mammals								
Bettongia penicillata (Woylie or Brush-tailed Bettong)	CR	EN	X	X	X	Preferred habitat for the Woylie includes dense undergrowth, logs and rock-cavities and occasionally in burrows (Burbidge 2004). Scattered Woylie populations may be found throughout the Jarrah forest in the south-west corner of Western Australia. Extant naturally occurring populations of the species are restricted to three small wheatbelt reserves in WA – Dryandra Woodland, Tutanning Nature Reserve and Perup Forest. All are characterised by the presence of thickets of the plant Gastrolobium (Van Dyck and Strahan 2008). The species historically occurred in a wide variety of habits, however is now restricted to forests and areas where predation has been controlled (or excluded).	Habitat Habitat is present for this species. Records Historical records are present in the region however the species is now confined to areas that are under extensive management for feral pests.	Unlikely

Common name (species name)	Status (WC Act/DPAW, EPBC Act)		Sour	ce		Description & habitat requirements	Habitat with survey areas / Records (NatureMap)	Likelihood of Occurrence
	WC Act	EPBC Act	NM	EPBC PMST	South west			
Dasyurus geoffroii (Chuditch or Western Quoll)	VU	VU	X	X	X	The Chuditch inhabits eucalypt forest (especially Jarrah, <i>Eucalyptus marginata</i>), dry woodland and mallee shrublands. In Jarrah forest, Chuditch populations occur in both moist, densely vegetated, steeply sloping forest and drier, open, gently sloping forest. Most diurnal resting sites in sclerophyll forest consist of hollow logs or earth burrows (Van Dyke and Strahan 2008). The species can travel large distances, has a large home range and is sparsely populated through a large portion of its range.	Habitat Habitat is present for this species Records Records are present in the area (within 2.5 km) and surrounding the survey area	Likely, some droppings were found likely to be this species
Falsistrellus mackenziei (Western False Pipistrelle)	P4		X		X	The Western False Pipistrelle occurs in wet sclerophyll forest dominated by Karri (<i>Eucalyptus diversicolor</i>), and in the high rainfall zones of the Jarrah (<i>E. marginata</i>) and Tuart (<i>E. gomphocephala</i>) forests. The species is restricted to areas in or adjacent to stands of old growth forest. It has also been recorded in mixed Tuart-Jarrah tall woodlands on the adjacent coastal plain. Marri (<i>E. calophylla</i>), Sheoak (<i>Casuarina heugeliana</i>) and Peppermint (<i>Agonis flexuosa</i>) trees are often co-dominant at its collection localities (Churchill 2008; McKenzie & Start 1999).	Habitat Habitat is present for this species Records Recent records (2007 and 2010) are present in the area and surrounding the survey area	Likely, several records are present in the survey area.
Hydromys chrysogaster (Water Rat)	P4		X		X	The Water Rat lives in the vicinity of permanent bodies of fresh or brackish water, from sub-alpine streams to lakes and farm dams, and on sheltered coastal beaches, mangroves and offshore islands. It can travel considerable distance overland and is an occasional vagrant to temporary waters. Water Rat's dens are made at the end of tunnels in banks and occasionally in logs (Van Dyck and Strahan 2008).	Habitat Habitat is present along the Collie river Records Several records are present in the region and appear to be along the Collie river.	Likely, This species is likely to be present in the Collie River only.

Common name (species name)	Status (WC Act/DPAW, EPBC Act)		Source			Description & habitat requirements	Habitat with survey areas / Records (NatureMap)	Likelihood of Occurrence
	WC Act	EPBC Act	NM	EPBC PMST	South west			
Myrmecobius fasciatus (Numbat)	Т	VU	X	X	X	The Numbat's distribution once encompassed a number of habitat types, including eucalypt forest, eucalypt woodland, Acacia woodland and Triodia grasslands. Current populations occupy several different habitat types: upland Jarrah forest, open eucalypt woodland, banksia woodland and tall closed shrubland. There are currently two remnant native populations at Dryandra and Perup, WA and several reintroduced populations including Boyagin Nature Reserve, Tutanning Nature Reserve, Batalling block and Karroun Hill Nature Reserve. At Dryandra, numbats inhabit brown mallet (<i>Eucalyptus astringens</i>) plantations. Habitats usually have an abundance of termites in the soil, hollow logs and branches for shelter (DPaW 2015). This species has been part of a recovery plan since the late 1980's and has been relocated into several areas of the south west (Van Dyck and Strahan, 2008).	Habitat Habitat is present for this species. Records Historical records are present in the region however the species is now confined to areas that are under extensive management for feral pests	Unlikely
Phascogale calura (Red-tailed Phascogale)	CD	EN		X		The Red-tailed Phascogale inhabits Wandoo (<i>Eucalyptus wandoo</i>) and dense Sheoak (<i>Allocasuarina huegeliana</i>) woodland associations, with populations being most dense in the latter vegetation type. The species prefers vegetation that is unburnt for a long time, which provides continuous canopy cover to assist their arboreal habits. Trees need to be of a sufficient age to provide hollows for nesting in limbs or logs, and grass trees need to have ample skirts to provide cover. Small, scattered populations still occur in remnant vegetation in the Wheatbelt (Van Dyke and Strahan 2008).	Habitat Very little Wandoo habitat is present in the survey area. Records No records are present in the region	Unlikely

Common name (species name)	Status (WC Act/DPAW, EPBC Act)		Source			Description & habitat requirements	Habitat with survey areas / Records (NatureMap)	Likelihood of Occurrence
	WC Act	EPBC Act	NM	EPBC PMST	South west			
Pseudocheirus occidentalis (Western Ringtail Possum)	CR	Vu	X	X	X	The Western Ringtail Possum core habitat occurs in and near coastal Peppermint Tree (Agonis flexuosa) forest and Tuart (Eucalyptus gomphocephala) dominated forest with a Peppermint Tree understorey from Bunbury to Albany. The species also occurs in Jarrah (Eucalyptus marginata) forest and Jarrah-Marri (Corymbia calophylla) forest associated with Peppermint Tree (Van Dyck and Strahan, 2008).	Habitat Habitat is present for this species Records Records are present in the area and surrounding the survey area	Likely
Macrotis lagotis (Bilby)	Vu	Vu	X			The Greater Bilby now occupies sand plains, sandy dune systems or along drainage or salt lake systems (DEC 2012). They occur in three major vegetation types; open tussock grassland on uplands and hills, mulga woodland/shrubland growing on ridges and rises and hummock grassland in plains and alluvial areas. In the south of its range, the Greater Bilby lives on rises and ridges among sparse grasses, especially mitchell grass and short shrubs. In WA there are disjunct populations in the Gibson Desert, south-western Kimberley, inland areas of the Pilbara and northern Great Sandy Desert (Van Dyke & Strahan, 2008). There are no naturally occurring populations remaining in the south west of Western Australia.	Habitat Habitat is present for this species. Records Historical records are present in the region however the species is now locally exinct.	Highly Unlikely

Common name (species name)	Status (WC Act/DPAW, EPBC Act)		Source			Description & habitat requirements	Habitat with survey areas / Records (NatureMap)	Likelihood of Occurrence
	WC Act	EPBC Act	NM	EPBC PMST	South west			
Setonix brachyurus (Quokka)	VU	VU	X	X	X	Dense forests and thickets, streamside vegetation, heaths and shrublands <i>Agonis linearifolia</i> -dominated swamps in the Jarrah (<i>Eucalyptus marginata</i>) forest. The northern extent of the current distribution on the mainland is in the Jarrah forest immediately south-east of the Perth metropolitan area, from where it extends southward through the southern Jarrah, Marri and Karri forests to the south coast, but largely confined throughout to areas receiving an annual rainfall of 1,000 millimetres or more (Van Dyck and Strahan, 2008).	Habitat Habitat is present along Centaur Road in dampland areas. Records The quokka is known from the region in disjunct populations in damplands and along riparian areas. The closest population is 5-10 km away.	Unlikely, based on current records the species is not known to be present in the survey area.
South-western Brush-tailed Phascogale (Phascogale tapoatafa wambenger)	VU		X		X	The South-western Brush-tailed Phascogale prefer dry sclerophyll forests and open woodlands with a generally sparse ground-storey, which contain suitable nesting resources such as tree hollows, rotted stumps and tree cavities (Van Dyck and Strahan, 2008). The species is found throughout south Western Australia where habitat remains available.	Habitat Habitat is present for this species Records Records are present in the area and surrounding the survey area with one record within 5 km of the survey area.	Likely
(Isoodon obesulus fusciventer) Quenda or Southern Brown Bandicoot	P4	-	X		X	The Quenda prefers dense scrubby, often swampy, vegetation with dense cover up to one metre high. However, it also occurs in woodlands, and may use less ideal habitat where this habitat occurs adjacent to the thicker, more desirable vegetation. The species often feeds in adjacent forest and woodland that is burnt on a regular basis and in areas of pasture and cropland lying close to dense cover (Van Dyck and Strahan, 2008).	Habitat Habitat is present for this species Records Records are present in the area and surrounding the survey area	Known from digs in the dampland along Centaur Road

Common name (species name)	Status (WC Act/DPAW, EPBC Act)		Source			Description & habitat requirements	Habitat with survey areas / Records (NatureMap)	Likelihood of Occurrence
	WC Act	EPBC Act	NM	EPBC PMST	South west			
Macropus eugenii derbianus (Tammar Wallaby)	P4		X		X	The Tammar Wallaby inhabits dense, low vegetation for daytime shelter and open grassy areas for feeding. Inhabits coastal scrub, heath, dry sclerophyll (leafy) forest and thickets in mallee and woodland The tammar wallaby is currently known to inhabit three islands in the Houtman Abrolhos group, Garden Island near Perth, Middle and North Twin Peak Islands in the Archipelago of the Recherche, and at least nine sites on the mainland including, Dryandra, Boyagin, Tutanning Batalling (reintroduced) Perup, private property near Pingelly, Jaloran Road timber reserve near Wagin, Hopetown, Stirling Range National Park, and Fitzgerald River National Park (Van Dyck and Strahan 2008).	Habitat Habitat is present for this species Records Historical records are present in the area however the species would be locally extinct	Unlikely
(Macropus Irma) Western Brush Wallaby	P4	-	X		X	The Western Brush Wallaby is a grazer found primarily in open forest or woodland, particularly favouring open, seasonally wet flats with low grasses and open scrubby thickets. It is also found in some areas of mallee and heathland, and is uncommon in karri forest. This species was once very common in the south-west of WA but has undergone a reduction in range and a significant decline in abundance in its current habitat. (Van Dyke and Strahan 2008).	Habitat Habitat is present for this species Records Numerous records are present in the region and survey area.	Known the species was observed and scats recorded.

Definitions:

NM = Naturemap

EPBC PMST= Environment Protection and Biodiversity Conservation Act (1999) Protected Matters Search Tool WC Act = Wildlife Conservation Act (1950)

References

Allen, G.R., Midgley, S.H. and Allen, M. (2002). Field guide to the Freshwater Fishes of Australia. Western Australian Museum, Perth, Western Australia.

Bell, P.J. and Mooney, N. (2002). Distribution, Habitat and Abundance of Masked Owls (Tyto novaehollandiae) in Tasmania, In; Ecology and Conservation of Owls, Eds. Newton I

Burbidge, A.A (2004) Threatened Animals of Western Australia. Department of Conservation and Land Management, Perth.

Churchill, S (2008). Australian Bats. Second Edition. Allen and Unwin, NSW.

Department of the Environment (DotE) (2015). Referral guideline for 14 birds listed as migratory species under the EPBC Act. Commonwealth of Australia.

Department of Parks and Wildlife (DPaW) (2015). Numbat (Myrmecobius fasciatus) Recovery Plan. Wildlife Management Program No. 60. Prepared by JA Friend & MJ Page, Department of Parks and Wildlife, Perth, WA.

Department of Sustainability, Environment, Water, Population and Communities (DSEWPaC) (2012) *Environmental Protection and Biodiversity Conservation Act* 1999 referral guidelines for three threatened black cockatoo species, Department of Sustainability, Environment, Water, Population and Communities, Australian Government, Canberra.

Department of Sustainability, Environment, Water, Population and Communities (DSEWPaC) 2013, Species Profile and Threats Database (SPRAT), Department of Sustainability, Environment, Water, Population and Communities, Australian Government Canberra.

Jones, D & Goth, A (2008). Mound-builders. CSIRO Publishing. Victoria.

Marchant S. and Higgins P.J., eds. (1993). Handbook of Australian, New Zealand and Antarctic Birds, Volume 2 - Raptors to Lapwings. Melbourne, Victoria: Oxford University Press

Marchant, S. & P.J. Higgins, eds. (1990). Handbook of Australian, New Zealand and Antarctic Birds. Volume One - Ratites to Ducks. Melbourne, Victoria: Oxford University Press.

McKenzie, N & Start, T (1999). The Action Plan for Australian Birds 2000. Environment Australia, Canberra, Australia.

Morcombe M, (2004). Field Guide to Australian Birds. Steve Parish Publishing Archer Field Queensland Australia.

Nevill, SJ (2013). Birds of Western Australia. Simon Nevill Publications, Perth, Western Australia.

Pizzey, G & Knight, F (2012). The Field Guide to the Birds of Australia. Harper Collins Publishers, Sydney, Australia.

Van Dyke S and Strahan R, (2008). The Mammals of Australia, Third Edition, New Holland Publishing, Sydney Australia.

Wilson S and Swan G, (2013). A Complete Guide to Reptiles of Australia, 2nd Edition New Holland Press Sydney Australia.

GHD

Level 10 999 Hay Street

T: 61 8 6222 8222 F: 61 8 6222 8555 E: permail@ghd.com

© GHD 2017

This document is and shall remain the property of GHD. The document may only be used for the purpose for which it was commissioned and in accordance with the Terms of Engagement for the commission. Unauthorised use of this document in any form whatsoever is prohibited.

6135152-

68774/https://projects.ghd.com/oc/WesternAustralia/wellingtonmyalupwate/Delivery/Documents/613 5152_REP_0_Flora and Fauna Survey_Draft A.docx

Document Status

Revision Author		Reviewer		Approved for	Approved for Issue			
		Name	Signature	Name	Signature	Date		
Rev 1	A Napier, G Gaikhorst	D Farrar	fhum.	F Hannon	Fronties Hanner	6/02/2017		

www.ghd.com

