GEOProcessing 2013 International Expert Panel Geosciences in the Age of Knowledge: Tackling the Complex and Challenging World of Future Geo-application Scenarios February 26, 2013, Nice, France International Conference on Advanced Geographic Information Systems, Applications, and Services (GEOProcessing 2013)



GEOProcessing/DigitalWorld February 24 – March 1, 2013 - Nice, France



#### GEOProcessing Expert Panel: Geosciences in the Age of Knowledge

#### Panelists

- Claus-Peter Rückemann (Moderator), Leibniz Universität Hannover / Westfälische Wilhelms-Universität Münster (WWU) / North-German Supercomputing Alliance (HLRN), Germany
- Yerach Doytsher, Technion Israel Institute of Technology -Haifa, Israel
- Mikhail Kanevski, University of Lausanne, Switzerland
- Małgorzata Hanzl, Lodz University of Technology, Poland
- *Claus-Peter Rückemann*, Leibniz Universität Hannover / WWU / HLRN, Germany
- Jiyeong Lee, University of Seoul, South Korea

GEOProcessing / DigitalWorld 2013: http://www.iaria.org/conferences2013/GEOProcessing13.html

< 回 > < 回 > < 回 >

#### GEOProcessing Expert Panel: Geosciences in the Age of Knowledge

### **Related Topics:**

- Scientific and technical issues and advanced applications,
- Knowledge discovery in geosciences and natural sciences,
- Intriguing multi-disciplinary application scenarios and collaboration,
- Long-term issues,
- Geo-data in social context,
- Legal aspects of geo-data use,
- Human-GIS interaction,
- High End Computing and storage aspects,
- · Geo-data in learning and education environments,
- Integrating geo-data, medical data, and social data,
- Isolated or integrated information systems (geosciences, spatial sciences, archaeology, ...)
- . . .

#### GEOProcessing Expert Panel: Geosciences in the Age of Knowledge

### Wrapup:

- Infrastructures, frameworks, applications: What do we need?
- Integration: Which challenges do we encounter?
- System and architectures: What is long-term?
- Recycling components: What are the suggested benefits?
- Big data and knowledge: Challenges ahead?
- Knowledge discovery and information: Status, next steps?
- Knowledge resources requirements: Key issues?
- Computing and storage requirements: Key issues?
- **Multi-disciplinary collaboration:** Is there an integration breaktrough?
- Your ideas: Who and what are we creating and operating geo-applications for? Why does general progress take so long?

#### GEOProcessing Expert Panel: Geosciences in the Age of Knowledge

### **Panel Statements:**

- **Key-terms:** Socio-spatial networks, knowledge discovery, urban plannung, long-term, navigation, geographic entities, GPS, cellular phones, multi-disciplinary context, indoor-outdoor, ...
- Long-term knowledge resources needed: Natural sciences and humanities.
- Integrated Information and Computing Systems needed: Resources for computing and storage in natural sciences, geosciences, archaeology, ...
- New Geomatics paridigm: Integrated Socio-Spatial Networks.
- Common multi-disciplinary platform needed for urban planning: Geo-data in social context, multi-disciplinary application scenarios, collaboration.
- Spatial is not outdoor only: Indoor spatial awareness.

(人間) シスヨン スヨン

GEOProcessing Expert Panel: Post-Panel-Discussion Summary

#### GEOProcessing Expert Panel: Post-Panel-Discussion Summary

### **Post-Panel-Discussion Summary:**

- The panel showed a continuous spectrum from *large scale/satellite scenario* to *urban planning* to *indoor spatial* awareness applications.
- The different focus aspects are interwoven, even the more we get into details. The amount of data gathered by *automation* is increasing fastest.
- Some scenarios are *batch* applications, other near *real-time* with increasing micro-aspects.
- Privacy and anonymity is considered to be the most important upcoming issue with the future geo-application scenarios.
- Data being privacy relevant is already being available, *without any wider general protection possible*.
- Data size, heterogeneity, and technological limitations might currently still "protect" against near real-time privacy intrusion.
- It will be interesting to see the development of geo-data, especially regarding *privacy within the next years*.

GEOProcessing Expert Panel: Table of Presentations

#### GEOProcessing Expert Panel: Table of Presentations

Panelist Presentations:	
<ul> <li>Advanced Information Systems and Comp in Geosciences and Archaeology</li> </ul>	outing ( <i>Rückemann</i> )
<ul> <li>The new Geomatics Paradigm: Integrated Socio-Spatial Networks</li> </ul>	(Doytsher)
<ul> <li>Environmental Data Modelling</li> <li>Using Machine Learning Algorithms</li> </ul>	(Kanevski)
<ul> <li>Geo-data in social context: Intriguing mu application scenarios and collaboration</li> </ul>	ltidisciplinary (Hanzl)
• 3D Indoor Space: Indoor Spatial Awareness	(Lee)

- ( 同 ) - ( 目 ) - ( 目 )

э

#### International Expert Panel GEOProcessing 2013

Geosciences in the Age of Knowledge:

Tackling the Complex and Challenging World of Future Geo-application Scenarios

### Advanced Information Systems and Computing in Geosciences and Archaeology

The International Conference on Advanced Geographic Information Systems, Applications, and Services (GEOProcessing / DigitalWorld) February 24 – March 1, 2013, Nice, France



Dr. rer. nat. Claus-Peter Rückemann<sup>1,2,3</sup>



<sup>1</sup> Leibniz Universität Hannover, Hannover, Germany
 <sup>2</sup> Westfälische Wilhelms-Universität Münster (WWU), Münster, Germany
 <sup>3</sup> North-German Supercomputing Alliance (HLRN), Germany

ruckema(at)uni-muenster.de





International Expert Panel GEOProcessing 2013: Geosciences in the Age of K

#### Knowledge

#### Where knowledge is ...

Knowledge is created from a subjective combination of different attainments as there are intuition, experience, information, education, decision, power of persuasion and so on, which are selected, compared and balanced against each other, which are transformed and interpreted.

#### And the consequences ...

Authentic knowledge therefore does not exist, it always has to be enlived again. Knowledge must not be confused with information or data which can be stored. Knowledge cannot be stored nor can it simply exist, neither in the Internet, nor in computers, databases, programs or books.

Status on Advanced Information and Computing Systems

#### Status on Advanced Information and Computing Systems

#### Perception and solutions?

- Complementary needs and perception on research and business sides?
- Integrated collaboration frameworks and concepts?
- Validation, verification, error correction?
- Redundancy and criticality management?
- Knowledge, what?, where?
- Classification (Universal Decimal Classification, UDC)?
- Content and context?
- Georeferencing?
- Interactive communication requirements (quantity and quality).
- Data transfer to/from distributed resources (interactive and batch).
- Development of methods and applications depending on funding, physical resources, consulting, reliability, high availability, security.
- Is software a solution for every problem?
- Isolated user groups, no holistic view on context and content.
- Who will be the recipients of YOUR work/results?

Vision – Way to go: Cultural and Technological Development

#### Vision - Way to go: Cultural and Technological Development

#### Knowledge resources:

Knowledge transfer is essential.

Over generations of objects and subjects, this requires:


- Knowledge recognition (expertise).
- Knowledge documentation, for any aspect of nature and society (sciences, literature, technical descriptions, tools, cultural heritage, mythology, songs, media, ...).
- Long-term means.

#### **Process targets**

- Holistic knowledge resources creation,
- Knowledge resources transfer over generations,
- Documentation of requirements and context,
- Integrated information and computing systems development.

Challenges of disciplines-services-providers application scenarios

#### Challenges of disciplines-services-providers application scenarios



C)2013

International Expert Panel GEOProcessing 2013: Geosciences in the Age of K

Universal Decimal Classification

#### Universal Decimal Classification

Example excerpt of Universal Decimal Classification (UDC) codes:					
UDC Code	Description (English)				
UDC 55	Earth Sciences. Geological sciences				
UDC 56	Palaeontology				
UDC 911.2	Physical geography				
UDC 902	Archaeology				
UDC 903	Prehistory. Prehistoric remains, artefacts, antiquities				
UDC 904	Cultural remains of historical times				
UDC 25	Religions of antiquity. Minor cults and religions				
UDC 930.85	History of civilization. Cultural history				
UDC "63"	Archaeological, prehistoric, protohistoric periods and ages				
UDC (7)	North and Central America				
UDC (23)	Above sea level. Surface relief. Above ground generally. Mountains				
UDC (24)	Below sea level. Underground. Subterranean				
UDC =84/=88	Central and South American indigenous languages				

イロト イポト イヨト イヨト

э

Information systems and computed classified objects

#### Information systems and computed classified objects

#### Example: Region, Pyramid of Maya, Yucatán, México









Kukulkán

Nohoch Mul

El Meco

El Rey

- Function: SAMPLE objects from a group and / or location.
- **Content / context**: compute and storage: objects pyramids, Maya, Yucatán region.
- Computation: Selection of media photo objects.

#### - Conclusions

#### Conclusions

#### Funding (and) Multi-disciplinary Work

#### Challenges and deficits:

(as identified in last years' GEOProcessing Panel on Large Data Volume)

- ((Sustainable funding)),
- Big data: Different disciplines different volume, velocity, variability,
- Common availability of integrated systems,
- Fast and massive I/O and communication solutions,
- Fast archiving, storage, retrieval, and file systems,
- Reliable and secure data and resources access (homomorphic not practical),
- Data staging with HW and SW,
- Architectures (storage, memory, cores) and energy efficiency.

#### Issues of future information systems and computing:

- Multi-disciplinary work (content, context, knowledge).
- Sciences (expertise in different disciplines).
- Complexity (holistic knowledge resources creation).
- Long-term (over generations).
- Portability (algorithms and solutions).
- Hardware and software (integration frameworks).



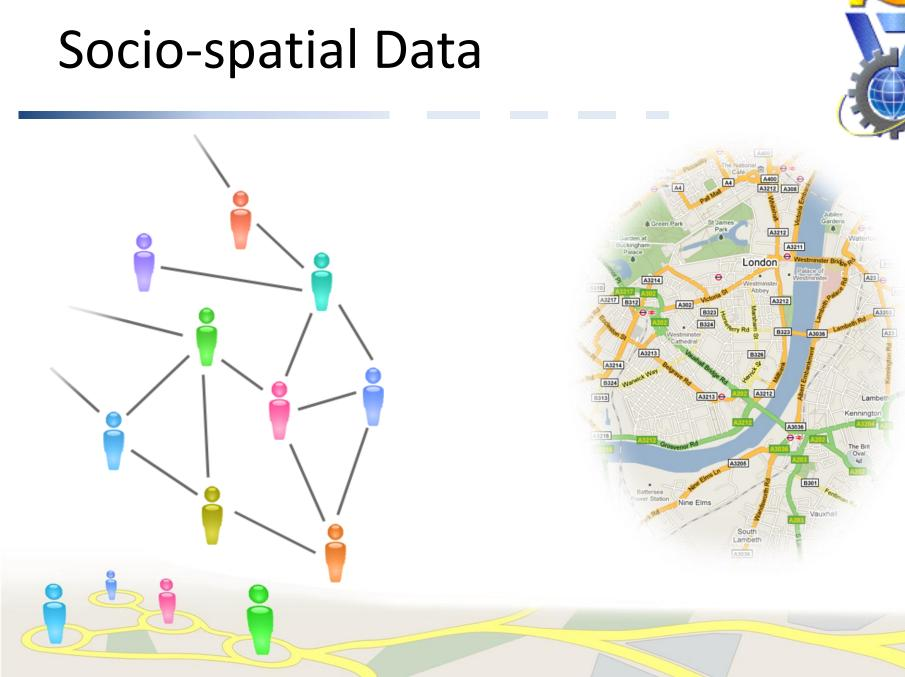
## The new Geomatics Paradigm: Integrated Socio-Spatial Networks

Prof. Dr. Yerach Doytsher

Mapping and Geo-Information Engineering, Technion, Israel



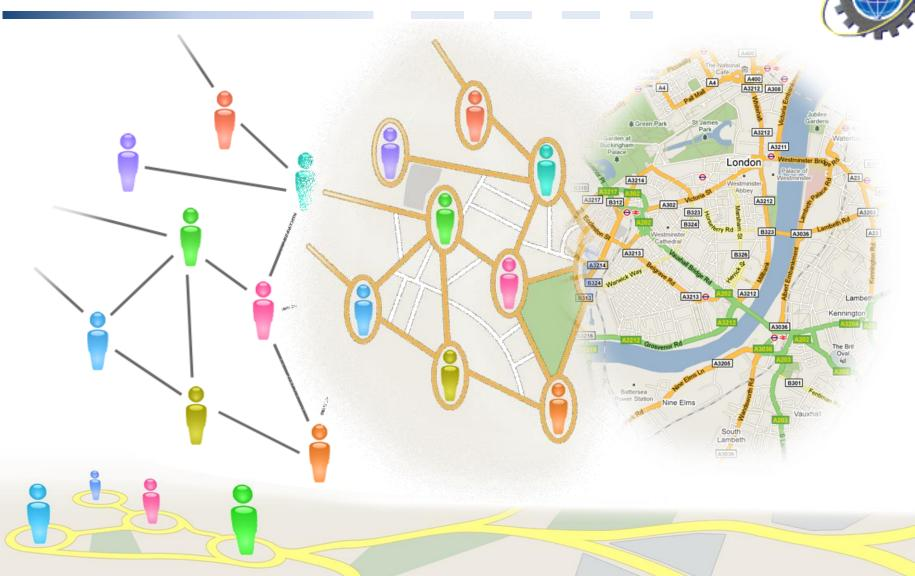
February 24 - March 1, 2013



2 GEOProcessing 2013

February 24 - March 1, 2013

### Socio-spatial Data



### Motivation



- Efficient management of socio-spatial data has many applications, such as:
  - Disaster management
  - Urban planning
  - Researches in social sciences and economics
  - Location-based services



## Life Patterns



- *Life patterns* connect people and places
- A life pattern is essentially a triple (user, geographic entity, time unit)
- For example,

5

(Alice, Tower of London, Sundays)

specifies that Alice visits the Tower of London, every Sunday

• Life patterns can be extracted from GPS logs.





Alice jogs every morning, and she wants to find a partner for jogging

- A potential partner will be someone who:
  - 1. Is a friend of Alice or a friend of a friend
  - Frequently jogs in the same area where Alice jogs and at the same time as she does
     The life patterns will indicate presence in the same parks at similar times

### Background – Data Integration Problems

- Different data models:
   Social network graph
   Spatial data relational
- Large amount of data: each user visits in many locations at different times
- Data have three dimensions:
   social, spatial and temporal



### Background – Data Integration Problems

- Spatial entities form a hierarchy (e.g., city, neighborhood, building)
   Due to different sensors the accuracy of a visit can be changed
  - How should queries use such hierarchy?

8

**GEOProcessing 2013** 

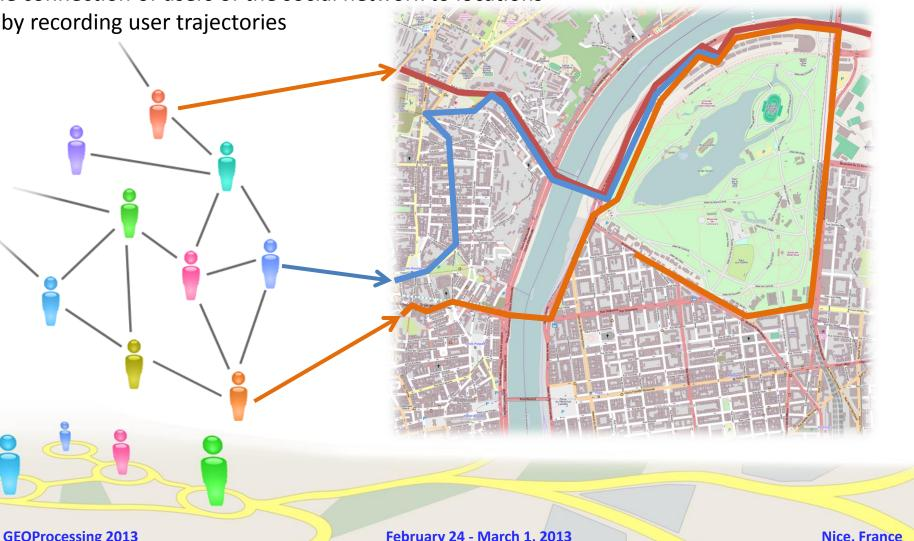


February 24 - March 1, 2013

# Background – Trajectories

The connection of users of the social network to locations is by recording user trajectories

February 24 - March 1, 2013



# Background – Trajectories



The trajectories are usually stored as a list of triples:

(latitude, longitude, time stamp)

(latitude, longitude, time stamp)	Blue		Red			Orange				
	lon	lat	time	lon	lat	time	lon	lat	time	2
	4.824	45.774	12:02	4.831	45.784	15:34	4.822	45.773	08:45	1/2
								45.773		
								45.772		
	6							45.773		~
								45.773		1 de
	3							45.773		11 Maria
								45.772		D
								45.775		
	3							45.778		1
								45.778		Ric.
	2							45.783		3
	4.852	45.784	12:13					45.785		-
				4.868	45.785	15:46		45.784		AE-
								45.785		
								45.786		And the second
								45.781		and a
								45.773		'ser
	i i							45.772		
				PEL HERE' HAVE & R	and the second		4.848	45.775	09:03	A
	A A A A A A A A A A A A A A A A A A A			to the part of the	a les les les	of the lot of the	· • [mid]	THE REAL PROPERTY.	P. Contraction of the local distance of the	A.
			1							
									-	

# Model and Query Language



### >The model

A graph based model designed to store routes and a hierarchy of geographical entities

- A social network
- A spatial network
- Life patterns

### >The query language

Designed to effectively retrieve data based on social, spatial and temporal conditions

- Select
- Move, HyperMove
- Join, Difference, Intersect

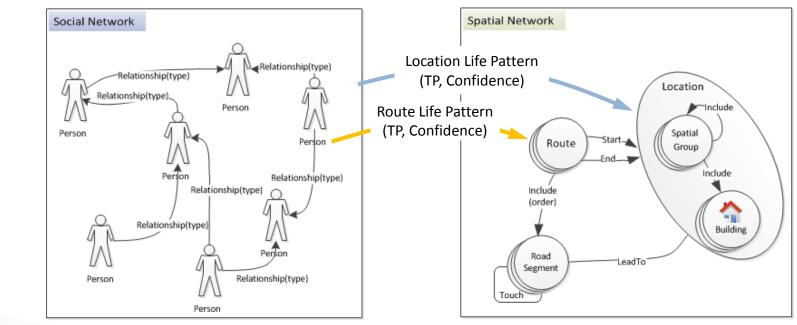
11 GEOProcessing 2013

February 24 - March 1, 2013

### Data Model



In a previous work we show that graph is a natural model for sociospatial data and it is more effective than the relational model

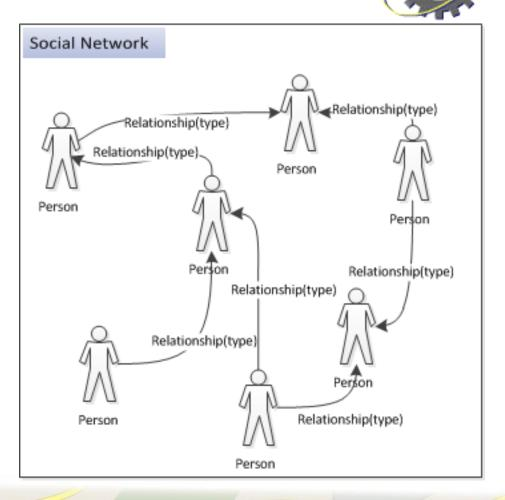




Doytsher et al., Querying geo-social data by bridging spatial networks and social networks, LBSN 2010

February 24 - March 1, 2013

- Nodes represent: users
- Labeled edges represent: different types of relationships

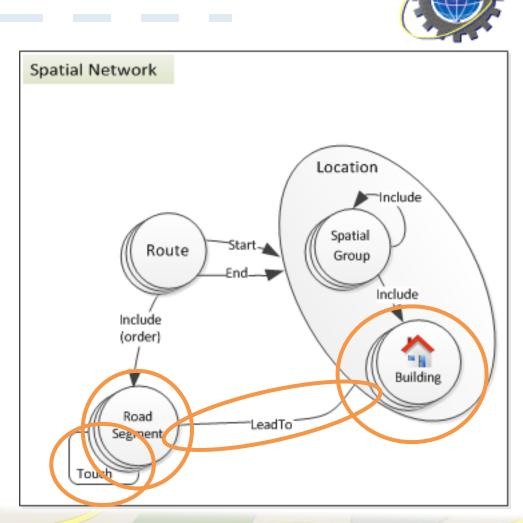




- Nodes represent the basic spatial entities: buildings and road segments
- Labeled edges represent: the topological relationships between the nodes

14

**GEOProcessing 2013** 

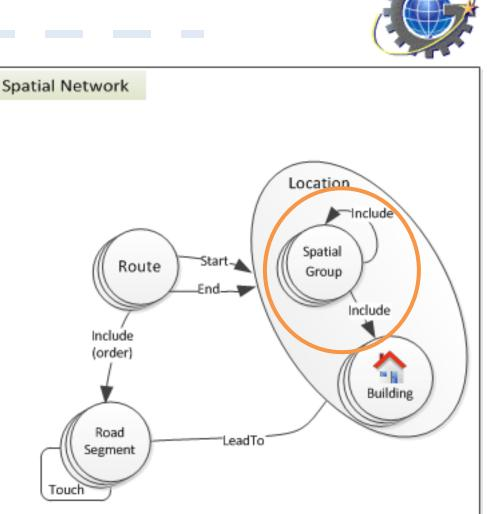


February 24 - March 1, 2013

 To represent a geographical hierarchy, there are nodes that represent spatial groups and edges that represent inclusion in spatial groups

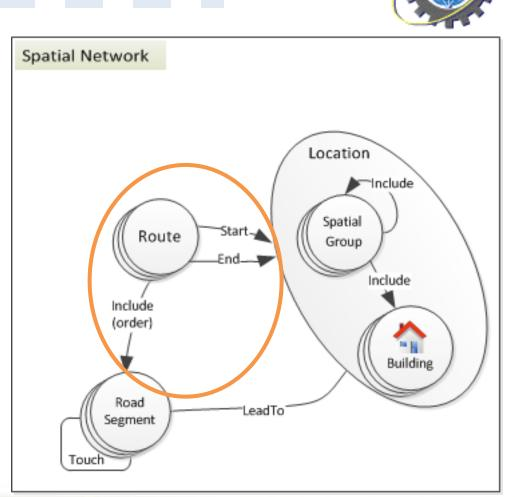
15

**GEOProcessing 2013** 



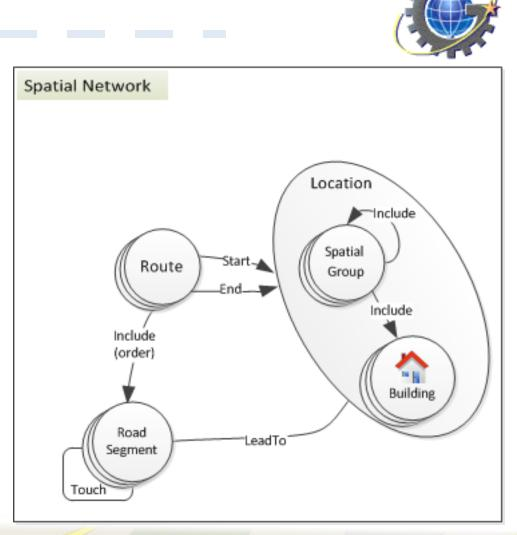
February 24 - March 1, 2013

- Routes are represented by route nodes and ordered *include* edges
- Start and end edges connect routes to locations



This model support representation of:

- Geographical entities and their hierarchy
- A road network and routes traveled by users



# The Model: Time Patterns



- Time patterns represent repeated events: "every week", "every day", "every Sunday", etc.
- There is a hierarchy of time patterns:
  - If an event happens at some level in the hierarchy, it also occurs in the higher levels
  - If Alice visits 10 Downing St. every workday, then Alice visits 10 Downing St. every week, every month, etc.
- Time patterns significantly reduces the amount of data



Zheng et al., Mining individual life pattern based on location history, MDM 2009

February 24 - March 1, 2013

### Query Language



- An algebra with six operators based on graph traversal and set theory
  - Select, Move, HyperMove, Join, Difference, Intersect
- Each operator returns a homogeneous set of nodes (nodes form the same type)



## The Query Language



- Expressive but still efficient (e.g. no Cartesian product)
- Comprises graph operations and set operations
- Enables efficient and effective retrieval of users or of geographical entities based on social, spatial and temporal conditions (the three data dimensions)

### **Future Research**



- Improve the storage system and the query language to support better temporal questioning
- Save and query events including repeating events
- Build and store location socio-spatial patterns
- Discover socio-spatial trends
- Socio-Spatial data mining





# **Thank You for Listening**

Acknowledgments to my colleagues:

Dr. Yaron Kanza, Ben Galon - for their contributions on the subject



February 24 - March 1, 2013

Nice, France

The Fifth International Conference on Advanced Geographic Information Systems, Applications, and Services: GEOProcessing 2013

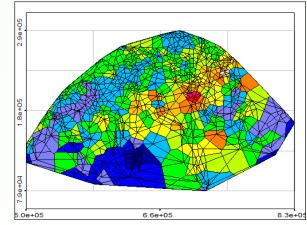
PANEL Discussion

## Environmental Data Modelling Using Machine Learning Algorithms

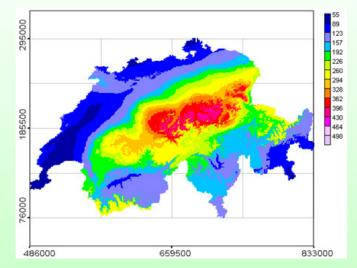
Prof. Mikhail Kanevski

Faculty of Geosciences and Environment University of Lausanne, Switzerland

Mikhail.Kanevski@unil.ch

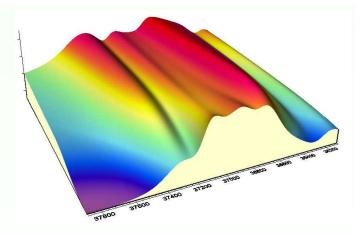






## **Environmental data**

- Multi-scale behavior, high variability at several spatiotemporal scales
- Uncertainties: from raw data to the results
- Input spaces (No. of independent variables): high dimensional [~(10-100)]
- Multivariate
- Detection of patterns in complex data, analysis of predictability. Difficult problem in a high-dimensional space
- Non-homogeneous data: data integration problem discrete/classes, continuous variables, science-based models, etc...
- Environmental phenomena are nonlinear



Spatio-temporal environmental data in terms of patterns/structures:

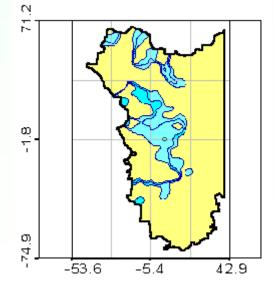
- pattern recognition
- pattern modelling
- pattern prediction

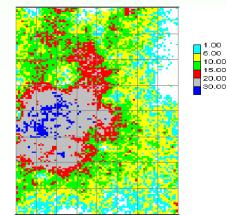
ML algorithms are efficient for many environnemental applications They are: universal, data-driven, nonlinear, robust...

- Artificial neural networks of different architectures: Multilayer Perceptron, Radial Basis Function Neural Network, General Regression Neural Network, Probabilistic Neural Network, Self-Organizing Maps,...
- Random Forests, Ensemble Learning
- Support Vector Machines; Support Vector Regression and other Kernel-based models

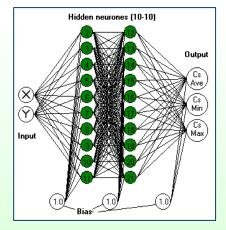
# Our Experience


- GIS, automatic cartography
- Remote sensing
- Geosimulations
- Geostatistics
- *Monitoring and time series*






- Natural hazards
- Environmental risks
- Modelling & analysis of socio-economic data
- Geodemography
- Epidemiology
- Crime data



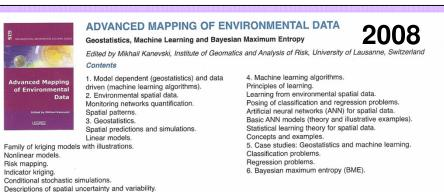






#### MACHINE LEARNING FOR SPATIAL ENVIRONMENTAL DATA THEORY, APPLICATIONS AND SOFTWARE

Mikhail Kanevski, Alexei Pozdnoukhov, Vadim Timonin



978 1 84704 026 8 • December 2007 • 352 pages • Hardback • 234x156 mm • 70.00 £ • 110.00 € • 140.00 \$



# Geo-data in social context

#### Intriguing multidisciplinary application scenarios and collaboration

dr inż. arch. Małgorzata Hanzl

Institute of Architecture and Town Planning Lodz University of Technology

Visiting Lecturer Faculty of Architecture Warsaw University of Technology Poland



## Monofunctional, car-oriented development - designed from a single perspective of transportation planning. St Laurent du Var, photo M.Hanzl

The Fifth International Conference on Advanced Geographic Information Systems, Applications, and Services GEOProcessing 2013 / February 24 – March 1, Nice, France

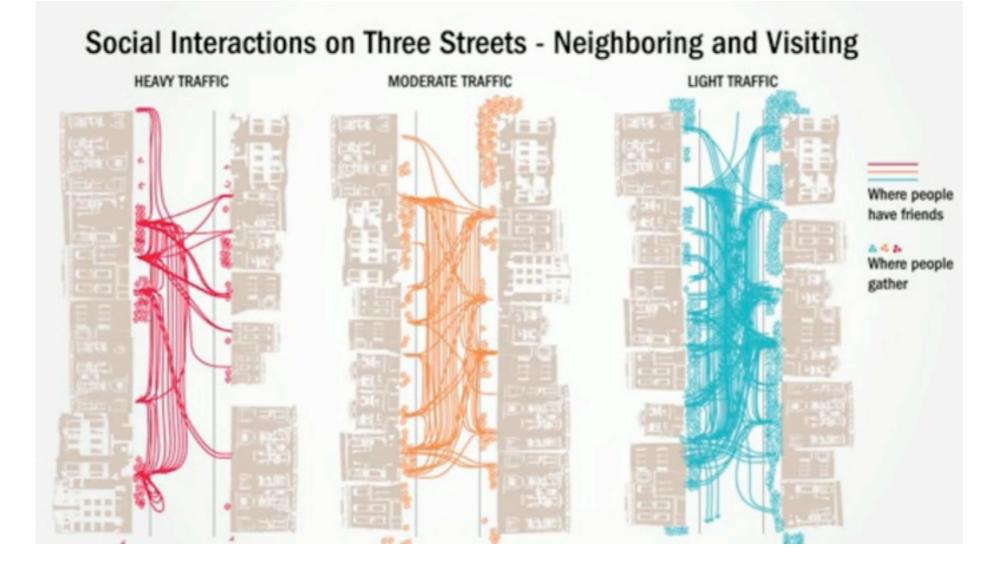
dr Małgorzata Hanzl Lodz University of Technology, PL



### Traditional neighbourhood, shaped in time, fulfilling many various requirements of human habitat, including need for social contacts. Nice Old Town, photo M. Hanzl

The Fifth International Conference on Advanced Geographic Information Systems, Applications, and Services GEOProcessing 2013 / February 24 – March 1, Nice, France

dr Małgorzata Hanzl Lodz University of Technology, PL



#### Donald Appleyard "Livable Streets", 1981

Source of graphics: http://www.streetfilms.org/

 Attempts to make the discourse more inclusive – shift towards lay perception and common sense approach and towards more comprehensive and more general, inclusive approach to science.

The requirement to establish "urban studies" as a separate discipline – Henry Lefebvre



- The revival of urban form and urban morphology studies.
- Right to the City James Holston, The Right to the City Movement <u>http://www.righttothecity.org/</u>







#### Development of geo-data applications observed recently is enormous. Though the requirements to interpret or just deal with interpretation of data analyses results requires knowledge of multiple scientific disciplines. As an urban planner I am used to heuristic approach to input data. Any urban planning elaboration is multidisciplinary. Anyway going into theoretical research there is a sort of epistemological problem which must be solved to allow for collaboration. The requirements to establish a common platform of research in urban studies – as we deal mostly with urban areas – has been so far stated in multifarious elaborations, coming from various disciplines. Albeit it still is not obvious in research practice.

Requirement to establish the **COMMENSIONAL STATE** of approaches of various disciplines: urban design, urban planning, urban morphology studies, GIS studies, sociology, anthropology, etc., as one of basic assumptions for ontology of outdoor spaces.

One of possible solutions could be object/ physical space oriented approach. E.g. a void/ an enclosure of street/square as a physical representation of anthropological notion of scene for public space activities. an example:

# a definition of a border

social entities

sociologist/ anthropologist

VS

public and private urban planner Possibilities to examine ways of usage of space basing on the available analyses of GIS data describing human behaviour in outdoor spaces.

#### Exemplary studies:

(1) the Space Syntax group, e.g., the Cityware project UK and several projects using methodology provided by Space Syntax all over the world; (2) MIT SENSEable City Lab, among others the Real-time city data project; (3) Urban Informatics Research Lab, QUT; and (4) Architectural League of NY, i.e.,: Sentient City, compare M. Hanzl et al. :<u>Human Geomatics in Urban Design—Two Case Studies</u> Future Internet 4 (1), 347-361

The hitherto pointed examination allows to define cultures of usage of space proper for various groups of people, of different characteristics. It opens new field

Yi Fu Tuan – started a new discipline called "human geography". Space and place: the perspective of experience, 1977

# What about foundation of "human geomatics?"

#### In lieu of the final conclusions:

#### "Golem" by Patrick Mccue, Tobias Wiesner based on a story Golem XIV by Stanisław Lem Teaser: <u>https://vimeo.com/56566980</u> / Final version: <u>https://vimeo.com/50984940</u>

"In this endless freedom of thought you find no answers to these basic matters of human being (...). This freedom of choice in its multitude and randomness led to burn up and confusion. As a consequence you got read of freedom to find security and meaning in self constructed cultures. Unaware you have started to plaque this whole of uncertainty with myths and cultures over thousands of years. Several bitter and sweet perceptions were necessary to add dignity to your lonely fate and to justify your existence on earth (...)."

#### In lieu of the final conclusions:

#### "Golem" by Patrick Mccue, Tobias Wiesner based on a story Golem XIV by Stanisław Lem Teaser: <u>https://vimeo.com/56566980</u> / Final version: <u>https://vimeo.com/50984940</u>

"In this endless freedom of thought you find no answers to these basic matters of human being (...). This freedom of choice in its multitude and randomness led to burn up and confusion. As a consequence you got read of freedom to find security and meaning in self constructed cultures. Unaware you have started to plaque this whole of uncertainty with myths and cultures over thousands of years. Several bitter and sweet perceptions were necessary to add dignity to your lonely fate and to justify your existence on earth (...)."

IARIA Nice, France Date: February 26<sup>th</sup>, 2013

# 3D Indoor Space: Indoor Spatial Awareness

Jiyeong Lee, Ph.D. Department of Geoinformatics University of Seoul, South Korea

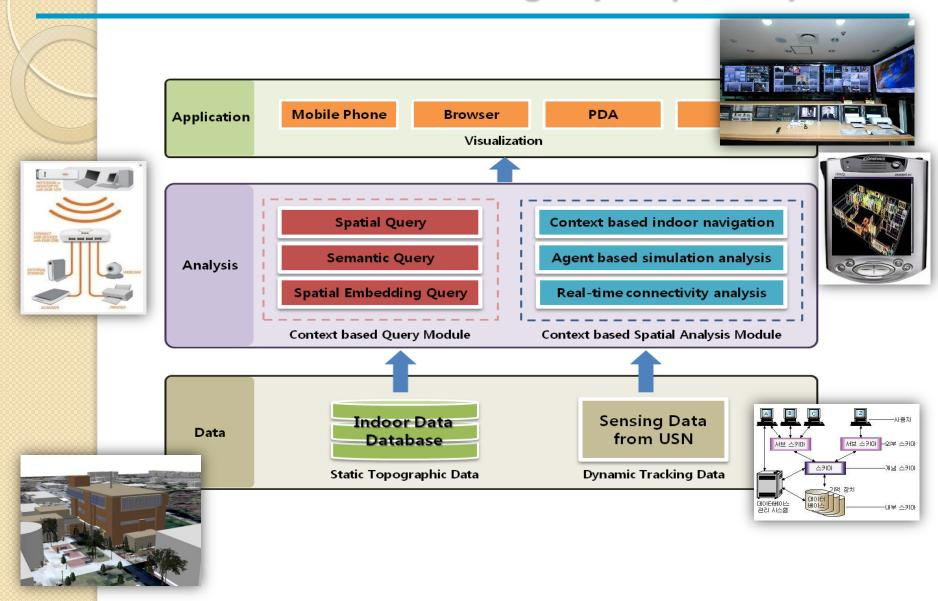
Jiyeong Lee, University of Seoul

## **Research Background:**

- After September 11, Madrid (2004) and London Bombings (2005)
- interested in developing and implementing Geo-spatial technologies to manage the disaster occurred in 3D Micro-Spatial Urban Area
- Requiring Intelligent Indoor Location-based System
- 80% of Life Time spending in indoor space.

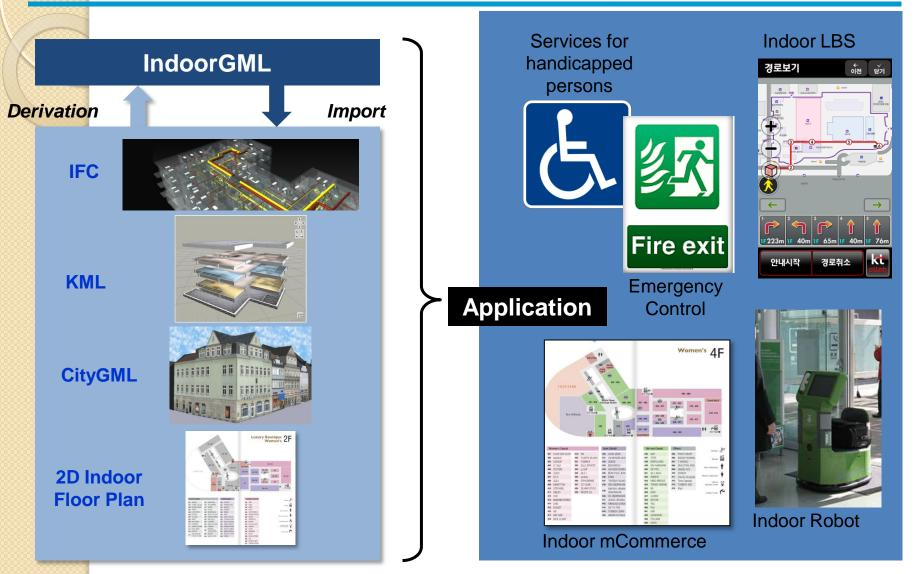


#### **Architecture of Real-time Emergency Response System**



Indoor Spatial Awareness

## Overview of IndoorGML (OGC)



Copyright © 2012 Open

Jiyeong Lee, University of Seoul

# **Research Challenges:**

- Indoor Spatial Theory and Data Modeling;
- Spatial-Temporal Data Model and Analysis
- Indoor Positioning and Tracking;
- Indoor Spatial Context-Awareness