
# Kansas Artistic Geologists and Illustrators

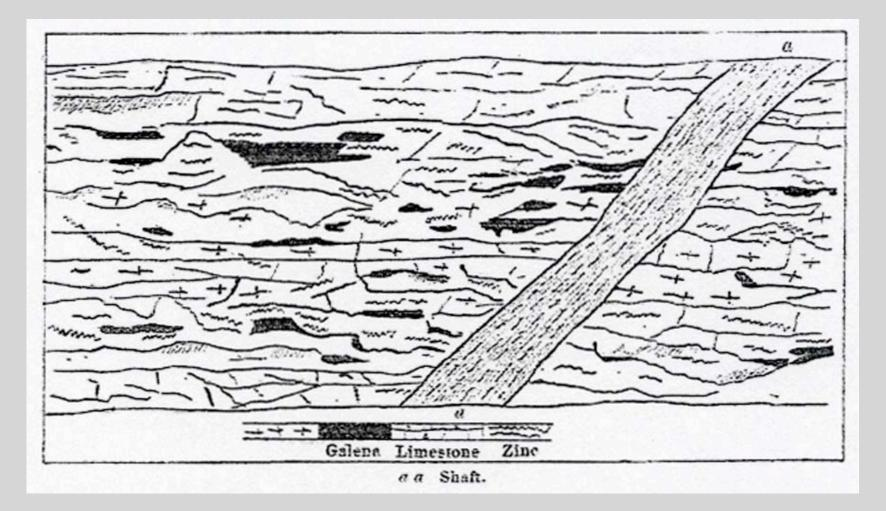
#### by

Daniel F. Merriam William W. Hambleton and John R. Charlton





Kansas Geological Survey The University of Kansas Lawrence, KS 66047



#### **Diagram showing a vertical section of zinc shaft on Short Creek**

(by B. F. Mudge)




Diagram showing the nature of the general surface erosion

(by Erasmus Haworth)




#### Field sketch at Des Moines, Iowa


(by Orestes St. John)



Landscape in Permocarboniferous times with *Eryops* in foreground (*by* Samuel Wendell Williston)




### Monument Rocks (Gove County, near K. P. R. R., looking northwest) (by S. W. Williston)



#### Measured section in field in Henderson County, Illinois


(by John C. Frye)



## Early rendering of R.C. Moore (by Jack Koenig)

Formal portrait of R.C. Moore hanging in lobby of Moore Hall, KU

(by Jack Koenig)




(The is a subscription of the second description of the second descrip	Nager 454 (
4/1/56(5)	72-13 S-185 A. C. +++++
H/1/56 (5)	22-125-188 DerCu-
	<u>╡╶╷╴╤╶╪╶╤╍┯╶┿╍╤╍</u> ╡╶╤╌╪╍┥╾┉╴╉╶┯╍┿╌╙╼╁╴╆╼┥╼┝╶┾╾┊╌┾╶┽╼
Real Real	- li st an weether Ht Level. Ht
SE	Le lt gry, weath It binh, thin wavy balles
The second secon	
Erinely ETT	
EnineCu	
	7.0+
	chique out of grahhn, d sigt
Roul- En 3.	e 1, 0
Refrett	and solution to the
	- Shelle perty, he
Ru Ros of The	& Hich weath bloggoures, Ed, veryounted
Rick Buff of 10	a A race to les part
ECOX.	Chonita, and Scilige anculopicta, Principle Gra
Outelona -	0.5 Ab the the ment fit well leminets at any miner
Sumore SQ 25	-3. Shelt beloging blocky, ashlem.
E E P	" La vinprie soft shelp w/ mante i clock noteen + licely
*	Letty he muse on Origin, Belliophin to this
	garty. mo turesen.
Grandia * 6950	Leverprison shelp of mout Selfer notel, Elichy Lity ho mer, od. Orgin, Bellington op this Gentre 1930 fur seen.
E	do lique, sett, success sal imprice, to inst
	mulis
	━━━━╈┥┥┥
THE THE	
	Shi dhe bld, lielid dayiy, pelisypors
	╺╼╸╝╾╴┽╷┝╍┽╍╎╶╋┈┽╶┧┈┿╌┈╌┿╩┝╖┽┈╸╶┧╶┽┈╆╾┽╶╇╅╬╌╩╶┝╌┆
	- Htelen moth at in alt hatter march
	5. It blyy, with with give, aft fuele mices.
12-3++	in the second
	J. 101. To deelle - alia . FW men cart pres lapicos
1 a 2.	Alth to distill sty soft mum cart frey leaves
P 2	
F F S S S S S S S S S S S S S S S S S S	· · · · · · · · · · · · · · · · · · ·

Measured section of Oread Formation east of Lawrence, Kansas on Kansas Turnpike

(by Raymond C. Moore)




Field sketch from doctoral dissertation notebook near Hannibal, Missouri (by R.C. Moore)



#### Sketch of Marble Canyon and Vermilion Cliffs in Grand Canyon made on Birdseye expedition in 1923

(by R.C. Moore)



## Landscape probably in Europe, 1928

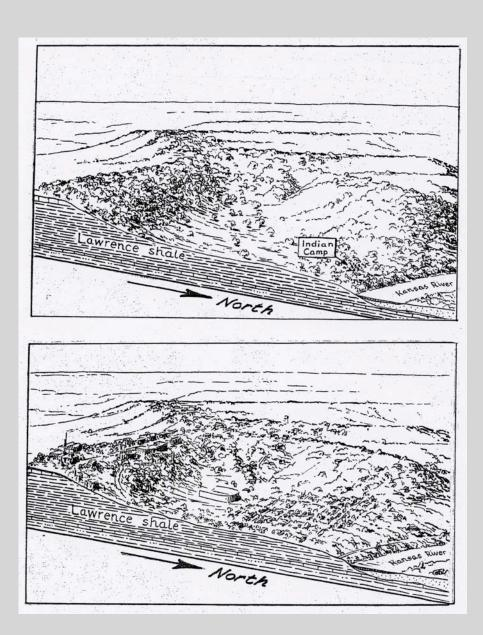
(by R. C. Moore)



Field sketch along US Highway 40 in Wabaunsee County, Kansas (by R.C. Moore)




Pen and ink drawing of outcrop on Kansas Highway 18 in Riley County (by R.C. Moore)



# Block diagram showing Mt. Oread then and now

(by R. C. Moore)



## Formal portrait of Erasmus Haworth

(by R. C. Moore)

