

Qikiqtani Truth Commission

Community Histories 1950-1975

Igloolik



Qikiqtani Inuit Association

Published by Inhabit Media Inc. www.inhabitmedia.com

Inhabit Media Inc. (Iqaluit), P.O. Box 11125, Iqaluit, Nunavut, X0A 1H0 (Toronto), 146A Orchard View Blvd., Toronto, Ontario, M4R 1C3

Design and layout copyright © 2013 Inhabit Media Inc.

Text copyright © 2013 Qikiqtani Inuit Association

Photography copyright © 2013 Library and Archives Canada, Northwest Territories Archives, and Tim Kalusha

Originally published in *Qikiqtani Truth Commission: Community Histories 1950–1975* by Qikiqtani Inuit Association, April 2014.

ISBN 978-1-927095-62-1

All rights reserved. The use of any part of this publication reproduced, transmitted in any form or by any means, electronic, mechanical, photocopying, recording, or otherwise, or stored in a retrievable system, without written consent of the publisher, is an infringement of copyright law.

We acknowledge the support of the Government of Canada through the Department of Canadian Heritage Canada Book Fund program.

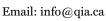
We acknowledge the support of the Canada Council for the Arts for our publishing program.

Please contact QIA for more information:

Qikiqtani Inuit Association

PO Box 1340, Iqaluit, Nunavut, X0A 0H0

Telephone: (867) 975-8400 Toll-free: 1-800-667-2742 Fax: (867) 979-3238











Errata

Despite best efforts on the part of the author, mistakes happen. The following corrections should be noted when using this report:

Administration in Qikiqtaaluk was the responsibility of one or more federal departments prior to 1967 when the Government of the Northwest Territories was became responsible for the provision of almost all direct services. The term "the government" should replace all references to NANR, AANDC, GNWT, DIAND.

p. 11: Unlike many other communities across the Arctic, many of Igloolik's families occupied ilagiit nunagivaktangit until well into the 1970s.

p. 12: Those old places are easy to spot. I've been to many places by dog-team, in the direction of Pond Inlet and others, where I've seen rocks piled one on top of the other [i.e., Inuksuit]. They were fixed like that by Inuit. They are everywhere.

p. 13: The major geographical feature for the Amitturmiut were two areas of open water where two strong currents meet west of Rowley Island, where seals and walrus are especially abundant.

p. 14: New ice forms during October, and by November, Foxe Basin is almost completely covered in ice.

p. 15: The Amitturmiut followed a seasonal round. In winter, men hunted at seal holes on the thick sea ice. As the days became longer, hunting activity increased.

p. 15: As one hunter, Louis Alianakuluk, explained in 1974:

pp. 17-18: Should one choose to occupy the land beyond three years, then they are bound to face peril, which might include death, therefore they had to follow this rule.

pp. 17-18: Few foreign travellers to the area reached northern Foxe Basin overland through Arctic Bay or Pond Inlet because the water route to the area was often dangerous and at times impassable owing to the thick pack ice that formed in the basin. An early Canadian Qallunaat encounter occurred in 1913, when Alfred Tremblay, a member of one of Captain Joseph Bernier's expeditions, travelled to northern Foxe Basin from Pond Inlet by dog team while surveying for economic mineral potential. While these explorations demonstrate early points of contact between Inuit and Qallunaat, the events also hold as memorable encounters integrated in Amitturmiut stories and histories.

p. 19: The expanding Hudson's Bay Company (HBC), took over the established trade at Repulse Bay in 1919 and at Pond Inlet in 1921, and squeezed other British and Canadian firms out after the First World War.

p. 22: In 1931, Fr. Etienne Bazin, an Oblate missionary, arrived in the region and built a tiny mission at Avvajja, one of the Coxe Islands lying west of Igloolik Island.

- p. 22: The divide was also geographical; the Anglicans were generally living and hunting north or northeast of Igloolik Island, while the Roman Catholic missionaries were mostly found farther south.
- p. 23: Its establishment and re-establishment dramatically increased the ability of Inuit to make regular visits to trade, sparing them the long journey by gimmiit to either Arctic Bay or Repulse Bay.
- p. 24: His companions Therkel Mathiassen (Tikkilik) and Peter Freuchen (Piitarjuag) are also remembered.
- p. 24: Later in this period, a small party of young English scientists, Tom Manning's British Canadian Arctic Expedition, also visited Igloolik to study birds and survey several poorly mapped coastlines.
- p. 31: In his reflections about this same period from an Inuit perspective, James Arvaluk, a prominent politician from Igloolik and an early president of the Inuit Tapirisat of Canada, shares a similar view, but adds that Inuit were expected to provide labour, not leadership. He also describes all the changes and plans as creating a "semi-artificial society" because Inuit could not fully see the "disintegration of Inuit values, Inuit beliefs, or our Inuitness."
- p. 40: Some Inuit worked for the HBC as clerks or general workers, but the level of distrust between Inuit and the HBC was sometimes high.
- p. 43: Long before people began to settle permanently at Igloolik, Anglican missionaries from Pond Inlet and near Arctic Bay included Igloolik in their travels, and in 1959, Noah Nasook established a rectory at Igloolik, not far from Siuraarjuk, where he was born in 1916. Nasook had started travelling with missionaries in 1938 and "learned bit by bit about the ministry."

- p. 44: The last of the families came to live in Igloolik from the land in the 1980s.
- p. 45: The mushroom-shaped structure designed by the Montreal firm Étude Papineau Gérin-Lajoie Le Blanc (which also designed Quebec's pavilion at Expo 67) was built from 1973 to 1974. For many years the building was home to the Igloolik Oral History Project.
- p. 46: Among all the formal and informal organizations and networks springing up in Igloolik, however, few were devoted to passing on Inuit history or traditional knowledge.
- p. 46: note: this is an important change

The huge concrete iglu was soon boarded up and was eventually torn down in 1995 after part of the roof collapsed.

- p. 48: collected more than five hundred interviews over two decades,
- p. 48: Around 1974, Noah Piugaatuk spoke to the Inuit Land Use and Occupancy Project about the erosion of the isolation that had protected Igloolik and the Amitturmiut.

Dedication

This project is dedicated to the Inuit of the Qikiqtani region. May our history never be forgotten and our voices be forever strong.



Foreword

s President of the Qikiqtani Inuit Association, I am pleased to present the long awaited set of reports of the Qikiqtani Truth Commission.

The *Qikiqtani Truth Commission: Community Histories 1950–1975* and *Qikiqtani Truth Commission: Thematic Reports and Special Studies* represent the Inuit experience during this colonial period, as told by Inuit. These reports offer a deeper understanding of the motivations driving government decisions and the effects of those decisions on the lives of Inuit, effects which are still felt today.

This period of recent history is very much alive to Qikiqtaalungmiut, and through testifying at the Commission, Inuit spoke of our experience of that time. These reports and supporting documents are for us. This work builds upon the oral history and foundation Inuit come from as told by Inuit, for Inuit, to Inuit.

On a personal level this is for the grandmother I never knew, because she died in a sanatorium in Hamilton; this is for my grandchildren, so that they can understand what our family has experienced; and it is also for the young people of Canada, so that they will also understand our story.

As it is in my family, so it is with many others in our region.

The Qikiqtani Truth Commission is a legacy project for the people of our region and QIA is proud to have been the steward of this work.

Aingai,

E7-1865 J. Okalik Eegeesiak President Qikiqtani Inuit Association Iqaluit, Nunavut 2013





gloolik, with more than 1,500 residents, is the second-largest community in the Qikiqtaaluk region, but it was among the last to be firmly called home by its local population. Unlike many other communities across the Arctic, many of Igloolik's families occupied ilagiit nunagivaktangit until well into the 1960s.

The hamlet is located on Foxe Basin, south of Fury and Hecla Strait, about 70 kilometres north of Hall Beach, 400 kilometres from Pond Inlet, and 850 kilometres northwest of Iqaluit. Before services and people were concentrated at the present hamlet, Igloolik, meaning, "there is a house there," was the name given to a cluster of large pre-contact dwellings east of the present community. The name was later applied to Igloolik Point and Igloolik Island. The bay in front of the present hamlet was called Turton Bay by nineteenth-century explorers. It is now known as Ikpiarjuk, "the pocket," in traditional Inuit toponymy.

Today, people who belong to this hamlet are usually known as Iglulingmiut, but an earlier name for part of the region's population is Amitturmiut, a group who frequently travelled to the Pond Inlet area. Those from south of the region, more closely affiliated with Repulse Bay's people, are among the Aivilingmiut. They are bound to the sea, land, and ice of the region, and to each other, through hunting, language, cultural activities, kinship, and environmental understanding.

The use and occupancy of the area goes back at least four thousand years. Because the land is now rebounding where it was once deeply depressed by ancient glaciers, the region's archaeological sites tell a story of different human cultures, with remains of the earliest on the highest places. These higher, earlier sites offer archaeologists evidence of earlier populations whose shelters, tools, and tiny works of art were different from those of Inuit, whose own ancestors have been here for about a thousand years. Inuit call their immediate predecessors Tuniit. Louis Alianakuluk said to researchers around 1974:

Yes, and the Tuniit were here before, but they are gone. They're gone from here, but the house sites are around. They were other people before our ancestors. We are here because our ancestors are real. There will be our descendants who won't be Qallunaat.

Following the Tuniit, there were several centuries in which Inuit occupied the area and adapted to centuries of climate change. Alianakuluk spoke about this.

We live here because our ancestors did before us. If they had not lived here, I don't know what we'd do, we wouldn't have anything. They tried hard to hunt animals in order to live—that's why we are living.

Those old places are easy to spot. I've been to many places by dog-team, in the direction of Pond Inlet and others, where I've seen rocks piled one on top of the other [i.e., Inuktuit]. They were fixed like that by Inuit. They are everywhere. Not only were Inuit "everywhere," they were living at a crossroads in the network of long travel routes linking different parts of the Qikiqtaaluk region to places farther south and west. When the first European travellers arrived in 1822, they found that people at Igloolik already had imported metal implements that reached them by trade with their neighbours.

Igloolik is now the main population centre for the people living on northern Foxe Basin, whose traditional territory and community hunting area extends westward across Melville Peninsula, northwards towards the Arctic Bay area, across and around Foxe Basin to the Piling area of Baffin Island's west coast, and south towards Repulse Bay. The major geographical feature for the Amitturmiut was the area of open water where two strong currents meet west of Rowley Island, where seals and walrus are especially abundant. Apart from Igloolik, the region has another main population centre nearby at Hall Beach, a community that grew in the 1950s around a DEW Line main station. Although Igloolik is well connected to neighbouring communities by traditional travel routes and modern snowmobile trails, the northern Foxe Basin region is often considered to be divided from its neighbours by coastlines with relatively poor hunting.

Igloolik is a community with strong Inuit traditions. It has been called the cultural epicentre for the Inuit people. If this were at least partly true, it would be because the marine environment has long supported a large population. As a result, the first permanent trading post in the region dates only to 1947. Not surprisingly, the RCMP reported in 1953 that "natives in the Igloolik area appear to adhere more to native ways and clothing" than other Inuit in the North Baffin and Foxe Basin region. The cultural richness of the community is known outside Nunavut through many efforts, including a long-lasting oral history project, dedicated ethnologists and other social scientists, and Igloolik artists.

This community history can only reveal a small part of the vast amount of Inuit knowledge and perspective that has been preserved, revealed, and interpreted to Nunavummiut and to the country and the world at large about the Igloolik area. Igloolik is 94% Inuit. It is both a lively community where Inuit values and practices are integrated into daily life and a government town that attracts Inuit and non-Inuit inhabitants from other parts of Canada.

Taissumani Nunamiutautilluta

Foxe Basin is a large body of salt water that, historically, has been covered almost year-round with ice. The island-studded northern end, lying between Melville Peninsula and the coast of Baffin Island, is more fertile and productive of sea life than the more open southern end near Southampton Island and the Foxe Peninsula. The prevailing surface currents flow in from the ice-clogged Fury and Hecla Strait in the northwest, south to a point abreast of the north tip of Southampton Island. There the current splits—an important stream returns counter-clockwise west of Baffin Island, some flows southwest through Rowe's Welcome Sound, and the remainder pushes south through Foxe Channel to join Hudson Strait.

Sea ice is of paramount importance to the region's settlement and history. Foxe Basin has both land-fast sea ice and drift ice. The land-fast ice extends from some shorelines as much as 10 kilometres into the basin. The drift ice is characterized by its roughness and constant motion. New ice forms during October, and by November, Foxe Basin is completely covered in ice. The ice starts melting in May or June, but it's not until August that the ice begins to rapidly disintegrate, with only small patches of loose ice remaining by September.

Amitturmiut have enjoyed an abundance of sea mammals—seals, walrus and whales—that thrive in the cold waters of Foxe Basin. Amitturmiut territory also extends westward across Melville Peninsula (largely for

caribou hunting), where good travel routes exist and are frequently used between Igloolik and northern Baffin Island.

The Amitturmiut followed a seasonal round. In December and February, men hunted at seal holes on the thick sea ice. As the days became longer, hunting activity increased as they moved onto the ice to hunt seal and walrus. Two sea-ice villages were usually established, one near Igloolik Island and the other north of Hall Beach near Foster Bay. As spring arrived, the families moved to the shoreline, where they continued hunting seal and walrus, and began travelling inland onto Melville Peninsula to hunt caribou. In summer, the inland caribou hunts intensified in the search for hides in prime condition for clothing. In September and October, as the ice began

to freeze over and the days became shorter, people finished their preparations for winter and moved into their winter dwellings.

The relationship with the land was not a purely practical thing; it went to the heart of what it meant to be Inuit. As one Elder, Louis Alianakuluk, explained in 1974:

If I were asked by a [Qallunaaq], "Are you happy with your land?" I'd tell him that I was very happy with it. It has animals and you can see for miles. It seems barren, but if you travel, you see animals. Seeing live animals gives the greatest joy to Inuit.

Amitturmiut adapted over centuries to the unique challenges of Foxe Basin. Their understanding of weather patterns, ice, animal activities, and astronomy were integrated into everyday lives through practical instruction of young people as

Igloolik Hunters
NWT ARCHIVES





well as through stories, a rich cosmology, and spiritual beliefs. Interaction with nature was based on a great respect and inherent understanding of the need for stewardship of the animals, and of the land and sea. Hubert Amarualik spoke eloquently to researchers in 1993.

A land could only be occupied for three years. No one can live on this land beyond the three years ... That was the way they lived, always moving to another [place], never occupying one land beyond three winters ... The land itself was prevented from "rotting" by this. Should one choose to occupy the land beyond three years, then they are bound to face peril, which might include dearth, therefore they had to follow this rule.

This understanding of the region's resources and migration patterns meant Amitturmiut did not inhabit the same winter ilagiit nunagivaktangit year after year, but moved in order to give the land time to recuperate. Researchers in the 1960s identified eight main Amitturmiut hunting areas in the period from 1930 to 1966, each consisting of some core settlement locations with a surrounding land-use area. These areas often overlapped slightly with the use areas of neighbours, but were strongly associated with particular families.

OPPOSITE PAGE:
Young Inuk wrapped
in white fox fur, 1953
LIBRARY AND ARCHIVES
CANADA

EARLY CONTACTS

The first documented visit by Europeans to Foxe Basin was from 1822 to 1823, when Captains William Parry and George F. Lyon sailed their Royal Navy vessels, HMS *Fury* and HMS *Hecla*, into the basin. Later, in 1867 and then in 1868, American explorer Charles Hall travelled to the area to investigate the fate of the missing Franklin Expedition. Both times, Hall travelled by dog sled north through Repulse Bay along the coastline. Many other

early foreign travellers to the area reached northern Foxe Basin overland through Arctic Bay or Pond Inlet because the water route to the area was often dangerous and at times impassable owing to the thick pack ice that formed in the basin. An early Canadian Qallunaat encounter occurred in 1913, when Alfred Tremblay, a member of one of Captain Joseph Bernier's expeditions, travelled to northern Foxe Basin by dog team while surveying for economic mineral potential. While these explorations demonstrate early points of contact between Inuit and Qallunaat, the events also hold as memorable encounters integrated in Amitturmiut stories and histories.

CHANGING PATTERNS OF LIFE

Unlike Inuit in many other parts of Qikiqtaaluk, Amitturmiut had little direct contact with Scottish or American whalers, who were regular visitors at Pond Inlet from 1820 and at Repulse Bay from 1865. Despite this, Amitturmiut traded for imports by making long trips to meet the whalers, or else they traded with Tununirmiut in Northern Baffin Island and Aivilingmiut at Repulse Bay. The introduction of firearms and whaleboats changed the hunting, settlement, and mobility patterns of the Amitturmiut. Initially, firearms were specialized tools for hunting particular species under specific conditions, such as during the winter caribou hunt, when the white background and crunchy snow prevented a stealthy stalking of the prey. While the scarcity and high cost of ammunition in the region slowed their adoption, over time guns became more widespread. By the 1930s, the hunting of seals and walrus involved both traditional technologies and rifles.

Amitturmiut acquired whaleboats much later than Aivilingmiut at Repulse Bay and used umiat (skin boats) instead:

People here did get wood to frame their boats. They would use it to tow a walrus, and they made it so that it could carry a number of people. They used skins to cover the frames; they used sealskins and bearded sealskins for covering, and walrus hide when it was torn. That is how it was when they began to use boats.

The introduction of sturdier wooden whaleboats had a significant impact. As one Inuk explained, the whaleboat "was a great convenience to us compared with the skin boats, right to the time when it got flexible because of long use. It was able to haul in two walrus carcasses... Because we needed a lot of meat to survive, boats were important in the walrus-hunt." The new whaleboats eventually led to the abandonment of the umiat as the whaleboats were more stable, allowed for greater visibility when hunting and travelling, and could carry more hunters and heavier loads.

By the 1890s, some American whaling ships were wintering occasionally at Repulse Bay, and in 1903 Scottish interests began a regular year-round presence at Repulse Bay as well as Pond Inlet, both accessible to the Amitturmiut. The expanding Hudson's Bay Company (HBC), which took over the established trade at Repulse Bay in 1919 and at Pond Inlet in 1921, squeezed these and other British and Canadian firms out after the First World War. These permanent and well-supplied trading posts reinforced existing patterns of trade and travel and provided Amitturmiut with more stable access to manufactured goods.

The trading posts required people to travel greater distances and further incorporate trapping into their seasonal harvesting cycle to acquire boats, guns and ammunition, foodstuffs, and other imports. One incident of travel of this kind has become famous because it intersected with a great tragedy that befell a party travelling through the region. For many years, visitors to Igloolik were told about the terrible experience of a woman named Ataguttaaluk, who with her second husband Ituksarjuaq, was powerful at Avvajja and Igloolik after 1920. As a young wife, Ataguttaaluk and her first husband were in a party of a dozen people who ran out of food in unusually deep snow in the interior of Baffin Island. Their long absence left other

Inuit fearing the worst, and a party including Fr. Mary's informant, Atuat, set out with great misgivings on their own trip to stock up on ammunition. As Atuat told the story more than half a century later, the horror of finding the young woman surrounded by evidence of cannibalism was matched by her condition. They approached her melting and broken iglu where her husband had posed his harpoon, telescopes, and rifles to attract attention.

When I reached the edge of the hole, I grabbed my mother's clothing. Ataguttaaluk was there in it. However, what a horrid sight! She was like a bird in its egg. She seemed to have a beak and like some sorts of miserable small wings because she no longer had sleeves, having eaten part of her atigi.



Two men in fur LIBRARY AND ARCHIVES CANADA



Man cutting meat while woman looks on, 1953
LIBRARY AND ARCHIVES
CANADA

Rescued by these relatives, Ataguttaaluk returned to Igloolik and regained her health. She was an early convert to Catholicism in the 1930s. Igloolik's Ataguttaaluk Elementary School is named in her memory and honour.

The introduction of western technologies and increased importance of fur trading affected the seasonal migration cycle of Amitturmiut. People cached more food from the summer walrus hunt and were able to live off these caches well into the winter. Anthropologist David Damas states that with the introduction of the whaleboat and firearms the inhabitants of the region went through the "stage of their greatest economic well being from the stand point of meat production." The rich resources of Foxe Basin

attracted people from Pond Inlet and Repulse Bay during the 1920s and 1930s. According to some estimates, the population of Foxe Basin may have doubled during this period.

The 1920s also brought the Amitturmiut into contact with the RCMP. The Force established a detachment at Pond Inlet in 1923, and the first recorded patrol from there to northern Foxe Basin came that same year, when the police came to collect a participant and some witnesses involved in the 1920 killing of trader Robert Janes. After this, RCMP attempted a patrol to the Foxe Basin region annually.

A more significant cultural change crossed from Pond Inlet to the Igloolik area in the early 1920s. This was Christianity, brought by an Inuk named Umik, who preached a crossing of Anglicanism with Inuit spirituality. This was one of the distant offshoots of a mission established in Cumberland Sound in 1896, from which Christianity spread, aided by the printing of gospels in Inuktitut syllabics. Over time, however, many Christian ideas were absorbed into Inuit culture, without completely ending the influence of earlier beliefs or practices. With the later overlay of Christian ideas through Canadian law, many Inuit practices related to marriage and kinship, including spouse exchange, disappeared.

In 1931, Fr. Herve Bazin, an Oblate missionary, arrived in the region and built a tiny mission at Avvajja, one of the Coxe Islands lying west of Igloolik Island. It soon burned, and in 1937, Fr. Bazin moved east to Igloolik Island. He was joined there by Fr. Jean-Marie Trebaol and the tiny Mission vessel *St. Thérèse*, which brought building materials for a new mission station. This became the first permanent Qallunaat establishment in northern Foxe Basin. Initially, this establishment had little impact on the hunting and migration patterns of Amitturmiut, although some Elders and injured or sick Inuit chose to stay near the mission. Additionally, the rivalry between competing Catholic and Anglican missionaries also created serious social divisions among Inuit in the area. The divide was not only dogmatic, but also geographical; the Anglicans were generally found living and hunt-



ing north or northeast of Igloolik Island, while the Roman Catholic missionaries were mostly found farther south.

In 1939, the Qallunaat presence on Igloolik Island was reinforced by the HBC building its first post on Foxe Basin north of Repulse Bay. Unfavourable ice conditions prevented resupply and forced the post to close between 1943 and 1947. Its establishment and re-establishment dramatically increased the ability of Inuit to make regular visits to trade, sparing them the long journey by qimmiit to either Pond Inlet or Repulse Bay.

Apart from traders and missionaries, the Amitturmiut also had contacts with a wider world through the occasional party of visiting scientists. In 1921, a party of Danish and Greenlandic scientists calling themselves the

Inuit children
playing in front of
the RC Mission,
September 1958
LIBRARY AND ARCHIVES
CANADA

Fifth Thule Expedition entered northern Foxe Basin as part of their quest to collect Inuit songs and traditions and to pursue their grand ambition to discover the origins of Inuit as a separate people. Their leader, Knud Rasmussen, is still remembered as Kunuti in Igloolik. His companions Therkel Mathiassen (Tikkilik) and Peter Freuchen (Peterjuaq) are also remembered.

Later in this period, a small party of young English scientists, Tom Manning's Cambridge Arctic Expedition, also visited Igloolik to study birds and survey several poorly mapped coastlines. In 1937, Graham Rowley's archaeological excavations at Avvajja confirmed the existence of a distinctive ancient culture in the Foxe Basin that had earlier been named the Dorset culture. In the 1950s, the Danish archaeologist Jorgen Meldgaard, whose work on Igloolik Island and the Fury and Hecla Strait continued the earlier work of Rasmussen and Rowley, explored the rich human history of the region over four millennia.

In the period after 1930 when missionaries and fur traders were becoming established at Igloolik and white fox trapping was most profitable, there was little direct government involvement in assuring a minimum level of well-being for the Amitturmiut. While the RCMP tried to conduct annual patrols from Pond Inlet and distributed a certain amount of food or ammunition as "relief" when they met people who were experiencing hard times, anything to do with medical care or other assistance was handled by the HBC or the missions. Schools were still in the future, the annual government supply ships to the Eastern Arctic never got this far up Foxe Basin, and aircraft, though seen once or twice in the late 1930s, were extremely rare visitors. This changed suddenly in 1955, when the US Army Air Force established a DEW Line main station at Hall Beach, along with several auxiliary and short-lived intermediate sites across northern Foxe Basin. At this point, the federal government began to play a more sustained role in the southerly parts of the Amitturmiut territories, with inevitable ripples throughout the region. By 1958, there were almost 150 people camped on Igloolik Island, 100 of whom lived at the settlement and hunted at the floe

OPPOSITE PAGE:
Woman working
with a fox pelt, 1953
LIBRARY AND ARCHIVES
CANADA



edge, the other 50 living 8 kilometres east of the post at Igloolik Point. The regional Inuit population (including Hall Beach) was considerably larger, well over 600 in 1965.

Sangussaqtauliqtilluta, 1955–1966

The Amitturmiut region experienced two sudden changes in the period after the Second World War. In the QTC community histories, these sudden changes are called Sangussaqtauliqtilluta, meaning "the time when we started to be actively persuaded, or made to, detour or switch modes." These words underline the fact that people went through enormous changes in a short time. Not all changes were harmful, but all required an effort to adapt traditional ways of thinking and living, to new circumstances. The main tendency in this period was to break up a life in which whole families and kin groups coordinated their efforts to produce food and maintain their social cohesion. In the earlier period, Taissumani Nunamiutautilluta, a centre like Igloolik existed only to provide trade goods and other imported services to people who continued to live in dispersed settlements around their regions. In the Sangussaqtauliqtilluta, people became centralized or "sedentary" in the community and moved outwards from it to carry on their traditional activities. In the words of an observer, the people moved from a relationship with the land which was "simple and profound" to a new relationship in which the new settlement was dominated numerically by Inuit, but socially by Qallunaat, whose business was "conscious social change."

For the Amitturmiut of northern Foxe Basin, these disruptive events occurred in two stages. The Americans forced the federal government into action in 1954 when plans were finalized to construct the massive radar defence program, known as the Distant Early Warning Line, across the Arctic from Alaska to Greenland. When the US Army Air Force established the FOX-Main DEW site south of Igloolik at Hall Beach, new opportunities for casual employment, medical care, and other attractions were created in the region. Hall Beach quickly acquired a year-round Inuit population.

The second stage was more fully planned and directed by the federal government as part of a general program to bring government services into the North, and to prepare for economic development. With the changes introduced by the DEW Line, the federal government's Department of Northern Affairs and National Development began to re-examine the former policy of encouraging Inuit to continue hunting and trapping from their widely distributed habitations on the land. In the mid-1950s, official policy was to encourage Inuit to adopt southern ways wherever the impact of contact was already strong, but to buffer the more remote settlements against sudden change. Three important policies cut across all communities, although the government did not seem to understand how big an impact they would have.

The first policy was a major public health initiative to eradicate tuberculosis, which led to the evacuation of sick Inuit to hospitals in the south. For the people of Igloolik this meant evacuation by air. Second was the policy of universal education, usually delivered with rosy promises of jobs in the communities. The third program was Inuit housing, which was meant to provide comfortable and healthy living conditions, which it eventually did, but at a higher cost than intended. These three policies had the somewhat surprising result of producing the speedy relocation of almost every family into a sedentary life in a few centralized settlements. As a result, they can be seen as markers of the Sangussaqtauliqtilluta period, but it would be years before their implications became evident.

The significance of the changes during the 1960s was not fully recognized at the time. The two missions and the HBC were joined by a little

school, a nursing station, and some houses for Inuit. In the meantime, the sealskin trade began one of its periodic slumps in 1964.

In this short period, however, more and more children were separated from their parents for health treatments and schooling. Some students lived in the hostel in the settlement but others, especially Catholics, were sent to the Chesterfield Inlet Indian Residential School and its residence, Turquetil Hall. In his autobiography, Paul Quassa describes being picked up at Manittuq by airplane at the age of five or six. In addition to the stories of sexual abuse, he writes about the physical punishment. "There was a lot of strapping," he writes. "I remember one teacher who actually punched the students." Young children were separated for long periods of time outside the safety and caring of their families. Brothers and sisters could see each other from across rooms and outside, but they were not allowed to find solace in the other's company.

As the population at Igloolik grew, people who were used to living in small multi-family groups with flexible membership found themselves dealing face to face with literally hundreds of Inuit who were, if not strangers, not close relatives either. Some Elders began living year-round near the nursing station. A co-operative was established to compete with the HBC in retail and the fur trade and to help organize the carving industry. The federal administrative machinery mushroomed, with a settlement manager, a social welfare agent, a new RCMP detachment, and Inuit employees for each of these bodies. Each of these changes increased the number and strength of the Qallunaat who had power over the lives of individual Inuit. Some power contributed to the well-being of people and families. Some changes, however, came at a high cost, and others actually caused distress.

Another major change, shared with other Qikiqtaaluk communities at different points in the 1950s or 1960s, was the elimination of dog teams, which were essential to life on the land but difficult to feed or control in large numbers in the settlement. Qimmiit were among a family's most important possessions. Although they bred easily, they represented a major investment in training and feeding in order to pull the heavy loads that made

Inuit such mobile hunters. Qimmiit also helped keep their owners safe from polar bear attacks, and could sense how to move safely while hunting for walrus across ice. Once people made their permanent homes in Igloolik, they were under constant pressure to get rid of their qimmiit and this often led the authorities to shoot any qimmiit running loose, even if they were only visiting from a smaller settlement on the land.

Igloolik qimmiit were some of the finest in the Arctic. Because of their importance to Inuit, Qallunaat observers monitored and reported to Ottawa changes in the condition of the region's qimmiit. Disease among qimmiit was reported in the Igloolik region in 1949 and again in 1958 when an infection, probably distemper, killed an estimated three hundred qimmiit.

Louis Uttak told RCMP interviewers that he remembered the area administrator destroying many qimmiit, including another Inuk's entire team. Qimmiit were shot when they were loose, no matter whether they were under the control of their owner or not.

When dogs get loose, they would get shot. It was so very bad. There was one particular incident where this person was going to tie his dogs as he was returning, before he had a chance to tie his dog[s], all of his dogs were shot. He had just returned from a trip.... You would unharness them, and the dogs would run around before they settle. They would go all over the place for a while, then they will return, close to the dwelling of the owner. That was the way the dogs behaved ... I also mentioned that this white man use[d] to shoot the ones that were active, therefore, they were favourable ... Very much so, the only thing we depended on for our hunting, when the government came to town, they started shooting off our dogs.

Gerhard Anders, a visiting researcher in 1965, linked the growth of population at Igloolik to the administrator's concerns about qimmiit.

With more people moving into Igloolik and Hall Beach, every attempt has been made to cut down the number of dog teams. This must be based on persuasion on the part of the area administrator of all those whose dog teams have been found superfluous by him after careful investigation of each individual case.

Anders admitted in the same report that people still living on the land still needed their qimmiit as their only means of transportation. The snow-mobile was still in an early stage of development, and not many Inuit could afford one. Even in the settlement, the dog team was still dominant in 1965. Three years later, in 1968, the RCMP reported that there were almost as many snowmobiles as dog teams but unlike other settlements, the dog teams were not being completely replaced. Well into the 1970s, many Iglulingmiut preferred the dog teams to snowmobiles for safety reasons. The use of qimmiit at Igloolik has never been completely abandoned, although now the main use is to earn revenue from tourists, while outfitters keep the old skills alive.

Nunalinnguqtitauliqtilluta, 1966–1975

AGENDAS AND PROMISES

The increase in government programs offered at Igloolik during the 1960s forced the community to adapt to changes driven from the South. The programs put more emphasis on employment, market relations, and adaptation to the requirements of the federal administrators. These organizations were based on southern organizational structures rather than on Inuit ways of governance based on Inuit structures of kinship and adaptation to the

physical environment. One of the results of a more focused government gaze on Igloolik was the arrival of researchers who were now more interested in studying and planning adaptation than in understanding traditional society.

In this era of stress and confusion, an outsider, Keith Crowe, left a detailed and optimistic account of how the new way of life was taking shape. Crowe arrived in Igloolik in 1965 to research the area's economy. He had experience in Nunavik and in Pangnirtung, spoke Inuktitut well, and had the academic skills needed to describe and explain the core trends in a fluid situation. Crowe used the term "tutelage" to describe the Inuit situation in Igloolik. As a group, many Inuit were acquiring cross-cultural and business skills, as well as other tools they would need to work more closely with Qallunaat. In return, they were led to expect jobs, good health, and material comforts. In his reflections about this same period from an Inuit perspective, James Arvaluk, a prominent politician from Igloolik and the first president of the Inuit Tapirisat of Canada, shares a similar view, but adds that Inuit were expected to provide labour, not leadership. He also describes all the changes and plans as creating a "semi-artificial society" because Inuit could not fully see the "disintegration of Inuit values, Inuit beliefs, or our Inuitness."

Crowe divided the agencies of contact or "tutelage," as they existed at a single time of drastic change, into two categories, government and non-government. By far the most powerful, and the most strongly dominated by Qallunaat, were the Department of Indian Affairs and Northern Development (now the AANDC), the Indian and Northern Health Service (INHS), and the RCMP. The eight non-government bodies at Igloolik were the HBC, the Roman Catholic and Anglican missions, a co-op, the newspaper, a community association, the Scouts and Guides, and a youth group.

A recent arrival, though by far the most powerful of these government bodies, was the AANDC, as it controlled the schools, the housing program, social welfare, and the power plant. The AANDC's area administrator quickly gained the nickname "Angukak," or "chief," in recognition of his control of most of the money flowing into the settlement. Although wage earning in the 1960s was secondary to the business of hunting, jobs were becoming an important part of total earnings, and the AANDC had a great deal of control over who got the jobs.

In the 1950s, the AANDC decided to put a school near each trading post in the Eastern Arctic, with a small hostel intended for the children of parents who wanted to continue hunting. The first school was built at Igloolik in 1960 and two eight-bed hostels were added in 1961. In 1962, the school had grown to three classrooms, with fifty students in grades one to five.

In the mid-1960s, planners in Ottawa forecast that Igloolik would soon need a hundred-bed hostel for all the young people currently living in "small isolated settlements where it is not practical to establish schools." Many Amitturmiut children, especially Catholics, were already attending

Student receiving instructions from her teacher LIBRARY AND ARCHIVES



residential schools—fifty were at Chesterfield Inlet in 1965, with a handful of older youth at the Churchill Vocational Centre. The Igloolik hostels closed about 1968, because by then almost all the students' families had homes in the settlement.

Inuit demonstrated their concerns for appropriate education and for students in the upper grades to be taught in the community, rather than in Iqaluit or Churchill, when in 1968 the Igloolik Community Association petitioned for a secondary and occupational school. In response to a follow-up letter sent by the Roman Catholic priest about the petition, a bureaucrat from the education branch of the Department of Indian Affairs and Northern Development explained very clearly that students needed training in a variety of courses to prepare them for "employment opportunities both locally and elsewhere" and that small communities could not expect to offer these types of courses.

Attendance at Igloolik's primary school was rising in parallel with the growth in the settlement's population. Eight Qallunaat teachers for grades one to six taught 187 students in 1970, the same year that authority over education was transferred to the Northwest Territories from the Department. Inuit leaders continued to press for higher grades to be added to the community schools. In 1979, however, Igloolik's Ataguttaaluk School was still only offering classes up to grade nine, with barely one teacher per grade.

With regard to education in their community, Iglulingmiut were taking the lead in identifying general northern problems and proposing solutions. The frustrations of the 1970s came to a head with a petition to the legislature in April 1978 to staff the school in a way that would respect Inuit traditions and prepare young people for life in their own environment. On behalf of Inuit parents, the petition stated:

The Igloolik education committee is asking for an Inuk teacher who will teach throughout the school year. The teacher should be classified as a regular teacher and should make the same salary



as a qualified teacher. It is quite difficult to survive in the North. Students must be taught this essential skill. I am not saying we are against the white teachers. It is obvious that the students must be taught traditional northern skills and not all students will be able to find employment after they leave school. Students are not getting out on the land often enough. They do not have time to learn survival on the land. When they get a full-time Inuk teacher the opportunity for them to learn how to survive on the land will be much better. The traditional way of life should not be forgotten.

By the 1980s, pressure from Iglulingmiut and others was succeeding in putting more Inuit teachers and teaching assistants in classrooms, adding higher grades to cut down on both dropouts and residential schooling, organizing community educational councils, and making more learning available on the land. In spite of these efforts, many Elders still believed that not enough was being learned, including important knowledge about navigation and place names. Noah Piugaattuk, for example, criticized two young men who got lost twice on their way to Pond Inlet. "I lectured them saying that they were ignorant . . . They were old enough but they were not trying to know these things."

The greater emphasis on schooling was accompanied by a dramatic increase in house-building in Igloolik between 1965 and 1967. A large number of Inuit were enticed to settle in the community by the promise of housing. Only eight houses had been built from 1962 to 1964, while more than sixty were erected from 1965 to 1967. By the time the boom was over, very few families were living outside the settlement.

The program to build houses in Igloolik was part of a larger program. In 1965, the federal government approved a housing program that would ship 1,560 matchbox houses north. That year more than 20 houses were erected in Igloolik, prompting the local RCMP constable to protest against the direction of the current federal policy.

OPPOSITE PAGE:
Students sitting at
their desks
LIBRARY AND ARCHIVES
CANADA

I believe that the major problem, which the administrators will have to face in this area in the not too distant future, is one which will arise as a result of the influx of Eskimos to the settlements of Igloolik and Hall Beach, Igloolik in particular. The Eskimos should be encouraged to remain in the camps. If the long range plan is to provide every Eskimo family with a house, then they should be built in the camps where this is applicable. If a closer relationship between the Eskimo and the administrator is desired then the administrator should visit the Eskimo in his camp. This not only applies to the administrator but to any other white person who has an occupation dealing with the people. The idea of keeping the people on the land would benefit them both in the area of morale and economically.

His perspective was completely out of step with the government's intention to prepare Inuit for development of the North. Another twenty-four homes were erected in 1966. Along with the shipments of houses came a government-sponsored program aimed at teaching Inuit how to live and operate in their new homes, and to live in a community based on southern suburban models.

Long-time resident of Igloolik Eli Amaaq recalled a government administrator coming to his camp with promises of free housing if Inuit moved to the settlement. He stated that housing was one of the main reasons for moving to the settlement. In presenting the option for families to move to Igloolik, administrators rarely, if ever, explained in clear terms what the costs would be, culturally or financially. Once living in the settlement, families had to pay rent and heating from income and social transfers and they found it difficult to engage in many customary social practices, such as maintaining multi-generational households and handling food in the new houses.

Some RCMP were favourably impressed with the housing scheme in Igloolik, at least initially. In the detachment's annual report for 1967,

Igloolik RCMP reported that the local housing committee was entirely Inuit in composition and that it had set rent from \$2 to \$467 per month, depending on the ability to pay. A year later, however, they were reporting that overcrowding was already becoming a concern because there were too few houses.

Until 1969, the AANDC was still responsible for organizing municipal services everywhere in the NWT except Yellowknife, and this was only gradually shifted to the NWT government in the 1970s. In the 1960s, Igloolik was served by a short, rough airstrip suitable for small aircraft. Most passengers and cargo were carried to or from Igloolik via boat or autoboggan through Hall Beach, which provided a link to larger centres such as Iqaluit, Winnipeg, and Montreal. Accompanying the 1965–67 housing program was the construction of holding tanks for the oil that heated the homes and trucks to deliver oil, water, and other essentials throughout the growing community. Water came from lakes on Igloolik Island, trucked in by the co-op and delivered to homes. The co-op was also contracted to collect garbage and honey bags, and to deliver refuse to a dump east of the settlement. Honey bags were plastic bags used in "honey buckets," large pails equipped with toilet seats where household sewage was disposed.

The AANDC also encouraged Inuit to participate in government-organized advisory committees. While the groups were promoted as a means for Inuit voices to be heard, the structure and boundaries of the committees limited their effectiveness and ensured that the government remained in control of major decisions related to rule, regulations, and funding. The housing association, for example, helped householders deal with government, advised government on training programs for people who were new to living in wooden buildings, and ran a regional conference on the theme of education for housing occupancy and management. Similarly, an Eskimo Council advised administrators on matters particularly affecting the Inuit in the settlement. It also advised on priorities for making investment in community improvements through the Community Development Fund.

During the 1960s, the government moved to increase health care services in Igloolik. Prior to this, missionaries and traders were sometimes able to treat minor injuries or ailments. The first professional nurses in the region were assigned to the DEW Line site at Hall Beach in 1956. A small health care centre was established in Igloolik in 1964, which was replaced two years later by the nursing station, staffed by two nurses. In the mid-1960s, formal training for nursing assistants and technicians became available at the Churchill Vocational Centre, while the nurses in Igloolik also provided practical training to girls within the community.

One of the last of the three administrative agencies to set itself up in Igloolik was the RCMP. Until 1964, the RCMP only visited Foxe Basin about once a year from Pond Inlet. In 1960, the rise in the region's population to about five hundred prompted an official in Ottawa to ask, "How have we for years managed to stay out of Igloolik?" He went on, "This is one of the larger settlements in the North and if we have no man there why do we need one in the smaller places?" The RCMP opened the Igloolik detachment in November 1964.

By this time, with the growth of the AANDC field staff, the RCMP had already shifted away from their traditional role of looking after the wellbeing of Inuit on the land, towards more conventional policing responsibilities. Crime was not a problem in the 1960s, as the annual detachment reports make clear, but drunkenness was a major concern in the settlement. Flights from Iqaluit and trips to Hall Beach gave people access to liquor, and many people knew how to make homebrew.

Iglulingmiut took steps to deal with drunkenness. In 1967, Inuit members of the settlement council met and issued a notice that was tacked to the front door of every house in Igloolik. The RCMP, possibly through the services of the Inuit special constable or Fr. Fournier (who was a member of the council but not invited to the meeting), translated the notice in its annual detachment report. The core sections of the notice stated:

We are genuinely concerned that we must do something before somebody is accidentally frozen to death or before somebody is murdered as a result of a drunken brawl. We have all heard of the terrible things that are happening to our people in Frobisher Bay because of liquor. We must control the liquor situation here in Igloolik and in Hall Beach before our communities become another Frobisher Bay.

The notice asked people to refrain from drunkenness and to keep any liquor out of sight. It demonstrated that the council understood that the desire for alcohol was to be expected, stating:

We know that there will always be liquor, that it is used all over the world and that it would be impossible to stop its consumption. There are many white people and Eskimo people who know how to drink properly. We all know that anybody can get drunk if he or she wants to, but we, your Community Council, urge you, let there be no drunkenness in Igloolik.

The council also set out rules about the consumption of alcohol and warned, "When anybody breaks our rules or is reported for doing so we will ask that person to appear before the Council and discuss his or her alleged improper conduct."

The RCMP initially reported that the community council was an effective means of dealing with people who became drunk and misbehaved, stating, "So far this method appears to be working for there have not been any repeaters." Senior officers in Ottawa took positive notice of the settlement council's approach, but disturbances connected to alcohol would continue to be a major concern for the community and the RCMP. In the 1970s, marijuana entered the community through employees of the DEW Line, which added to the challenges of dealing with substance abuse. One person

who testified to the QTC explained that hashish, marijuana, and alcohol were easily procured by anyone who lived near the bases.

SHAPING COMMUNITY LIFE

In 1966, eight other organizations were present in Igloolik—two churches, two commercial enterprises, two youth groups, a community association, and a small local newspaper. Qallunaat created all of these bodies, but Inuit were gradually taking more interest in them. In Crowe's opinion, four bodies stand out as having influenced and prepared Iglulingmiut for change—the HBC, the Igloolik Co-operative, and two mainstream churches. In his opinion, the level of Inuit leadership was highest in the Anglican Church, followed by the co-op. With hamlet status, Inuit became directly involved in managing local affairs to the extent permitted by law.

The HBC had arrived permanently in Igloolik in 1947, when Inuit purchasing power was being boosted by family allowances (a universal social program of the federal government) but also when fur prices were falling. The HBC was a dominant, monopolistic force in the Eastern Arctic during the era when most people lived on the land, and it remained deeply involved in the fur trade and retail trade well into the 1970s. Some Inuit worked for the HBC as clerks or general workers, but the level of distrust between Inuit and the HBC was often very high. James Arvaluk witnessed a very young Inuk who had travelled a full day to the HBC store in the early 1960s to obtain tea, tobacco, and sugar on credit on behalf of his very sick father. The manager handed him two sealed envelopes that Arvaluk could see contained tea bags in one and cigarette butts in the other. Arvaluk wrote that this episode was a "turning point in my life." He wanted to get more education to address the injustices inflicted by authorities, especially the HBC. In 1966, despite depressed fox and sealskin prices, about one-quarter of Inuit income came from furs. Most of this cash, and the larger sums from



government wages and social transfers, left the region through purchases at the HBC store.

The Igloolik Co-operative was set up in 1963 as part of the federal government's effort to involve Inuit in the market economy. Fr. Fournier, a Roman Catholic priest who lived in the community for many years, helped the co-op. As a result, initial membership was drawn mainly from the Catholic part of the community. The co-op was originally set up in a surplus DEW

William Calder at the HBC Post in Igloolik LIBRARY AND ARCHIVES CANADA



Line building that had been shipped from Rowley Island. In 1965, the coop and its retail store burned, but were quickly rebuilt. By 1970, its income came from many enterprises—stevedoring, erection of houses, municipals services, boat rentals and charters, operation of a post office, retail store sales, and sales of furs and carvings in the rest of Canada.

St. Stephen's Catholic Church is the community's oldest agency of contact with the world beyond Nunavut, and was present—first at Avvajja and later at Igloolik—since 1931. The decision of the missionaries to build at Ikpiarjuk in 1937 led to development of the settlement there. The Catholic missionaries converted many Inuit, but shared the field with not only the old beliefs and practices associated with shamanism but with the Anglicans. In a general way, the Catholic Inuit hunted west and south of the community, while the more numerous Anglicans were farther north. The Catholic clergy were, among Qallunaat agents, most likely to stay in the community for many years and to speak Inuktitut. Inuit built the remarkable stone church that dominated Igloolik's townscape for a generation under the direction of Fr. Fournier. They hauled stone by dog teams to the site for its construction.


St. Matthias Anglican Parish grew out of the widespread conversion of Inuit to the Anglican faith, which was well established at Pond Inlet before 1930. Long before people began to settle permanently at Igloolik, Anglican missionaries from Pond Inlet and Arctic Bay included Igloolik in their travels, and in 1959, Noah Nasook established his rectory not far from Siuraarjuk, where he was born in 1916. Nasook had started travelling with missionaries in 1938 and "learned bit by bit about the ministry." He was ordained a deacon at Aklavik in 1962 and was priested in Iqaluit two years later. In between, he built St. Matthias Church at Igloolik, where he continued to serve his congregation until his sudden death in 1990.

Crowe commented on the ways in which religion shaped both how and where people lived around Igloolik. He did not feel that divisions along religious lines were as severe as in other dual religious communities in the Arctic, stating that kinship ties and a sense of regional identity helped to defuse OPPOSITE PAGE:
Inuit unloading in
front of HBC store,
September 1958
LIBRARY AND ARCHIVES
CANADA

religious disagreements. Some Inuit saw things differently. Paul Quassa described a community and families divided between Anglicans and Catholics.

The last of the families came to live in Igloolik from the land in the early 1970s. Despite the suddenness of change and some divisions in the population, Iglulingmiut worked hard together to exert as much influence as they could. The reward for this was the willingness of the NWT government to transfer municipal responsibilities in two relatively easy phases. When the last government-appointed settlement manager left in 1971, the Council asked that he not be replaced. This left the community council to deal directly with the different government departments that had agents in the community.

Church in Igloolik
LIBRARY AND ARCHIVES
CANADA



The procedure for approving hamlet status for Igloolik in 1975 was "informal." After itemizing the different social and infrastructure programs managed by the current council, the regional manager recommended an early granting of hamlet status.

The Council has a good understanding of its responsibilities both as a Settlement and as a Hamlet. Its operating procedures provide for the effective disposal of Council-business and its administration appears capable of functioning at the Hamlet level. The general understanding and involvement of the community is sufficient to ensure the maintenance of democratic processes and continued political development. The Council provides the necessary leadership in the community and represents the various groups within it.

People were making their own decisions about how to preserve their culture, interpret it to visitors and newcomers, and transfer what was most important down the generations. In 1973, for example, Igloolik voted against having television brought to the community because it was only available in English.

Southerners considered Iglulingmiut to be "traditional Inuit," due in part to the remarkable documentation from explorers, and to the short length of time it took for the settlement to become the organizing influence in the broader area. This made Iglulingmiut an attractive target for scientific investigation. The International Biological Programme Human Adaptability Project, initiated in 1968, studied the physical and cultural traits of the Iglulingmiut and other groups from the Igloolik Scientific Research Laboratory. The mushroom-shaped structure designed by the Montreal firm Étude Papineau Gérin-Lajoie Le Blanc (which also designed Quebec's pavilion at Expo 67) was built from 1973 to 1974. After the original research program ended, Inuit-led research programs took over the building. It remains one of the most intriguing examples of modern architecture in the North.

Among all the formal and informal organizations and networks springing up in Igloolik, however, none was devoted to passing on Inuit history or traditional knowledge. These types of organizations were, presumably, considered to be the responsibility of every adult. In 1972, however, the Inummariit Society was founded in Igloolik to protect Inuit traditions. One of its first actions was to erect a cement iglu that would act as a cultural resource centre displaying artefacts from ilagiit nunagivaktangat life. Qallunaat visitors to Igloolik were sent to the Igloolik Cultural Centre to learn more about Inuit culture, while Elders recounted memories of their former way of life. As anthropologist Nancy Wachowich has pointed out, not all Iglulingmiut were happy to see their past packaged and placed on display. One Inuk, upon returning from boarding school, visited the centre shortly after it had been built. She found her grandmother's qulliq, a lamp used for heating the home and cooking food, on display. Wachowich described how the woman felt when she saw the display.

[She] felt a chill run down her spine when she saw her grandmother's qulliq in the Cultural Centre, sitting cold and positioned beside others of various sizes and shapes on a shelf. Just a few years earlier, she said, she had watched her grandmother carefully tending this same qulliq's flame in their tent.

The museum in the concrete iglu did not operate for long. Part of the reason was the incompatibility of the Inuit sense of time and more southern ideas of historical presentation of the past. The Iglulingmiut traditions were ongoing—they were not a static happening of the past. The relationship of Inuit to the land and customary practices was intimate, apparent, and continual, not a bygone memory only existing in a museum display. The huge concrete iglu was soon boarded up and was eventually torn down in 1995 after part of the roof collapsed, killing a child.



Arnait Katujjiqatigiit, the Igloolik sewing centre, was founded in 1975. The centre employed thirteen women who made traditional clothing to be sold to local Inuit and the HBC. The importance of sewing to household and community economies for Iglulingmiut has been well documented. The fact that women opened a sewing centre, which may have been a predecessor to the modern Naluat sewing collective, demonstrates the continued significance of sewing in Iglulingmiut culture. The centre suffered financial hardships through its first four years, but was aided by a Canada Works Grant in 1974. Cultural ventures continued to preoccupy people in Igloolik, marked by significant activities like the Elders' oral history project that

Gathering of Inuit community at Igloolik, May 1965
LIBRARY AND ARCHIVES
CANADA

collected more than five hundred memories over two decades, and the Igloolik Archaeological Field School, which, for a decade brought professionals and students together to examine Igloolik's distant past. The most recent explosion of interest in traditional culture, life, and stories, has been demonstrated in films from Igloolik's Isuma Productions, with *Atanarjuat* and *The Journals of Knud Rasmussen* sharing with the world both ancient and recent stories of great local importance.

In the 1950 to 1975 period, the Qikiqtaaluk Inuit passed from living in about a hundred small, family-based communities that were fairly mobile, to populating just thirteen sedentary villages. Igloolik became one of the largest of those permanent communities. People born while their parents were living on the land absorbed changes that in other societies took many generations to accept. Many Inuit Elders found powerful words to express this drama. Around 1974, Piugatuk spoke to the Inuit Land Use and Occupancy Project about the erosion of the isolation that had protected Igloolik and the Amitturmiut.

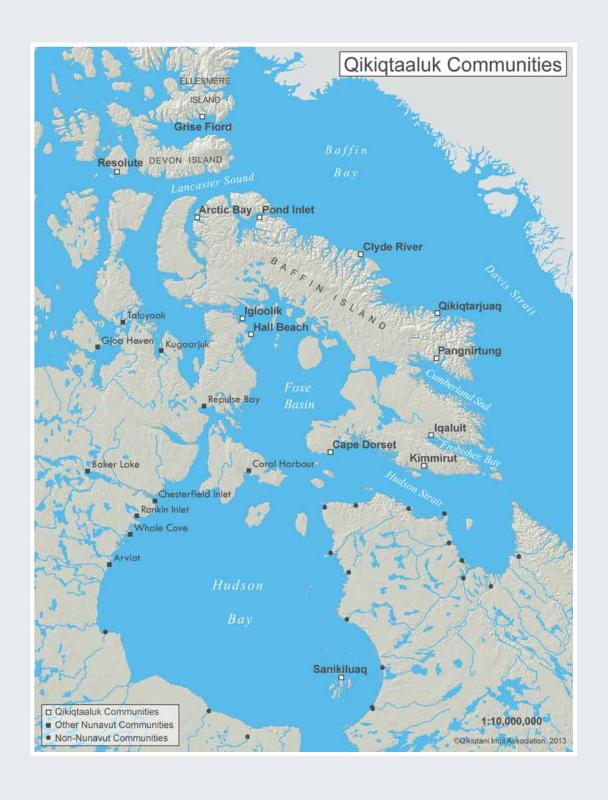
When I was small we used to do what we wished, as if we were owners. We had never seen a [Qallunaaq]. I finally saw one when I was growing up. That was about the time Amaq, my brother's namesake, died. That [Qallunaaq] said that Igloolik was like a living person. Some white people had tried to come here but they could not, because it seemed to run away. He said it seemed as if it had died, because it now could be reached by Qallunaat.

One of Igloolik's enduring leaders, Paul Quassa, was a member of the generation that went to residential schools during the 1950s, and fought to see Nunavut become a reality in 1999. He gave the following statement about Igloolik during this period.

This was when Igloolik already had the HBC, the RCMP, and the Mission here. The only times my uncle or father came here was to get supplies and maybe we would come here for Christmas...

Yes, it is changed. There has been a big change in every part of it. We often say that it is not because we don't like the Qallunaat. It is not that. In the old days when we were kids, the RCMP would come into the communities. When we saw Qallunaat, we would say as if they were big people or scary, we would be taught to be intimidated by the way they talked. Now though, after the change, we can say that Qallunaat has arrived. The police are just police, without policiarluq, without stigmatizing. I think with that, the Inuit now feel more equal to non-Inuit compared to when I was a child. We have more sense of ownership for our land, for our hunters and trappers, and so forth. Through the various land claims boards, Inuit now have a say. Before, it was all done through Ottawa or Yellowknife.

I think that is the whole process of what land claims are about. I think that is taking place now ... I believe it would probably be for our next generation to be stronger. They never experienced that assimilation process. I think that this generation could be able to have more anticipation in deciding what to do for their people. That is how it is a bit now but we are not in that actual stage yet. We are not really comfortable running our community. My generation and my parents' generation are still holding onto this whole thing that has happened. Even for us who were not there, it is painful. It has to be taken out, hopefully through [the QTC], it will help. We are still carrying it. Hopefully, we don't carry it down to our next generation even though I think that may have happened.



Endnotes

- Louis Alianakuluk: Milton Freeman Research Limited, *Inuit Land Use and Occupancy Project Volume 1* (Ottawa: Minister of Supply and Services Canada, 1976), pp. 189 and 191.
- Cultural epicentre: Nunavut Tourism, "Igloolik," available online at www. nunavuttourism.com/igloolik.aspx (accessed 2012).
- 1953 RCMP report: Library and Archives Canada (LAC), RG 18, RCMP, Accession 1985-86/048, Volume 55, File TA 500-8-1-12, Conditions Amongst Eskimos - Pond Inlet, "Conditions Amongst Eskimos-Generally," 15 June 1953.
- Mark Evaloarjuk: Example of speeches is part of the debate on pipelines in: Northwest Territories, *Legislative Assembly*. *Debates*. 64th Session, 8th Assembly (18 October 1977), p. 26.
- Sea ice: Environment Canada, "Sea Ice: Where do we find it? Foxe Basin," available online at http://ice-glaces.ec.gc.ca (accessed May 2010).
- Hunting: Jennifer Vestey, "Igloolik Eskimo Settlement and Mobility," MA.
 McGill University, 1973, pp. 47-50; and John Bennett, Susan Diana Mary
 Rowley, and Suzanne Evaloardjuk, *Uqalurait An Oral History of Nunavut* (Montreal [Que.]: McGill-Queen's University Press, 2004), p. 384.
- Louis Alianakuluk: Milton Freeman Research Limited, *Inuit Land Use and Occupancy Project Volume 1*, p. 195.
- Inuit beliefs: John MacDonald, The Arctic Sky: Inuit Astronomy, Star Lore, and Legend (Toronto: Royal Ontario Museum/Nunavut Research Institute, 1998).
- Hubert Amarualik: Bennett and Rowley, *Uqalurait*, p. 383.
- Ilagiit nunagivaktangit and quote: Bennett and Rowley, *Uqalurait*, 383.

- Early qallunaat: W.C.E. Rasing, *Too Many People': Order and Nonconformity in Iglulingmiut Social Process* (Nijmegen: Katholieke Universiteit, Faculteit der Rechtsgeleerdheid, 1994), pp. 47-48; and Nancy Wachowich, *Making a Living, Making a Life: Subsistence and the Re-Enactment of Iglulingmiut Cultural Practices* (Vancouver: UBC Press, 1981), pp. 44-46.
- Hunting practices and quotes: Rasing, Too Many People, pp. 51-52 and 53
- Ataguttaaluk and Atuat: Graham Rowley, Cold Comfort My Love Affair with the Arctic. Montreal ([Que.]: McGill-Queen's University Press, 2007), p. 13; and Fr. G. Mary-Rousseliere, "History of a Case of Cannibalism in Baffin Land," Eskimo 78 (Summer 1968), 9-18.
- David Damas: David Damas, Igluligmiut kinship and local groupings: a structural approach (Ottawa: Dept. of Northern Affairs and National Resources, 1963), p. 28.
- Foxe Basin resources: David Damas, *Iglulingmiut Kinship and Local Groupings*, p. 26.
- RCMP in the 1920s: RCMP Archives Management Section, File 84-07-05, Annual Report, 1921-1962 (Pond Inlet Wallet-1) and Patrols, 1921-1941 (Pond Inlet Wallet 2A).
- Christianity: Rasing, *Too Many People*, pp. 98-99 and 100-101; Frédéric Laugrand and Jarich Oosten. *Inuit Shamanism and Christianity Transitions and Transformations in the Twentieth Century* (Montreal [Que.]: McGill-Queen's University Press, 2010); Vestey, "Igloolik Eskimo Settlement and Mobility, 1900-1970," p. 39; and Missionary Oblates of Mary Immaculate in the Diocese of Churchill Hudson Bay, "Igloolik", available online at http://www.arcticomi.ca/2igloolik.html (accessed February 2013).
- Fifth Thule Expedition: Vestey, "Igloolik Eskimo Settlement and Mobility, 1900-1970," p. 31; and William Thalbitzer, "Scientific Results of the Fifth Thule Expedition," *Geographical Review* 2, 3 (July 1932), pp. 509-510.
- DEW Line: Anders, Northern Foxe Basin; An Area Economic Survey,

- 1965 ([Ottawa]: Industrial Division, Dept. of Northern Affairs & National Resources; Northern Administration Branch, 1965), p. 58.
- Observations of Keith Crowe: Keith J. Crowe, A Cultural Geography of Northern Foxe Basin, N.W.T. (Ottawa: Northern Science Research Group, Department Of Indian Affairs and Northern Development, 1969), pp. 95 and 97.
- Paul Quassa: Paul Quassa and Louis McComber, We Need to Know Who We Are: The Life Story of Paul Quassa (Iqaluit, NU: Nunavut Arctic College, 2008), p. 27.
- Qimmiit: LAC, RG 18, RCMP, Accession 1985-86/048, Box 55, File TA 500-8-1-12, Conditions Amongst the Eskimos - Pond Inlet, "Conditions Amongst Eskimos - Generally, by J. R. Johnson," 30 July 1959.
- A. P. Wight and Louis Uttak: Royal Canadian Mounted Police (RCMP), The RCMP and the Inuit Sled Dogs (Nunavut and Northern Quebec: 1950-1970), unpublished report (Ottawa: 2006), p. 28 and p. 497.
- Jim Cumming and Bill Donahue: The RCMP and the Inuit Sled Dogs: Nunavut and Northern Quebec: 1950-1970, pp. 505-506 and p. 540.
- Gerhard Anders: Anders, Northern Foxe Basin, p. 52.
- Snowmobiles and gimmiit: Anders, Northern Foxe Basin, p. 80; and Milton Freeman Research Limited, Inuit Land Use and Occupancy Project - Volume 1, p. 164.
- Keith Crowe: Crowe, A Cultural Geography of Northern Foxe Basin.
- James Arvaluk: James Arvaluk and Noel McDermott, That's my vision: the life story of James Arvaluk. Iqaluit (NU: Nunavut Arctic College, 2008), p. 9.
- Schools: Norman John Macpherson and and Roderick Duncan Macpherson, Dreams & Visions: Education in the Northwest Territories from Early Days to 1984 ([Yellowknife]: Northwest Territories Education, 1991); LAC, RG 85, Northern Affairs Program, Volume 1463, File 600-1-5, Part 6, Northern Affairs and National Resources, "Draft Memorandum to Cabinet," 21 April 1965; and Archives Deschâtelets, Commission

- oblate des oeuvres indiennes et esquimaudes, File HR 8301.C73Z88, "Letter to Father G. Levaque, Director, Indianescom, from D. W. Simpson, Assistant Director, re: construction of secondary and occupational schools in Igloolik," 18 February 1969.
- Petition: MLA Mark Evaluarjuk's speech in NWT Hansard, Legislative Assembly of the Northwest Territories, 8 May 1978.
- Noah Piugaattuk: MacDonald, *The Arctic Sky*, p. 163.
- Housing: Crowe, A Cultural Geography of Northern Foxe Basin, pp. 93-94.
- RCMP constable: LAC, RG 18, RCMP, Accession 1985-86/048, Box 55, File TA-500-8-1-18, Conditions Among Eskimos Igloolik, "Conditions Among Eskimos Generally Annual Report, by W. L. Donahue," 22 January 1966.
- Eli Amaaq: John Bennett, Rhoda Innukshuk, and Susan Rowley, *Indian* and *Northern Affairs Canada Departmental Library Oral History Project* (Ottawa: Indian and Northern Affairs Canada, 1996), p. 4.
- Rents: LAC, RG 18, RCMP, Accession 1985-86/048, Box 55, File TA 500-8-1-18, Conditions Among Eskimos Igloolik, "Conditions Among Eskimos Generally Annual Report, by W. L. Donahue," 7 February 1967.
- Advisory committees: Crowe, A Cultural Geography of Northern Foxe Basin, 99.
- RCMP in Igloolik: LAC, RG 18, RCMP, Accession 1985-86/048, Box 55, File TA-500-8-1-18, Conditions Among Eskimos Igloolik, "Conditions Among Eskimos Generally Annual Report, by W. L. Donahue," 22 January 1966. The quote is from an unknown author's marginalia notes on LAC, RG 18, RCMP, Accession 1985-86-048, Box 55, File TA 500-8-1-12, Conditions Amongst the Eskimos Pond Inlet, "Conditions Amongst Eskimos Generally, by T. Kushniruk," 14 January 1961.
- Drinking: LAC, RG 18, RCMP, Accession 1985-86/048, Box 55, File TA 500-8-1-18, Conditions Among Eskimos Igloolik, "Conditions Among Eskimos Generally, Annual Report, by W. L. Donahue," 15 January 1968.

- RCMP and council effectiveness: LAC, RG 18, RCMP, Accession 1985-86/048, Box 55, File TA 500-8-1-18, Conditions Among Eskimos - Igloolik, "Conditions Among Eskimos Generally, Annual Report, by R. R. Gordon," 15 January 1969.
- Substance abuse: LAC, RG 18, RCMP, Accession 1985-86/048, Box 55, File TA 500-8-1-18, Conditions Among Eskimos - Igloolik, "Letter to Director of Northern Administration Branch from A. Huget, re: Conditions Amongst Eskimo, Annual Reports," 10 February 1969. The person interviewed by the QTC asked to remain anonymous.
- James Arvaluk: Arvaluk, *That's My Vision*, p. 4.
- Noah Nasook: Deborah Evaluarjuk, "Noah Nasook," Inuktitut, 71 (1990), pp. 39-44.
- Crowe and religion in Igloolik: Crowe, A Cultural Geography of Northern Foxe Basin, pp. 81-82.
- Paul Quassa: Quassa, We Need to Know Who We Are, p. 25.
- Moving to the settlement: Nancy Wachowich, "Cultural Survival and the Trade in Iglulingmiut Traditions," Critical Inuit Studies An Anthology of Contemporary Arctic Ethnography (Lincoln: University of Nebraska Press, 2006), p. 127.
- Hamlet: NWT, Collection 305, Northwest Territories Department of Local Government Fonds, Accession G-1998-013, Box 11, Turnover-Igloolik [22-020-609], "Hamlet Status Evaluation, Igloolik, NWT, By the Department of Local Government," 3 September 1975 (quote p. 6).
- Early 1970s: Nancy Wachowich, "Cultural Survival and the Trade in Iglulingmiut Traditions," p. 126.
- Human Adaptability Project: Roy J. Shephard and Andris Rode, The Health Consequences of "Modernization" (Cambridge: Cambridge University Press, 1996); and A. Bushe, "Igloolik Scientific Research Centre," North, 20, 6 (Nov-December 1973), 22-23.
- Inummariit Society: Wachowich, "Cultural Survival and the Trade in Iglulingmiut Traditions," pp. 127-129.

- Sewing: E. Miller, "Sewing and Science, Sewing and Struggle; Socializing Women's Work in Igloolik, Northwest Territories," Thesis, University of Windsor, 1994; and Chris Neill, "Sewing Centre Runs on Will Power," *Nunatsiaq News*, Volume 7, No. 3, 28 September 1979.
- Piugatuk: Milton Freeman Research Limited, *Inuit Land Use and Occupancy Project Volume 1*, p. 232.
- Paul Quassa: QTC, 12 September 2008, Paul Quassa.

uch Canadian writing about the North hides social, cultural, and economic realities behind beautiful photographs, individual achievements, and popular narratives. Commissioned by the Qikiqtani Inuit Association, this historical work and the companion volume of thematic reports weave together testimonies and documents collected during the Qikiqtani Truth Commission.

As communities in the Baffin region face a new wave of changes, these community histories describe and explain events, ideas, policies, and values that are central to understanding Inuit experiences and history in the mid-20th century.



