

DEPARTMENT OF THE ARMY SAVANNAH DISTRICT, CORPS OF ENGINEERS 100 W. OGLETHORPE AVENUE SAVANNAH, GEORGIA 31401-3640

MARCH 1 2 2014

Regulatory Division SAS-2003-12720

JOINT PUBLIC NOTICE Savannah District/State of Georgia

The Savannah District has received an application for a Department of the Army Permit, pursuant to Section 404 of the Clean Water Act (33 U.S.C. 1344), as follows:

Application Number: SAS-2003-12720

Applicant: Mr. Leon Davenport

Chatham County Department of Engineering

Post Office Box 8161 Savannah, Georgia 31412

Agent: Mr. Brandon W. Wall

Sligh Environmental Consultants, Inc. 41 Park of Commerce Drive, Suite 303

Savannah, Georgia 31405

<u>Location of Proposed Work</u>: The project site is located south from Marshall Avenue to the Red Gate Canal, east of Veteran's Parkway, west of Garrard Avenue, in Chatham County, Georgia (Latitude 32.0332, Longitude -81.1634).

Description of Work Subject to the Jurisdiction of the U.S. Army Corps of Engineers: The applicant proposes to impact 0.749 acres of jurisdictional waters on a 7.5 acre project site to improve the Louis Mills Canal. The proposed impacts are associated with replacing three existing culverts, installing an at grade pervious access road, minor canal widening and deepening, removal of accumulated sediments, and minor canal bank grading. The 0.749 acres of impacts to waters of the United States include 0.536 acre of canal and side ditch excavation/grading; 0.178 acre of fill to a canal, side ditches, and forested wetland to construct an at grade pervious access road; and, 0.035 acre of rip-rap to a canal for culvert stabilization. The application did not contain information about any potential secondary effects including the possible drainage of adjacent wetlands.

As compensatory mitigation for the project related jurisdictional waters impacts, the applicant is proposing to debit 2.57 wetland mitigation credits from the approved Chatham County Mitigation Bank.

BACKGROUND

A jurisdictional determination (JD) for a portion of the proposed project area was verified by letter dated November 22, 2013. A jurisdictional delineation will be required for the remaining portion(s) of the proposed project area.

This Joint Public Notice announces a request for authorizations from both the U.S. Army Corps of Engineers and the State of Georgia. The applicant's proposed work may also require local governmental approval.

STATE OF GEORGIA

Water Quality Certification: The Georgia Department of Natural Resources, Environmental Protection Division, intends to certify this project at the end of 30 days in accordance with the provisions of Section 401 of the Clean Water Act, which is required for a Federal Permit to conduct activity in, on, or adjacent to the waters of the State of Georgia. Copies of the application and supporting documents relative to a specific application will be available for review and copying at the office of the Georgia Department of Natural Resources, Environmental Protection Division, Water Protection Branch, 4220 International Parkway, Suite 101, Atlanta, Georgia 30354, during regular office hours. A copier machine is available for public use at a charge of 25 cents per page. Any person who desires to comment, object, or request a public hearing relative to State Water Quality Certification must do so within 30 days of the State's receipt of application in writing and state the reasons or basis of objections or request for a hearing. The application can be reviewed in the Savannah District, U.S. Army Corps of Engineers, Regulatory Division, 100 W. Oglethorpe Avenue Savannah, Georgia 31401-3640.

<u>State-owned Property and Resources</u>: The applicant may also require assent from the State of Georgia, which may be in the form of a license, easement, lease, permit or other appropriate instrument.

Georgia Coastal Management Program: Prior to the Savannah District Corps of Engineers making a final permit decision on this application, the project must be certified by the Georgia Department of Natural Resources, Coastal Resources Division, to be consistent with applicable provisions of the State of Georgia Coastal Management Program (15 CFR 930). Anyone wishing to comment on Coastal Management Program certification of this project should submit comments in writing within 30 days of the date of this notice to the Federal Consistency Coordinator, Ecological Services Section, Coastal Resources Division, Georgia Department of Natural Resources, One Conservation Way, Brunswick, Georgia 31523-8600 (Telephone 912-264-7218).

U.S. ARMY CORPS OF ENGINEERS

The Savannah District must consider the purpose and the impacts of the applicant's proposed work, prior to a decision on issuance of a Department of the Army Permit.

<u>Cultural Resources Assessment</u>: Pursuant to Section 106 of the National Historic Preservation Act of 1966, as amended, we request the Georgia Historical Preservation Division (HPD) or any other interested party review the latest published version of the National Register of Historic Places (NRHP) to determine if the property has or has not any registered properties or properties listed as eligible for inclusion located at the site or in the area affected by the proposed work. Presently unknown archaeological, scientific, prehistorical, or historical data may be located at the site and could be affected by the proposed work.

The agent stated: "A cultural resources survey has not been completed within the project area; however, an online database search of the National Register of Historic Places concluded that there are no sites listed on the register within or immediately adjacent to the project area. A print out of the National Register of Historic Places in Chatham County is attached. Also, an online historic resources search of the Georgia's Natural, Archeological, and Historic Resources GIS database concluded that there are no historic resources identified by area- or county-wide historic architectural surveys within or immediately adjacent to the project area. Because the above database searches yielded no known cultural resources within or adjacent to the project area, and due to the small size of the project area and the nature of the proposed activities (culvert replacement, vegetation clearing, minor excavation, and at-grade road construction), it is our opinion that the amount of disturbance associated with this project is minimal, and the project should not impact any sites eligible for listing on the National Register of Historic Places."

No cultural resource survey was provided for the proposed project area; however, after reviewing the information provided, and considering the proposed impacts, we have determined that a Phase I Cultural Resource Survey is not required.

Endangered Species: Pursuant to Section 7(c) of the Endangered Species Act of 1973, as amended (16 U.S.C. 1531 et seq.), we request information from the U.S. Department of the Interior, Fish and Wildlife Service, the U.S. Department of Commerce, the National Oceanic and Atmospheric Administration, and the National Marine Fisheries Service; or, any other interested party, on whether any species listed or proposed for listing may be present in the area.

The applicant states: "SECI completed a threatened and endangered species survey within the project corridor where plant communities and habitats were observed and noted to determine if they match the habitat types where the listed species have potential to occur. The upland areas consist of maintained residential area and existing roads as well as mixed pine-hardwood forest. Jurisdictional areas consist of a man-made canal and hardwood wetland. The habitats on-site are very typical throughout Chatham County and the Georgia Coastal Plain region and are not suitable to support any of the listed species for Chatham County. Due to the lack of suitable habitat and because no listed species were observed during the survey, it was

concluded that the proposed activities associated with the project are not expected to impact any individual or population of a listed threatened or endangered species."

After review of the application and supporting information, the Savannah District has determined that the proposed project would not affect any Federally listed threatened or endangered species that are under the purview of U.S. Department of the Interior, Fish and Wildlife Service. Pursuant to Section 7(c) of the Endangered Species Act of 1973, as amended (16 U.S.C. 1531 et seq.), we request concurrence with this effects determination.

Public Interest Review: The decision whether to issue a permit will be based on an evaluation of the probable impact including cumulative impacts of the proposed activity on the public interest. That decision will reflect the national concern for both protection and utilization of important resources. The benefit, which reasonably may be expected to accrue from the proposal, must be balanced against its reasonably foreseeable detriments. All factors, which may be relevant to the proposal will be considered including the cumulative effects thereof; among those are conservation, economics, aesthetics, general environmental concerns, wetlands, historic properties, fish and wildlife values, flood hazards, flood plain values, land use, navigation, shoreline erosion and accretion, recreation, water supply and conservation, water quality, energy needs, safety, food and fiber production, mineral needs, considerations of property ownership and in general, the needs and welfare of the people.

Consideration of Public Comments: The U.S. Army Corps of Engineers is soliciting comments from the public; federal, state, and local agencies and officials; Native American Tribes; and other interested parties in order to consider and evaluate the impacts of this proposed activity. Any comments received will be considered by the U.S. Army Corps of Engineers to determine whether to issue, modify, condition or deny a permit for this proposal. To make this decision, comments are used to assess impacts on endangered species, historic properties, water quality, general environmental effects, and the other public interest factors listed above. Comments are used in the preparation of an Environmental Assessment and/or an Environmental Impact Statement pursuant to the National Environmental Policy Act. Comments are also used to determine the need for a public hearing and to determine the overall public interest of the proposed activity.

Application of Section 404(b)(1) Guidelines: The proposed activity involves the discharge of dredged or fill material into the waters of the United States. The Savannah District's evaluation of the impact of the activity on the public interest will include application of the guidelines promulgated by the Administrator, Environmental Protection Agency, under the authority of Section 404(b) of the Clean Water Act.

<u>Public Hearing</u>: Any person may request, in writing, within the comment period specified in this notice, that a public hearing be held to consider this application for a Department of the Army Permit. Requests for public hearings shall state, with particularity, the reasons for requesting a public hearing. The decision whether to hold

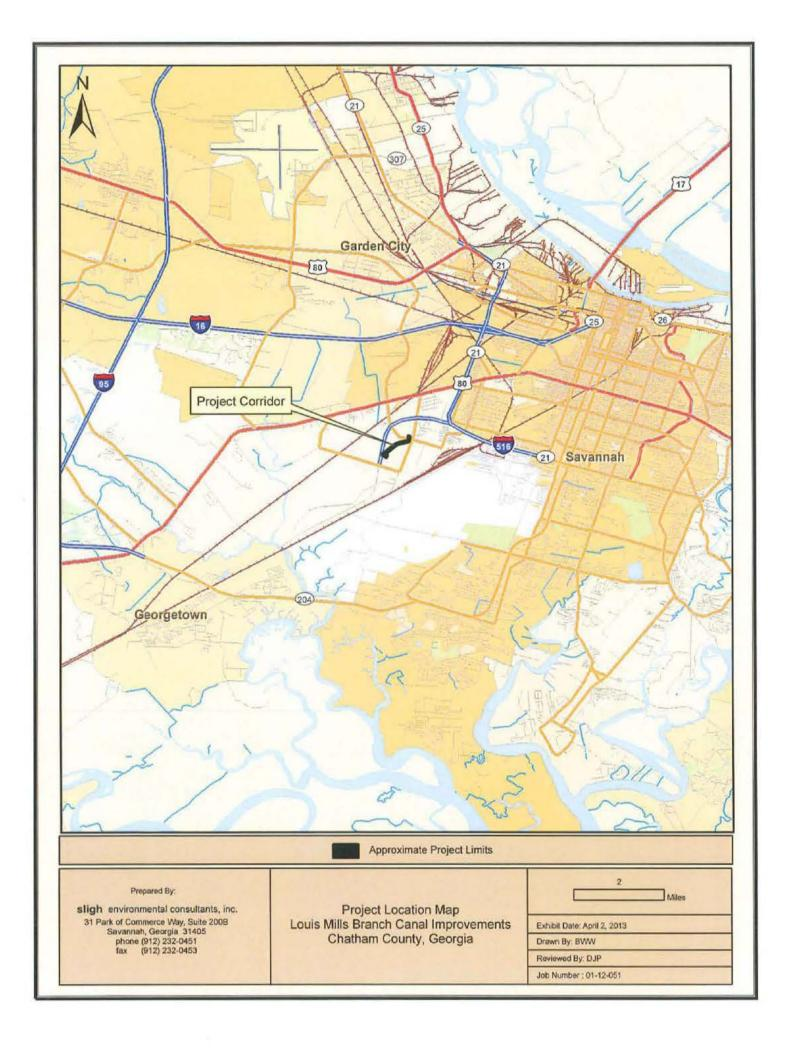
a public hearing is at the discretion of the District Engineer, or his designated appointee, based on the need for additional substantial information necessary in evaluating the proposed project.

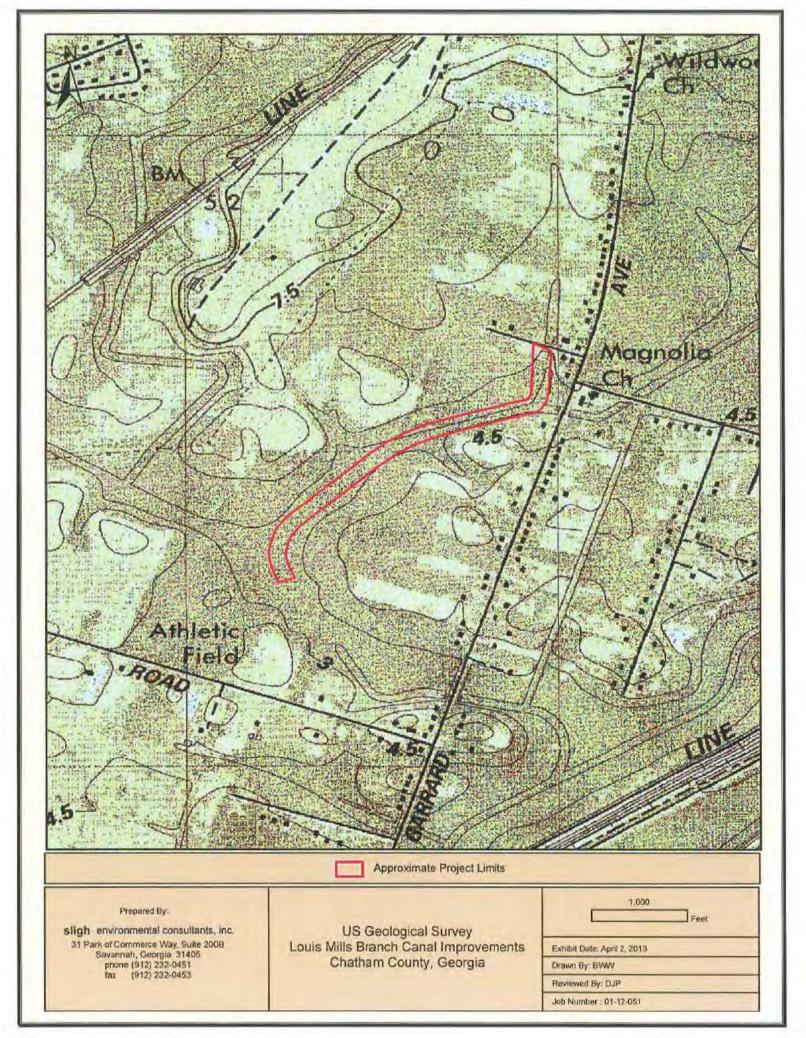
<u>Comment Period</u>: Anyone wishing to comment on this application for a Department of the Army Permit should submit comments in writing to the Commander, U.S. Army Corps of Engineers, Savannah District, Mr. Shaun Blocker, 100 W. Oglethorpe Avenue Savannah, Georgia 31401-3640, no later than 30 days from the date of this notice. Please refer to the applicant's name and the application number in your comments.

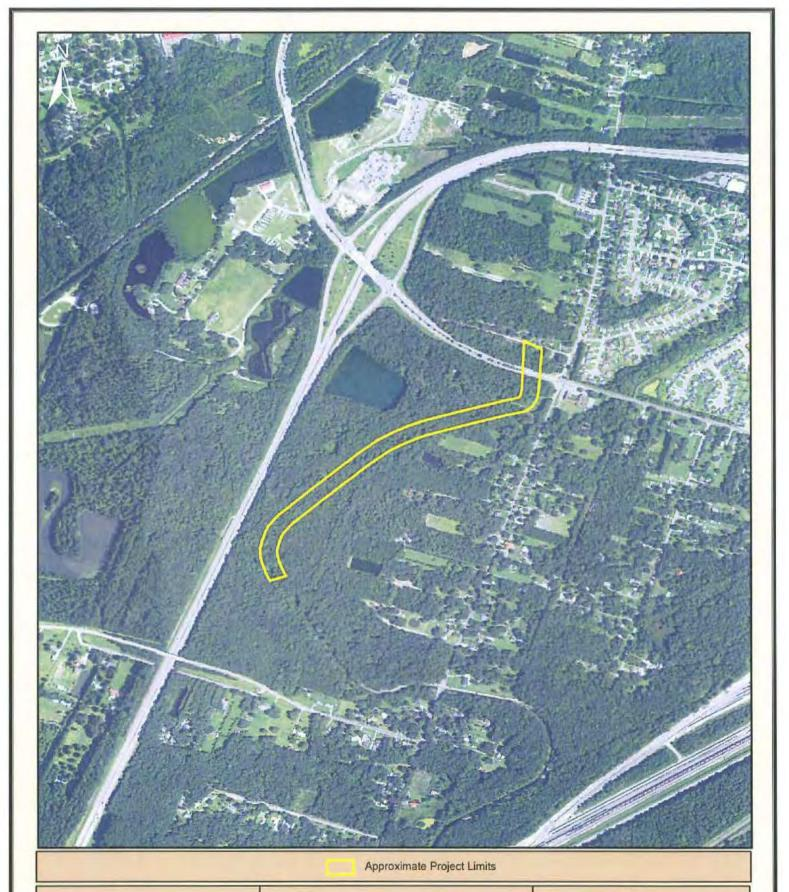
If you have any further questions concerning this matter, please contact Mr. Shaun Blocker, Project Manager, Coastal Branch at 912-652-5086.

7 Encls

- 1. Project Location Map USGS
- 2. US Geological Survey
- 3. 2013 Aerial Photograph
- 4. National Wetland Inventory Map
- 5. NRCS Soil Survey Map
- 6. FEMA Flood Zone Map
- 7. Permit Drawings (12 pages)
- 8. Site Photographs (5 pages)





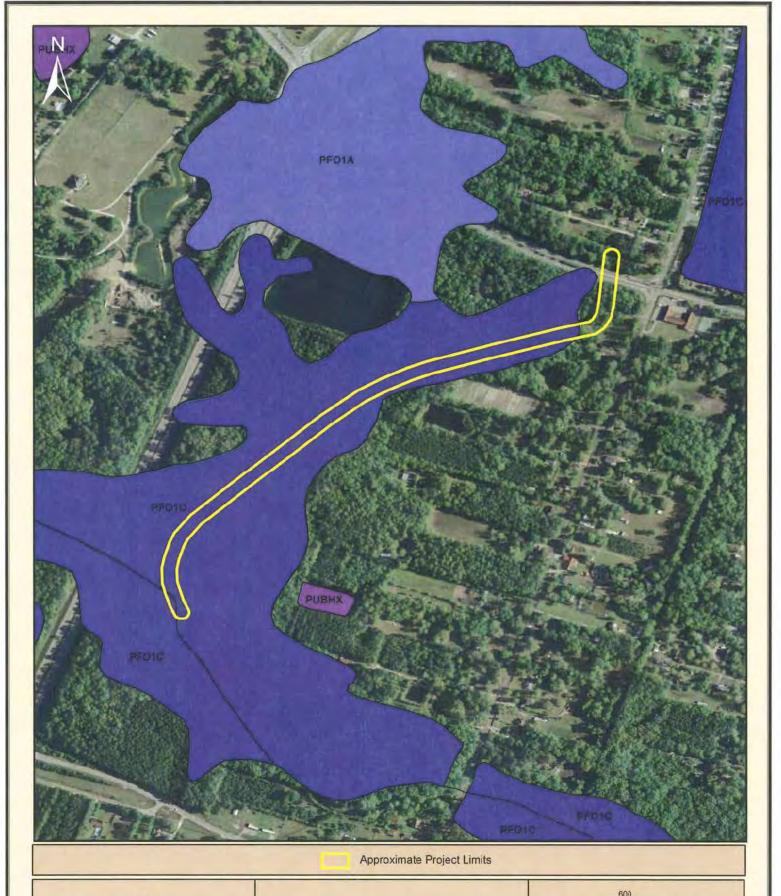


sligh environmental consultants, inc.
31 Park of Commerce Way, Suite 2008
Savannah, Georgia 31405
phone (912) 232-0451
fax (912) 232-0453

2013 Aerial Photograph Louis Mills Branch Canal Improvements Chatham County, Georgia 1,000 Feet

Exhibit Date: April 2, 2013

Drawn By: BWW Reviewed By: DJP



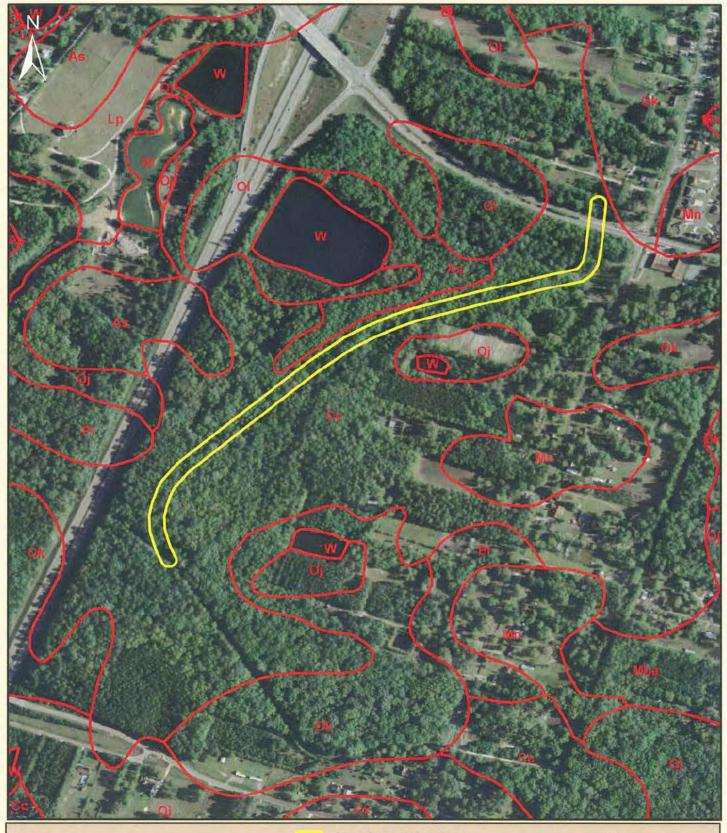
sligh environmental consultants, inc. 31 Park of Commerce Way, Suite 200B Savannah, Georgia 31405 phone (912) 232-0451 fax (912) 232-0453

National Wetlands Inventory Louis Mills Branch Canal Improvements Chatham County, Georgia Exhibit Date: April 2, 2013

Drawn By: BWW

Reviewed By: DJP

Job Number: 01-12-051



Approximate Project Limits

Prepared By:

sligh environmental consultants, inc. 31 Park of Commerce Way, Suite 200B Savannah, Georgia 31405 phone (912) 232-0451 tax (912) 232-0453

NRCS Soil Survey Louis Mills Branch Canal Improvements Chatham County, Georgia Exhibit Date: April 2, 2013

Drawn By: BWW

Reviewed By: DJP

Job Number: 01-12-051



Approximate Project Limits

Prepared By:

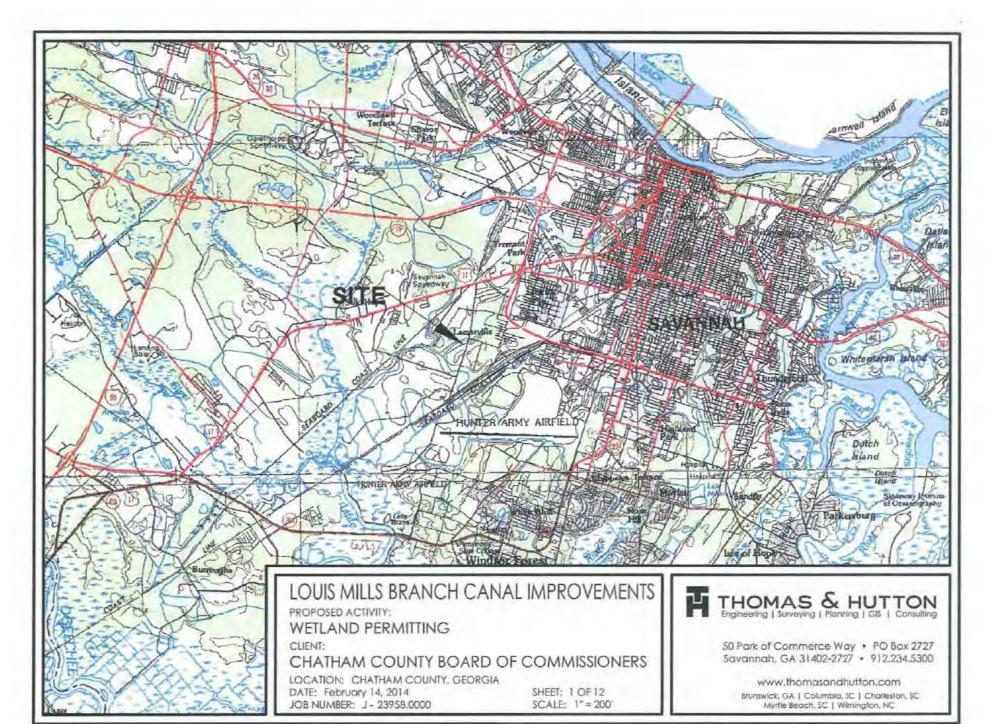
sligh environmental consultants, inc. 31 Park of Commerce Way, Suite 200B Savannah, Georgia 31405 phone (912) 232-0451 fax (912) 232-0453

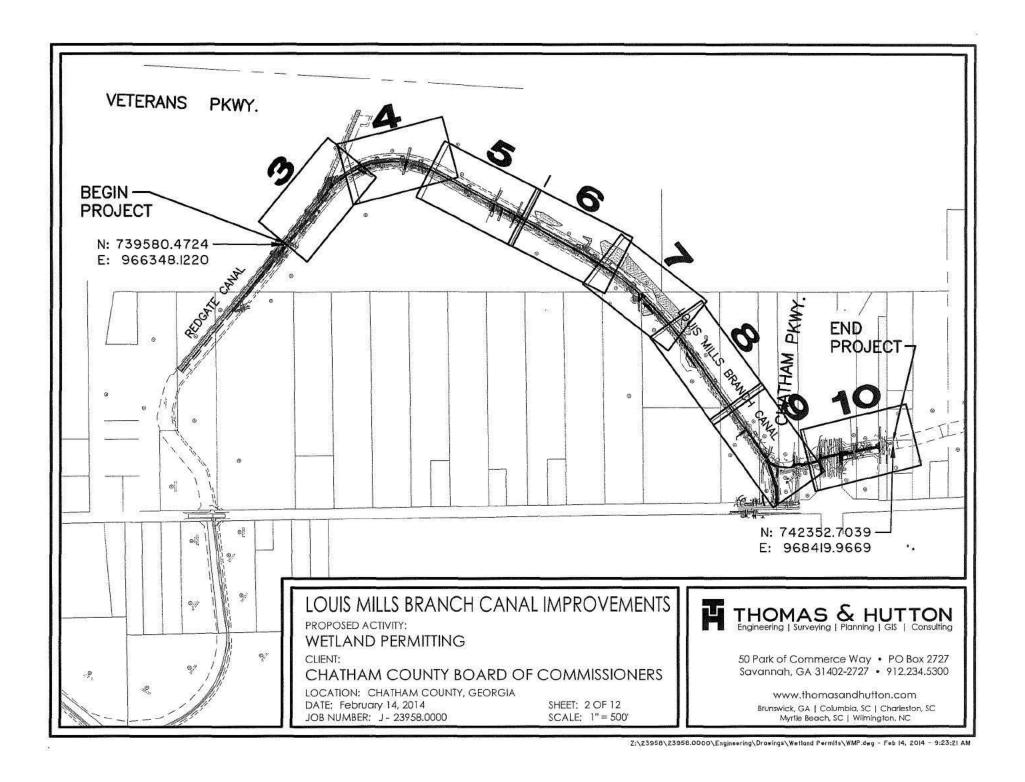
FEMA Flood Zone Map Louis Mills Branch Canal Improvements Chatham County, Georgia Exhibit Date: April 2, 2013

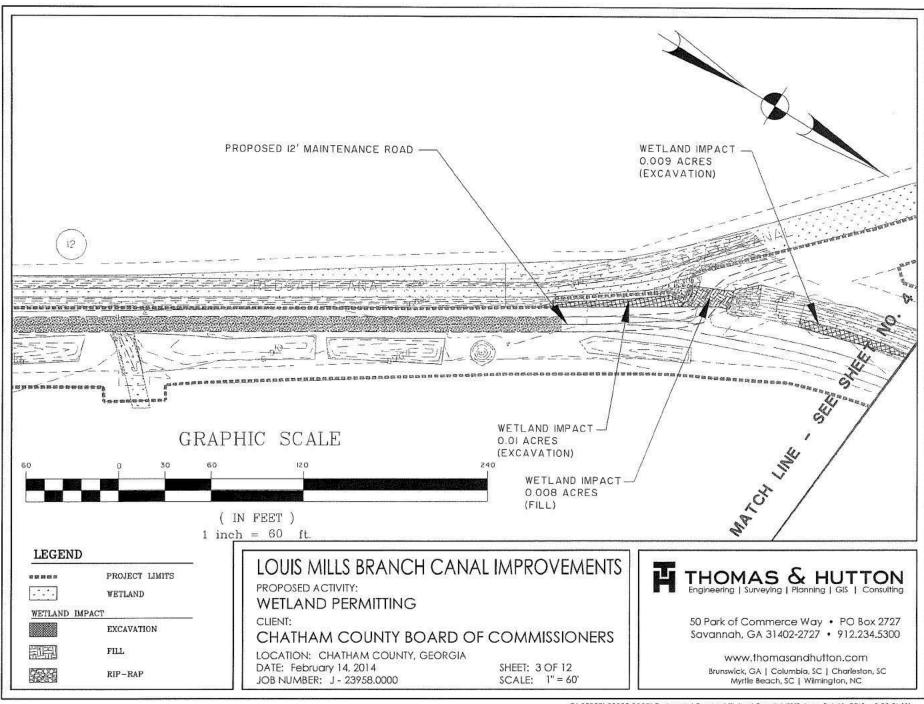
Drawn By: BWW

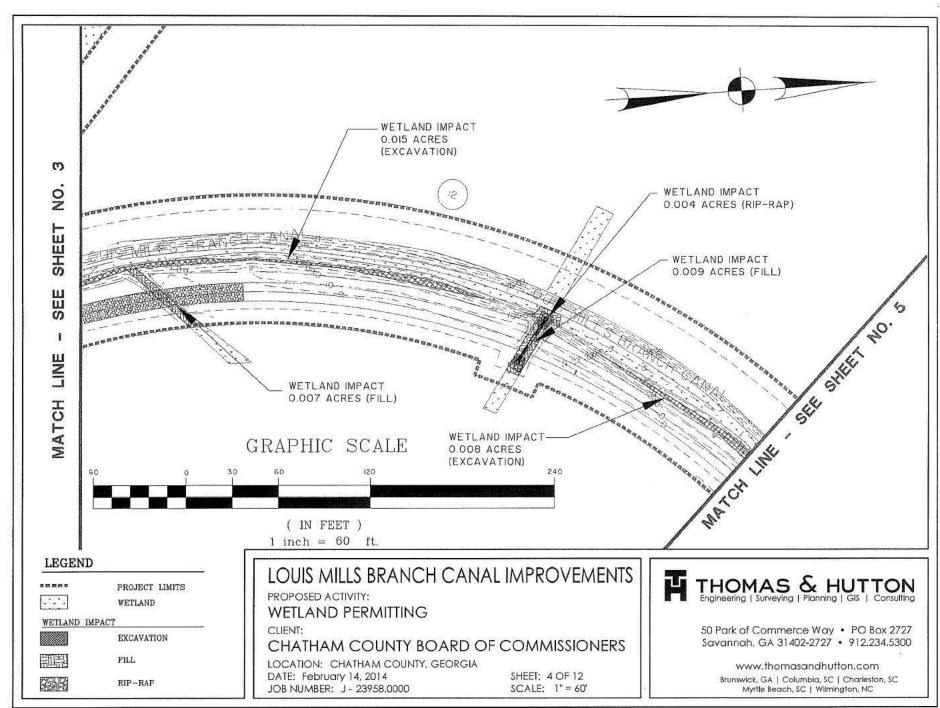
Reviewed By: DJP

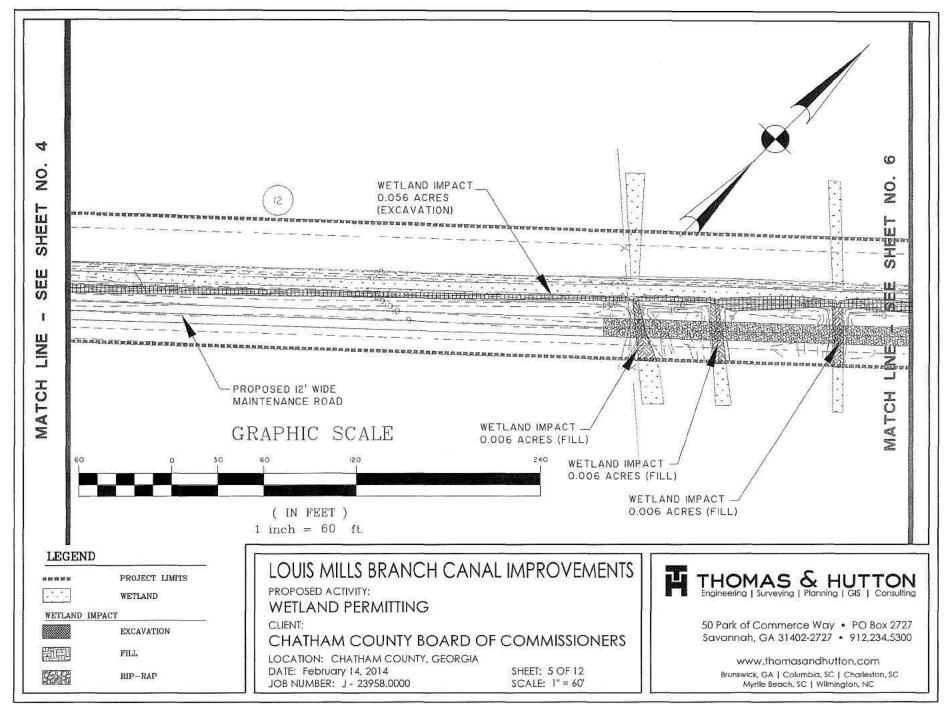
Job Number: 01-12-051

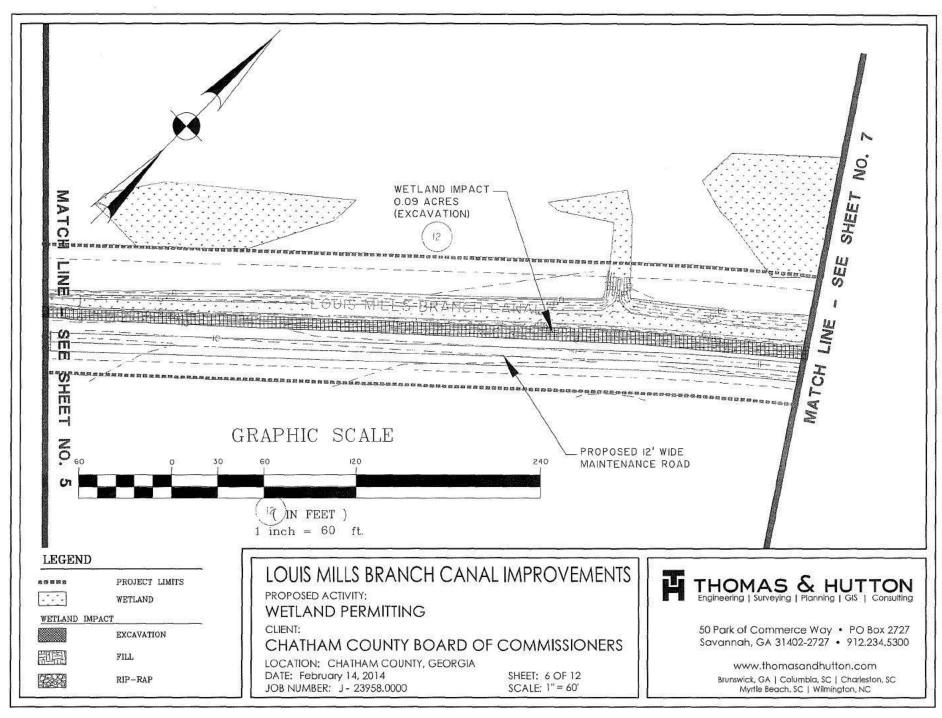


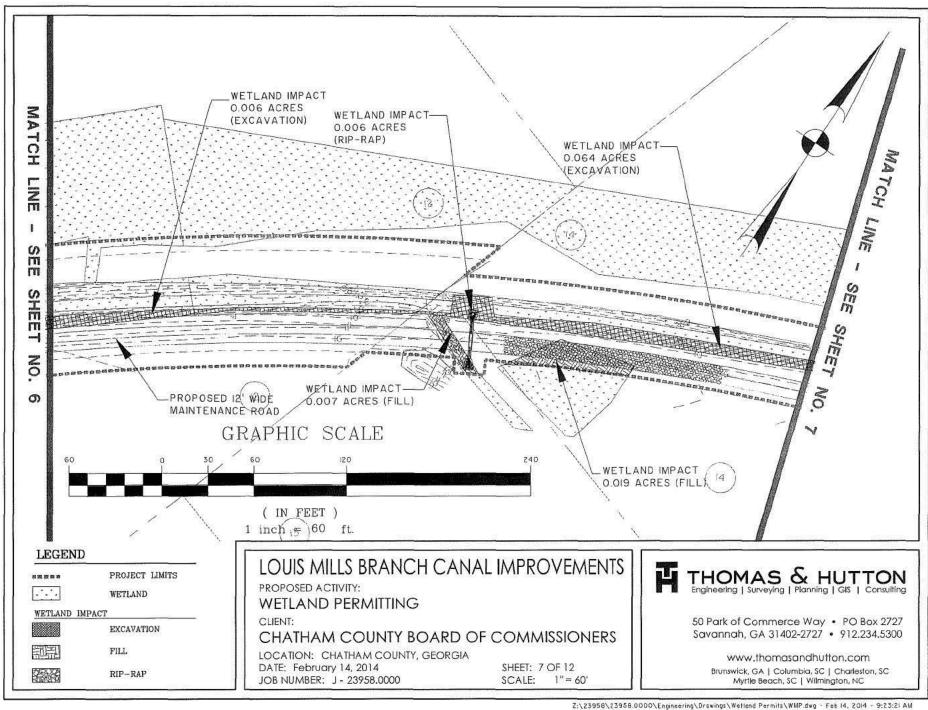


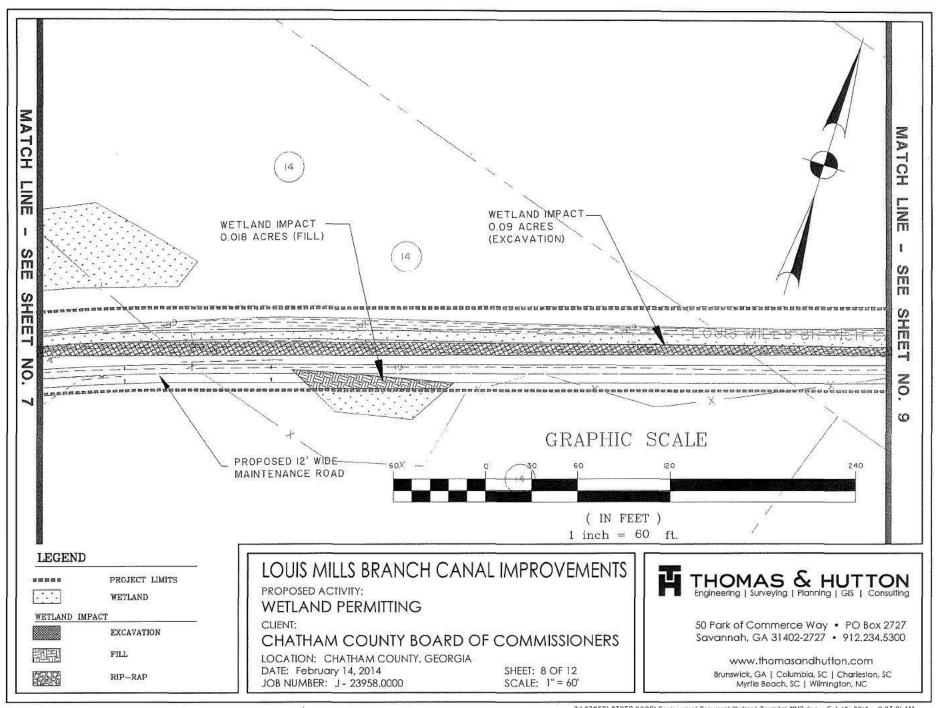


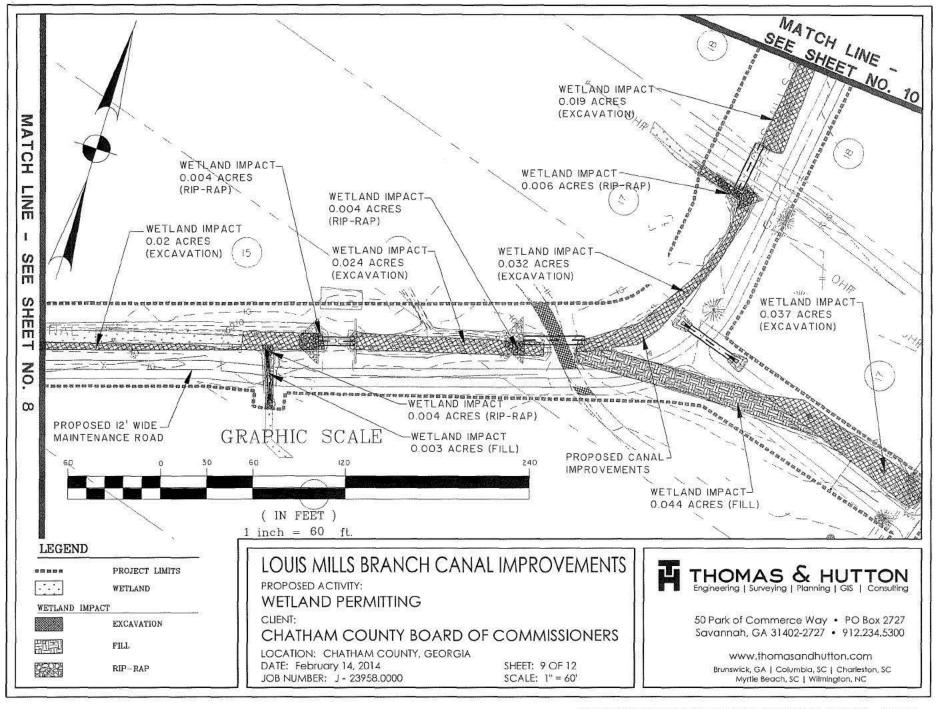


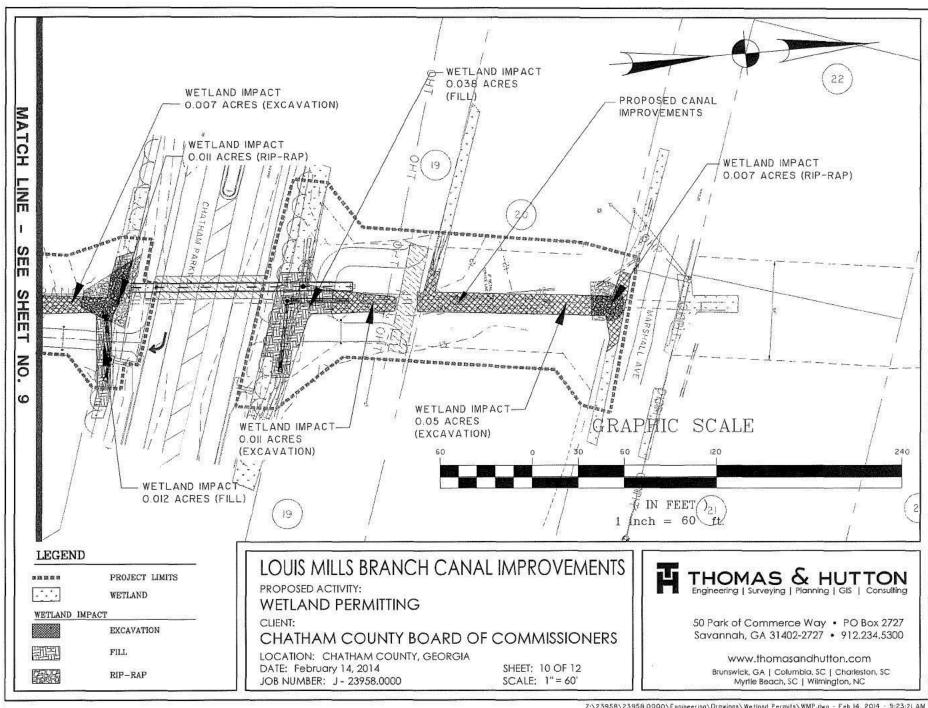












LEGEND

DESCRIPTION	ACRES
PROJECT LIMITS	±7.5 ACRES
UPLAND	±3.5 ACRES
WETLAND	±4.0 ACRES

WETLAND IMPACTS

DESCRIPTION	ACRES
EXCAVATION	0.536 ACRES
FILL	0.178 ACRES
RIP-RAP	0.035 ACRES
TOTAL	0.749 ACRES

NOTES:

I. WETLAND DELINEATION FLAGGED BY SLIGH ENVIRONMENTAL CONSULTANTS, INC. SAVANNAH, GEORGIA.

2. PORTIONS OF THIS PROPERTY ARE CONSIDERED WETLANDS UNDER THE JURISDICTION OF THE CORPS OF ENGINEERS SAS-2003-12720, APPROVED NOVEMBER 22,2013., OWNERS MAY BE SUBJECT TO PENALTY BY LAW FOR DISTURBANCE OF THESE WETLAND AREAS WITHOUT PROPER AUTHORIZATION.

LOUIS MILLS BRANCH CANAL IMPROVEMENTS

PROPOSED ACTIVITY:

WETLAND PERMITTING

CLIENT:

CHATHAM COUNTY BOARD OF COMMISSIONERS

LOCATION: CHATHAM COUNTY, GEORGIA

DATE: February 14, 2014 JOB NUMBER: J - 23958.0000 SHEET: 11 OF 12

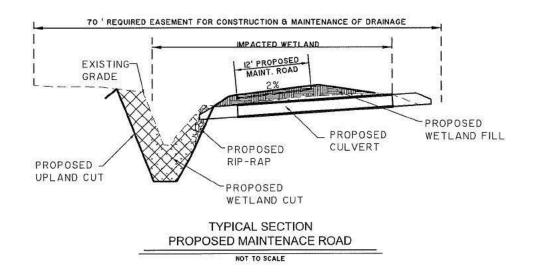
SCALE: NTS



50 Park of Commerce Way . PO Box 2727 Savannah, GA 31402-2727 • 912.234.5300

www.thomasandhutton.com

Brunswick, GA | Columbia, SC | Charleston, SC Myrtle Beach, SC | Wilmington, NC



LOUIS MILLS BRANCH CANAL IMPROVEMENTS

PROPOSED ACTIVITY:

WETLAND PERMITTING

CLIENT:

CHATHAM COUNTY BOARD OF COMMISSIONERS

LOCATION: CHATHAM COUNTY, GEORGIA


DATE: February 14, 2014 JOB NUMBER: J - 23958.0000 SHEET: 12 OF 12

SCALE: NTS



50 Park of Commerce Way • PO Box 2727 Savannah, GA 31402-2727 • 912.234.5300

www.thomasandhutton.com Brunswick, GA | Columbia, SC | Charleston, SC Myrtle Beach, SC | Wilmington, NC






sligh environmental consultants, inc. 31 Park of Commerce Way, Suite 2008 Savannah, Georgia 31405 phone (912) 232-0451 fax (912) 232-0453 Site Photograph 1 - Undersized Canal Louis Mills Branch Canal Improvements Chatham County, Georgia

Exhibit Date: February 6, 2014

Drawn By: BWW

Reviewed By: SFS





sligh environmental consultants, inc. 31 Park of Commerce Way, Suite 200B Savannah, Georgia 31405 phone (912) 232-0451 fax (912) 232-0453 Site Photograph 2 - Undersized Canal Louis Mills Branch Canal Improvements Chatham County, Georgia

Exhibit Date: February 6, 2014

Drawn By: BWW

Reviewed By: SFS





sligh environmental consultants, inc. 31 Park of Commerce Way, Suite 200B Savannah, Georgia 31405 phone (912) 232-0451 fax (912) 232-0453

Site Photograph 3 - Culvert Replacement Louis Mills Branch Canal Improvements Chatham County, Georgia

Exhibit Date: February 6, 2014

Drawn By: BWW

Reviewed By: SFS






sligh environmental consultants, inc. 31 Park of Commerce Way, Suite 200B Savannah, Georgia 31405 phone (912) 232-0451 fax (912) 232-0453 Site Photograph 4 - Existing Habitats Louis Mills Branch Canal Improvements Chatham County, Georgia

Exhibit Date: February 5, 2014

Drawn By: BWW

Reviewed By: SFS





sligh environmental consultants, inc. 31 Park of Commerce Way, Suite 2008 Savannah, Georgia 31405 phone (912) 232-0451 fax (912) 232-0453 Site Photograph 5 - Existing Conditions Louis Mills Branch Canal Improvements Chatham County, Georgia

Exhibit Date: February 6, 2014

Drawn By. BWW

Reviewed By: SFS