

LAKE POINT Incorporation Feasibility Study

TABLE OF CONTENTS

LAKE POINT	0
Incorporation Feasibility Study	0
Chapter 1: Executive Summary	2
Chapter 2: SWOT Analysis: Strengths, Weaknesses, Opportunities and Threats	3
Chapter 3: Population and Population Density	5
Chapter 4: Current and Projected Demographics and Economic Base	7
Average Median Household Income	8
Persons Per Household	8
Commercial and Industrial Development	. 11
Public Facilities	
Chapter 5: Five-Year Expenditure Projections in the Proposed City	
General Government	. 14
Public Safety	
Roadways and Public Improvements	
Parks, Recreation and Public Property	
Sanitation – Garbage Collection	
Debt Service	
Community and Economic Development	
Summary of Expenditures: Five-Year Projections	
Chapter 6: Five-Year Revenues Projections in the Proposed City	
Property Tax Revenues	
Sales Tax Revenues	
Point of Sale	
Population Distribution	
Municipal Energy (Franchise) and Telecommunications Tax Revenues	
Motor Vehicle Revenues	
Licenses and Permits	
Class C Road Funds	
State Liquor Fund Allotment	
Fines and Forfeitures	
Misc. Revenues	
Summary of Revenues	
Chapter 7: Five-Year Tax Projections within Incorporated Area	
Chapter 8: Fiscal Impacts on Other Districts or Governmental Entities Providing Services	
Tooele County	
Chapter 9: Impact on the Residents of Lake Point	
Appendix:	. 29

1

CHAPTER 1: EXECUTIVE SUMMARY

Utah Code 10-2-106(3)(b): submit with the full written results of the feasibility study a summary of the results no longer than one page in length;

Lake Point is the gateway to Tooele County on the north end of the valley. Lake Point is home to approximately 34 businesses and a community of approximately 1.166 people. The area within the proposed boundary makes up 9.9 square miles. Lake Point is served and taxed by several districts, including Lake Point Improvement District, Stansbury Park Improvement District (no tax assessed in area), North Tooele County Fire District, Tooele Valley Mosquito Abatement District, and Lake Point Cemetery and Parks Service Area. If incorporation occurs the services these districts provide would be unaffected. In addition to those mentioned Lake Point residents pay taxes to Tooele County, Tooele County School District, and the Municipal Services Tax. This study has determined that incorporation is feasible and that revenues do not exceed expenses. In fact, it has been determined that Lake Point, if incorporated, would need to assess a municipal tax of its own which would be paid in lieu of the Municipal Services Tax currently paid to the County (approximately \$ 64,209.48 based on the areas taxable valuation). Approximately \$147,325.94 in revenue, net of expenses, needs to be generated in the newly formed city based on the 2014 budgetary needs. Lake Point residents would no longer pay the Municipal Services Tax to Tooele County therefore the net difference is \$76,416.45. One additional tax increase is likely in the following year. It should be noted that outside of North Tooele County Fire District no other service districts/areas anticipate a tax increase in the next five years. The Fire District will need a budget increase of 3-5% annually. The table below indicates the municipal tax for Lake Point only. More detail on total tax projections can be found later in this document. Table FS 1. Tay Pates and Impacts by Tay District in 2015

	Table ES.1: Tax Rates and Impacts by Tax District in 2015											
2014	2015	2016	2017	2018	2019							
0.001962	0.002246 0.002251		0.002251	0.002251	0.002251							
	14%	0.3%	0%	0%	0%							

The impact on a residential home with a market value of \$200,000 and the impact to \$100,000 taxable value are displayed in table ES.3 below.

Residential		2014	2015		2016		axable Value ¹ 2017		2018		2019
Home Value	\$	200,000	\$	200,000	\$	200,000	\$	200,000	\$	200,000	\$ 200,000
Lake Point Tax	\$	215.79	\$	247.02	\$	247.65	\$	247.65	\$	247.65	\$ 247.65
100,000 Taxable Value	2014 2015		2015 2016			2017		2018	2019		
Value	\$	100,000	\$	100,000	\$	100,000	\$	100,000	\$	100,000	\$ 100,000

Tooele County would see an impact ranging between a loss of revenue \$305,040.12 to \$579,916.24 based on decisions made on whether or not to contract for services with Tooele County or other service providers.

Impact To Tooele County									
Loss of Revenue - Tooele County	No Contract with County	Contract with County							
Municipal Services Tax	(64,209.48)	(64,209.48)							
Sales Tax	(242,685.63)	(242,685.63)							
Business Licenses	(4,875.00)	(4,845.00)							
Building Permits Revenue	(61,439.26)	-							
Roads	7,420.14	-							
Sheriff's Departments	(220,827.00)	-							
Dispatch Fees	6,700.00	6,700.00							
Total Impact to County	(579,916.24)	(305,040.12)							

 $^{\scriptscriptstyle 1}\mbox{Less}$ the Municipal Services Tax assessed by Tooele County



CHAPTER 2: SWOT ANALYSIS: STRENGTHS, WEAKNESSES, OPPORTUNITIES AND THREATS

The primary goal of the SWOT analysis is to identify the current conditions of Lake Point in four areas: strengths, weaknesses, opportunities and threats. This section will discuss the current strengths and weaknesses in the area. The threats and opportunities are factors that may occur in the future. This analysis, coupled with a detailed financial analysis, allows the members of the community to better determine if incorporation is in their best interest. The Lake Point petitioners were questioned on their perspective combined with the financial review from Zions Bank Public Finance. The following has been determined:

Strengths:

- Lake Point is located off Interstate 80 and is the "gateway" to Tooele County on the north side of the County.
- There is available land for future growth.
- The area is increasing in both residential and commercial developments.
- Lake Point hosts a community day "Lake Point Days" and feels there is already a strong sense of community pride.
- If Lake Point were to incorporate, the residents would have "local control" of how the community grows and develops.
- There are many Districts providing service to Lake Point residents, this would remain unchanged, and these Districts could potentially help the City foster relationships with State and Federal agencies, when available and appropriate.
- There is a high level of sales tax revenues given the community size.
- The existence of conservative expenditure estimates and projections.
- Incorporation will give the City greater access to federal and state financial support, grants and partnerships with other governmental bodies that could allow for future community development and infrastructure projects.
- The ability to negotiate with Tooele County and others for services rather than have to entirely self-provide municipal services.
- The ability to avoid extensive capital costs necessary to begin departments such as police, fire and dispatch for fire and police and geo-processing capabilities for planning and zoning.
- The ability to avoid the need to hire support personnel for law enforcement, fire, and planning and zoning staff.

Weaknesses:

- As an unincorporated area, Lake Point has yet to establish relationships with Federal and State agencies.
- Lake Point will likely contract for many services in the early years of the City's existence, should it incorporate. Quality Control will become an important matter for the new City.
- At present there is no "Home Rule" or local control, the community relies on Tooele County, located in Tooele City, to protect their quality of life.
- There is potential for the Interstate 80 interchange to fail due to growth and congestion in the future.
- Long term, as the Midvalley Highway is considered, there could be some impact to sales and development in the Lake Point area.
- Much of the available vacant land is currently zoned agricultural/greenbelt.

Opportunities:

- Local government agencies (such as Tooele County and Grantsville City) are willing to negotiate the provisions of service if the new municipality is formed.
- Contractual services with outside agencies in the early years of a city would allow policy makers and citizens to keep the initial costs of municipal government to a minimum by avoiding extensive capital costs.

- Additional staffing to handle delivery of essential services could be added in the future.
- The ability to increase or decrease personnel and levels of service based on provisions of the contract.
- Lake Point residents would have local control of the community if incorporation occurs.
- A local city government could react to citizens' concerns much sooner than currently possible through the County.
- The establishment of a city government would lessen the influences of non-residents and outside special interest groups whose interests may conflict with those of Lake Point residents.
- The Community could develop its own plan to entice economic development.
- The Community can benefit from the local pride and sense of community.
- Lake Point could learn from other small communities who have created a popular event to help boost general funds. Examples of such are: Oakley, UT Fourth of July celebration and rodeo, Midway, UT Swiss Days, Brigham City, UT Peach Days and others. Such events bring in tourism, community pride, increase awareness and make the location attractive for potential development.
- The City would have the ability to impose impact fees to cover the costs of new growth.

Threats:

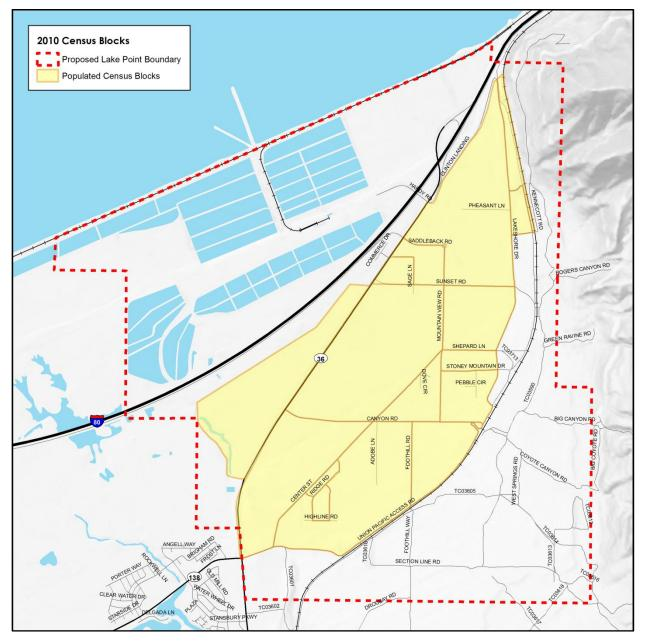
- Incorporation efforts can divide community members as there may be differing opinions regarding the future of the community.
- Will there be enough qualified residents willing and interested to serve as local government officials, and will they possess the leadership skill to run the city?
- The additional cost to the business community in having to deal with another level of local government.
- A change in political or administrative leadership in outside agencies could eliminate the willingness to negotiate for services, or drive up the costs for those services in the future.
- If commercial growth is slow it could cause the tax burden of city government to rest on residential property owners.
- Problems associated with remaining a bedroom community to the Salt Lake valley. (Traffic, lack of services, increasing taxes)
- New I-80 Interchange with construction of the Midvalley Highway could decrease traffic through the area, reducing sales at the commercial businesses.
- Development in other areas of the County and/or Municipalities could pull sales from the area as well, depending on type of development.



CHAPTER 3: POPULATION AND POPULATION DENSITY

Utah Code 10-2-106(4)(a)(i): population and population density within the area proposed for incorporation and the surrounding area

The estimated 2014 population of the area inside the proposed Lake Point incorporation boundary is 1,166—based on 2010 Census block data plus recent residential building permit data provided by Tooele County. The following map displays the 16 populated census blocks that are associated with the proposed boundary and provide a 2010 reference point for this demographic analysis. Other census blocks that were either unpopulated or did not contain populated areas within the proposed boundary were excluded.







To determine the population of the proposed Lake Point boundary in 2014, recent building permits were utilized. In order to calculate the population the average household size from the 2010 Census was used. The proposed Lake Point boundary is estimated at 3.07 persons per housing unit². The estimated household size was then multiplied by 28, the total number of new residential building permits from 2010 to the end of 2013. Population growth projections beyond 2014 are detailed in a subsequent chapter (4).

Table 3.1: New Residential Building Permits in Lake Point; 2010 t	o 2013
---	--------

	2010	2011	2012	2013
Permits for New Residential Units in Lake Point	13	3	4	8

Source: Tooele County

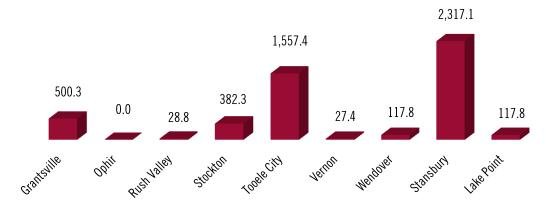
The proposed Lake Point boundary contains a total land area of 9.9 square miles. With an estimated 2014 population of 1,166, that equals roughly 117.8 people per square mile. Comparisons of populations and population densities for incorporated areas in Tooele County are shown below.

Table 3.2: Population Density of the	Proposed Lake Point Bounda	ary and Surrounding Communities

	Grantsville	Ophir	Rush Valley	Stockton	Tooele City	Vernon	Wendover	Stansbury	Lake Point
2014 Estimated Population	9,573	45	528	619	33,401	206	1,066	9,917	1,166
Land Area Square Miles	19.13	0.14	18.34	1.62	21.45	7.53	9.05	4.28	9.90
Estimated Population per Square Mile	500.3	NA	28.8	382.3	1,557.4	27.4	117.8	2,317.1	117.8

Source: 2010 Census, 2012 ACS, GOPB, Zions Bank

Figure 3.2: Graphical Depiction of Population Per Square Mile of the Proposed Lake Point Boundary and Surrounding Communities



² Based on the 2010 Census and updated with estimates from the GOPB for Tooele County

CHAPTER 4: CURRENT AND PROJECTED DEMOGRAPHICS AND ECONOMIC BASE

Utah Code 10-2-106(4)(a)(ii): current and five-year projections of demographics and economic base in the proposed city and surrounding area, including household size and income, commercial and industrial development, and public facilities, Utah Code 10-2-106(4)(a)(iii): projected growth in the prosed city and in adjacent areas during the next five years

Demographics for the proposed Lake Point area have been determined using data provided by the US Census, Tooele County, and the Utah Governor's Office of Planning and Budget (GOPB). While the Census provides accurate data, not all of what is provided for larger, more populated areas is available at the block level. Therefore, some data for Lake Point has been estimated using the best available information.

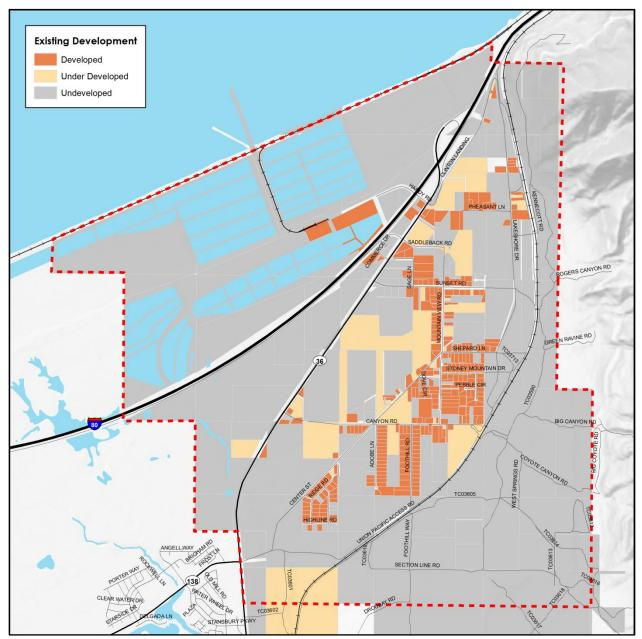


Figure 4.1: Proposed Lake Point Boundary and Existing Development

AVERAGE MEDIAN HOUSEHOLD INCOME

Data for average median household income for the specific community of Lake Point was not readily available so a range of possibilities was considered. Comparisons to similar nearby communities were made for the purposes of this study. Data for Erda, Grantsville, and unincorporated Tooele County was averaged to provide an estimate for Lake Point. If averaged with Stansbury Park, instead of unincorporated Tooele County, the average median income would raise to \$78,667. While these communities both benefit from their proximity to I-80, they have very different demographics and so they are not directly comparable in income, home value, or other socioeconomic factors. Because the annual average growth rate (AAGR) for the estimated median household income in Lake Point is very similar to the Census number for Tooele County as a whole, this appears to be a safe estimate and so has been chosen as the best option for comparison in this study. Both the 2014 and 2019 estimates of median household income are an extrapolation of the 2012 number using the AAGR from 1999 to 2012. While this methodology may be less reliable when projecting decades into the future, utilizing this approach to project a few years into the future provides a reasonable estimate.

Table 4.1: Median Household Income of Lake Point and Surrounding Communities

Location	1999	2012	AAGR *	2014 Estimate	2019 Estimate
Dugway CDP	\$49,306	\$57,368	1.17%	\$58,720	\$62,242
Erda CDP	\$62,286	\$79,194	1.86%	\$82,175	\$90,127
Grantsville	\$45,614	\$63,474	2.57%	\$66,784	\$75,834
Ophir	\$50,000	\$106,250	5.97%	\$119,314	\$159,441
Rush Valley	\$46,875	\$56,875	1.50%	\$58,592	\$63,116
Stansbury Park CDP	\$66,295	\$93,333	2.67%	\$98,376	\$112,209
Stockton	\$40,938	\$56,563	2.52%	\$59,447	\$67,319
Tooele City	\$43,862	\$59,513	2.38%	\$62,373	\$70,141
Vernon	\$42,500	\$47,500	0.86%	\$48,320	\$50,432
Wendover	\$31,196	\$29,522	-0.42%	\$29,273	\$28,658
Tooele County	\$45,773	\$61,933	2.35%	\$64,882	\$72,883
Lake Point Estimate **	\$51,224	\$68,200	2.23%	\$71,271	\$79,565

* AAGR = annual average growth rate

** The Lake Point Estimate is an average of Erda, Grantsville and Tooele County

1999 Source: Census 2000 Summary File 3

2012 Source: 2012 ACS 5 Year Estimates

The equation used for annual average growth rate is = $[(f/s)^{(1/n)}] - 1$, where: f = final value, s = starting value, n = number of years

 $The equation used for projected value is = s^{*}(1 + aagr)^{n}, where s = starting value, aagr = average annual growth rate, n = number of years and the starting value are starting v$

PERSONS PER HOUSEHOLD

Using Census block level data from 2010 provides an extremely accurate estimate of 3.11 persons per household (PPH) for the proposed Lake Point boundary. The following table contains this information as well as PPH for other communities in Tooele County.

Location	Population	Households	PPH *
Grantsville	8,893	2,751	3.23
Ophir	38	18	2.11
Rush Valley	447	166	2.69
Stockton	616	216	2.85
Tooele city	31,605	9,959	3.17
Vernon	243	79	3.08
Wendover	1,400	486	2.88
Tooele County	58,218	17,971	3.24
Proposed Stansbury	8,970	2,604	3.44
Proposed Lake Point	1,079	347	3.11

Table 3.2: 2010 Household Sizes of Lake Point and Surrounding Communities

Source: 2010 Census, * PPH = Persons per Household; for the purpose of this study each housing unit is considered a household

The Utah Governor's Office of Planning and Budget provided projections of future rates of PPH at the County level. The table below presents the historic PPH of the County as well as the projected 2020 rate. The 2014 and 2019 rates are inferences based on the 2010 Census and the 2020 GOPB number. Following the trend of the County, Lake Point's historic rate in 2010 was also estimated for 2014, 2019, and 2020. As can be seen, the persons per household for both the County and Lake Point are projected to decline over the next several years. This could be due to several factors including an aging population and declining birth rates.

Table 4.3: Projection of Persons per Household of Tooele County and Lake Point; 1990 to 2020 with Selected Years

	1990	2000	2010	2014	2019	2020	Annual Change from 2010 to 2020
Tooele County	3.06	3.11	3.22	3.17	3.12	3.11	-0.35%
Proposed Lake Point	-	-	3.11	3.07	3.01	3.00	-0.35%

Source: US Census, GOPB, Zions Bank Public Finance

Note: The numbers past 2010 are estimates based on a 2020 projection by the GOPB

POPULATION PROJECTIONS

Data from the Census, the American Community Survey (ACS), and GOPB was utilized to create the following table depicting population projections for Lake Point and surrounding communities.

	2012	2013	2014	2015	2016	2017	2018	2019	2020	AAGR
Crantovilla										
Grantsville	8,931	9,246	9,573	9,911	10,261	10,623	10,998	11,387	11,789	3.53%
Ophir	46	45	45	44	43	43	42	41	41	-1.50%
Rush Valley	553	540	528	515	504	492	480	469	458	-2.32%
Stockton	576	597	619	642	665	690	715	741	768	3.67%
Tooele City	31,496	32,434	33,401	34,396	35,420	36,475	37,562	38,681	39,833	2.98%
Vernon	192	199	206	213	221	229	237	246	255	3.60%
Wendover	1,186	1,124	1,066	1,011	958	908	861	816	774	-5.19%
Incorporated Total	42,980	44,187	45,437	46,732	48,072	49,460	50,896	52,382	53,918	2.87%
Unincorporated Total	15,178	16,025	16,901	17,807	18,746	19,717	20,724	21,767	20,959	4.12%
Tooele County Total	58,158	60,212	62,338	64,539	66,818	69,177	71,620	74,149	74,877	3.21%
Proposed Stansbury	9,383	9,628	9,917	10,278	10,638	10,999	11,360	11,720	12,081	3.21%
Proposed Lake Point	1,129	1,141	1,166	1,231	1,297	1,362	1,428	1,493	1,559	4.12%

Table 4.4: Population Projection for Lake Point and Surrounding Communities; 2012 to 2020

Source: 2012 ACS 5 Year Estimates, Utah Governor's Office of Planning and Budget, Tooele County, Stansbury Park Improvement District, Zions Bank The equation used for annual average growth rate is = [(f/s) $^{(1/n)}$] - 1, where: f = final value, s = starting value, n = number of years

The equation used for projected value is = s*(1+aagr)^n, where s = starting value, aagr = average annual growth rate, n = number of years

The ACS provided a 2012 estimate of population for each of the referenced areas except for Lake Point and Stansbury. Lake Point and Stansbury's population for 2012 through 2014 is based on the 2010 block level figure combined with residential permit data and meter data provided by Tooele County and the Stansbury Park Improvement District (multiplied by the PPH as discussed previously).

For Lake Point's population beyond 2014 and for all others after 2012, population numbers are based on the GOPB's 2020 projection and the resulting annual average growth rate (AAGR). It should be noted that GOPB typically does not provide population projections for unincorporated areas. Therefore, the GOBP 2020 figures for Lake Point and Stansbury are based on the proportion of each community's population to the total population of unincorporated Tooele County as of 2012 (the year the last GOPB projections were modified for Tooele County). In other words, it is estimated that Lake Point makes up 7.4% of the total unincorporated County population both in 2012 and in 2020.

The following chart compares the GOPB derived rate of growth for the proposed Lake Point boundary compared to a rate of growth derived from the last few years of residential building permits. The GOPB rate of growth may seem ambitious for Lake Point when comparing it to the historical growth over the last few years, but as the economy improves in Tooele County and the surrounding region, new residential development is rising. It is reasonable to assume that as the County's growth rate increases again, that Lake Point's population will grow as well. The potential for Lake Point to grow somewhat faster than the rest of the County may exist because Lake Point provides the fastest commute for those future residents who want to live in Tooele County but work in the Salt Lake Valley—a major job center for the region.

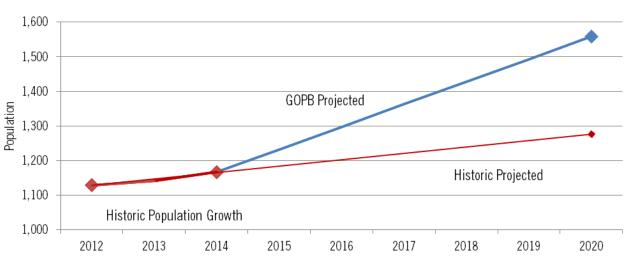



Figure 4.2: Graph of Historic and Projected Lake Point Population Estimates; 2012 to 2020

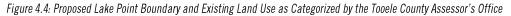
Figure 4.3: View of Lake Point Looking West over the Oquirrh Mountains into Salt Lake Valley

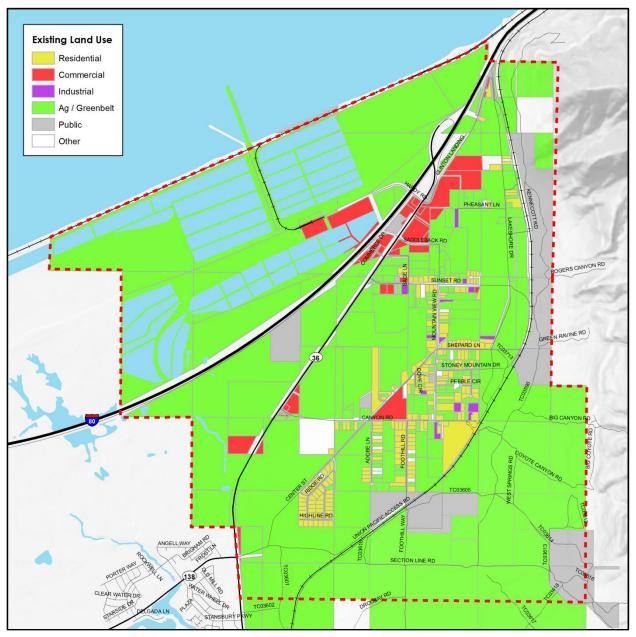




COMMERCIAL AND INDUSTRIAL DEVELOPMENT

As can be seen in the map below, land currently categorized as commercial or industrial in the proposed boundary is somewhat limited. In addition, when comparing the map below with the one at the beginning of this section, it can be seen that several of the parcels categorized as commercial or industrial are currently under developed or undeveloped. As for the status of the majority of the 558 parcels contained in the proposed Lake Point boundary, most are either under developed or undeveloped and are categorized as vacant, agricultural, or greenbelt.





Current commercial and industrial development generally consists of retail businesses which serve the pass by traffic related to Interstate 80. These include gas stations, fast food restaurants, and motels. Commercial parcels located within the proposed Lake Point boundary currently account for an estimated \$29 million dollars in taxable value. Industrial parcels account for an estimated \$1.5 million.

Using GIS and the Tooele County Assessor's database, we reviewed the land uses in the Lake Point boundary. All of the parcels currently located within the proposed Lake Point boundary account for an estimated \$75 million dollars in taxable value. That compares to a Tooele County total of \$2.75 billion dollars in total taxable value. This equates to roughly \$64.4 thousand dollars of taxable value per capita in the proposed Lake Point boundary compared to a \$44.1 thousand dollars of taxable value per capita in Tooele County. The table below presents the details of the taxable value figures.

Table 4.5: Taxable Value by Land Use Classification in the Proposed Lake Point Boundary

	Land Value	Improvement Value	Total Assessed Value	Total Taxable Value
Ag / Greenbelt	\$26,901,103	\$22,176,591	\$49,077,694	\$14,547,524
Commercial	\$18,137,261	\$11,773,273	\$29,910,534	\$28,943,713
Industrial	\$1,279,458	\$1,266,891	\$2,546,349	\$1,532,700
Other	\$313,029	\$5,367,867	\$5,680,896	\$3,047,977
Public	\$50,430	\$0	\$50,430	\$21,340
Residential	\$26,103,798	\$21,205,020	\$47,308,818	\$27,005,558
Total	\$72,785,079	\$61,789,642	\$134,574,721	\$75,098,811
Tooele County				\$2,751,606,482

Source: Tooele County Assessor's Office, Zions Bank Public Finance

The figures below show some of the commercial property in the area, specifically those off the Interstate 80 off ramp into Tooele County.

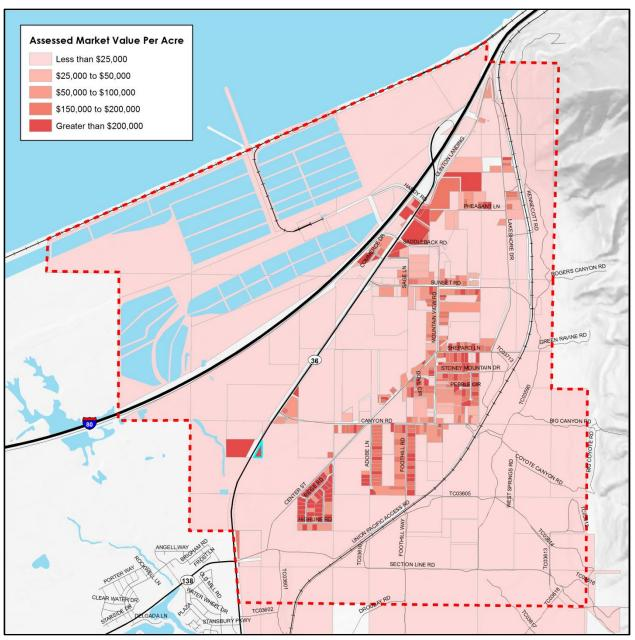
Figure 4.5: Image of Lake Point Travel Center Looking North

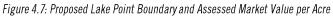


Figure 4.6: Image of Lake Point Commercial Area Looking South









PUBLIC FACILITIES

There are currently no public facilities within the study area. Reviews of the ten year plans for the Tooele County School District and Tooele County indicate no plans within the next five years to construct public facilities within the Lake Point boundary. It should be noted that this was the plan as of 2014 and is subject to change.

CHAPTER 5: FIVE-YEAR EXPENDITURE PROJECTIONS IN THE PROPOSED CITY

Utah Code 10-2-106(4)(a)(iv): subject to Subsection (4)(b), the present and five-year projections of the cost, including overhead, of governmental services in the proposed city, including: (A) culinary water; (B) secondary water; (C) sewer; (D) law enforcement; (E) fire protection; (F) roads and public works; (G) garbage; (H) weeds; and (I) government offices;

The following chapter estimates the expenditures that would be incurred if Lake Point were to incorporate. It is assumed that if incorporation occurs the City will choose to contract with other entities to provide services such as culinary water, secondary water, and sewer. There are two Districts currently serving the residents and commercial properties within the proposed boundaries for these services. LPID provides water and sewer to areas in Lake Point and Stansbury Improvement District provides service to many of the commercial properties on State Road 36. Fire protection is provided by a local fire service district as well, North Tooele County Fire District. No revenue or expenses will be considered in Lake Point's budget for any of those services mentioned at this time. The needs are met by other entities and not by the proposed City.

GENERAL GOVERNMENT

Mayor and Council: It is proposed that the City would function under a part time mayor and council form of government. In order to determine an estimated expense for a part time mayor and four council members, similarly sized cities were reviewed and an average cost was generated for the positions. The analysis assumes a cost of \$2,336 annually for each of the four council members and \$4,570 for the mayor for a total cost of \$13,916.

City Administrative: The projected Administrative Costs for Lake Point includes a City Manager or Administrator, or equivalent full time position with benefits. The full-time position is based on an annual salary of \$73,853 (including benefits). It is expected that this position would fill multiple roles.

Non-Departmental: Non-departmental expenses are for costs such as phones, supplies, insurance, and the potential costs of rent on a facility, from which the City could operate in the early years. The City could potentially lease space from North Tooele County Fire District in the Lake Point Station. Another alternative is to rent a room at the Comfort Inn which includes free use of the conference room for a monthly City Council Meeting. The third alternative is to lease space in the Beehive Broadband office. The highest quote has been used for the budget purposes.

Elections: The Tooele County Clerk reported that the cost of elections being held every other year costs \$1,800, on average. This service could be contracted with Tooele County and the Clerk's office.

Planning and Zoning: Currently the Tooele County Recorder's office provides this service. The Recorder's office will contract with Lake Point to complete the engineering and issue building permits. This could be reviewed in house by the City Administrator in conjunction with the contracted attorney.

Auditor and Attorney: Surveys of similar sized cities indicate that it will likely cost the new city \$9,756 to hire a professional firm to conduct the annual audit and prepare the annual comprehensive financial report. Additionally, local municipal law attorneys quoted legal expenses of approximately \$6,000 per year were Lake Point to incorporate.

Other Professional Services: Other professional services will be needed, from time to time, for engineering, economic development, and other consulting services. Cities of similar size were sampled and have indicated that these services will cost approximately \$8,500 annually.

PUBLIC SAFETY

Police: The Tooele County Sheriff's Department provides the Lake Point area with police services at this time, including animal control. The Tooele County Sheriff's Department provided an estimate to contract for services and the Grantsville City Police Department expressed interest as well. Both entities submitted a non-binding estimate for services at the current level of service. The lowest bid was from Grantsville City. However, the decision has been made to budget with the highest bid in order to be more conservative in cost estimates. Tooele County provided a bid of \$215,827, plus \$5,000 for animal control and has been included in the budget projections. All responses are included, in detail, in the Appendix.

Fire and EMS: North Tooele County Fire District provides fire protection and EMS service to Lake Point. This is not expected to change if incorporation should occur. There is no additional expense in 2014; however, the budget will increase over the next five years. The Fire District has reported there is a need for additional equipment, replacement projects, and other necessities that will require an increase in the budget. The appendix contains additional detail and projections of future needs. It should be anticipated that the District will increase taxes over the next five years. The District estimated a budget increase of 3%-5% annually over the next five years. More detail on the fire districts budget can be found in the appendix of this document.

Animal Control and Shelter: As stated previously, the Tooele County Sheriff's Department and the Grantsville City Police Department have included a \$5,000 animal control quote in the respective estimates for service.

Justice Court: It is worthwhile for the Lake Point Area to consider prosecuting and therefore receiving fines from citations as it is a high traffic area. To be conservative, it has been estimated that the City could receive \$2,500 annually in fines.

E-911: This cost was also considered in the quote for police services.

Dispatch Fees: Tooele County Dispatch calculates the fees for service based on population and calls for service. Zions provided the call and population estimates and the Tooele County Auditor estimated the dispatch fees at \$6,700.

Building Inspections: It is assumed that these services would be contracted with Tooele County and that 100 percent of the fees collected would be used to pay the contractor. The City may negotiate with Tooele County to increase fees so that a small percentage would go back to Lake Point City. The current situation results in no cost to Lake Point.

ROADWAYS AND PUBLIC IMPROVEMENTS

Currently the County provides road service for the study area. Therefore, the only contract estimate received was from Tooele County which estimated \$84,000 in 2014. This fee includes services to all Class C roads.


The contract estimate provided by the County is based on its current service levels in the Lake Point area. Currently Tooele County provides:

- All routine maintenance of the subject roads within the study area
- All snow removal during the winter months on an "as needed" basis depending on storms
- Maintains all regulatory, warning, and address signs located on these roads
- Replaces aging and damaged signs, and ensures compliance with the Manual on Uniform Traffic Control Devices published by UDOT.
- At least annually the County performs weed control, through spraying or mowing, along the shoulders of the County roads.
- Pavement maintenance "as needed" in the form of pothole repair and patching.
- The County also maintains any pavement markings on the roads.

In addition, to maintain current service levels for rehab, slurry seals, etc. the City will need to budget an average of \$20,000 per centerline mile every seven to ten years. It has been estimated that the work on the roads (13.8 miles) would be spread over ten years evenly. Also an inflationary component has been added to more realistically estimate fluctuating prices of materials.

PARKS, RECREATION AND PUBLIC PROPERTY

Lake Point Cemetery and Parks Service Area maintains the parks in the study area. There are not any anticipated increases in taxes in the near future.



SANITATION - GARBAGE COLLECTION

Lake Point's garbage collection is routed through Allied Waste (Republic Services). The garbage is collected and taken to the Tooele County Solid Waste Facility for disposal. The customers are billed by the solid waste department on a quarterly basis. Lake Point resident now utilize 294 garbage cans. First cans are billed at the rate of \$15.00 per month or \$45.00 per quarterly billing. Unless the residents of Lake Point desire a different plan, no change would happen if incorporation should occur.

DEBT SERVICE

The proposed city has no outstanding debt obligations for which it would be responsible if incorporation occurs.

COMMUNITY AND ECONOMIC DEVELOPMENT

It is anticipated that community and economic development costs are included in the City Administration expense.

SUMMARY OF EXPENDITURES: FIVE-YEAR PROJECTIONS

A summary of five-year projected expenditures is as follows:

Projections	2014	2015	2016	2017	2018	2019	
Part Time Mayor - City Comp + 1.36% COLA	4,570.64	4,632.80	4,695.80	4,759.67	4,824.40	4,890.01	
Council - City Comp + 1.36% COLA	9,345.35	9,472.44	9,601.27	9,731.84	9,864.20	9,998.35	
Administrative- City Comp + 1.36% COLA	73,852.94	74,857.34	75,875.40	76,907.31	77,953.24	79,013.41	
Non Departmental + 3% Inflation Rate	13,079.73	13,472.12	13,876.28	14,292.57	14,721.35	15,162.99	
City Office Rental - Quote	30,000.00	30,000.00	30,000.00	30,000.00	30,000.00	30,000.00	
Auditor - City Comp + 3% Inflation Rate	9,756.52	10,049.21	10,350.69	10,661.21	10,981.05	11,310.48	
Attorney - Quote for Service	6,000.00	6,000.00	6,000.00	6,000.00	6,000.00	6,000.00	
Professional Services - City Comp + 3% Inflation	8,576.20	8,833.48	9,098.49	9,371.44	9,652.58	9,942.16	
Court	-	-	-	-	-	-	
Elections**	1,800.00	-	1,800.00	-	1,800.00	-	
Business Licenses (Cost to City - license fee still to be incurred by business, plus 1 business)	30.00	30.00	40.00	50.00	60.00	70.00	
Roads, Weeds, Snow Plow - Quote	82,800.00	82,800.00	85,284.00	87,842.52	90,477.80	93,192.13	
Roads Rehab - Quote (13.8 Miles Divided over 10 Years, inflated at 3%)	-	27,600.00	28,428.00	29,280.84	30,159.27	31,064.04	
Public Safety (Sheriff Investigation, Patrol and Animal Control) - Quote	220,827.00	220,827.00	220,827.00	220,827.00	220,827.00	220,827.00	
Parks	-	-	-	-	-	-	
Sanitation - Garbage Collection	-						
Building Permits and Engineering/Planning and Zoning Services**	-	-	-	-	-	-	
Storm Drain	1,500.00	1,500.00	1,500.00	1,500.00	1,500.00	1,500.00	
Dispatch Fees + 3% Inflation for increase in population and calls	6,700.00	6,901.00	7,108.03	7,321.27	7,540.91	7,767.14	
Total Expenses	468,838.36	496,975.39	504,484.96	508,545.67	516,361.79	520,737.70	
% Increase/Decrease to Expenses		6%	2%	1%	2%	1%	

Table 5.1: Five-Year Projected Expenditures in Study Area

CHAPTER 6: FIVE-YEAR REVENUES PROJECTIONS IN THE PROPOSED CITY

Utah Code 10-2-106(4)(a)(v): assuming the same tax categories and tax rates as currently imposed by the county and all other current service providers, the present and five-year projected revenue for the proposed city;

PROPERTY TAX REVENUES

Table 9 shows property tax revenues based on the 2014 taxable value provided by Tooele County for each tax area. This is multiplied by the property tax rates now being paid by property owners in the area for municipal-type services that would be provided by the incorporated city in the future. These amounts reflect the taxable and market value of each tax area³.

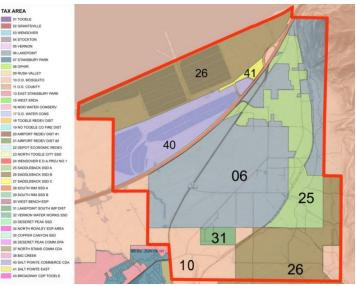
Table 6.1: Taxable and Market Value by Tax District						
	Land Value	Improvement Value	Total Assessed Value	Total Taxable Value		
Ag / Greenbelt	\$26,901,103	\$22,176,591	\$49,077,694	\$14,547,524		
Commercial	\$18,137,261	\$11,773,273	\$29,910,534	\$28,943,713		
Industrial	\$1,279,458	\$1,266,891	\$2,546,349	\$1,532,700		
Other	\$313,029	\$5,367,867	\$5,680,896	\$3,047,977		
Public	\$50,430	\$0	\$50,430	\$21,340		
Residential	\$26,103,798	\$21,205,020	\$47,308,818	\$27,005,558		
Total	\$72,785,079	\$61,789,642	\$134,574,721	\$75,098,811		
Tooele County				\$2,751,606,482		

Source: Tooele County Assessor's Office, Zions Bank Public Finance

There are seven tax districts that cover the Lake Point area. Some of the taxing entities seen in the map are sub sets of the tax area, such as Area 10, Tax Area 10, is the Mosquito Abatement District. Same as Tooele County, Tooele County School District and the Municipal Service Tax, they are "layers" of taxes that make the area as a whole. The areas are as follows:

Tax Area		Taxable Value	Parcels		Market Value	
6 Lake Point	\$	65,299,810.12	1,429	\$	115,045,220.92	
25 Saddleback SSD A	\$	8,720,752.59	159	\$	16,798,249.31	
26 Saddleback SSD B	\$	27,068.46	32	\$	2,862,475.00	
27 Saddleback SSD C	\$	500.00	1	\$	15,150.00	
31 Lake Point South Improvement District	\$	4,899,672.40	60	\$	8,974,318.00	
40 Salt Point Commercial CDA	\$	1,142,740.91	40	\$	2,110,333.17	
41 Salt Point East	\$	626.52	1	\$	33,240.00	

Figure 6.1: Study Area Tax Districts



³ This data is from Tooele County and may not be completely up to date in the Assessor's database, which may not reflect the most current values and the boundaries of these tax areas may not perfectly mirror the potential incorporation boundary.

These areas do not match the incorporation boundary perfectly, therefore the Assessors database and GIS was used to determine the total taxable value as noted in Table 6.1.

Each tax area is made up of different combinations of taxing entities determined by location and services provided. Some of the taxing entities include, but are NOT limited to: Tooele County, Tooele County School District, the Mosquito Abatement District, Lake Point Improvement District, Stansbury Park Improvement District, North Tooele County Fire District and the Tooele County Municipal Services Tax. If Lake Point incorporates, there will be no change to the tax areas, the only exception would be that the incorporated City tax payers would no longer pay the Municipal Services Tax (6010) assessed by Tooele County and would instead pay a tax to Lake Point city for municipal services.

It is important to note that as Saddleback development comes in, residents living within the development area may also be assessed a tax from the Oquirrh Mountain Water Company. That is not yet determined.

The newly-formed City can therefore assume a municipal property tax rate of at least .00196⁴, placing an additional tax burden on payers. Given a total taxable value of \$75M, this would generate property tax revenues of \$147,325.94. The area generates approximately \$64,209.48 in the Municipal Services tax to Tooele County based on the 2014 adopted rate of .00086. This amount would no longer be paid to Tooele County. The difference between amounts paid currently and that upon incorporation is approximately \$83,116.45.

SALES TAX REVENUES

Sales tax revenues are distributed by both population and point of sale. Point of sale tax revenues are calculated based on one-half of one percent of local sales.

One-half of all local sales tax revenues are distributed statewide based on population. The ratio of a community's population, compared to the statewide population, is used to assess the community's fair share of these revenues.

POINT OF SALE

Tooele County issued 34 business licenses within the proposed Lake Point boundary in the last year. The Utah State Tax Commission reports that it tracks the Lake Point areas as a separate entity for taxable sales. The taxable sales for the area are as follows:

- 2010 25,322,395.54
- 2011 27,896,356.47
- 2012 26,096,856.03
- 2013 29,873,238.28⁵

The amount of taxable sales allocated to cities is the one percent local option. Therefore, sales and use tax revenue generated totals \$298,732.38. As mentioned half of the point of sales is allocated.

POPULATION DISTRIBUTION

The total sales tax revenue for the State of Utah in 2013 was \$474,430,572; half of this, or \$237,215,286 is distributed by population. Table 6.3 details the point of sale and population distribution calculation. The Utah Sales Tax Commission provided a great deal of data and worked with Zions to ensure an accurate calculation of distribution.

⁴ Lake Point Municipal Tax only, does not reflect other taxes paid

⁵ Total reduced by 1.7% for vendor/state reductions per Utah State Tax Commission

	POS				Рор	ulation Distrib	oution		
						Lake Point			
					Local Sales Tax Distribution	Compared to			
Year	POS Distribution	Population	Per Capita Sales Tax	Year	(50% of State Total)	State		Population	Per Capita
2013	149,366.19	1,141	130.89	2013	237,215,286	0.04%	93,319	1,141	81.77
	Total Sales Tax Per Capita		212.66						
	Total Sales Tax		\$242,685.63						

Table 6.3: Sales Tax Distribution

MUNICIPAL ENERGY (FRANCHISE) AND TELECOMMUNICATIONS TAX REVENUES

Utah cities and towns may impose a tax of up to 3.5% on the value of telecom service provided within their boundaries. Cities may assess a tax up to 6% for other utilities, such as gas and electric. Those entities may pass this tax on to their customers. If this is done, this amount is part of the service sales price for sales tax purposes. This revenue source is available only to cities, not to counties. Therefore, the residents and businesses in Lake Point are not currently paying this tax. If incorporated, they could choose to do so but it is not part of their current level of service and has not been included in the revenue projections.

MOTOR VEHICLE REVENUES

Based on the motor vehicle fees distributed to the Districts (LPID and Lake Point Cemetery) in Lake Point, the area generates approximately \$4,047.41 in fees⁶.

LICENSES AND PERMITS

Business License Fees: Business license fee revenues of \$4,875 were calculated based on information provided by Tooele County and reflect the actual amount of business license fees paid for the past year. The City will have to pay Tooele County \$10 per license (average 3 licenses per year, or \$30). This analysis only projects an increase of one business annually in order to be conservative (specifically on the license revenue generated).

Building Permits: Building permit fees are generally charged based on the 1997 Uniform Building Code which levies fees based on construction cost. The theory behind these fees is that they are used to directly offset the costs associated with building inspections. As the City will likely contract with Tooele County for these services, no revenue would be generated for the City.

CLASS C ROAD FUNDS

Class C Road Funds are distributed both on population and weighted road miles. The State has determined that paved miles are weighted (multiplied) by 5, gravel miles by 2, and dirt road miles by 1. Lake Point has 13.8 miles of paved road, equal to 69 weighted miles. Lengths were not defined for the gravel roads in the area, so the estimate used will be slightly lower, but provide a good basis and again are conservative.

In 2013, the State's total road distribution was \$129,267,884. Half of this amount was distributed based on population; therefore, with a statewide population of 2,817,222 persons, the per capita distribution was \$22.94. The road mile distribution portion of the formula is based on 110,155 weighted road miles statewide. The state distribution per weighted road mile is therefore \$586.75. These calculations are detailed in table 6.4.

⁶ Source: Tooele County Distributions

Class C Road Funds			
Road Miles:			
Utah:		Lake Point:	%
Class B&C Road Distribution FY 2013	\$129,267,884		
Percent by population	50%		
Percent by weighted road miles	50%		
Total amount by population - Utah Cities	\$64,633,942		
Amount by weighted road miles	\$64,633,942		
Utah total weighted road miles	110,155	69	0.06%
Utah 2012 population (distributed on prior year population)	2,817,222	1,129	0.04%
Distribution per weighted road mile	\$586.75	\$40,485.93	
Distribution per Population	\$22.94	\$25,896.33	
Total		\$66,382.26	

Table 6.4: Class C Road Funds

Source: UDOT FY 2013 Annual Report

Therefore, 69 (Lake Point's total weighted miles) multiplied by \$586.75 (Class C funds distributed by weighted mile) give a total weighted road mile distribution of \$40,485.93. The population distribution is calculated by multiplying \$22.94 (distributed Class C funds per capita by 1,129 (the 2012 population in Lake Point based on previous year population). This gives a population distribution total of \$25,893.57. The two amounts combined total an annual estimate of \$66,382.26 total Class C road funds.

There is only one road in Lake Point that won't be transferred to the City, which is SR 36, a UDOT road.

STATE LIQUOR FUND ALLOTMENT

Utah Code 32B-2-404 defines the distribution of state liquor funds. State liquor funds are allotted based on four factors:

- 1) percent of local population to State population
- 2) percent of statewide convictions to alcohol-related offenses
- 3) percent based on total retail outlets for liquor
- 4) percent to counties for confinement and treatment purposes

State Liquor Fund Allotment	Utah Code 32B-2-404
% of local population to State population	25%
% of statewide convictions for alcohol-related offenses	30%
% based on total retail outlets	20%
% to counties for confinement and treatment purposes	25%
2013 Statewide distribution amount	\$5,308,900
Amt allocated based on local populations	\$1,327,225
Population Ratio (Lake Point to State)	0.000393
Lake Point distribution amount	\$522.12

Population distribution of revenues was used in this analysis. Lake Point does not have liquor retail outlets within its boundaries. The statewide total distribution amount equals \$5,308,900, 25% of this amount equals \$1.3M. Lake Point makes up .000393 of the statewide population; therefore, the area would receive \$522.12 in state liquor fund allotment revenues.



FINES AND FORFEITURES

It is estimated that there is potential to collect at least \$2,000 in fines and forfeitures from the justice court. This projection is increased annually by 3% to consider future increases in population resulting in increases in pass-through traffic.

MISC. REVENUES

This includes any late fees for fines, fees for copies, and other miscellaneous sundries. This also could include interest earnings in the future. This has been inflated by 3% for increase population and use.

SUMMARY OF REVENUES

The table below details conservative estimates on revenue over the next five years.

Table 6.6: Lake Point Budget - Revenues							
Revenue Projections	2014	2015	2016	2017	2018	2019	
Sales Tax	242,685.63	248,752.78	254,971.59	261,345.88	267,879.53	274,576.52	
Class C Road Funds Gas Tax +1% Increase due to population growth	66,382.26	67,046.08	67,716.54	68,393.71	69,077.64	69,768.42	
Motor Vehicle Revenues	4,047.41	4,047.41	4,047.41	4,047.41	4,047.41	4,047.41	
Municipal Franchise (Energy) Tax**	-	-	-	-	-	-	
Telecommunications Tax**	-	-	-	-	-	-	
State Liquor Fund Allotment	522.12	522.12	522.12	522.12	522.12	522.12	
Charges for Service	-	-	-	-	-	-	
Business License and Permits + Estimated Increase of 2% for new business	4,875.00	4,875.00	4,972.50	5,071.95	5,173.39	5,276.86	
Animal License	-	-	-	-	-	-	
Planning and Zoning Fees	-	-	-	-	-	-	
Fines and Forfeitures + 3%	2,000.00	2,060.00	2,121.80	2,185.45	2,251.02	2,318.55	
Miscellaneous Revenue +3%	1,000.00	1,030.00	1,060.90	1,092.73	1,125.51	1,159.27	
Cash Balance	-	-	-	-	3,185.68	5,972.60	
Total Revenue	321,512.42	328,333.39	335,412.87	342,659.25	353,262.30	363,641.75	
% Increase/Decrease to Revenues		2%	2%	2%	3%	3%	
Difference between Revenues and Expenses	(147,325.94)	(168,642.00)	(169,072.09)	(165,886.41)	(163,099.49)	(157,095.95)	
% Revenue Compared to Expenditures	-31%	-34%	-34%	-33%	-32%	-30%	



CHAPTER 7: FIVE-YEAR TAX PROJECTIONS WITHIN INCORPORATED AREA

Utah Code 10-2-106(4)(a)(vi): a projection of any new taxes per household that may be levied within the incorporated area within five years of incorporation;

Looking at the five year revenue and expenses, it appears that a municipal tax would be necessary. Expenses are outpacing revenues by at least 30% each year. That being said, there are two taxes, a telecommunications and franchise/energy tax, that the City can assess if incorporated that may lessen the burden on the property tax some. However, that amount will not be determined in this analysis as it raises the level of service as discussed above.

Table 7.1: Five-Year Revenue and Expenditure Projections

Projections	2014	2015	2016	2017	2018	2019
Total Expenses	468,838.36	496,975.39	504,484.96	508,545.67	516,361.79	520,737.70
% Increase/Decrease to Expenses		6%	2%	1%	2%	1%
Total Revenue	321,512.42	328,333.39	335,412.87	342,659.25	353,262.30	363,641.75
% Increase/Decrease to Revenues		2%	2%	2%	3%	3%
Difference between Revenues and Expenses	(147,325.94)	(168,642.00)	(169,072.09)	(165,886.41)	(163,099.49)	(157,095.95)
% Revenue Compared to Expenditures	-31%	-34%	-34%	-33%	-32%	-30%

There are currently seven tax areas within the Lake Point area – Areas 6, 25, 26, 27, 31, 40 and 41. Property owners in Lake Point are currently paying taxes as follows in these tax districts:

Table 7.2: Tax Areas - Rates and Tax Revenue in Study Area⁷

		Table 7.2: Tax Areas - Rates and	1 Tax Revenue in Study Area			_	
						Property Tax	
				Total Taxable Value		Rate	Total Tax
Tax Area		Entity	Total Market Value of Area Parcels		in Tax Area	2013/2014	Revenue
6 Lake Point		6 Lake Point	\$ 115,045,220.92	\$ 65,299,810.12	1,429.00		
		Tooele County*				0.00209	\$136,346
	2010	Tooele County School District*				0.00923	\$602,913
	4020	Lakepoint Improvement District				0.00017	\$11,036
	4030	Tooele Valley MOD				0.00040	\$26,120
		North Tooele County Fire Protection Service District				0.00077	\$50,346
_		Lakepoint Cemetery and Park Service Area				0.00038	\$24,749
		Tooele County Municipal Services				0.00086	\$55,831
	0010	Total				0.01390	\$907,341
		Tutai				0.01350	φ507,341
			φ <u>10,700,040,01</u>	φ 0.700.7F0.F0	150.00		
25 Saddleback SSD A		25 Saddleback SSD A	\$ 16,798,249.31	\$ 8,720,752.59	159.00	0.00000	#10.000.00
		Tooele County*				0.00209	\$18,208.93
		Tooele County School District*				0.00923	\$80,518.71
		Lakepoint Improvement District				0.00017	\$1,473.81
	4030	Tooele Valley MOD				0.00040	\$3,488.30
	4090	North Tooele County Fire Protection Service District				0.00077	\$6,723.70
		Lakepoint Cemetery and Park Service Area				0.00038	\$3,305.17
		Tooele County Municipal Services				0.00086	\$7,456.24
	0010	Total				0.01304	\$113.719
						0.01004	Ψ110,/1J
26 Saddleback SSD B		26 Saddleback SSD B	\$ 2,862,475.00	\$ 27,068.46	32.00		
		Tooele County*	\$ 2,802,475.00	φ 27,000.40	32.00	0.00209	\$57
		/					
		Tooele County School District*				0.00923	\$250
		Tooele Valley MOD				0.00040	\$11
		North Tooele County Fire Protection Service District				0.00077	\$21
	6010	Tooele County Municipal Services				0.00086	\$23
		Total				0.01335	\$361
27 Saddleback SSD C		27 Saddleback SSD C	\$ 15,150.00	\$ 500.00	1.00		
	1010	Tooele County*				0.00209	\$1
	2010	Tooele County School District*				0.00923	\$5
	4030	Tooele Valley MOD				0.00040	\$0
		North Tooele County Fire Protection Service District				0.00077	\$0
		Tooele County Municipal Services				0.00086	\$0
	0010	Total				0.00080	\$0 \$7
			φ <u>0.074.010.00</u>	φ <u>4 000 070 40</u>	00.00	0.01555	<u>ئە</u>
31 Lake Point South Improvement District		31 Lake Point South Improvement District	\$ 8,974,318.00	\$ 4,899,672.40	60.00	0.00000	#10.001
		Tooele County*				0.00209	\$10,231
		Tooele County School District*				0.00953	\$46,674
		North Tooele County Fire Protection Service District				0.00077	\$3,778
		Tooele Valley MOD				0.00040	\$1,960
	4100	Lakepoint Cemetery and Park Service Area				0.00038	\$1,857
		Tooele County Municipal Services				0.00086	\$4,189
		Total				0.01402	\$68,689
40 Salt Point Commercial CDA		40 Salt Point Commercial CDA	\$ 2,110,333.17	\$ 1,142,740.91	40.00		. ,
	1010	Tooele County*		, ,,,,,,,,,,,,,,,,,,,,,,,,,,,,,,,,,,,,,	.0.00	0.00209	\$2,386
		Tooele County School District*				0.00923	\$10,551
		Lakepoint Improvement District				0.00923	\$10,331
L			1				
		Tooele Valley MOD				0.00040	\$457
		North Tooele County Fire Protection Service District				0.00077	\$881
	6010	Tooele County Municipal Services				0.00086	\$977
		Total				0.01352	\$15,445
41 Salt Point East		41 Salt Point East	\$ 33,240.00	\$ 626.52	1.00		
		Tooele County*				0.00209	\$1
	2010	Tooele County School District*				0.00923	\$6
		Lakepoint Improvement District				0.00017	\$0
		Tooele Valley MOD				0.00040	\$0 \$0
		North Tooele County Fire Protection Service District				0.00040	\$0
		Tooele County Municipal Services				0.00077	\$0 \$1
		Total	1			0.00086	\$1 \$8
		IVLAI		I		0.01352	<u>\$</u> 8

⁷ Values and taxes paid will not match the taxable value of the Lake Point Boundary as this is based on the boundaries of each taxing area do not perfectly match Lake Point's boundaries. Lake Point's taxable value has been calculated based on a GIS analysis for parcels within the boundaries using the Tooele County Assessor's database.

If incorporation occurs, Lake Point will no longer pay the Municipal Services Tax to Tooele County. It appears necessary for Lake Point to assess a property tax to cover expenses if incorporation were to occur. The net impact on tax payers will be the difference between the Lake Point Tax and the amount currently paid to Tooele County through the Municipal Services Fund tax.

In order to generate \$147,325.94 needed to match expenses in Lake Point, with a taxable value of \$75,098,811, the equalized tax rate in Lake Point would need to be 0.00196. This equalized rate would result in a tax increase of approximately \$121.74 annually for every \$200,000 of primary residential market value (\$110,000 of taxable value). The Lake Point property tax amount (.00196) generates \$215.79 per \$200,000 residential market value; the amount of the Municipal Service tax currently paid, but no longer upon incorporation equals \$94.05, a net difference of \$121.74.

		Current Municipal Services Tax Paid to	
Lake I	Point Municipal Property Tax (New	Tooele County (which is eliminated upon	
	Tax Upon Incorporation)	incorporation)	Net Tax Paid for Incorporation
	Market Value \$200,000	Market Value \$200,000	Market Value \$200,000
\$	215.79	\$ 94.05	\$ 121 74

Table 7.4: Equalization of Tax Rates for Proposed City – Lake Point Property Tax Rate

2014	2015	2016	2017	2018	2019
0.001962	0.002246	0.002251	0.002251	0.002251	0.002251
	14%	0.3%	0%	0%	0%

During the course of the study, the other tax districts were surveyed and the only expected tax increase in the next five years is from North Tooele County Fire District. The North Tooele Fire District has anticipated anywhere from a 3% to 5% increase annually to cover increased expenses. The analysis includes a 5% increase to the budget/tax rate in order to provide the most conservative projections. Using the estimate included in the appendix of the document, the following is the total tax rate for the Districts and the City. The projected tax rates do not account for increases in land value or growth, just as Lake Point is valued today. It should also be noted that Tooele County may increase the General Levy to keep up with inflation. As this increase is uncertain at this time, it is not included in the projections.

Table 7.5: Estimated Tax Rates by Tax District in 2015-2019 Including Lake Point City Tax

Tax Area	2015	2016	2017	2018	2019
6 Lake Point	0.01532	0.01538	0.01542	0.01547	0.01551
25 Saddleback SSD A	0.01532	0.01537	0.01541	0.01546	0.01550
26 Saddleback SSD B	0.01478	0.01482	0.01486	0.01491	0.01496
27 Saddleback SSD C	0.01478	0.01482	0.01486	0.01491	0.01496
31 Lake Point South Improvement District	0.01545	0.01549	0.01554	0.01558	0.01563
40 Salt Point Commercial CDA	0.01495	0.01499	0.01503	0.01508	0.01513
41 Salt Point East	0.01495	0.01499	0.01503	0.01508	0.01513

The impact of the estimated tax rates are detailed in the table below:

⁸ Not including any increase by NTCFD – only considering Lake Point City Tax minus MS Tax paid

Lake Point Incorporation Feasibility Study

Table 7.6: Tax Impacts with Projected Rates

			Increase/												
Tax Area	2015	Impact*	Decrease	2016	Impact*	Decrease	2017	Impact*	Decrease	2018	Impact*	Decrease	2019	Impact*	Decrease
6 Lake Point	0.01532	\$1,685.66	\$157.21	0.01538	\$1,691.67	\$ 6.01	0.01542	\$1,696.34	\$ 4.68	0.01547	\$1,701.25	\$ 4.91	0.01551	\$1,706.41	\$ 5.15
25 Saddleback SSD A	0.01532	\$1,685.66	\$251.26	0.01537	\$1,690.74	\$ 5.08	0.01541	\$1,695.41	\$ 4.68	0.01546	\$1,700.32	\$ 4.91	0.01550	\$1,705.48	\$ 5.15
26 Saddleback SSD B	0.01478	\$1,625.38	\$157.21	0.01482	\$1,630.46	\$ 5.08	0.01486	\$1,635.13	\$ 4.68	0.01491	\$1,640.04	\$ 4.91	0.01496	\$1,645.20	\$ 5.15
27 Saddleback SSD C	0.01478	\$1,625.38	\$157.21	0.01482	\$1,630.46	\$ 5.08	0.01486	\$1,635.13	\$ 4.68	0.01491	\$1,640.04	\$ 4.91	0.01496	\$1,645.20	\$ 5.15
31 Lake Point South Improvement District	0.01545	\$1,699.30	\$157.21	0.01549	\$1,704.38	\$ 5.08	0.01554	\$1,709.05	\$ 4.68	0.01558	\$1,713.96	\$ 4.91	0.01563	\$1,719.12	\$ 5.15
40 Salt Point Commercial CDA	0.01495	\$1,643.97	\$157.21	0.01499	\$1,649.05	\$ 5.08	0.01503	\$1,653.72	\$ 4.68	0.01508	\$1,658.63	\$ 4.91	0.01513	\$1,663.79	\$ 5.15
41 Salt Point East	0.01495	\$1,643.97	\$157.21	0.01499	\$1,649.05	\$ 5.08	0.01503	\$1,653.72	\$ 4.68	0.01508	\$1,658.63	\$ 4.91	0.01513	\$1,663.79	\$ 5.15

CHAPTER 8: FISCAL IMPACTS ON OTHER DISTRICTS OR GOVERNMENTAL ENTITIES PROVIDING SERVICES

Utah Code 10-2-106(4)(a)(vii): the fiscal impact on unincorporated areas, other municipalities, local districts, special service districts, and other governmental entities in the county.

This section discusses the impacts to existing service providers if incorporation should occur. Generally, tax revenues are unchanged as there is no change in service or providers, with the exception of Tooele County. However, some of the impact to Tooele County may be recouped through a contract arrangement where the existing service provider continues to provide services to the area. They may be slightly reduced if the existing provider discontinues these services. This section will discuss the impacts to the County with and without contracts for service.

There are seven tax areas within the Lake Point boundary. Each of these tax areas has slightly different service providers, as follows:

Table 8.1: Servi	ce Providers in Each Tax Area
	Entity
6 Lake Point	27 Saddleback SSD C
Tooele County	Tooele County
Tooele County School District	Tooele County School District
Lake point Improvement District	Tooele Valley MOD
Tooele Valley MOD	North Tooele County Fire Protection Service District
North Tooele County Fire Protection Service District	Tooele County Municipal Services
Lake point Cemetery and Park Service Area	31 Lake Point South Improvement District
Tooele County Municipal Services	Tooele County
25 Saddleback SSD A	Tooele County School District
Tooele County	North Tooele County Fire Protection Service District
Tooele County School District	Tooele Valley MOD
Lake point Improvement District	North Tooele County Fire Protection Service District
Tooele Valley MOD	Lake point Cemetery and Park Service Area
North Tooele County Fire Protection Service District	Tooele County Municipal Services
Lake point Cemetery and Park Service Area	40 Salt Point Commercial CDA
Tooele County Municipal Services	Tooele County
26 Saddleback SSD B	Tooele County School District
Tooele County	Lake point Improvement District
Tooele County School District	Tooele Valley MOD
Tooele Valley MOD	North Tooele County Fire Protection Service District
North Tooele County Fire Protection Service District	Tooele County Municipal Services
Tooele County Municipal Services	41 Salt Point East
	Tooele County
	Tooele County School District
	Lake point Improvement District
	Tooele Valley MOD
	North Tooele County Fire Protection Service District
	Tooele County Municipal Services

Of these various taxing entities, there will be no impacts to any entity but Tooele County because they will experience no change in tax revenues received, or in the level of services which they provide to the Lake Point area. Some of the impact to the County might be mitigated with Contracts for Service. Tooele County will lose revenues because of reduced sales tax going to Tooele County and if incorporation occurs. The County will also lose the Municipal Services Tax generated

from the area but as that tax is in place to recoup the costs of providing County services it can be argued that the County will have reduced costs in proportion to the loss of MSF revenues.

TOOELE COUNTY

Tooele County provides all municipal type services to Lake Point, including roads, snow removal, sheriff's service, etc. In an analysis completed in 2014, Zions Bank Public Finance projected the County Municipal Service (MS) Tax. The analysis anticipated that after the initial tax assessment, that MS tax would not have to be increased if PILT funds were used as recommended. If Lake Point were to not incorporate and remain as part of the County, it would seem likely that the Municipal Services would continue to be provided at the current cost for the next five years. However, the Commissioner's office will see drastic change in 2015 with two new Commissioners being elected into office. It is uncertain the policies that will be administered at that time. Therefore, it is also difficult to predict the County's plan on the General Fund tax levy. It has been discussed that the rate will increase to address inflation, but there are many unknowns at this time. Therefore, it has been assumed that there is no change to the general tax levy.

If Lake Point does incorporate, the Municipal Services component of the County's taxes will be eliminated. The County will need to address changes that come with incorporation. However, the process can take time and the County can plan and adjust accordingly.

Tooele County will receive \$579,916.24 less annually if incorporation occurs and Lake Point does not contract for any services. If the proposed City contracts with the County that amount drops to \$305,040.12. The following table details the reduction per service.

	Impact To Tooele County	
Loss of Revenue - Tooele County	No Contract with County	Contract with County
Municipal Services Tax	(64,209.48)	(64,209.48)
Sales Tax	(242,685.63)	(242,685.63)
Business Licenses	(4,875.00)	(4,845.00)
Building Permits Revenue	(61,439.26)	-
Roads	7,420.14	-
Sheriff's Departments	(220,827.00)	-
Dispatch Fees	6,700.00	6,700.00
Total Impact to County	(579,916.24)	(305,040.12)

Table 8.2: Tax Impacts With and Without Tooele County Service Contract

The County would have several alternatives to consider in addressing the reduction to the budget. Some of the loss comes through the Municipal Services Tax, some small reduction of cost should come to the County if incorporation were to occur. Zions discussed this with the Sheriff's department and County Auditor and tried to identify where potential savings would come. The Sheriff did not expect the budget to change as the department has recently experienced cuts. There is some cost savings on roads, but also a loss of road tax. This is reflected above. To make up for the loss to the county, the options could be, but are not limited to:

- Consideration for a reduction in expenses
- Analyzing the Municipal Services Tax:
 - Use more PILT funding (in 2015 Zions recommended potentially using 25% of PILT, however less was needed to cover expenses).
 - o Potential increase to the Municipal Services Tax
- Analyze the County General Levy
 - o Potential increase to cover loss of revenue
- Increase economic development to reduce impact



CHAPTER 9: IMPACT ON THE RESIDENTS OF LAKE POINT

The Tooele County Assessor's office reports that the average home value in the Lake Point area is approximately \$209,635. The impact on the average residential home is shown below using \$200,000 market value, \$110,000 taxable value as the benchmark.

		Table 9.1: Municipal Tax Impact on the Homeowner							
Residential	2014	2015		2016		2017		2018	2019
Home Value	\$ 200,000	\$ 200,000	\$	200,000	\$	200,000	\$	200,000	\$ 200,000
Lake Point Tax	\$ 215.79	\$ 247.02	\$	247.65	\$	242.98	\$	243.56	\$ 238.85
Less MS Tax	\$ 94.05	\$ 94.05	\$	94.05	\$	94.05	\$	94.05	\$ 94.05
Net Difference	\$ 121.74	\$ 152.97	\$	153.60	\$	148.93	\$	149.51	\$ 144.80

Table 9.2 details the impact on \$100,000 taxable value for secondary residences, commercial property and nonresidential land.

100,000 Taxable Value	2014	2015		2016	2017	2018	2019	
Value	\$ 100,000	\$ 100,000	\$	100,000	\$ 100,000	\$ 100,000	\$	100,000
Lake Point Tax	\$ 196.18	\$ 224.56	\$	225.13	\$ 220.89	\$ 221.42	\$	217.14
Less MS Tax	\$ 85.50	\$ 85.50	\$	85.50	\$ 85.50	\$ 85.50	\$	85.50
Net Difference	\$ 110.68	\$ 139.06	\$	139.63	\$ 135.39	\$ 135.92	\$	131.64

.

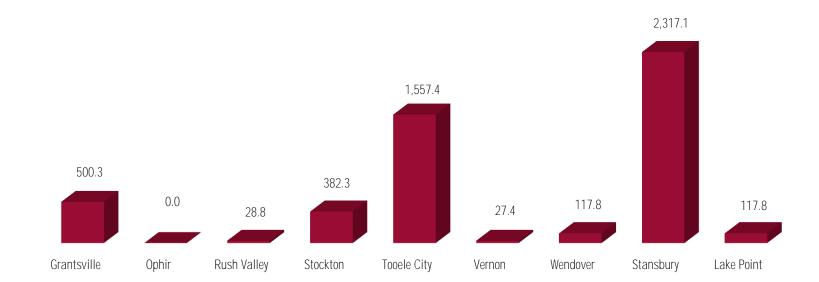
Appendix:

Calculation and Supplemental Information Grantsville Response - Police Service Quote - North Tooele County Fire Service District Tooele County Response - Road Services Tooele County Response - Police Services Tooele County Clerk's Office Tooele County Recorder's Office LPID Beehive Broadband

Population Density of Lake Point and Surrounding Communities

	Grantsville	Ophir	Rush Valley	Stockton	Tooele City	Vernon	Wendover	Stansbury	Lake Point
2014 Estimated Population	9,573	45	528	619	33,401	206	1,066	9,917	1,166
Land Area Square Miles	19.13	0.14	18.34	1.62	21.45	7.53	9.05	4.28	9.90
Estimated Population per Square Mile	500.3	NA	28.8	382.3	1,557.4	27.4	117.8	2,317.1	117.8

Source: 2010 Census, 2012 ACS, GOPB, Zions Bank



Median Household Income of Lake Point and Surrounding Communities

Location	1999	2012	AAGR *	2014 Estimate	2019 Estimate
Dugway CDP	\$49,306	\$57,368	1.17%	\$58,720	\$62,242
Erda CDP	\$62,286	\$79,194	1.86%	\$82,175	\$90,127
Grantsville	\$45,614	\$63,474	2.57%	\$66,784	\$75,834
Ophir	\$50,000	\$106,250	5.97%	\$119,314	\$159,441
Rush Valley	\$46,875	\$56,875	1.50%	\$58,592	\$63,116
Stansbury Park CDP	\$66,295	\$93,333	2.67%	\$98,376	\$112,209
Stockton	\$40,938	\$56,563	2.52%	\$59,447	\$67,319
Tooele City	\$43,862	\$59,513	2.38%	\$62,373	\$70,141
Vernon	\$42,500	\$47,500	0.86%	\$48,320	\$50,432
Wendover	\$31,196	\$29,522	-0.42%	\$29,273	\$28,658
Tooele County	\$45,773	\$61,933	2.35%	\$64,882	\$72,883
Lake Point Estimate **	\$51,224	\$68,200	2.23%	\$71,271	\$79,565

* AAGR = annual average growth rate

 ** The Lake Point Estimate is an average of Erda, Grantsville and Tooele County

1999 Source: Census 2000 Summary File 3

2012 Source: 2012 ACS 5 Year Estimates

The equation used for annual average growth rate is = $[(f/s)^{(1/n)}] - 1$, where: f = final value, s = starting value, n = number of years

The equation used for projected value is $= s^{(1+aagr)^n}$, where s = starting value, aagr = average annual growth rate, n = number of years

2010 Household Size of Lake Point and Surrounding Communities

Location	Population	Households	PPH *
Grantsville	8,893	2,751	3.23
Ophir	38	18	2.11
Rush Valley	447	166	2.69
Stockton	616	216	2.85
Tooele city	31,605	9,959	3.17
Vernon	243	79	3.08
Wendover	1,400	486	2.88
Tooele County	58,218	17,971	3.24
Proposed Stansbury	8,970	2,604	3.44
Proposed Lake Point	1,079	347	3.11

Source: 2010 Census, * PPH = Persons per Household; for the purpose of this study each housing unit is considered a household

Projection of Persons per Household of Tooele County and Lake Point; 1990 to 2020 with Selected Years

	1990	2000	2010	2014	2019	2020	Annual Change from 2010 to 2020				
Tooele County	3.06	3.11	3.22	3.17	3.12	3.11	-0.35%				
Proposed Lake Point	-	-	3.11	3.07	3.01	3.00	-0.35%				
Source: US Census, GOPB, Zions Bank Public Finance											
Note: The numbers past 2010 are estimates based on a	2020 projection by the GOPB										
Projection of Persons per Household of To	poele County and Lake Point; 2010 to 202	0									
	2010	2011	2012	2013	2014	2015	2016	2017	2018	2019	2020
Tooele County	3.22	3.21	3.20	3.19	3.17	3.16	3.15	3.14	3.13	3.12	3.11
Proposed Lake Point	3.11	3.10	3.09	3.08	3.07	3.06	3.04	3.03	3.02	3.01	3.00
•											



Population Projection for Lake Point and Surrounding Communities; 2012 to 2020

Topulation Trojection for Earce	i onne anna o	an sanang	001111101111		02020					
	2012	2013	2014	2015	2016	2017	2018	2019	2020	AAGR
Grantsville	8,931	9,246	9,573	9,911	10,261	10,623	10,998	11,387	11,789	3.53%
Ophir	46	45	45	44	43	43	42	41	41	-1.50%
Rush Valley	553	540	528	515	504	492	480	469	458	-2.32%
Stockton	576	597	619	642	665	690	715	741	768	3.67%
Tooele City	31,496	32,434	33,401	34,396	35,420	36,475	37,562	38,681	39,833	2.98%
Vernon	192	199	206	213	221	229	237	246	255	3.60%
Wendover	1,186	1,124	1,066	1,011	958	908	861	816	774	-5.19%
Incorporated Total	42,980	44,187	45,437	46,732	48,072	49,460	50,896	52,382	53,918	2.87%
Unincorporated Total	15,178	16,025	16,901	17,807	18,746	19,717	20,724	21,767	20,959	4.12%
Tooele County Total	58,158	60,212	62,338	64,539	66,818	69,177	71,620	74,149	74,877	3.21%
Proposed Stansbury	9,383	9,628	9,917	10,278	10,638	10,999	11,360	11,720	12,081	3.21%
Proposed Lake Point	1,129	1,141	1,166	1,231	1,297	1,362	1,428	1,493	1,559	4.12%

Source: 2012 ACS 5 Year Estimates, Utah Governor's Office of Planning and Budget, Tooele County, Stansbury Park Improvement District, Zions Bank

The equation used for annual average growth rate is = $[(f/s)^{(1/n)}] - 1$, where: f = final value, s = starting value, n = number of years

The equation used for projected value is = $s^{(1+aagr)^n}$, where s = starting value, aagr = average annual growth rate, n = number of years

New Residential Building Permits in Lake Point; 2010 to 2013

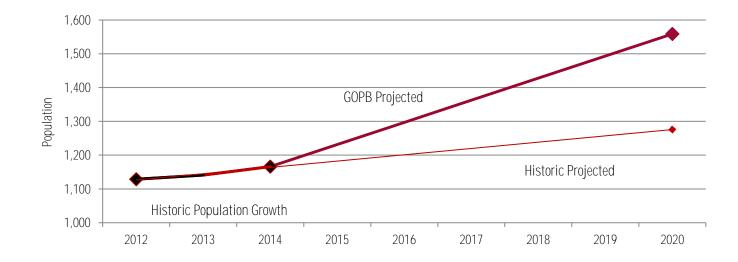
	2010	2011	2012	2013
Permits for New Residential Units in Lake Point	13	3	4	8

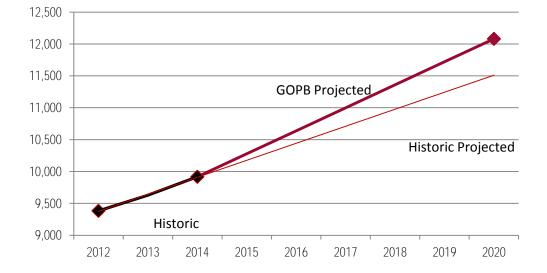
Source: Tooele County

New Residential Water Meter Connections; 2010 to 2013

	2010	2011	2012	2013
New Residential Water Meter (62	58	71	84

Source: Stansbury Park Improvement District





Total Lake Point Parcels	558
Total Tooele County Parcels	27,226

Taxable Value by Land Use Classification in the Proposed Lake Point Boundary

	Land Value	Improvement Value	Total Assessed Value	Total Taxable Value
Ag / Greenbelt	\$26,901,103	\$22,176,591	\$49,077,694	\$14,547,524
Commercial	\$18,137,261	\$11,773,273	\$29,910,534	\$28,943,713
Industrial	\$1,279,458	\$1,266,891	\$2,546,349	\$1,532,700
Other	\$313,029	\$5,367,867	\$5,680,896	\$3,047,977
Public	\$50,430	\$0	\$50,430	\$21,340
Residential	\$26,103,798	\$21,205,020	\$47,308,818	\$27,005,558
Total	\$72,785,079	\$61,789,642	\$134,574,721	\$75,098,811
Tooele County				\$2,751,606,482

Source: Tooele County Assessor's Office, Zions Bank Public Finance

Lake Point Taxable Value per Capita	\$64,404
Tooele County Taxable Value per Capita	\$44,140

Original Parcels with Original E	Boundary			
Lake Point	•			
	Total Assessed Value	Land Value	Improvement Value	Total Taxable Value
Ag / Greenbelt	47,037,682	24,861,091	22,176,591	14,366,002
Commercial	29,910,534	18,137,261	11,773,273	28,943,713
Industrial	2,546,349	1,279,458	1,266,891	1,532,700
Other	5,680,896	313,029	5,367,867	3,047,977
Public	50,430	50,430	0	21,340
Residential	47,308,818	26,103,798	21,205,020	27,005,558
Total	132,534,709	70,745,067	61,789,642	74,917,289

Added Parcels with New Boundary

Lake Point				
	Total Assessed Value	Land Value	Improvement Value	Total Taxable Value
Ag / Greenbelt	2,040,012	2,040,012	0	181,523
Commercial	0	0	0	0
Industrial	0	0	0	0
Other	0	0	0	0
Public	0	0	0	0
Residential	0	0	0	0
Total	2,040,012	2,040,012	0	181,523

Comparable City Expenses Payroll Comps

	Part Time Mayor	
Entity	Year	Payroll Cost
Oakley	2013	4,532.64
Woodland Hills	2013	6,458.88
Francis	2013	1,937.76
East Carbon	2011	5,295.84
Milford	2013	6,639.78
Panguitch	2011	2,558.92
Average:		\$ 4,570.64

Entity	Year	Payroll Cost
Wendover	2011	13,271.70
Panguitch	2011	79,762.62
Marriot-Slaterville	2013	75,234.34
Ephraim	2013	122,819.66
Alta	2013	100,403.87
La Verkin	2013	51,625.45
		73,852.94

	Council Members							
Entity	Year	Number	Payroll Cost					
Oakley (Half Time)	2013	2	1,295.04					
Oakley	2013	2	2,590.08					
Woodland Hills	2013	5	2,583.60					
Francis	2013	4	1,291.80					
East Carbon	2011		2,647.92					
Milford	2013	4	3,983.85					
Panguitch	2011	3	1,900.08					
Panguitch	2011	1	2,398.32					
Average:			2,336.34					

Part Time - Big City Mayor						
Entity	Year	Payroll Cost				
West Valley	2013	52,930.00				
West Jordan	2011	40,262.43				

Full Time - Big City Mayor						
Year	Payroll Cost					
2013	160,329.07					
2013	159,766.17					
	Year 2013					

	Attorney	
Entity	Year	Payroll Cost
Wendover	201	2 9,692.25
Woodland Hills	201	3 1,500.00
East Carbon	201	2 37,517.56
Duchesne	201	3 8,234.00

Part Time - Mayor Middle Sized City						
Entity	Year	Payroll Cost				
South Weber	2013	10,586.28				
Spanish Fork	2013	19,049.27				
Washington City	2013	21,475.74				
Woods Cross	2013	10,650.90				

N	lon Departmenta	
Entity	Year	Payroll Cost
East Carbon	2012	22,532.11
Woodland Hills	2013	6,790.84
Oakley	2013	27,326.06
Ferron	2013	6,549.58
Francis	2013	3,331.81
Moroni	2013	11,947.95
		13,079.73

Comparable City Expenses

	Recorder			Treasurer			Plannin	g		Finance	
Entity	Year	Payroll Cost	Entity	Year	Payroll Cost	Entity	Year	Payroll Cost	Entity	Year	Payroll Cost
Oakley	2013	67,372.52	Oakley	2013	17,364.29	Oakley	2013	42,291.71	Woodland Hills	2013	43,085.00
Wendover	2011	21,045.45	Wendover	2011	22,160.05						
Woodland Hills	2013	23,796.00	Francis	2013	70,012.85						
Francis	2013	10,014.97	East Carbon	2011	69,652.05						
East Carbon	2011	49,282.02	Milford	2013	63,204.27						
Milford	2013	60,654.60	Ferron	2013	10,213.66						
Panguitch	2011	43,160.66	Moroni	2013	21,151.68						
Average:		39,332.32	Average:		39,108.41						

	Audit		Profession	ngineering	g Public Works			
Entity	Year	Payroll Cost	Entity	Year	Payroll Cost	Entity	Year	Payroll Cost
Wendover	2012	635.91	Woodland Hills	2013	2,999.00	Wendover	2011	32,378.33
Woodland Hills	2013	8,150.00	Wendover	2012	282.00	Oakley	2013	60,464.36
Oakley	2013	15,900.00	Ferron	2013	1,573.00	Woodland H	2013	80,166.27
Milford	2013	10,584.72	Francis	2013	13,145.87	Francis	2013	76,342.03
Francis	2013	4,500.00	Panguitch	2011	13,376.00	East Carbon	2011	42,845.91
Duchesne	2013	4,900.00	Francis	2013	20,081.30	Panguitch	2011	53,993.76
Moroni	2013	23,625.00				Average		\$ 57,698.44
Average:		9,756.52	Average		8,576.20			

Business Licenses					
COMMERCIAL	# OF EMPLOYEES	BUSINESS LICENSE FEE - COMMERCIAL	FEE PER EMPLOYEE (\$5 PER)	TOTAL BUSINESS LICENSE REVENUE	
MOORE'S AUTO SHOP/JA TOWING	2	50	10	\$ 60	
S & W TRAILER COURT INC.	0	50	0	ŧ	
OQUIRRH MOTOR INN	15	50	75	\$ 125	
TA OPERATING LLC dba TRAVEL CENTERS OF AMERICA	79	50	395	\$ 445	
BLACK MOUNTAIN MINERALS, LLC	0	50	0	\$ 50	
TAS INC.	0	50	0	\$ 50	
BROKEN ARROW INC	105	50	525	\$ 575	
BROKEN ARROW INC- ARAGONITE RAIL SIDING	0	50	0	\$ 50	
MR TOW	0	50	0		
LAKE POINT KHANANI KORNER	5	50	25		
MCDONALD'S OF LAKE POINT	45	50	225		
JOHNSON QUALITY AIR	10	50	50	\$ 100	
TOP STOP CONVENIENCE STORE C-80	6	50	30		
T'S MYSTIC LEGACY LLC SUBWAY SANDWICH	9	50	45	\$ 95	
SPEEDCO INC. dba SPEEDCO #335	13	50	65		
TDC, LLC	5	50	25		
FACTORY FLOORING DIRECT	4	50	20	\$ 70	
UTAH DEL, INC (dba DEL TACO)	22	50	110	\$ 160	
RITCHIE BROS. AUCTIONEERS (AMERICA) INC.	0	50	0	\$ 50	
BEEHIVE TELEPHONE CO. INC	29	50	145	\$ 195	
PILOT TRAVEL CENTERS LLC dba PILOT TRAVEL CENTER #742	30	50	150	\$ 200	
QK2, INC dba DENNYS #8671	25	50	125		
REDBOX AUTOMATED RETAIL, LLC	0	50	0	÷ ••	
JMP HOTELS, LLC dba COMFORT INN & SUITES	28	50	140		
JAMIE OLSON CHILD CARE	0	50	-	\$ 50	
AMBER TECHNOLOGY LLC	9	50	45		
BEEHIVE BROADBAND, LLC	20	50	100	\$ 150	
AIRE EXPRESSO HEATING & COOLING INC	12	50	60	\$ 110	
WB MANUFACTURING, LLC	8	50	40		
TOTAL	481	1450	2405	\$ 3,855	
COUNT OF BUSINES	SSES			30	

*Source - Tooele County

Business Licenses	
	BUSINESS
RESIDENTIAL	LICENSE FEE - RESIDENTIAL
PROFESSIONAL TECHNICAL SERVICES	\$ 30
KIRK D PEARSON CONSTRUCTION, INC.	\$ 30
STARLA SHEFFIELD	\$ 30
JEFF & SONS LAWN AERATION	\$ 30
ANDERSON RENTALS	\$ 30
DMA DEVELOPERS	\$ 30
LLOYD LABORATORIES	\$ 30
R.D. YATES & SONS	\$ 30
MASTER CLEANERS	\$ 30
C&D ENTERPRISE L.L.C.	\$ 30
D.M. ELECTRIC MOTOR SERVICES	\$ 30
RAMSAY TOOL DESIGN	\$ 30
MARY LYN ROBBINS SECRETARIAL SERVICES	\$ 30
THOMAS ACCOUNTING	\$ 30
CHANCE'UM ON CALL SERVICES	\$ 30
PRIME CUT LAWN AND LANDSCAPE MAINTENANCE	\$ 30
JOSE GARAGE DOORS, LLC	\$ 30
PATCHPLAY	\$ 30
S&A CLEANING SERVICES	\$ 30
THE CREATIVE ARTS STUDIO	\$ 30
PRECISE YARD MAINTENANCE	\$ 30
TATAFU ARTS INC	\$ 30
WICKED FUN HOBBYS	\$ 30
GARRARD DISTRIBUTING	\$ 30
SR ENTERPRISE, LLC	\$ 30
DOUGLAS DAYLILY'S	\$ 30
REPAIR MAINTENANCE SERVICE, INC	\$ 30
GREEN OWL DESIGN AND PHOTOGRAPHY	\$ 30
BLAKE MUSIC STUDIOS/TAVACI, SCHOOL OF PERFORMING ARTS	\$ 30
HARDY LAWN CARE	\$ 30
JOSE YARD SERVICE LLC	\$ 30
EMZ STYLING PETS	\$ 30
THE SIGN SPINNER	\$ 30
SAFE PASSAGE dba PRINFINITIVE	\$ 30
TOTAL	\$ 1,020
COUNT OF BUSINESSES	3
TOTAL BUSINESS LICENSE REVENUE 2014	\$ 4,875

Summary of Exper	nditures - 2014		
Government	Average Expense/Quote	Number of Employees	Total Expense
Part Time Mayor	4,570.64		\$ 4,570.6
Council	2,336.34	4	1 9,345.3
Administrative*	73,852.94		73,852.9
Non Departmental	13,079.73		13,079.7
City Office Rental	30,000.00		30,000.0
Auditor	9,756.52		9,756.5
Attorney	6,000.00		6,000.0
Professional Services	8,576.20		8,576.2
Court	-	-	-
Elections**	1,800.00	-	1,800.0
Business License (Cost to City - license fee still to be incurred by business)	30.00	-	30.0
Roads, Weeds, Snow Plow**	82,800.00		82,800.0
Public Safety (Sheriff Investigation, Patrol and Animal Control)**	220,827.00	-	220,827.0
Parks	-		-
Sanitation - Garbage Collection	-		-
Building Permits and Engineering/Planning and Zoning Services**	-		-
Storm Drain	1,500.00		1,500.0
Water/Sewer	-		-
Dispatch Fees	6,700.00		6,700.0
Total Expenses	461,829.35		468,838.3

*Optional

**Contract with County

Building Permits at cost to County, half hour of time @\$20 per hour, average 3 building permits a year, number will changed based on permits issued

Planning and zoning handled by attorney or city administrator

Projections	2014	2015	2016	2017	2018	2019
Part Time Mayor - City Comp + 1.36% COLA	4,570.64	4,632.80	4,695.80	4,759.67	4,824.40	4,890.01
Council - City Comp + 1.36% COLA	9,345.35	9,472.44	9,601.27	9,731.84	9,864.20	9,998.35
Administrative- City Comp + 1.36% COLA	73,852.94	74,857.34	75,875.40	76,907.31	77,953.24	79,013.41
Non Departmental + 3% Inflation Rate	13,079.73	13,472.12	13,876.28	14,292.57	14,721.35	15,162.99
City Office Rental - Quote	30,000.00	30,000.00	30,000.00	30,000.00	30,000.00	30,000.00
Auditor - City Comp + 3% Inflation Rate	9,756.52	10,049.21	10,350.69	10,661.21	10,981.05	11,310.48
Attorney - Quote for Service	6,000.00	6,000.00	6,000.00	6,000.00	6,000.00	6,000.00
Professional Services - City Comp + 3% Inflation	8,576.20	8,833.48	9,098.49	9,371.44	9,652.58	9,942.16
Court	-	-	-	-	-	-
Elections**	1,800.00		1,800.00		1,800.00	
Business Licenses (Cost to City - license fee still to be incurred by business, plus 1 business)	30.00	30.00	40.00	50.00	60.00	70.00
Roads, Weeds, Snow Plow - Quote	82,800.00	82,800.00	85,284.00	87,842.52	90,477.80	93,192.13
Roads Rehab - Quote (13.8 Miles Divided over 10 Years, inflated at 3%)		27,600.00	28,428.00	29,280.84	30,159.27	31,064.04
Public Safety (Sheriff Investigation, Patrol and Animal Control) - Quote	220,827.00	220,827.00	220,827.00	220,827.00	220,827.00	220,827.00
Parks	-	-	-	-	-	-
Sanitation - Garbage Collection	-					
Building Permits and Engineering/Planning and Zoning Services**	-	-	-	-	-	-
Storm Drain	1,500.00	1,500.00	1,500.00	1,500.00	1,500.00	1,500.00
Dispatch Fees + 3% Inflation for increase in population and calls	6,700.00	6,901.00	7,108.03	7,321.27	7,540.91	7,767.14
Total Expenses	468,838.36	496,975.39	504,484.96	508,545.67	516,361.79	520,737.70
% Increase/Decrease to Expenses		6%	2%	1%	2%	1%
Revenue Projections	2014	2015	2016	2017	2018	2019
Sales Tax	242,685.63	248,752.78	254,971.59	261,345.88	267,879.53	274,576.52
Class C Road Funds Gas Tax +1% Increase due to population growth	66,382.26	67,046.08	67,716.54	68,393.71	69,077.64	69,768.42
Motor Vehicle Revenues	4,047.41	4,047.41	4,047.41	4,047.41	4,047.41	4,047.41
Municipal Franchise (Energy) Tax**	-	-	-	-	-	-
Telecommunications Tax**	-	-	-	-	-	-
State Liquor Fund Allotment	522.12	522.12	522.12	522.12	522.12	522.12
Charges for Service	-	-	-	-	-	-
Business License and Permits + Estimated Increase of 2% for new business	4,875.00	4,875.00	4,972.50	5,071.95	5,173.39	5,276.86
Animal License	-	-	-	-	-	-
Planning and Zoning Fees	-	-	-	-	-	-
Fines and Forfeitures + 3%	2,000.00	2,060.00	2,121.80	2,185.45	2,251.02	2,318.55
Miscellaneous Revenue +3%	1,000.00	1,030.00	1,060.90	1,092.73	1,125.51	1,159.27
Cash Balance	-	-	-	-	3,185.68	5,972.60
Total Revenue	321,512.42	328,333.39	335,412.87	342,659.25	353,262.30	363,641.75
% Increase/Decrease to Revenues		2%	2%	2%	3%	3%
Difference between Revenues and Expenses	(147,325.94)	(168,642.00)	(169,072.09)	(165,886.41)	(163,099.49)	(157,095.95)
	(/ • = • /]					
% Revenue Compared to Expenditures	-31%	-34%	-34%	-33%	-32%	-30%
	``````	<b>-34%</b> 168,642.00	- <b>34%</b> 169,072.09	<b>-33%</b> 169,072.09	- <b>32%</b> 169,072.09	<b>-30%</b> 169,072.09
% Revenue Compared to Expenditures	-31%					

**Utah cities and towns may impose a tax of up to 3.5 percent on the value of telecom service provided within their boundaries. Those entities may pass this tax on to their customers. If this is done, this amount is part of the service sales

### Sales Tax Distribution

POS					Population Distribution						
						Lake Point					
	POS Distribution	Population	Per Capita Sales Tax		Local Sales Tax Distribution (50% of State Total)	Compared to State		Population	Per Capita		
 2013			130.89	2013	· · · ·	0.04%	93,319.44	1 141	81.77		
2013	117,300.17		130.07	2013	207,210,200	0.0170	75,517.11	1,111	01.77		
	Total Sales Tax Per Capita		212.66								
	Total Sales Tax		\$242,685.63								

Lake Point	Taxable Sa	ales	Tax Rate	Sales and Use Tax Revenue
	2010	25,322,395.54	1.00%	253,223.96
	2011	27,896,356.47	1.00%	278,963.56
	2012	26,096,856.03	1.00%	260,968.56
	2013	29,873,238.28	1.00%	298,732.38

*Less State Deductions of 1.7%

Comparison on Taxable Value Per Capita

Taxable Value	2014 Total Taxable Value	Value Per Capita						
Lake Point	\$ 75,098,811.29	\$ 64,403.55						
Grantsville	\$ 364,243,593.00	\$ 38,049.59						
Tooele City	\$ 1,098,817,046.00	\$ 32,898.22						
Wendover City	\$ 54,243,527.00	\$ 50,886.16						
Tooele County	\$ 3,080,280,881.00	\$ 49,412.75						

Liquor Fund Distribution

State Liquor Fund Allotment	Utah Code 32B-2-404
% of local population to State population	25%
% of statewide convictions for alcohol-related offenses	30%
% based on total retail outlets	20%
% to counties for confinement and treatment purposes	25%
2013 Statewide distribution amount*	\$5,308,900
Amt allocated based on local populations	\$1,327,225
Population Ratio (Lake Point to State)	0.000393
Lake Point distribution amount	\$522.12

http://utah.ptfs.com/Data/Library2/publications/dc033960.pdf

Class C Road Fund Distribution

Class C Road Funds			
Road Miles:			
Utah:		Lake Point:	%
Class B&C Road Distribution FY 2013	\$129,267,884		
Percent by population	50%		
Percent by weighted road miles	50%		
Total amount by population - Utah Cities	\$64,633,942		
Amount by weighted road miles	\$64,633,942		
Utah total weighted road miles	110,155	69	0.06%
Utah 2012 population (distributed on prior year			
population)	2,817,222	1,129	0.04%
Distribution per weighted road mile	\$586.75	\$40,485.93	
Distribution per Population	\$22.94	\$25,896.33	
Total		\$66,382.26	

Source: UDOT FY 2013 Annual Report

## Tax Areas and Projections

Tax Area	Taxable Value	Parcels	Market Value
6 Lake Point	\$ 65,299,810.12	1,429	\$ 115,045,220.92
25 Saddleback SSD A	\$ 8,720,752.59	159	\$ 16,798,249.31
26 Saddleback SSD B	\$ 27,068.46	32	\$ 2,862,475.00
27 Saddleback SSD C	\$ 500.00	1	\$ 15,150.00
31 Lake Point South Improvement District	\$ 4,899,672.40	60	\$ 8,974,318.00
40 Salt Point Commercial CDA	\$ 1,142,740.91	40	\$ 2,110,333.17
41 Salt Point East	\$ 626.52	1	\$ 33,240.00

<b>T</b> 1		<b>F</b>	Total Market Value of Area	Total Taxable Value	# of Parcels in	Property Tax Rate	Total Tax
Tax Area		Entity	Parcels	of Area Parcels	Tax Area	2013/2014	Revenue
6 Lake Point		6 Lake Point	\$ 115,045,220.92	\$ 65,299,810.12	1,429.00		+ + 0 + 0 + 1
		Tooele County*				0.00209	\$136,346
		Tooele County School District*				0.00923	\$602,913
		Lakepoint Improvement District				0.00017	\$11,036
		Tooele Valley MOD				0.00040	\$26,120
		North Tooele County Fire Protection Service District				0.00077	\$50,346
		Lakepoint Cemetery and Park Service Area				0.00038	\$24,749
	6010	Tooele County Municipal Services				0.00086	\$55,831
		Total				0.01390	\$907,341
25 Saddleback SSD A		25 Saddleback SSD A	\$ 16,798,249.31	\$ 8,720,752.59	159.00		
	1010	Tooele County*				0.00209	\$18,208.93
	2010	Tooele County School District*				0.00923	\$80,518.71
	4020	Lakepoint Improvement District				0.00017	\$1,473.81
	4030	Tooele Valley MOD				0.00040	\$3,488.30
	4090	North Tooele County Fire Protection Service District				0.00077	\$6,723.70
		Lakepoint Cemetery and Park Service Area				0.00038	\$3,305.17
		Tooele County Municipal Services			1	0.00086	\$7,456.24
	0010	Total				0.01304	\$113,719
						0.01001	
26 Saddleback SSD B		26 Saddleback SSD B	\$ 2,862,475.00	\$ 27,068.46	32.00		
		Tooele County*	* 2,002,11,0100	¢ 27,000110	02100	0.00209	\$57
		Tooele County School District*				0.00923	\$250
		Tooele Valley MOD				0.00040	\$11
		North Tooele County Fire Protection Service District				0.00040	\$21
		Tooele County Municipal Services				0.00077	\$23
		Total				0.00080	\$361
27 Saddleback SSD C		27 Saddleback SSD C	\$ 15,150.00	\$ 500.00	1.00	0.01335	\$JU1
27 Saddleback SSD C		Tooele County*	\$ 15,150.00	\$ 500.00	1.00	0.00209	\$1
						0.00209	<u>ه ا</u> ۲۵
		Tooele County School District*				0.00923	\$0
		Tooele Valley MOD					
		North Tooele County Fire Protection Service District				0.00077	\$0
		Tooele County Municipal Services				0.00086	\$0
		Total	A 0.074.040.00	<b>. . . . . . . . . .</b>	(0.00	0.01335	\$7
3 Lake Point South Improvement District		31 Lake Point South Improvement District	\$ 8,974,318.00	\$ 4,899,672.40	60.00	0.00000	<b>*</b> 40.004
		Tooele County*				0.00209	\$10,231
Lake Point South Improvement District		Tooele County School District*				0.00953	\$46,674
		North Tooele County Fire Protection Service District				0.00077	\$3,778
		Tooele Valley MOD				0.00040	\$1,960
		Lakepoint Cemetery and Park Service Area				0.00038	\$1,857
	6010	Tooele County Municipal Services				0.00086	\$4,189
		Total				0.01402	\$68,689
40 Salt Point Commercial CDA		40 Salt Point Commercial CDA	\$ 2,110,333.17	\$ 1,142,740.91	40.00		
		Tooele County*				0.00209	\$2,386
		Tooele County School District*				0.00923	\$10,551
		Lakepoint Improvement District				0.00017	\$193
		Tooele Valley MOD				0.00040	\$457
	4090	North Tooele County Fire Protection Service District				0.00077	\$881
	6010	Tooele County Municipal Services				0.00086	\$977
		Total				0.01352	\$15,445
41 Salt Point East		41 Salt Point East	\$ 33,240.00	\$ 626.52	1.00		
		Tooele County*				0.00209	\$1
	2010	Tooele County School District*				0.00923	\$6
	4020	Lakepoint Improvement District				0.00017	\$0
		Tooele Valley MOD				0.00040	\$0
		North Tooele County Fire Protection Service District				0.00077	\$0
		Tooele County Municipal Services			1	0.00086	\$1
	9	Total			+	0.01352	\$8

*2014 Rate

Tax Areas and Projections Tax Area		Entity	Tota	l Market Value of Area Parcels		tal Taxable Value of Area Parcels	# of Parcels in Tax Area	Property Tax Rate 2015	Total Tax Revenue
5 Lake Point		6 Lake Point	\$	115,045,220.92	\$	65,299,810.12	1,429.00		
	1010	Tooele County*						0.00209	\$136,34
		Tooele County School District*						0.00923	\$602,91
		Lakepoint Improvement District						0.00017	\$11,03
		Tooele Valley MOD						0.00040	\$26,12
		North Tooele County Fire Protection Service District						0.00081	\$52,86
		Lakepoint Cemetery and Park Service Area						0.00038	\$24,74
	1100	Lake Point City						0.00225	\$146,63
		Total						0.01532	
								0.01002	ψ1,000,00
25 Saddleback SSD A		25 Saddleback SSD A	\$	16,798,249.31	\$	8,720,752.59	159.00		
S Saddleback SSD A	1010	Tooele County*	ψ	10,770,247.31	ψ	0,120,132.37	137.00	0.00209	\$18,208.9
		Tooele County School District*						0.00209	
		Lakepoint Improvement District						0.00923	\$1,473.8
		Tooele Valley MOD						0.00040	
		North Tooele County Fire Protection Service District			<u> </u>			0.00081	\$7,059.8
	4100	Lakepoint Cemetery and Park Service Area						0.00038	
		Lake Point City			<u> </u>			0.00225	
		Total						0.01532	\$133,63
			*	0.0/0./75.00		07.040.44	00.00		
26 Saddleback SSD B		26 Saddleback SSD B	\$	2,862,475.00	\$	27,068.46	32.00		
		Tooele County*						0.00209	\$5
		Tooele County School District*						0.00923	\$25
		Tooele Valley MOD						0.00040	\$1
	4090	North Tooele County Fire Protection Service District						0.00081	\$2
		Lake Point City						0.00225	\$6
		Total						0.01478	\$40
27 Saddleback SSD C		27 Saddleback SSD C	\$	15,150.00	\$	500.00	1.00		
		Tooele County*						0.00209	
	2010	Tooele County School District*						0.00923	\$
	4030	Tooele Valley MOD						0.00040	\$
	4090	North Tooele County Fire Protection Service District						0.00081	\$
		Lake Point City						0.00225	\$
		Total						0.01478	
31 Lake Point South Improvement District		31 Lake Point South Improvement District	\$	8,974,318.00	\$	4,899,672.40	60.00		
		Tooele County*						0.00209	\$10,23
		Tooele County School District*						0.00953	\$46,67
		Tooele Valley MOD						0.00040	\$1,96
		North Tooele County Fire Protection Service District	L					0.00081	\$3,96
		Lakepoint Cemetery and Park Service Area	L					0.00038	\$1,85
		Lake Point City						0.00225	\$11,00
		Total						0.01545	
0 Salt Point Commercial CDA		40 Salt Point Commercial CDA	\$	2,110,333.17	\$	1,142,740.91	40.00	0.01040	<i>\\\\\\\\\\\\\\\\\\\\\\\\\\\\\\\\\\\\\</i>
		Tooele County*	Ψ	2,110,000,17	Ŷ	1,112,710.71	10.00	0.00209	\$2,38
		Tooele County School District*						0.00207	\$10,55
		Lakepoint Improvement District			┢──			0.00923	\$10,55
		Tooele Valley MOD			-			0.00040	\$45
		North Tooele County Fire Protection Service District			-			0.00040	\$92
	4070	Lake Point City			-			0.00081	\$92 \$2,56
		Total			-			0.00225	
1 Colt Doint Fact			¢	22.240.00	¢		1.00	0.01495	\$17,07
11 Salt Point East		41 Salt Point East	\$	33,240.00	\$	626.52	1.00	0.00000	ŕ
		Tooele County*						0.00209	\$
		Tooele County School District*						0.00923	\$
		Lakepoint Improvement District			_			0.00017	\$
		Tooele Valley MOD			<u> </u>			0.00040	\$
	4090	North Tooele County Fire Protection Service District			<u> </u>			0.00081	\$
		Laka Daint City					1	0.00005	

Lake Point City		0.00225	\$1
Total		0.01495	\$9

*2014 Rate

Tax Areas and Projections Tax Area		Entity	Total	Market Value of Area Parcels		I Taxable Value Area Parcels	# of Parcels in Tax Area	Property Tax Rate 2016	Total Tax Revenue
6 Lake Point		6 Lake Point	\$	115,045,220.92	\$	65,299,810.12	1,429.00		
	1010	Tooele County*						0.00209	\$136,346
	2010	Tooele County School District*						0.00923	\$602,913
	4020	Lakepoint Improvement District						0.00018	\$11,587
	4030	Tooele Valley MOD						0.00040	\$26,120
	4090	North Tooele County Fire Protection Service District						0.00085	\$55,507
	4100	Lakepoint Cemetery and Park Service Area						0.00038	\$24,749
		Lake Point City						0.00225	\$147,011
		Total						0.01538	\$1,004,233
25 Saddleback SSD A		25 Saddleback SSD A	\$	16,798,249.31	\$	8,720,752.59	159.00		
		Tooele County*	Ť		Ŧ			0.00209	\$18,208.93
		Tooele County School District*						0.00923	\$80,518.71
		Lakepoint Improvement District						0.00017	\$1,473.81
		Tooele Valley MOD						0.00040	\$3,488.30
		North Tooele County Fire Protection Service District						0.00040	\$7,412.88
		Lakepoint Cemetery and Park Service Area						0.00038	
	4100	Lake Point City						0.00030	\$19,633.28
		Total						0.00225	\$19,035.20 \$134,041
								0.01037	J134,041
26 Saddleback SSD B		26 Saddleback SSD B	\$	2,862,475.00	\$	27,068.46	32.00		
ZO SAUUIEDACK SSD D		Tooele County*	¢	2,002,473.00	¢	27,000.40	32.00	0.00200	\$57
								0.00209	
		Tooele County School District*						0.00923	\$250
		Tooele Valley MOD						0.00040	\$11
	4090	North Tooele County Fire Protection Service District						0.00085	\$23
		Lake Point City						0.00225	\$61
		Total	*		*	500.00	1.00	0.01482	\$401
27 Saddleback SSD C		27 Saddleback SSD C	\$	15,150.00	\$	500.00	1.00		
		Tooele County*						0.00209	
		Tooele County School District*						0.00923	\$5
		Tooele Valley MOD						0.00040	\$0
	4090	North Tooele County Fire Protection Service District						0.00085	\$0
		Lake Point City						0.00225	\$1
		Total						0.01482	\$7
31 Lake Point South Improvement District		31 Lake Point South Improvement District	\$	8,974,318.00	\$	4,899,672.40	60.00		
	1010	Tooele County*						0.00209	\$10,231
	2010	Tooele County School District*						0.00953	\$46,674
	4030	Tooele Valley MOD						0.00040	\$1,960
	4090	North Tooele County Fire Protection Service District						0.00085	\$4,165
		Lakepoint Cemetery and Park Service Area						0.00038	\$1,857
		Lake Point City						0.00225	\$11,031
		Total	1					0.01549	
40 Salt Point Commercial CDA		40 Salt Point Commercial CDA	\$	2,110,333.17	\$	1,142,740.91	40.00		
		Tooele County*						0.00209	\$2,386
		Tooele County School District*			1			0.00923	\$10,551
		Lakepoint Improvement District	t					0.00017	\$193
		Tooele Valley MOD	1		İ			0.00040	\$457
		North Tooele County Fire Protection Service District						0.00085	\$971
		Lake Point City						0.00225	\$2,573
		Total						0.01499	
41 Salt Point East		41 Salt Point East	\$	33,240.00	\$	626.52	1.00	5.01177	φ17,101
		Tooele County*	Ŧ	00,210,00	Ψ	020.02	1.00	0.00209	\$1
		Tooele County School District*	1					0.00207	\$6
		Lakepoint Improvement District						0.00923	\$0
		Tooele Valley MOD						0.00017	\$0 \$0
		North Tooele County Fire Protection Service District						0.00040	\$0 \$1
	4070	North Toolee County File Protection Service District						0.00085	<u>¢ 1</u>

			+ ·
Lake Point City		0.00225	\$1
Total		0.01499	\$9

Tax Areas and Projections Tax Area		Entity	Total	Market Value of Area Parcels		tal Taxable Value of Area Parcels	# of Parcels in Tax Area	Property Tax Rate 2017	Total Tax Revenue
5 Lake Point		6 Lake Point	\$	115,045,220.92	\$	65,299,810.12	1,429.00		
	1010	Tooele County*					· · · ·	0.00209	\$136,34
		Tooele County School District*						0.00923	\$602,91
		Lakepoint Improvement District						0.00018	\$11,58
		Tooele Valley MOD						0.00040	\$26,12
		North Tooele County Fire Protection Service District						0.00089	\$58,28
		Lakepoint Cemetery and Park Service Area						0.00038	\$24,74
	1100	Lake Point City						0.00225	\$147,01
		Total						0.01542	
								0.01042	φ1,007,00
25 Saddleback SSD A		25 Saddleback SSD A	\$	16,798,249.31	\$	8,720,752.59	159.00		
23 Saudieback 350 A	1010	Tooele County*	φ	10,790,249.31	φ	0,120,132.39	107.00	0.00209	\$18,208.9
		5						0.00209	
		Tooele County School District*							
		Lakepoint Improvement District						0.00017	\$1,473.8
		Tooele Valley MOD	ļ					0.00040	\$3,488.3
		North Tooele County Fire Protection Service District			<u> </u>			0.00089	\$7,783.5
	4100	Lakepoint Cemetery and Park Service Area						0.00038	
		Lake Point City						0.00225	\$19,633.2
		Total						0.01541	\$134,41
26 Saddleback SSD B		26 Saddleback SSD B	\$	2,862,475.00	\$	27,068.46	32.00		
		Tooele County*						0.00209	\$5
	2010	Tooele County School District*						0.00923	\$25
	4030	Tooele Valley MOD						0.00040	\$1
	4090	North Tooele County Fire Protection Service District						0.00089	\$2
		Lake Point City						0.00225	\$6
		Total						0.01486	\$40
27 Saddleback SSD C		27 Saddleback SSD C	\$	15,150.00	\$	500.00	1.00		
	1010	Tooele County*						0.00209	\$
		Tooele County School District*						0.00923	\$
		Tooele Valley MOD						0.00040	\$
		North Tooele County Fire Protection Service District						0.00089	\$
		Lake Point City						0.00225	\$
		Total						0.01486	
31 Lake Point South Improvement District		31 Lake Point South Improvement District	\$	8,974,318.00	\$	4,899,672.40	60.00	0.01100	Ψ
T Eaker office South improvement District		Tooele County*	Ŷ	0,774,510.00	Ψ	4,077,072.40	00.00	0.00209	\$10,23
		Tooele County School District*						0.00207	\$46,67
		Tooele Valley MOD						0.00933	\$40,07
		North Tooele County Fire Protection Service District			├──			0.00040	\$1,90 \$4,37
		Lakepoint Cemetery and Park Service Area						0.00089	\$4,37 \$1,85
	4100								
		Lake Point City						0.00225	\$11,03
10 Colt Dolot Commencial ODA		Total	¢	0 110 000 47	¢	1 1 40 7 40 01	40.00	0.01554	\$76,12
O Salt Point Commercial CDA		40 Salt Point Commercial CDA	\$	2,110,333.17	\$	1,142,740.91	40.00	0.00000	A
		Tooele County*			<u> </u>			0.00209	\$2,38
		Tooele County School District*			<u> </u>			0.00923	\$10,55
		Lakepoint Improvement District						0.00017	\$19
		Tooele Valley MOD						0.00040	\$45
	4090	North Tooele County Fire Protection Service District						0.00089	\$1,02
		Lake Point City						0.00225	\$2,57
		Total						0.01503	\$17,18
11 Salt Point East		41 Salt Point East	\$	33,240.00	\$	626.52	1.00		
	1010	Tooele County*						0.00209	\$
	2010	Tooele County School District*						0.00923	\$
	4020	Lakepoint Improvement District						0.00017	\$
		Tooele Valley MOD			1			0.00040	\$
		North Tooele County Fire Protection Service District			İ			0.00089	\$
		Laka Daint City			1		1	0.00000	d

Lake Poir	City		0.00225	\$1
Total			0.01503	\$9

Tax Areas and Projections Tax Area		Entity	Total	l Market Value of Area Parcels		tal Taxable Value of Area Parcels	# of Parcels in Tax Area	Property Tax Rate 2018	Total Tax Revenue
5 Lake Point		6 Lake Point	\$	115,045,220.92	\$	65,299,810.12	1,429.00		
	1010	Tooele County*						0.00209	\$136,34
		Tooele County School District*						0.00923	\$602,91
		Lakepoint Improvement District						0.00018	\$11,58
		Tooele Valley MOD						0.00040	\$26,12
		North Tooele County Fire Protection Service District						0.00094	\$61,19
		Lakepoint Cemetery and Park Service Area						0.00038	\$24,74
	1100	Lake Point City						0.00225	\$147,01
		Total						0.01547	
								0.01547	Ψ1,007,72
25 Saddleback SSD A		25 Saddleback SSD A	\$	16,798,249.31	\$	8,720,752.59	159.00		
23 SAUUEDALK SSD A	1010	Tooele County*	¢	10,790,249.31	₽	0,120,152.59	109.00	0.00209	\$18,208.9
		5						0.00209	
		Tooele County School District*							
		Lakepoint Improvement District						0.00017	\$1,473.8
		Tooele Valley MOD						0.00040	\$3,488.3
		North Tooele County Fire Protection Service District			<u> </u>			0.00094	\$8,172.7
	4100	Lakepoint Cemetery and Park Service Area						0.00038	
		Lake Point City						0.00225	\$19,633.2
		Total						0.01546	\$134,80
26 Saddleback SSD B		26 Saddleback SSD B	\$	2,862,475.00	\$	27,068.46	32.00		
		Tooele County*						0.00209	\$5
	2010	Tooele County School District*						0.00923	\$25
	4030	Tooele Valley MOD						0.00040	\$1
	4090	North Tooele County Fire Protection Service District						0.00094	\$2
		Lake Point City						0.00225	\$6
		Total						0.01491	\$40
27 Saddleback SSD C		27 Saddleback SSD C	\$	15,150.00	\$	500.00	1.00		
	1010	Tooele County*						0.00209	\$
		Tooele County School District*						0.00923	\$
		Tooele Valley MOD						0.00040	\$
		North Tooele County Fire Protection Service District						0.00094	\$
		Lake Point City						0.00225	\$
		Total						0.01491	\$
31 Lake Point South Improvement District		31 Lake Point South Improvement District	\$	8,974,318.00	\$	4,899,672.40	60.00	0.01171	Ψ
The Lake Form South Improvement District		Tooele County*	Ψ	0,774,010.00	Ψ	7,077,072.40	00.00	0.00209	\$10,23
		Tooele County School District*						0.00207	\$46,67
		Tooele Valley MOD						0.00933	\$40,07
		North Tooele County Fire Protection Service District						0.00040	
		Lakepoint Cemetery and Park Service Area						0.00094	\$4,59 \$1,85
	4100								
		Lake Point City						0.00225	\$11,03 \$74,24
10 Colt Delat Comment LLODA		Total	¢	0.440.000.47	<b></b>	1 1 40 7 40 04	10.00	0.01558	\$76,34
O Salt Point Commercial CDA		40 Salt Point Commercial CDA	\$	2,110,333.17	\$	1,142,740.91	40.00	0.00000	A
		Tooele County*			<u> </u>			0.00209	\$2,38
		Tooele County School District*						0.00923	\$10,55
		Lakepoint Improvement District						0.00017	\$19
		Tooele Valley MOD						0.00040	\$45
	4090	North Tooele County Fire Protection Service District						0.00094	\$1,07
		Lake Point City						0.00225	\$2,57
		Total						0.01508	\$17,23
11 Salt Point East		41 Salt Point East	\$	33,240.00	\$	626.52	1.00		
	1010	Tooele County*						0.00209	\$
		Tooele County School District*			Ī			0.00923	\$
		Lakepoint Improvement District			İ			0.00017	\$
		Tooele Valley MOD						0.00040	\$
		North Tooele County Fire Protection Service District						0.00094	\$
	.070	Lake Deint City			1		<del> </del>	0.00071	Ψ *

Lake Point Cit			0.00225	\$1
Total			0.01508	\$9

Tax Areas and Projections Tax Area		Entity	Total	Market Value of Area Parcels		tal Taxable Value of Area Parcels	# of Parcels in Tax Area	Property Tax Rate 2019	Total Tax Revenue
5 Lake Point		6 Lake Point	\$	115,045,220.92	\$	65,299,810.12	1,429.00		
	1010	Tooele County*						0.00209	\$136,34
		Tooele County School District*						0.00923	\$602,91
		Lakepoint Improvement District						0.00018	\$11,58
		Tooele Valley MOD						0.00040	\$26,12
		North Tooele County Fire Protection Service District						0.00098	\$64,25
		Lakepoint Cemetery and Park Service Area						0.00038	\$24,74
	1100	Lake Point City						0.00225	\$147,01
		Total						0.01551	
								0.01001	ψ1,012,70
25 Saddleback SSD A		25 Saddleback SSD A	\$	16,798,249.31	\$	8,720,752.59	159.00		
S Saddleback SSD A	1010	Tooele County*	ψ	10,770,247.31	ψ	0,120,132.37	137.00	0.00209	\$18,208.9
		Tooele County School District*						0.00203	
		Lakepoint Improvement District						0.00923	\$1,473.8
					-				
		Tooele Valley MOD			┣──			0.00040	\$3,488.3
		North Tooele County Fire Protection Service District						0.00098	\$8,581.3
	4100	Lakepoint Cemetery and Park Service Area						0.00038	
		Lake Point City						0.00225	
		Total						0.01550	\$135,21
			<b>.</b>	0.0/0.475.00	<b>•</b>	07.0/0.1/	00.00		
26 Saddleback SSD B		26 Saddleback SSD B	\$	2,862,475.00	\$	27,068.46	32.00		
		Tooele County*						0.00209	\$5
		Tooele County School District*						0.00923	\$25
		Tooele Valley MOD						0.00040	\$1
	4090	North Tooele County Fire Protection Service District						0.00098	\$2
		Lake Point City						0.00225	\$6
		Total						0.01496	\$40
27 Saddleback SSD C		27 Saddleback SSD C	\$	15,150.00	\$	500.00	1.00		
		Tooele County*						0.00209	
	2010	Tooele County School District*						0.00923	\$
	4030	Tooele Valley MOD						0.00040	\$
	4090	North Tooele County Fire Protection Service District						0.00098	\$
		Lake Point City						0.00225	\$
		Total						0.01496	
31 Lake Point South Improvement District		31 Lake Point South Improvement District	\$	8,974,318.00	\$	4,899,672.40	60.00		
		Tooele County*						0.00209	\$10,23
		Tooele County School District*						0.00953	\$46,67
		Tooele Valley MOD						0.00040	\$1,96
		North Tooele County Fire Protection Service District						0.00098	\$4,82
		Lakepoint Cemetery and Park Service Area						0.00038	\$1,85
		Lake Point City						0.00225	\$11,03
		Total						0.01563	\$76,57
0 Salt Point Commercial CDA		40 Salt Point Commercial CDA	\$	2,110,333.17	\$	1,142,740.91	40.00		<i></i> ,,,,,,,,,,,,,,,,,,,,,,,,,,,,,,,,,,,
		Tooele County*	Ŷ	2,110,000,17	Ψ	1,112,710.71	10.00	0.00209	\$2,38
		Tooele County School District*			-			0.00923	\$10,55
		Lakepoint Improvement District						0.00017	\$19
		Tooele Valley MOD						0.00040	\$45
		North Tooele County Fire Protection Service District			-			0.00040	\$1,12
	<del>1</del> 070	Lake Point City			-			0.00098	\$1,12
		Total			-			0.00223	^{42,57} <b>\$17,28</b>
1 Salt Point East		41 Salt Point East	\$	33,240.00	\$	626.52	1.00	0.01013	φ1/,28
FI SAILFUIIILLASL		Tooele County*	φ	53,240.00	¢	020.32	1.00	0.00209	\$
								0.00209	<u> </u>
		Tooele County School District*			┣──				
		Lakepoint Improvement District			<u> </u>			0.00017	\$
		Tooele Valley MOD						0.00040	\$
	4090	North Tooele County Fire Protection Service District			<u> </u>			0.00098	\$
		L OKO LOUDT (City)	-					<ul> <li>0.00000E</li> </ul>	

Lake Point City	*		0.00225	\$1
Total			0.0151	\$9

### Tax Area and Projections - Summary and Impact to Home

Tax Area	2015	2016	2017	2018	2019
6 Lake Point	0.01532	0.01538	0.01542	0.01547	0.01551
25 Saddleback SSD A	0.01532	0.01537	0.01541	0.01546	0.01550
26 Saddleback SSD B	0.01478	0.01482	0.01486	0.01491	0.01496
27 Saddleback SSD C	0.01478	0.01482	0.01486	0.01491	0.01496
31 Lake Point South Improvement District	0.01545	0.01549	0.01554	0.01558	0.01563
40 Salt Point Commercial CDA	0.01495	0.01499	0.01503	0.01508	0.01513
41 Salt Point East	0.01495	0.01499	0.01503	0.01508	0.01513

			Increase/			Increase/			Increase/			Increase/			Increase
Tax Area	2015	Impact*	Decrease	2016	Impact*	Decrease	2017	Impact*	Decrease	2018	Impact*	Decrease	2019	Impact*	Decrease
6 Lake Point	0.01532	\$ 1,685.66	\$ 157.21	0.01538	\$ 1,691.67	\$ 6.01	0.01542	\$ 1,696.34	\$ 4.68	0.01547	\$ 1,701.25	\$ 4.91	0.01551	\$ 1,706.41	\$ 5.15
25 Saddleback SSD A	0.01532	\$ 1,685.66	\$ 251.26	0.01537	\$ 1,690.74	\$ 5.08	0.01541	\$ 1,695.41	\$ 4.68	0.01546	\$1,700.32	\$ 4.91	0.01550	\$ 1,705.48	\$ 5.15
26 Saddleback SSD B	0.01478	\$ 1,625.38	\$ 157.21	0.01482	\$ 1,630.46	\$ 5.08	0.01486	\$ 1,635.13	\$ 4.68	0.01491	\$ 1,640.04	\$ 4.91	0.01496	\$ 1,645.20	\$ 5.15
27 Saddleback SSD C	0.01478	\$ 1,625.38	\$ 157.21	0.01482	\$ 1,630.46	\$ 5.08	0.01486	\$ 1,635.13	\$ 4.68	0.01491	\$ 1,640.04	\$ 4.91	0.01496	\$ 1,645.20	\$ 5.15
31 Lake Point South Improvement District	0.01545	\$ 1,699.30	\$ 157.21	0.01549	\$ 1,704.38	\$ 5.08	0.01554	\$ 1,709.05	\$ 4.68	0.01558	\$ 1,713.96	\$ 4.91	0.01563	\$ 1,719.12	\$ 5.15
40 Salt Point Commercial CDA	0.01495	\$ 1,643.97	\$ 157.21	0.01499	\$ 1,649.05	\$ 5.08	0.01503	\$ 1,653.72	\$ 4.68	0.01508	\$ 1,658.63	\$ 4.91	0.01513	\$ 1,663.79	\$ 5.15
41 Salt Point East	0.01495	\$ 1,643.97	\$ 157.21	0.01499	\$ 1,649.05	\$ 5.08	0.01503	\$ 1,653.72	\$ 4.68	0.01508	\$ 1,658.63	\$ 4.91	0.01513	\$ 1,663.79	\$ 5.15

*\$200,000 Taxable Value Home

### Impact To Tooele County

	Impact To Tooele County	
Loss of Revenue - Tooele County	No Contract with County	Contract with County
Municipal Services Tax	(64,209.48)	(64,209.48)
Sales Tax	(242,685.63)	(242,685.63)
Business Licenses	(4,875.00)	(4,845.00)
Building Permits Revenue	(61,439.26)	-
Roads	7,420.14	-
Sheriff's Departments	(220,827.00)	-
Dispatch Fees	6,700.00	6,700.00
Total Impact to County	(579,916.24)	(305,040.12)



# **GRANTSVILLE CITY POLICE DEPARTMENT**

## LAKE POINT PROPOSAL

08/25/14

I appreciate the opportunity to propose a law enforcement services bid to the future Lake Point City, Utah. It's an exciting time when looking at growth and positive change when exploring the incorporation of an area.

I have been involved with contracted police services before. When a smaller city is looking for law enforcement services it makes financial sense to contract this with another agency. In most cases you can initially increase the level of service to the citizens at a similar cost, as well as look at possible future benefits. As a small city with a contracted police service you can look to future ownership and tailor the level of ownership along with maintaining police coverage. With this you are able to eventually, on a time table of your choice, add equipment and personnel periodically until you reach a point to assume full ownership of a police department. There are many pros to this choice, one of which is you are able to increase as fast or as slow as needed depending on current growth factors, citizen and city requests, or as needed for call loads. Growing a police department in this manner allows for costs to be deferred over years instead of looking at taking a huge financial bite at one time.

Please review the attached information regarding maintaining the current level of service. Some of the information is estimated and will depend on the city's decision on services, and if the city would want any additional services not listed. As mentioned above, optional and additional services could be added at later dates as and when needed.

Again, I'd like to thank you again for this opportunity. Please feel free to contact me with any questions you may have, or if you would like additional information or options presented.

Sincerely,

Chief Kevin Turner

Grantsville City Police Department 429 E. Main St. Grantsville, Utah, 84029

Tel: (435)884-6881 Fax: (435)884-4611 Email: <u>KTurner@grantsvilleut.gov</u>



# **GRANTSVILLE CITY POLICE DEPARTMENT**

The following are the approximate annual costs for providing law enforcement services to Lake Point City. Actual costs, and possible additional costs, may incur depending on actual figures presented following the feasibility study. The following represents maintaining the current level of service provided.

Personnel, benefits, retirement, insurance, vehicles, fuel, and equipment.	\$183,000.00
Animal control services and shelter fees.	\$ 5,000.00
Dispatch fees (based on current numbers and costs, not including traffic stops).	\$ 8,000.00
Utah Communications Authority fees (previously UCAN).	\$ 1,200.00
Total estimated costs based on current services.	\$197,200.00

Grantsville City Police Department 429 E. Main St. Grantsville, Utah, 84029

Tel: (435)884-6881 Fax: (435)884-4611 Email: <u>KTurner@grantsvilleut.gov</u>



North Tooele Fire District 179 Country Club Stansbury Park, UT 84074 (435) 882-6730 office (435) 882-8778 fax admin@ntcfd.com

Tenille Tingey Zion's Bank Public Finance One South Main Street Salt Lake City, UT 84133-1109

August 15, 2014

Dear Ms. Tingey,

Over the next five years, North Tooele Fire District (NTFD) intends to request a small incremental increase of 3%-5% in the tax rate. The purpose of these increases are to maintain aging equipment and buildings, maintain staff wages with COLA increases, purchase a new fire engine for Lake Point, build a new fire station in East Erda, and begin the expansion of the Lake Point fire station. A detail of the projected increases is listed in the table below. These calculations are estimates only at this time and are not guaranteed.

Year	Budget w/out	Budget with	Budget with	Budget with
	increase**	3% increase	4% increase	5% increase
2014	\$808,505			
2015	\$808,505	\$832,760	\$840,845	\$848,930
2016	\$808,505	\$857,742	\$874,478	\$891,376
2017	\$808,505	\$883,474	\$909,457	\$935,944
2018	\$808,505	\$909,978	\$945,835	\$982,741
2019	\$808,505	\$937,277	\$983,668	\$1,031,878

**This is based on the 2014 certified tax rate. The actual budget could change based on the new certified tax rate for each individual year.

Calculations for possible rent scenarios for office space in the Lake Point fire station have been made. Estimates range from 225-400 square feet of space. Current commercial office space is renting in the range of \$9-\$11 per square foot. NTFD will include two permanent offices, space in the day room for two temporary offices, and use of the kitchen and restroom facilities in these estimates. Staff has a good historical knowledge of the fire district's current power, gas, and water usage in the building and the new city would be expected to pay the increase in these utilities. Phone, internet, and cable TV are currently not installed at this station. New installation and monthly payments would be the responsibility of the new city. In an effort to help the community get started NTFD would propose a monthly rent of \$2500.00 plus utilities. This rate will be negotiable depending on the amount of space desired. Normally, if \$10 per square foot rate was used, the rent would be upwards of \$4000.00. This agreement would be based on the understanding that this would be a temporary and not a long term agreement. Any modifications to the building would require prior agreement and approval. This lease agreement would need to be approved by the NTFD Administrative Control Board prior to any formal agreement or action taking place.

At this time, NTFD is also open to preparing the land behind the Lake Point fire station for placement of a temporary structure by the city. However, more time will be needed to calculate estimates on this option. Sewer connections, etc. would be fairly expensive however; use of the fire station restroom facilities could be negotiated.

Please let me know if you need any further information or clarification.

Sincerely,

Fire Chief North Tooele Fire District



P. Rodney Thompson Director

July 30, 2014

**Tenille Tingey** 

Zions Bank Public Finance | Municipal Consulting Group

One South Main Street, Salt Lake City UT 84133

Office: 801-844-8368

RE: Lakepoint, Utah Incorporation Road Costs

Tenille,

There are approximately 14 center line miles of "B" class roads within the proposed Lakepoint City incorporation boundaries that would become "C" class roads following the incorporation of the City. These roads are shown on the attached map. Currently the Tooele County Road Department provides all routine maintenance of the subject roads within the study area. The County provides all snow removal during the winter months on an "as needed" basis depending on storms. The County maintains all regulatory, warning, and address signs located on these roads. This includes replacing aging and damaged signs, and ensuring compliance with the MUTCD. At least annually the County performs weed control along the shoulders of the County roads. This is accomplished either by spraying or mowing. The County provides pavement maintenance "as needed" in the form of pothole repair and patching. The County also maintains any pavement markings on the roads. The County also provides pavement rehabilitation in the form of a chip seal approximately once every ten years. Ideally this would happen at about the seven year mark, but current budget constraints do not allow that frequency. Most of the roads within the study area are roads with prescriptive rights-of-way, meaning the County does not own the underlying ground, but the roads are considered public due to many years of public use. The right-of-way widths are determined by the fence lines, traveled way, and a reasonable shoulder. In areas where development has occurred, the County has acquired dedicated rights-of-way, typically at a width of 60 feet with a pavement width of 24 feet. Most of the roads within the study area are in fair to good condition. None of the roads in the area appear to be failing.

If Lakepoint was incorporated in 2013 they would have received \$64,674 in "C" fuel tax money from the State of Utah based on the population of 1047 people and the paved road centerline mileage of 13.8 miles. This is approximately \$4687 per mile of paved roads. In the unincorporated Tooele County that amount was \$3359 per mile in 2013. With the Municipal Service Fee that number will increase by \$1989 per mile in 2015 and \$2209 in 2016 totaling \$5348 and increasing in 2016 to \$5568 per mile within the unincorporated county.

The Tooele County Road Department proposes to continue to perform the same level of routine road maintenance as is currently being done for the annual cost of \$6000 per centerline mile of road. This would include snow removal, sign maintenance, weed mowing or spraying, pothole repair and patching, and striping (if applicable). The cost for rehabilitation (chip seal, etc.), asphalt overlays, or reconstruction would not be included in the annual cost above but would be calculated on a project specific basis. The chip seal costs at the level the County provides currently would be approximately \$20,000 per centerline mile every seven to ten years.

This letter is simply an estimate of proposed costs of services and a more detailed study and agreement would need to be completed prior to the County assuming any responsibility for maintenance of the roads within the boundaries of Lakepoint City, should it incorporate.

If you have any questions, feel free to contact me

Sincerely,

P. Rodney Thompson Director

Note: This has been updated since the original estimated quote was provided to Zions Bank. The quote is less than what was used, and therefore the estimate used in 2014 was conservative. The 2015 Budget was presented after the study was presented to the Commission, the 2015 quote is not reflected in the study.

-----Original Message-----From: FPark@co.tooele.ut.us [mailto:FPark@co.tooele.ut.us] Sent: Wednesday, October 01, 2014 2:04 PM To: Tenille Tingey Subject: RE: Lake Point

Ms. Tingey:

Here is the information you requested regarding the Tooele County Sheriffs Office providing law enforcement, animal control and dispatch services to Lakepoint. I will submit two totals to show the increases, and in some cases decreases, associated with our annual budget process. I believe the information you received earlier was based on the 2014 budget and the calls for service numbers which showed Lakepoint having .069% of our calls for service. The dispatch billing is comprised of a formula which takes into consideration the population and a three year average of calls for service.

2014 Budget:	Law Enforceme	ent	\$2,885,914.00	Animal Control
\$75,276.00	Dispatch	\$885 <i>,</i> 03	5.00	

 At .069%
 Law Enforcement
 \$199,128.00
 Animal Control

 \$5,194.00
 Dispatch
 \$6,700.00

Lakepoint total based on 2014 budget: \$211,022.

2015 Budget:	Law Enforcement		\$3,024,092.00	Animal Control
\$74,086.00	Dispatch	\$1,041,	390.00	
At .069%	Law Enforcemer	t	\$208,662.00	Animal Control
\$5,112.00	Dispatch	\$7,8	83.00	

Lakepoint total based on 2015 budget: \$233,451.00

The increase in the Dispatch budget was due to adding two more full time employees to that division. It is hard to guess what the exact amount we would bill for these services but I'm confident the estimates I have provided would be slightly higher than the actual amount.

Any questions please do not hesitate to contact me.

Sheriff Frank J. Park Tooele County

## **TOOELE COUNTY CLERK** TOOELE COUNTY COURTHOUSE

MARILYN K. GILLETTE Tooele County Clerk 47 South Main Street, Suite #318 Tooele, Utah 84074-2194 (435)843-3140/Fax (435)882-7317 www.co.Tooele.ut.us/Clerk.htm **DEBBIE SMART** *Chief Deputy Clerk* 

July 23, 2014

Zions Bank Public Finance Attn: Tenille Tingey

Dear Tenille:

Previously sent to you in email form was a list of commercial and residential businesses in Lake Point that the Tooele County Clerk's Office administers. There are a total of 29 commercial businesses and 34 residential businesses in the Lake Point proposed incorporation area.

It takes approximately 30 minutes to complete the renewal of a business license. Including the handling, employee time, supplies and postage the cost would be \$10 per license, in addition to the cost of the license itself, as well as the charge per employee. The cost for a commercial business license in Tooele County is \$50 and a residential license is \$30, plus the per employee charge.

The cost of Lake Point elections the past few years has been low because they had just enough people file to fill the offices that were open. When this is the case, an election is not held, the candidates are just put into the offices. The cost for this type of "election" in 2013 was \$240.93. If they were to hold a full election, the cost would be about \$1,800 per election.

Let me know if there's anything else I can help with.

Sincerely,

Marilyn K.

Gillette

Marilyn K. Gillette Tooele County Clerk





To: Zions Bank Public Finance | Municipal Consulting Group Attn: Tenille Tingey One South Main, 3rd Floor Salt Lake City, UT 84133

Date: July 30, 2014

Subject: Lake Point Incorporation Feasibility Study Quote for Services

Here are the quotes you requested regarding Building Inspections and Engineering/Planning Support.

#### **Building Inspections:**

We have provided two levels of service to municipalities in the past. The first level is complete service which includes full processing of permits and record keeping and archival. The cost of this has been and will be equal to the full cost of the permit. This does not include impact fees.

The second level has been for providing inspection only services. The fees the county would charge are as follows:

\$50.00 per Footing Inspection, Foundation Inspection, Underground Rough Plumbing, Concrete Slab of Under-Floor Inspection, Sewer Lateral & Water Lateral Inspection, Insulation Inspection, Drywall Inspection, Weather Barrier Inspection.

\$100.00 per Framing (4-Way) Inspection and Final Inspection.

All inspections may include one re-inspection if discrepancies are found.

A third level of service that may be required would be a "Plans Review" level. This is included in the fees of the first level, however, as the municipality progresses in the level of service it can provide on its own, this could be an option. As part of the permit fee, there is a plans review portion. The fee would be equal to that portion which is typically 65% of the permit fee.

#### **Engineering/Planning & Zoning Services:**

Engineering/Planning & Zoning Services would be 100% of the Application Fee Tooele County charges. I have attached a schedule of the types of application fees associated with them.

Where the extra cost would come into consideration, would be staff support for your Planning Commission and Council Meetings. I recently completed an analysis regarding costs associated with supporting Erda, Pine Canyon, and Tooele County planning commissions. Based upon my analysis, I offer the following proposal:

Successful Planning Commission Meeting – meeting is held and quorum is in attendance. Includes staff support of 2-3 members; agenda preparation; proper posting of notices; venue setup with computer

and projector; planning commission information packet gathering, assembly, delivery to members; minute taking and preparation; up to a 3 hour meeting......\$600.00

Non-Quorum Meeting – meeting is held and/or prepared for, however, a quorum is not in attendance and meeting has not been canceled by notice.....\$450.00

Cancelled Meeting – meeting that was scheduled but cancelled through public notice......\$100.00

Any meeting going longer than three hours will be billed at \$150.00 per hour in 15 minute increments. All meetings will be assumed to start at the time noticed and end at the point of adjournment.

Any City Council meeting or other meetings requiring staff attendance or support, will be billed at \$75.00 per hour at a minimum of one hour per staff member required and thereafter in 15 minute increments. All meetings will be assumed to start at the time noticed and end at the point of adjournment or dismissal, whichever occurs first.

This quote is a preliminary quote for purposes of the Lake Point Incorporation feasibility study and is subject to change at the discretion of Tooele County and this office.

Jerry M. Houghton Tooele County Recorder 47 South Main Street Tooele, Utah 84074 435-843-3180 jhoughton@co.tooele.ut.us

### Lake Point Improvement District

7856 North Mountain View Road Lake Point, Utah 84074-9755.

July 21, 2014

Tenille Tingey Zions Bank Public Finance Municipal Consulting Group One South Main Street Salt Lake City Utah, Ut 84133

To: Ms Tenille Tingey

Subject: Projected Lake Point Improvement District Tax Levy

The Lake Point Improvement District is classified as a <u>Local District</u> as defined by Utah Code 17B-2-101 and is managed and operated independently of any other government body. It is the unanimous consensus of the District's Board of Trustees that the Lake Point Improvement District to remain an independent Local District and not to be subject to or to be considered in any part of the Lake Point City if incorporated.

The Lake Point Improvement District does not expect any increases in its property tax levy anytime within the next five years.

Sincerely,

<u>/signed/ Keith Fryer</u> Keith Fryer Chairman of the Board Lake Point Improvement District



July 31, 2014

To: Zion's Bank

Re: Office Space Lease for Lake Point

Dear Sir/Madam,

Beehive Telephone Co. has available office space and is happy to offer this space to the Township of Lake Point. The space available is in the original school house at 2000 E. Sunset Road Lake Point, Utah. The price per square foot is \$10.00. This would include all utilities, cleaning and snow removal.

Please feel free to contact us to view the property and discuss the needs of Lake Point and the amount of space needed.

Sincerely,

Lorri Witkowski Human Resource, Mgr. Beehive Telephone Co. 2000 E. Sunset Road Lake Point, UT. 84074 (435)837-6127 Bus. (435)837-6196 Fax

Corporate Office 2000 Sunset Road Lake Point, UT 84074 435.837.6000 main 435.837.6109 fax