

Vale of Glamorgan County Treasures

Cowbridge with Llanblethian




Heritage Lottery Fund Suite 5A, Hodge House, Guildhall Place, Cardiff, CF10 1DY



Directorate of Economic and Environmental Regeneration, Docks Office, Barry Dock, Vale of Glamorgan, CF63 4RT



Conservation and Design Team, Docks Office, Barry Dock, Vale of Glamorgan, CF63 4RT



CADW
Welsh Assembly Government
Plas Carew
Unit 5/7 Cefn Coed
Parc Nantgarw
Cardiff
CF15 7QQ



Barry Community Enterprise Centre Skomer Road, Barry CF62 9DA

Civic Trust for Wales

Civic Trust for Wales 3rd Floor, Empire House, Mount Stuart Square Cardiff CF10 5FN



The Penarth Society 3 Clive Place, Penarth, CF64 1AU

Vale of Glamorgan County Treasures

Foreword

For many years now the recording and protection afforded to the historic environment has been bound within the provisions of a number legislative Acts of Parliament. Indeed, the Vale of Glamorgan has over 100 Scheduled Ancient Monuments, over 700 Listed Buildings and 38 Conservation Areas that are afforded statutory protection by legislation.

However, this system of statutory recognition, by its nature, only takes account of items of exceptional significance. Often there are locally important buildings that although acknowledged not to be of 'national' or 'exceptional' importance, are considered key examples of vernacular architecture or buildings, which have an important local history. It is these buildings which are often the main contributors to local distinctiveness, but which have to date, remained un-surveyed and afforded little recognition or protection.

The original County Treasures project was published by the then South Glamorgan County Council in the late 1970's. It was conceived as a locally adopted inventory of 'special features' in the former County area.

However, as a result of local government restructuring, the changes to local authority boundaries, as well as changes in responsibilities and funding mechanisms the survey was never completed, and as a consequence was not comprehensive in its coverage.

In the three decades that have passed since the original survey was attempted, the loss of a number of local buildings and landmarks, and the redevelopment of unprotected sites make the County Treasures project as relevant today as it was then. This publication is the culmination of the efforts of many individuals and groups who have been generously giving of their knowledge, time and commitment over a nearly ten year period, and without whom the County Treasures project would never have been possible. To all those involved, I extend my heart felt thanks in recognition of a job well done.

We should be proud, therefore, that this version of the County Treasures survey is complete, robust and comprehensive. It is in another respect even more valuable than its predecessor, in that this Inventory has not been compiled by the local authority, but by the communities of the Vale themselves.

Each of the 27 community areas within the Vale were surveyed by a volunteer workforce of local people, teachers, history society members, local Councillors and other interested individuals, who gave willingly and freely of their time to reveal and record the very many items that could conceivably be of architectural and historic interest; and which, further to detailed scrutiny, research and qualification, were considered worthy of inclusion. This inventory, therefore, more than any other provides an account of what is considered of local importance by local people.

The complete Treasures Inventory contains some 1200 entries. It contains a schedule giving the name of each treasure, its description, its current means of statutory protection (where relevant), a grid reference, map and photograph.

This 2007 Inventory should not however be seen as a 'final product', and although it indeed provides an excellent account and record at a fixed point in time, it also provides a framework for future additions and amendments, as more or new buildings become apparent, new information or change occurs.

It is hoped that the Vale of Glamorgan County Treasures Inventory will serve several purposes:

- It will stimulate local, and wider interest, and promote care and maintenance of identified treasures.
- It will act as a valuable educational resource, perhaps allowing local schoolchildren to research locally as well as nationally significant events and buildings.
- It will ensure that treasures are fully regarded in the planning process where they are threatened by development pressures.
- It will stimulate protectionist policies within forthcoming development plans and perhaps the recognition of further areas for statutory designation.

The Vale of Glamorgan Council, Cadw, The Civic Trust for Wales, The Penarth Society, and The Vale Council for Voluntary Services have supported this project.

Every attempt has been made to ensure that this document is as accurate as possible. The survey was undertaken between 2002 and 2007.

All content is © copyright of the Vale of Glamorgan Council and all rights are reserved.

All maps are © Crown copyright and all rights are reserved. Published by the Vale of Glamorgan Council under Licence No. 100023424 2007.

Rhagair

Ers llawer o flynyddoedd bellach, mae'r gwaith o gofnodi ac amddiffyn yr amgylchedd hanesyddol yn cael ei reoli o dan amodau nifer o ddeddfau seneddol. Mae dros 100 o Henebion Rhestredig, dros 700 o Adeiladau Rhestredig a 38 o Ardaloedd Cadwraeth ym Mro Morgannwg sy'n cael eu hamddiffyn o dan y gyfraith yn y modd yma.

Serch hynny, mae'n anochel bod system fel hon sydd wedi'i seilio ar gydnabyddiaeth statudol, yn rhoi ystyriaeth i eitemau o bwysigrwydd eithriadol yn unig. Mae hynny'n golygu bod llawer o adeiladau lleol sydd, er nad oes ganddynt unrhyw statws cenedlaethol nac eithriadol, yn dal yn nodedig am eu pensaernïaeth frodorol neu'n bwysig i hanes yr ardal. Yn amlach na pheidio, dyma'r union adeiladau sy'n rhoi cymeriad i ardal er na ddaeth neb i'w hadolygu erioed ac nad oes ganddynt fawr o statws na chynlluniau ar gyfer eu gwarchod.

Hen Gyngor Sir De Morgannwg oedd yn gyfrifol am brosiect gwreiddiol Trysorau'r Sir a gyhoeddwyd ar ddiwedd y 1970au. Bwriad y prosiect oedd llunio rhestr leol o'r holl nodweddion arbennig rhwng ffiniau'r hen sir.

Serch hynny, bu ad-drefnu llywodraeth leol, newid ffiniau awdurdodau lleol a newid cyfrifoldebau staff a threfniadau nawdd yn rhwystr i'r gwaith, ac am na chafodd yr arolwg ei gwblhau erioed, mae'r rhestr yn bell o fod yn gyflawn.

Yn ystod y tri degawd ers cynnal yr arolwg gwreiddiol, mae nifer o adeiladau a nodweddion lleol amlwg wedi diflannu, a safleoedd diamddiffyn wedi'u datblygu, sy'n golygu bod y prosiect yn fwy perthnasol heddiw nag erioed. Ffrwyth ymdrech nifer o unigolion a grwpiau ymroddgar a fu'n rhoi'n hael o'u hamser a'u gwybodaeth am bron i ddeng mlynedd, yw'r cyhoeddiad hwn. Heb eu cymorth, ni fuasai'n bosibl cynnal prosiect Trysorau'r Sir o gwbl, a hoffwn ddiolch o galon i bawb am ddod i ben â'r gwaith mor dda.

Mae pob rheswm i ni fod yn falch o'r fersiwn cyflawn, cadarn a chynhwysfawr hwn o'r arolwg ar Drysorau'r Sir. Mae'n fwy gwerthfawr fyth na'r un flaenorol hefyd am mai cymunedau'r Fro eu hunain a fu'n ei lunio'n hytrach na'r awdurdod lleol.

Cafodd pob un o'r 27 cymuned yn y Fro ei hadolygu gan dîm gwirfoddol o bobl leol, athrawon, aelodau cymdeithasau hanesyddol, Cynghorwyr lleol a rhai eraill â diddordeb yn y maes. Rhoesant yn hael o'u hamser heb dâl er mwyn dod o hyd i'r holl eitemau a allai fod o ddiddordeb pensaernïol neu hanesyddol, a'u cofnodi. Cafodd y rhai teilwng eu hychwanegu at y rhestr ar ôl llawer o waith ymchwil ac archwilio manwl. Dyma'r rhestr felly sy'n adlewyrchu orau'r eitemau sydd o bwys gan bobl yn eu hardaloedd eu hunain.

Mae 1200 o eitemau i gyd ar y rhestr drysorau gyflawn. Mae pob cofnod yn cynnwys enw'r eitem, disgrifiad ohoni, y ddarpariaeth sydd ar gael o dan y gyfraith ar gyfer ei gwarchod (pan fo hynny'n berthnasol), cyfeirnod grid, map a llun.

Serch hynny, ni ddylid ystyried rhestr 2007 yn rhestr gyflawn o bell ffordd. Er ei bod yn adroddiad ardderchog ar y sefyllfa ar adeg benodol, mae'n bwysig ei gweld hefyd fel fframwaith ar gyfer addasu'r rhestr wrth i'r sefyllfa newid neu i adeiladau neu wybodaeth newydd ddod i'r golwg.

Rydym yn gobeithio y bydd rhestr Trysorau Sir Bro Morgannwg yn:

- ennyn diddordeb y gymuned leol a'r gymuned ehangach yn y trysorau hyn ac yn annog pobl i ofalu amdanynt a'u cadw mewn cyflwr da.
- helpu'n sylweddol gydag addysg plant ysgol drwy roi cyfle iddynt ymchwilio i ddigwyddiadau ac adeiladau sydd o bwys lleol yn ogystal â chenedlaethol.
- sicrhau bod pob ystyriaeth yn cael ei rhoi i'r trysorau wrth gynllunio pan fo perygl i waith datblygu amharu arnynt.
- atgyfnerthu'r polisïau gwarchod yn y cynlluniau datblygu nesaf a helpu i sicrhau bod mwy o ardaloedd yn cael eu dynodi'n statudol.

Mae Cyngor Bro Morgannwg, Cadw, Ymddiriedolaeth Ddinesig Cymru, Cymdeithas Penarth a Chyngor Gwasanaethau Gwirfoddol y Fro i gyd wedi cefnogi'r prosiect hwn..

Gwnaethpwyd pob ymgais i sicrhau bod y ddogfen hon yn fanwl gywir.

Mae pob map yn cael ei ddiogelu gan hawlfraint y Goron (H) a chedwir pob hawl. Cyhoeddwyd y ddogfen gan Gyngor Bro Morgannwg o dan Rif Trwyddedu 100023424 2007.

List of Contributors

Steering Group Ray Caple (Chairman)

Audrey Poole

Graham Robertson

Richard Cole Nick Lloyd Gareth Kiddie

Community Volunteer Correspondent

Barry Alun Thomas

Gerald Gracey-Cox

Peta Goodwin
Paul Goodwin

Colwinston Robert Gwyn Thomas

Cowbridge Stan Lane

Dinas Powys Dr.Peter Elmes

Betti Digby

Robin Digby

Ewenny Cllr.Guy Shackell

Cllr.Lyn Ware

Llancarfan John Gunson

Llandough Cllr.Michael Edwards

Cllr.Brian Hill

Llandow Robert Gwyn Thomas

LlanfairHilary ThomasLlanganRay CapleLlanmaesNigel WilliamsLlantwit MajorVivian Kelly

Lyn Rees

Michaelston-le-Pit Joanne Powell
Penarth Dr.Sam Romaya

Audrey Poole
Bill Simpson
Diana Mead
Mike Evans

Pendoylan Dr.Edward Coles

Dr.Lisa Coles

Penllyn Ray Caple

Brian Gillard Cathie Brooks

Ann Jarvis

Peterston-super-Ely Dennis Nottage

Mike Ponting

Rhoose Barry Atkinson St.Athan Barry Atkinson

St.Brides Major Cllr.Pat Bevan Morgan

Cllr.Kathleen Mepham
Cllr.Peter Mepham

St.Donats John Morgan
St.Georges & St.Brides Maureen Glover
St.Nicholas Wendy Lowe

Suzanne Palmer

Sully Cllr.Raymond Cox

Cllr.Janice Bolland

Welsh St.Donats Liam Ginn

Vicky Pearce

Wenvoe Stephen Jones

Wick Cllr.Philip Thomas

Pauline Thomas

Other contributors Lindsay Cuddy

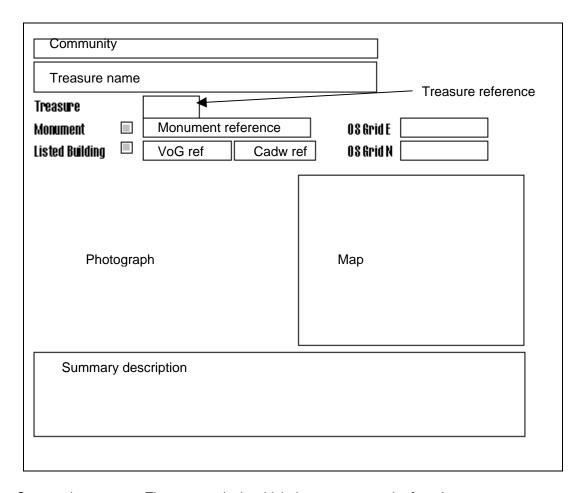
Sue Gell

Oliver Leonard Gareth Scott Bev Searle

Peter D J Thomas

Janet West Chris Williams

Explanation of entries



Community The community in which the treasure can be found

Treasure Name The name of the treasure. This is broken down to include the locality,

the street and the individual building where applicable.

Treasure Unique reference number for each treasure.

Reference

Monument Reference number given to scheduled monuments by Cadw.

Listed Building Reference numbers given to listed buildings by the Vale of Glamorgan

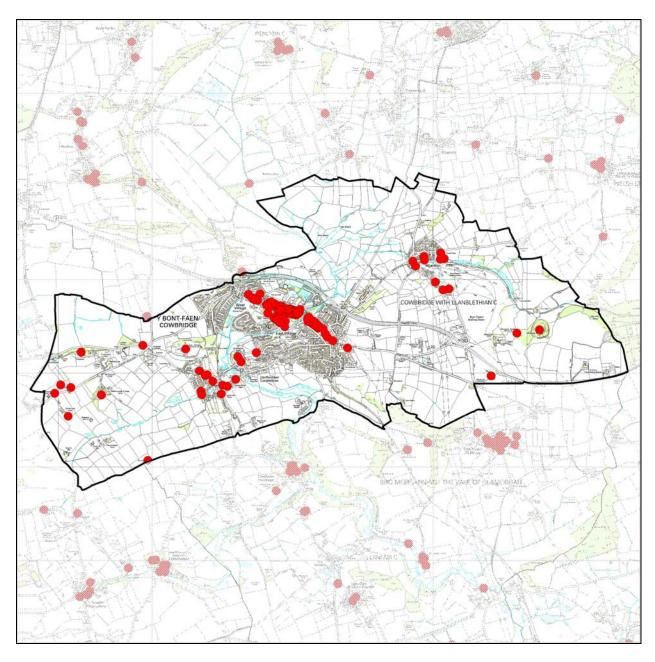
Council and Cadw.

OS Grid The eastings and northings of each treasure.

Photograph A photograph of each treasure.

Map A map of each treasure.

Summary A brief description of each treasure. Description

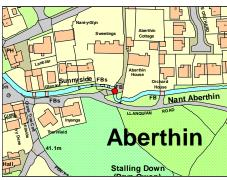


Cowbridge and Llanblethian



Cowbridge with Llanblethian						
Aberthin - Abe	rthin I	House - Bri	dge			
Treasure		1638				
Monument					OS Grid E	300905
Listed Building					OS Grid N	175211





Small, single arch bridge crossing Aberthin Brook at entrance to Aberthin House.

Cowbridge with Llanblethian

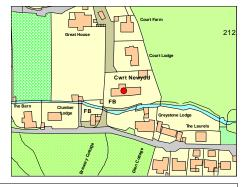
Aberthin - Court Farm Buildings

 Treasure
 62

 Monument
 □
 OS Grid E
 301116

 Listed Building
 ✓
 03.01.02
 22308
 OS Grid N
 175226





Long two-storey range in brown stone with paler freestone dressings, slate roof, rectangular stone chimneys. Probably C19 rebuilding of earlier structure, incorporating dressed medieval stonework, perhaps from Llanquian Castle.

Cowbridge wit					
Aberthin - Gre	at Ho	use - Gate House	e and Bridge		
Treasure		65			
Monument				OS Grid E	301073
Listed Buildina	✓	03.01.04	22298	OS Grid N	175220





Rectangular two storey stone built gatehouse with gables and slate roof. Early C17 contemporary with house, but re-using medieval dressed stone perhaps robbed from one of the nearby castles. Features include; Tudor arch to north doorway, sundial with inscription "DVM SPECTAS FUGIO" and pigeon loft with over 40 nesting holes.

Cowbridge with						
Aberthin - Gre	at Ho	use (Ty Mawı	r)			
Treasure		63				
Monument					OS Grid	IE 301077
Listed Building	✓	03.01.03		13132	OS Grid	N 175288





Stone built gentry house with roughcast render to walls and slate roof. Two storey with attics in three front gables. 'T' shaped plan. Front porch and Tudor arched doorway with sundial above bearing the inscription "UT HORA SIC VITA". Some original features internally and much of the original roof structure is intact. The house was built in the second quarter of the C17, probably by William Thomas.

Cowbridge with	n Llanblethian
Aberthin - Pen	-y-Bryn
Treasure Monument Listed Building	61
	Spring Volume 17.330 Spring Volume 17.330 Spring Volume 17.330 Spring Volume 17.330 Tacutallis Samuel 19.5 Samuel 19
Early to mid-C	19 cottage with thatched roof.
Cowbridge with	
Treasure Monument Listed Building	1635 OS Grid E OS Grid N
	Homelea B 66.4m Ambieside The Granary D694 Spring 75.3m Welt Track BM 83.7fm 84.1m
Well-proportion "gentry or offic	ned gentry house / farmhouse advertised in 1820 as being suitable for ers on half pay".

Cowbridge with Llanblethian						
Aberthin - Tele	phon	e Box outside	Farme	rs Arms		
Treasure		67				
Monument					OS Grid E	300780
Listed Building	✓	03.01.06		13479	OS Grid N	175198



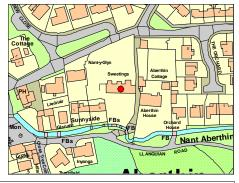


Square red kiosk of cast-iron construction to the standard design of Giles Gilbert Scott, architect, of London. EiiR, K6 type design introduced in the GPO in 1936.

Cowbridge with Llanblethian
Aberthin - The Sweetings (Including Attached Barn and Stable Range to W)

Treasure		66			
Monument				OS Grid E	300899
Listed Building	✓	03.01.05	15915	OS Grid N	175249





Early to mid C17 house remodelled in late C18 or early C19. To the West of the house is an in-line barn, byre and stable range of C17 origins.

Cowbridge with	Llanblethian
Aberthin - Villa	ge Hall
Treasure	2471
Monument	OS Grid E 300810
Listed Building	OS Grid N 175146
	PH Mon BUILTYSTUE FES FOR AMERICAN TO THE CONTROL OF THE CONTROL O
Former method	list chapel, founded in C18 - now a village hall.
Cowbridge with	Llanblethian
Cowbridge - Ca	ardiff Road - Eastfield
Treasure	78
Monument	OS Grid E 300084
Listed Building	22304 03.02.03 22304 08 Grid N 174272

Well-preserved early C19 house featuring channelled and scribed stucco to walls and slate roof.

Cowbridge wit	h Llar	nblethian			
Cowbridge - C	hurch	Street - Church	of the Holy Cross		
Treasure		80			
Monument				OS Grid E	299396
Listed Ruilding	✓	03.02.05	13187	N Grid N	174594



Cowbridge with Llanblethian



Medieval church on key site in historic town centre. The church was probably founded with the medieval town, and was formerly a chapel of ease of Llanblethian Church. The present building incorporates C13 work; extended and partly rebuilt in C14 and C15; restored by John Pritchard 1848-53 and George Pace later in C20. Built of stone with slate roofs the church has several internal features of note including a C15 wagon roof to south aisle and several memorials to notable figures who lived or were born in the locality.

Cowbridge - C Walls, Railings	s - Piers,				
Treasure		81			
Monument				OS Grid E	299385
Listed Building	✓	03.02.06	13186	OS Grid N	174625





Stonewalls laid in regular courses with stone coping; tall stone gate piers with pyramidal stone coping; wrought iron railings and gates of traditional design.

Cowbridge with Llanblethian
Cowbridge - Church Street - Church of the Holy Cross - Walls to the South, South-East and North-West

 Treasure
 82

 Monument
 □
 OS Grid E
 299419

 Listed Building
 ✓
 03.02.07
 13188
 OS Grid N
 174557





In 1815 an Act of Vestry resolved that the Burial Ground "be enclosed in"; previously there seems to have been a fence. The enclosure took the form of stone rubble walls with very rough coping.

Cowbridge with Llanblethian

Cowbridge - Church Street - Cowbridge Grammar School

 Treasure
 84

 Monument
 □
 OS Grid E
 299353

 Listed Building
 ✓
 03.02.09
 13185
 OS Grid N
 174588





Exceptional former Grammar School building by important locally based architect, John Prichard. Founded in 1608 the school was under the governorship of Jesus College, Oxford from 1685-1919. The school was re-built between 1847-52 to Pritchard's design, with an asymmetrical front elevation incorporating motifs in late C16 to early C17 style. Prichard deliberately set out his design with the purpose of retaining "the existing character of the (old) schoolroom and of making the remainder of the buildings harmonise with the Church on the one side and with the ancient town gateway on the other". The building is important both for its quality and setting and also for its place in the town's history. Now converted for residential use.

Cowbridge with	Llar	blethian					
Cowbridge - Ch Boot House	urch	Street - Cowb	ridge Gra	mmar Schoo	ol -		
Treasure		85					
Monument					OS Grid E	299335	
Listed Building	✓	03.02.10		13184	OS Grid N	174567	
	1		41	Can Agant	Constitution of the Consti		Church of the Holy Cross
C18 two storey gabled slate roo	of. B	eing developed				ne rubble walls August 2004.	and
Cowbridge - Ch To The South-E				mmar Schoo	ol - Wall		
Treasure		86	-				
Monument					OS Grid E	299370	7
Listed Building	✓	03.02.11		22284	OS Grid N	174537	
				in (B)	no common de la co	d d d d d d d d d d d d d d d d d d d	Churchlof the Holy Cross
Late C19 wall o	of lim	estone rubble	built after	the demoliti	on of a row	of old houses o	oposite

the school.

	Cowbridge with Llanblethian Cowbridge - Church Street - Numbers 6 and 7								
Treasure Monument		79			OS Grid E	299374			
Listed Building	✓	03.02.04		13182	OS Grid N	174637			
A two-unit hou	se of t of st	mid C17 date not one rubble walls	ow divided and slate	d into two coeroofs.	Garyge Rose Cottage	PH Church of the Holy Cross			
Cowbridge with	h I lar	blethian							
		te - Number 18 -	East Hou	ıse					
Treasure Monument Listed Building		03.02.12		13191	OS Grid E OS Grid N	299868 174388			
					30.8m				
Terraced Hous	se of (C16 origins with	early C19	taçade and	ate C20 r	renovations.			

Cowbridge - Eastga	te - Number 44	- Ancient Druid		
Treasure	88			000700
Monument			OS Grid E	299768
Listed Building 🔽	03.02.14	13192	OS Grid N	174484
			1000	
	a 10.00 0.1	C18 and C19.		
Cowbridge with Llar Cowbridge - Eastga	nblethian			
Cowbridge - Eastga	nblethian te - Number 46			
Cowbridge - Eastga	nblethian			200760
Cowbridge - Eastga Treasure Monument	nblethian te - Number 46	- The Armoury	OS Grid E	299760 174490
Cowbridge - Eastga Treasure Monument	nblethian te - Number 46		OS Grid E OS Grid N	299760 174490

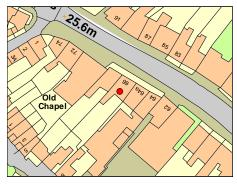
Cowbridge with Llanblethian	
Cowbridge - Eastgate - Number 48 - East Villa	
Treasure 90 Monument □ Listed Building ✓ 03.02.16 13194	OS Grid E 299754 OS Grid N 174494
C18 two storey house with cellar, stuccoed front eleva	ation and elete reaf
CTO two storey house with cellar, stuccoed from eleva	ation and state root.
Cowbridge with Llanblethian	
Cowbridge - Eastgate - Number 49	
Treasure 91 Monument □ Listed Building ✓ 03.02.17 22309	OS Grid E 299823 OS Grid N 174474
Late C19 two-storey house in northern renaissance s bathstone dressings.	tyle with grey stonewalls and

Cowbridge with	h Llanblethian		
Cowbridge - Ea	astgate - Number 54 - Heath H	louse	
Treasure Monument Listed Building	92 03.02.18	OS Grid E 13195 OS Grid N	299728 174516
		**************************************	3 380m
	d two-storey house with roughous ontage to possibly earlier core.		abled roof and stone
Cowbridge with	th Llanblethian		
Cowbridge - Ea	astgate - Number 56 and 58		
Treasure Monument Listed Building	93 V 03.02.19	OS Grid E 13196 OS Grid N	299715 174524
		30 650 600	3700

Pair of two storey late C18 to early C19 houses. Front elevations are each two bays wide with stucco and slate gabled roof.

Cowbridge wit							
Cowbridge - Eastgate - Number 66 'Colours'							
Treasure		95					
Monument						OS Grid E	299679
Listed Building	✓	03.02.21			22286	OS Grid N	174547





Three storey late C18 or early C19 house with two window front elevation and roughcast render over local stone exposed on ground floor which has modern shop front. Very similar to No.68 next door.

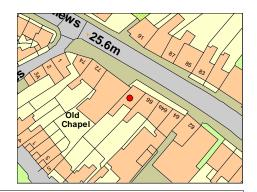
Cowbridge with Llanblethian
Cowbridge - Eastgate - Number 68 - Eastgate Gallery

 Treasure
 96

 Monument
 □
 OS Grid E
 299672

 Listed Building
 ✓
 03.02.22
 22310
 OS Grid N
 174553





Three storey late C18 or early C19 house with two window front elevation and roughcast render over local stone exposed on ground floor which has modern shop front. Very similar to No.66 next door.

Cowbridge with Llan	nblethian		
Cowbridge - Eastgat	te - Number 69		
Treasure	1447		
Monument \Box		OS Grid I	299750
Listed Building		OS Grid I	174524
	18 two storey house feated roof and brick stack to		levation with pebble dash
Cowbridge with Llan	nblethian		
Cowbridge - Eastgat	te - Number 70		
	0=		
Treasure	97		- 000004
Monument \square		OS Grid I	
Listed Building	03.02.23	13197 OS Grid I	174553
		Sings & Chap	25.6m

Much altered but originated as C17 hearth passage house with hall chimney backing into entrance, and passage in outer room. Four bay front elevation with ground floor of exposed stone rubble and stuccoed first floor. Slate gabled roof with stone stack to left hand and pebbledash stack to right hand. Modern shop frontage.

						-	
Cowbridge with	Llar	nblethian					
Cowbridge - Ea	stga	te - Number 7	1 aı	nd 73			
Treasure		98]	
Monument					OS Gr	id E	299746
Listed Building	✓	03.02.24		1319	o os Gr	id N	174531
	Buildin		-		65	\\\\\\\\\\\\\\\\\\\\\\\\\\\\\\\\\\\\\\	

Two C16 houses with earlier medieval origins. Two storeys with stone rubble walls and pebbledash cladding to front elevation and slate gabled roofs. Modern shop frontages. A small section of wall painting of circa 1600 was discovered in No. 73.

Cowbridge with							
Cowbridge - E	astgat	e - Number 7	7				
Treasure Monument Listed Building		99 03.02.25		22285	OS Grid E OS Grid N	299729	





Two storey, three bay, early to mid C19 house with pebble-dashed render over local stone. Slate roof with bracketed eaves.

Cowbridge with Llanblethian							
Cowbridge - Eastga Council Offices	te - Number	79 - Vale of Glamorgan					
Treacure	100						

 Treasure
 100

 Monument
 □

 Listed Building
 ✓

 03.02.26
 22296





OS Grid E 299722

OS Grid N 174557

Two storey, four bay, early to mid to late C19 house with C20 alterations. Cement render channelled with slate roof and bracketed eaves. Former Rural District Council Offices.

Cowbridge with Llanblethian

Cowbridge - Eastgate - Telephone Box Outside Royal Mail Delivery Office

 Treasure
 94

 Monument
 □

 Listed Building
 ✓

 03.02.20
 13475

OS Grid E 299777 **OS Grid N** 174503





Telephone call box. EiiR, K6 type to the standard design of Giles Gilbert Scott, architect, of London, introduced by the GPO in 1936.

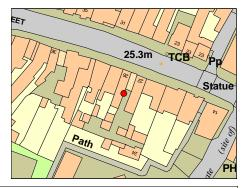
Cowbridge with							
Cowbridge - Ea	astga	te / Aberthin	Road - Mile	estone			
Treasure		1650					
Monument					OS Grid E	299922	
Listed Building					OS Grid N	174334]
	FF". T	The next near	rest milesto	ne is on St.		ved with "XII MIL This is possibly	
Cowbridge with	n Llar	nblethian					
Cowbridge - Ea	astga	te Mews - Te	lephone Bo	DX			
Taccome		64					
Treasure Monument		04			oo onid C	299847	1
Monument Listed Building	✓	03.02.13		13474	OS Grid E OS Grid N	174421]
LISCOU DUNUMNY	_	00.02.10		1011.	Vð til iu m	17 1121	J
4				a a a a a a a a a a a a a a a a a a a		30.847	Service Control of the Control of th

Telephone call box. GviR, K6 type to the standard design of Giles Gilbert Scott, architect, of London. This example manufactured by Lion Foundry Kirkintilloch, and probably dates from around 1950.

Cowbridge with Llanble	ethian		
Cowbridge - High Stre Mounting Block	et - Between Number 25 a	and 27 -	
Treasure	111		
Monument \Box		OS Grid E	299518
Listed Building O	3.02.37	3203 OS Grid N	174658
			5.3m TCB Pp
Rare surviving mountil	ng block of C18 or C19 or	igin.	
Cowbridge with Llanble	ethian		
Cowbridge - High Stre	et - Bridge at Glanthaw		
Treasure	2470		
Monument		OS Grid E	299657
Listed Building		OS Grid N	174580
\$ \$ \$ \$ \$ \$ \$ \$ \$ \$ \$ \$ \$ \$ \$ \$ \$ \$ \$		PH PH B B B B B B B B B B B B B B B B B	Charel
Former bridge over the	e River Thaw until river wa	as diverted to the W	est.

Cowbridge wit					
Cowbridge - H	ligh S	treet - Number 2	6		
Treasure		109			
Monument				OS Grid E	299504
Listed Building	~	03.02.35	13218	OS Grid N	174632





Number 26 is a two-storey, two bay house with roughcast cladding. Number 24 is not on the main road, but a detached cottage set back behind the street.

Cowbridge with Llanblethian

Cowbridge - High Street - Number 1 'Aberthaw' or 'Glanthaw'

 Treasure
 101

 Monument
 □
 OS Grid E
 299659

 Listed Building
 ✓
 03.02.27
 13199
 OS Grid N
 174594

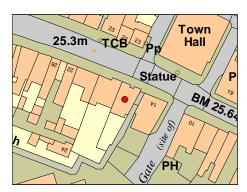




Two storey three bay C18 house with later alterations. Stonewalls, pebbledash cladding and slate gabled roof with gable stacks built up in late C19 or later yellow brick.

Cowbridge wit	h Llar	nblethian			
Cowbridge - H	ligh S	treet - Number 16	i		
Treasure		102			
Monument				OS Grid E	299536
Listed Building	~	03.02.28	13215	OS Grid I	174625





Three storey two bay early C19 house with later alterations. Traditional shopfront with render to upper floors and slate gabled roof with flanking gabled stacks.

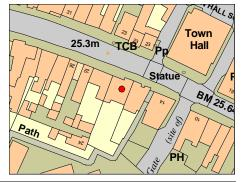
Cowbridge with Llanblethian	
Cowbridge - High Street - Number 18	

 Treasure
 103

 Monument
 □
 OS Grid E
 299529

 Listed Building
 ✓
 03.02.29
 13216
 OS Grid N
 174629

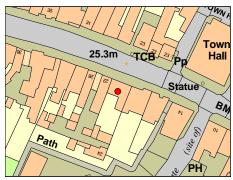




Two storey, three bay early C19 rendered house with slate gabled roof with stone stacks to centre and right hand end. Modern shop front to ground floor.

Cowbridge wit						
Cowbridge - H	igh S	treet - Number 20)			
Treasure		104				
Monument					OS Grid	E 299518
Listed Building	✓	03.02.30		13217	OS Grid	N 174633





Two storey, three bay early C19 house with pebbledash cladding and slate gabled roof with stone stacks to centre and right hand end. Modern shop front to ground floor.

Cowbridge with Llanblethian	
Cowbridge - High Street - Number 22	

 Treasure
 105

 Monument
 □
 OS Grid E
 299510

 Listed Building
 ✓
 03.02.31
 13218
 OS Grid N
 174632





Two-storey, two bay early C19 house with roughcast front elevation and slate gabled roof. Shown here with a red front door.

Cowbridge wit	h Llaı	nblethian				
Cowbridge - H	ligh S	treet - Number	23			
Treasure		106				
Monument					OS Grid E	299543
Listed Building	✓	03.02.32		13202	OS Grid N	174652
				THE DE		Cottago





Two-storey building of C17 or earlier origin much altered and renovated in C20.

Cowbridge with Llanblethian

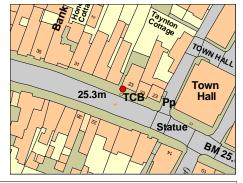
Cowbridge - High Street - Number 23 - Telephone Box Outside

 Treasure
 108

 Monument
 □
 OS Grid E
 299526

 Listed Building
 ✓
 03.02.34
 13476
 OS Grid N
 174653

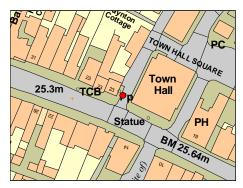




Telephone call box. EiiR, K6 type to the standard design of Giles Gilbert Scott, architect, of London, introduced by the GPO in 1936.

Cowbridge with Llanblethian							
Cowbridge - H SE Elevation	igh St	reet - Numb	per 23	3 - Water Pumր	Against		
Treasure		107					
Monument					OS Gri	id E	299547
Listed Building	✓	03.02.33		1320	1 0S Gr i	d N	174647





Well preserved C17 iron water pump, retaining spout, handle, pyramidal coping and, on the front, the inscription: "Bamford and Frost Protected Lift Pump". The pump has a stone trough before it and stands on a raised platform of stone slabs with stone rubble sides, which is set against the South East gable wall of no 23 High Street.

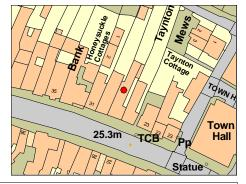
Cowbridge with Llanblethian
Cowbridge - High Street - Number 27

 Treasure
 110

 Monument
 □
 OS Grid E
 299519

 Listed Building
 ✓
 03.02.36
 13204
 OS Grid N
 174672

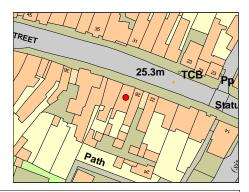




Two-storey house of early C17 origins. Gable end wall to street frontage, roughcast cladding and slate roof with rendered brick stack.

Cowbridge wit	h Llar	nblethian			
Cowbridge - H	ligh S	treet - Number 28	}		
Treasure		112			
Monument				OS Grid	E 299500
Listed Building	~	03.02.38	13219	OS Grid	N 174638



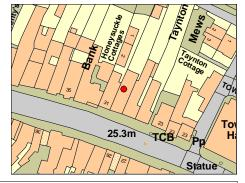


Two storey, two bay late C18 or early C19 house with roughcast elevation and slate gabled roof. C20 shop front on ground floor.

Cowbridge with Llanblethian
Cowbridge - High Street - Number 29

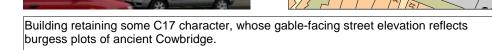
Treasure		113			
Monument				OS Grid E	299512
Listed Building	~	03.02.39	22287	OS Grid N	174672





Two-storey building with attic, probably late C19 rebuilding of earlier structure. Gable end faces street, modern shop front.

Cowbridge with	n Llar	nblethian					
Cowbridge - H	igh St	treet - Numbe	r 30 - Ogm	ore Vale Bak	ery		
Treasure		114					
Monument					OS Grid E	299493	
Listed Building	✓	03.02.40		13220	OS Grid N	174642	
PRINCERLITY				H STREET	Pat	th Tree	St
	stucc	oed dressings	and slate	gabled roof.		adding to front or shop front in e	early
Cowbridge with	n Llar	nblethian					
Cowbridge - H			r 31				
Treasure Monument Listed Building	✓	03.02.41		22312	OS Grid E OS Grid N	299507 174673	
					35	. 2° €/ / / /	Mews Mews



25.3m

Cowbridge with Llanblethian	
Cowbridge - High Street - Number 32 and 34 - The Great Hou	ise

Treasure		116			
Monument				OS Grid E	299483
Listed Building	✓	03.02.42	13221	OS Grid N	174644





Amongst the finest of surviving C16 gentry's town houses in the Vale comprising two storeys and attic with roughcast cladding to front elevation and slate gabled roof. Features include L-shaped first floor hall, dating probably from mid to later C16 and possibly built by the Carnes of Nash Manor. On a smaller scale but with similar stylistic external features to St Fagans Castle or Upper House (Ty Mawr), Llantwit Major, that is, with its mullioned windows and with its two conjoined gables and parapet in front elevation.

Cowbridge with Llanblethian	
Cowbridge - High Street - Number 33 - LloydsTSB Bank	

Treasure		117			
Monument				OS Grid E	299498
Listed Building	~	03.02.43	22288	OS Grid N	174671





Three storey three bay mid C19 building with rendered walls, slate gabled roof and stone end stacks. C20 ground floor frontage to bank, with Doric style columns supporting entablature.

Cowbridge with	h Llar	blethian				
Cowbridge - H House to rear	igh S	reet - Number	34 and 36	- Former C	Coach	
Treasure		118				
Monument					OS Grid E	299465
Listed Building	✓	03.02.44		22311	OS Grid N	174640
				PH	HIGH STREET	35 25.3m
						Path
Iwo-storey ea	rly C1	9 houses with	painted rub	ble walls a	and slate gal	oled roof.
Cowbridge wit	h Llar	blethian				
Cowbridge - H	igh S	reet - Number	35, 35a &	35b		
Treasure Monument Listed Building	□	03.02.45		13205	OS Grid E OS Grid N	299489 174681
				#IGH STRI	45	Barry Comessache Compessache Compessache

Two-storey C18 to early C19 former pair of houses now with several subdivisions. Front elevation with roughcast cladding and continuous slate gabled roof.

25.3m TCB

Cowbridge wit	h Llar	blethian			
Cowbridge - H G Davies	ligh St	reet - Number 36	& 38 Woodcoc	ks and W	
Treasure		120			
Monument				OS Grid E	299469
Listed Building	~	03.02.46	13222	OS Grid N	174647





Three storey four bay C19 front elevation to building possibly of earlier origin. Archway with keystone dated 1832. Modern shop front.

Cowbridge with Llanblethian

Cowbridge - High Street - Number 39 - Xantippe

 Treasure
 122

 Monument
 □
 OS Grid E
 299476

 Listed Building
 ✓
 03.02.48
 13206
 OS Grid N
 174682

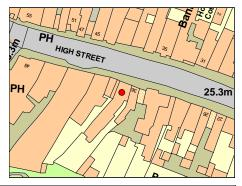




Three storey two bay building of C17 origins with mid C19 pilastered façade recently restored. Front gable end wall to street with stuccoed cladding. C20 shop front to ground floor.

Cowbridge wit	h Llan	blethian			
Cowbridge - H	ligh St	reet - Number 4	0 & 42		
Treasure		121			
Monument				OS Grid E	299465
Listed Building	~	03.02.47	13223	OS Grid N	174650





Three-storey three bay building of C17 origin with façade altered in late C18 or early C19. Slate gabled roof with red brick stack to left hand of centre and stone stack at left hand end. Late C19 and later C20 shop fronts to ground floor.

Cowbridge with Llanblethian	
Cowbridge - High Street - Number 41 - Lloyds Chemist	

Treasure		123			
Monument				OS Grid E	299469
Listed Ruilding	✓	03.02.49	13207	' AS Grid N	174683

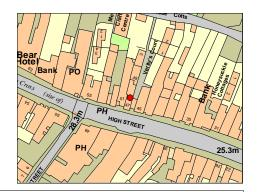




Two storey building of C17 origins with attic and gable end to street. Roughcast cladding, slate gabled roof with large stone stack on ridge towards rear of front wing and tall stone stack to left hand. On ground floor, wide modern bow shaped shop window.

Cowbridge with Lla	nblethian		
Cowbridge - High S	Street - Number 43		
Treasure Monument Listed Building	03.02.50	0S Grid	
THE PART AND	Large 2007	PO PH HIGH ST.	## 25 **********************************
	g of C17 origins with attic vith cresting and several s C19 features.		
Cowbridge with Lla	nhlethian		
	Street - Number 45, 47 ar	nd Vertity's Court	
Treasure	1446		
Monument \Box		OS Grid	E 299447





OS Grid N 174686

Number 45, former C18 house reduced in height. On West side, covered access through into Verity's Court (see also 1648). Number 47, former C18 building with bay above Victorian shopfront. Both units have slated, pitched roofs, stacks and ? facades.

Cowbridge with Llanblethian	
Cowbridge - High Street - Number 48 - Duke of Wellington Public House	

 Treasure
 125

 Monument
 □

 Listed Building
 ✓

 03.02.51
 13224





299416

174658

OS Grid E

OS Grid N

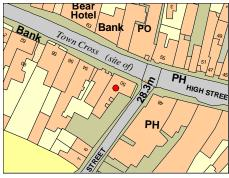
Front wing of medieval origins the inn was known as the Black Horse until about 1850. Renamed after the first Duke of Wellington is thought to have stayed here on a visit to General Picton's family in Carmarthenshire. Until early C20, one of a row of three similar vernacular buildings.

Cowbridge with Llanblethian

Cowbridge - High Street - Number 50

OS Grid E 299395 **OS Grid N** 174671





Two-storey building with attic, probably of C17 origins altered in C18 or early C19. Exposed local rubble walls (formerly stuccoed) with slate gabled roof. Remnants of C19 shop fronts to ground floor.

Cowbridge with Llanblethian	
Cowbridge - High Street - Number 51 and 53 - Vale of Glamorgan Public House	

Treasure 127
Monument





Mid C19 public house, associated with brewing and lemonade making. Two-storey building with stuccoed walls, slate roof and yellow brick stacks.

Cowbridge with Llanblethian

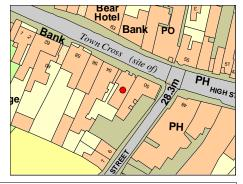
Cowbridge - High Street - Number 52

Treasure 128

 Monument
 □
 OS Grid E
 299385

 Listed Building
 ✓
 03.02.54
 13226
 OS Grid N
 174671





Three storey three bay C18 to early C19 building with roughcast cladding and slate gabled roof with stone flanking stacks.

Cowbridge with Llanblethian	
Cowbridge - High Street - Number 54 - Farthings Restaurant	

 Treasure
 129

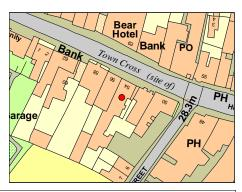
 Monument
 □

 Listed Building
 ✓

 03.02.55
 13227

OS Grid E 299375 **OS Grid N** 174676





Three storey three bay building with stone rubble elevation exposed in C20. Slate gabled roof with flanking stone stacks. Ground floor garage converted to restaurant in late C20.

Cowbridge with Llanblethian

Cowbridge - High Street - Number 55 - Sam Smith Travel & Watts and Morgan

Treasure 130
Monument

~

Listed Building

03.02.56 22290

OS Grid N 299420 174692

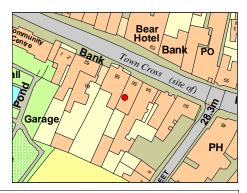




Well preserved two-storey C19 house. Scribed rendered walls with slate roof, bracketed eaves, stone chimney and slate roof. Central C20 doorway in neo-Georgian style with panelled pilasters, two modern glazed doors to sides of lobby.

Cowbridge wit	h Llaı	nblethian				
Cowbridge - H	ligh S	treet - Number 5	6			
Treasure		131				
Monument					OS Grid E	299366
Listed Building	~	03.02.57		22291	OS Grid N	174678





Three-storey house probably from early C19. Stucco render to walls with slate roof and end stacks in yellow brick. C20 shop front to ground floor with central doorway flanked by shop windows.

Cowbridge with Llanblethian	
Cowbridge - High Street - Number 58	

Treasure		132			
Monument				OS Grid E	299360
Listed Building	~	03.02.58	13228	OS Grid N	174685

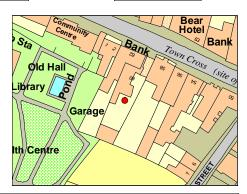




Once the town residence of the squires of Caecady. Building essentially of early 19th century & consists of 3 storeys with a 3 bay front elevation.

Cowbridge wit	h Llar	nblethian				
Cowbridge - H	ligh S	treet - Number	60			
Treasure		133				
Monument					OS Grid E	299342
Listed Ruilding	✓	03.02.59		13229	NS Grid N	174672





Once the Green Dragon Inn this tall and narrow three-storey building dates from C17 with early C19 façade. Stuccoed front elevation, old slate roof with modern brick stack to left hand and rendered stack to right hand. Segmental carriage arch with voussoirs on ground floor. A twelve-pane sash window on each upper floor.

Cowbridge with Llanblethian
Cowbridge - High Street - Number 61- HSBC Bank

 Treasure
 134

 Monument
 □
 OS Grid E
 299391

 Listed Building
 ✓
 03.02.60
 22294
 OS Grid N
 174707





Single storey bank building from early C20. Stone built in buff ashlar with bathstone dressings. Door case features include lonic pilasters and segmental pediment. Bathstone entablature with dentil cornice, and parapet is also of note.

					-	
Cowbridge with	n Llar	nblethian				
Cowbridge - Hi	igh S	treet - Numbe	r 62 - Barclays B	ank		
Treasure		135				
Monument				OS Gri	id E 299335	
Listed Building	✓	03.02.61	223	01 0S Gr i	id N 174688	
-		HH		3w6 Communication Contraction	75 73 Bank	Bear





Three-storey C19 building with smooth render façade over local stone.

Cowbridge with Llanblethian	
Cowbridge - High Street - Number 63 - The Bear Hotel	

Treasure		137			
Monument				OS Grid E	299377
Listed Buildina	✓	03.02.63	13210	OS Grid N	174721





Formerly a town house associated with Llanmihangel Place of late medieval or possibly earlier origin. Some very interesting internal features of different periods. Also a coaching inn the building has a fascinating history of use. The former Assembly Room, for example, was once licensed for use by the Quakers in the C18.

Cowbridge with LI	anblethian			
Cowbridge - High Restaurant	Street - Number 66	- The Market Place		
Treasure	138			
Monument]		OS Grid E	299258
Listed Building	03.02.64	13231	OS Grid N	174717
	dh.	West	Siare (sh	





Two-storey public house with rendered stone rubble walls. Some very old internal features possibly circa 1400 and external, medieval cusped window. The building also abuts the old town walls on the North West side. Formerly lay adjacent to the West gate of the town.

Cowbridge with Llanblethian
Cowbridge - High Street - Number 77 - Llwyn Celyn

 Treasure
 139

 Monument
 □
 OS Grid E
 299314

 Listed Building
 ✓
 03.02.65
 13211
 OS Grid N
 174737

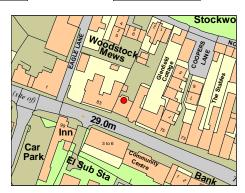




Well preserved two storey stone built house of mid C19.

Cowbridge wit	h Llaı	nblethian			
Cowbridge - H	ligh S	treet - Number 81			
Treasure		140			
Monument				OS Grid I	299300
Listed Building	~	03.02.66	1321	2 OS Grid I	174745





Three-storey early to mid C19 house with pebbledash cladding and slate gabled roof with red brick stack.

Cowbridge with Llanblethian

Cowbridge - High Street - Number 83 - Woodstock House

Cowbridge - High Street - Number 83 - Woodstock House

 Treasure
 141

 Monument
 □

 Listed Building
 ✓

 03.02.67
 13213

 OS Grid E
 299286

 174746

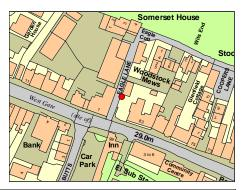




Three-storey late C18 town house formerly the home of the Wyndham family. Recently restored.

Cowbridge with	n Llan	blethian			
Cowbridge - H Boundary Wal	•	reet - Number 8	3 - Woodstock Hous	e, NW	
Treasure		142			
Monument				OS Grid E	299269
Listed Building	✓	03.02.68	13214	OS Grid N	174747





C18 to C19 high wall of stone rubble with rounded rendered coping forms NW boundary wall to Woodstock House property, but also runs on the line of the medieval town wall whose footings are possibly incorporated here.

Cowbridge with Llanblethian

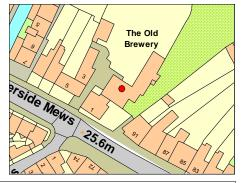
Cowbridge - High Street - The Old Brewery Building

 Treasure
 145

 Monument
 □
 OS Grid E
 299672

 Listed Building
 ✓
 03.02.71
 13198
 OS Grid N
 174600

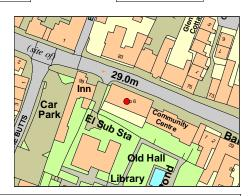




Part of former brewery building of C19 origins. Earlier C19 building shown on this site on tithe map. Later extensions to rear of building.

Cowbridge wit	h Llar	nblethian				
Cowbridge - H	ligh S	treet - The Old	Hall			
Treasure		136				
Monument					OS Grid E	299290
Listed Ruilding	✓	03.02.62		13230	N hird 20	174720

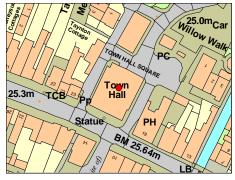




The Old Hall is a two-storey building with features dating from the C16 & early C17. The Old Hall was the property of the Edmondes family. Dr Benjamin Malkin (1776-1842), traveller and social reformer, also lived here. Much of the building has been altered the front elevation, for example, is overlaid with features in a C19 Tudor style.

Cowbridge wit	h Llar	nblethian			
Cowbridge - H	igh S	treet - Town Hall			
Treasure		143			
Monument				OS Grid E	299568
Listed Building	✓	03.02.69	13200	OS Grid N	174653





Cowbridge Town Hall was built between 1823-30 to the plans procured by the Reverend John Montgomery Traherne, and incorporating some of the cells of the former House of Correction moved from Cowbridge to Swansea in 1829. The building is constructed of ashlar stone with slate hipped roofs. Features include the square clock tower with pilasters and fluted frieze to front end, the tower surmounted by a square bellcot with cupola and crowning weathervane. Front clock face with the following inscription below: "This clock was presented to the Town by The Right Rev Edward Coplestone DD Bishop of Llandaff 1836".

Cowbridge with Lla			
Cowbridge - High S	Street - Town Hall - War M	lemorial	
Treasure	144		
Monument		OS Grid I	299559
Listed Building 🔽	03.02.70	22299 OS Grid I	
War memorial conspanes of fallen of	sisting of white stone statue both World Wars. Circa 19	ue of soldier in uniform	BIN 25.64m
Cowbridge with Lla			
	Street - Verity's Court - Co	bbled Paving	
3. 3	-	3	
Treasure	1648		
Monument		OS Grid I	299447
Listed Building		OS Grid I	174677
		Bank Po	TH STREET

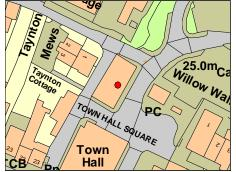
The only remaining cobbled paving in public use in Cowbridge. This example is located in the archway which leads to Verity's Court. The triangular blocks at the base of the wall were designed to keep carts etc. away from the wall.

Cowbridge wit	Llanblethian	
Cowbridge - T	Butts - Numbers 1 to 3	
Treasure Monument Listed Building	76 OS Grid E 299230 ✓ 03.02.01 22283 OS Grid N 174725	
Group of early	Bank Park (2) Park (2	29.0m
Cowbridge wit	Llanblethian	
Cowbridge - T	Butts - Town Walls	
Treasure Monument Listed Building	77 □ OS Grid E 299269 ■ 03.02.02 13181 OS Grid N 174615	
	Satisfies Couch House Couch H	Box

Earl Gilbert de Clare, Lord of Glamorgan, is thought to have directed in 1266 the building of protective walls round the boroughs of Cowbridge, Neath and Cardiff. The present walls in Cowbridge probably date from early C14.

Cowbridge wit	h Lla	nblethian					
Cowbridge - T	own l	Hall Square - Th	e Ins	stitute			
Treasure		146					
Monument					OS Grid	E 29	99578
Listed Ruilding	~	03.02.72		22295	NS Grid	N 17	74683





Well-detailed C19 building of group value with Town Hall. Circa 1895; originally 3 rooms. Extended to N to house billiard room. Built of local stone with bathstone dressings.

Cowbridge with Llanblethian	
Cowbridge - Town Mill Road - Rose Cottage - Including Forecourt Garden Walls	

 Treasure
 148

 Monument
 □
 OS Grid E
 299314

 Listed Building
 ✓
 03.02.74
 13232
 OS Grid N
 174579



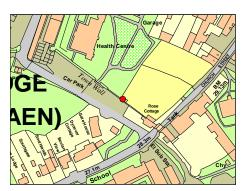


Two-storey whitewashed stone rubble cottage built against the line of or incorporating the structure of the medieval town wall which extends as far as the South Gate which Rose Cottage adjoins. Probably early C19.

Cowbridge with Llanblethian
Cowbridge - Town Mill Road - Rose Cottage, NW Garden Wall

1662 **Treasure** 299300 **Monument** OS Grid E **V** 03.02.73 13233 **Listed Building** OS Grid N 174600





These appear to be in part C18 or C19 garden walls built on the line of the medieval town walls, probably incorporating the medieval town walls in the foundations and possibly in their own walling.

Cowbridge with Llanblethian

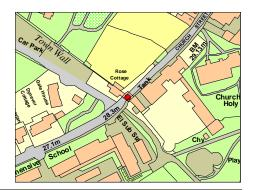
Cowbridge - Town Mill Road - South Gate (Porth y Felin)

83 Treasure

21/2036/GM094 (GLA)RG **Monument V** OS Grid E

299326 **~** 03.02.08 13183 **OS Grid N** 174573 **Listed Building**

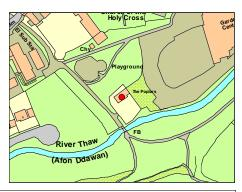




Extremely rare example of medieval town gate in Glamorgan. In 1266 Earl Gilbert de Clare Lord of Glamorgan, is thought to have directed the building of protective walls round the boroughs of Cowbridge, Neath and Cardiff. Present gate possibly dates from early C14 with later repairs in 1805 and 1862. The South Gate is the only surviving gateway of the original walled town. Originally vaulted with an upper floor or garderobe.

Cowbridge wit	n Lian	ibiethian						
Cowbridge - To and Gate	own M	/lill Road - Th	e Popla	rs Inc. Gard	den Wall			
Treasure		149						
Monument		1			OS Gri	id E	299413	
Lietod Ruildina	~	03.02.75		13235	NS Cri	id N	174497	





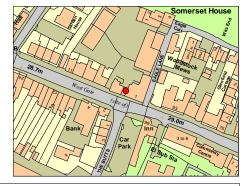
Early C19 two storey stone built house. Front & rear gardens are surrounded by a stonewall with a C19 iron gate to the front and stone stile to the rear.

Cowbridge with Llan			
Cowbridge - Westga	te - Number 1 and 3		
Treasure	151		

 Monument
 □
 OS Grid E
 299248

 Listed Building
 ✓
 03.02.77
 13236
 OS Grid N
 174756





Two storey stone built former Inn, assembly room, and school constructed during C17 and C18. Described in 1767 as the Spread Eagle Inn, by 1805 it was in use as the Eagle Academy, which counted amongst its pupils Dean Howell, Judge Gwilym Williams and, probably, General Nott. The assembly room was possibly the "new assembly room" in which John Wesley preached in 1758.

Cowbridge wit	h Llar	blethian			
Cowbridge - W	/estga	ate - Number 2	1		
Treasure		153			
Monument				OS Grid E	299121
Listed Building	✓	03.02.79	132	37 OS Grid N	174808
	1			Pip BM 28.99	The state of the s
Early to mid C	19 two	o-storev stone	building with stu	uccoed cladding a	nd slate gabled roof
Cowbridge wit					
Cowbridge - W	/estga	ate - Number 3	4		
Treasure		155			
Monument				OS Grid E	299125
Monument Listed Building	✓	03.02.81	222		299125 174780

Early C19 two storey stone built house with pebbledash render and slate roof. Rounded arched doorway with fanlight.

Cowbridge with Llanblethian	
Cowbridge - Westgate - Number 4 - National Westminster Bar	nk

152 **Treasure Monument** OS Grid E **~** 03.02.78 13239 **Listed Building**





299217

174736

Mid C19 two-storey stone building with stuccoed cladding and slate gabled roof. Originally The National Provincial Bank, established in Cowbridge in 1835.

Cowbridge with Llanblethian

Cowbridge - Westgate - Police Station

157 **Treasure**

Monument ~ 03.02.83 22293 **Listed Building**

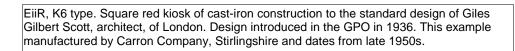
299090 OS Grid E 174786 OS Grid N





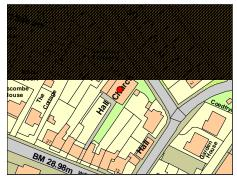
Two-storey police station building constructed of grey coursed stone with buff ashlar dressings. Perhaps of two periods, mid C19 and circa 1900. Similar in some ways to St. Nicholas Police Station, dated 1858.

Cowbridge with Lla	nblethian				
Cowbridge - Westg	gate - Police Station	- Water Pump			
Treasure	156				
Monument \Box			OS Grid E	299064	
Listed Building	03.02.82	22303	OS Grid N	174807	Ī
Well preserved C19	9 water pump made	of cast iron.	TCB MS A 1222 Gryystones	Police Sta	WESTG ATE
	inblethian gate - Telephone Box	x outside Hill Viev	w and		
The Haven					
Treasure	150				—
Monument			OS Grid E	299025	
Listed Building 🔽	03.02.76	13477	OS Grid N	174842	
			Aug Aug	TCB MS HE	ornibe usue a significant survivos de la constant d



Cowbridge with					
Cowbridge - We	estga	te - United Fre	e Church (Ramo	th Chapel)	
Treasure		154			
Monument				OS Grid E	299150
Listed Building	✓	03.02.80	13238	OS Grid N	174848





Originally Ramoth Baptist Chapel. Dated 1828 externally. Remarkably well-preserved interior of early C19 character.

Cowbridge with Llanblethian								
Llanblethian -	Caer	Dynnaf						
Treasure		1632						
Monument	✓	21/0894/G	M100	(GLA)		OS Gri	d E	298363
Listed Building						OS Gri	d N	174255





Iron age hill fort. A multivallate fort (possessing many ditches), apparently containing a village of six contiguous farmsteads, of Roman age, possibly developed from a univallate enclosure.

Cowbridge with Llanblethian

Llanblethian - Castle Hill - St. Quintin's Castle

71

Treasure Monument ✓

Listed Building

✓

21/2036/GM094 (GLA) 03.03.04 13146

OS Grid E 298914 **OS Grid N** 174177





Substantial remains of a medieval castle. Although known as St. Quintin's Castle after the first Lords of Llanblethian, The St. Quintin family were dispossessed in 1233 by Richard Siward, upon whose outlawry in 1245, the Castle passed to Richard de Clare, Lord of Glamorgan. Only the ruinous keep of C12 can be associated with the St. Quintin family. The gatehouse belongs with the newly fortified enclosure probably begun circa 1312 by Gilbert III de Clare, killed at Bannockburn in 1314. There are stylistic links with Caerphilly Castle. From C15 onwards Castle was used as a prison.

Cowbridge with Llanblethian

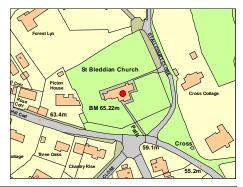
Llanblethian - Church of St. John the Baptist

 Treasure
 68

 Monument
 □
 0S Grid E
 298502

 Listed Building
 ✓
 03.03.01
 13144
 OS Grid N
 174026





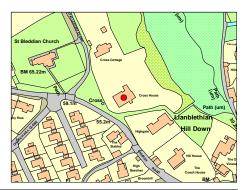
Medieval parish church with much surviving detail and fine tower. The earliest documentary evidence for the church is a charter of the mid C12 when the church was a possession of Tewkesbury Abbey. Evidence in the fabric of C12 origins, and work of C14. Tower said to have been built to the expense of Anne Neville, wife of Richard III, 1477, and has stylistic links with Devon or Somerset.

Cowbridge wit	h Llaı	nblethian				
Llanblethian -	Chur	ch Road - Ro	adside Cross	;		
Treasure		69				
Monument					OS Grid E	298565
Listed Building	✓	03.03.02		13145	OS Grid N	173976
	III			Francisco Constitution of Cons	St Bleddian Church	

Remains of roadside cross. Medieval origin. Stump of square shaft in square socket on base of three restored square steps. Sides of socket retain traces of arcading.

Cowbridge with	h Llan	blethian			
Llanblethian -	Cross	House / The	Cross		
Treasure		1629			
Monument		1		OS Grid E	298,586
Listed Building				OS Grid N	173,984





A building of Victorian appearance, the core of which was a cottage of 1806. Two wings were added in the 1850's and 1890's.

Cowbridge with Llan	blethian		
Llanblethian - Facto	ry Road - Woollen Factory		
Treasure	1634		
Monument		OS Grid E	298531
Listed Building		OS Grid N	173750
		Oak Hill House	Taciory House Curload Curload
looms and mill-whee	red mill. A low building which el are now in the Museum of , documented from C14.	housed two looms Welsh Life, St Fag	, powered by water. The ans. This is the possible
Cowbridge with Llan	blethian		
Llanblethian - Facto	ry Road - Workers Cottages		
Treasure	2472		
Monument		OS Grid E	298522
Listed Building		OS Grid N	173810
		Oak Hill House	Nestciif Causeway House Causeway House Recountry Andre Causeway House Ca

Interesting cottages associated with the wool factory on the opposite side of the river.

Cowbridge wit	h Llar	nblethian					
Llanblethian -	Great	House with F	orecourt V	Valls and Ga	ate Piers		
Treasure		72					
Monument					OS Grid E	298889	
Listed Building	✓	03.03.05		13424	OS Grid N	173935	
Fine and well fireplace. Initia				Landel Hose		e, and 1710 on yer.	
Cowbridge wit	h Llar	nblethian					
Llanblethian -	Hill H	ouse					
Treasure Monument Listed Building		1630			OS Grid E OS Grid N		
Love building				3.17	Cross House	Path (um) Lianblethian Hill Down The God Coach Neese By	23.2m LI Sad Sa (LI Sada Sa

Original building has date of 1726. Central stairs, well proportioned rooms on both sides. The veranda is Victorian. The south-west wall is slate-hung. Ownership and occupancy is well-documented from the late C18. A well proportioned Georgian house.

Cowbridge wit	h Lla	nblethian			
Llanblethian -	Kings	scombe			
Treasure		73			
Monument				OS Grid E	298735
Listed Building	✓	03.03.06	22306	OS Grid N	173780
			Windsor	Ley's Cottage	Belgrave Trecregyn





Early C19 two storey stone built former farmhouse, retaining most of its character. Stucco to main elevations, with shallow pitched slate roof and rendered chimneystacks.

Cowbridge wit					
Llanblethian - Porth y Green					
Treasure		1633			
Monument				OS Grid E	
Listed Building				OS Grid N	ı





Victorian features on a Georgian core, unpretentious, solid, domestic building. Two carved heads, possibly from the castle are incorporated into the rear of the main gateway.

Cowbridge wit					
Llanblethian -	St. Quintin's House				
Treasure	1631				
Monument			OS Grid E		
Listed Building			OS Grid N		
windows. The	house. The South-fa stone terrace outside ntains a vaulted cellar	the house gives w	ay to lawned g		Can Cand
Cowbridge with	h Llanblethian				
-	Telephone Box near I	Brook Cottage			
Treasure	75				
Monument			OS Grid E	298801	
Listed Building	03.03.08	13478	OS Grid N	173862	
		.0m	Llanblethia House	Gerynant Gerynant	it days

GviR, K6 type. Square red kiosk of cast-iron construction to the standard design of Giles Gilbert Scott, architect, of London. Design introduced in the GPO in 1936. This example manufactured by W McFarlane & Co Ltd. Saracen Foundry, Glasgow, and may date from around 1950.

Cowbridge with	th I lanhlethian		
	House and Number 2 Including	Forecourt	
Treasure	74		
Monument		OS Grid E	298749
Listed Building	✓ 03.03.07	22305 OS Grid N	173872
Wall preserve	ed early-to-mid C19 two storey s	Be	Playing Fie Old Orcha House Playing The Conservation Playing To Conservation
Cowbridge with	ree houses, now two.		
Outlying - Brea	ach Farm House		
Treasure	70		
Monument		OS Grid E	297102
Listed Building	✓ 03.03.03	13391 OS Grid N	173542
			ON Breast Part

A two-unit, one-and-a half storey house with symmetrical front. A good example of an early gable chimney house, rare in Glamorgan.

Cowbridge with Llanblethian					
Outlying - Crossways House					
Treasure		1627			
Monument				OS Grid E	297239
Listed Building				OS Grid N	174223





Rebuilt in the 1890's and refurbished in 1917-1920. The core of this house is Tudor. Between the 1930's to 1950's, was used as a hospital - a glass-fronted ward remains.

Cowbridge with Llanblethian								
Outlying - Marlborough Grange								
Treasure		1628						
Monument						OS Gri	d E	297452
Listed Building						OS Gri	d N	173768



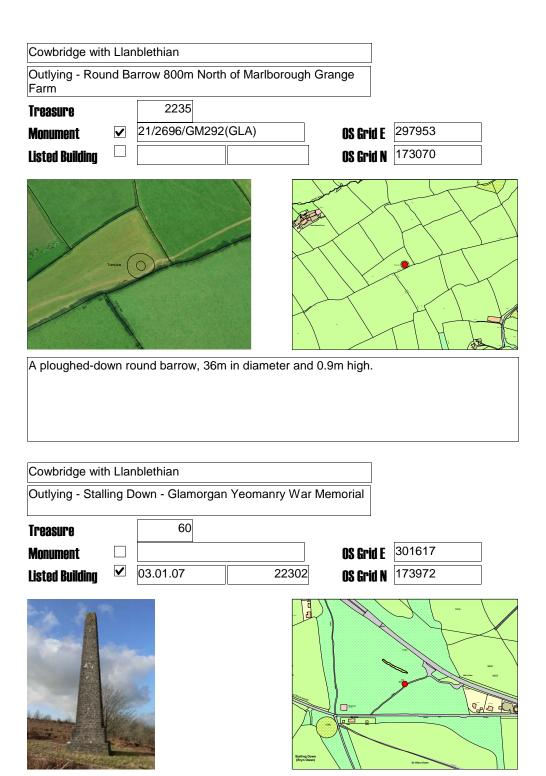


Substantial late-Georgian farmhouse. The western part of this substantial building is slate-hung, and three storeys. The more recent, eastern section of two storeys consisting of taller rooms is late Georgian, early Victorian. The porch exhibits a crest above the doorway. The farm buildings are solid / dressed stone, dating from the Victorian times.

Cowbridge with Llar	nblethian		
Outlying - Newton H			
Tnooguno	1643		
Treasure Monument	1040	OS Grid E	300106
Listed Building		OS Grid N	176343
Liotou Dullulliy	- 70	JO UI IU N	
		Newton Para Prysials Farm	OB46
Gentry house, possi	ibly early C19 or earlier.		
Cowbridge with Llar	nblethian arrow (1) North of Breach Fa	arm	
Treasure	2231		007005
	21/1217/GM104 (GLA)	OS Grid E	297025
Listed Building		OS Grid N	173874
One of a group of five	ve barrows, c.46m in diame	ter and 0.8m high, sp	pread and mutilated.

Cowbridge with	h Llar	nblethian		
Outlying - Rou	nd Ba	arrow (2) North of Breach farm	١	
Treasure		2232		
Monument	~	21/1217/GM104 (GLA)	OS Grid E	296929
Listed Building			OS Grid N	173780
		ve barrows, spread and ditchle by a modern road.	ess, 54m in diamer	ter and 0.7m high,
Cowbridge with	h Llar	nblethian		
		arrow (3) North of Breach Farr	n	
Treasure		2233		
Monument	✓	21/1217/GM104(GLA)	OS Grid E	297133
Listed Building			OS Grid N	173849
One of a group	of fi	ve harrows, spread and mutils	atad a 15m in diam	actor and 2.2m high

One of a group of five barrows, spread and mutilated, c.45m in diameter and 2.3m high, mutilated by a field boundary on the E and by road-widening on the S.



Prominently sited war memorial to fallen of Great War. Memorial in the form of a stone obelisk with inscription "To the immortal memory of those officers, NCOs and men of the Glamorgan Yeomanry who fell in the Great War". Circa 1920.

Cowbridge with Llanblethian
Outlying - Stalling Down - Llanquian Castle

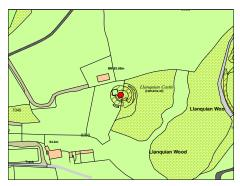
Treasure 1641

Monument ✓ 21/1215/GM225 (GLA)

Listed Building

OS Grid E 301900 **OS Grid N** 174405





Earth and stone mound, 30 metres in diameter and 2 metres in height, with associated platforms indicating earlier houses. Also includes the possible site of the Chapel of St. James in one of the farm buildings. Evidence for this is the East-West alignment of the building with elaborate roof timbers. Known to be the castle of the Nerber family

Cowbridge with Llanblethian

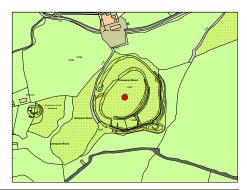
Outlying - Stalling Down - Llanquian Wood Camp

Treasure 1642

OS Grid E 302152 **OS Grid N** 174479

Listed Building





Hill fort with two widely spaced sets of defences. The outer enclosure is circular, 165 metres in diameter, with two entrances. The inner enclosure is oval in plan, 140 metres by 87 metres.

Cowbridge with Llar	blethian		
Outlying - Stalling D			
Treasure	2234		
Monument 🗹	21/0079/GM230(GLA)	OS Grid E	301165
Listed Building \Box		OS Grid N	174900
725	Taraka Taraka	Springty Spr	Trumulus B

A circular mound, 13.7m in diameter and 1.8m high, damaged by a recent ditch and road on the N & E.