


# Vale of Glamorgan



#### Heritage Treftadaeth LOTTERY FUNDED ARIENNIR GAN Y LOTERI

VALE of GLAMORGAN







CADW



## **Civic Trust for Wales**



Heritage Lottery Fund Suite 5A, Hodge House, Guildhall Place, Cardiff, CF10 1DY

Directorate of Economic and Environmental Regeneration, Docks Office, Barry Dock, Vale of Glamorgan, CF63 4RT

Conservation and Design Team, Docks Office, Barry Dock, Vale of Glamorgan, CF63 4RT

CADW Welsh Assembly Government Plas Carew Unit 5/7 Cefn Coed Parc Nantgarw Cardiff CF15 7QQ

Barry Community Enterprise Centre Skomer Road, Barry CF62 9DA

Civic Trust for Wales 3rd Floor, Empire House, Mount Stuart Square Cardiff CF10 5FN

The Penarth Society 3 Clive Place, Penarth, CF64 1AU

# Vale of Glamorgan County Treasures

#### Foreword

For many years now the recording and protection afforded to the historic environment has been bound within the provisions of a number legislative Acts of Parliament. Indeed, the Vale of Glamorgan has over 100 Scheduled Ancient Monuments, over 700 Listed Buildings and 38 Conservation Areas that are afforded statutory protection by legislation.

However, this system of statutory recognition, by its nature, only takes account of items of exceptional significance. Often there are locally important buildings that although acknowledged not to be of 'national' or 'exceptional' importance, are considered key examples of vernacular architecture or buildings, which have an important local history. It is these buildings which are often the main contributors to local distinctiveness, but which have to date, remained un-surveyed and afforded little recognition or protection.

The original County Treasures project was published by the then South Glamorgan County Council in the late 1970's. It was conceived as a locally adopted inventory of 'special features' in the former County area.

However, as a result of local government restructuring, the changes to local authority boundaries, as well as changes in responsibilities and funding mechanisms the survey was never completed, and as a consequence was not comprehensive in its coverage.

In the three decades that have passed since the original survey was attempted, the loss of a number of local buildings and landmarks, and the redevelopment of unprotected sites make the County Treasures project as relevant today as it was then. This publication is the culmination of the efforts of many individuals and groups who have been generously giving of their knowledge, time and commitment over a nearly ten year period, and without whom the County Treasures project would never have been possible. To all those involved, I extend my heart felt thanks in recognition of a job well done.

We should be proud, therefore, that this version of the County Treasures survey is complete, robust and comprehensive. It is in another respect even more valuable than its predecessor, in that this Inventory has not been compiled by the local authority, but by the communities of the Vale themselves.

Each of the 27 community areas within the Vale were surveyed by a volunteer workforce of local people, teachers, history society members, local Councillors and other interested individuals, who gave willingly and freely of their time to reveal and record the very many items that could conceivably be of architectural and historic interest; and which, further to detailed scrutiny, research and qualification, were considered worthy of inclusion. This inventory, therefore, more than any other provides an account of what is considered of local importance by local people.

The complete Treasures Inventory contains some 1200 entries. It contains a schedule giving the name of each treasure, its description, its current means of statutory protection (where relevant), a grid reference, map and photograph.

This 2007 Inventory should not however be seen as a 'final product', and although it indeed provides an excellent account and record at a fixed point in time, it also provides a framework for future additions and amendments, as more or new buildings become apparent, new information or change occurs.

It is hoped that the Vale of Glamorgan County Treasures Inventory will serve several purposes:

- It will stimulate local, and wider interest, and promote care and maintenance of identified treasures.
- It will act as a valuable educational resource, perhaps allowing local schoolchildren to research locally as well as nationally significant events and buildings.
- It will ensure that treasures are fully regarded in the planning process where they are threatened by development pressures.
- It will stimulate protectionist policies within forthcoming development plans and perhaps the recognition of further areas for statutory designation.

The Vale of Glamorgan Council, Cadw, The Civic Trust for Wales, The Penarth Society, and The Vale Council for Voluntary Services have supported this project.

Every attempt has been made to ensure that this document is as accurate as possible. The survey was undertaken between 2002 and 2007.

All content is © copyright of the Vale of Glamorgan Council and all rights are reserved.

All maps are © Crown copyright and all rights are reserved. Published by the Vale of Glamorgan Council under Licence No. 100023424 2007.

#### Rhagair

Ers llawer o flynyddoedd bellach, mae'r gwaith o gofnodi ac amddiffyn yr amgylchedd hanesyddol yn cael ei reoli o dan amodau nifer o ddeddfau seneddol. Mae dros 100 o Henebion Rhestredig, dros 700 o Adeiladau Rhestredig a 38 o Ardaloedd Cadwraeth ym Mro Morgannwg sy'n cael eu hamddiffyn o dan y gyfraith yn y modd yma.

Serch hynny, mae'n anochel bod system fel hon sydd wedi'i seilio ar gydnabyddiaeth statudol, yn rhoi ystyriaeth i eitemau o bwysigrwydd eithriadol yn unig. Mae hynny'n golygu bod llawer o adeiladau lleol sydd, er nad oes ganddynt unrhyw statws cenedlaethol nac eithriadol, yn dal yn nodedig am eu pensaernïaeth frodorol neu'n bwysig i hanes yr ardal. Yn amlach na pheidio, dyma'r union adeiladau sy'n rhoi cymeriad i ardal er na ddaeth neb i'w hadolygu erioed ac nad oes ganddynt fawr o statws na chynlluniau ar gyfer eu gwarchod.

Hen Gyngor Sir De Morgannwg oedd yn gyfrifol am brosiect gwreiddiol Trysorau'r Sir a gyhoeddwyd ar ddiwedd y 1970au. Bwriad y prosiect oedd llunio rhestr leol o'r holl nodweddion arbennig rhwng ffiniau'r hen sir.

Serch hynny, bu ad-drefnu llywodraeth leol, newid ffiniau awdurdodau lleol a newid cyfrifoldebau staff a threfniadau nawdd yn rhwystr i'r gwaith, ac am na chafodd yr arolwg ei gwblhau erioed, mae'r rhestr yn bell o fod yn gyflawn.

Yn ystod y tri degawd ers cynnal yr arolwg gwreiddiol, mae nifer o adeiladau a nodweddion lleol amlwg wedi diflannu, a safleoedd diamddiffyn wedi'u datblygu, sy'n golygu bod y prosiect yn fwy perthnasol heddiw nag erioed. Ffrwyth ymdrech nifer o unigolion a grwpiau ymroddgar a fu'n rhoi'n hael o'u hamser a'u gwybodaeth am bron i ddeng mlynedd, yw'r cyhoeddiad hwn. Heb eu cymorth, ni fuasai'n bosibl cynnal prosiect Trysorau'r Sir o gwbl, a hoffwn ddiolch o galon i bawb am ddod i ben â'r gwaith mor dda.

Mae pob rheswm i ni fod yn falch o'r fersiwn cyflawn, cadarn a chynhwysfawr hwn o'r arolwg ar Drysorau'r Sir. Mae'n fwy gwerthfawr fyth na'r un flaenorol hefyd am mai cymunedau'r Fro eu hunain a fu'n ei lunio'n hytrach na'r awdurdod lleol.

Cafodd pob un o'r 27 cymuned yn y Fro ei hadolygu gan dîm gwirfoddol o bobl leol, athrawon, aelodau cymdeithasau hanesyddol, Cynghorwyr lleol a rhai eraill â diddordeb yn y maes. Rhoesant yn hael o'u hamser heb dâl er mwyn dod o hyd i'r holl eitemau a allai fod o ddiddordeb pensaernïol neu hanesyddol, a'u cofnodi. Cafodd y rhai teilwng eu hychwanegu at y rhestr ar ôl llawer o waith ymchwil ac archwilio manwl. Dyma'r rhestr felly sy'n adlewyrchu orau'r eitemau sydd o bwys gan bobl yn eu hardaloedd eu hunain.

Mae 1200 o eitemau i gyd ar y rhestr drysorau gyflawn. Mae pob cofnod yn cynnwys enw'r eitem, disgrifiad ohoni, y ddarpariaeth sydd ar gael o dan y gyfraith ar gyfer ei gwarchod (pan fo hynny'n berthnasol), cyfeirnod grid, map a llun.

Serch hynny, ni ddylid ystyried rhestr 2007 yn rhestr gyflawn o bell ffordd. Er ei bod yn adroddiad ardderchog ar y sefyllfa ar adeg benodol, mae'n bwysig ei gweld hefyd fel fframwaith ar gyfer addasu'r rhestr wrth i'r sefyllfa newid neu i adeiladau neu wybodaeth newydd ddod i'r golwg.

Rydym yn gobeithio y bydd rhestr Trysorau Sir Bro Morgannwg yn:

- ennyn diddordeb y gymuned leol a'r gymuned ehangach yn y trysorau hyn ac yn annog pobl i ofalu amdanynt a'u cadw mewn cyflwr da.
- helpu'n sylweddol gydag addysg plant ysgol drwy roi cyfle iddynt ymchwilio i ddigwyddiadau ac adeiladau sydd o bwys lleol yn ogystal â chenedlaethol.
- sicrhau bod pob ystyriaeth yn cael ei rhoi i'r trysorau wrth gynllunio pan fo perygl i waith datblygu amharu arnynt.
- atgyfnerthu'r polisïau gwarchod yn y cynlluniau datblygu nesaf a helpu i sicrhau bod mwy o ardaloedd yn cael eu dynodi'n statudol.

Mae Cyngor Bro Morgannwg, Cadw, Ymddiriedolaeth Ddinesig Cymru, Cymdeithas Penarth a Chyngor Gwasanaethau Gwirfoddol y Fro i gyd wedi cefnogi'r prosiect hwn..

Gwnaethpwyd pob ymgais i sicrhau bod y ddogfen hon yn fanwl gywir.

Mae pob map yn cael ei ddiogelu gan hawlfraint y Goron (H) a chedwir pob hawl. Cyhoeddwyd y ddogfen gan Gyngor Bro Morgannwg o dan Rif Trwyddedu 100023424 2007.

#### **List of Contributors**

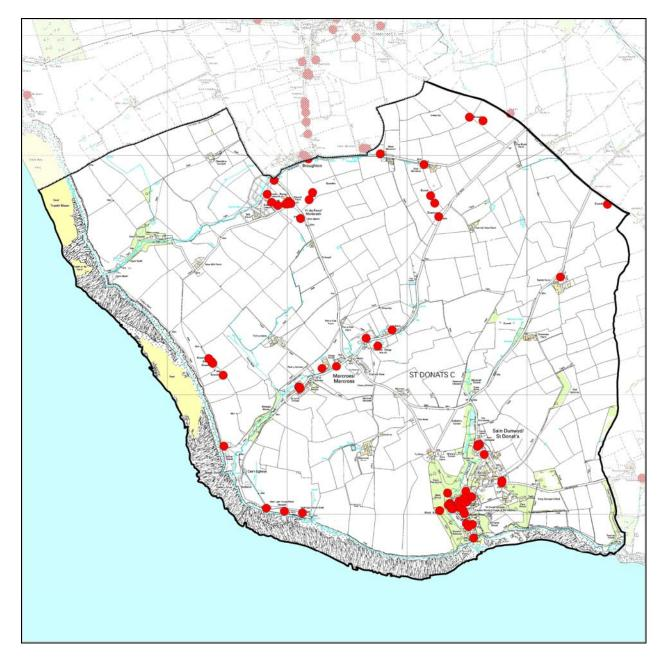
Steering Group	Ray Caple (Chairman) Audrey Poole Graham Robertson Richard Cole Nick Lloyd Gareth Kiddie
Community	Volunteer Correspondent
Barry	Alun Thomas
	Gerald Gracey-Cox
	Peta Goodwin
	Paul Goodwin
Colwinston	Robert Gwyn Thomas
Cowbridge	Stan Lane
Dinas Powys	Dr.Peter Elmes
	Betti Digby
	Robin Digby
Ewenny	Cllr.Guy Shackell
	Cllr.Lyn Ware
Llancarfan	John Gunson
Llandough	Cllr.Michael Edwards
	Cllr.Brian Hill
Llandow	Robert Gwyn Thomas
Llanfair	Hilary Thomas
Llangan	Ray Caple
Llanmaes	Nigel Williams
Llantwit Major	Vivian Kelly
	Lyn Rees
Michaelston-le-Pit	Joanne Powell
Penarth	Dr.Sam Romaya
	Audrey Poole
	Bill Simpson
	Diana Mead
	Mike Evans
Pendoylan	Dr.Edward Coles
	Dr.Lisa Coles

Penllyn	Ray Caple
	Brian Gillard
	Cathie Brooks
	Ann Jarvis
Peterston-super-Ely	Dennis Nottage
	Mike Ponting
Rhoose	Barry Atkinson
St.Athan	Barry Atkinson
St.Brides Major	Cllr.Pat Bevan Morgan
	Cllr.Kathleen Mepham
	Cllr.Peter Mepham
St.Donats	John Morgan
St.Georges & St.Brides	Maureen Glover
St.Nicholas	Wendy Lowe
	Suzanne Palmer
Sully	Cllr.Raymond Cox
	Cllr.Janice Bolland
Welsh St.Donats	Liam Ginn
	Vicky Pearce
Wenvoe	Stephen Jones
Wick	Cllr.Philip Thomas
	Pauline Thomas
Other contributors	Lindsay Cuddy
	Sue Gell
	Oliver Leonard
	Gareth Scott
	Bev Searle
	Peter D J Thomas
	Janet West
	Chris Williams

### **Explanation of entries**


Community	
Treasure name	Treasure reference
Treasure     Monument       Monument     Monument reference       Listed Building     VoG ref     Cadwing	OS Grid E
Photograph	Мар
Summary description	

Community	The community in which the treasure can be found
Treasure Name	The name of the treasure. This is broken down to include the locality,
	the street and the individual building where applicable.
Treasure	Unique reference number for each treasure.
Reference	
Monument	Reference number given to scheduled monuments by Cadw.
Listed Building	Reference numbers given to listed buildings by the Vale of Glamorgan
	Council and Cadw.
OS Grid	The eastings and northings of each treasure.
Photograph	A photograph of each treasure.
Мар	A map of each treasure.
Summary Description	A brief description of each treasure.









Fine church of C12 origins with later C13 & C14 additions. Church comprises, nave, chancel, South porch, and unbuttressed West tower with saddleback roof, single plain bell chamber openings. Other features include; original trefoiled single lancets to chancel, Norman South door, Norman chancel arch and large tub font.

St Donats				
Marcross - Church on the Remains of the		Churchyard - Sundial		
Treasure	1094			
Monument		OS Gr	<b>rid E</b> 292104	
Listed Building 🔽	19.03.03	13304 <b>os g</b> r	rid N 169059	
		Holy Trinity Holy Trinity Church	51.2m 50 9 9 9 9 9 9 9 9 9 9 9 9 9 9 9 9 9 9	Headow
capped by a bronze	sundial probably of	, consisting of base and f C18 origin. The bronze Optician, 2 Clare Street, F	sundial at the top is	ft and

St Donats				
Marcross - Church o Churchyard Wall, Ga	of the Holy Trinity Churc ate Piers and Gates	h - South East		
Treasure	1095			
Monument 🗌		OS	Grid E	292105
Listed Building 🔽	19.03.02	13305 <b>OS</b>	Grid N	169047
		Control Holy Trin Church Church Burged poor roo con	ity n fr	S1 2m SD SD SD SD SD SD SD SD SD SD
south porch of the ch	rd wall with coping of ro hurch there is a pair of ( with rounded ashlar co	C19 iron gates fla		

St Donats				
Marcross - Me Road)	dieva	al Earthworks (1 of 2 Sites	Split by Llan	
Treasure		245		
Monument	✓	21/3232/GM361 (GLA)	OS Grid E	292620
Listed Building			OS Grid N	169477
Medieval Village (an of) Saudo	Port	Car Parante Parante Parante	American Farm	
rural settlemen	it & w	/larcross Grange were prev /ere scheduled as such. Ho larcros to the monks of Ne	owever, site comprise	es a monastic grange,

St Donats			
Marcross - Medieva Road)	al Earthworks (2 of 2 Sites	s Split by Llan	
Treasure	2363		
Monument 🗸	21/3288/GM375 (GLA)	OS Grid E	292751
Listed Building $\Box$		OS Grid N	169402
Prove	t 137 Bit 0.5m	Marcross	
	Marcross Grange were prevere scheduled as such. H		
aiven by Philip do N	larcros to the monks of N	eath c1180-90. See al	so 245.

St Donats					
Marcross Castle - H	High Wall				
Treasure	249				
Monument		OS G	rid E 29	92284	
Listed Building 🔽	19.03.04	13306 <b>OS G</b>	rid N 16	69227	
			Putly domen and 2014		arcross arcroes)

High wall comprising remains of Marcross Castle and bounding part of South West end of farmyard at Village Farm. The stretch of medieval walling comprises remains of the South West curtain wall of Marcross Castle. Stretch of high wall of stone rubble with blocked arched light to former first floor hall. Probably formerly a tower at South angle. The moated dwelling and enclosure comprising the former Marcross Castle was the local seat of the Vanne family who had inherited through marriage a moiety of Marcross and who held it until the death of the last of the male line in 1694.

St Donats			
Marcross Castle - F	Remains of Marcross	Castle	
Treasure	2164		1
Monument 🗌		OS Gr	id E 292333
Listed Building 🔽	19.03.05	13307 <b>OS Gr</b>	id N 169215
			Marcross (Marcroes)

Free standing outbuilding at Village Farm incorporating remains of Marcross Castle. The moated dwelling and enclosure comprising the former Marcross Castle was the local seat of the Vanne family who had inherited through marriage a moiety of Marcross and who held it until the death of the last of the male line in 1694.

St Donats						
Monknash - Church	Farm House					
Treasure	259					
Monument 🗌				OS Grid E	292012	]
Listed Building 🔽	19.04.02	1	3310	OS Grid N	170614	]
			Rash Farrie Grange Nans of Charles Barrie Tithe Barrie Manager State Barrie Manager State Barrie	Church Farm	Cisrch Farm 77 im 78 or 80 or	

A C16 house with external fenestration of the C18. Rendered, slate roof, three-square stacks. Two-storey, six windows, sashes in exposed frames, mostly with glazing bars. Plain door under later gabled porch. Internally the hall retains it fine oak beamed ceiling, one beam being roll moulded and, at the side of the central fireplace, a winding stone stair.

St Donats					
Monknash - Church	Farm House - G	arden Wall			
Treasure	2355				_
Monument			OS Grid E	292030	
Listed Building 🔽	19.04.03	83481	OS Grid N	170597	]
Probably early C19 a	and contemporary			Church Farm 77.1m 66 66 Monknash Yr As Fawr) 0 Farmhouse.	

St Donats			
Monknash - Church	n Farm House - Outhouse	e Range to South	
Treasure	2356		
Monument		OS Grid E	292004
Listed Building 🔽	19.04.04	83483 <b>OS Grid N</b>	170590
		Church Farm	Church Farm 77.1m 77.1m 0P 0P 0P 00.2m Monknash (Yr As Fawr)
Probably mid C19 a Monknash Estate of	nd a part of the general in which it forms part.	mprovements to Churcl	h Farm and the


St Donats					
Monknash - Churc	ch of St. Mary				
Treasure	253				
Monument 🗌			OS Grid E	292111	
Listed Building 🔽	19.04.01	13311	OS Grid N	170472	
			A Monknash (Yr As Faw) St Mery's Chur 0044	20 C2 DARD 3 day C2 DARD 3 day C2 C2 DARD 3 day C2 C2 DARD 3 day C2 DARD 3 day C2	
Small church of No	orman origin. Circa	1130 the whole for	ee of Aissa (N	Ionknash), with the	

Small church of Norman origin. Circa 1130 the whole fee of Aissa (Monknash), with the Church and all its belongings, was granted to the Abbey of Neath which then established a grange at Monknash. Church comprises: nave, chancel, South porch, and crude stone bellcote at West end. Norman features include chancel arch and round-headed window with torus moulding to North wall of chancel. Other windows are C16 & C17.

St Donats							
Monknash - P Wall	lough	and Harrow Inr	n - Includin	g Front G	arden		
Treasure		258					
Monument					OS Grid E	291986	]
Listed Building	✓	19.04.07		13312	OS Grid N	170592	]
Contract of the second	1			8368	Now.		



Probably of medieval origin and may embody parts of former monastic buildings. Much altered and constructed of stonewalls with roughcast render, slate roof; eaves end gables with three stone stacks. Interior shows stop moulded ceiling beams and chamfered flat pointed stone doorframe. Chamfered Tudor arched doorway to the fireside, stone stairs. Altered in C17 into a typical Vale house.



The dovecote comprises a cylindrical stone structure, with remains of nesting boxes internally. There is an opening in northern part of wall but the structure is roofless. The dovecote forms part of the remains of the C13 agricultural buildings at Monknash. These comprise part of a grange of the Cistercian Abbey of Neath, founded in 1129-30 by Richard de Granville, who endowed the Abbey with his fee at Monknash at the same time. See also 1091.

St Donats			
Monknash - Remai Barn Cottage	ns of the Tithe Barn inclue	ding the Tithe	
Treasure	1091		
Monument 🔽	21/1659/GM143 (GLA)	OS Grid E	291921
Listed Building $\Box$		OS Grid N	170580
		Monknash (Yr As Fawr) Dovecore Tithe Barn (remains of)	Church Farm
	Cottage incorporates wal 13 agricultural buildings of		

of Neath. See also 1092.

St Donats		
Monknash - Ro	und Barrows NE of Church Farm	(1 of 2)
Treasure	250 21/2254/CM262 (CLA)	<b>AS Grid F</b> 292210
Monument	✓ 21/2354/GM262 (GLA)	
Listed Building		<b>OS Grid N</b> 170687
Two round barro	bws about 20 yards in diameter.	

St Donats				
Monknash - R	ound	Barrows NE of Church Farr	n (2 of 2)	
Treasure Monument Listed Building		2357 21/2354/GM262 (GLA)	OS Grid E OS Grid N	292182 170627
			Church Farm 77.1m 17.1m 18.00 19.00 10.00 10.00 10.00 10.00 10.00 10.00 10.00 10.00 10.000	Tamuli
Two round bar	rows	about 20 yards in diameter.		

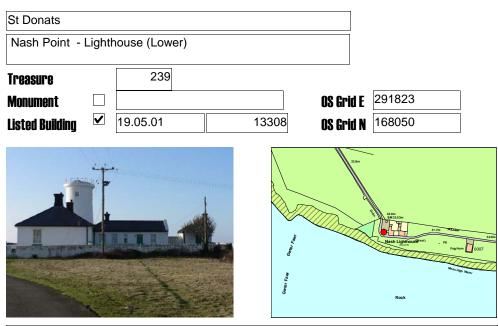
St Donats			
Monknash Forge			
Treasure Monument Listed Building	1093 19.04.06	OS Grid E 13315 OS Grid N	
			69.2m 59.00 69.2m 59.00 69.2m 59.00 69.4m 69.4m 69.4m 69.4m 69.4m 59.00 69.4m 59.00 69.4m 59.00 69.4m 59.00 69.4m 59.00 50 50 50 50 50 50 50 50 50 50 50 50 5
Village forge of la	te C18 to mid C19 origin. (	Dne storey with stone ru	ibble walls.

St Donats			
Monkton - Barrows	at Monknash East Farm (	1of 3)	
Treasure	255		
Monument 🗸	21/1657/GM109 (GLA)	OS Grid E	293222
Listed Building $\Box$		OS Grid N	170754
A circular mound, 1	6m in diameter and 0.4m h	high. A pair of larger b	arrows lie 150m to the

N. See also 2361 and 2362.

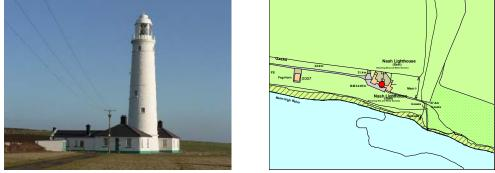
			_	
St Donats				
Monkton - Bar	rows at Monknash East F	arm (2of 3)		
Treasure	2361			
Monument	✓ 21/1657/GM109 (G	LA) <b>os gri</b>	d E 293196	
Listed Building		OS Gri	d N 170660	
One of a pair of See also 255 a	f barrows 34m in diameter and 2362.	er and 1.2m high. A small	ler barrow lies to the	south.

St Donats		
Monkton - Bar	rrows at Monknash East Farm (	3 of 3)
Treasure Monument Listed Building	2362 21/1657/GM109 (GLA) □	OS Grid E 293264 OS Grid N 170488
One of a pair of	of barrows, 33m in diameter and	1.0m high. See also 255 and 2361.



An application to display a light at Nash Point was submitted in 1830 by Thomas Prothero of Newport together with 439 ship owners and masters from the Bristol Channel. The lighthouses were built as a pair to display two lights (a high light and a low light). Joseph Nelson was the engineer and builder. Originally there was a single house attached to each tower, but a second house at this western tower had been added by 1851. The western lighthouse represents the original low light, which was taken out of use circa 1924. Its lantern was later removed. Includes keeper's cottages which remain intact.

St Donats						
Nash Point -	Lighth	ouse (Upper)				
Treasure		2165	 			
Monument				OS Grid	E	
Listed Building	$\checkmark$	19.05.03	13309	OS Grid	N	



Upper (East) Lighthouse and attached keepers' houses, walls and ancillary buildings. The lighthouse built circa 1832 with a circular tapering tower 37.2m in height, of tooled ashlar painted white. This lighthouse was taken out of operational use with the improvement of navigational equipment on shipping.

St Donats						
Nash Point - Lightho	ouse Fog St	ation				
Treasure	2208					
Monument				OS Grid E	29197	
Listed Building 🔽	19.05.02		18027	OS Grid N	16802	
			32.9m BH333.53m Nash Lightoose (down)	31.7m ULLIT (West) FS Fog 1 Mean /	32.0m	31.erg1 BM 32.07m Nearson

An ambitiously planned lighthouse complex, and a good example of a purpose-designed fog signal station of the later C19. Lined-out render, probably over stone, with flat roof. Two fog horns mounted on the roof, projecting from a metal drum and pointing South-west and South-east.

St Donats			
Nash Point - Rou	nd barrows (1 of 4)		
Treasure	2360		
Monument 🗸	21/1702/GM144 (GLA)	OS Grid E	291344
Listed Building		OS Grid N	169302
One of four barrow and 0.3m high.	vs N of Nash Point, consistin	g of a stony bank, 10	.7m overall diameter

St Donats				
Nash Point - R	lound	d barrows (2 of 4)		
Treasure Monument Listed Building		254 211/1702/GM114 (GLA)	OS Grid E OS Grid N	
One of four bar	rows	N of Nash Point, 14.6m in	diameter and 0.8m h	igh.

St Donats			
Nash Point - Round	I barrows (3 of 4)		
Treasure	2358		
Monument 🔽	21/1702/GM144 (GLA)	OS Grid E	291378
Listed Building $\Box$		OS Grid N	169262
One of four barrows	N of Nash Point, 12.8m in d	ameter and 0.6m h	igh.
Listed Building		OS Grid N	169262

St Donats	
Nash Point - Round barrows (4 of 4)	
Treasure     2359       Monument     ✓       Listed Building     □	OS Grid E 291464 OS Grid N 169161
One of four barrows N of Nash Point, 24.4m in diar	neter and 0.6m high.

St Donats							
Nash Point Ca	Imp						
Treasure		237		_			_
Monument	✔ 21/17	01/GM033 (	GLA)	OS Gr	id E	291469	
Listed Building				OS Gr	id N	168569	
				Real Provide American Science Provi			
Iron Age promo entrance. The					kampl	e of an inturne	d

St Donats							
Splott Farmho	ouse a	and adjoining	Granary W	ing			
Treasure Monument		1079			OS Grid E	294278	
Listed Building	✓	19.02.18		13316	OS Grid N	169982	
Farmhouse ar	nd adj	oining Grange	of C18 or	earlier origin	s. Whitewa	ashed stone front v	vall.

Farmhouse and adjoining Grange of C18 or earlier origins. Whitewashed stone front wall. Slate roof, three pebbledash stacks. On ground floor, three sash windows three panes wide, two to left of centre and one to right.

St Donats	
St. Donats - Cartref	
Treasure 2354	
Monument 🗆	<b>OS Grid E</b> 293589
Listed Building 🔽 19.02.17	83478 <b>OS Grid N</b> 168582
	2 Parc Cottages LB New Parc Cottages LB New Parc Cottages St.Sr LB St.Sr St.S

Built probably in the late C18 and then apparently very little changed externally until a major refurbishment in c2000 when the wing and outshut were rebuilt and it was entirely refeatured. The history and planning of this house are uncertain. The wing is said to be entirely new but the maps show one of similar footprint, including the Tithe Map of 1848.

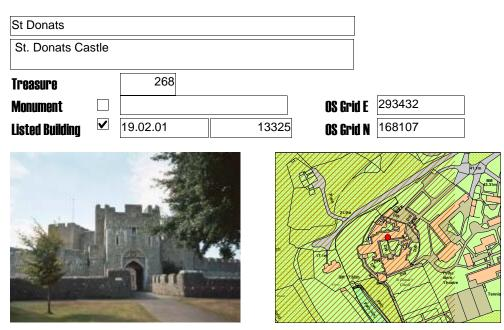
St Donats					
St. Donats - Church of	St. Donat				
Treasure	267				
Monument 🗌			OS Grid E	293362	
Listed Building 🔽 19	.01.01	13329	OS Grid N	168070	
1 The			maschus		

Fine church of C12 origins with additions up until C16 and early C20 restoration. Church building comprises nave with North porch, chancel and Stradling Memorial Chapel on North West side, South West tower. Features include; Norman font with two rows of small-scale pattern and with tall conical wooden cover at base of tower, chancel with piscina and bracket, late C17 and C18 wall memorial tablets in nave. C16 Lady Chapel converted to Stradling Chapel in late C16 contains three painted family portrait memorials of circa 1590, commissioned by Sir Edward Stradling in commemoration of three different generations of the Stradling family. The Chapel also contains a tomb and sculptured memorials of the Stradling family. The pulpit is of circa 1907 to design of G E Halliday, the architect responsible for supervising the C20 restoration.

St Donats	
St. Donats - Old Forge	
Treasure   276     Monument	OS Grid E 293582 OS Grid N 168564
	Bogger serving 5002 Bogger serving Bogger s
Site of the old forge ca. 1700.	

ĺ.

St Donats					
St. Donats - Old Re	ctory				
Treasure	278				-
Monument 🗌			OS Grid E	293337	
Listed Building 🔽	19.01.06	13333	OS Grid N	168175	
		Cerri H West We	ancome jod		
stone surrounds. The connected to the upp	nouse in ruin. The central e South parlour with gab per chamber by a lateral er above the parlour. The	led chimney a stone stair bu	and dresse uilt in proje	ed stone window ection with house	s is s a
St Donats					
St. Donats - Royal N	Mail Post Box				
Treasure	273				
Monument 🗌			OS Grid E	293591	1
Listed Building			OS Grid N	168583	
		Llys Weirydd	Carror Carror The Odd Forge The Heim Lysmaen	ParcCottages	ttage 50.9m
Victorian wall mount	ed post box still in use.				



C12-C14 stone castle enclosed by battlemented curtain wall and enlarged and converted in the C16-C17 into a great house. Formerly the home of the famous Stradling family purchased by the American millionaire W. R. Hearst c.1925 who added many antiquities including a hammer beam roof from Bradenstoke Priory and part of the medieval nave roof from Boston Church. It is now the United World College of the Atlantic attended by students from many parts of the world.

St Donats					
St. Donats Castle -	Art Department of	Atlantic College	e		
Treasure	1086				
Monument 🗌	ł		OS Grid E	293585	
Listed Building 🔽	19.02.08	13324	OS Grid N	168050	
	T. B.	Du		41./m BM A3.31m	
C18 to C19 possibly Building has stone					

Converted to use as art workshops later in C20.

St Donats	
St. Donats Castle - Atlantic College - Music Department	
Treasure       1084         Monument       □       OS Grid E       293426         Listed Building       ✓       19.02.05       13321       OS Grid N       168058	
Formerly one of the outbuildings at St Donat's Castle House Farm. One storey and attic constructed of stone rubble walls with slate roof, small stone stack and wavy red tile ridge C18, possibly earlier origin, later C20 renovation and conversion to college music department.	
St Donats St. Donats Castle - East Boundary wall	
Image: Constraint of the system of the sy	
	age

Pitcher House Top Lodge Top Lodge Top Lodge Top BM 53.06m Parc Wood

Probably mostly C18 and C19 but some of it is on the line of C16 walls, parts of which may be included in the present structure.

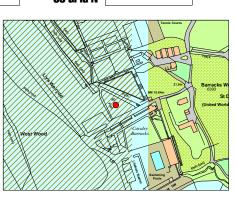
St Donats				
St. Donats Castle -	Former Forecour	t Stables		
Treasure	1085			
Monument 🗌			OS Grid E	293428
Listed Building 🔽	19.02.06	13322	OS Grid N	168032
			Dow Bar	Bh
Former forecourt sta	ables of stone cor	nstruction with s	late roofs.	
St Donats St. Donats Castle -	North Lodge			
Treasure	1090			
Monument 🗌			OS Grid E	293642
	19.02.15	13334		
Listed Building 🗹	19.02.15	15554	OS Grid N	100499
		N+rote	Pr Hen Felin Autoritation Cottage	New Parc Cottage
Built for Mr Morgan lodge with attic. Sto roof.	Stuart Williams of ne walls with large	f St Donat's and e chimney breas	Aberpergwm. st with stack to	Building is a one stor North East. Stone tile

St Donats				
St. Donats Castle -	Sea Walls and Towers			
_	4000			
Treasure	1088		[	
Monument		OS	<b>Grid E</b> 29355	0
Listed Building 🔽	19.02.12	13328 <b>OS</b>	<b>Grid N</b> 16780	0
		and a state of the	Carvairs Barracks Summer Cool of a summer Poses Summer Stopped Summer Stopped Sum	and Shingle
St Donats	Donat's Castle thought			
St. Donats Castle -	St. Donats Arts Centre			
Treasure	272			
Monument 🗌		OS	<b>Grid E</b> 29349	9
Listed Building $\checkmark$	19.02.07	13323 <b>OS</b>	<b>Grid N</b> 16812	8
				eyim Barn Darn Ourseacc

Medieval stone, tithe barn, tastefully restored and in excellent condition. The unusual roof is formed on upper cruck trusses. It is a theatre and meeting place and centrepiece of St. Donats Art Centre. Modern extension by Loyn and Co., architects of Penarth. Regional RIBA award winner.

[							
St Donats							
St. Donats Ca Entrance Fore		Staff House i	n North-ea	st Corner of	the		
Treasure		1082					
Monument					OS Grid E	293500	
Listed Building	✓	19.02.04		13319	OS Grid N	168100	
						Trin Trin Trin Trin Trin Trin Trin Trin	
Two storey sto	ne bu	iilt staff house	e with slate	roofs.			
St Donats							
St. Donats Ca	stle -	Sundial					
Treasure		2350					
Monument					OS Grid E	293491	1
Listed Building	$\checkmark$	19.02.10		83484	OS Grid N	167924	]

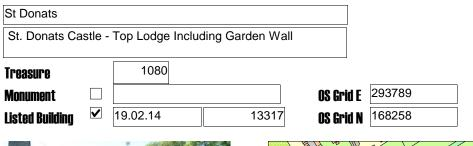




Sundial dating probably from the end of the C19.



This building dates probably from the late C16 or early C17, and was built by Sir Edward Stradling (died 1609). The origin of their description as barracks is uncertain but Sir Edward, the local Commissioner of Array, was concerned with coastal security both against pirates and with the Spanish invasion scare in 1588. The Stradlings were also closely involved with the Royalist cause in South Wales during the Civil War and the building may have been converted to cavalry barracks at that period. They could also have been grand stables for the hunt at some time. They fell out of use, possibly with the death of the last Stradling owner in 1738. They were restored by Randolph Hearst in the 1930s but his work was dismantled by Atlantic College who then had Alex Gordon and Partners rebuild them fully in C17 style and convert them to student accommodation in 1978-81. Built of random local lias limestone with Welsh slate roofs and red clay ridge tiles.





1905; built for Mr Morgan Stuart Williams of St Donat's and Aberpergwm. Lodge of one storey and attic. Stone walls with large chimney breast with stack to South gable. Stone tile roof with stack to north of centre and with coping to gable ends.

St Donats				
St. Donats Castle - North-west Boundar		Forecourt and	d part of	
Treasure	1081			
Monument			OS Grid I	293452
Listed Building 🔽	19.02.02	1331	8 OS Grid I	168133
Nicholl Carne. Caste	ellated stone wall	rising in centi	re to form stepp	d commissioned by Dr ed parapet with inset e over large pointed arch.
St Donats				
St. Donats Castle - Bridge	Walls of Entrance	e Forecourt fla	anking the	
Treasure	1083			
Monument			OS Grid I	293420
Listed Building 🔽	19.02.03	1332	20 OS Grid I	168079

South East of castle drawbridge, a thin boundary wall, incorporating an archway, extends as far as North West angle of forecourt stables.

X

St Donats					
St. Donats Castle - Summerhouses and	Walls, Steps, Terraces, Cottage	Pavilion,			
Treasure	269				
Monument			DS Grid E	293512	
Listed Building 🛛 🔽	19.02.09	13326	DS Grid N	167942	
	s with walled terraces a hat's Castle to the Cavad		vays which	th descend the sl	1 and Bar

St Donats					
St. Donats Castle	- Watchtower				
Treasure	271				
Monument 🗌			OS Grid E	293270	
Listed Building $\checkmark$	19.02.13	13332	OS Grid N	168029	
Watchtower probab	Dly C15 in origin. N	low a roofless oblo		of stone with s	steps to
first floor entry. Situ by Sir Harry Stradli	uated on a wooded				

St Donats					
St. Donat's Castle G	ardens				
Treasure	2468				
Monument 🗆	ų	OS G	rid E	293,467	
Listed Building		OS G	rid N	168,030	

The rare survival of a complete, large-scale Tudor terraced garden, attached to a medieval castle, partly restored and added to in the late C19 or early C20. The size, complexity, state of preservation and rarity make these gardens of outstanding value. Two walled deer parks attached to the castle also remain and an unusual tower stands in the wooded grounds. Listed Grade I in Register of Landscapes, Parks and Gardens of Special Interest in Wales.

St Donats							
St. Donats Chu Railings	rch -	Churchyard	Wall Inclue	ding Gate ar	nd		
Treasure		2351					
Monument		<u>.</u>			OS Grid E	293368	
Listed Building	✓	19.01.02		83479	OS Grid N	168050	
Much of the pre- least C17 in orig engraving in the	gin. It	is shown cl	early in moi		orde Honey		

St Donats							
St. Donats Chu	urch	- Cottage agains	st SE Chu	urchyard V	Vall		
Treasure		1089				000400	
Monument					OS Grid E	293422	
Listed Building	✓	19.01.05		13331	OS Grid N	168095	
							Pir see
		ably renovated i feature stone tile			torey, possibl	y with basemer	nt at SW

St Donats					
St. Donats Church Churchyard	- Nicholl-Carne	Memorial Cross	in		
Treasure	2352				
Monument			OS Grid E	293342	
Listed Building 🔽	19.01.04	83482	2 OS Grid M	168076	
			t Dunwyd) Church		
Memorial cross to N		oll-Carne, died 18			

Memorial cross to Mary Anne Nicholl-Carne, died 1879, one of the owners of St. Donat's Castle who, with her husband, started a major restoration programme in the C19. The memorial is likely to date from soon after her death and it also serves to commemorate the restoration of the church at that time.

St Donats						
St. Donats Ch	urchy	vard - Calvary Cross				
Treasure		277				
Monument	✓	21/3232/GM361 (GLA)		OS Grid E	293368	
Listed Building	✓	19.01.03	13330	OS Grid N	168045	
		the second secon	unwyd) C Natw S O	(Foliof		Sr Doggy Cont

A most interesting and uncommon feature of the medieval period. The Calvary was erected towards the end of the C15. It is situated on the South side of the churchyard and depicts on the West side the crucifixion, with St. Mary and St. John, on the East side Our Lady enthroned, with her child in her arms.

St Donats			
Outlying - Cro	es Heol Y Splott Round Barrow		
Treasure	266		
Monument	✓ 21/2018/GM187 (GLA)	OS Grid E	294674
Listed Building		OS Grid N	170585
A circular mou	ind, 23m in diameter and 0.4m	high.	

St Donats		
Outlying - East Monkton		
Treasure   265     Monument	OS Grid E	293144
Listed Building	OS Grid N	170917
	0006 0006 67/20 East Monkton	2800 2800
To the South of the present farmhouse range is t beamed ceiling; at the side of the main fireplace doorway with part of the original doorway.		

St Donats						
Outlying - Llar	Farm					
Treasure		240				
Monument		<u> </u>		OS Grid E	292874	
Listed Building				OS Grid N	169537	
and the second second	Contra la	100 million 100	No.			/ 056



Circa 1780 farmhouse, formerly thatched. Fireplace sited so that it stands between the hall and passage creating the outside cross passage. This was the commonest plan form found in the early Vale houses.

St Donats			
Outlying - Round Ba	arrows West of Cant-Erw		
Treasure Monument ☑ Listed Building	2247 21/1658/GM111 (GLA)	OS Grid E OS Grid N	293631 171287
Tanut			
Scheduled Ancient See also 2248 and	Monument. One of three roun 2249.	nd barrows. Also in	Llandow Community.
St Donats	arrows West of Cant-Erw		

, ,			
Treasure	2248		
Monument	✓ 21/1658/GM111 (GLA)	<b>OS Grid E</b> 293520	
Listed Building		<b>OS Grid N</b> 171318	
as	54) Timuli 520		

Scheduled Ancient Monument. One of three round barrows. Also in Llandow Community. See also 2247 and 2249.

St Donats			
Outlying - Round E	Barrows West of Cant-Erw		
Treasure	2249		
		00 0-id F	293858
Monument	21/1050/GIVITTT (GLA)	OS Grid E	
Listed Building		OS Grid N	171349
	Tomber To	bund barrows. Also in	Llandow Community.
See also 2247 and	1 2248.		
St Donats			
Outlying - West Me	onkton and Associated Farr	n Buildings.	
Treasure Monument Listed Building	264	OS Grid E OS Grid N	292820 171028
1	HH		West Monkton

A house of the early C18 which incorporates walling and beams of the C17. C19 group of farm buildings to South.

E