

Vale of Glamorgan County Treasures

St Nicholas and Bonvilston



Heritage Lottery Fund Suite 5A, Hodge House, Guildhall Place, Cardiff, CF10 1DY



Directorate of Economic and Environmental Regeneration, Docks Office, Barry Dock, Vale of Glamorgan, CF63 4RT



Conservation and Design Team, Docks Office, Barry Dock, Vale of Glamorgan, CF63 4RT



CADW
Welsh Assembly Government
Plas Carew
Unit 5/7 Cefn Coed
Parc Nantgarw
Cardiff
CF15 7QQ



Barry Community Enterprise Centre Skomer Road, Barry CF62 9DA

Civic Trust for Wales

Civic Trust for Wales 3rd Floor, Empire House, Mount Stuart Square Cardiff CF10 5FN



The Penarth Society 3 Clive Place, Penarth, CF64 1AU

Vale of Glamorgan County Treasures

Foreword

For many years now the recording and protection afforded to the historic environment has been bound within the provisions of a number legislative Acts of Parliament. Indeed, the Vale of Glamorgan has over 100 Scheduled Ancient Monuments, over 700 Listed Buildings and 38 Conservation Areas that are afforded statutory protection by legislation.

However, this system of statutory recognition, by its nature, only takes account of items of exceptional significance. Often there are locally important buildings that although acknowledged not to be of 'national' or 'exceptional' importance, are considered key examples of vernacular architecture or buildings, which have an important local history. It is these buildings which are often the main contributors to local distinctiveness, but which have to date, remained un-surveyed and afforded little recognition or protection.

The original County Treasures project was published by the then South Glamorgan County Council in the late 1970's. It was conceived as a locally adopted inventory of 'special features' in the former County area.

However, as a result of local government restructuring, the changes to local authority boundaries, as well as changes in responsibilities and funding mechanisms the survey was never completed, and as a consequence was not comprehensive in its coverage.

In the three decades that have passed since the original survey was attempted, the loss of a number of local buildings and landmarks, and the redevelopment of unprotected sites make the County Treasures project as relevant today as it was then. This publication is the culmination of the efforts of many individuals and groups who have been generously giving of their knowledge, time and commitment over a nearly ten year period, and without whom the County Treasures project would never have been possible. To all those involved, I extend my heart felt thanks in recognition of a job well done.

We should be proud, therefore, that this version of the County Treasures survey is complete, robust and comprehensive. It is in another respect even more valuable than its predecessor, in that this Inventory has not been compiled by the local authority, but by the communities of the Vale themselves.

Each of the 27 community areas within the Vale were surveyed by a volunteer workforce of local people, teachers, history society members, local Councillors and other interested individuals, who gave willingly and freely of their time to reveal and record the very many items that could conceivably be of architectural and historic interest; and which, further to detailed scrutiny, research and qualification, were considered worthy of inclusion. This inventory, therefore, more than any other provides an account of what is considered of local importance by local people.

The complete Treasures Inventory contains some 1200 entries. It contains a schedule giving the name of each treasure, its description, its current means of statutory protection (where relevant), a grid reference, map and photograph.

This 2007 Inventory should not however be seen as a 'final product', and although it indeed provides an excellent account and record at a fixed point in time, it also provides a framework for future additions and amendments, as more or new buildings become apparent, new information or change occurs.

It is hoped that the Vale of Glamorgan County Treasures Inventory will serve several purposes:

- It will stimulate local, and wider interest, and promote care and maintenance of identified treasures.
- It will act as a valuable educational resource, perhaps allowing local schoolchildren to research locally as well as nationally significant events and buildings.
- It will ensure that treasures are fully regarded in the planning process where they are threatened by development pressures.
- It will stimulate protectionist policies within forthcoming development plans and perhaps the recognition of further areas for statutory designation.

The Vale of Glamorgan Council, Cadw, The Civic Trust for Wales, The Penarth Society, and The Vale Council for Voluntary Services have supported this project.

Every attempt has been made to ensure that this document is as accurate as possible. The survey was undertaken between 2002 and 2007.

All content is © copyright of the Vale of Glamorgan Council and all rights are reserved.

All maps are © Crown copyright and all rights are reserved. Published by the Vale of Glamorgan Council under Licence No. 100023424 2007.

Rhagair

Ers llawer o flynyddoedd bellach, mae'r gwaith o gofnodi ac amddiffyn yr amgylchedd hanesyddol yn cael ei reoli o dan amodau nifer o ddeddfau seneddol. Mae dros 100 o Henebion Rhestredig, dros 700 o Adeiladau Rhestredig a 38 o Ardaloedd Cadwraeth ym Mro Morgannwg sy'n cael eu hamddiffyn o dan y gyfraith yn y modd yma.

Serch hynny, mae'n anochel bod system fel hon sydd wedi'i seilio ar gydnabyddiaeth statudol, yn rhoi ystyriaeth i eitemau o bwysigrwydd eithriadol yn unig. Mae hynny'n golygu bod llawer o adeiladau lleol sydd, er nad oes ganddynt unrhyw statws cenedlaethol nac eithriadol, yn dal yn nodedig am eu pensaernïaeth frodorol neu'n bwysig i hanes yr ardal. Yn amlach na pheidio, dyma'r union adeiladau sy'n rhoi cymeriad i ardal er na ddaeth neb i'w hadolygu erioed ac nad oes ganddynt fawr o statws na chynlluniau ar gyfer eu gwarchod.

Hen Gyngor Sir De Morgannwg oedd yn gyfrifol am brosiect gwreiddiol Trysorau'r Sir a gyhoeddwyd ar ddiwedd y 1970au. Bwriad y prosiect oedd llunio rhestr leol o'r holl nodweddion arbennig rhwng ffiniau'r hen sir.

Serch hynny, bu ad-drefnu llywodraeth leol, newid ffiniau awdurdodau lleol a newid cyfrifoldebau staff a threfniadau nawdd yn rhwystr i'r gwaith, ac am na chafodd yr arolwg ei gwblhau erioed, mae'r rhestr yn bell o fod yn gyflawn.

Yn ystod y tri degawd ers cynnal yr arolwg gwreiddiol, mae nifer o adeiladau a nodweddion lleol amlwg wedi diflannu, a safleoedd diamddiffyn wedi'u datblygu, sy'n golygu bod y prosiect yn fwy perthnasol heddiw nag erioed. Ffrwyth ymdrech nifer o unigolion a grwpiau ymroddgar a fu'n rhoi'n hael o'u hamser a'u gwybodaeth am bron i ddeng mlynedd, yw'r cyhoeddiad hwn. Heb eu cymorth, ni fuasai'n bosibl cynnal prosiect Trysorau'r Sir o gwbl, a hoffwn ddiolch o galon i bawb am ddod i ben â'r gwaith mor dda.

Mae pob rheswm i ni fod yn falch o'r fersiwn cyflawn, cadarn a chynhwysfawr hwn o'r arolwg ar Drysorau'r Sir. Mae'n fwy gwerthfawr fyth na'r un flaenorol hefyd am mai cymunedau'r Fro eu hunain a fu'n ei lunio'n hytrach na'r awdurdod lleol.

Cafodd pob un o'r 27 cymuned yn y Fro ei hadolygu gan dîm gwirfoddol o bobl leol, athrawon, aelodau cymdeithasau hanesyddol, Cynghorwyr lleol a rhai eraill â diddordeb yn y maes. Rhoesant yn hael o'u hamser heb dâl er mwyn dod o hyd i'r holl eitemau a allai fod o ddiddordeb pensaernïol neu hanesyddol, a'u cofnodi. Cafodd y rhai teilwng eu hychwanegu at y rhestr ar ôl llawer o waith ymchwil ac archwilio manwl. Dyma'r rhestr felly sy'n adlewyrchu orau'r eitemau sydd o bwys gan bobl yn eu hardaloedd eu hunain.

Mae 1200 o eitemau i gyd ar y rhestr drysorau gyflawn. Mae pob cofnod yn cynnwys enw'r eitem, disgrifiad ohoni, y ddarpariaeth sydd ar gael o dan y gyfraith ar gyfer ei gwarchod (pan fo hynny'n berthnasol), cyfeirnod grid, map a llun.

Serch hynny, ni ddylid ystyried rhestr 2007 yn rhestr gyflawn o bell ffordd. Er ei bod yn adroddiad ardderchog ar y sefyllfa ar adeg benodol, mae'n bwysig ei gweld hefyd fel fframwaith ar gyfer addasu'r rhestr wrth i'r sefyllfa newid neu i adeiladau neu wybodaeth newydd ddod i'r golwg.

Rydym yn gobeithio y bydd rhestr Trysorau Sir Bro Morgannwg yn:

- ennyn diddordeb y gymuned leol a'r gymuned ehangach yn y trysorau hyn ac yn annog pobl i ofalu amdanynt a'u cadw mewn cyflwr da.
- helpu'n sylweddol gydag addysg plant ysgol drwy roi cyfle iddynt ymchwilio i ddigwyddiadau ac adeiladau sydd o bwys lleol yn ogystal â chenedlaethol.
- sicrhau bod pob ystyriaeth yn cael ei rhoi i'r trysorau wrth gynllunio pan fo perygl i waith datblygu amharu arnynt.
- atgyfnerthu'r polisïau gwarchod yn y cynlluniau datblygu nesaf a helpu i sicrhau bod mwy o ardaloedd yn cael eu dynodi'n statudol.

Mae Cyngor Bro Morgannwg, Cadw, Ymddiriedolaeth Ddinesig Cymru, Cymdeithas Penarth a Chyngor Gwasanaethau Gwirfoddol y Fro i gyd wedi cefnogi'r prosiect hwn..

Gwnaethpwyd pob ymgais i sicrhau bod y ddogfen hon yn fanwl gywir.

Mae pob map yn cael ei ddiogelu gan hawlfraint y Goron (H) a chedwir pob hawl. Cyhoeddwyd y ddogfen gan Gyngor Bro Morgannwg o dan Rif Trwyddedu 100023424 2007.

List of Contributors

Steering Group Ray Caple (Chairman)

Audrey Poole

Graham Robertson

Richard Cole Nick Lloyd Gareth Kiddie

Community Volunteer Correspondent

Barry Alun Thomas

Gerald Gracey-Cox

Peta Goodwin
Paul Goodwin

Colwinston Robert Gwyn Thomas

Cowbridge Stan Lane

Dinas Powys Dr.Peter Elmes

Betti Digby

Robin Digby

Ewenny Cllr.Guy Shackell

Cllr.Lyn Ware

Llancarfan John Gunson

Llandough Cllr.Michael Edwards

Cllr.Brian Hill

Llandow Robert Gwyn Thomas

LlanfairHilary ThomasLlanganRay CapleLlanmaesNigel WilliamsLlantwit MajorVivian Kelly

Lyn Rees

Michaelston-le-Pit Joanne Powell
Penarth Dr.Sam Romaya

Audrey Poole
Bill Simpson
Diana Mead
Mike Evans

Pendoylan Dr.Edward Coles

Dr.Lisa Coles

Penllyn Ray Caple

Brian Gillard Cathie Brooks

Ann Jarvis

Peterston-super-Ely Dennis Nottage

Mike Ponting

Rhoose Barry Atkinson St.Athan Barry Atkinson

St.Brides Major Cllr.Pat Bevan Morgan

Cllr.Kathleen Mepham
Cllr.Peter Mepham

St.Donats John Morgan
St.Georges & St.Brides Maureen Glover
St.Nicholas Wendy Lowe

Suzanne Palmer

Sully Cllr.Raymond Cox

Cllr.Janice Bolland

Welsh St.Donats Liam Ginn

Vicky Pearce

Wenvoe Stephen Jones

Wick Cllr.Philip Thomas

Pauline Thomas

Other contributors Lindsay Cuddy

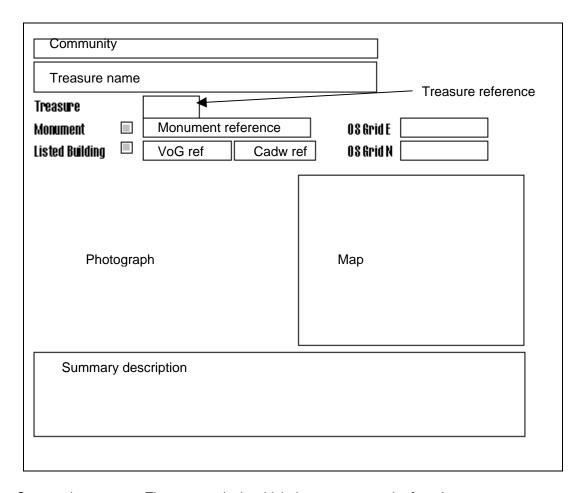
Sue Gell

Oliver Leonard Gareth Scott Bev Searle

Peter D J Thomas

Janet West Chris Williams

Explanation of entries



Community The community in which the treasure can be found

Treasure Name The name of the treasure. This is broken down to include the locality,

the street and the individual building where applicable.

Treasure Unique reference number for each treasure.

Reference

Monument Reference number given to scheduled monuments by Cadw.

Listed Building Reference numbers given to listed buildings by the Vale of Glamorgan

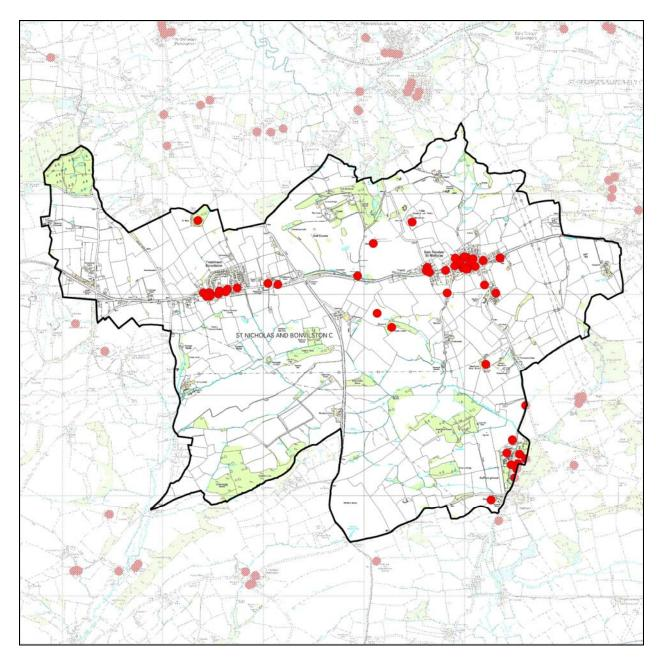
Council and Cadw.

OS Grid The eastings and northings of each treasure.

Photograph A photograph of each treasure.

Map A map of each treasure.

Summary A brief description of each treasure. Description



St Nicholas and Bonvilston



St Nicholas ar	nd Boi	nvilston				
Bonvilston - A	\48 - E	Bonvilston Cottag	je			
Treasure		1023				
Monument					OS Grid E	306399
Listed Building	✓	21.01.01	16	6319	OS Grid N	174014





Good example of a large late Georgian house. Two-storey with rendered elevations and slated hipped roof with two gable stacks and three axial. Of oblong plan with central ridge and hipped wing running North-South at the West end.

St Nicholas an					
Bonvilston - C	hurch	Cottage			
Treasure		2484			
Monument				OS Grid E	306435
Listed Building				OS Grid N	173984





An important thatched cottage thought to date from mid C17. It possesses many features, now sensitively restored.

St Nicholas and Bonvilsto	on				
Bonvilston - Church of St. Mary - Churchyard Cross					
Tracciona	1024				

 Treasure
 1024

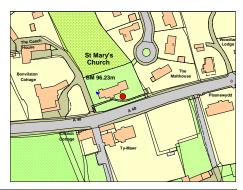
 Monument
 □

 Listed Building
 ✓

 21.03,03
 16320

OS Grid N 306465 174015





Four stepped medieval base constructed in limestone block topped by plain C20 cross of Forest of Dean sandstone. Restored by public subscription as a memorial to the men of the parish who died in the Great War 1914-1918. The names of five servicemen are inscribed on the replacement block of the top step of the cross facing South. Designed by William Clarke of Llandaff.

St Nicholas and Bonvilston

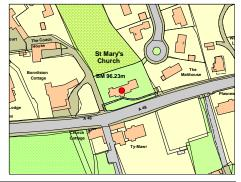
Bonvilston - Church of St. Mary the Virgin

 Treasure
 1467

 Monument
 □
 OS Grid E
 306450

 Listed Building
 ✓
 21.01.02
 13636
 OS Grid N
 174009

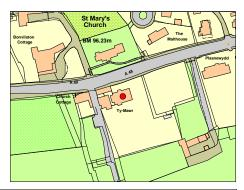




Church of C12 origins with the tower added in the C15. Extensively restored and rebuilt in 1863 to designs by Messrs Prichard and Seddon, architects of Cardiff, who reconstructed the nave, chancel, North transept and porch in Early English style. It is understood that the church was in a ruinous state prior to restoration.

St Nicholas an	nd Bo	nvilston					
Bonvilston - G	Great	House (Ty M	lawr)				
Treasure		1468					
Monument					OS Grid	E 30646	68
Listed Building	✓	21.01.05		13603	OS Grid	N 17398	32

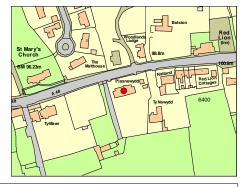




Fine two storey house of early C19 origins with slated valley roof and stuccoed elevations, four gable end rendered stacks. Front elevation of three bays, approximately symmetrical with central doorway. Distinctive front portico carried on lonic pillars with flat entablature. A fine historic interior of strong early C19 character remains. Dressed stone obelisk bollards to front with decorative chain link.

St Nicholas and Bonvilston						
Bonvilston - P	lasne	wydd				
Treasure		2490				
Monument					OS Grid	E 306541
Listed Building					OS Grid	N 173998





Built at the beginning of the C20 for a member of the Cardiff based Macintosh family, the house displays fine detailing of the Arts and Crafts period, with heavy gabled roofs, leaded lights to windows and decorative rendered and random stone elevations.

St Nicholas an	id Bor	vilston			
Bonvilston - R	ed Lie	on			
Treasure		2487			
Monument				OS Grid E	306641
Listed Building				OS Grid N	174052





An early public house set hard against the road and occupying a central position in the village.

St Nicholas and Bonvilston

Bonvilston - Red Lion Cottages

Treasure

Monument

OS Grid E

306625

Listed Building

OS Grid N 174025





C19 estate cottages built in coursed limestone and displaying rustic decoration within timber porches, arched brick window openings and vents.

St Nicholas and Boi	nvilston
Bonvilston - Sheep	Court Farm
Treasure	2485
Monument \Box	OS Grid E 307042
Listed Building	OS Grid N 174111
A C19 farm house v	with attractive stone farm buildings within adjoining farm complex.
St Nicholas and Boi Bonvilston - Sheep	
Treasure	2486
Monument \Box	OS Grid E 307142
Listed Building \Box	OS Grid N 174098
	Sheep Coult Syramore Cottage Ans. Totages Sheep Courts Ans. Totages Syramore Cottages Totages Totages Totages Totages
A thatched cottage	set high on an embankment which marks the eastern limits of the

St Nicholas an	nd Bo	nvilston				
Bonvilston - V	'illage	Farm - Farmh	ouse			
Treasure		1025				
Monument					OS Grid E	306736
Listed Building	✓	21.01.04		16321	OS Grid N	174066





Substantial two storey farmhouse of early C18 origins with C19 alterations. Aligned on due East - West axis the building appears to have been two dwellings in the past. Limewashed elevations of local coursed limestone rubble, beneath a thatched roof.

St Nicholas and Bonvilston Bonvislton - Bonvilston House - Woodland Lodge, Gate Piers and Remnants of Stables

 Treasure
 2489

 Monument
 OS Grid E
 306560

 Listed Building
 OS Grid N
 174035





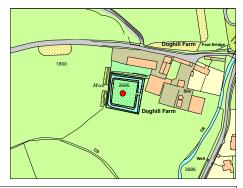
Woodland Lodge, designed in 1840 by David Vaughn. The Lodge and gate piers provide evidence of the impressive entrance to the former Bonvilston House. The construction of a later upper storey has altered its former classical proportions, although the original detail remains at ground floor. The stables remain deep within the Village Farm housing estate. Built of coursed limestone, the stone arched entrance is a startling feature within the domestic layout of the Village Farm estate.

St Nicholas and Bonvilston						
Dyffryn - Doghill Moated Site						
Treasure	2365					

21/1021/GM069 (GLA)



Monument Listed Building



OS Grid E 309260

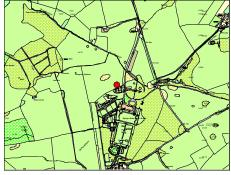
171959

OS Grid N

A near-square moated raised platform, 31.5-33m across, 46-48m overall, the moat having been embanked on the N and W side, and fed by a leat (reported as destroyed 1978) at the SW angle. Worleton was a possible seat of the Bishop of Llandaff in 1332.

St Nicholas an	nd Bor	vilston			
Dyffryn - Dyffr	yn Ga	irdens			
Treasure		2459			
Monument				OS Grid E	309542
Listed Building				OS Grid N	172283

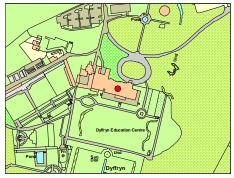




The gardens of Dyffryn are the grandest and most outstanding Edwardian gardens in Wales. They are comparable to some of the most extravagant gardens of the period in Britain. They are the result of a remarkable partnership between two outstanding men of their generation - the owner and horticulturist Reginald Cory and the landscape architect Thomas Mawson. The structure of the gardens, combining the expansively formal and intricately intimate, survives almost in its entirety, with some later modifications within the general framework. Within the gardens are many notable trees, including some very early introductions. Listed Grade I in Register of Landscapes, Parks and Gardens of Special Interest in Wales.

St Nicholas ar	nd Bo	nvilston					
Dyffryn - Dyffi	ryn H	ouse					
Treasure		1029			<u> </u>		
Monument					OS Grid	E 30	9545
Listed Building	~	21.02.01		13469	OS Grid	N 17	'2409





Built 1891-3 for John Cory, the well known local industrialist and philanthropist; by architect E.A. Landsdowne of Newport. There had been an Elizabethan house on the site, successively owned by the Button and Pryce Families. Dyffryn is principally renowned for its gardens, which were laid out for Reginald Cory (John's son) by Thomas Mawson, the internationally known and prolific garden designer; work began in 1904-5. After Cory's death Dyffryn was sold in 1937 and purchased by Sir Cennydd Traherne who leased the property to the County Council. Some internal alterations were carried out in conversion to a conference centre.

St Nicholas an	St Nicholas and Bonvilston						
Dyffryn - Dyffr Community)	yn Ho	use - Fount	ain to	South (Partly in	Wenvoe	
Treasure		1030					
Monument						OS Grid E	309516
Listed Building	~	21.02.02.02			13470	OS Grid N	172260





Oriental-style ornamental fountain. Large, Chinese style, bronze fountain. Scalloped cup with dragon, from whose mouth water flows, and lion's faces below. The whole has a gadrooned base.

St Nicholas an	ıd Bor	nvilston					
Dyffryn - Dyffr	yn Ho	ouse - Pompei	an Gard	en			
Treasure		1031					
Monument					OS Grid E	309461	
Lieted Ruilding	✓	21.02.03		13471	NS Crid N	172303	

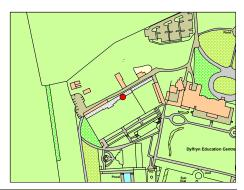




Enclosed sunken garden in a strongly Italian Classical manner and constructed of pre-cast concrete. Dated 1909 (over doorway at North West end) the Pompeian Garden was built at a time of great interest in Italian and Classical gardens resulting in a number of important publications. This example compares favourably with the contemporary Pompeian Wall at Hever Castle, Kent built between 1905-1908 to designs by W.W. Astor and Frank Pearson.

St Nicholas an	ıd Boı	nvilston				
Dyffryn - Dyffr	yn Ho	ouse - Walled (Garden			
Treasure		1032				
Monument					OS Grid E	309418
Listed Building	✓	21.02.04		13472	OS Grid N	172423





Shown on Thomas Mawson's 1926 plan as the Kitchen Garden this garden is enclosed on three sides by rubble walls, with flat coping, the fourth side to the North West is formed by modern glass houses. Said to incorporate remains of the walled garden to the Elizabethan house that was on the site before the present house was built in 1891-3.

St Nicholas and Bor	nvilston			
Dyffryn - Dyffryn Lo	dge			
Treasure	14			
Monument			OS Grid E	309605
Listed Building			OS Grid N	172894
Stone-built single st thatched porch with			ed, now tiled. Oriç	ginal building has
St Nicholas and Bor	nvilston			
St. Nicholas - Butto	on Ride			
Treasure Monument Listed Building	1345		OS Grid E OS Grid N	309306 173934
-		/	1927m 07FFF 2200	

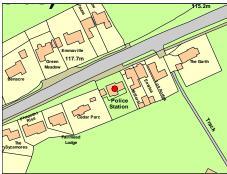




Row of attractive cottage-type houses built in the mid 1950's. Run of eight links with all except the two end houses having shared alleyway access to the rear of the property built by Cardiff Rural District Council as an extension to Duffryn Close to provide additional rented accommodation. The houses are white painted with traditional small tiled roofs. The windows are small-paned having casement openings on main window blocks. All window and door openings conform to the original design although some have been replaced with modern alternatives. Compact box hedges front the properties, in keeping with the original outline plan. This development reflects some of the best design in council house building of the early-post World War II council house construction. See also 24.

St Nicholas and Bon	vilston	
St. Nicholas - Polic	e Station	
Treasure	1612	
Monument \Box	•	OS Grid E
Listed Building \Box		OS Grid N





One of the earliest Police Stations built in the Vale of Glamorgan, originally with a court room attached. The court room was demolished in the 1970s. The Police Station still functions.

St inicholas an	ia Boi	iviistori			
St. Nicholas -	Wes	stways			
Treasure		1317			
Monument				OS Grid E	309025
Lieted Ruilding				N hira 20	174294





Design influenced by Arts and Crafts movement. Other buildings in this style are visible in Village Farm, Church Hall and Church Hall House. This building was erected on the site of the Traveller's Rest by Miss Cory as a coffee tavern to meet the needs of travellers and those wishing to stay overnight.

St Nicholas an	id Bor	vilston		
St. Nicholas -	Brook	Lane - Mwddlescwm		
Treasure		1622		
Monument		1	OS Grid E	308838
Listed Building			OS Grid N	174034





Ruins of a cottage which was known to have been built prior to 1788 when William Thomas lived there. This site features on the Tithe Map of 1838 and the name is thought to derive from the ancient Welsh for "Valley of the Tumps" - a "tump" was an ancient anthill, some of which can still be seen. This site also features on census returns through the years, sometimes being named "Muddlescombe". The recorded reminiscences of an old local resident recall the story of Mary of Mwddlescwm (second wife to John Jenkins 1861-1881) who was renowned for being able to carry a container from the village well at the bottom of Well Lane, to Mwddlescwm without spilling a drop.

St Nicholas an	d Bor	nvilston			
St. Nicholas -	Chur	ch Hall			
Treasure		1028			
Monument				OS Gri	dE 309017
Listed Building	✓	21.02.11	13463	OS Gri	d N 174252





Church Hall to St. Nicholas Church. In the Arts and Crafts style (possibly in the style of G. Halliday - also said to be of the office of William Frame). Single storey hall to the East with two storey tower and house to the West. See also 1037.

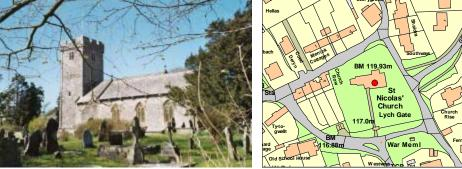
St Nicholas ar	nd Bo	nvilston					
St. Nicholas -	Chur	ch Hall Hous	e				
Treasure		1037					
Monument						OS Grid E	309025
Listed Building	✓	21.02.15		1	6326	OS Grid N	174258





In the Arts and Crafts style (possibly in the style of G. Halliday - also said to be of the office of William Frame). Single storey hall to E with two storey tower and house to the west. See also 1028.

St Nicholas an	d Bonvilston	
St. Nicholas -	Church of St. Nicholas	
Treasure	1033	
Monument	□ OS Grid	E 309021
Listed Building	✓ 21.02.05 13636 OS Grid	N 174365
		Swn-wColedi



An example of a substantial parish church of C11 or earlier origin. In "Notes on Churches of Llandaff" Rev. C.A.H. Green notes that this church was valued at £10 in 1254. The church comprises: chancel, nave, West tower, South porch and South chapel. Heavily restored and extensively modified by Messrs. Parry, contractors of Llandaff from designs by and under the supervision of Messrs. Prichard and Seddon, architects of Cardiff. The restoration was completed in 1860.

St Nicholas and Bonvilston
St. Nicholas - Church of St. Nicholas - Cory family Chest Tomb

Treasure		1035					
Monument				(OS Grid E	308994	
Listed Building	✓	21.02.06	16322	2	OS Grid N	174374	





Early C20 chest tomb in grey Quarella stone in the High Gothic Revival style. Tomb houses the remains of John and Anna Cory and other members of their family who were well known industrialists that resided at Dyffryn House. The central panel is inscribed with the Cory coat of arms and the words "Virtu Sempre Viridis". The tomb has adjacent access to the crypt. Of importance because of the family connections with St Nicholas.

St Nicholas an	ıd Boı	nvilston		
St. Nicholas -	Dyffr	yn Close		
Treasure		24		
Monument			OS Grid E	309309
Listed Building			OS Grid N	174013



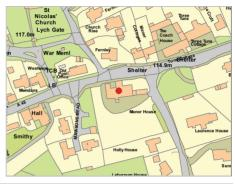


A post-war cul-de-sac. Comprising 16 houses. Originally built by Cardiff Rural District Council, in order to provide additional rented accommodation. The houses are white painted with traditional small tiled roofs. The windows are small paned having casement openings on main window blocks. All window and door openings conform to the original design although some have been replaced with modern alternatives. Designed by architects Bruton and Mace, Number 14 was a "show house" and the only one to have been equipped with parquet flooring. Many of the properties are now in private ownership. Have been recognised as good examples of post-war secular architecture. Button Ride was constructed as an expansion of Duffryn Close. See also 1345.

on		
ne - Stone Stile		
21		
	OS Grid E	
	OS Grid N	174097
from a single stone with	additional stops to	the cides
	additional steps to	the sides.
d		
2		
	OS Grid E	308900
	OS Grid N	174285
	Pattagn 11251	ard
	from a single stone with	OS Grid E OS Grid N OS Grid N OS Grid N OS Grid E OS Grid E OS Grid N

House designed by renowned South Wales architect, Sir Percy Thomas for J.Trefil Morgan, Chairman of Cardiff department store, David Morgan Ltd. This building was constructed in the 1930s when use of materials was limited. It is constructed loosely in the Arts and Crafts style.

St Nicholas an	id Bor	vilston			
St. Nicholas -	Mano	r House			
Treasure		1621			
Monument			OS Gr	id E	309105
Listed Building			OS Gr	id N	174280



This building is some 300 years old in parts, and features a weather vane of huntsman and hounds.

St Nicholas and Bonvilston
St. Nicholas - Old School House

Treasure 1314

Monument OS Grid E 308956

Listed Building OS Grid N 174313

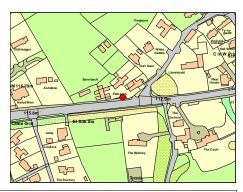




Stone built cottage thought to have been a school until the adjacent school was built. Used as accommodation for headmaster until 1978. Originally a single-storey one-roomed building with thatch, possibly late C17 or early C18. Little indication of early origins as it has been considerably altered. The building is now in private ownership, but was owned until 1980 by the Church in Wales.

St Nicholas ar	nd Bor	nvilston			
St. Nicholas -	Pwlls	arn - Mounting	Block		
Treasure		1614			
Monument				OS Grid E	308804
Listed Building				OS Grid N	174246





Mounting block. Stone-built mounting block which has been "updated" by the addition of a wooden surface, when the structure was used as a stand for milk churns.

St Nicholas and Bonvilston
St. Nicholas - Smiths Row - Number 3 (aka Blacksmiths Cottages)

 Treasure
 1036

 Monument
 □

 Listed Building
 ✓

 21.02.07
 16323

 OS Grid E
 308979

 0S Grid N
 174267





Terrace of three thatched cottages forming a picturesque example of Vale of Glamorgan vernacular building and illustrating organic development from the early C17 and early C18. Two storeys with elevations of limewashed rubble beneath a thatched roof with "eyebrows" over the first floor windows.

St Nicholas and Bonvilston

St. Nicholas - Smiths Row - Number 4 (aka Blacksmiths Cottages)

 Treasure
 2212

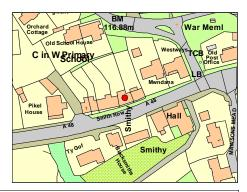
 Monument
 □

 Listed Building
 ✓

 21.02.13
 16324

OS Grid E 308990 **OS Grid N** 174270





Terrace of three thatched cottages forming a picturesque example of Vale of Glamorgan vernacular building and illustrating organic development from the early C17 and early C18. Two storeys with elevations of limewashed rubble beneath a thatched roof with "eyebrows" over the first floor windows.

St Nicholas and Bonvilston

St. Nicholas - Smiths Row - Number 5 (aka Blacksmiths Cottages)

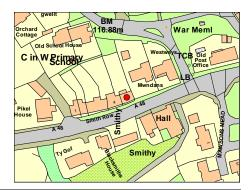
 Treasure
 2213

 Monument
 □

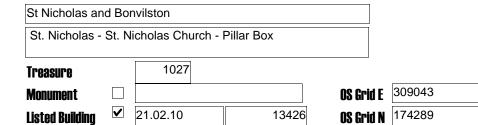
 Listed Building
 ✓
 21.02.14
 16325

OS Grid E 308999 **OS Grid N** 174273

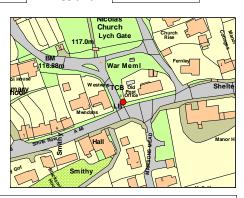




Terrace of three thatched cottages forming a picturesque example of Vale of Glamorgan vernacular building and illustrating organic development from the early C17 and early C18. Two storeys with elevations of limewashed rubble beneath a thatched roof with "eyebrows" over the first floor windows.







Circular iron pillar box of standard early C20 design. Fluted rim to shallow domed cap supporting curved bracket with oval Post Office direction sign. "Post Office" lettering to frieze with letter opening, moulded base. Curved door with collection plate over crowned "GR" (King George V) monogram.

St Nicholas and Bonvilston	
St. Nicholas - St. Nicholas Church - Telephone Call-Box	

 Treasure
 1026

 Monument
 □

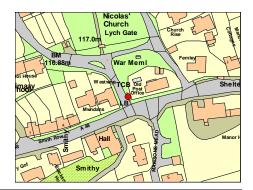
 Listed Building
 ✓

 21.02.09
 13425

 OS Grid E
 309042

 OS Grid N
 174291





K-6 type square, red kiosk of cast iron construction to the standard design of Giles Gilbert Scott, architect of London.

Ot Nijele ele e e el Deur			
St Nicholas and Bon	cholas Church - Village F	Dumn	
St. Micholas - St. Mi	cholas Church - Village i	- ипр	
Treasure	1313		
Monument		OS Grid E	309025
Listed Building		OS Grid N	174393
	te of well, just outside the	e north east corner of the	
St Nicholas and Bon	obtain water in the time b	pefore there was piped	water.
	cholas Church - War Me	morial	
Treasure Monument Listed Building	1613	OS Grid E OS Grid N	309050 174322
			r Memi

War Memorial erected following WW1, this columnar memorial surmounted by a Celtic-style cross is a focal point on the village green.

St Nicholas ar					
St. Nicholas -	The	Three Tuns			
Treasure		1034			
Monument				OS Grid E	309183
Listed Building	~	21.02.08	13637	OS Grid N	174337

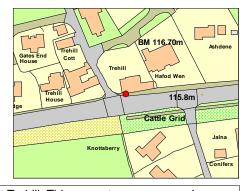




Picturesque thatched building now a private dwelling but at one time a magistrates meeting house in the reign of Queen Elizabeth I. Later an inn which was closed by Mr Cory, because he decided that drink was bad for the good folk of St. Nicholas.

St Nicholas an	d Bor	vilston			
St. Nicholas -	Trehi	II - Mounting Block	<		
Treasure		30			
Monument				OS Grid E	308648
Listed Building				OS Grid N	174223





Stone mounting block built outside the house at Trehill. This property was once an Inn named "Price's Arms". Rough, random stone built, topped with hard, slate-like capstones. Front stones have been previously limewashed. Attractive feature enhanced by sympathetic planting.

St Nicholas ar	nd Bonvilston
St. Nicholas -	Trehill Cottage
Treasure	1326
Monument	OS Grid E 308618
Listed Building	OS Grid N 174237
	se. Originally a cottage for farm labourers attached to Trehill Farm, it has itally renovated and extended.
St Nicholas ar	
St. Nicholas -	Trehill Presbyterian Chapel
Treasure	20
Monument Listed Building	OS Grid E 308628 OS Grid N 174272
	Targuin Old Hedges 115.2m Church Targuin Old Hedges 115.2m Church Tehill Con Hafod Wen Tehill Hafod Wen Tehill Hafod Wen Tehill Hafod Wen

Chapel. Originally built as a Calvinistic Methodist church, founded in 1739 to 1740 by Howell Harris. Now a Presbyterian Church of Wales.

St Nicholas an	nd Bor	vilston			
St. Nicholas -	Ту Тс	Gwellt			
Treasure		5			
Monument				OS Grid E	308944
Listed Building				OS Grid N	174340





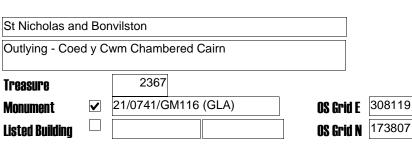
19th century two storey stone built cottage. Of interest as part of a group of buildings around the church. It housed the Post Office during 1950 to 1960. The building was thatched until the mid C20. Its name derives from the Welsh "house with grass roof".

St Nicholas an	d Bon	vilston				
St. Nicholas -	Villag	e Farm - Farm	house			
Treasure		1022				
Monument		<u>'</u>		0	S Grid E	309081
Listed Building				(S Grid N	174354

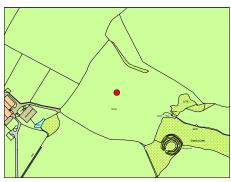




C17 farmhouse of at least two, possibly three, phases. Alterations in C19 and modern renovation. Influenced by Arts and Crafts movement, central village location reflecting local vernacular as in Westways and Church Hall House.







A group of four tabular limestone blocks, associated with a possible mound. Excavation, 1936 (Daniels 1937) suggested that the stones constituted a natural feature, although a handaxe was recovered.

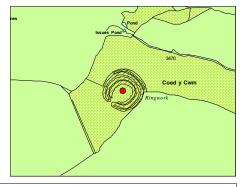
St Nicholas and Bonvilston
Outlying - Coed y Cwm Ringwork

 Treasure
 2368

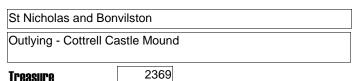
 Monument
 ✓
 21/0741/GM117 (GLA)
 OS Grid E
 308275

 Listed Building
 OS Grid N
 173671





A sub-circular enclosure, about 27-29.5m in diameter, defined by a strong bank and ditch: excavations, 1963, 1964-5, revealed some structural elements, associated with 12th century pottery.



Treasure

Monument

21

Listed Building

21/0741/GM117 (GLA)

OS Grid E 308090 **OS Grid N** 174506





A flat-topped circular mound, 20m in diameter and 1.8m high, with traces of an encircling ditch, possibly counterscarped. An episode of levelling and planting is recorded in 1862.

St Nicholas and Bonvilston
Outlying - Cottrell Lodge

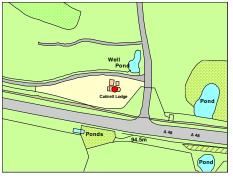
Treasure

Monument □
Listed Building □

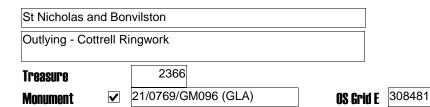
21.02.12 16327


OS Grid E 307934 **OS Grid N** 174182



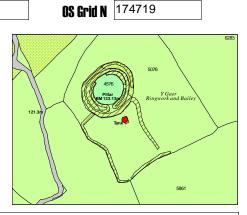


Picturesque lodge of one and a half storeys with elevations of local coursed limestone rubble beneath a long straw thatched roof. Single storey lean-to extension to western end with slated roof. Formerly the lodge to Cottrell House (since demolished).





Listed Building



Scheduled Ancient Monument - Also on the site is a second monument - Y Gaer. See also 1350.

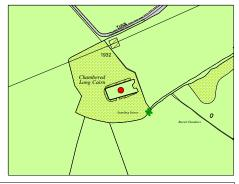
St Nicholas and Bonvilston
Outlying - Tinkinswood Burial Chamber

 Treasure
 1559

 Monument
 ✓
 21/2034/GM009 (GLA) G
 OS Grid E
 309209

 Listed Building
 OS Grid N
 173307

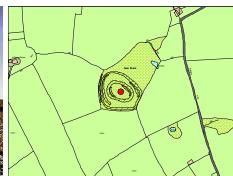




Believed to be around 6,000 years old, the communal burial chamber is one of two in the area, and when excavated in 1914 the remains of 50 bodies were found.

St Nicholas an								
Outlying - Y G	aer							
Treasure		1350						
Monument	✓	21/0825/GM079 (GLA)		OS Gr	id E	306345		
Listed Building					OS Gr	id N	174736	





Fairly complete example of a dark ages camp. In the year 1762, a large bed of iron cinder was discovered beneath which some Roman coins of Antonius Pivi and an earthen jar embossed with greyhounds, hares etc, were found. The Gaer occupies the summit of a ridge where advantage has been taken of the ground to defend an oblong rectangular space by a steep scarp surmounted by a vallum. The entrance seems to have been on the eastern side. It is situated about one third of a mile from the old Roman road, the Via Julia. Tradition states that Cromwell is said to have attacked Peterstone Castle from this place. Possibly it may have been at this time that he spent the night in the old Manor House in St Nicholas. Legend says too that there is a subterranean passage from the Gaer to St Fagans Castle. Note the distinctive Scots Pines and other trees, which are visible from a wide area, including the wind farm at Brynna.