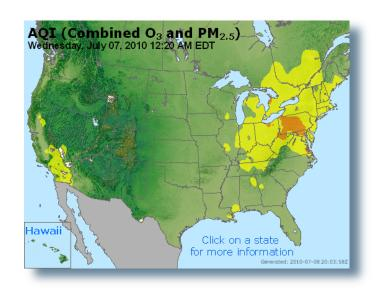
# Data Quality Assurance and Quality Control in EPA's AirNow Program

Prepared by
Natalie M. LaGuardia and Hilary R. Hafner
Sonoma Technology, Inc.
Petaluma, California

Presented at the 2012 AQS Conference Providence, RI August 23, 2012







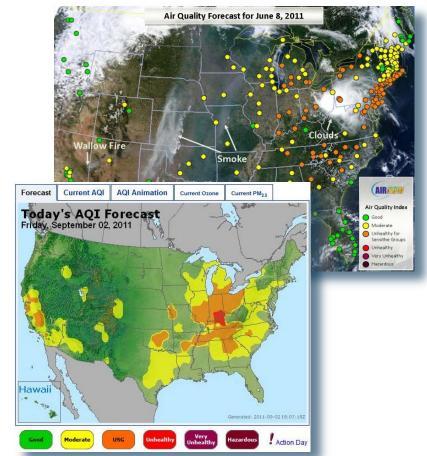
## **About AirNow**

AirNow is the national framework for acquiring and distributing real-time, non-regulatory air quality

information

 Collects, <u>quality controls</u>, and transfers real-time and forecasted air quality information to the public

- Data are provided by 130+ federal, state, and local air quality agencies
- Issues weather/air quality news stories
- Partners with national media
- Provides air quality education and outreach





### AirNow Tools: Media

LIVE

Air quality news stories and graphics

Event coverage (wildfires and emergencies)





### AirNow Products

## AirNow.gov

- Main public source for nationwide air quality data
- Current and archived ozone and fine particulate matter (PM<sub>2.5</sub>) maps

## AirNow Gateway

 Data products available via FTP and web services

#### EnviroFlash

 EPA's free email system for Air Quality Index (AQI) forecast notices and real-time alerts

(www.EnviroFlash.info)



## AirNow-Tech

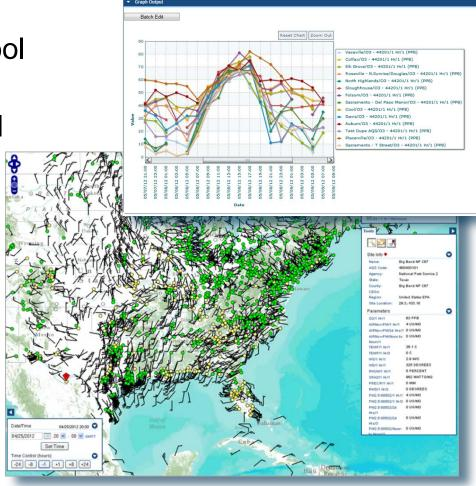
## AirNow Decision Support System

 Password-protected data management and analysis tool for the AirNow Program

 Ability to view meteorological and air quality data

 Geographic Information System (GIS) functions: HYSPLIT trajectory tool, satellite, and smoke products

 Data editing available with AirNow-Tech 2.0 this fall

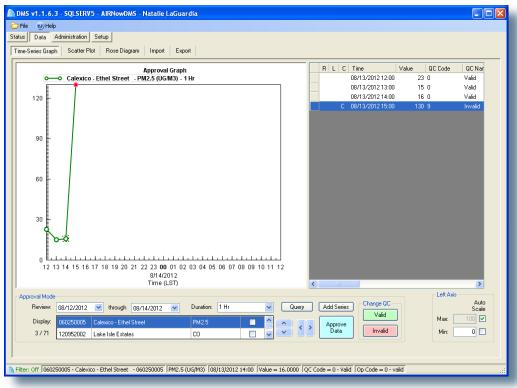




## Quality Control (QC)

## Two Layers of QC at the Data Management Center (DMC)

- 24-hour automatic QC checks applied to real-time data
- Daily manual data review during business hours (8:00 a.m. to 5:00 p.m., seven days a week)





## Quality Control: Automatic Checks

## Automatic QC checks are available for all air quality and meteorological parameters

- Can be unique for each hour
- Agencies can edit these checks

## Hourly values automatically checked according to

- Range "Max Suspect" and "Max Severe"
- Rate of Change
- Sticking "# of Sticking Hours" and "Sticking Value"
- Low-Value "Minimum Drift"
- Buddy (this fall with AirNow-Tech 2.0)





Parameter: 03 - 44201/1

**Buddy Sites** 

Select Buddy Sites

#### Quality Control Criteria

QC Descriptions

Hour (LST)	Max Suspect	Max Severe	Rate of Change	# of Sticking Hours	Sticking Value	Minimum Drift
0000	70.00000	90.00000	30.00000	5	40.00000	-4.90000
0100	70.00000	90.00000	30.00000	5	40.00000	-4.90000
0200	70.00000	90.00000	30.00000	5	40.00000	-4.90000
0300	70.00000	90.00000	30.00000	5	40.00000	-4.90000
0400	70.00000	90.00000	30.00000	5	40.00000	-4.90000
0500	70.00000	90.00000	30.00000	5	40.00000	-4.90000
0600	70.00000	90.00000	30.00000	5	40.00000	-4.90000
0700	80.00000	100.00000	30.00000	5	40.00000	-4.90000
0800	90.00000	110.00000	30.00000	5	40.00000	-4.90000
0900	100.00000	120.00000	30.00000	5	40.00000	-4.90000
1000	110.00000	130.00000	30.00000	5	40.00000	-4.90000
1100	110.00000	130.00000	30.00000	5	40.00000	-4.90000
1200	120.00000	140.00000	60.00000	5	40.00000	-4.90000
1300	130.00000	150.00000	60.00000	5	40.00000	-4.90000
1400	130.00000	150.00000	40.00000	5	40.00000	-4.90000
1500	130.00000	150.00000	40.00000	5	40.00000	-4.90000
1600	120.00000	140.00000	40.00000	5	40.00000	-4.90000
1700	120.00000	140.00000	40.00000	5	40.00000	-4.90000
1800	120.00000	140.00000	40.00000	5	40.00000	-4.90000
1900	110.00000	130.00000	40.00000	5	40.00000	-4.90000
2000	110.00000	130.00000	40.00000	5	40.00000	-4.90000
2100	90.00000	110.00000	40.00000	5	40.00000	-4.90000
2200	90.00000	110.00000	40.00000	5	40.00000	-4.90000
2300	80.00000	100.00000	40.00000	5	40.00000	-4.90000

## Quality Control: Parameters

By default, QC checks are automatically assigned for these air quality and meteorological parameters

Air Quality Parameters	Meteorological Parameters
Ozone	Barometric pressure
PM <sub>2.5</sub>	Relative humidity
PM <sub>10</sub>	Solar radiation
Black carbon, UV-Aeth	Ambient temperature
Carbon dioxide (CO)	Wind direction
Nitric oxide (NO), nitrogen dioxide (NO <sub>2</sub> ), reactive nitrogen (NO <sub>y</sub> ), oxides of nitrogen (NO <sub>X</sub> )	Wind speed
Sulfur dioxide, sulfate (SO <sub>2</sub> , SO <sub>4</sub> )	



## Quality Control: Example of Default Checks

### Default QC check example: QC range checks for hourly ozone

Hour Range	Max Suspect*	Max Severe
0:00 - 6:00	60 ppb	75 ppb
7:00 – 12:00	80 ppb	95 ppb
13:00 – 15:00	100 ppb	120 ppb
16:00 – 18:00	110 ppb	130 ppb
19:00 – 20:00	90 ppb	115 ppb
21:00 – 22:00	70 ppb	95 ppb
23:00	60 ppb	80 ppb

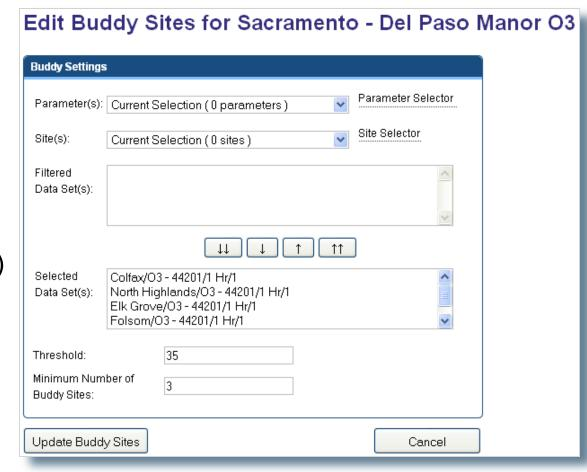
<sup>\*</sup> Values flagged as suspect are subjected to manual review, but are still used in public AirNow products



## Quality Control: Buddy Sites in AirNow-Tech 2.0

Compare hourly data values to those at nearby stations. Settings include:

- Selected monitoring sites
- Threshold absolute concentration difference allowed between monitors
- Minimum Number of Buddy Sites (that must be below the Threshold)





## Quality Control: Batch Editing

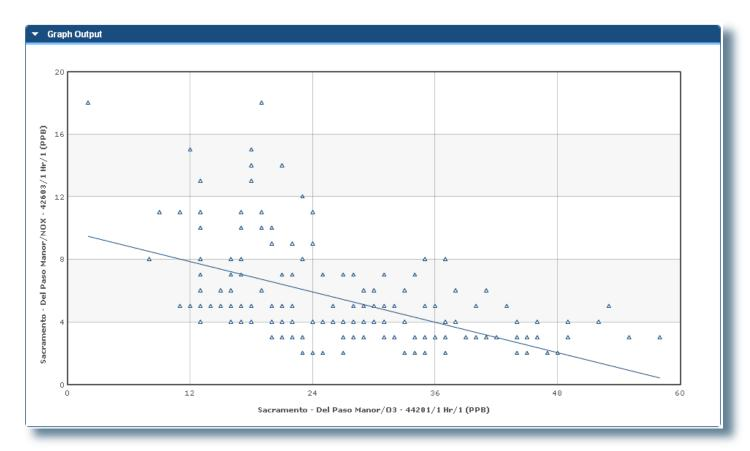
#### Batch editing data or QC flags in AirNow-Tech 2.0





## Quality Control: Comparing Data

Also in AirNow-Tech 2.0, scatterplots can be used to compare data between different sites and parameters





### Contacts

### U.S. Environmental Protection Agency

Phil Dickerson – dickerson.phil@epa.gov John White – white.johne@epa.gov

### AirNow Data Management Center

Alan Chan – chan.alan@epa.gov

Natalie LaGuardia – nlaguardia@sonomatech.com

